

WELL REFERENCES:

S30-30W, 151.00' FROM 24" LOCUST
 S11-00E, 254.00' FROM FENCE POST

LATITUDE 39-20-00

SCALED COOR.:

6,660' WEST
 13,510' SOUTH

LONGITUDE 79-57-30

NORTH

JOHNSON
(O&G)

C. F. DRENNAN, JR.
 71 AC. +-
 POST

ROSIER

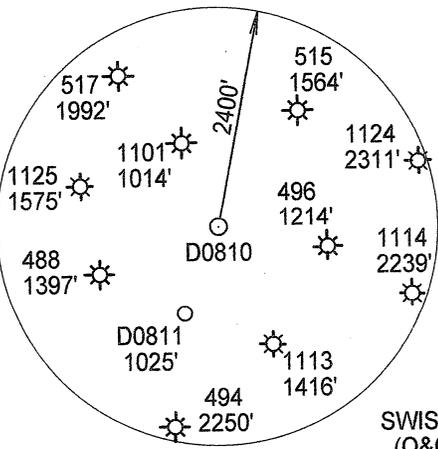
COOLE

D0810

DRENNAN

RIDENOUR

WESLEYAN
 METH. CH.



COCHRAN

WITH ROAD

NAD 27:

39-17-46.41
 79-58-54.84

NAD 27 WW NORTH SPC:

D0810 = 290,341.97'
 1,863,627.54'

UTM NAD 83 ZONE 17 IN METERS:

D0810 = 4,350,146.93 m
 587,811.85 m

HAISLIP

SWISHER
(O&G)

(+) DENOTES LOCATION OF WELL ON UNITED STATES TOPOGRAPHIC MAPS

FILE NUMBER: _____
 DRAWING NUMBER: DGPIDRENNAN2.PCS
 SCALE: 1" = 600'
 MINIMUM DEGREE OF ACCURACY: SUBMETER
 PROVEN SOURCE OF ELEVATION: DGPS SURVEY
SUBMETER SYSTEM

I, THE UNDERSIGNED, HEREBY STATE THAT THIS PLAT IS CORRECT TO THE BEST OF MY KNOWLEDGE AND BELIEF AND SHOWS ALL THE INFORMATION REQUIRED BY LAW AND THE REGULATIONS ISSUED AND PRESCRIBED BY THE DEPARTMENT OF ENERGY.

(SIGNED)

STEPHEN D. LOSH, P.S. #674



PLACE SEAL HERE

STATE OF WEST VIRGINIA
 DIVISION OF ENVIRONMENTAL PROTECTION
 OFFICE OF OIL AND GAS
 #10 McJUNKIN ROAD
 NITRO, WV 25143-2506

LAND SURVEYING SERVICES
 21 CEDAR LANE, BRIDGEPORT, WV 26330
 PHONE: 304-842-2018 OR 842-5762

DATE: NOVEMBER 07, 2011

OPERATORS WELL NO.: D0810

API WELL NO. 47 - 091 - 01272
 STATE COUNTY PERMIT

WELL TYPE: OIL GAS LIQUID INJECTION WASTE DISPOSAL CBM
 (IF "GAS") PRODUCTION STORAGE DEEP SHALLOW

LOCATION: ELEVATION 1668.08' WATERSHED SWAMP RUN
 DISTRICT KNOTTSVILLE COUNTY TAYLOR
 QUADRANGLE THORNTON

SURFACE OWNER CHARLES F. DRENNAN, JR. LEASE NUMBER _____
 OIL & GAS ROYALTY OWNER CHARLES F. DRENNAN, JR. ACREAGE 71.00
 LEASE ACREAGE 71.00

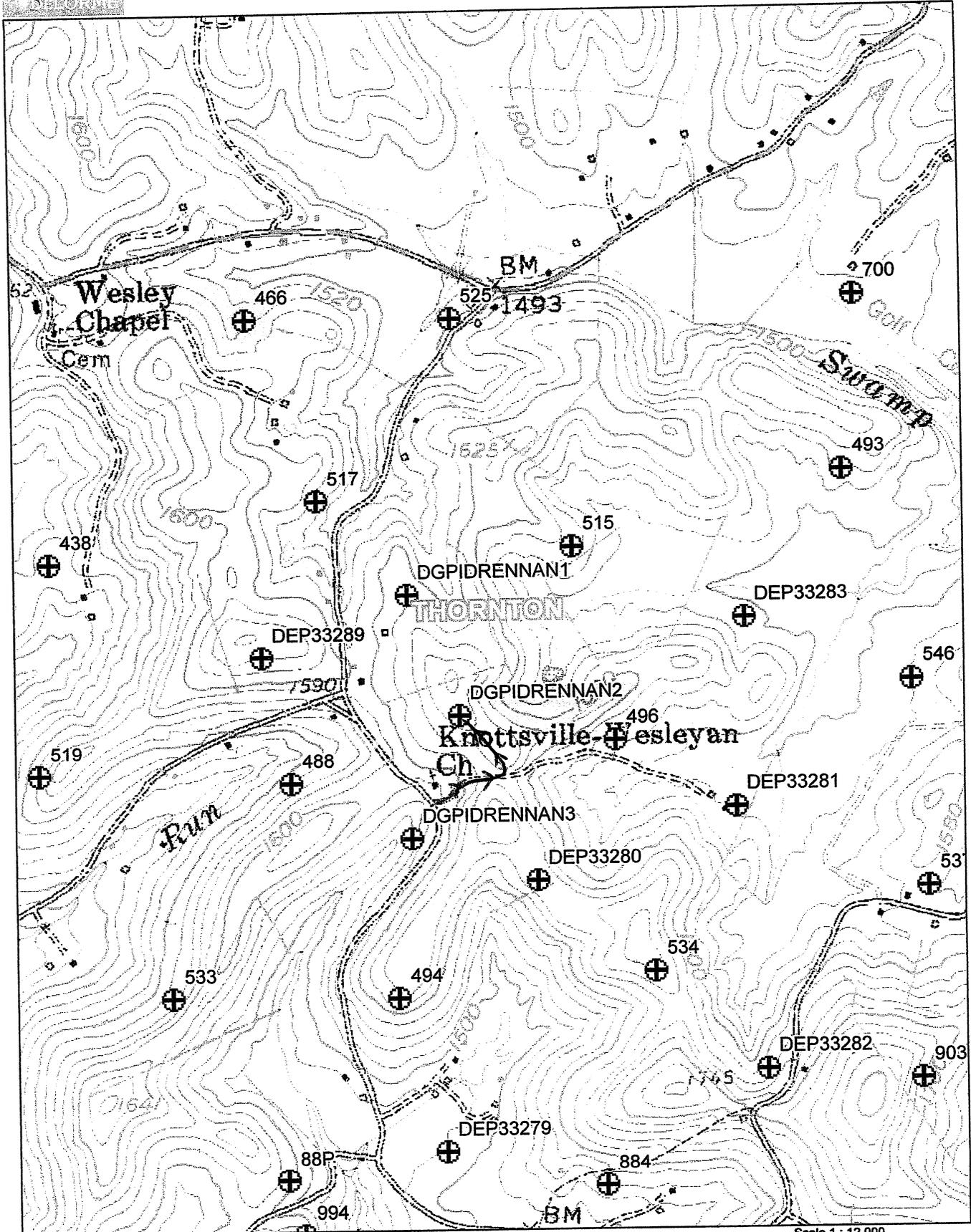
PROPOSED WORK: DRILL CONVERT DRILL DEEPER REDRILL FRACTURE OR STIMULATE PLUG OFF OLD FORMATION
 PERFORATE NEW FORMATION OTHER PHYSICAL CHANGE (SPECIFY) _____

TARGET FORMATION 3rd ELK PLUG & ABANDON CLEAN OUT & REPLUG
 ESTIMATED DEPTH 5300


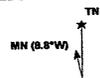
WELL OPERATOR DEVONIAN GAS PRODUCTION, INC. DESIGNATED AGENT JOHH HASKINS
 ADDRESS P. O. BOX 907 JANE LEW, WV 26378 ADDRESS P. O. BOX 907 JANE LEW, WV 26378

COUNTY NAME PERMIT

DELORME



Data use subject to license.
 © 2004 DeLorme. XMap® 4.5.
 www.delorme.com



91-01272