

west virginia department of environmental protection

Office of Oil and Gas 601 57th Street, S.E. Charleston, WV 25304 (304) 926-0450 fax: (304) 926-0452

Harold D. Ward, Cabinet Secretary www.dep.wv.gov

Wednesday, January 26, 2022
WELL WORK PLUGGING PERMIT
Horizontal 6A Plugging

EQT PRODUCTION COMPANY 625 LIBERTY AVE., SUITE 1700 PITTSBURGH, PA 15222

Re: Permit approval for MORRIS 3H

47-095-02119-00-00

This well work permit is evidence of permission granted to perform the specified well work at the location described on the attached pages and located on the attached plat, subject to the provisions of Chapter 22 of the West Virginia Code of 1931, as amended, and all rules and regulations promulgated thereunder, and to any additional specific conditions and provisions outlined in the pages attached hereto. Notification shall be given by the operator to the Oil and Gas Inspector at least 24 hours prior to the construction of roads, locations, and/or pits for any permitted work. In addition, the well operator shall notify the same inspector 24 hours before any actual well work is commenced and prior to running and cementing casing. Spills or emergency discharges must be promptly reported by the operator to 1-800-642-3074 and to the Oil and Gas Inspector.

Upon completion of the plugging well work, the above named operator will reclaim the site according to the provisions of WV Code 22-6-30. Please be advised that form WR-38, Affidavit of Plugging and Filling Well, is to be submitted to this office within 90 days of completion of permitted well work, as should form WR-34 Discharge Monitoring Report within 30 days of discharge of pits, if applicable. Failure to abide by all statutory and regulatory provisions governing all duties and operations hereunder may result in suspension or revocation of this permit and, in addition, may result in civil and/or criminal penalties being imposed upon the operators.

Per 35 CSR 4-5.2.g this permit will expire in two (2) years from the issue date unless permitted well work is commenced. If there are any questions, please feel free to contact me at (304) 926-0450.

Operator's Well Number: MORRIS 3H

Farm Name: MORRIS, BOB & KAY

U.S. WELL NUMBER: 47-095-02119-00-00

Horizontal 6A Plugging Date Issued: 1/26/2022

PERMIT CONDITIONS

West Virginia Code § 22-6-11 allows the Office of Oil and Gas to place specific conditions upon this permit. Permit conditions have the same effect as law. <u>Failure to adhere to the specified</u> permit conditions may result in enforcement action.

CONDITIONS

- 1. All pits must be lined with a minimum of 20 mil thickness synthetic liner.
- 2. In the event of an accident or explosion causing loss of life or serious personal injury in or about the well or while working on the well, the well operator or its contractor shall give notice, stating the particulars of the accident or explosion, to the oil and gas inspector and the Chief within twenty-four (24) hours.
- 3. Well work activities shall not constitute a hazard to the safety of persons.

L) Date January 417	0	9	5	D o	22	1:	1	9	*
110	-							4	

2)Operator's Well No. Morris 3H

3) API Well No. 47-095 - 02119

STATE OF WEST VIRGINIA DEPARTMENT OF ENVIRONMENTAL PROTECTION OFFICE OF OIL AND GAS

5)	Location: Elevation 1093'	Watershed Fishing Creek (0503020102)
	District Ellsworth	County Tyler Quadrangle Porters Falls 7.5'
	507.5	Jananh C. Mallau
6)		7) Designated Agent Joseph C. Mallow Address 115 Professional Place
	Address 400 Woodcliff Drive Canonsburg PA 15317	Bridgeport WV 26330
	Carlonsburg 1 A 10017	Blidgeport VVV 20000
8)	Oil and Gas Inspector to be notifi Name Derek Haught	ed 9)Plugging Contractor Name R&J
	Address PO Box 85	Address 1087 Raccoon Rd
	Smithville, WV 26178	Hueysville, KY 41640
	See Attachment for details and p	
		CASING ONLY,
		CASING ONLY, RECEIVED Office of Oil and Gas JAN 19 2022 Wy Department of
wor	WELL BONE IS 80' OF 20"	CASING ONLY, RECEIVED Office of Oil and Gas JAN 19 2022 WV Department of Environmental Protection Prict oil and gas inspector 24 hours before permitted

Morris 3H Tyler Co., WV Conductor Only API # 47-095-02119 BY: Tyler Mizgorski DATE: 1/11/2022

CURRENT STATUS:

Elevation @ 1095' 20" L/S 94 ppf conductor @ 80' Cemented to Surface

Fresh water N/A due to only conductor spud Coal Show N/A due to only conductor spud Salt Water N/A due to only conductor spud

- 1) Notify Inspector Derrick Haught 304-206-7613 prior to beginning operations.
- 2) Conduct Tailgate Safety Meeting. Complete JSA's as required
- 3) Cut off cap welded onto conductor
- 4) Drop string in well to verify depth of conductor at 80'
- 5) MIRU rig. Begin P&A operations
- 6) Remove all water from conductor
- 7) RIH and set 80' C1A cement plug from 80' to surface. TOOH w/tubing
- 8) Let Cement dry for 8 hours
- 9) Top off well to surface with solid cement as needed
- 10) Set Monument above ground to WV-DEP Specifications

RECEIVED
Office of Oil and Gas

JAN 19 2022

WW-4A		
Revised	G	07

1) Date:	January 11	. 2022		
2) Operators Moms 3H	2) Operator's Well Number			
3) API Well N	o.: 47 -	095	- 0	2119

STATE OF WEST VIRGINIA DEPARTMENT OF ENVIRONMENTAL PROTECTION, OFFICE OF OIL AND GAS NOTICE OF APPLICATION TO PLUG AND ABANDON A WELL

4)	Surface Own	ner(s) to be served:	5)	(a) Coal Operator	
	(a) Name	See Attached		Name	
	Address			Address	
	(b) Name			(b) Coal Owner(s) with Decla	uration
	Address			Name Un-Declared	
	Titus			Address	
	(c) Name			Name	
	Address				
	Address			Address	
6)	Inspector	Derek Haught		(c) Coal Lessee with Declara	tion
	Address	PO Box 85		Name Un-Declared	
		Smithville, WV 26178		Address	
	Telephone	304-206-7613			
T	(1) The well (2) The	application to Plug and its and the plugging we plat (surveyor's map) s	i Abandon a Well on ork order; and howing the well locati ments is that you have re	ou should have received this Form and Form WW-4B, which sets out the parties i ion on Form WW-6 ights regarding the application which are summar	involved in the work and describes the
T	(1) The well (2) The The reason However, y Take notic accompany Protection, the Applies	application to Plug and its and the plugging we plat (surveyor's map) a ryou received these docur you are not required to take that under Chapter 22-6 ying documents for a perm	i Abandon a Well on ork order; and howing the well location tents is that you have re- any action at all of the West Virginia Cou it to plug and abandon a if the location described of cen mailed by registerer	Form WW-4B, which sots out the parties into on Form WW-6 aghts regarding the application which are summared to the undersigned well operator proposes to file twell with the Chief of the Office of Oil and Gas, on the attached Application and depicted on the add or certified mail or delivered by hand to the p	or has filed this Notice and Application and West Virginia Department of Environmental thacked Form WW-6 Copies of this Notice,
T	(1) The well (2) The The reason However, y Take notic accompany Protection, the Applies	application to Plug and its and the plugging we plat (surveyor's map) so you received these docur ou are not required to take that under Chapter 22-6 ying documents for a permit with respect to the well a attorn, and the plat have be	i Abandon a Well on ork order; and howing the well location tents is that you have re- any action at all of the West Virginia Cou it to plug and abandon a if the location described of cen mailed by registerer	Form WW-4B, which sots out the parties into on Form WW-6 aghts regarding the application which are summared to the undersigned well operator proposes to file twell with the Chief of the Office of Oil and Gas, on the attached Application and depicted on the add or certified mail or delivered by hand to the p	or has filed this Notice and Application and West Virginia Department of Environmental thacked Form WW-6 Copies of this Notice,
	(1) The well (2) The The reason However, y Take notic accompany Protection, the Applic certain circ	application to Plug and its and the plugging we plat (surveyor's map) so you received these docur you are not required to take that under Chapter 22-6 ying documents for a permit with respect to the well a ation, and the plat have becomstances) on or before the	i Abandon a Well on ork order; and howing the well location ments is that you have re- rany action at all of the West Virginia Co- at to plug and abandon a title location described of een mailed by registered ic day of mailing or deliver	Form WW-4B, which sots out the parties into on Form WW-6 aghts regarding the application which are summared to the undersigned well operator proposes to file twell with the Chief of the Office of Oil and Gas, on the attached Application and depicted on the add or certified mail or delivered by hand to the p	or has filed this Notice and Application and West Virginia Department of Environmental thacked Form WW-6 Copies of this Notice,
	(1) The well (2) The The reason However, y Take notic accompany Protection, the Applic certain circ	application to Plug and its and the plugging wight (surveyor's map) at you received these document on are not required to take that under Chapter 22-6 ying documents for a permit with respect to the well a ation, and the plat have becomstances) on or before the plat have becomstances.	i Abandon a Well on ork order; and howing the well location ments is that you have re- rany action at all of the West Virginia Co- at to plug and abandon a title location described of een mailed by registered ic day of mailing or deliver	Form WW-4B, which sets out the parties of ion on Form WW-6 ghts regarding the application which are summared, the undersigned well operator proposes to file well with the Chief of the Office of Oil and Gas, on the attached Application and depicted on the add or certified mail or delivered by hand to the party to the Chief	or has filed this Notice and Application and West Virginia Department of Environmental thacked Form WW-6 Copies of this Notice,
mmc R	(1) The well (2) The The reason However, y Take notic accompany Protection, the Applic certain circ	application to Plug and its and the plugging we plat (surveyor's map) a you received these docur you are not required to take that under Chapter 22-6 ying documents for a perm with respect to the well a atton, and the plat have becomstances) on or before the youngle of the public punty Public punty	i Abandon a Well on ork order; and howing the well location nents is that you have re- e any action at all of the West Virginia Co- in to plug and abandon a title location described of een mailed by registered the day of mailing or delivi- Well Operator	Form WW-4B, which sets out the parties of ion on Form WW-6 ghts regarding the application which are summared, the undersigned well operator proposes to file well with the Chief of the Office of Oil and Gas, on the attached Application and depicted on the add or certified mail or delivered by hand to the party to the Chief	involved in the work and describes the rized in the instructions on the reverses side or has filed this Notice and Application and West Virginia Department of Environmental stached Form WW-6. Copies of this Notice, erson(s) named above (or by publication in
mmc R	(1) The well (2) The The reason However, y Take notic accompany Protection, the Applic certain circ	application to Plug and its and the plugging wa plat (surveyor's map) a course of these documents are not required to take that under Chapter 22-6 ring documents for a permit with respect to the well a amon, and the plat have becomstances) on or before it county public pounty es March 9, 2024	i Abandon a Well on ork order; and howing the well location at all of the West Virginia Cout to plug and abandon at the location described a cen mailed by registered and of mailing or delivity. Well Operator By:	Form WW-4B, which sets out the parties of ion on Form WW-6 ghts regarding the application which are summared, the undersigned well operator proposes to file well with the Chief of the Office of Oil and Gas, on the attached Application and depicted on the add or certified mail or delivered by hand to the parties of the Chief EOT Production Company Ein Spine Manager - Subsurface Permitting 400 Woodcliff Drive	or has filed this Notice and Application and West Virginia Department of Environmental trached Form WW-6 Copies of this Notice, erson(s) named above (or by publication in
mmc R	(1) The well (2) The The reason However, y Take notic accompany Protection, the Applic certain circ nwealth of Penns ebecca Shrum, Beaver Commission expire	application to Plug and its and the plugging was plat (surveyor's map) so you received these document are not required to take that under Chapter 22-6 ying documents for a permit with respect to the well a action, and the plat have becomes an experiment of the plat have becomes a permit with respect to the well a action, and the plat have becomes and the plat have becomes an experimental plat have becomes a proposed to the plat have becomes a plat of the plat have been plat of the	i Abandon a Well on ork order; and howing the well location at all of the West Virginia Court to plug and abandon a rithe location described a cen mailed by registered the day of mailing or delivities. Well Operator By: Its: Address	Form WW-4B, which sets out the parties of ion on Form WW-6 ights regarding the application which are summared, the understgned well operator proposes to file well with the Chief of the Office of Oil and Gas, on the attached Application and depicted on the add or certified mail or delivered by hand to the parties to the Chief EOT Production Company Erin Spine Manager - Subsurface Permitting 400 Woodcliff Drive Canonsburg PA 15317	or has filed this Notice and Application and West Virginia Department of Environmental trached Form WW-6 Copies of this Notice, erison(s) named above (or by publication in
nmo R	(1) The well (2) The The reason However, y Take notic accompany Protection, the Applic certain circ nwealth of Penns ebecca Shrum, Beaver Commission expire	application to Plug and its and the plugging wa plat (surveyor's map) a course of these documents are not required to take that under Chapter 22-6 ring documents for a permit with respect to the well a amon, and the plat have becomstances) on or before it county public pounty es March 9, 2024	i Abandon a Well on ork order; and howing the well location ents is that you have reany action at all of the West Virginia Control to plug and abandon at the location described ocen mailed by registered and of mailing or delivity. Well Operator By: Its:	Form WW-4B, which sets out the parties of ion on Form WW-6 ghts regarding the application which are summared, the undersigned well operator proposes to file well with the Chief of the Office of Oil and Gas, on the attached Application and depicted on the add or certified mail or delivered by hand to the parties of the Chief EOT Production Company Ein Spine Manager - Subsurface Permitting 400 Woodcliff Drive	or has filed this Notice and Application and West Virginia Department of Environmental trached Form WW-6 Copies of this Notice, erson(s) named above (or by publication in

Oil and Gas Privacy Notice

The Office of Oil and Gas processes your personal information, such as name, address and phone number, as a part of our regulatory duties. Your personal information may be disclosed to other State agencies or third parties in the normal course of business or as needed to comply with statutory or regulatory requirements, including Freedom of Information Act requests. Our office will appropriately secure your personal information. If you have any questions about our use of your personal information, please contact DEP's Chief Privacy Officer at deprivacyoffier www.gov.

Morris Pad WW-4A Attachment

Pad:

Joyce Kay Morris 1220 PROCTOR CREEK RD PROCTOR, WV 26055

J.C.W. Inc. 525 S THIRD AVE PADEN CITY, WV 26159

Access:

Thomas William Est. 411 THOMAS LN NEW MARTINSVILL, WV 26155

Thomas R. Anthony 106 E MONROE ST PADEN CITY, WV 26159

Witschey Realty Inc. 155 NORTH ST NEW MARTINSVILL, WV 26155

J.C.W. Inc. 525 S THIRD AVE PADEN CITY, WV 26159

Joyce Kay Morris 1220 PROCTOR CREEK RD PROCTOR, WV 26055

Coal Owner/Lessee:

Un-Declared

RECEIVED
Office of Oil and Gas

JAN 19 2022






20.


ш

En P

_

164







RECEIVED Office of Oil and Gas

JAN 1 9 2022

SURFACE OWNER WAIVER

Operator's Well Number

		• _	\sim	1 1
RЛ	∩rr	ıc		-
IVI	orr	13	J	

INSTRUCTIONS TO SURFACE OWNERS NAMED ON PAGE WW4-A

The well operator named on page WW-4A is applying for a permit from the State to plug and abandon a well. (Note: If the surface tract is owned by more than three persons, then these materials were served on you because your name appeared on the Sheriff's tax ticket on the land or because you actually occupy the surface tract. In either case, you may be the only owner who will actually receive these materials.) See Chapter 22 of the West Virginia Code. Well work permits are valid for 24 months. If you do not own any interest in the surface tract, please forward these materials to the true owner immediately if you know who it is. Also, please notify the well operator and the Office of Oil and Gas.

NOTE: YOU ARE NOT REQUIRED TO FILE ANY COMMENT.
WHERE TO FILE COMMENTS AND OBTAIN ADDITIONAL INFORMATION:

Chief, Office of Oil and Gas
Department of Environmental Protection
601 57th St. SE
Charleston, WV 25304
(304) 926-0450

Time Limits and methods for filing comments. The law requires these materials to be served on or before the date the operator files his Application. You have FIVE (5) DAYS after the filing date to file your comments. Comments must be filed in person or received in the mail by the Chief's office by the time stated above. You may call the Chief's office to be sure of the date. Check with your postmaster to ensure adequate delivery time or to arrange special expedited handling. If you have been contacted by the well operator and you have signed a "voluntary statement of no objection" to the planned work described in these materials, then the permit may be issued at any time.

Comments must be in writing. Your comments must include your name, address and telephone number, the well operator's name and well number and the approximate location of the proposed well site including district and county from the application. You may add other documents, such as sketches, maps or photographs to support your comments.

The Chief has the power to deny or condition a well work permit based on comments on the formula gas grounds:

1) The proposed well work will constitute a hazard to the safety of persons.

JAN 19 2022

- 2) The soil erosion and sediment control plan is not adequate or effective;
- 3) Damage would occur to publicly owned lands or resources;
- 4) The proposed well work fails to protect fresh water sources or supplies;

WV Department of Environmental Protection

5) The applicant has committed a substantial violation of a previous permit or a substantial violation of one or more of the rules promulgated under Chapter 22, and has failed to abate or seek review of the violation...".

If you want a copy of the permit as it is issued or a copy of the order denying the permit, you should request a copy from the Chief.

VOLUNTARY STATEMENT OF NO OBJECTION

I hereby state that I have read the instructions to surface owners and that I have received copies of a Notice and Application For A Permit To Plug And Abandon on Forms WW-4A and WW-4B, and a survey plat.

I further state that I hobjection to a permit being issue FOR EXECUTION BY A NATUETC.	ed on those materials.	planned worl	k described in these materials, and I have no FOR EXECUTION BY A CORPORATION,
	Date	Name _	
Signature		By _	
		Its	Date
			04/20/2022

Signature

01/28/2022

Topo Quad: Porters Falls 7.5' 1" = 2000' Scale: Tyler November 11, 2021 County: Date: Ellsworth 69-54-00-08 District: Project No: Topo 47-095-02119 Morris 3H HARTMAN HILL Mount Hope Cem D 47-095-02119 Morris 3H Martinsville Ridge NAD 27, North Zone N:397,076.98 E:1,618,381.16 LAMBLICK RUN WGS 84 LAT:39.582389 LONG:-80.853838 ELEV:1,092.61' SURVEYING AND MAPPING SERVICES PERFORMED BY: PREPARED FOR: ALLEGHENY SURVEYS, INC. **EQT Production Company** 1-800-482-8606 400 Woodcliff Drive 237 Birch River Road Canonsburg, PA 15317 01/28/2022 Birch River, WV 26610

PH: (304) 649-8606 FAX: (304) 649-8608 WW-9 (5/16)

API Number 47 - 09	5 _ 02119
APT Number 47	
Operator's Well No.	Morris 3H

STATE OF WEST VIRGINIA DEPARTMENT OF ENVIRONMENTAL PROTECTION OFFICE OF OIL AND GAS FLUIDS/ CUTTINGS DISPOSAL & RECLAMATION PLAN

TOURS OF THE PROPERTY OF THE P	
Operator Name EQT Production Company OP Code 306686	
Watershed (HUC 10) Fishing Creek (0503020102) Quadrangle Porters Falls 7.5	
Do you anticipate using more than 5,000 bbls of water to complete the proposed well work? Yes No V	
Will a pit be used? Yes No 🗸	
If so, please describe anticipated pit waste: Will a synthetic liner be used in the pit? Yes No If so, what ml.?	
Will a synthetic liner be used in the pit? Yes No If so, what ml.?	
Proposed Disposal Method For Treated Pit Wastes:	
Land Application (if selected provide a completed form WW-9-GPP)	
Underground Injection (UIC Permit Number) Reuse (at API Number)	
Off Site Disposal (Supply form WW-9 for disposal location)	
Other (Explain	
Will closed loop systembe used? If so, describe:	
Drilling medium anticipated for this well (vertical and horizontal)? Air, freshwater, oil based, etc.	
-If oil based, what type? Synthetic, petroleum, etc	
Additives to be used in drilling medium?	
Drill cuttings disposal method? Leave in pit, landfill, removed offsite, etc.	
-If left in pit and plan to solidify what medium will be used? (cement, lime, sawdust)	
-Landfill or offsite name/permit number?	Gas
Permittee shall provide written notice to the Office of Oil and Cas of any load of drill cuttings or associated waste rejected at any AN 19 202 West Virginia solid waste facility. The notice shall be provided within 24 hours of rejection and the permittee shall also disclose where it was properly disposed. WW Department Protestance of the CINISPAL WATER POLLUTION. PERMIT issued.	20
Environmental Prote	of
I certify that I understand and agree to the terms and conditions of the GENERAL WATER POLLUTION PERMIT issued on April 1, 2016, by the Office of Oil and Gas of the West Virginia Department of Environmental Protection. I understand that the provisions of the permit are enforceable by law. Violations of any term or condition of the general permit and/or other applicable law or regulation can lead to enforcement action. I certify under penalty of law that I have personally examined and am familiar with the information submitted on this application form and all attachments thereto and that, based on my inquiry of those individuals immediately responsible for obtaining the information. I believe that the information is true, accurate, and complete. I am aware that there are significant penalties for submitting false information, including the possibility of fine or imprisonment.	•uo
Company Official Signature	
Company Official (Typed Name) Erin Spine	
Company Official Title Manager - Subsurface Permitting	
Subscribed and swom before me this // day of Jillusy . 20 ZZ	
Commonwealth of Pennsylvania - Notary Se	al
Notary Public Beaver County My commission expires Worch 9,2074 My commission number 1267706 Member, Pennsylvania Association of Notarie	

	tment: Acres Disturbed 1:		on
Lime 3	Tons/acre or to corre	ct to pH 6.5	
Fertilizer type (10	0-20-20) or equivalent		
Fertilizer amount_1	1/3 ton	lbs/acre	
Mulch_2		Tons/acre	
		Seed Mixtures	
Т	emporary	Perm	anent
Seed Type	lbs/acre	Seed Type	lbs/acre
Red Fescue	40	Red Fescue	15
Aslike Clover	5	Aslike Clover	5
Annual Rye	15		
Maps(s) of road, location, p provided). If water from the (L, W), and area in acres, of	e pit will be land applied, pr f the land application area.	nd application (unless engineered plans incl rovide water volume, include dimensions (I	uding this info have been , W, D) of the pit, and dir
Attach: Maps(s) of road, location, p provided). If water from the (L, W), and area in acres, of	e pit will be land applied, pr f the land application area.	rovide water volume, include dimensions (I	uding this info have been , W, D) of the pit, and dir
Maps(s) of road, location, p provided). If water from the (L, W), and area in acres, or	e pit will be land applied, pr f the land application area.	rovide water volume, include dimensions (I	uding this info have been , W, D) of the pit, and dir
Maps(s) of road, location, p provided). If water from the (L, W), and area in acres, of Photocopied section of invo	e pit will be land applied, pr f the land application area.	rovide water volume, include dimensions (I	uding this info have been , W, D) of the pit, and dir
Maps(s) of road, location, p provided). If water from the (L, W), and area in acres, of Photocopied section of involved plan Approved by:	e pit will be land applied, pr f the land application area.	rovide water volume, include dimensions (I	, W, D) of the pit, and dir
Maps(s) of road, location, p provided). If water from the (L, W), and area in acres, of Photocopied section of involved plan Approved by:	e pit will be land applied, pr f the land application area.	rovide water volume, include dimensions (I	, W, D) of the pit, and dir
Maps(s) of road, location, p provided). If water from the (L, W), and area in acres, of Photocopied section of involved plan Approved by:	e pit will be land applied, pr f the land application area.	rovide water volume, include dimensions (I	Office.
Maps(s) of road, location, p provided). If water from the (L, W), and area in acres, of Photocopied section of involved plan Approved by:	e pit will be land applied, pr f the land application area.	rovide water volume, include dimensions (I	, W, D) of the pit, and dir
Maps(s) of road, location, p provided). If water from the (L, W), and area in acres, of Photocopied section of involved plan Approved by:	e pit will be land applied, pr f the land application area.	rovide water volume, include dimensions (I	Office.
Maps(s) of road, location, p provided). If water from the (L, W), and area in acres, of Photocopied section of involved plan Approved by:	e pit will be land applied, pr f the land application area.	rovide water volume, include dimensions (I	Office.
Maps(s) of road, location, p provided). If water from the (L, W), and area in acres, of Photocopied section of involved plan Approved by:	e pit will be land applied, pr f the land application area.	rovide water volume, include dimensions (I	Office.

EQT Production Water plan Offsite disposals

Waste Management - Meadowfill Landfill

Rt. 2, Box 68 Dawson Drive Bridgeport, WV 26330 304-326-6027 Permit #SWF-1032-98 Approval #100785WV

Waste Management - Northwestern Landfill

512 E. Dry Road Parkersburg, WV 26104 304-428-0602 Permit #SWF-1025 WV-0109400 Approval #100833WV

RECEIVED
Office of Oil and Gas

JAN 19 2022



West Virginia Department of Environmental Protection Office of Oil and Gas WELL LOCATION FORM: GPS

API: 47-095-02119 WELL NO.: Morris 3H
FARM NAME: Morris
RESPONSIBLE PARTY NAME: EQT Production Company
COUNTY: Tyler DISTRICT: Ellsworth
QUADRANGLE: Porters Falls 7.5'
SURFACE OWNER: Joyce Kay Morris
ROYALTY OWNER: Grassy Knob LLC
UTM GPS NORTHING: 4381418
UTM GPS EASTING: 512552 GPS ELEVATION: 333 m (1093 ft)
The Responsible Party named above has chosen to submit GPS coordinates in lieu of preparing a new well location plat for a plugging permit or assigned API number on the above well. The Office of Oil and Gas will not accept GPS coordinates that do not meet the following requirements: 1. Datum: NAD 1983, Zone: 17 North, Coordinate Units: meters, Altitude: height above mean sea level (MSL) – meters. Office of Oil and Gas Accuracy to Datum – 3.05 meters
 Accuracy to Datum – 3.05 meters Data Collection Method: JAN 1 9 2022
Survey grade GPS X : Post Processed Differential X Real-Time Differential WV Departmental Protect Mapping Grade GPS : Post Processed Differential Real-Time Differential
4. Letter size copy of the topography map showing the well location. I the undersigned, hereby certify this data is correct to the best of my knowledge and belief and shows all the information required by law and the regulations issued and prescribed by the Office of Oil and Gas.
Bu R. Show P.5. 2092 12/14/21 Signature Title Date



Site Pictures Morris 3H Morris 3H 47-095-02119



Morris Well Pad Site



Morris 1H Gas Well

Office of Oil and Gas

JAN 19 2022

WV Department of Environmental Protection

BIRCH RIVER OFFICE


237 Birch River Road Birch River, WV 26610 phone: 304-649-8606 fax: 304-649-8608 BRIDGEPORT OFFICE

172 Thompson Drive Bridgeport, WV 26330 phone: 304-848-5035 fax: 304-848-5037 CHARLESTON OFFICE

301 RHI, Boulevard - Soite 5 Charleston, WV 25309 phone, 304-756-2949 fax: 304-756-2948




Morris 2H Gas Well



Morris 5H Gas Well



Morris 3H Gas Well



Morris 7H Gas Well

1



Morris 8H Gas Well

Office of Cil and Gas

JAN 19 2022



400 Woodcliff Dr | Canonsburg, PA 15317 www.eqt.com

Via Email

January 17,2022

West Virginia Department of Environmental Protection Office of Oil and Gas Attn: Jeff McLaughlin 601 57th Street, SE Charleston, WV 25304

RE:

Application for a Permit to Plug & Abandon

Morris 3H

API 47-095-02119

Ellsworth District, Tyler County, WV

WVDEP Recipient,

Attached is EQT Production Company's application for a permit to plug and abandon for the well referenced above.

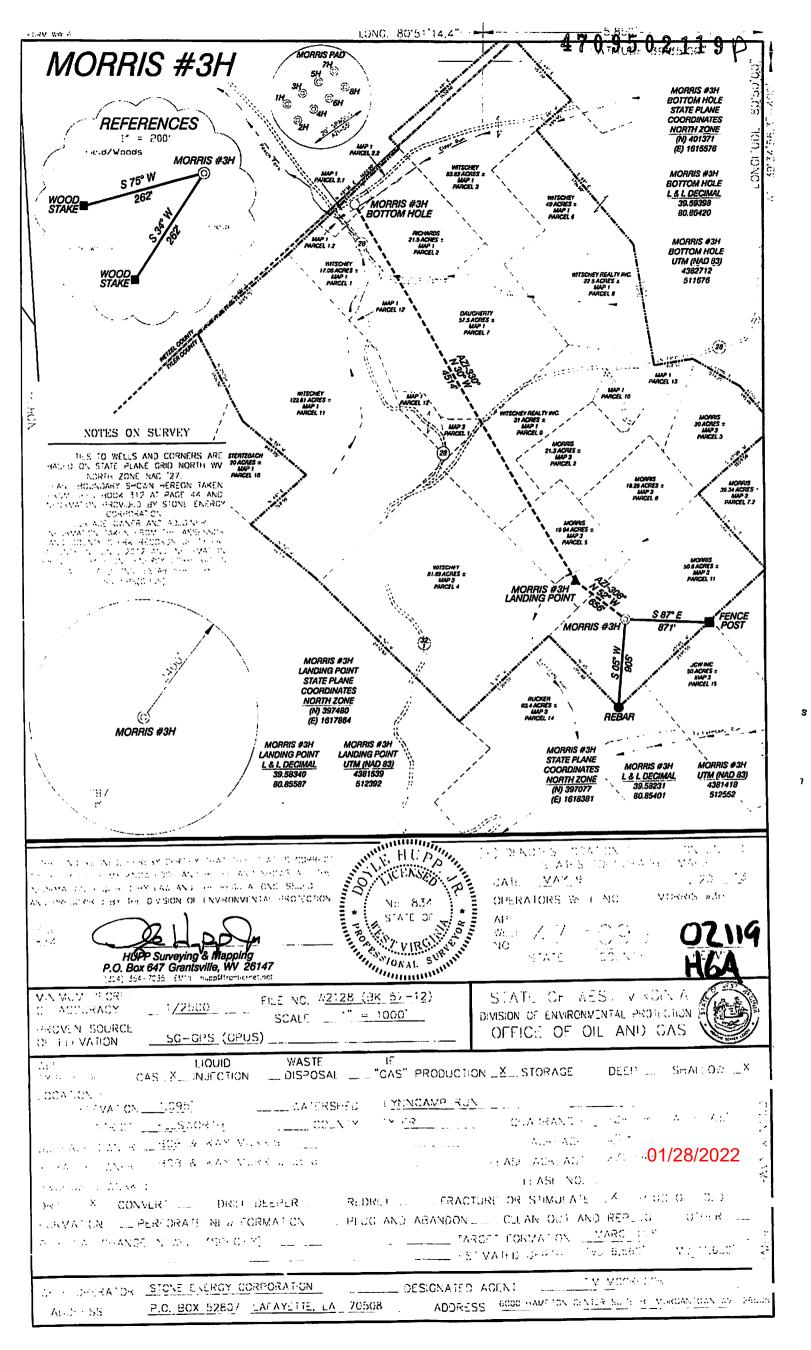
EQT Production trusts that if any portion of the submitted documentation is found to be inadequate for processing the permit, notification will be made to our land department at your earliest convenience. It is EQT Production's intent to cooperate fully to provide any additional requested documentation and clarification in a timely manner such that permitting proceeds in a predictable and logical manner.

Sincerely,

Becky Shrum
Project Specialist - Permitting
bshrum@eqt.com
724-271-7314

RECEIVED Office of Oil and Gas

JAN 19 2022





Stansberry, Wade A <wade.a.stansberry@wv.gov>

Plugging Vertical Well Work Permit (API: 47-095-02119, 02120, 02121, 02122, 02131, 02132)

1 message

Stansberry, Wade A <wade.a.stansberry@wv.gov>

Wed, Jan 26, 2022 at 2:57 PM

To: John <JZavatchan@eqt.com>, Erin Spine <espine@eqt.com>, "Shrum, Becky" <bshrum@eqt.com>, Todd <tklaner@eqt.com>, Olivia Pishioneri <opishioneri@eqt.com>, Scott Lemley <slemley@wvassessor.com>, Douglas Newlon <douglas.c.newlon@wv.gov>

I have attached a copy of the newly issued well permit numbers:

47-095-02119 - MORRIS 3H 47-095-02120 - MORRIS 5H 47-095-02121 - MORRIS 7H 47-095-02122 - MORRIS 8H 47-095-02131 - MORRIS 1H 47-095-02132 - MORRIS 2H

This will serve as your copy.

Thank you,

Wade A. Stansberry

Environmental Resource Specialist 3

West Virginia Department of Environmental Protection

Office of Oil & Gas

601 57th St. SE

Charleston, WV 25304

(304) 926-0499 ext. 41115

(304) 926-0452 fax

Wade.A.Stansberry@wv.gov

7 attachments

- 47-095-02119 Copy.pdf 1362K
- **47-095-02120 Copy.pdf** 1374K
- **47-095-02122 Copy.pdf** 1334K
- **47-095-02131 Copy.pdf** 1325K
- **47-095-02132 Copy.pdf** 1371K
- 47-095-02121 Copy.pdf
- IR-8 Blank.pdf