

west virginia department of environmental protection

Office of Oil and Gas 601 57th Street SE Charleston, WV 25304 (304) 926-0450 (304) 926-0452 fax Earl Ray Tomblin, Governor Randy C. Huffman, Cabinet Secretary www.dep.wv.gov

October 27, 2015

WELL WORK PERMIT

Horizontal 6A Well

This permit, API Well Number: 47-9502300, issued to STATOIL USA ONSHORE PROPERTIES, INC., is evidence of permission granted to perform the specified well work at the location described on the attached pages and located on the attached plat, subject to the provisions of Chapter 22 of the West Virginia Code of 1931, as amended, and all rules and regulations promulgated thereunder, and to all conditions and provisions outlined in the pages attached hereto. Notification shall be given by the operator to the Oil and Gas Inspector at least 24 hours prior to the construction of roads, locations, and/or pits for any permitted work. In addition, the well operator shall notify the same inspector 24 hours before any actual well work is commenced and prior to running and cementing casing. Spills or emergency discharges must be promptly reported by the operator to 1-800-642-3074 and to the Oil and Gas inspector.

Please be advised that form WR-35, Well Operators Report of Well Work is to be submitted to this office within 90 days completion of permitted well work, as should form WR-34 Discharge Monitoring Report within 30 days of discharge of pits, if applicable. Failure to abide by all statutory and regulatory provisions governing all duties and operations hereunder may result in suspension or revocation of this permit and, in addition, may result in civil and/or criminal penalties being imposed upon the operators.

In addition to the applicable requirements of this permit, and the statutes and rules governing oil and gas activity in WV, this permit may contain specific conditions which must be followed. Permit conditions are attached to this cover letter.

Per 35CSR-4-5.2.g this permit will expire in two (2) years from the issue date unless permitted well work is commenced. If there are any questions, please feel free to contact me at (304) 926-0499 ext. 1654.

Operator's Well No: YURIGAN 411 Farm Name: STATOIL USA ONSHORE PROPEI API Well Number: 47-9502300 Permit Type: Horizontal 6A Well Date Issued: 10/27/2015

Promoting a healthy environment.

API Number: <u>95-0230</u>0

PERMIT CONDITIONS

West Virginia Code § 22-6A-8(d) allows the Office of Oil and Gas to place specific conditions upon this permit. Permit conditions have the same effect as law. Failure to adhere to the specified permit conditions may result in enforcement action.

CONDITIONS

- 1. This proposed activity may require permit coverage from the United States Army Corps of Engineers (USACE). Through this permit, you are hereby being advised to consult with USACE regarding this proposed activity.
- 2. If the operator encounters an unanticipated void, or an anticipated void at an unanticipated depth, the operator shall notify the inspector within 24 hours. Modifications to the casing program may be necessary to comply with W. Va. Code § 22-6A-5a (12), which requires drilling to a minimum depth of thirty feet below the bottom of the void, and installing a minimum of twenty (20) feet of casing. Under no circumstance should the operator drill more than one hundred (100) feet below the bottom of the void or install less than twenty (20) feet of casing below the bottom of the void.
- 3. When compacting fills, each lift before compaction shall not be more than 12 inches in height, and the moisture content of the fill material shall be within limits as determined by the Standard Proctor Density test of the actual soils used in specific engineered fill, ASTM D698, Standard Test Method for Laboratory Compaction Characteristics of Soil Using Standard Effort, to achieve 95 % compaction of the optimum density. Each lift shall be tested for compaction, with a minimum of two tests per lift per acre of fill. All test results shall be maintained on site and available for review.
- 4. Operator shall install signage per § 22-6A-8g (6) (B) at all source water locations included in their approved water management plan within 24 hours of water management plan activation.
- 5. Oil and gas water supply wells will be registered with the Office of Oil and Gas and all such wells will be constructed and plugged in accordance with the standards of the Bureau for Public Health set forth in its Legislative rule entitled *Water Well Regulations*, 64 C.S.R. 19. Operator is to contact the Bureau of Public Health regarding permit requirements. In lieu of plugging, the operator may transfer the well to the surface owner upon agreement of the parties. All drinking water wells within fifteen hundred feet of the water supply well shall be flow tested by the operator upon request of the drinking well owner prior to operating the water supply well.
- 6. Pursuant to the requirements pertaining to the sampling of domestic water supply wells/springs the operator shall, no later than thirty (30) days after receipt of analytical data provide a written copy to the Chief and any of the users who may have requested such analyses.
- 7. If any explosion or other accident causing loss of life or serious personal injury occurs in or about a well or well work on a well, the well operator or its contractor shall give notice, stating the particulars of the explosion or accident, to the oil and gas inspector and the Chief, within 24 hours of said accident.
- 8. During the casing and cementing process, in the event cement does not return to the surface, the oil and gas inspector shall be notified within 24 hours.
- 9. The operator shall provide to the Office of Oil and Gas the dates of each of the following within 30 days of their occurrence: completion of construction of the well pad, commencement of drilling, cessation of drilling, completion of any other permitted well work, and completion of the well. Such notice shall be provided by sending an email to DEPOOGNotify@wv.gov.



west virginia department of environmental protection

Office of Oil and Gas 601 57th Street Charleston, WV 25304 (304) 926-0450 fax (304) 926-0452 Earl Ray Tomblin, Governor Randy C. Huffman, Cabinet Secretary www.dep.wv.gov

ORDER ISSUED UNDER WEST VIRGINIA CODE, CHAPTER 22, ARTICLE 6A

TO: Statoil USA Onshore Properties, Inc. 2107 City West Boulevard, Suite 800 Houston TX, 77042 DATE: September 25, 2015 ORDER NO.: 2015-W-11

INTRODUCTION

This Order (hereinafter "Order") is issued by the Office of Oil and Gas (hereinafter "OOG"), by and through its Chief, pursuant to the authority of W. Va. Code §§ 22-1-1, 22-6-1 and 22-6A-1 *et seq.* to Statoil USA Onshore Properties, Inc. (hereinafter "Statoil" or "Operator"), collectively the "Parties."

FINDINGS OF THE CHIEF

In support of this Order, the Chief hereby finds the following:

- 1. OOG, an office within the West Virginia Department of Environmental Protection, is the agency with the duty and authority to execute and enforce W. Va. Code §22-6-1 and §22-6A-1 *et seq.*, and the rules and regulations promulgated thereunder.
- Statoil is a "person" as defined by W. Va. Code §22-6-1(n), with a corporate address as 2107 City West Boulevard, Suite 800, Houston, Texas.
- On July 31, 2015, August 3, 2015 and August 5, 2015 Statoil submitted well work permit applications identified as API#s 47-095-02299, 47-095-02300, 47-095-02301, 47-095-02302 and 47-095-02303. The five proposed wells are to be located on the Yurigan Pad in Ellsworth District of Tyler County, West Virginia.
- On July 31, 2015, Statoil requested a waiver for Wetland #1 as outlined in Attachment 1, from well location restriction requirements in W. Va. Code §22-6A-12(b) for well work permit applications identified as 47-095-02299, 47-095-02300, 47-095-02301, 47-095-02302 and 47-095-02303.

CONCLUSIONS OF LAW

- 1. West Virginia Code §22-1-6(d) requires, in part, that "[i]n addition to other powers, duties and responsibilities granted and assigned to the secretary by this chapter, the secretary is authorized and empowered to...(3) Enter private lands to make surveys and inspections for environmental protection purposes; to investigate for violations of statutes or rules which the Office of Oil and Gas is charged with enforcing; to serve and execute warrants and processes; to make arrests; issue orders, which for the purposes of this chapter include consent agreements; and to otherwise enforce the statutes or rules which the Office of Oil and Gas is charged with enforcing."
- 2. West Virginia Code §22-6A-2(a)(6) requires, in part, that "Concomitant with the broad powers to condition the issuance of well work permits, the secretary should also have broad authority to waive certain minimum requirements of this article when, in his or her discretion, such waiver is appropriate: *Provided*, That the secretary shall submit a written report of the number of waivers granted to the Legislature commencing January 1, 2013, and each year thereafter."
- 3. West Virginia Code §22-6A-12(b) requires, in part, that "[n]o well pad may be prepared or well drilled within one hundred feet measured horizontally from any perennial stream, natural or artificial lake, pond or reservoir, or a wetland, or within three hundred feet of a naturally reproducing trout stream. No well pad may be located within one thousand feet of a surface or ground water intake of a public water supply. The distance from the public water supply as identified by the Office of Oil and Gas shall be measured as follows: (1) For a surface water intake on a lake or reservoir, the distance shall be measured from the boundary of the lake or reservoir. (2) For a surface water intake on a flowing stream, the distance shall be measured from a semicircular radius extending upstream of the surface water intake. (3) For a groundwater source, the distance shall be measured from the wellhead or spring. The Office of Oil and Gas may, in its discretion, waive these distance restrictions upon submission of a plan identifying sufficient measures, facilities or practices to be employed during well site construction, drilling and operations to protect the waters of the state. A waiver, if granted, shall impose any permit conditions as the secretary considers necessary."

<u>ORDER</u>

West Virginia Code §22-6A-12(b) requires, in part, that "[n]o well pad may be prepared or well drilled within one hundred feet measured horizontally from any perennial stream, natural or artificial lake, pond or reservoir, or a wetland. The Office of Oil and Gas grants the request for a waiver for Wetland #1 from well location restriction requirements in W. Va. Code §22-6A-12(b) for well work permit applications identified as API#s 47-095-02299, 47-095-02300, 47-095-02301, 47-095-02302 and 47-095-02303. The Office of Oil and Gas hereby **ORDERS** that Statoil shall meet the following site construction and operational requirements for the Yurigan well pad:

- a. A berm shall be constructed around the perimeter of the pad to contain any potential spills and storm water runoff. Berm is to be at least eighteen inches (18") in height;
- b. Filter/silt socks and shall be installed on all slopes and down gradient locations of the pad and topsoil pile areas as erosion and sediment controlling BMPs;
- c. Wetland #1 shall have a 32" compost filter sock backed by super silt fence installed adjacent to the wetland;
- d. Disturbed areas not used for operations shall be seeded and mulched per the seeding tables in the WVDEP-OOG Erosion and Sediment Control Manual;
- e. Drill cuttings and associated drilling mud shall be disposed of in a permitted landfill;
- f. Waste generated by the flowback treatment systems shall be sent to offsite disposal at a permitted landfill;
- g. Weekly site inspections shall be conducted to monitor and maintain the integrity of the BMP storm water controls;
- h. Weekly storm water and spill prevention inspections shall be conducted focusing on storm water and spill prevention BMPs and maintenance of these BMPs;
- i. Inspections of the storm water and spill prevention measures shall be conducted after any major storm event defined as a half inch $(\frac{1}{2})$ rain within any twenty-four (24) hour period;
- j. Pad inspections shall be conducted no less than once a week to identify and mitigate potential deficiencies;
- k. All records from inspections shall be maintained on site for the life of the project and be available upon request.

Thus ORDERED, the 25th day of September, 2015.

IN THE NAME OF THE STATE OF WEST VIRGINIA:

OFFICE OF OIL AND GAS DEPARTMENT OF ENVIRONMENTAL PROTECTION STATE OF WEST VIRGINIA

By: AMES A. MARTIN, CHIEF

Order No. 2015-W-11 10/30/2015

API NO. 4709502300

WW-6B (10/14)

OPERATOR WELL NO. 4H Well Pad Name: Yurigan

STATE OF WEST VIRGINIA DEPARTMENT OF ENVIRONMENTAL PROTECTION, OFFICE OF OIL AND GAS WELL WORK PERMIT APPLICATION

1) Well Opera	tor: Statoil	USA Ons	hore Prope	494505083	Tyler	Ellsworth	Shirley - Sec. 3
.,	1221			Operator ID	County	District	Quadrangle
2) Operator's	Well Numbe	r: 4H		Well P	ad Name: Yu	ırigan	-
3) Farm Name	/Surface Ow	ner: Yurigan	n Farm/Joseph Yur	igan, Jr. Public Ro	ad Access:	CR 34	
4) Elevation, c	current grour	nd: 1260) Ele	evation, propose	d post-constru	uction: 1244	
5) Well Type	(a) Gas	Х	Oil	Un	derground Sto	orage	_
	Other	1260					
	(b)If Gas	Shallow	X	Deep			Michael Dop 7/17/15
		Horizont	al X				7/17/15
6) Existing Pa	d: Yes or No	No			_		
· · · · · · · · · · · · · · · · · · ·	arget Forma Formation To			ipated Thickness 524 psi	s and Associat	ted Pressure(s)	:
8) Proposed T	otal Vertical	Depth: 6	937' TVD				
9) Formation				6			
10) Proposed	Total Measu	red Depth:	12673'				
11) Proposed	Horizontal L	eg Length:	5035'				
12) Approxim	ate Fresh W	ater Strata	Depths:	313' TVD			
13) Method to	Determine	Fresh Wate	r Depths:	1980 study "Freshw	ater & Saline Gr	oundwater Study	of WV" by James Foste
14) Approxim			1.2.1.2.1.2.1.1.1.1.1.1.1.1.1.1.1.1.1.1				
15) Approxim	nate Coal Sea	am Depths:	438'				
16) Approxim	nate Depth to	Possible V	/oid (coal m	ine, karst, other)	: NA		
17) Does Prop directly overly				ms Yes	DEC	NED Gas	
(a) If Yes, p	rovide Mine	Info: Nat	me:		Office of C	Dil and Gas	
		Dep	pth:		ALIC	0 3 2015	
		Sea	um:				
		Ow	/ner:		WV De	partment of	ion
					Environme	ental Protect	

API NO. 070 5 0 2 3 0 0 OPERATOR WELL NO. 4H

Well Pad Name: Yurigan

WW-6B (10/14)

18)

CASING AND TUBING PROGRAM

ТҮРЕ	Size (in)	<u>New</u> or Used	Grade	<u>Weight per ft.</u> (lb/ft)	FOOTAGE: For Drilling (ft)	INTERVALS: Left in Well (ft)	<u>CEMENT:</u> <u>Fill-up</u> (Cu. Ft.)/CTS
Conductor	20"	New	H-40	94#	100'	100'	Cement to Surface-150 cuft
Fresh Water	13.375"	New	J-55	54.4#	373'	373'	Cement to surface-339 cuft
Coal	NA						
Intermediate	9.625"	New	J-55	36#	2641'	2641'	Cement to surface-1063 cuft
Production	5.5"	New	P-110	20#	12673'	12673'	Cement to 1641'- 2814 cuft
Tubing	2.375"	New	L-80	4.7#			
Liners	NA						

TYPE	Size (in)	<u>Wellbore</u> Diameter (in)	<u>Wall</u> <u>Thickness</u> <u>(in)</u>	Burst Pressure (psi)	<u>Max.</u> <u>Associated</u> <u>Surface</u> Pressure (psi)	<u>Cement</u> <u>Type</u>	<u>Cement</u> <u>Yield</u> (cu. ft./k)
Conductor	20"	26"	.438"	1530 psi		Class A	1.3 cuft/sk
Fresh Water	13.375"	17.5"	.380"	2730 psi	234	Class A	2.31 cuft/sk
Coal	NA						
Intermediate	9.625"	12.25"	.352"	3520 psi	2016	Class A	2.31 cuft/sk
Production	5.5"	8.5"	.361	12640 psi	10000	Class A	1.29 cuft/sk
Tubing	2.375"	5.5"	.19"	11200 psi	3813		
Liners	NA						

PACKERS

Kind:	HES Versa-Set Retrievable Packer	Office of Oil and Gas
Sizes:	2.375" x 5.5"	AUG 0 8 2015
Depths Set:	6500'	WV Department of Environmental Protection
		Environmental Plotents

Page 2 of 3 10/30/2015

MAG 7/17/15

19) Describe proposed well work, including the drilling and plugging back of any pilot hole:

See Attached

20) Describe fracturing/stimulating methods in detail, including anticipated max pressure and max rate:

Well will be hydraulically fracture stimulated via the plug-n-perf method with +/- 35 stages per well. Each fracturing treatment will utilize approximately 390,000 lbs of sand and 7,500 bbls of fresh water. The fracturing rate will range between 75 and 100 bpm at a pressure lower than a maximum pressure of 10.000 psi.

21) Total Area to be disturbed, including roads, stockpile area, pits, etc., (acres): 12.

22) Area to be disturbed for well pad only, less access road (acres): 3.58 acres

23) Describe centralizer placement for each casing string:

See Attached

24) Describe all cement additives associated with each cement type:

See Attached

RECEIVED Office of Oil and Gas

25) Proposed borehole conditioning procedures:

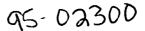
See Attached

AUG 0 3 2015

WV Department of Environmental Protection

*Note: Attach additional sheets as needed.





WW-6B – Yurigan 4H

19) Describe proposed well work, including the drilling and plugging back of any pilot hole:

20" conductor will be pre-set prior to start of operations and cemented in place to surface at approximately **100ft**. A 17 ½" surface hole will be drilled with fresh water to approximately **330'md/tvd**. 13 3/8" surface casing will be installed and cemented to surface in order to isolate fresh water zones and provide a competent shoe for well control while drilling deeper horizons. A 12 ½" intermediate hole section will be drilled with 5% KCL Polymer (WBM) and a conventional mud motor to approximately **2317'md/tvd** through the base of the Big Injun formation. 9 5/8" Intermediate casing will be installed and cemented to surface in order to isolate the Red Beds and Big Injun formation from lower hydrocarbon bearing zones while providing a competent shoe for well control. An 8 ½" vertical hole section will be to planned kick-off point using Synthetic Based Mud (SBM) and a conventional mud motor. The wellbore will be deviated from vertical and landed horizontally in the Marcellus Target horizon, and extended laterally to total depth of **15129'md/ 6,917'vd** using SBM and conventional mud motors. A 5 ½" production casing will be installed and cemented so estimated top of cement is at least 300ft inside the previous casing shoe. The Drilling Rig will then be released to the next well.

23) Describe centralizer placement for each casing string:

- Surface 1 centralizer w/ stop collar 10 ft above float shoe. One Single Bow every joint to 100ft below surface.
- Intermediate 1 centralizer w/ stop collar 10 ft above float shoe. 1 centralizer w/ stop collar 10 ft above float collar. 1 centralizer every joint for the first 15 joints. One centralizer every 3 jnts to 100ft below surface.
- Production 1 centralizer w/ stop collar 10ft above shoe. 1 centralizer 10ft above float collar. 1 centralizer every joint (floating) until KOP. 1 centralizer every 3 joints (floating) until 200ft inside intermediate shoe. 1 centralizer 50ft below mandrel hanger.

24) Describe all cement additives associated with each cement type:

Surface - Class A + 3% CaCl2

Intermediate - Class A + 3% CaCl2

Production - Class A cmt, 10% bwow Dispersent, 0.6% bwoc Fluid Loss, 0.4% bwoc Retarder, 0.1% bwoc Free water control agent, 0.25% bwoc Defoamer, 0.1% bwoc Fluid Loss, 6.32 gal/sk Fresh Water.

25) Proposed borehole conditioning procedures:

- Surface Drilled with fresh water to section total depth. Prior to tripping, hole will circulated clean of cuttings and back-reamed if necessary.
- Intermediate Drilled with air/mist and to TD and filled with 5% KCL Polymer Water Based Mud (WBM) at section total depth. At section total depth, pump 40bbl viscous pill and circulate hole clean.

MOG 7/17/19

19) Describe proposed well work, including the drilling and plugging back of any pilot hole:

20" conductor will be pre-set prior to start of operations and cemented in place to surface at approximately 100ft. A 17 ½" surface hole will be drilled with fresh water to approximately 330'md/tvd. 13 3/8" surface casing will be installed and cemented to surface in order to isolate fresh water zones and provide a competent shoe for well control while drilling deeper horizons. A 12 ½" intermediate hole section will be drilled with 5% KCL Polymer (WBM) and a conventional mud motor to approximately 2317'md/tvd through the base of the Big Injun formation. 9 5/8" Intermediate casing will be installed and cemented to surface in order to isolate the Red Beds and Big Injun formation from lower hydrocarbon bearing zones while providing a competent shoe for well control. An 8 ½" vertical hole section will be to planned kick-off point using Synthetic Based Mud (SBM) and a conventional mud motor. The wellbore will be deviated from vertical and landed horizontally in the Marcellus Target horizon, and extended laterally to total depth of **12673'md/ 6,937'vd** using SBM and conventional mud motors. A 5 ½" production casing will be installed and cemented so estimated top of cement is at least 300ft inside the previous casing shoe. The Drilling Rig will then be released to the next well.

23) Describe centralizer placement for each casing string:

- Surface 1 centralizer w/ stop collar 10 ft above float shoe. One Single Bow every joint to 100ft below surface.
- Intermediate 1 centralizer w/ stop collar 10 ft above float shoe. 1 centralizer w/ stop collar 10 ft above float collar. 1 centralizer every joint for the first 15 joints. One centralizer every 3 jnts to 100ft below surface.
- Production 1 centralizer w/ stop collar 10ft above shoe. 1 centralizer 10ft above float collar. 1 centralizer every joint (floating) until KOP. 1 centralizer every 3 joints (floating) until 200ft inside intermediate shoe. 1 centralizer 50ft below mandrel hanger.

24) Describe all cement additives associated with each cement type:

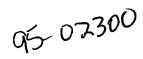
Surface - Class A + 3% CaCl2

- Intermediate Class A cmt, 0.05% Retarder, 0.25% Defoamer, 1% Accelerator, 0.25% Dispersant, 0.65% Retarder, 9.10 gal/sk Fresh Water.
- Production Class A cmt, 10% bwow Dispersent, 0.6% bwoc Fluid Loss, 0.4% bwoc Retarder 0.1% bwoc Free water control agent, 0.25% bwoc Defoamer, 0.1% bwoc Fluid Loss, 6.32 gal/sk Fresh Water.

AUG 0 3 2015

25) Proposed borehole conditioning procedures:

- WV Department of Surface – Drilled with fresh water to section total depth. Prior to tripping, hole will circulated tection clean of cuttings and back-reamed if necessary.
- Intermediate Drilled with air/mist and to TD and filled with 5% KCL Polymer Water Based Mud (WBM) at section total depth. At section total depth, pump 40bbl viscous pill and circulate hole clean.



Production - Drilled with 12.0-12.5 ppg Synthetic Based Mud (SBM) to section total depth. At section total depth pump 2-3 20bbl heavy weighted pill sweeps to transport excess cutting from the hole until clean. Pump rates will be maintained in excess of 600 GPM, and rotation in excess of 100 RPM to assist cuttings transport. A 60 bbl tuned weighted spacer will be pumped ahead of the cement to assist in mud cake removal and water wett both casing and formation.

95-02300

Statoil					Ma	arcellu	s - Dri	lling	g Well Scl	hematic			
Well Name: Field Name: County: API #:	Yurigan 4 Marcellus Tyler 0					BHL: SHL:		1705232 1702736		38464.3 43595.7	TVD(ft): 6,93 TMD(ft): 12,6 Profile: Hor AFE No.: PER	73 izontal	
Formations & Csg Points	: MD	Depth, ft	SS	Form. Temp. (F)	Pore Press. (EMW)	Frac Gradient (EMW)	Planned MW		Measure Depth (It)	Program		Details	
Conductor	100	100	1,163	-	4		14		100			-	nductor
							FW			Profile:	Vertical	17-1/2	' Surface
				•		•	9.2			Bit Type: BHA:	17-1/2" PDC 9 5/8" 6/7 5.0.13 RPG		
							9.2			Mud: Surveys:	9.2 ppg Fresh Water n/a		
							-			Logging: Casing:	n/a 13,375 54.5 J-55 BTC at 37	3' MD/373' TVD	
										Centralizers:	1 centralizer w/ stop collar every joint to 100ft below		One Single Bow
		Approxit	nate Fresh	Water Strat	a~313'					Cement;	15.8 ppg Tail slurry w/ TO	C @ Surface	
										Potential Drilling	Stock Pipe, Floating, Lollin	an,	
Casing Point	373	373	890	65					373	Problems:			
Washington Coal	-	438				-	Air/Mist			FIT/LOT: 14.0 p Profile:	pg EMW Nudge and hold for anticol		itermediate
1st Salt Sand		666					mymax			Bit Type:	12-1/4" Hughes VG-35AD		
131 Juli Conte		000					1			BHA:	Powerline 1.83; 7/8 lobe; 2	2.5stg: .07rpg	
										Mud: Surveys:	- ppg Air/Mist Gyro SS, MWD - EM Pulse		
										Logging:	n/a	ND /26 (11 TMD	
										Casing/Liner: Csg Hanger:	9.625 36 J-55 BTC at 2641 Fluted Mandrel Hanger		
				•		•				Centralizers:	1 centek centralizer w/ sto centralizer w/ stop collar 1 joint for the first 15 joints. surface.	0 ft above float collar.	1 centralizer every
						+	-		TOC @ 1641	Cement:	15.8 ppg Tail slurry w/ TO	C @ Surface	
Base Big Injun		2,541								Potential			
										Drilling Problems:	Nole Cleaning, Poor RUB (onnections, Bit Preser	ration
Casing Point	2,641	2,641	-1,378	82		>18.0			2,641	FIT: 15.8 ppg EN	IW	8+1/2" F	roduction
Weir Berea Sand		2,725 2,893					Air/Mist Air/Mist			Profile:	8-3/4" Hughes VG-30ADX1		
Gordon Sand		3,115					Air/Mist			Bit Type:	8-3/4" SMITH SDi516 - Ca 6.75in 7:8 lobe 2.9 stg 1.5	kl.	E) - Vert
Warren		3,697					Air/Mist			BHA: Mud:	6.75in 4/5 lobe 7.0 stg 1.95 Air in the Vertical & 12.7 p	5 FBH (0.5 rpg, 1000 D	(FF) - C&L
Benson		5,308								Surveys:	MWD - EM Pulse w/ 30ft st		
Undiff Shales		5,350					Air/Mist			Logging: Casing/Liner:	GR 5.5 20 P110EC VAM TOP H	T at 12673 ft MD/693	RTVD
unum shales		5,550					Air/Mist Air/Mist			Csg Hanger:	Fluted Mandrel Hanger		
							Air/Mist			Centralizers:	1 centek centralizer w/ sto centralizer 10ft above float (floating) until KOP. 1 cent 200ft inside intermediate s mandrel hanger.	collar. 1 centek centra ek centralizer every 3	lizer every joint oints (floating) un
KOP Sonyea	6,161	6,154 6,436					12.0-12.5			Cement:	15 ppg Tail slurry w/ TOC	@ 1641'vd	
Middlesex West River		6,748 6,775					12.0-12.5			Potential Drilling	Ill: Preservation, Hole Clear	ning Achierung Di S. O	alumillarity with
Geneseo Tully		6,845 6,868			· ·		12.0-12.5			Problems:	and a second state later	and the stand stands of	10 10 10 10 10
Hamilton		6,819					12.0-12.5			Notes / Comments:	÷.		
Marcellus		6,944		1	•	•			1		1		
													1
Landing point	7,638	6,937					12.0-12.5					TMD: TVD:	12,673 6,937
							12.0-12.5			2m-			
Cherry Valley	9	7,026											
Cherry Valley Onondaga	1	7,026		-	•		12.0-12.5						

WW-9 API Number 47 -Operator's Well No. Yurigan 4H STATE OF WEST VIRGINIA DEPARTMENT OF ENVIRONMENTAL PROTECTION OFFICE OF OIL AND GAS FLUIDS/ CUTTINGS DISPOSAL & RECLAMATION PLAN OP Code 494505083 Operator Name Statoil USA Onshore Properties Inc. Quadrangle Shirley - Sec. 3 Watershed (HUC 10) Elk Fork Do you anticipate using more than 5,000 bbls of water to complete the proposed well work? Yes No No 🗸 Yes Will a pit be used? If so, please describe anticipated pit waste: If so, what ml.? Will a synthetic liner be used in the pit? Yes No Auchael Doff 7/17/15 Proposed Disposal Method For Treated Pit Wastes: Land Application Underground Injection (UIC Permit Number Green Hunter API 34-121-23/95 Reuse (at API Number Off Site Disposal (Supply form WW-9 for disposal location) Other (Explain Will closed loop system be used? If so, describe: Yes Drilling medium anticipated for this well (vertical and horizontal)? Air, freshwater, oil based, etc. Antireta Water vert sec tot based multiter hora se -If oil based, what type? Synthetic, petroleum, etc. Synthetic Additives to be used in drilling medium? emulisifier, food grade oil, barite, surfactant, calcium carbonate, gilsonite, lubricant, graphite, lime Drill cuttings disposal method? Leave in pit, landfill, removed offsite, etc. Landfill -If left in pit and plan to solidify what medium will be used? (cement, lime, sawdust) NA -Landfill or offsite name/permit number? Wetzel County Landfill Permittee shall provide written notice to the Office of Oil and Gas of any load of drill cuttings or associated waste rejected at any West Virginia solid waste facility. The notice shall be provided within 24 hours of rejection and the permittee shall also disclose where it was properly disposed. I certify that I understand and agree to the terms and conditions of the GENERAL WATER POLLUTION PERMIT issued on August 1, 2005, by the Office of Oil and Gas of the West Virginia Department of Environmental Protection. I understand that the provisions of the permit are enforceable by law. Violations of any term or condition of the general permit and/or other applicable law or regulation can lead to enforcement action.

I certify under penalty of law that I have personally examined and am familiar with the information submitted on this application form and all attachments thereto and that, based on my inquiry of those individuals immediately responsible for obtaining the information, I believe that the information is true, accurate, and complete. I am aware the detailed and significant Office of Oil and Gas penalties for submitting false information, including the possibility of fine or imprisonment.

Company Official Signature <u>Bekki UConf</u> Company Official (Typed Name) Bekki Winfree	AUG 0 3 2015
Company Official Title Sr. Regulatory Advisor	WV Department of
Subscribed and sworn before me this 15 day of JUH9	Environmental Protection
SHIPLOY REAL ANDRE	Notary Public
My commission expires 3-26-2018	SHIRLEY RYAN-AMELLER Notary Public, State of Texas My Commission Expires

(2/15)

Form WW-9

09502300 Operator's Well No. Yurigan 4H

Statoil USA Onshor	e Properties Inc.			
Proposed Revegetation Treat	ment: Acres Disturbed 8	3.35	Prevegetation pl	Unknown
Lime 3	Tons/acre or to corre	ect to pH 6		
Fertilizer type 10-2	20-20	Ð		
Fertilizer amount 5	00	lbs/acre		
Mulch 2		Tons/acre		
		Seed Mixtures		
Te	emporary		Perma	nent
_{Seed Type} Winter Rye - 168	Seed Type Ibs/acre Vinter Rye - 168 Ibs/acre		Seed Type ue or Orchard	Ibs/acre Grass - 40 Ibs/acre
Annual Ryegrass -	- 40 lbs/acre	Ladino (Clover - 3 lbs	/acre
		Redtop	- 3 lbs/acre	
Attach: Drawing(s) of road, location provided) Photocopied section of invol			engineered plans in	cluding this info have bee
Plan Approved by: Mic Comments: Preseec WVDEP rec		any dist.	urbed a	reas per
as Accessar	-	laintain	+ Upgrad	2 271-3

RECEIVED Office of Oil and Gas

& Gas Inspector Title: 0:1

(V

7/17/15 Date:

AUG 0 3 2015

WV Department of Environmental Protection

Field Reviewed?

_) Yes (_____) No

Michael Hoff



Yurigan Pad 4H – Site Safety Plan

Statoil USA Onshore Properties, Inc.

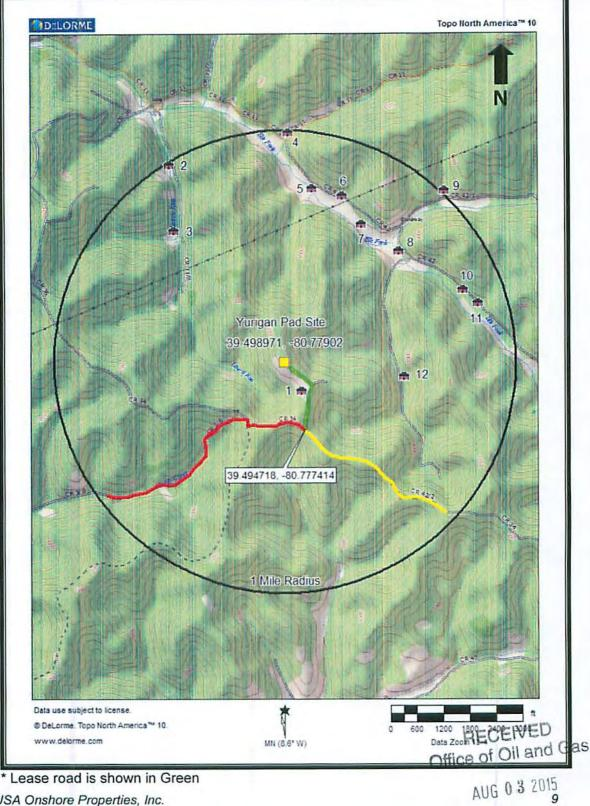
RECEIVED Office of Oil and Gas

AUG 0 3 015

WV Department of Environmental Protection

MDG/15

C. Evacuation Plan



Statoil USA Onshore Properties, Inc. Yurigan Pad 4H Site Safety Plan

WV Department of Environmental 470620015



Operator's Well No. Yurigan 4H

INFORMATION SUPPLIED UNDER WEST VIRGINIA CODE Chapter 22, Article 6A, Section 5(a)(5) IN LIEU OF FILING LEASE(S) AND OTHER CONTINUING CONTRACT(S)

Under the oath required to make the verification on page 1 of this Notice and Application, I depose and say that I am the person who signed the Notice and Application for the Applicant, and that –

- the tract of land is the same tract described in this Application, partly or wholly depicted in the accompanying plat, and described in the Construction and Reclamation Plan;
- (2) the parties and recordation data (if recorded) for lease(s) or other continuing contract(s) by which the Applicant claims the right to extract, produce or market the oil or gas are as follows:

Lease Name or Number	Grantor, Lessor, etc.	Grantee, Lessee, etc.	Royalty	Book/Page
-------------------------	-----------------------	-----------------------	---------	-----------

(Please see Attachment for Details)

Acknowledgement of Possible Permitting/Approval In Addition to the Office of Oil and Gas

The permit applicant for the proposed well work addressed in this application hereby acknowledges the possibility of the need for permits and/or approvals from local, state, or federal entities in addition to the DEP, Office of Oil and Gas, including but not limited to the following: Office of Oil and Gas

- WV Division of Water and Waste Management
- WV Division of Natural Resources WV Division of Highways
- U.S. Army Corps of Engineers
- U.S. Fish and Wildlife Service
- County Floodplain Coordinator

The applicant further acknowledges that any Office of Oil and Gas permit in no way overrides, replaces, or nullifies the need for other permits/approvals that may be necessary and further affirms that all needed permits/approvals should be acquired from the appropriate authority before the affected activity is initiated.

Well Operator:	Statoil USA Onshore Properties Inc.
By:	Jak Winh
Its:	Sr. Regulatory Advisor

Page 1 of 3

10/30/2015

WW-6A1 (5/13)

AUG 0 3 2015

WV Department of

Environmental Protection

Form WW-6A-1 - Preliminary Information: (Attachment)

<u>Yurigan 4H</u>

NOTE: All Mineral/Unit Tracts are identified on the Well Plat in Order from Top Hole to Bottom Hole.

TRACT #75

Lease Name or Number	Grantor, Lessor	Grantee, Lessee	Royalty	Book / Page	
000115306-024	Almeda S. James	PetroEdge Energy, LLC	At least 1/8	384/79	
N/A	PetroEdge Energy, LLC	Statoil USA Onshore Properties Inc.	Assignment	406/147	
000115306-047	Rhonda F. Bruich	Statoil USA Onshore Properties Inc.	At least 1/8	460/296	
TRACT #139					
Lease Name or Number	Grantor, Lessor	Grantee, Lessee	Royalty	Book / Page	
000115498-008	Charles Robert Fuchs	PetroEdge Energy, LLC	At least 1/8	410/821	
000115498-001	C. Roger Lemasters	PetroEdge Energy, LLC	At least 1/8	396/95	
N/A	PetroEdge Energy, LLC	Statoil USA Onshore Properties Inc.	Assignment	436/1	
N/A	PetroEdge Energy, LLC	Statoil USA Onshore Properties Inc.	Assignment	408/66	
TRACT #138.2					
Lease Name or Number	Grantor, Lessor	Grantee, Lessee	Royalty	Book / Page	0
000168557-000	Lloyd D. & Phyllis J. Weekley	JB Exploration I, LLC	At least 1/8	448/445	9
N/A	JB Exploration I, LLC/etc.	Statoil USA Onshore Properties Inc.	Assignment	469/419	S
					0
	ū	2			N
TRACT #392.1	WV	С ⁴			S
	Virot	Office R crosses large		Book / Page	0
Lease Name or Number	Grantor, Lessor	Grantee, Lessee	Royalty	<u></u>	0
000146922-010		JB Exploration I, LLC	At least 1/8	398/383	
000146922-007	Robert Mark H mfrom		At least 1/8	469/419	
N/A	Robert Mark H pfingan JB Exploration IL Protection	Statoil USA Onshore Properties Inc.	Assignment	409/419	
	Ē	Page 2 of 3			

TRACT #392

Losso Namo or Number	Grantor, Lessor	Grantee, Lessee	Royalty	Book / Page
Lease Name or Number 000146922-008 000146922-009 N/A	Karen Louise McIntyre Ronald Aston JB Exploration I, LLC/etc.	JB Exploration I, LLC JB Exploration I, LLC Statoil USA Onshore Properties Inc.	At least 1/8 At least 1/8 Assignment	448/441 398/385 469/419

WV Department of Environmental Protection

RECEIVED Office of Oil and Gas 09502300

.

YURIGAN 4H - 5	
75	
139	
138.2	
392.1	
392	

RECEIVED Office of Oil and Gas

AUG 0 3 2015

WV Department of Environmental Protection

MILLER LAW OFFICES, PLLC

KENNETH R. MILLER KENNETH ALEXANDER MILLER II* CHARLES K. WADE **

Also Admitted in Oblo
 Also Admitted in Illinois

ATTORNEYS AT LAW 936 EAST PARK AVENUE, SUITE 2 POST OFFICE BOX 2116 FAIRMONT, WEST VIRGINIA 26554 millerlawofficeswv@gmail.com millerlawofficeswv.com

304-366-0822 FAX: 304-366-0825

March 30, 2015

Statoil USA Onshore Properties, Inc. Attn: Joshua S. Ozment, Senior Landman MAR LAN OPR 2103 City West Blvd, Suite 800 Houston, TX 77042

> Re: Tract Index No. 75 Title of John Wayne Weekley, et al. to 84.069 acres oil and gas Ellsworth District, Tyler County, West Virginia Tax Map #2-17, parcel 52

ORIGINAL DRILLING TITLE OPINION

DESCRIPTION OF LANDS

Tract: Tax Map #2-17, parcel 52, containing 84.069 acres, more or less, located in Ellsworth District, Tyler County, West Virginia, and being the same lands described in that certain Deed of record in Deed Book 446, at page 233, in Tyler County, West Virginia.

The land referred to in this document is situated in Ellsworth District, in the County of Tyler, State of West Virginia, and is described as follows:

BEGINNING at a point in the center of Route 34, in a line of a tract of C. Campbell and from which a 5/8" steel rod is North 14° 10' 43" East 14.00 feet, thence six calls with Route 34;

North 72° 12' 24" West, a distance of 127.53 feet; thence North 49° 23' 08" West, a distance of 92.74 feet; thence RECEIVED Office of Oil and Gas North 43° 06' 08" West, a distance of 118.08 feet; thence AUG 03 2015 North 32° 43' 53" West, a distance of 114.78 feet; thence WV Department of North 41° 13' 53" West, a distance of 101.74 feet; ENORGY Mental Protection

Joseph Vann Edwards [Unleased]	0.00151515	0.00151515
Vincent Mitchell Edwards [Unleased]	0.00151515	0.00151515
Carl F. Haught [Unleased]	0.00097403	0.00097403
Norman R. Haught [Unleased]	0.00097403	0.00097403
Ricky D. Haught [Unleased]	0.00097403	0.00097403
Louie W. Haught [Unleased]	0.00097403	0.00097403
Margaret L. Haught [Unleased]	0.00097403	0.00097403
Frances Joanne Kimble [Unleased]	0.00064935	0.00064935
TOTAL	1.00000000	1.0000000

State of West Virginia Ownership Under Public Roads

Based on the materials examined in the Clerk's office, the State of West Virginia is not vested with an interest in the subject oil and gas, executive rights, or royalty under any public roads located within the boundary of the subject tract. I arrived at this conclusion after reviewing the parcel on the tax map and noticing no county roads or turnpikes traversing it. Furthermore, there are no conveyances of record to the State of West Virginia or the County Commission for roads from the owners of the oil and gas. However, the Department of Transportation might have a different opinion so it is likely wise to contact it prior to drilling under roads, if any, that overlie the subject oil and gas.

INSTRUMENTS AFFECTING THE MINERAL ESTATE

Unless otherwise noted, all references to Books, Pages and Instrument Numbers in this Opinion shall refer to those located in the office of the Clerk of the County Commission of Tyler County, West Virginia. RECEIVED

OIL AND GAS ESTATE:

OIL AND GAS LEASES

AUG **0 3** 2015

Office of Oil and Gas

L1.	OIL AND GAS LEASE WV	Department of
	Enviror	mental Protection
DATE:	March 15, 2011	
FILED:	March 17, 2011 (Memorandum Only)	
RECORDED:	Deed Book 380, at page 552 (Memor	andum Only)
LESSOR:	John Wayne Weekley, a married man	dealing in
	his sole and separate property	-

0950230^G

MILLER LAW OFFICES, PLLC

KENNETH R. MILLER KENNETH ALEXANDER MILLER II' CHARLES K. WADE' JAMES T. BOGGS' ATTORNEYS AT LAW 936 EAST PARK AVENUE, SUTTE 2 POST OFFICE BOX 2116 FAIRMONT, WEST VIRGINIA 26554 millerlawofficeswv@gmail.com millerlawofficeswv.com

'Also Admitted in Ohio 'Also Admitted in Illineis 'Also Admitted in Pennsylvanis

July 1, 2015

Statoil USA Onshore Properties, Inc. Attn: Joshua S. Ozment, Senior Landman MAR LAN OPR 2103 City West Blvd, Suite 800 Houston, TX 77042

> Re: Road Crossing Letters Requirement Title Index No. 109.1 Title of David E. Bowyer, et al. To 35.0000000 acres oil and gas Ellsworth District, Tyler County, West Virginia Tax Map #17, p/o parcel 53

Dear Mr. Ozment:

Pursuant to your request, I hereby certify I have made a personal examination of the records contained in the office of the Clerk of the County Commission of Tyler County, West Virginia relative to the captioned tract.

State of West Virginia Ownership Under Public Roads

I, undersigned, have personally reviewed the records available within the Office of the Clerk of the County Commission of Tyler County, West Virginia, as well as those records available within the Office of the Circuit Clerk of Tyler County, West Virginia, and based upon the same, do hereby Certify that the State of West Virginia does not appear to own any interest in and to the Executive Mineral Fee Estate under the Subject Lands. Said Certification is made subject only to any rights owned under Ancient Turnpikes.

Respectfully submitted,

Alex Miller RECEIVED Office of Oil and Gas

AUG 0 3 7015

WV/ Liebartment of Environmental Protection

304-366-0822 Fax: 304-366-0825

MILLER LAW OFFICES, PLLC

KENNETH R. MILLER KENNETH ALEXANDER MILLER II' CHARLES K. WADE' JAMES T. BOGGS'

¹Also Admitted in Ohio ¹Also Admitted in Illinois ¹Also Admitted in Pennsylvania ATTORNEYS AT LAW 936 EAST PARK AVENUE, SUITE 2 POST OFFICE BOX 2116 FAIRMONT, WEST VIRGINIA 26554 millerlawofficeswv@gmail.com millerlawofficeswv.com

July 1, 2015

Statoil USA Onshore Properties, Inc. Attn: Joshua S. Ozment, Senior Landman MAR LAN OPR 2103 City West Blvd, Suite 800 Houston, TX 77042

> Re: Road Crossing Letters Requirement Tract Index No. 75.1 Title of William J. Walker, et al. To 1.237 acre tract Waters of Muddy Creek, Ellsworth District Tyler County, West Virginia Tax Map #2-23, parcel 29

Dear Mr. Ozment:

Pursuant to your request, I hereby certify I have made a personal examination of the records contained in the office of the Clerk of the County Commission of Tyler County, West Virginia relative to the captioned tract.

State of West Virginia Ownership Under Public Roads

I, undersigned, have personally reviewed the records available within the Office of the Clerk of the County Commission of Tyler County, West Virginia, as well as those records available within the Office of the Circuit Clerk of Tyler County, West Virginia, and based upon the same, do hereby Certify that the State of West Virginia does not appear to own any interest in and to the Executive Mineral Fee Estate under the Subject Lands. Said Certification is made subject only to any rights owned under Ancient Turnpikes.

> Respectfully submit RECEIVED Office of Oil and Gas

AUG 03 2015

Alex Miller

WV Department of Environmental Protection

304-366-0822 Fax: 304-366-0825

KENNETH R. MILLER KENNETH ALEXANDER MILLER II' CHARLES K. WADE' JAMES T. BOGGS' ATTORNEYS AT LAW 936 EAST PARK AVENUE, SUITE 2 POST OFFICE BOX 2116 FAIRMONT, WEST VIRGINIA 26554 millerlawofficeswv@gmail.com millerlawofficeswv.com

304-366-0822 Fax: 304-366-0825

'Also Admitted in Ohio 'Also Admitted in Illinois 'Also Admitted in Pennsylvania

July 1, 2015

Statoil USA Onshore Properties, Inc. Attn: Joshua S. Ozment, Senior Landman MAR LAN OPR 2103 City West Blvd, Suite 800 Houston, TX 77042

> Re: Road Crossing Letters Requirement Title Index No. 137 to 50.7 acres oil and gas Ellsworth District, Tyler County, West Virginia Tax Map #2, parcel 30

Dear Mr. Ozment:

Pursuant to your request, I hereby certify I have made a personal examination of the records contained in the office of the Clerk of the County Commission of Tyler County, West Virginia relative to the captioned tract.

State of West Virginia Ownership Under Public Roads

I, undersigned, have personally reviewed the records available within the Office of the Clerk of the County Commission of Tyler County, West Virginia, as well as those records available within the Office of the Circuit Clerk of Tyler County, West Virginia, and based upon the same, do hereby Certify that the State of West Virginia does not appear to own any interest in and to the Executive Mineral Fee Estate under the Subject Lands. Said Certification is made subject only to any rights owned under Ancient Turnpikes.

Respectfully submitted of Oil and Gas

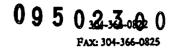
AUG 0 3 2015

Alex Miller

WV Department of Environmental Protection

KENNETH R. MILLER KENNETH ALEXANDER MILLER II' CHARLES K. WADE' JAMES T. BOGGS'

'Also Admitted in Ohio 'Also Admitted in Illinois 'Also Admitted in Pransylvania ATTORNEYS AT LAW 936 EAST PARK AVENUE, SUITE 2 POST OFFICE BOX 2116 FAIRMONT, WEST VIRGINIA 26554 millerlawofficeswv@gmail.com millerlawofficeswv.com



July 1, 2015

Statoil USA Onshore Properties, Inc. Attn: Joshua S. Ozment, Senior Landman MAR LAN OPR 2103 City West Blvd, Suite 800 Houston, TX 77042

> Re: Road Crossing Letters Requirement Title Index No. 138.2 to 68.5 acres oil and gas McElroy District, Tyler County, West Virginia Tax Map #2, parcel 4

Dear Mr. Ozment:

Pursuant to your request, I hereby certify I have made a personal examination of the records contained in the office of the Clerk of the County Commission of Tyler County, West Virginia relative to the captioned tract.

State of West Virginia Ownership Under Public Roads

I, undersigned, have personally reviewed the records available within the Office of the Clerk of the County Commission of Tyler County, West Virginia, as well as those records available within the Office of the Circuit Clerk of Tyler County, West Virginia, and based upon the same, do hereby Certify that the State of West Virginia does not appear to own any interest in and to the Executive Mineral Fee Estate under the Subject Lands. Said Certification is made subject only to any rights owned under Ancient Turnpikes.

RECEIVED Respectfully submit Office of Oil and Gas

AUG 03 2015

Alex Miller

WV Department of Environmental Protection

KENNETH R. MILLER KENNETH ALEXANDER MILLER II' CHARLES K. WADE' JAMES T. BOGGS'

'Also Admitted in Ohio 'Also Admitted in Illinois 'Also Admitted in Pennsylvania ATTORNEYS AT LAW 936 EAST PARK AVENUE, SUITE 2 POST OFFICE BOX 2116 FAIRMONT, WEST VIRGINIA 26554 millerlawofficeswv@gmail.com millerlawofficeswv.com 09502300

304-366-0822 Fax: 304-366-0825

July 1, 2015

Statoil USA Onshore Properties, Inc. Attn: Joshua S. Ozment, Senior Landman MAR LAN OPR 2103 City West Blvd, Suite 800 Houston, TX 77042

> Re: Road Crossing Letters Requirement Title Index No. 392.1 to 35.5 acres oil and gas McElroy District, Tyler County, West Virginia Tax Map #2, parcels 9.1, 9.2, 9.3

Dear Mr. Ozment:

Pursuant to your request, I hereby certify I have made a personal examination of the records contained in the office of the Clerk of the County Commission of Tyler County, West Virginia relative to the captioned tract.

State of West Virginia Ownership Under Public Roads

I, undersigned, have personally reviewed the records available within the Office of the Clerk of the County Commission of Tyler County, West Virginia, as well as those records available within the Office of the Circuit Clerk of Tyler County, West Virginia, and based upon the same, do hereby Certify that the State of West Virginia does not appear to own any interest in and to the Executive Mineral Fee Estate under the Subject Lands. Said Certification is made subject only to any rights owned under Ancient Turnpikes.

Respectfully submitted,

RECEIVED Office of Oil and Gas

Alex Miller

AUG 0 3 2015

WV Department of Environmental Protection

09502300

KENNETH R. MILLER KENNETH ALEXANDER MILLER II⁴ CHARLES K. WADE⁴ JAMES T. BOGGS⁴

'Also Admired in Ohio 'Also Admired in Illinois 'Also Admired in Pennsylvania ATTORNEYS AT LAW 936 EAST PARK AVENUE, SUITE 2 POST OFFICE BOX 2116 FAIRMONT, WEST VIRGINIA 26554 millerlawofficeswv@gmail.com millerlawofficeswv.com

304-366-0822 Fax: 304-366-0825

July 1, 2015

Statoil USA Onshore Properties, Inc. Attn: Joshua S. Ozment, Senior Landman MAR LAN OPR 2103 City West Blvd, Suite 800 Houston, TX 77042

> Re: Road Crossing Letters Requirement Title Index No. 392 Title of RICHARD JAMES BLANKENSHIP and CARMINA POLITI BLANKENSHIP, husband and wife in joint tenancy with rights of survivorship to 57 acre and 37 and 1/2 acres and 18 poles of oil and gas on the waters of Big Run, McElroy District, Tyler County, West Virginia Tax Map #5-2, p/o Parcel 9.1 and p/o of 9.2

Dear Mr. Ozment:

Pursuant to your request, I hereby certify I have made a personal examination of the records contained in the office of the Clerk of the County Commission of Tyler County, West Virginia relative to the captioned tract.

State of West Virginia Ownership Under Public Roads

I, undersigned, have personally reviewed the records available within the Office of the Clerk of the County Commission of Tyler County, West Virginia, as well as those records available within the Office of the Circuit Clerk of Tyler County, West Virginia, and based upon the same, do hereby Certify that the State of West Virginia does not appear to own any interest in and to the Executive Mineral Fee Estate under the Subject Lands. Said Certification is made subject only to any rights owned under Ancient Turnpikes.

Respectfull Officerreit Oldand Gas

AUG 0 3 2015

Alex Miller WV Department of Environmental Protection

STATE OF WEST VIRGINIA DEPARTMENT OF ENVIRONMENTAL PROTECTION, OFFICE OF OIL AND GAS 09502300 NOTICE CERTIFICATION

Date of Notice Certification: 07/29/2015

API No. 47	•
Operator's Well	No. 4H
Well Pad Name:	Yurigan

Notice has been given:

Pursuant to the provisions in West Virginia Code § 22-6A, the Operator has provided the required parties with the Notice Forms listed below for the tract of land as follows:

State:	West Virginia	UTM NAD 83	Easting:	519009.57
County:	Tyler	UTMINAD 65	Northing:	4372154.65
District:	Ellsworth	Public Road Acc	æss:	CR 11 and 34/3
Quadrangle:	Shirley - Sec. 3	Generally used f	àrm name:	Yurigan Farm
Watershed:	Elk Fork	-		

Pursuant to West Virginia Code § 22-6A-7(b), every permit application filed under this section shall be on a form as may be prescribed by the secretary, shall be verified and shall contain the following information: (14) A certification from the operator that (i) it has provided the owners of the surface described in subdivisions (1), (2) and (4), subsection (b), section ten of this article, the information required by subsections (b) and (c), section sixteen of this article; (ii) that the requirement was deemed satisfied as a result of giving the surface owner notice of entry to survey pursuant to subsection (a), section ten of this article six-a; or (iii) the notice requirements of subsection (b), section sixteen of this article were waived in writing by the surface owner; and Pursuant to West Virginia Code § 22-6A-11(b), the applicant shall tender proof of and certify to the secretary that the notice requirements of section ten of this article have been completed by the applicant.

Pursuant to West Virginia Code § 22-6A, the Operator has attached proof to this Notice Certification that the Operator has properly served the required parties with the following:	
•PLEASE CHECK ALL THAT APPLY	OOG OFFICE USE ONLY
□ I. NOTICE OF SEISMIC ACTIVITY OF INOTICE NOT REQUIRED BECAUSE NO SEISMIC ACTIVITY WAS CONDUCTED	RECEIVED/ NOT REQUIRED
□ 2. NOTICE OF ENTRY FOR PLAT SURVEY or ■ NO PLAT SURVEY WAS CONDUCTED	
□ 3. NOTICE OF INTENT TO DRILL or □ NOTICE NOT REQUIRED BECAUSE NOTICE OF ENTRY FOR PLAT SURVEY WAS CONDUCTED or	RECEIVED/ NOT REQUIRED
WRITTEN WAIVER BY SURFACE OWNER (PLEASE ATTACH)	
4. NOTICE OF PLANNED OPERATION	
5. PUBLIC NOTICE	
6. NOTICE OF APPLICATION	
Required Attachments:	RECEIVED

Required Attachments:

The Operator shall attach to this Notice Certification Form all Notice Forms and Certifications of Notice (notice control ded to the accurate and the accurate the required parties and/or any associated written waivers. For the Public Notice, the operator shall attach a copy of the Class II Legal Advertisement with publication date verification or the associated Affidavit of Publication. The attached Notice Borids and Certifications of Notice shall serve as proof that the required parties have been noticed as required under West Virginia Code § 22-6A. Pursuant to West Virginia Code § 22-6A-11(b), the Certification of Notice to the person may be made by affidavit of personal service. Of the return receipt card or other postal receipt for certified mailing.

Environmental Protection

Certification of Notice is hereby given:

09502300

THEREFORE, | Bekki Winfree

, have read and understand the notice requirements within West Virginia Code § 22-6A. I certify that as required under West Virginia Code § 22-6A, I have served the attached copies of the Notice Forms, identified above, to the required parties through personal service, by registered mail or by any method of delivery that requires a receipt or signature confirmation. I certify under penalty of law that I have personally examined and am familiar with the information submitted in this Notice Certification and all attachments, and that based on my inquiry of those individuals immediately responsible for obtaining the information, I believe that the information is true, accurate and complete. I am aware that there are significant penalties for submitting false information, including the possibility of fine and imprisonment.

Well Operator:	Statoil USA Onshore Properties Inc.	Address:	2103 City West Boulevard, Suite 800	
By:	Bekki Winfree/ Sh hent		Houston, TX 77042	
Its:	Sr. Regulatory Advisor	Facsimile:	713-918-8290	
Telephone:	713-485-2640	Email:	BEKW@Statoil.com	
		2		



Oil and Gas Privacy Notice:

The Office of Oil and Gas processes your personal information, such as name, address and telephone number, as part of our regulatory duties. Your personal information may be disclosed to other State agencies or third parties in the normal course of business or as needed to comply with statutory or regulatory requirements, including Freedom of Information Act requests. Our office will appropriately secure your personal information. If you have any questions about our use or your personal information, please contact DEP's Chief Privacy Officer at depprivacyofficer@wv.gov.

> RECEIVED Office of Oil and Gas

> > AUG 0 3 2015

WV Department of Environmental Protection 10/30/2015

STATE OF WEST VIRGINIA DEPARTMENT OF ENVIRONMENTAL PROTECTION, OFFICE OF OIL AND GAS NOTICE OF INTENT TO DRILL

WAIVER

Pursuant to W. Va. Code § 22-6A-16(b), at least ten days prior to filing a permit application, an operator shall, by certified mail return receipt requested or hand delivery, give the surface owner notice of its intent to enter upon the surface owner's land for the purpose of drilling a horizontal well: *Provided*, That notice given pursuant to subsection (a), section ten of this article satisfies the requirements of this subsection as of the date the notice was provided to the surface owner: *Provided, however*, That the notice requirements of this subsection may be waived in writing by the surface owner. The notice, if required, shall include the name, address, telephone number, and if available, facsimile number and electronic mail address of the operator and the operator's authorized representative.

Surface Owner Waiver:

I, <u>Statoil USA Onshore Properties Inc.</u>, hereby state that I have read the notice provisions listed above and hereby waive the notice requirements under West Virginia Code § 22-6A-16(b) for the tract of land as follows:

State:	West Virginia	LITMANIAD 02	Easting:	519009.57
County:	Tyler	UTM NAD 83	Northing:	4372154.65
District:	Ellsworth	Public Road Acc	ess:	CR 11 and 34/3
Quadrangle:	Shirley - Sec. 3	Generally used f	arm name:	Yurigan Farm
Watershed:	Elk Fork			
		4	101	BA. 1
	JSA Onshore Properties Inc.	Signature:	tolu	heles
Address: 2103 CityWest Blvd, Suite 800		0		
Houston, Texas 7	7042	Date: 07/21/	2015	

Oil and Gas Privacy Notice:

The Office of Oil and Gas processes your personal information, such as name, address and telephone number, as part of our regulatory duties. Your personal information may be disclosed to other State agencies or third parties in the normal course of business or as needed to comply with statutory or regulatory requirements, including Freedom of Information Act requests. Our office will appropriately secure your personal information. If you have any questions about our use or your personal information, please contact DEP's Chief Privacy Officer at <u>depprivacyofficer@wv.gov</u>.

RECEIVED Office of Oil and Gas

AUG 0 3 2015

WV Department of Environmental Protection

WW-6A (9-13)

09502300

API NO. 47-_____ OPERATOR WELL NO. Yurigan 4H Well Pad Name: YURIGAN

STATE OF WEST VIRGINIA DEPARTMENT OF ENVIRONMENTAL PROTECTION, OFFICE OF OIL AND GAS <u>NOTICE OF APPLICATION</u>

Notice Time Requirement: notice shall be provided no later than the filing date of permit application.

Date of Notice: 07/22/2015 Date Permit Application Filed: 07/31/15

\square	PERMIT FOR ANY	CERTIFICATE OF
	WELL WORK	CONSTRUCTION

CERTIFICATE OF APPROVAL FOR THE CONSTRUCTION OF AN IMPOUNDMENT OR PIT

Delivery method pursuant to West Virginia Code § 22-6A-10(b)

PERSONAL	REGISTERED	METHOD OF DELIVERY THAT REQUIRES A
SERVICE	MAIL	RECEIPT OR SIGNATURE CONFIRMATION

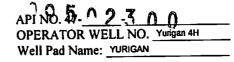
Pursuant to W. Va. Code § 22-6A-10(b) no later than the filing date of the application, the applicant for a permit for any well work or for a certificate of approval for the construction of an impoundment or pit as required by this article shall deliver, by personal service or by registered mail or by any method of delivery that requires a receipt or signature confirmation, copies of the application, the erosion and sediment control plan required by section seven of this article, and the well plat to each of the following persons: (1) The owners of record of the surface of the tract on which the well is or is proposed to be located; (2) The owners of record of the surface tract or tracts overlying the oil and gas leasehold being developed by the proposed well work, if the surface tract is to be used for roads or other land disturbance as described in the erosion and sediment control plan submitted pursuant to subsection (c), section seven of this article; (3) The coal owner, operator or lessee, in the event the tract of land on which the well proposed to be drilled is located [sic] is known to be underlain by one or more coal seams; (4) The owners of record of the surface tract or tracts overlying the oil and gas leasehold being developed by the proposed well work, if the surface tract is to be used for the placement, construction, enlargement, alteration, repair, removal or abandonment of any impoundment or pit as described in section nine of this article; (5) Any surface owner or water purveyor who is known to the applicant to have a water well, spring or water supply source located within one thousand five hundred feet of the center of the well pad which is used to provide water for consumption by humans or domestic animals; and (6) The operator of any natural gas storage field within which the proposed well work activity is to take place. (c)(1) If more than three tenants in common or other co-owners of interests described in subsection (b) of this section hold interests in the lands, the applicant may serve the documents required upon the person described in the records of the sheriff required to be maintained pursuant to section eight, article one, chapter eleven-a of this code. (2) Notwithstanding any provision of this article to the contrary, notice to a lien holder is not notice to a landowner, unless the lien holder is the landowner. W. Va. Code R. § 35-8-5.7.a requires, in part, that the operator shall also provide the Well Site Safety Plan ("WSSP") to the surface owner and any water purveyor or surface owner subject to notice and water testing as provided in section 15 of this rule.

Application Notice WSSP Notice E&S Plan Notice Well Plat Notice is hereby provided to:

SURFACE OWNER(s)	COAL OWNER OR LESSEE
Name: Statoil USA Onshore Properties Inc.	Name: See Attachment
Address: 2103 CityWest Blvd. Suite 800	Address:
Houston, Texas 77042	
Name:	COAL OPERATOR
Address:	Name:
	Address:
SURFACE OWNER(s) (Road and/or Other Disturbance)	
Name:	SURFACE OWNER OF WATER WELL
Address:	AND/OR WATER PURVEYOR(s)
	Name: None within 2,000 feet
Name:	Address:
Address:	
	OPERATOR OF ANY NATURAL GAS STORAGE FIELD
SURFACE OWNER(s) (Impoundments or Pits)	Name:
Name:	Name:RECEIVED
Address:	Office of Oil and Gas
	*Please attach additional forms if necessary
	AUG 0 3 2015

WV Department of Environment

WW-6A (8-13)



Notice is hereby given:

Pursuant to West Virginia Code § 22-6A-10(b), notice is hereby given that the undersigned well operator has applied for a permit for well work or for a certificate of approval for the construction of an impoundment or pit.

This Notice Shall Include:

Pursuant to W. Va. Code § 22-6A-10(b), this notice shall include: (1) copies of the application; (2) the erosion and sediment control plan required by section seven of this article; and (3) the well plat.

Pursuant to W. Va. Code § 22-6A-10(f), this notice shall include: (1) a statement of the time limits for filing written comments; (2) who may file written comments; (3) the name and address of the secretary for the purpose of filing the comments and obtaining additional information; and (4) a statement that the persons may request, at the time of submitting written comments, notice of the permit decision and a list of persons qualified to test water.

Pursuant to W. Va. Code R. § 35-8-5.7.a, the operator shall provide the Well Site Safety Plan to the surface owner and any water purveyor or surface owner subject to notice and water testing as provided in section 15 of this rule.


Pursuant to W. Va. Code R. § 35-8-15.2.c, this notice shall: (1) contain a statement of the surface owner's and water purveyor's right to request sampling and analysis; (2) advise the surface owner and water purveyor of the rebuttable presumption for contamination or deprivation of a fresh water source or supply; advise the surface owner and water purveyor that refusal to allow the operator to conduct a pre-drilling water well test constitutes a method to rebut the presumption of liability; (3) advise the surface owner and water purveyor of his or her independent right to sample and analyze any water supply at his or her own expense; advise the surface owner and water purveyor whether or not the operator will utilize an independent laboratory to analyze any sample; and (4) advise the surface owner and or water purveyor that he or she can obtain from the Chief a list of water testing laboratories in the subject area capable of and qualified to test water supplies in accordance with standard acceptable methods. **RECEIVED**

Additional information related to horizontal drilling may be obtained from the Secretar Office of Department of Environmental Protection headquarters, located at 601 57th Street, SE, Charleston, WV 25304 (304-926-0450) or by visiting <u>www.dep.wv.gov/oil-and-gas/pages/default.aspx</u>.

Well Location Restrictions

WV Department of

Pursuant to W. Va. Code § 22-6A-12, Wells may not be drilled within two hundred fifty feet measured horizontally from any existing water well or developed spring used for human or domestic animal consumption. The content of well pads may not be located within six hundred twenty-five feet of an occupied dwelling structure, or a building two thousand five hundred square feet or larger used to house or shelter dairy cattle or poultry husbandry. This limitation is applicable to those wells, developed springs, dwellings or agricultural buildings that existed on the date a notice to the surface owner of planned entry for surveying or staking as provided in section ten of this article or a notice of intent to drill a horizontal well as provided in subsection (b), section sixteen of this article was provided, whichever occurs first, and to any dwelling under construction prior to that date. This limitation may be waived by written consent of the surface owner transmitted to the department and recorded in the real property records maintained by the clerk of the county commission for the county in which such property is located. Furthermore, the well operator may be granted a variance by the secretary from these distance restrictions upon submission of a plan which identifies the sufficient measures, facilities or practices to be employed during well site construction, drilling and operations. The variance, if granted, shall include terms and conditions the department requires to ensure the safety and protection of affected persons and property. The terms and conditions may include insurance, bonding and indemnification, as well as technical requirements. (b) No well pad may be prepared or well drilled within one hundred feet measured horizontally from any perennial stream, natural or artificial lake, pond or reservoir, or a wetland, or within three hundred feet of a naturally reproducing trout stream. No well pad may be located within one thousand feet of a surface or ground water intake of a public water supply. The distance from the public water supply as identified by the department shall be measured as follows: (1) For a surface water intake on a lake or reservoir, the distance shall be measured from the boundary of the lake or reservoir. (2) For a surface water intake on a flowing stream, the distance shall be measured from a semicircular radius extending upstream of the surface water intake. (3) For a groundwater source, the distance shall be measured from the wellhead or spring. The department may, in its discretion, waive these distance restrictions upon submission of a plan identifying sufficient measures, facilities or practices to be employed during well site construction, drilling and operations to protect the waters of the state. A waiver, if granted, shall impose any permit conditions as the secretary considers necessary. (c) Notwithstanding the foregoing provisions of this section, nothing contained in this section prevents an operator from conducting the activities permitted or authorized by a Clean Water Act Section 404 permit or other approval from the United States Army Corps of Engineers within any waters of the state or within the restricted areas referenced in this section. (d) The well location restrictions set forth in this section shall not apply to any well on a multiple well pad if at least one of the wells was permitted prior to the effective date of this article. (e) The secretary shall, by December 31, 2012, report to the Legislature on the noise, light, dust and volatile organic compounds generated by the drilling of horizontal wells as they relate to the well location restrictions regarding occupied dwelling structures pursuant to this section. Upon a finding, if any, by the secretary that the well location restrictions regarding occupied dwelling structures are inadequate or otherwise require alteration to address the items WW-6A (8-13)



examined in the study required by this subsection, the secretary shall have the authority to propose for promulgation legislative rules establishing guidelines and procedures regarding reasonable levels of noise, light, dust and volatile organic compounds relating to drilling horizontal wells, including reasonable means of mitigating such factors, if necessary.

Water Well Testing:

Pursuant to West Virginia Code § 22-6A-10(d), notification shall be made, with respect to surface landowners identified in subsection (b) or water purveyors identified in subdivision (5), subsection (b) of this section, of the opportunity for testing their water well. The operator shall provide an analysis to such surface landowner or water purveyor at their request.

Water Testing Laboratories:

Pursuant to West Virginia Code § 22-6A-10(i), persons entitled to notice pursuant to subsection (b) of this section may contact the department to ascertain the names and locations of water testing laboratories in the subject area capable and qualified to test water supplies in accordance with standard accepted methods. In compiling that list of names the department shall consult with the state Bureau for Public Health and local health departments. A surface owner and water purveyor has an independent right to sample and analyze any water supply at his or her own expense. The laboratory utilized by the operator shall be approved by the agency as being certified and capable of performing sample analyses in accordance with this section.

Rebuttable Presumption for Contamination or Deprivation of a Fresh Water Source or Supply:

W. Va. Code § 22-6A-18 requires that (b) unless rebutted by one of the defenses established in subsection (c) of this section, in any action for contamination or deprivation of a fresh water source or supply within one thousand five hundred feet of the center of the well pad for horizontal well, there is a rebuttable presumption that the drilling and the oil or gas well or either was the proximate cause of the contamination or deprivation of the fresh water source or supply. (c) In order to rebut the presumption of liability established in subsection (b) of this section, the operator must prove by a preponderance of the evidence one of the following defenses: (1) The pollution existed prior to the drilling or alteration activity as determined by a predrilling or prealteration water well test. (2) The landowner or water purveyor refused to allow the operator access to the property to conduct a predrilling or prealteration water well test. (3) The water supply is not within one thousand five hundred feet of the well. (4) The pollution occurred more than six months after completion of drilling or alteration activities. (5) The pollution occurred as the result of some cause other than the drilling or alteration activity. (d) Any operator electing to preserve its defenses under subdivision (1), subsection (c) of this section shall retain the services of an independent certified laboratory to conduct the predrilling or prealteration water well test. A copy of the results of the test shall be submitted to the department and the surface owner or water purveyor in a manner prescribed by the secretary. (e) Any operator shall replace the water supply of an owner of interest in real property who obtains all or part of that owner's supply of water for domestic, agricultural, industrial or other legitimate use from an underground or surface source with a comparable water supply where the secretary determines that the water supply has been affected by contamination, diminution or interruption proximately caused by the oil or gas operation, unless waived in writing by that owner. (f) The secretary may order the operator conducting the oil or gas operation to: (1) Provide an emergency drinking water supply within twenty-four hours; (2) Provide temporary water supply within seventy-two hours; (3) Within thirty days begin activities to establish a permanent water supply or submit a proposal to the secretary outlining the measures and timetables to be used in establishing a permanent supply. The total time in providing a permanent water supply may not exceed two years. If the operator demonstrates that providing a permanent replacement water supply cannot be completed within two years, the secretary may extend the time frame on case-by-case basis; and (4) Pay all reasonable costs incurred by the real property owner in securing a water supply. (g) A person as described in subsection (b) of this section aggrieved under the provisions of subsections (b), (e) or (f) of this section may seek relief in court... (i) Notwithstanding the denial of the operator of responsibility for the damage to the real property owner's water supply or the status of any appeal on determination of liability for the damage to the real property owner's water supply, the operator may not discontinue providing the required water service until authorized to do so by the secretary or a court of competent jurisdiction.

Written Comment:

Pursuant to West Virginia Code § 22-6A-11(a), all persons described in subsection (b), section ten of this article may file written comments with the secretary as to the location or construction of the applicant's proposed we fire with in the location of the applicant's proposed we fire with the application is filed with the secretary. All persons described in West Virginia Code § 22-6A-10(b) may file written comments as to the AUG 03 2015 location or construction of the applicant's proposed well work to the Secretary at:

Chief. Office of Oil and Gas Department of Environmental Protection 601 57th St. SE Charleston, WV 25304 (304) 926-0450

WV Department of Environmental Protection

Such persons may request, at the time of submitting written comments, notice of the permit decision and a list of persons qualified to test water. NOTE: YOU ARE NOT REQUIRED TO FILE ANY COMMENT.

API NO. 47-

OPERATOR WELL NO. Yurigan 4H Well Pad Name: YURIGAN

WW-6A (8-13)

Time Limits and Methods for Filing Comments.

The law requires these materials to be served on or before the date the operator files its Application. You have **THIRTY (30) DAYS** after the filing date to file your comments. Comments must be filed in person or received in the mail by the Chief's office by the time stated above. You may call the Chief's office to be sure of the date. Check with your postmaster to ensure adequate delivery time or to arrange special expedited handling. If you have been contacted by the well operator and you have signed a "voluntary statement of no objection" to the planned work described in these materials, then the permit may be issued at any time.

Pursuant to West Virginia Code § 22-6A-11(c)(2), Any objections of the affected coal operators and coal seam owners and lessees shall be addressed through the processes and procedures that exist under sections fifteen, seventeen and forty, article six of this chapter, as applicable and as incorporated into this article by section five of this article. The written comments filed by the parties entitled to notice under subdivisions (1), (2), (4), (5) and (6), subsection (b), section ten of this article shall be considered by the secretary in the permit issuance process, but the parties are not entitled to participate in the processes and proceedings that exist under sections fifteen, seventeen or forty, article six of this chapter, as applicable and as incorporated into this article by section five of this article.

Comment Requirements

Your comments must be in writing and include your name, address and telephone number, the well operator's name and well number and the approximate location of the proposed well site including district and county from the application. You may add other documents, such as sketches, maps or photographs to support your comments.

Disclaimer: All comments received will be placed on our web site <u>http://www.dep.wv.gov/oil-and-gas/Horizontal-</u> <u>Permits/Pages/default.aspx</u> and the applicant will automatically be forwarded an email notice that such comments have been submitted. The applicant will be expected to provide a response to comments submitted by any surface owner, water purveyor or natural gas storage operator noticed within the application.

Permit Denial or Condition

The Chief has the power to deny or condition a well work permit. Pursuant to West Virginia Code § 22-6A-8(d), the permit may not be issued or be conditioned, including conditions with respect to the location of the well and access roads prior to issuance if the director determines that:

- (1) The proposed well work will constitute a hazard to the safety of persons;
- (2) The plan for soil erosion and sediment control is not adequate or effective;
- (3) Damage would occur to publicly owned lands or resources; or
- (4) The proposed well work fails to protect fresh water sources or supplies.

A permit may also be denied under West Virginia Code § 22-6A-7(k), the secretary shall deny the issuance of a permit if the secretary determines that the applicant has committed a substantial violation of a previously issued permit for a horizontal well, including the applicable erosion and sediment control plan associated with the previously issued permit, or a substantial violation of one or more of the rules promulgated under this article, and in each instance has failed to abate or seek review of the violation within the time prescribed by the secretary pursuant to the provisions of subdivisions (1) and (2), subsection (a), section five of this article and the rules promulgated hereunder, which time may not be unreasonable.

Pursuant to West Virginia Code § 22-6A-10(g), any person entitled to submit written comments to the secretary pursuant to subsection (a), section eleven of this article, shall also be entitled to receive from the secretary a copy of the permit as issued or a copy of the order modifying or denying the permit if the person requests receipt of them as a part of the written comments submitted concerning the permit application. Such persons may request, at the time of submitting written comments, notice of the permit decision and a list of persons qualified to test water.

RECEIVED Office of Oil and Gas

AUG 0 3 2015

WV Department of Environmental Protection

WW-6A
(8-13)

API NO. 47-_____ OPERATOR WELL NO. Yurigan 4H Well Pad Name: YURIGAN

Notice is hereby given by:

Vell Operator: STA	TOIL USA ONSHORE
elephone: 713-918	-8200
Email: BEKW@Stato	1.com Debillingu

Address: 21	103 CityWest Blvd. Suite 800	
Houston, TX 7	77042	
Facsimile:	713-918-8290	

Oil and Gas Privacy Notice:

The Office of Oil and Gas processes your personal information, such as name, address and telephone number, as part of our regulatory duties. Your personal information may be disclosed to other State agencies or third parties in the normal course of business or as needed to comply with statutory or regulatory requirements, including Freedom of Information Act requests. Our office will appropriately secure your personal information. If you have any questions about our use or your personal information, please contact DEP's Chief Privacy Officer at depprivacyofficer@wv.gov.



Subscribed and sworn befor	e me this 30	day of July	, 2015.
Waly A	the	the	Notary Public
My Commission Expires	April	16, 201	7

RECEIVED Office of Oil and Gas

AUG 0 3 2015

WV Department of Environmental Protection

Operator Well No. Yurigan 4H

STATE OF WEST VIRGINIA DEPARTMENT OF ENVIRONMENTAL PROTECTION, OFFICE OF OIL AND GAS NOTICE OF INTENT TO DRILL

WAIVER

Pursuant to W. Va. Code § 22-6A-16(b), at least ten days prior to filing a permit application, an operator shall, by certified mail return receipt requested or hand delivery, give the surface owner notice of its intent to enter upon the surface owner's land for the purpose of drilling a horizontal well: *Provided*, That notice given pursuant to subsection (a), section ten of this article satisfies the requirements of this subsection as of the date the notice was provided to the surface owner. *Provided, however*, That the notice requirements of this subsection may be waived in writing by the surface owner. The notice, if required, shall include the name, address, telephone number, and if available, facsimile number and electronic mail address of the operator and the operator's authorized representative.

Surface Owner Waiver:

I, <u>Statoil USA Onshore Properties Inc</u>, hereby state that I have read the notice provisions listed above and hereby waive the notice requirements under West Virginia Code § 22-6A-16(b) for the tract of land as follows:

State:	West Virginia	LITMANIA D 92	Easting:	519009.57
County:	Tyler	——— UTM NAD 83	Northing:	4372154.65
District:	Ellsworth	Public Road Acc	cess:	CR 11 and 34/3
Quadrangle:	Shirley - Sec. 3	Generally used t	farm name:	Yurigan Farm
Watershed:	Elk Fork			
Name: Statoil	USA Onshore Properties Inc.	Signature:	alle	Bullet
Address: 2103	3 CityWest Blvd. Suite 800	_		$\langle \langle$
Houston, Texas 7	77042	Date: 07/21	/2015	3
Name: Statoil Address: 2103	USA Onshore Properties Inc. 8 CityWest Blvd. Suite 800	Signature: Date: 07/21	12015	Bulief

Oil and Gas Privacy Notice:

The Office of Oil and Gas processes your personal information, such as name, address and telephone number, as part of our regulatory duties. Your personal information may be disclosed to other State agencies or third parties in the normal course of business or as needed to comply with statutory or regulatory requirements, including Freedom of Information Act requests. Our office will appropriately secure your personal information. If you have any questions about our use or your personal information, please contact DEP's Chief Privacy Officer at <u>depprivacyofficen@wv.gov</u>.

RECEIVED Office of Oil and Gas

AUG 0 3 2015

WV Department of Environmental Protection 10/30/2015

YURIGAN 4H - OWNERS ATTACHMENT

Coal Owners - 62

John Wayne Weekley Route 1, Box 352 New Martinsville, WV 26155

Denver E. Haught 112 Winters Drive Ripley, WV 25271

Patricia Carol Fonner 520 Ashwood Drive Newport News, VA 23602

Linda Kathryn Lee 1292 Edgefield Road York, SC 29745

Norma Louise Franks 4 West Askren Street Uniontown, PA 15401

Carolyn Williams Route 1, Box 354 Middlebourne, WV 26149

Ernest E. Black Rural Route 3, Box 209 V Wheeling, WV 26003

Jacqueline H. Posey 44 Center Avenue Wheeling, WV 26003

Robert E. Weekley 3842 Quaker Ridge Street Zephyr Hills, FL 33542

Almeda S. James V 1009 North Breens Bay Road Oconomowoc, WI 53066

Duane Clark HC 69, Box 6 Alma, WV 26320 RECEIVED Office of Oil and Gas

AUG 0 3 2015

WV Department of Environmental 10/30/2015

Mark A. Schafer 8793 Stonehenge Circle Pickerington, OH 43147

Gail A. Mason 41 Snowmass Court O'Fallon, MO 63368

Cynthia M. Sax (Schafer) 12029 Rutherglen Place Bristow, VA 20136

David C. Schafer 9393 Deer Ridge Mentor, OH 44060

James F. Clark 111 Shasta Cove Georgetown, TX 78628

Sharon E. Fonnest 1543 North Main Street Niles, OH 44446

Mark Fletcher 501 4th Street V Middlebourne, WV 26149

Michael C. Fletcher 344 Caines Boulevard V Winchester, KY 40391

Matthew C. Fletcher 764 Virginia Road Marion, NC 28752

Lewis A. Clark 7115 Merrimac Drive McLean, VA 22101

Mary Elizabeth Clark 118 Rebrook Street Clarksburg, WV 26301 RECEIVED Office of Oil and Gas

AUG 0 3 2015

WV Department of Environmental Protection

Clyde B. Ross, Jr. State Route 534, Box 134 Damascus, OH 44619

Randy Caplinger 6204 Larkhall Drive Madison, OH 44057

Sandra K. Haught Byham 19643 Arthur Street #205C Meadville, PA 16335

Nichole J. Tremblay 1820 Mohawk Avenue Warren, PA 16365

Kevin R. Kiser 20790 Route 6 Warren, PA 16365

John R. Kiser 96 Pleasant Drive Warren, PA 16365

Kit A. Kiser 303 Wilderness Trailer Park Clarendon, PA 16313

Norman L. Kiser 4603 Buffalo Road, Apartment 4 V Erie, PA 16510

Jean Ann Gaul 211 49th Avenue West Bradenton, FL 34207

John Frederick Gaul 211 49th Avenue West Bradenton, FL 34207

Lisa Hare Cutchin 6104 Spring Meadow Lane Frederick, MD 21701 RECEIVED Office of Oil and Gas

AUG 0 3 2015

WV Department of Environmental Protection

Karen Lynch 667 Raymond Drive V Lewiston, NY 14092

Edward Lynch 4561 Townline Road Ransonville, NY 14131

Mary Jean Buddenhagen 6824 Grauer Road Niagara Falls, NY 14305

Thomas Lynch 667 Raymond Drive Lewiston, NY 14092

Michael Lynch 816 22nd Street Niagara Falls, NY 14301

Virginia Irene Patton 10850 Green Mountain Circle, Unit 411 Columbia, MD 21044-2478

Deborah Mann 4455 Taylor Drive Niagara Falls, NY 14304

Holly Hill Campbell 101 Tudor Drive Williamsburg, VA 23188

Brown Memorial Park Avenue United Presbyterian Church 1316 Park Avenue Baltimore, MD 21217

Helen Gaull Boyll 50 Capron Street Danielson, CT 06239

John J. Lynch 602 78th Street Niagara Falls, NY 14304 RECEIVED Office of Oil and Gas

AUG 0 3 2015

WV Department of Environmental Protection

Douglas Morrison Padrutt 4503 SAucon Valley Court V Alexandria, VA 22312

James Lynch 2930 Ontario Avenue Niagara Falls, NY 14305

Lura Padrutt Griffiths 4515 SE 30th Avenue *V* Portland, OR 97202

Rhonda F. Bruich 154 Owings Street Weirton, WV 26062

Robert Alan Ross 213 Louise Lane Toano, VA 23168

Richard Harold Ross 8810 Pocahontas Trail, Trailer 44 Williamsburg, VA 23185

Roger W. Ross 364 Lynchburg Drive Newport News, VA 23606

Ronald Paul Ross 16852 Polish Town Road Lanexa, VA 23089

James Madison University 605 Port Republic Road V Harrisonburg, VA 22801

Christine Gay 5010 Toucan Lane Kernersville, NC 27284

Joseph Vann Edwards 75 Salem Drive Pinehurst, NC 28374 RECEIVED Office of Oil and Gas

AUG 0 3 2015

WV Department of Environmental Protection

Vincent Mitchell Edwards 416 Charleston Drive Clayton, NC 27527

Carl F. Haught 815 Mitchell Street Calvert, TX 77837

Norman R. Haught 14769 S. Norrisville Road V Meadville, PA 16335

Ricky D. Haught 18337 Southwood Drive Meadville, PA 16335

Louie W. Haught 1045 Menis Road Weimar, TX 78962

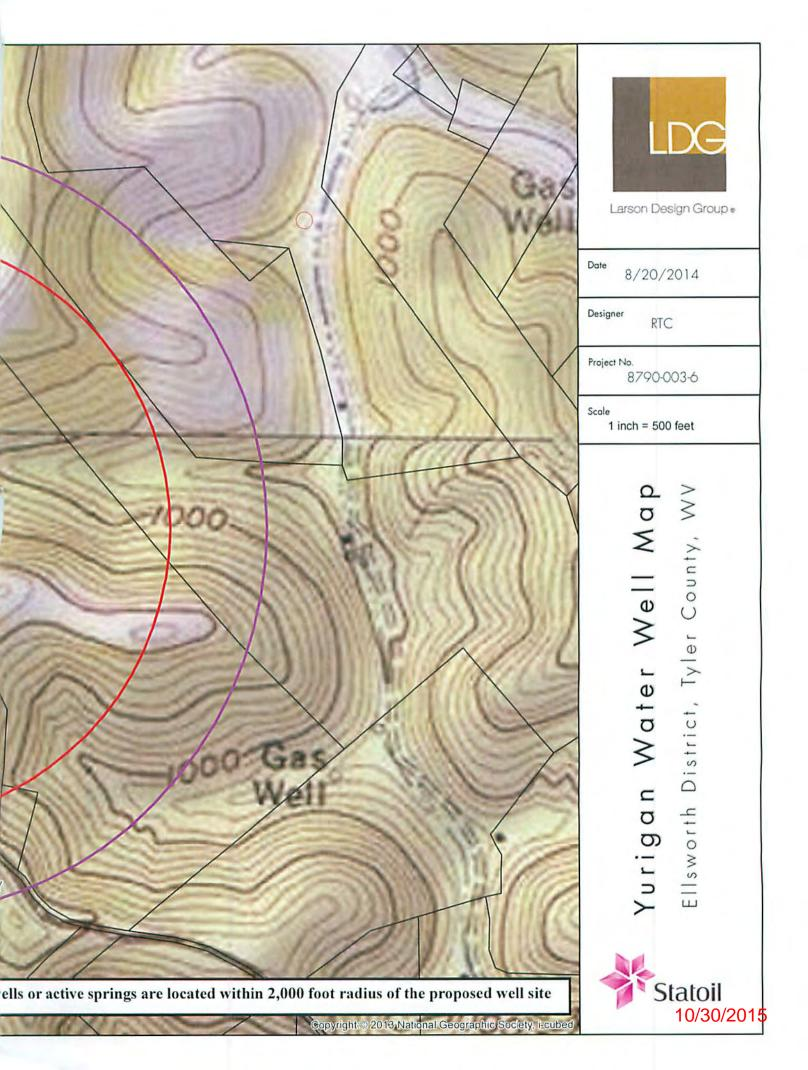
Margaret L. Haught 17223 Kiowa River Lane Houston, TX 77095

Frances Joanne Kimble 103 Field Court Harbinger, NC 27941

> RECEIVED Office of Oil and Gas

> > AUG 0 3 2015

WV Department of Environmental Protection 10/30/2015



KINGSLEY RIDGE RD_ WV COUNTY ROUTE 34

AUG 0 8

Legend

- Located Water Wells
 Yurigan Well Pad
 Yurigan Access Road
 - rangan, toooco nouu
 - 1500' Water Well Radius
 - 2000' Water Well Radius

RECEIVE INACTIVE WATER WELLS (CONTACT ERNIE WEEKLE fice of Oil 37813-773-3142)

2015

WV Department of Environmental ProtectionNo active water

Path: P:\8790\8790-003-6 Yurigan (WV-6)\DATAMAPS\Yurigan Water Well Map.mxd

1.1.1

REL

Gas Wet

Operator Well No. Yurigan 4H

STATE OF WEST VIRGINIA DEPARTMENT OF ENVIRONMENTAL PROTECTION, OFFICE OF OIL AND GAS NOTICE OF PLANNED OPERATION

Notice Time Requirement: notice shall be provided no later than the filing date of permit application. Date of Notice: 07/27/2015 Date Permit Application Filed: 7/31/15

Delivery method pursuant to West Virginia Code § 22-6A-16(c)

CERTIFIED MAIL	HAND
RETURN RECEIPT REQUESTED	DELIVERY

Pursuant to W. Va. Code § 22-6A-16(c), no later than the date for filing the permit application, an operator shall, by certified mail return receipt requested or hand delivery, give the surface owner whose land will be used for the drilling of a horizontal well notice of the planned operation. The notice required by this subsection shall include: (1) A copy of this code section; (2) The information required to be provided by subsection (b), section ten of this article to a surface owner whose land will be used in conjunction with the drilling of a horizontal well; and (3) A proposed surface use and compensation agreement containing an offer of compensation for damages to the surface affected by oil and gas operations to the extent the damages are compensable under article six-b of this chapter. (d) The notices required by this section shall be given to the surface owner at the address listed in the records of the sheriff at the time of notice.

Notice is hereby provided to the SURFACE OWNER(s)

(at the address listed in the records of the sheriff at the time of notice):

Name: Statoil USA Onshore Properties Inc.	Name:
Address: 2103 CityWest Blvd. Suite 800	Address:
Houston, Texas 77042	

Notice is hereby given:

WW-6A5 (1/12)

Pursuant to West Virginia Code § 22-6A-16(c), notice is hereby given that the undersigned well operator has developed a planned operation on the surface owner's land for the purpose of drilling a horizontal well on the tract of land as follows:

State:	West Virginia	Easti	ng: 519009.57
County:	Tyler	UTM NAD 83 North	hing: 4372154.65
District:	Ellsworth	Public Road Access:	CR 11 and CR 34/3
Quadrangle:	Shirley - Sec. 3	Generally used farm na	ame: Yungan Farm
Watershed:	Elk Fork		

This Notice Shall Include:

Pursuant to West Virginia Code § 22-6A-16(c), this notice shall include: (1)A copy of this code section; (2) The information required to be provided by W. Va. Code § 22-6A-10(b) to a surface owner whose land will be used in conjunction with the drilling of a horizontal well; and (3) A proposed surface use and compensation agreement containing an offer of compensation for damages to the surface affected by oil and gas operations to the extent the damages are compensable under article six-b of this chapter. Additional information related to horizontal drilling may be obtained from the Secretary, at the WV Department of Environmental Protection headquarters, located at 601 57th Street, SE, Charleston, WV 25304 (304-926-0450) or by visiting <u>www.dep.wv.gov/oil-and-gas/pages/default.aspx</u>.

Well Operator:	Statoil USA Onshore Properties Inc.	Address:	2103 CityWest Blvd. Suite 800	
Telephone:	713-918-8200		Houston, Texas 77042	
Email:	bekw@statoil.com	Facsimile:	713-918-8290	

Oil and Gas Privacy Notice:

The Office of Oil and Gas processes your personal information, such as name, address and telephone number, as part of our regulatory duties. Your personal information may be disclosed to other State agencies or third parties in the normal course of business or as needed to comply with statutory or regulatory requirements, including Freedom of Information Act requests. Our office will appropriately secure your personal information. If you have any questions about our use or your personal information, please contact DEP's Chief Privacy Officer at depprivacyofficer@wv.gov.

Office of Oil and Gas

AUG 0 3 2015

WV Department of Environmental Protection

STATE OF WEST VIRGINIA DEPARTMENT OF ENVIRONMENTAL PROTECTION, OFFICE OF OIL AND GAS NOTICE OF INTENT TO DRILL

WAIVER

Pursuant to W. Va. Code § 22-6A-16(b), at least ten days prior to filing a permit application, an operator shall, by certified mail return receipt requested or hand delivery, give the surface owner notice of its intent to enter upon the surface owner's land for the purpose of drilling a horizontal well: *Provided*, That notice given pursuant to subsection (a), section ten of this article satisfies the requirements of this subsection as of the date the notice was provided to the surface owner. *Provided*, *however*, That the notice requirements of this subsection may be waived in writing by the surface owner. The notice, if required, shall include the name, address, telephone number, and if available, facsimile number and electronic mail address of the operator and the operator's authorized representative.

Surface Owner Waiver:

I, <u>Statoil USA Onshore Properties Inc.</u>, hereby state that I have read the notice provisions listed above and hereby waive the notice requirements under West Virginia Code § 22-6A-16(b) for the tract of land as follows:

West Virginia	LITNANIAD 92	Easting:	519009.57	_
Tyler	UTM NAD 85	Northing:	4372154.65	_
Ellsworth	Public Road Acc	cess:	CR 11 and 34/3	_
Shirley - Sec. 3	Generally used f	farm name:	Yurigan Farm	
Elk Fork				
SA Onshore Properties Inc.	Signature:	Tothe	Buliet	
CityWest Blvd. Suite 800				
042	Date: 07/21/	/2015	2	
	Tyler Ellsworth Shirley - Sec. 3 Elk Fork SA Onshore Properties Inc. CityWest Blvd. Suite 800	Tyler UTM NAD 83 Ellsworth Public Road Acc Shirley - Sec. 3 Generally used f Elk Fork Signature:	Tyler UTM NAD 83 Northing: Ellsworth Public Road Access: Shirley - Sec. 3 Generally used farm name: Elk Fork Signature: SA Onshore Properties Inc. Signature: CityWest Blvd. Suite 800 Signature:	Tyler UTM NAD 83 Northing: 4372154.65 Ellsworth Public Road Access: CR 11 and 34/3 Shirley - Sec. 3 Generally used farm name: Yurigan Farm Elk Fork Signature: With Suite 800

Oil and Gas Privacy Notice:

The Office of Oil and Gas processes your personal information, such as name, address and telephone number, as part of our regulatory duties. Your personal information may be disclosed to other State agencies or third parties in the normal course of business or as needed to comply with statutory or regulatory requirements, including Freedom of Information Act requests. Our office will appropriately secure your personal information. If you have any questions about our use or your personal information, please contact DEP's Chief Privacy Officer at <u>depprivacyofficer@wv.gov</u>.

RECEIVED Office of Oil and Gas

AUG 0 3 2015

WV Department Environmental Pro

09502300



WEST VIRGINIA DEPARTMENT OF TRANSPORTATION

Division of Highways

1900 Kanawha Boulevard East • Building Five • Room 110 Charleston, West Virginia 25305-0430 • (304) 558-3505

Earl Ray Tomblin Governor Paul A. Mattox, Jr., P. E. Secretary of Transportation/ Commissioner of Highways

July 14, 2015

James A. Martin, Chief Office of Oil and Gas Department of Environmental Protection 601 57th Street, SE Charleston, WV 25304

Subject: DOH Permit for the Yurigan Pad Tyler County Yurigan 4H

Dear Mr. Martin,

The West Virginia Division of Highways has issued Permit # 06 -2014-0554 for the subject site to Statoil USA Onshore Properties Inc. for access to the State Road for the well site located off of Tyler County Route 34 SLS.

The operator has signed a STATEWIDE OIL AND GAS ROAD MAINTENANCE BONDING AGREEMENT and provided the required Bond. This operator is currently in compliance with the DOH OIL AND GAS POLICY dated January 3, 2012.

Very Truly Yours,

Jan K. Clayton

Gary K. Clayton Regional Maintenance Engineer Central Office Oil &Gas Coordinator RECEIVED Office of Oil and Gas

AUG 0 3 2015

WV Department -Environmental Protect

Cc: Courtney Battle Statoil USA Onshore Properties Inc. CH, OM, D-6 File

10/30/2015

E.E.O.JAFFIRMATIVE ACTION EMPLOYER

Frac Additives

BIO CI	BIO CLEAR 2000			
	Components	CAS#		
	Polyethylene Glycol	25322-68-3		
	2,2-dibromo-3-nitrilopropionamide	10222-01-2		
BUFFE	R .			
	Sulfamic Acid	5329-14-6		
ACID				
	Hydrochloric Acid	7647-01-0		
BREAK	KER			
	Sucrose	57-50-1		
	Ethylene Glycol	107-21-1		
INHIBITOR				
	Ethoxylated Nonylphenol	68412-54-4		
	Dimethylcocoamine	68607-28-3		
	Ethylene Glycol	107-21-1		
	Glycol Ethers	111-76-2		
	Methanol	67-56-1		
	Propargyl Alcohol	107-19-7		
SCALE INHIBITOR				
	Ethylene Glycol	107-21-1		

RECEIVED Office of Oll and Gas

AUG 03 2015

WV Department of Environmental Protec

FRICTION REDUCER

	Sodium Chloride	7647-14-5
	Ammonium Chloride	12125-02-9
	Petroleum Distillates	64742-47-8
	Alcohols, C12-16, Ethoxylated	68551-12-2
SAND		
	Crystalline Silica (quartz)	14808-60-7
	Aluminum Oxide	1344-28-1
	Iron Oxide	1309-37-1
	Titanium Oxide	13463-67-7
GEL		
	Gelling Agent & Hydrocarbons	64742-96-7

RECEIVED Office of Oil and Gas

AUG 0 3 2015

WV Department of Environmental Protection YURIGAN (02-006) WELL PAD SITE SITE DESIGN AND CONSTRUCTION PLANS

EROSION AND SEDIMENT CONTROL PLANS

ELLSWORTH DISTRICT, TYLER COUNTY, WEST VIRGINIA ELK FORK RUN WATERSHED

LOCATION COORDINATES ACCESS ROAD ENTRANCE LATTUDE. 29 494768 LONCITUDE -80.777496 (NAD 83) N 4571701.24 E 519132.13 (UTM 20M 17 MITTERS NAD 83)

CENTER OF WELL PAD LATILDE: 39 498819 LONDITUDE: -80 778709 (NAD 83) N 4372134.68 E 519025.82 (UTM 20NE 17 METERS NAD 83).

CENERAL DESCRIPTION DECESS ROACIES AND COMBRED WELL AND FACILITES PAG ARE BEING CONSTRUCTED TO AD IN THE DEVILCEMENT OF MONDUAL MARCELLUS SHARE DAS WELLS.

NDS.UTUTY.STATEMENT PROJECT DESIGN TOKET # TATERESORT IN ADDIEDN, MOST UTUTY WILL BE CONTACTOR FINDER TO THE START OF CONTINUETOR THIS PROJECT.

ENTRANCE PERMIT W-2014-0004 ISSUED 09/25/2014 FCR WELL SITE ACCESS. EXPRES 09/25/2015 UNLESS WENEWED.

DESTEMBLICAL MOTE A DESTEMBLICAL MATERIATION OF THE PROPOSED SITE WAS PERFORMED BY LARSON DESCH OPOUR DN A DESTEMBLICAL MISTIGRATION OF THE REPORT PERFORMED BY LARSON DESCH OPOUR WI JAAV, 2014 REFLICETS THE STULING OF THE SUBJECTATE WAS TRADAL OF A MOTBALTION AND RESOLUTIONATIONS WEEK USED IN THE PERFARATION OF SHEET PLANS. PLANS REFLIC TO THE PERLIMARY CONTENTIAL NETWINKTON FF. UNGEDN RESOLUTION COLORIT ON AND/CONTENL RESOLUTION. KA NEEDD

PROJECT CONTACTS

OPERATOR STATOL 2103 CITY WEST BLVD., SUITE BOO HOUSTON, TX 77042 PHONE: (713) 915-8200

CENT LONG + MANAGER, CIVE CONSTRUCTION CITICE (713) 483-2617 CELL: (713) 261-9623

RESTRICTIONS NOTES. 1. THERE ARE NO PURITIONAL STREAMS, LANES, PONDS, DR RESERVORS WITHIN 100 FEET OF THE WELL PAG NAS LED.

2 THERE ARE NO NATURALLY PRODUCING THOUT STIEANS WITHIN SOU FEET OF THE WILL PAS AND LOD. 3 THERE ARE NO OROUNDWATER INTAKE OR PUBLIC WATER SUPPLY FACEITIES WITHIN 1000 FEET DE THE WELL PAD AND LOD.

A THERE ARE NO APPARENT EXISTING WATER WELLS OF OFWELDED SPRINGS WITHIN 250 FEET OF THE

WELL(S) BEING DRELED.

S THERE ARE NO OCCUPED DWELLING STRUCTURES WITHIN 625 FEET OF THE CENTER OF THE WELL PAD

6 THERE ARE NO ADRICULTURAL BUILDINGS LARGER THAN 2,500 SQUARE FEET WITHIN 525 FEET OF THE CLIVIER OF THE MILL PAD

PARCEL DISTURBANCE

ENTERING LODINTRATING TOTAL LANTS OF DISTURBANCE = 13.3 AC DISTURBANCE ON PROPERTY OF STATON (PARCEL 2-17-52) = 12.0 AC DISTURBANCE ON PROPERTY OF STATON (PARCEL IO UNASSIGNED) = 1.3 AC

ACCESS ROAD AND PAD DISTURBANCES

TOTAL LAWTS OF DISTUMMANCE = 13.3 AC WELL PAD DISTUMBANCE = 8.3 AC ACCESS ROAD DISTUMBANCE = 5.0 AC



22					

 COVER SHEET	

EXISTING CONCITIONS

- OVERALL PLAN SHEET INDEX & VOLUMES
- 0-7 EROSON & SEDMENTATION CONTROL FLAN WELL PAD UNADING PLAN AND CONTAINMENT PLAN
- . FACLITES LAYOUT
- -5
- 10-12 ACCESS ROAD CROSS SECTIONS 1.5 WELL PAD CROSS SECTIONS.
- 14 STOCKPILE PROFILES AND SECTIONS
- 15-17 CONSTRUCTION DETAILS
- 18-18 RECLAMATION PLAN

CELEM. EXPERIENCE ON NOTES, AND REFERENCE DAGRAMS, ATTACHE MERTO HAVE BEEN PREPARED IN ACCORDANCE WITH THE WEST WHOMA CODE OF STATE RULES, DIVISION OF INVERSIONAL PREPERCIPA, OFFICE OF ON LAND GAS COS 35-8

MISS Utility of West Virginia
1-800-245-4848
West Virginia State Law
(Section XIV: Chopter 24-C)
Requires that you call two
business days before you dig in
the state of West Virginia.
IT'S THE LAWL



arson Design Ga

2005

229

12 5 5

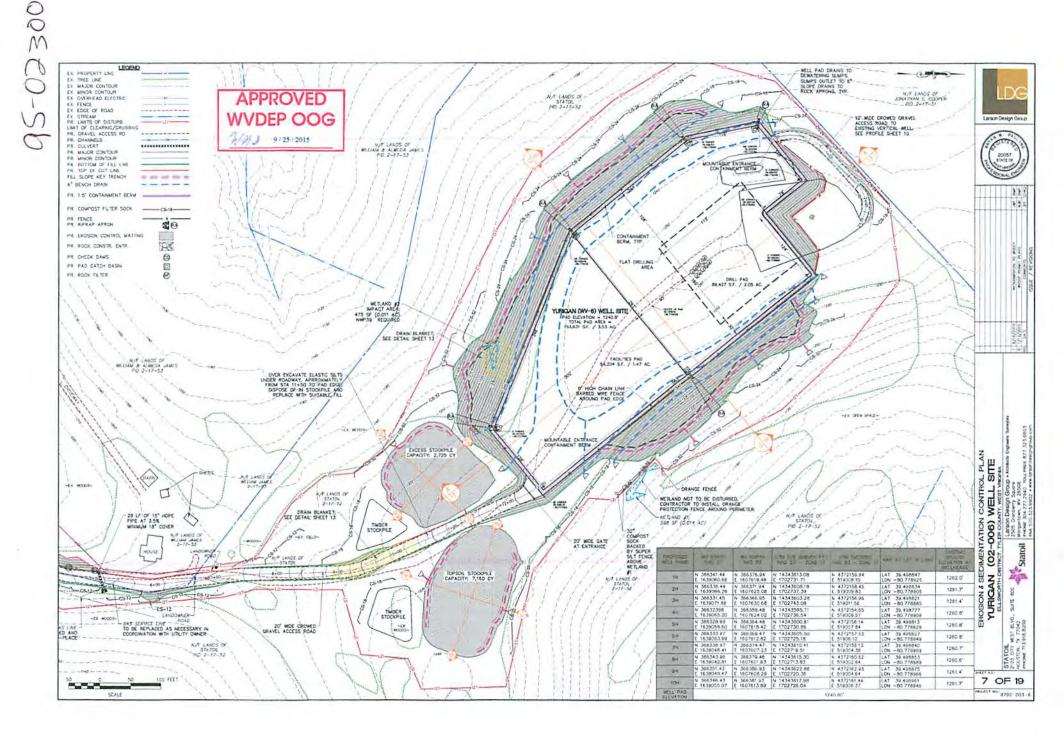
25

SITE





		1	E Contraction of the second se	NNN NNN	and the second		SHEET 06) WELL SI	Larson Design Group - A 2205 Denterry Saves Wargertorr, WY 2500 Prese 304 277 250 T0LL FAA 575 123 5502 Vev/lar
AND STATE	WY HOW TH	Ho HORDI	1/14 (05 308/17 (1) bell 27 - 725/ (1)	UNA (URTERS) 	yraq qili na, a cibaci	TRETING (200,000 ELEVATOR 4	COVER (02-0	Statol
14	N 386341.44 [1639063.66	N 386376.94 (1607619.48	N 14343613.08	N 4312159.94 E 51900A to	LAT 39.495847 LON - 80.776825	1282.0	Z	Za
24	N 366336.44 E 1832066.26	N 366371.94 E 1607625.08	N 14343608.18 E 1702737.39	N 4372158 43 £ 512009.83	LAT 39.4968.54 LON -80.778805	1261.7	YURIGAN	8
84	N 366331.45 E 1639071.66	N 368386.95 £ 1607830.68	N 14343603.28 E 1702743.08	N 4372156.96 E 519011.56	LAT 39.498821 LON -80.778885	1281.4'	1 X	Sure e
44	N 36532398 E 1639065.20	N 366359.48 E 1607824.02	N 14343595.71 E 1702736.54	N 4372154.85	LAT 39.498777 LON - 83.778908	1265.8	2	
54	N 386328.95 E 1639059.60	N 355354.48 C 1607515.42	N 14343600.61 E 1702730.86	N 4372156.14 6 519007.64	LAT 39.496813 LON -80.776929	1250.81	1 1	CAN DO DO
- 44	N 386333.47 £ 1639053.99	N 385369.47 E 1807812.82	N 14343605.50 E 1702725.18	* 4372157.83 6 51906.10	LAT 39.498821 LDN -80.778949	1280.8'	1	12.72 17.72 31.6.8
70	N 385338 97 E 1639048.41	N 386374.47 E 1607607.23	N 14343610.41 E 1702719.51	N 4372159.13 E 519004.38	LAT 39.498840 LON - 80.778969	1250.7	1	
Bit	N 366343.96 E 1639042.81	N 365379.48 £ 1807601.63	N 14343615.30 E 1702713.83	N 4372160.82 E 519002.84	LAT 39.498853 LON -80.778889	1250.6*		STATOR.
81	N 356351.45 E 1638040.47	4 368386.93 1 1807608.29	N 14343622.88	N 4372162.93 E 519004.64	LAT 39.498875 LON - 80.778966	1261.4		0021
101	N 368348.43 £ 1639055.07	N 568381 83 6 1807813 89	N 14343617.98 E 1702725.04	5 4372151.44	LAT 39.496951 LON -80.778945	1251.7	110	F 19
BELL PAD BLLYATICH		1	4.0	40.80	Lease - and readers		***********	3790-003-6



VELL PAD SITE v9502300 **RUCTION PLANS** Larson Design Group CONTROL PLANS UNTY, WEST VIRGINIA TERSHED WEST VIRGINIA COUNTY MAP MAPS Party of 52 PROPOSED SITE PERMIT PLANS OWNEN WUDEP 7/13/2015 DATE ELL 0 9 WVDOH COUNTY ROAD MAP Surveyors 2000 TOLL FREE 877.323.6603 Engineers Larson Design Group - Arthlacta En 2505 Cranberty Square Morganteer, WV 2509 PHONE 304, 177,2940 TOUL FREE 877, FAX 5/0,32,3902 - ****-lorsondesign STTE ELLEWORTH DISTRICT, TYLER COUNTY, WEST VRIGINIA FROL NOTES (02-006) WELL : VOLUMES NTROL PLAN CONTAINMENT PLAN COVER SHEET SCALE: 1"= 5000 Statoil EXISTING GROUND ELEVATION AT WELLHEADS PROPOSED WELL NAME WV NORTH NAD 27 NAD 83 UTM (US SURVEY FT.) NAD 27 - ZONE 17 UTM (METERS) NAD 83 - ZONE 17 NAD 83 LAT & LONG 366341.44 N 366376.94 E 1607619.48 N 14343613.08 E 1702731.71 N 4372159.94 E 519008.10 LAT 39.498847 LON -80.778925 1H YURIGAN 1252.0 366336.44 366371.94 N 14343608.18 E 1702737.39 N 4372158.45 E 519009.83 LAT 39.498834 LAT REFERENCE DIAGRAMS ACCORDANCE WITH THE ION OF ENVIRONMENTAL 55-8 2H NE 800 1261.7 366331.45 1639071.86 N 366366.95 E 1607630.68 N 14343603.28 E 1702743.08 N 4372156.96 E 519011.56 LAT 39.498821 LON -80.778885 2103 CITY MEST BLVD., SUITE HOUSTON, TX 77042 PHONE 713,916.8200 3H 1261,4 N 356359.48 E 1607624.02 N 14343595.71 E 1702736.54 N 4372154.65 E 519009.57 LAT 39.498777 LON -80.778908 36632398 1639065.20 4H 1260.8 N 365328.98 E 1639059.60 N 14343600.61 E 1702730.86 N 4372156.14 E 519007.84 LAT 39.498813 LON -80.778929 N 366364.48 E 1607618.42 5H 1260.8 Virginia N 366333.97 E 1639053.99 N 366369.47 E 1607612.82 AT 39.498827 ON -80.778949 N 14343605.50 E 1702725.18 N 4372157.63 E 51906.10 6H 1260.8 N 366338.97 E 1639048.41 N 366374.47 N 14343610.41 E 1607607.23 E 1702719.51 N 4372159.13 E 519004.38 LAT 39.498840 7H STATOIL 2103 CITY 1260 7 LON -80.778969 LAT 39.498853 LON -80.778989 366343.96 N 366379.46 E 1607601.63 N 14343615.30 E 1702713.83 N 4372160.62 E 519002.64 BH N 1260 6 N 365351.43 E 1639049.47 N 366386.93 N 14343622.88 E 1607608.29 E 1702720.36 N 4372162.93 E 519004.64 39.498875 you dig in LAT 9H 1261 4 LON -80.778966 N 366346.43 E 1639055.07 N 366381.93 N 14343617.98 E 1607613.89 E 1702726.04 LAT 39.498961 LON -80.778946 N 4372161.44 E 519005.37 1 **OF 18** 10H 1261.7 WELL PAD DECT 1240.80 0/30/2015

848 te Law er 24-C) call two Virginia. WH

YURIGAN (02-006) \

SITE DESIGN AND CONS FROSION AND SEDIMENT

ELLSWORTH DISTRICT, TYLER C ELK FORK RUN WA

USGS 75 SHIFLEY OUA



SHEET IN	SHEET INDEX						
7	COVER SHEET						
2-3	CONSTRUCTION AND E&S C						
4	EXISTING CONDITIONS						
5	OVERALL PLAN SHEET INDE						
6-7	EROSION & SEDIMENTATION						
8	WELL PAD GRADING PLAN						
9	FACILITIES LAYOUT						
10-12	ACCESS ROAD CROSS SECT						
13	WELL PAD CROSS SECTIONS						
14-16	CONSTRUCTION DETAILS						
17-18	RECLAMATION PLAN						

SCALE: 1*+2000

DESIGN CERTIFICATION THE DRAWINGS, CONSTRUCTION NOTES, AN ATTACHED HERETO HAVE BEEN PREPARED WEST VIRGINA CODE OF STATE RULES, DI PROTECTION, OFFICE OF OIL AND GAS CSI

10/30/2015

MISS Utility of We: 1-800-245-West Virginia St. (Section XIV: Chap Requires that you business days befor the state of Wes IT'S THE LA

noirceron9 Istnemnonuna WY Department of

SIGC 8 0 90A

Office of Oll and Gas

RECEIVED

LOCATION COORDINATES

ACCESS ROAD ENTRANCE LATITUDE: 39 494766 LONGITUDE -80.777496 (NAD 83) N 4371701 24 E 519132 13 (UTM ZONE 17 METERS NAD 83)

CENTER OF WELL PAD LATITUDE: 39.498619 LONCITUDE: -80.778709 (NAD 83) N 4372134.66 E 519026.82 (UTM ZONE 17 METERS NAD 83)

CENERAL DESCRIPTION THE ACCESS ROAD(S) AND COMBINED WELL AND FACULTIES PAD ARE BEING CONSTRUCTED TO AID IN THE DEVELOPMENT OF INDIVIDUAL WARCELLUS SHALE GAS WELLS.

MISS UTILITY STATEMENT

PROJECT DESIGN TICKET # 1412625097. IN ADDITION, MISS UTILITY WILL BE CONTACTED BY THE CONTRACTOR PRIOR TO THE START OF CONSTRUCTION FOR THIS PROJECT.

ENTRANCE PERMIT

WVDDH MM-109 PERMIT #5-2014-0554 ISSUED 09/25/2014 FOR WELL SITE ACCESS EXPIRES 09/25/2015 UNLESS RENEWED.

ENVIRONMENTAL NOTES

ENVIRONMENTAL NOTES WEILAND DELINEATIONS WERE PERFORMED BETWEEN APRIL 12 TO APRIL 16, 2014 BY LARSON DESIGN GROUP TO REVIEW THE SITE FOR WATERS AND WEILANDS THAT ARE MOST LIKELY WITHIN THE REGULATORY PURVEW OF THE U.S. ARMY CORPS OF ENGINEERS (USACE) AND/OR THE WEST VIRGINIA DEPARTMENT OF ENVIRONMENTAL PROTECTION (WVDEP). THE YURIGAN (WV-6) JURISDICTIONAL STREAMS & WELANDS MAPS WERE REFARED BY LARSON DESIGN GROUP AND SUMMARIZE THE RESULTS OF THE FIELD DELINEATION. THE WAPS DO NOT, IN ANY WAY, REPRESENT A JURISDICTIONAL DETERMINATION OF THE LANDWARD UMITS OF WATERS AND WETLANDS WHICH MAY BE REGULATED BY THE USACE OR THE WORDP. IT IS STRONGLY PROPERTY DESCRIBED HEREN. THE DEVELOPER SHALL OBTAIN THE APPROPRIATE PERMITS FROM THE FEDERAL AND/OR STATE REGULATORY AGENCIES PROR TO ANY PROPOSED IMPACTS TO WATERS OF THE U.S., INCLUDING WETLAND FILLS AND STREAM CROSSINGS.

GEOTECHNICAL NOTE

GEDITURINGAL INVESTIGATION OF THE PROPOSED SITE WAS PERFORMED BY LARSON DESIGN GROUP ON JUNE 9TH THROUGH JUNE 11TH, 2014. THE REPORT PREPARED BY LARSON DESIGN GROUP IN JULY, 2014. REFLECTS THE RESULTS OF THE SUBSURFACE INVESTIGATION. THE INFORMATION AND RECOMMENDATIONS WERE USED IN THE PREPARATION OF THESE PLANS, PLEASE REFER TO THE PREUMINARY GEDTECHNICAL INFORMATION BY LARSON DESIGN GROUP FOR ADDITIONAL INFORMATION, AS NEEDED.

PROJECT CONTACTS

OPERATOR: STATOL 2103 CITY WEST BLVD., SUITE BOD

HOUSTON, TX 77042 PHONE: (713) 918-8200

CUNT LONG - MANAGER, CIVIL CONSTRUCTION OFFICE (713) 485-2617 CELL: (713) 261-9633

RESTRICTIONS NOTES

THERE ARE NO PERENNIAL STREAMS, LAKES, PONDS, OR RESERVOIRS WITHIN 100 FEET OF THE WELL PAD AND LOD.

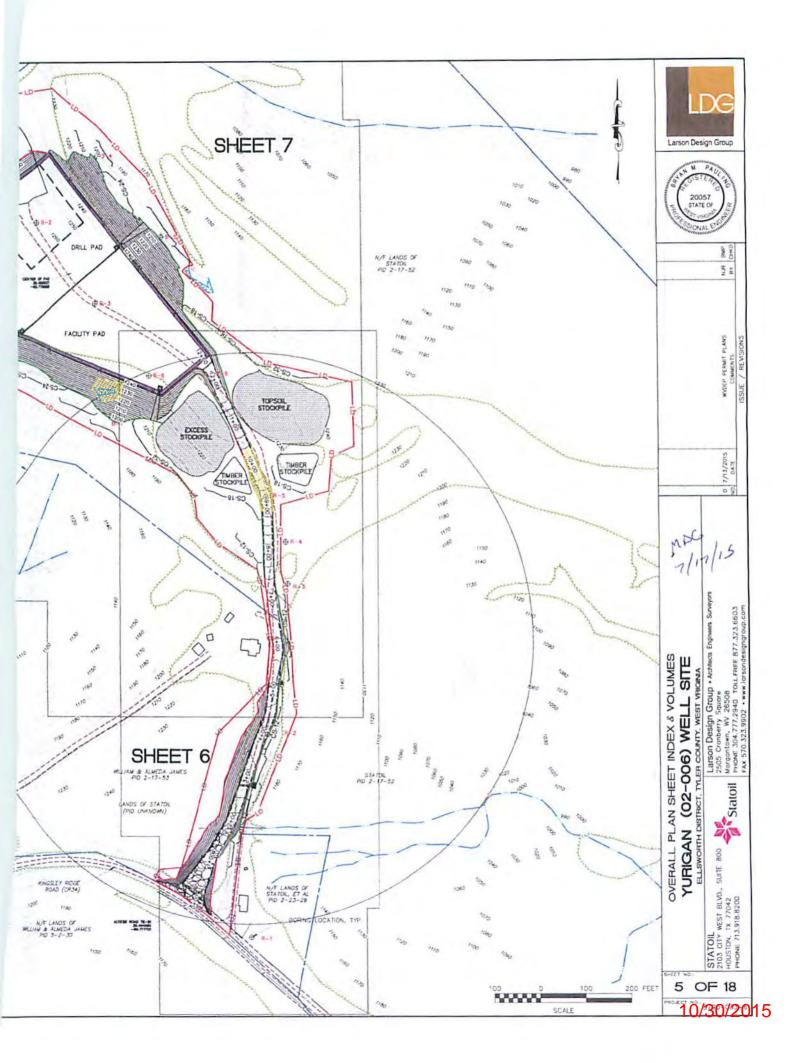
- 2 THERE ARE NO NATURALLY PRODUCING TROUT STREAMS WITHIN 300 FEET OF THE WELL PAD AND LCD.
- 3. THERE ARE NO GROUNDWATER INTAKE OR PUBLIC WATER SUPPLY FACILITIES WITHIN 1000 FEET OF THE WELL PAD AND LOD. A THERE ARE NO APPARENT EXISTING WATER WELLS OR DEVELOPED SPRINGS WITHIN 250 FEET OF THE
- WELL(S) BEING DRILLED.
- 5. THERE ARE NO OCCUPIED DWELLING STRUCTURES WITHIN 625 FEET OF THE CENTER OF THE WELL PAD
- THERE ARE NO AGRICULTURAL BUILDINGS LARGER THAN 2,500 SQUARE FEET WITHIN 625 FEET OF THE CENTER OF THE WELL PAD.

PARCEL DISTURBANCE

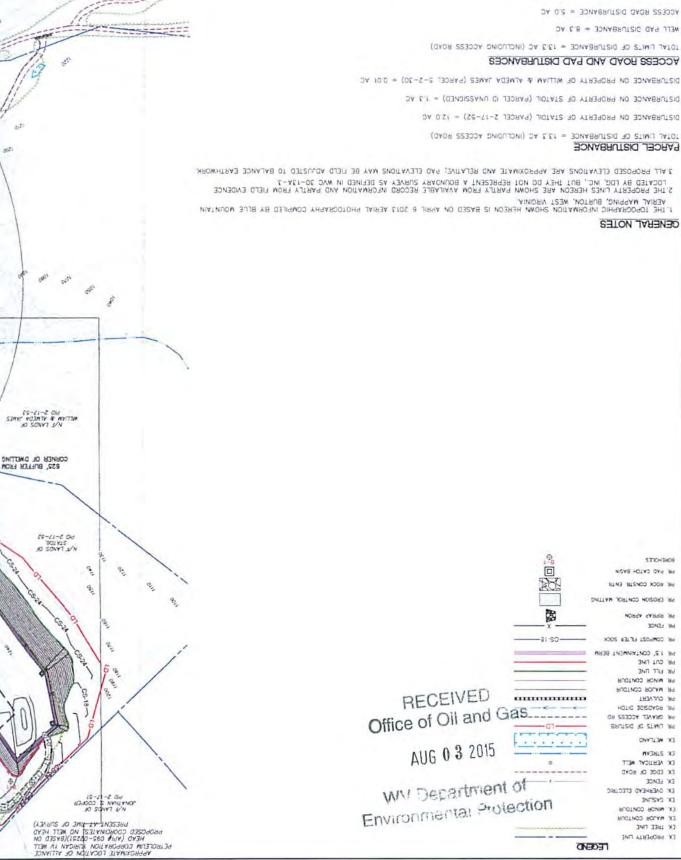
TOTAL LIMITS OF DISTURBANCE = 13.3 AC DISTURBANCE ON PROPERTY OF STATOIL (PARCEL 2-17-52) = 12.0 AC DISTURBANCE ON PROPERTY OF STATOIL (PARCEL ID UNASSIGNED) = 1.3 AC DISTURBANCE ON PROPERTY OF WILLIAM & ALMEDA JAMES (PARCEL 5-2-30) = 11.01 AC

ACCESS ROAD AND PAD DISTURBANCES

TOTAL LIMITS OF DISTURBANCE = 13.3 AC WELL PAD DISTURBANCE = 8.3 AC ACCESS ROAD DISTURBANCE = 5.0 AC



10/30/2015



ZIHERE ARE STREAM IMPACTS THAT WILL VEED TO BE PERMITTED BY THE APPEROPRIATE AGENCIES.

ADDMONAL DESIGN CONCERNS:

THE ACCESS ROAD ENTRANCE HAS BEEN DESIGNED TO AT A WINNUM ACCOMMODATE A STATOL DRILL RIG USING AUTOTURY.