

west virginia department of environmental protection

Office of Oil and Gas 601 57th Street, S.E. Charleston, WV 25304 (304) 926-0450 fax: (304) 926-0452

Austin Caperton, Cabinet Secretary www.dep.wv.gov

Friday, August 3, 2018 WELL WORK PERMIT Horizontal 6A / New Drill

EQT PRODUCTION COMPANY 625 LIBERTY AVE., SUITE 1700

PITTSBURGH, PA 15222

Re: Permit approval for WEU4H12 47-095-02510-00-00

This well work permit is evidence of permission granted to perform the specified well work at the location described on the attached pages and located on the attached plat, subject to the provisions of Chapter 22 of the West Virginia Code of 1931, as amended, and all rules and regulations promulgated thereunder, and to any additional specific conditions and provisions outlined in the pages attached hereto. Notification shall be given by the operator to the Oil and Gas Inspector at least 24 hours prior to the construction of roads, locations, and/or pits for any permitted work. In addition, the well operator shall notify the same inspector 24 hours before any actual well work is commenced and prior to running and cementing casing. Spills or emergency discharges must be promptly reported by the operator to 1-800-642-3074 and to the Oil and Gas Inspector.

Please be advised that form WR-35, Well Operators Report of Well Work is to be submitted to this office within 90 days of completion of permitted well work, as should form WR-34 Discharge Monitoring Report within 30 days of discharge of pits, if applicable. Failure to abide by all statutory and regulatory provisions governing all duties and operations hereunder may result in suspension or revocation of this permit and, in addition, may result in civil and/or criminal penalties being imposed upon the operators.

Per 35 CSR 4-5.2.g this permit will expire in two (2) years from the issue date unless permitted well work is commenced. If there are any questions, please feel free to contact me at (304) 926-0450.

James A. Martin Chief 1 Jant **WEU4H12** Operator's Well Number: Farm Name: DONNA J. PETER U.S. WELL NUMBER: 47-095-02510-00-00 Horizontal 6A New Drill Date Issued: 8/3/2018

Promoting a healthy environment.

PERMIT CONDITIONS

West Virginia Code § 22-6A-8(d) allows the Office of Oil and Gas to place specific conditions upon this permit. Permit conditions have the same effect as law. <u>Failure to adhere to the specified permit</u> conditions may result in enforcement action.

CONDITIONS

- 1. This proposed activity may require permit coverage from the United States Army Corps of Engineers (USACE). Through this permit, you are hereby being advised to consult with USACE regarding this proposed activity.
- 2. If the operator encounters an unanticipated void, or an anticipated void at an unanticipated depth, the operator shall notify the inspector within 24 hours. Modifications to the casing program may be necessary to comply with W. Va. Code § 22-6A-5a (12), which requires drilling to a minimum depth of thirty feet below the bottom of the void, and installing a minimum of twenty (20) feet of casing. Under no circumstance should the operator drill more than one hundred (100) feet below the bottom of the void or install less than twenty (20) feet of casing below the bottom of the void.
- 3. When compacting fills, each lift before compaction shall not be more than 12 inches in height, and the moisture content of the fill material shall be within limits as determined by the Standard Proctor Density test of the actual soils used in specific engineered fill, ASTM D698, Standard Test Method for Laboratory Compaction Characteristics of Soil Using Standard Effort, to achieve 95 % compaction of the optimum density. Each lift shall be tested for compaction, with a minimum of two tests per lift per acre of fill. All test results shall be maintained on site and available for review.
- 4. Operator shall install signage per § 22-6A-8g (6) (B) at all source water locations included in their approved water management plan within 24 hours of water management plan activation.
- 5. Oil and gas water supply wells will be registered with the Office of Oil and Gas and all such wells will be constructed and plugged in accordance with the standards of the Bureau for Public Health set forth in its Legislative rule entitled *Water Well Regulations*, 64 C.S.R. 19. Operator is to contact the Bureau of Public Health regarding permit requirements. In lieu of plugging, the operator may transfer the well to the surface owner upon agreement of the parties. All drinking water wells within fifteen hundred feet of the water supply well shall be flow tested by the operator upon request of the drinking well owner prior to operating the water supply well.
- 6. Pursuant to the requirements pertaining to the sampling of domestic water supply wells/springs the operator shall, no later than thirty (30) days after receipt of analytical data provide a written copy to the Chief and any of the users who may have requested such analyses.
- 7. 24 hours prior to the initiation of the completion process the operator shall notify the Chief or his designee.
- 8. During the completion process the operator shall monitor annular pressures and report any anomaly noticed to the chief or his designee immediately.
- 9. If any explosion or other accident causing loss of life or serious personal injury occurs in or about a well or well work on a well, the well operator or its contractor shall give notice, stating the particulars of the explosion or accident, to the oil and gas inspector and the Chief, within 24 hours of said accident.
- 10. During the casing and cementing process, in the event cement does not return to the surface, the oil and gas inspector shall be notified within 24 hours.

API Number: 95-02510

PERMIT CONDITIONS

11. The operator shall provide to the Office of Oil and Gas the dates of each of the following within 30 days of their occurrence: completion of construction of the well pad, commencement of drilling, cessation of drilling, completion of any other permitted well work, and completion of the well. Such notice shall be provided by sending an email to DEPOOGNotify@wv.gov.

API NO. 47-95 _ 02510

OPERATOR WELL NO. WEU4H12 Well Pad Name: WEU4

STATE OF WEST VIRGINIA DEPARTMENT OF ENVIRONMENTAL PROTECTION, OFFICE OF OIL AND GAS WELL WORK PERMIT APPLICATION

1) Well Operator: EQT Produ	uction Company	306686	Tyler	Centervill West Union
		Operator ID	County	District Quadrangle
2) Operator's Well Number: W	/EU4H12	Well	Pad Name: WE	U4
3) Farm Name/Surface Owner:	Donna J Peter	Public F	Road Access: W	N-18
4) Elevation, current ground:	1079 E	levation, propos	ed post-construc	ction: 1079
5) Well Type (a) Gas <u>x</u> Other	Oil	U	nderground Stor	age
(b)If Gas Sh	allow X	Deep		
	orizontal x		Dm H	DCB.
6) Existing Pad: Yes or No \underline{Ye}	S		1-31-1	8 7/31/2018
7) Proposed Target Formation(:				
l arget formation is Marcellus at a	depth of 5680 with th	le anticipated thickn	less to 54 feet and	anticipated target pressure of 2747 PSI
8) Proposed Total Vertical Dep	th: 6680			
9) Formation at Total Vertical I	Depth: Marcellus	S		
10) Proposed Total Measured E	Depth: 11046	_	_	
11) Proposed Horizontal Leg L	ength: 3291			
12) Approximate Fresh Water S	Strata Depths:	132, 175, 186	6, 204	
13) Method to Determine Fresh	Water Depths:	By Offset wells		
14) Approximate Saltwater Dep	oths: 1128, 1219	, 1222		
15) Approximate Coal Seam De	epths: 230, 281,	696		
16) Approximate Depth to Poss	sible Void (coal m	ine, karst, other): None reporte	
17) Does Proposed well locatio directly overlying or adjacent to		ms Yes	N	No X
(a) If Yes, provide Mine Info:	Name:			1 2018
	Depth:			Environmental Protection
	Seam:			
	Owner:			

Page 1 of 3 08/03/2018

API NO. 47-_____ ___ 02510

OPERATOR WELL NO. WEU4H12 Well Pad Name: WEU4

WW-6B (04/15)

18)

CASING AND TUBING PROGRAM

ТҮРЕ	Size (in)	<u>New</u> <u>or</u> <u>Used</u>	<u>Grade</u>	<u>Weight per ft.</u> (lb/ft)	<u>FOOTAGE: For</u> <u>Drilling (ft)</u>	INTERVALS: Left in Well (ft)	<u>CEMENT:</u> <u>Fill-up</u> (Cu. Ft.)/CTS
Conductor	26	New	A-500	85.6	40	40	49 ft^3 / CTS
Fresh Water	13 3/8	New	J-55	54.5	750	750	728 ft^3 / CTS
Coal							
Intermediate	9 5/8	New	P-110	40	2865	2865	1126 ft^3 / CTS
Production	5 1/2	New	P-110	20	11046	11046	500' above top producing zone
Tubing	2 3/8		J-55	4.7		May not be run, if run set 40' above top perf or 80° inclination.	
Liners							

					PEB 7/31/2018	Dr.H 7-71	-48
ТҮРЕ	Size (in)	<u>Wellbore</u> Diameter (in)	<u>Wall</u> <u>Thickness</u> <u>(in)</u>	Burst Pressure (psi)	Anticipated Max. Internal Pressure (psi)	Cement Type	<u>Cement</u> <u>Yield</u> (cu. ft./k)
Conductor	26	30	.312	1378	18	Class A	1.18
Fresh Water	13 3/8	17 1/2	.38	2700	2160	See Variance	1.19
Coal							
Intermediate	9 5/8	12 3/8	.395	3950	6320	Class H	1.07
Production	5 1/2	8 1/2	.361	12640	10112	Class A/H	1.123/2.098
Tubing	2 3/8	NA	.19	7700			
Liners	1						

PACKERS

Kind:	
Sizes:	
Depths Set:	 Office of Oli and G
	 AUG 1 2018

WV Department of Environmental Protection

Page 2 of 3 08/03/2018

_

WW-6B (10/14)

API NO. 47- 95 -	02510
OPERATOR WELL	NO. WEU4H12
Well Pad Name:	WEU4

19) Describe proposed well work, including the drilling and plugging back of any pilot hole:

Drill and complete a new horizontal well in the Marcellus Formation. Drill the vertical to an approximate depth of 4097'. Kick off and drill curve. Drill the lateral in the Marcellus. Cement casing.

20) Describe fracturing/stimulating methods in detail, including anticipated max pressure and max rate:

Hydraulic fracturing is completed in accordance with state regulations using water recycled from previously fractured wells and obtained from freshwater sources. This water is mixed with sand and a small percentage (less than 0.1%) of chemicals (including 15% Hydrochloric acid, friction reducer, biocide, and scale inhibitor), referred to in the industry as a "slickwater" completion. Maximum anticipated internal casing pressure is expected to be approximately 10000 psi, maximum anticipated treating rates are expected to average approximately 100 bpm. Stage lengths vary from 150 to 300 feet. Average approximately 350,000 gallons of water per stage. Sand sizes vary from 100 mesh to 20/40 mesh. Average approximately 400,000 pounds of proppant per stage. 71-18

21) Total Area to be disturbed, including roads, stockpile area, pits, etc., (acres): No Additional

22) Area to be disturbed for well pad only, less access road (acres): No Additional

23) Describe centralizer placement for each casing string:

· Surface: Bow spring centralizers - One at the shoe and one spaced every 500'.

Intermediate: Bow spring centralizers
 — One cent at the shoe and one spaced every 500'.

Production: One solid body cent spaced every joint from production casing shoe to KOP

24) Describe all cement additives associated with each cement type:

Conductor: Class A no additives

Surface (Type 1 Cement). 0-3% Calcium Chloride. Used to speed the setting of cement slurries, 25% Flake Loss Circulation Material (LCM) Intermediate (Class H Cement): 0-3% Calcium Chloride. Used to speed the setting of cement sturries. 0.25% flake. Loss Circulation Material (LCM) ...6% Super FL-300 (fluid loss/lengthens thickening time)

Internediate (Class R Cement), vol & Calcular Charles cement easier to mix). 15% SuperFL-300 (fluid loss/lengthens thickening time). 15% SEC-10 (fluid loss). 50:50 POZ (extended). Lead (Class A Cement): 0.2% Super CR-1 (Retarder). Lengthens thickening time. 3% Super FL-200 (fluid loss). 2% SEC-10 (Fluid loss). 2% Super FL-350 (fluid loss). Reduces appund Social VED Office of Oil and Gas

AUG 1 2018

25) Proposed borehole conditioning procedures:

WV Department of Surface: Circulate hole clean while rotating & reciprocating the drill string until cuttings diminish at entertion surface.

Intermediate: Circulate hole clean while rotating & reciprocating the drill string until cuttings diminish at surface.

Production: Pump marker sweep with nut plug to determine actual hole washout. Calculate a gauge holes bottoms up volume. Perform a cleanup cycle by pumping 3-5 bottoms up or until the shakers are clean. Check volume of cuttings coming across the shakers every 15 minutes.

*Note: Attach additional sheets as needed.

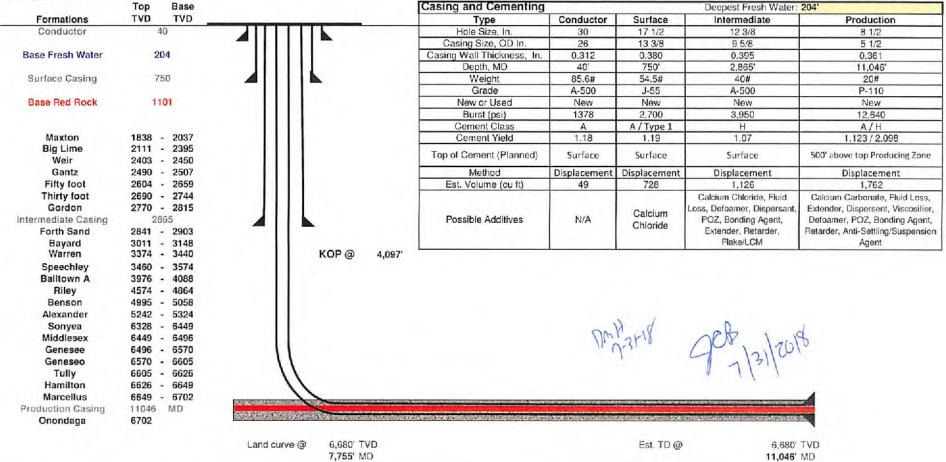
RECEIVED of Oil and Gas	1 2018	artment of al Protection
Office of	AUG	Environment

(WEU4H12) Well

EQT Production West Union Quad Tyler County, WV

Azimuth	155
Vertical Section	4630
Enertia #	516539

Note: Diagram is not to scale



Proposed Well Work:

Drill and complete a new horizontal well in the Marcellus formation.

Drill the vertical to an approximate depth of 4097'.

Kick off and drill curve. Drill lateral in the Marcellus. Cement casing.

3,291' Lateral

4709302510

, • • •

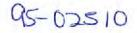
EQT Production Hydraulic Fracturing Monitoring Plan Pad ID: WEU4 County Tyler

.

4/01/18

RECEIVED Office of Oil and Gas

> MAY 09 2018 Page 1 of 2



Purpose

The purpose of this pad-specific Hydraulic Fracturing Monitoring Plan is to identify and notify conventional well operators near EQT hydraulic fracturing in Tyler County, WV prior to hydraulic fracturing at the following EQT wells on WEU4 pad: WEU4H5, WEU4H6, WEU4H10, WEU4H11, WEU4H12, WEU4H13, WEU4H14, WEU4H15.

Due to the requirements under 35CSR8 5.11, the permittee is required to review the area surrounding the proposed well pad so as to identify and evaluate potential conduits for unintended fracture propagation.

A report is required to be submitted along with a well work permit application.

The plan is being implemented as an additional safety measure to be utilized in conjunction with existing best management practices and emergency action plans for the site. These additional measures include coordination with well operators of the timing and location of the hydraulic fracturing, establishment of measures well operators should implement, and assurance that the OOG is notified of the timeline, as well as any issues that may arise during fracturing.

1. Communications with Well Operators

EQT, using available data (WV Geological Survey, WVDEP website, and IHS data service), has identified all known wells and well operators within 500 feet of this pad and the lateral sections that are known or could reasonably be expected to be within range of the fracture propagation. A map showing these wells along with a list of the wells and operators is included in **Attachment A**.

EQT will notify these operators of the hydraulic fracturing schedule for these wells, and coordinate with them throughout the fracturing process.

EQT will recommend to these operators at a minimum to:

- 1. Inspect their surface equipment prior to fracturing to establish integrity and establish prefrac well conditions
- 2. Observe wells closely during and after fracturing and monitor for abnormal increases in water, gas or pressure
- 3. Inspect or install master valves or other necessary equipment for wellhead integrity capable of a pressure recommended by EQT
- 4. Notify the OOG and EQT if any changes in water, gas production, pressure, or other anomalies are identified

2. Reporting

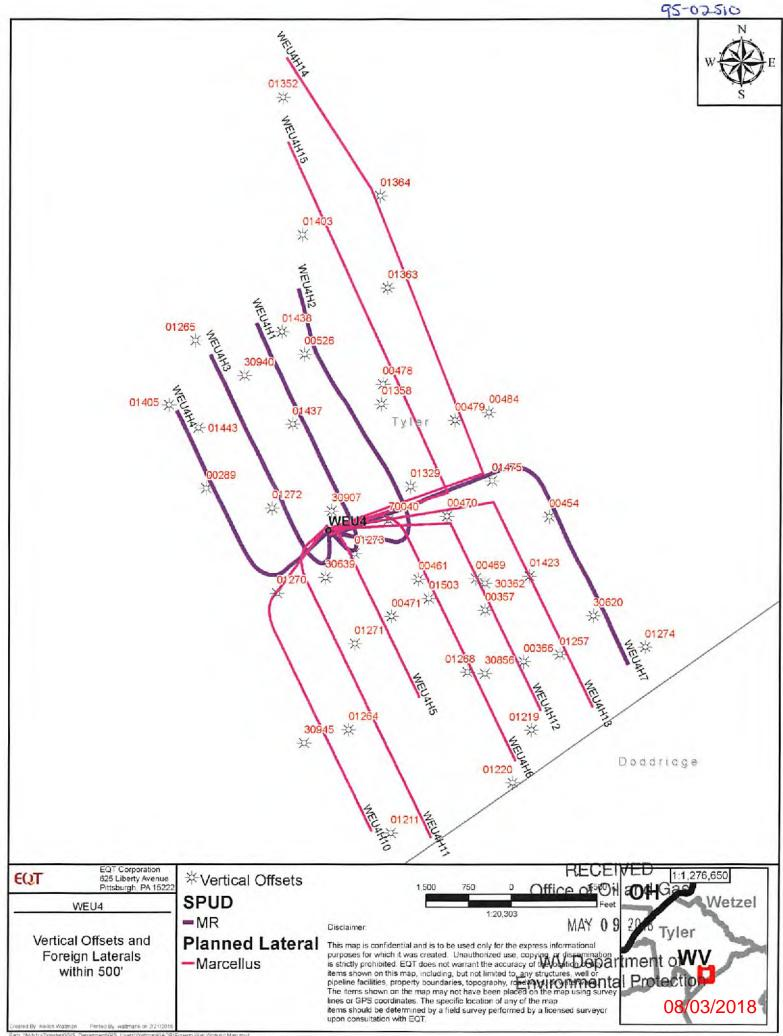
EQT will provide information relating to the hydraulic fracturing schedule, communication with other operators, and ongoing monitoring of the work upon request of OOG or immediately in the overt of any noted abnormalities.

MAY 0 9 2018 Page 2 of 2 WV Department of Environmental Protection 08/03/2018

API Number	Abandoned Date	Completion Date	Current Operator	Elevation	Elevation Refere Final Status	Lat	Long	Well Name	Permit Date	SPUD Date	TD Formation	Total Depth	Permit
47095309070000	11/8/1959	2/16/1902	HOPE NATURAL GAS		UNKWN	39.3675	-80.8207	406 J L ASH 1		1/17/1902			30907
47095303620000	9/2/1944	12/6/1910	HOPE NATURAL GAS	1022	GR ABD-GW	39.3640	-80.8112	1963 HAMMETT HEIRS 1	10/10/1910	10/25/1910	HURON LOWER	2661	30362
47095306200000	4/27/1950	3/10/1911	HOPE NATURAL GAS	905	GR ABD-GW	39.3624	-80.8044	2085 E M B KEYS	12/28/1910	1/12/1911	GORDON	2565	5 30620
47095308560000	5/19/1955		HOPE NATURAL GAS	968	GR ABD-GW	39.3596	-80.8112	2202 JACOB C SMITH	5/4/1911	5/19/1911	POCONO	2091	30856
47095306390000	6/14/1950		HOPE NATURAL GAS	956	GR ABD-GW	39.3643	-80.8211	2261 S M JONES	6/2/1911	6/17/1911	POCONO	1999	30639
47095004540000	10/28/1949		HOPE NATURAL GAS	1007	GR ABD-GW	39.3672	-80.8072	2958 HATTIE B KEYS	5/1/1913	5/16/1913	HURON LOWER	2886	5 00454
47095309450000	12/7/1968		CONSOLIDATED GAS SUPPLY CORPORATION		UNKWN	39.3563	-80.8224	3420 KEYS HEIRS	4/6/1914	4/21/1914			30945
47095002890000	10/24/1962		STONESTREET LANDS	830	GR ABDOGW	39.3686	-80.8285	5 1 J L ASH	5/10/1960	5/25/1960	BIG INJUN /SD/	1908	3 00289
47095003570000	10/23/1974		LENNOX OIL & GAS	947		39.3627	-80.8112	2 W A BRITTON	7/18/1962	8/2/1962	POCONO	2010	00357
47095004610001			EQUITABLE GAS COMPANY	919		39.3642	-80.8153	5488/1 LUCY DAVIS	8/10/1973	8/20/1973	DEVONIAN /SD/	2556	5 00461
47095004700001			EQUITABLE GAS COMPANY	1027		39.3672		1 LUCY DAVIS	3/24/1974	• •	GORDON		7 00470
47095004690001			EQUITABLE GAS COMPANY	999		39.3642		5491 CARL PERKINS		• •	DEVONIAN /SD/	2659	00469
47095004710001		• •	EQUITABLE GAS COMPANY	933		39.3624		5495 R E MOORE			GORDON /SD/		5 00471
47095003660001			EQUITABLE GAS COMPANY	914		39.3602		3/5493/ CARL PERKINS			MISSISSIPPIAN		2 00366
47095004780000		• • • • • •	EQUITABLE GAS COMPANY	1049		39.3736		6229 CARRIE ROBINSON	7/18/1976		BIG INJUN /SD/		5 00478
47095004790000		• •	EQUITABLE GAS COMPANY	1010		39.3718		5503 ADDIE KEYS	5/17/1977		GANTZ /SD/		7 00479
47095005260000			EQUITABLE GAS COMPANY	1045		39.3750		5507 B W PIESON		8/17/1979			00526
47095012110000		• •	CONSOL GAS COMPANY	970		39.3519		2 KEYS AUSTIN I			DEVONIAN /SH/		0 01211
47095012190000			CONSOL GAS COMPANY	937		39.3569		1 BAGLEY W M			DEVONIAN /SH/		0 01219
47095012200000 47095012570000			CONSOL GAS COMPANY	827		39.3543		1 MORRIS BURKE			DEVONIAN /SH/		6 01220
47095012570000			CONSOL GAS COMPANY CONSOL GAS COMPANY	1030		39.3605		1 FREEMAN			DEVONIAN /SD/		01257
47095012650000				993		39.3757		1 DAVIS GARY W			DEVONIAN /SD/		2 01265
47095012720000			CONSOL GAS COMPANY CONSOL GAS COMPANY	936 1024		39.3569		2 KEYS AMOS			DEVONIAN /SD/		2 01264
47095012710000			CONSOL GAS COMPANY	953		39.3676 39.3611		2 ASH HENRY & WILLIAM	1/10/1989		DEVONIAN /SD/		01272
47095012730000		• •	CONSOL GAS COMPANY	1130		39.3611		1 LORKOVICH LEONA	1/17/1989		DEVONIAN /SD/		2 01271
47095012700000			CONSOL GAS COMPANY	1072		39.3635		3 ASH HENRY & WILLIAM	1/23/1989 1/29/1989		DEVONIAN /SD/		0 01273
47095012680000			CONSOL GAS COMPANY	10/2		39.35597		1 CUMBERLEDGE ASIA DELL	2/3/1989	-, -,	DEVONIAN /SD/ DEVONIAN /SD/		0 01270
47095013290000			CONSOL GAS COMPANY	1020		39.3686		1 STONEKING L B			BENSON /SD/		0 01268 0 01329
47095013580000			CONSOL GAS COMPANY	1034		39.3726		2 KEYS ADDIE			DEVONIAN /SD/		01329
47095013630000			CONSOL GAS COMPANY	1107		39.3782		1 ANN FAYE	12/30/1989	• • •	DEVONIAN /SD/		01358
47095014050000		• •	ALLIANCE PETROLEUM CORPORATION	986		39.3726		1-A NICHOLS/DAVIS		7/19/1990			5 01305 5 01405
47095014030000			CONSOL GAS COMPANY	1008		39.3808		2 LEGRANDE MARVIN	7/23/1990	• •	DEVONIAN /SH/		01403
47095014230000			CONSOL GAS COMPANY	1166		39.3643		1 SINGER			DEVONIAN /SD/		5 01423
47095013540000		9/26/1990	CONSOL GAS COMPANY	1065		39.3826		2 ANN FAYE			DEVONIAN /SD/		01364
47095014370000		12/11/1990	CONSOL GAS COMPANY	982	KB GAS	39.3716	-	1 DOAK CLARA ETAL & SMITH			DEVONIAN /SD/		0 01437
47095014430000		1/2/1991	CONSOL GAS COMPANY	1054	KB GAS	39.3715		CONRAD1 DAVIS FANNY ETAL	11/22/1990		DEVONIAN /SD/		0 01443
47095014380000		1/3/1991	CONSOL GAS COMPANY	1004	KB GAS	39.3761		2 DOAK CLARA ETAL & SMITH	11/29/1990		DEVONIAN /SD/		01438
47095012740000		2/1/1991	CONSOL GAS COMPANY	1038	KB GAS	39.3609	-80.8012	1 WEEKLEY ISAIAH	12/24/1990		DEVONIAN /SD/		0 01274
47095014750000		6/11/1992	CONSOL GAS COMPANY	1192	KB GAS	39.3689		1 STONEKING BRUCE	5/10/1992		DEVONIAN /SD/		4 01475
47095015030000		12/8/1992	CONSOL GAS COMPANY	998	GR GAS	39.3633	-80.8146	1 PURSLEY A A		• •	DEVONIAN /SD/		0 01503
47095309400000	7/5/1966		HOPE NATURAL GAS		PSEUDO	39.3740	-80.8261	1489 BOWERS & DAVIS					30940
47095700400000			CARTER OIL COMPANY		PSEUDO	39.3670	-80.8171	1 J L ASH					70040
4709500484		7/20/1977		1137	GR STORAGE	39.3722	-80.8109	1				2226	5 00484
4709501352		12/1/1989	ANVIL OIL	1096	GR GAS	39.3874	-80.8237	,				5170	0 01352

RECEIVED Office of OH and Gas

95-02510



API Number 47 - 95 - 02510 Operator's Well No. WEU4H12

08/03/2018

STATE OF WEST VIRGINIA DEPARTMENT OF ENVIRONMENTAL PROTECTION OFFICE OF OIL AND GAS

FLUIDS/ CUTTINGS DISPOSAL & RECLAMATION PLAN

Operator Name EQT Production Company OP Code 306686	
Watershed (HUC 10) Tributary of Camp Mistake Run Quadrangle West Union	
Do you anticipate using more than 5,000 bbls of water to complete the proposed well work? Yes V No	
Will a pit be used? Yes 🗸 No	
If so, please describe anticipated pit waste: flowback and residual solids	
Will a synthetic liner be used in the pit? Yes 🖌 No 🗌 If so, what ml.? 60	0.0
Proposed Disposal Method For Treated Pit Wastes:	VMH 5-14-18
Land Application	5-14-18
Underground Injection (UIC Permit Number 0014, 8462, 4037	P .
 Reuse (at API Number Various Off Site Disposal (Supply form WW-9 for disposal location) 	
Other (Explain	0
Will closed loop system be used? If so, describe: Yes, The closed loop system will remove drill cuttings from the drilling fluid. The drill cuttings are then prepared for transportation to an off-site disposal facility.	
Drilling medium anticipated for this well (vertical and horizontal)? Air, freshwater, oil based, etc. See Attached	
-If oil based, what type? Synthetic, petroleum, etcSynthetic Mud	
Additives to be used in drilling medium? See Attached	
Drill cuttings disposal method? Leave in pit, landfill, removed offsite, etc. Landfill	
-If left in pit and plan to solidify what medium will be used? (cement, lime, sawdust) N/A	
-Landfill or offsite name/permit number? See Atlached List	_
Permittee shall provide written notice to the Office of Oil and Gas of any load of drill cuttings or associated waste rejected at a	-
West Virginia solid waste facility. The notice shall be provided within 24 hours of rejection and the permittee shall also disclowhere it was properly disposed.	se
I certify that I understand and agree to the terms and conditions of the GENERAL WATER POLLUTION PERMIT on August 1, 2005, by the Office of Oil and Gas of the West Virginia Department of Environmental Protection. I understand to provisions of the permit are enforceable by law. Violations of any term or condition of the general permit and/or other app law or regulation can lead to enforcement action. I certify under penalty of law that I have personally examined and am familiar with the information submitted of application form and all attachments thereto and that, based on my inquiry of those individuals immediately responsite obtaining the information, I believe that the information is true, accurate, and complete. I am aware that there are sign penalties for submitting false information, including the possibility of fine or imprisonment.	hat the olicable on this ble for
Company Official Signature	
Company Official (Typed Name) Erin Spine	
Company Official Title Regional Land Manager RE Office 0	ECEIVED of Oil and Gas
Subscribed and sworn before me this 4 day of May , 20 18 MAY	1 8 2018
	Department of mental Protection
My commission expires 4-7-2020	70.85

WW-9 (4/16)

EQT Production Water plan Offsite disposals for Marcellus wells

CWS TRUCKING INC.

P.O. Box 391 Williamstown, WV 26187 740-516-3586 Noble County/Noble Township Permit # 3390

LAD LIQUID ASSETS DISPOSAL INC.

226 Rankin Road Washington, PA 15301 724-350-2760 724-222-6080 724-229-7034 fax Ohio County/Wheeling Permit # USEPA WV 0014

TRI COUNTY WASTE WATER MANAGEMENT, INC.

1487 Toms Run Road Holbrook, PA 15341 724-627-7178 Plant 724-499-5647 Office Greene County/Waynesburg Permit # TC-1009

Waste Management - Meadowfill Landfill

Rt. 2, Box 68 Dawson Drive Bridgeport, WV 26330 304-326-6027 Permit #SWF-1032-98 Approval #100785WV

Waste Management - Northwestern Landfill

512 E. Dry Road Parkersburg, WV 26104 304-428-0602 Permit #SWF-1025 WV-0109400 Approval #100833WV

BROAD STREET ENERGY LLC

37 West Broad Street Suite 1100 Columbus, Ohio 43215 740-516-5381 Washington County/Belpre Twp. Permit # 8462

TRIAD ENERGY

P.O. Box 430 Reno, OH 45773 740-516-6021 Well 740-374-2940 Reno Office Jennifer Nobel County/Jackson Township Permit # 4037

KING EXCAVATING CO.

Advanced Waste Services 101 River Park Drive New Castle, Pa. 16101 Facility Permit# PAR000029132

> RECEIVED Office of Oil and Gas

> > MAY 09 2018

WV Department of Environmental Protection

08/03/2018

47 **0** 9 5 0 2 5 1 0

95-02510

10 March 10 March

AND STORE

WW-9 Attachment

57/33 ME

Drilling medium anticipated for this well (vertical and horizontal)? Air, freshwater, oil based, etc.

1000

 Air is used to drill the top-hole sections of the wellbore (surface, intermediate, and pilot). Water based mud may be necessary depending on hole conditions to stabilize and drill the intermediate section. The pilot hole, curve, and lateral sections will be drilled with either air, water based mud, or oil based mud.

Additives to be used in drilling medium?

Air - biodegradable oil lubricant, detergent, defoaming, water. Water based mud – Barite, viscosifer, alkalinity control, lime, filtration control, deflocculates, biodegradable oil lubricant, defoaming, walnut shell, salt, x-cide, carbonates. Oil based mud – synthetic base oil, emulsifier, salt, lime, viscosifer, alkalinity control, filtration control, deflocculates, biodegradable oil lubricant, defoaming, carbonates.

RECEIVED Office of Oil and Gas

MAY 1 8 2018

95-02510

Form WW-9		Operator	s Well No. WEU4H12	
EQT Production Co	ompany	and the second se	and the second	Alience
Proposed Revegetation Trea	tment: Acres Disturbed	lo Additional Prevegetation	рН <u>6.3</u>	
Lime 3	Tons/acre or to corre	ct to pH 6.5		
Fertilizer type Gra	anular 10-20-20			
Fertilizer amount 1	/3	lbs/acre		
Mulch 2		_Tons/acre		
		Seed Mixtures		
Te	emporary	Per	manent	
Seed Type	lbs/acre	Seed Type	lbs/acre	
KY-31	40	Orchard Grass	15	
Alsike Clover	5	Alsike Clover	5	
Annual Rye	15			-
				-

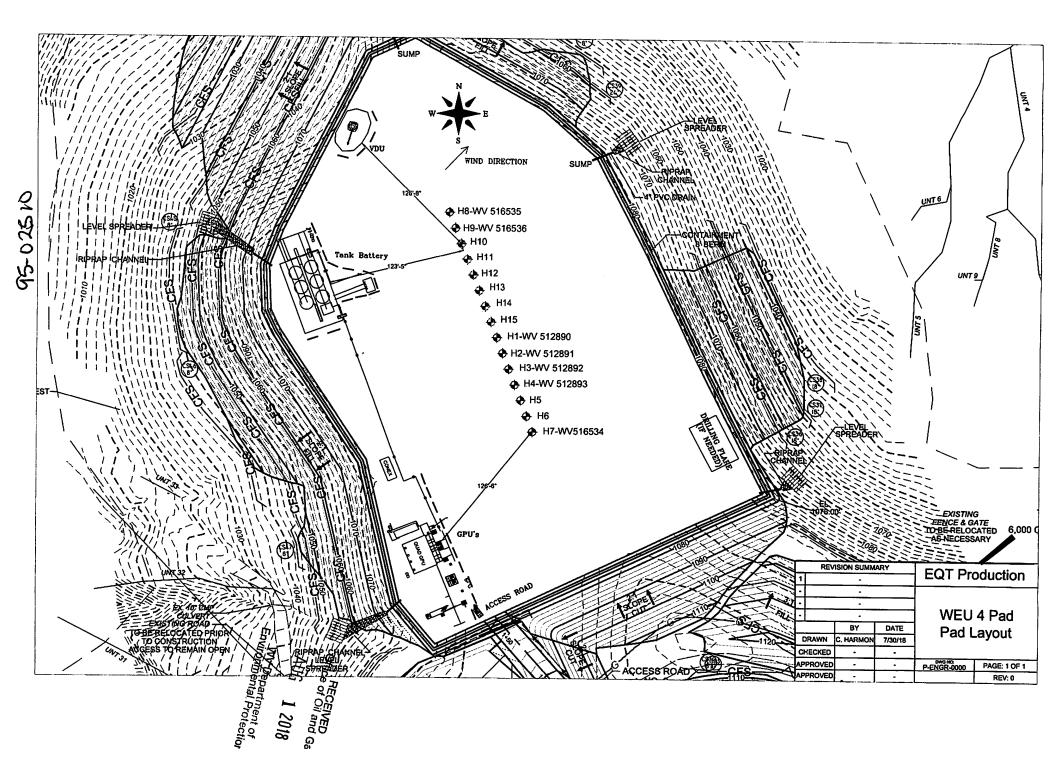
Attach:

Maps(s) of road, location, pit and proposed area for land application (unless engineered plans including this info have been provided). If water from the pit will be land applied, include dimensions $(L \times W \times D)$ of the pit, and dimensions $(L \times W)$, and area in acreage, of the land application area.

Photocopied section of involved 7.5' topographic sheet.

Plan Approved by:		
	955/14/2018	
Title: <u>Dil + Gri Inspector</u> Field Reviewed? () Yes	Date: <u>5-14-18</u> () No	RECEIVED Office of Oil and Gas MAY 1 8 2018 WV Department of Environmental Protection

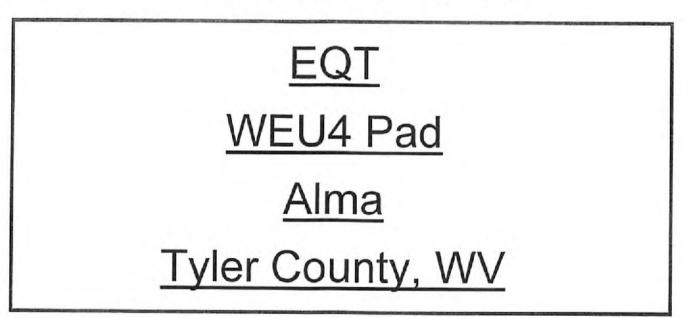
08/03/2018



95-02510



Site Specific Safety and Environmental Plan



WEU4H5 WEU4HO WEU4HIO WEU4HII WEU4HIA WEU4HI3 WEU4HI4 WEU4HI5

Date Prepared: February 16, 2018

Regional Land Supervisor

5/4/2018 Date

WV Oil and Gas Inspector

Oil + Gas Engrade

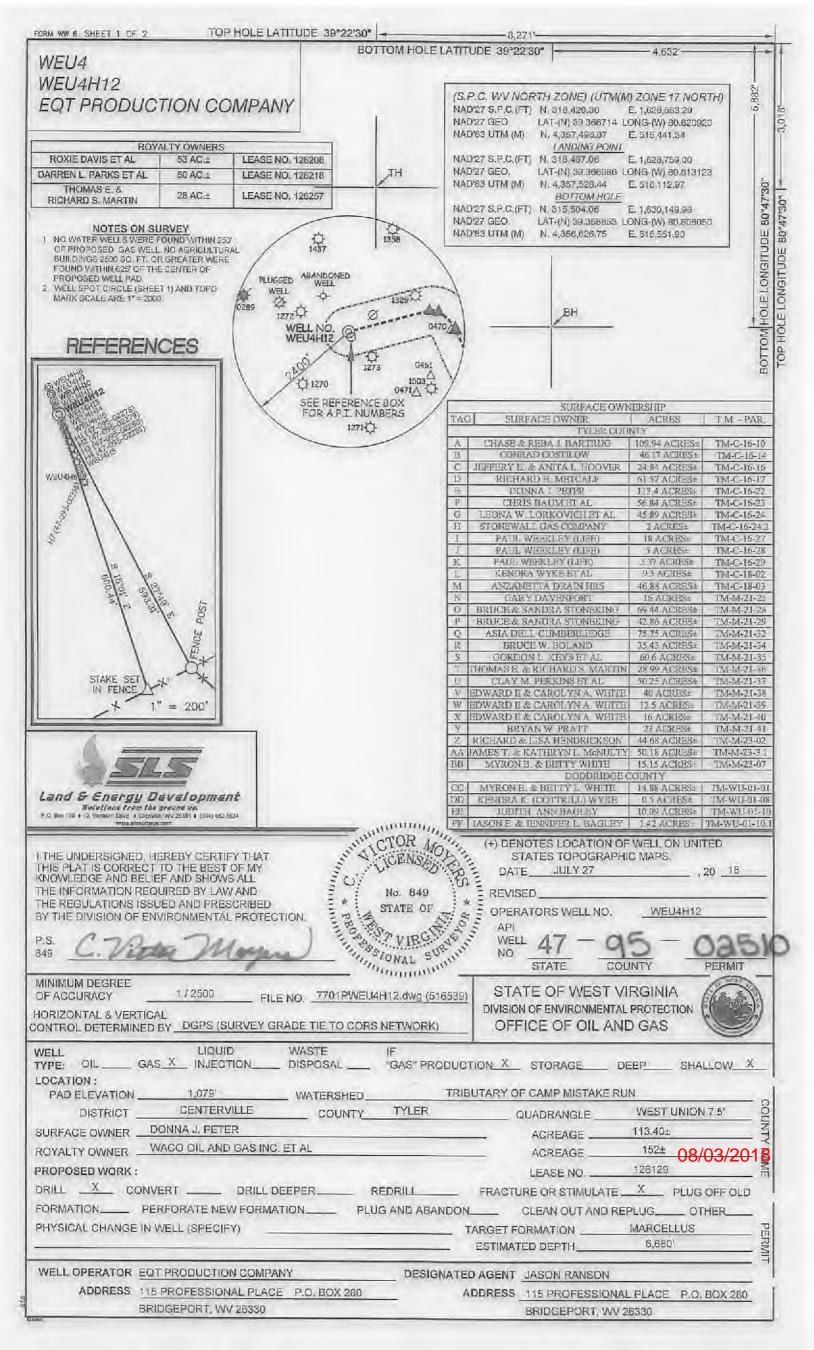
5-14-18 Date SPCB 5/14/2015

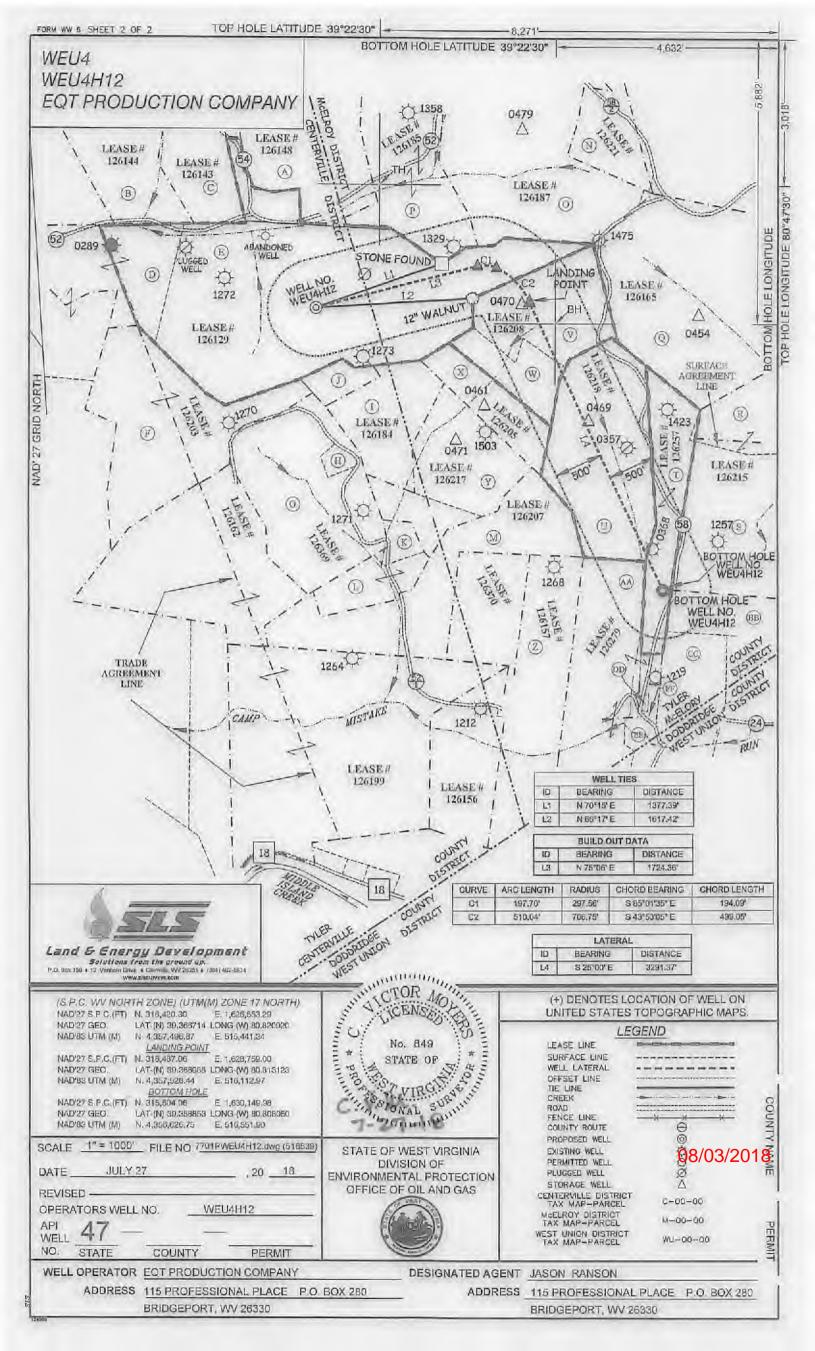
RECEIVED Office of Oil and Gas

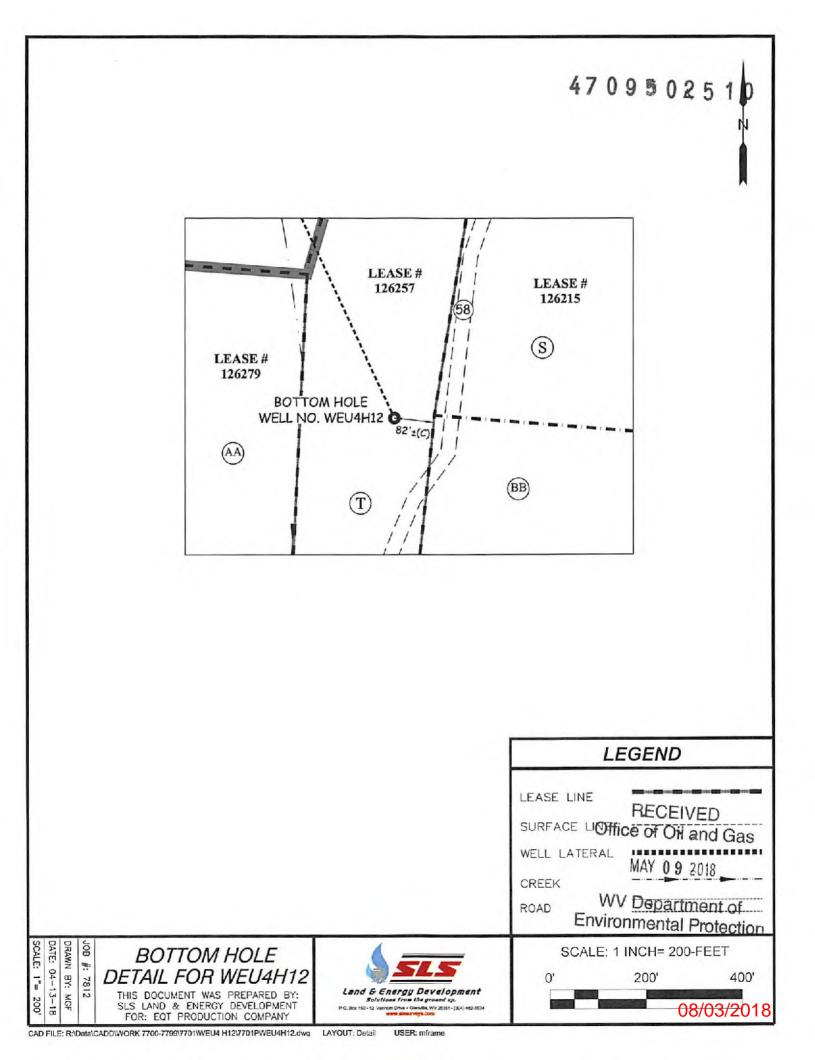
MAY 1 8 2018

WV Department of Environmental Protection

08/03/2018







WW-6A1

(5/13)

4709502510

Operator's Well No. WEU4H12

INFORMATION SUPPLIED UNDER WEST VIRGINIA CODE Chapter 22, Article 6A, Section 5(a)(5) IN LIEU OF FILING LEASE(S) AND OTHER CONTINUING CONTRACT(S)

Under the oath required to make the verification on page 1 of this Notice and Application, I depose and say that I am the person who signed the Notice and Application for the Applicant, and that –

- (1) the tract of land is the same tract described in this Application, partly or wholly depicted in the accompanying plat, and described in the Construction and Reclamation Plan;
- (2) the parties and recordation data (if recorded) for lease(s) or other continuing contract(s) by which the Applicant claims the right to extract, produce or market the oil or gas are as follows:

Lease Name or				and the second second
Number	Grantor, Lessor, etc.	Grantee, Lessee, etc.	Royalty	Book/Page

See Attached

Acknowledgement of Possible Permitting/Approval In Addition to the Office of Oil and Gas

The permit applicant for the proposed well work addressed in this application hereby acknowledges the possibility of the need for permits and/or approvals from local, state, or federal entities in addition to the DEP, Office of Oil and Gas, including but not limited to the following:

- WV Division of Water and Waste Management
- WV Division of Natural Resources WV Division of Highways
- U.S. Army Corps of Engineers
- U.S. Fish and Wildlife Service
- County Floodplain Coordinator

The applicant further acknowledges that any Office of Oil and Gas permit in no way overrises, replaces, or nullifies the need for other permits/approvals that may be necessary and further affirms that all heeded and Gas permits/approvals should be acquired from the appropriate authority before the affected activity is initiated. MAY 09 2018

Well Operator:	EQT Production Company	
By:	Erin Spine . WV Department of	
Its:	Regional Land Supervisor	

Page 1 of 2

08/03/2018

MEMORANDUM OF AGREEMENT

Teresea R Hamilton O'MGR EQUATY A3:09:34 PM Instrument Natil13404 Date Recorded 11/03/2016 Document Type ASR Pages Recorded 3 Book-Page 547-702 Recording Fee \$5.00 Additional \$6.00

This Memorandum of Agreement is entered into this 21st day of October, 2016, between Antero Resources Corporation, whose address is 1615 Wynkoop St., Denver, CO., 80202 ("Antero"), and EQT Production Company, a Pennsylvania corporation, with an office at 625 Liberty Avenue, Suite 1700, Pittsburgh, PA 15222 ("EQT").

1. <u>PARTIES AND AGREEMENT REFERENCE</u>: Antero and EQT entered into a letter agreement ("Letter Agreement") dated October 21, 2016 (the "Commencement Date") outlining their intent to pursue definitive agreements allowing EQT to develop those certain oil and gas leases controlled by Antero in Tyler County, WV and described on Exhibit "A" attached hereto and by this reference made a part hereof.

2. <u>TERM</u>: The rights granted in the Letter Agreement will terminate upon the earlier of (i) two years from the Commencement Date, or (ii) the parties entering into the definitive agreement(s) described in the Letter Agreement.

3. <u>MEMORANDUM FOR RECORDING PURPOSES ONLY</u>: This Memorandum is for recording purposes only and does not supplement or supercede the parties' respective rights set forth in the Letter Agreement.

IN WITNESS WHEREOF, the parties have signed their names hereto as of the date first above written.

AN1	FRO RESOURCES CORPORATION	
By:	TIMRADY	
Its:	Director of Land Ups	Murellus,

EQT PRODUCTION COMP

By: Steven Prelipp

Its: Senior Vice President – Business Development & Land

RECEIVED Office of Oil and Gas

MAY 0 9 2018

PLN

3

WV Department of Environmental Protection


08/03/2018

atta: Kik skimer Fot proudtion 115 Preession, place 1800eftrt, W 2630-45

STATE OF COLORADO;

COUNTY OF DENVER:

Before me, <u>Avery Hamilton</u>, a Notary Public, on this day personally appeared <u>Tim Rady</u>, known to me to be the <u>Drector</u>, <u>Lancenne</u> of Antero Resources Corporation, subscribed to the foregoing instrument, and acknowledged to me that he/she executed the instrument for the purposes and consideration therein expressed as his/her free act and deed. Given under my hand and seal of office this <u>25</u> day of <u>Betobeec</u>, 2016. My Commission expires: <u>7/14/2020</u>.



Notary Public

COMMONWEALTH OF PENNSYLVANIA;

COUNTY OFALLEGHENY:

Before me, Crystal & Neuman	, a Notary Public, on this day
personally appeared Steven Prelipp, known to me	to be the Senior Vice President,
Business Development & Land of EQT Production	on Company, subscribed to the
foregoing instrument, and acknowledged to me that I	he executed the instrument for the
purposes and consideration therein expressed as his t	free act and deed. Given under my
hand and seal of office this day of	tober, 2016.
My Commission expires: 9-19-2017	·

[SEAL] <u>COMMONWEALTH OF PENNSYLVANIA</u> Notarial Seal Crystel A. Newmen, Notary Public My Commission Expires Sept. 19, 2017 Menter Felensylvand Association Of Motarees

RECEIVED Office of Oil and Gas

MAY 09 2018

Prepared by: EQT Production Company 120 Professional Place, Bldg #2, Bridgeport, WV 26330

WV Department of Environmental Protection

08/03/2018

4709502510

WW-6A1 attachment		hment Operator's Well No. 516539)	
ease No.	Grantor, Lessor, etc.	Grantee, Lessee, etc.	Royalty	Book/Page	
126129	Waco Oil & Gas Co. Inc., et al (current royalty owner)		**		
	Willam H. Ash, et ux, et al (original lessor)	Equitable Gas Company		LB191/321	
	Equitable Gas Company	Equitrans,Inc.		DB 274/471	
	Equitrans, Inc.	Equitrans, LP		DB433/777	
	Equitrans, LP	EQT Production Company		DB 396/640	
	Equitrans, LP	EQT Production Company		OG 440/107	
126208	Roxie Davis, et al (current royalty owner)		**		
	Lucy Davis, et al. (original lessor)	Equitable Gas Company		DB 197/551	
	Equitable Gas Company	Equitrans, Inc.		DB 274/471	
	Equitrans.Inc./Equitable Gas Company/Equitable Resources, Inc.	Equitrans, L.P.		DB 433/777	
	Equitrans, L.P.	EQT Production Company		DB 396/640	
126218	Darren L. Parks, et al (current royalty owner)		**		
120210	Carl D. Perkins, et ux (original lessor)	Equitable Gas Company		DB 198/396	
	Equitable Gas Company	Equitrans, Inc.		DB 274/471	
	Equitrans.Inc./Equitable Gas Company/Equitable Resources, Inc.	Equitrans, L.P.		DB 433/777	
	Equitrans, I.P.	EQT Production Company		DB 396/640	
400067	Thomas E & Richard S Martin (current royalty owner)		**		
<u>126257</u>	Daisy Martin and Eli B. Martin (original lessor)	M.S. Lantz		197/259	
	M.S. Lantz	Columbia Gas Transmission Corp		197/225	
	Columbia Gas Transmission Corp	Columbua Natural Resources, Inc		291/175	
	Columbia Natural Resources, Inc	Chesapeake Appalachia, LLC		349/536	
	Chesapeake Appalachia, LLC	Statoil USA Onshore Properties, Inc		363/391	
	Statoil USA Onshore Properties, Inc	Antero Resource Corporation	,	544/291	
	Antero Resources Corporation	EQT Production Company		547/702 pe	ermitting k

** Per West Virginia Code Section 22-6-8.

RECEIVED Office of Oil and Gas

MAY 09 2018

.

Lessor	Lessee	Date	Acres	Book/Page	County	District	State
Daisy Martin and Eli B. Martin, her husband	M. S. Lantz	2/5/1973	28	197/259	Tyler	McElroy	West Virginia
Bonnic L. Hardway	Tenmile Land, LLC	7/23/2012	20.25	399/692	Tyler	McElroy	West Virginia
Douglas Kearns	Tenmile Land, LLC	4/18/2012	20.25	404/351	Tyler	McElroy	West Virginia

EXHIBIT "A" To that certain Memorandum of Agreement dated October 21, 2016 by and between Antero Resources Corporation and EQT Production Company

RECEIVED Office of OH and Gas

4709502510

May 4, 2018

Mr. James Martin West Virginia Department of Environmental Protection Office of Oil and Gas 601 57th Street SE Charleston, WV 25304

Re: WEU4 well pad, wells WEU4H5, WEU4H6, WEU4H10, WEU4H11, WEU4H12, WEU4H13, WEU4H14, WEU4H15, Centerville District, Tyler County

Dear Mr. Martin,

EQT Production Company is submitting an application for a new well work permit for the above well number. Upon information and belief, Operator's lease and/ or other real property rights permit it to conduct drilling operations for the subject well in the location shown on the plat, including under any public roads that the well lateral crosses.

Sincerely,

hecea Wanstreet-

Rebecca Wanstreet Landman I -Permitting

RECEIVED Office of Oil and Gas

MAY 09 2018

WV Department of

EQT Production 1 2400 Ansys Drive- Suite 2001 Canonsburg PA 15 Environmental Protection T 304.848.0035 | E 304 040 0001

STATE OF WEST VIRGINIA DEPARTMENT OF ENVIRONMENTAL PROTECTION, OFFICE OF OIL AND GAS <u>NOTICE CERTIFICATION</u>

Date of Notice Certification: 05/07/2018

Notice has been given:

API No. 47- 95	
Operator's Well	No. WEU4H12
Well Pad Name:	WEU4

Pursuant to the provisions in West Virginia Code § 22-6A, the Operator has provided the required parties with the Notice Forms listed below for the tract of land as follows:

State:	W	UTM NAD 83	Easting:	515441.341
County:	Tyler	UTMINAD 85	Northing:	4357496.873
District:	Centerville	Public Road Acc	cess:	WV-18
Quadrangle:	West Union	Generally used f	farm name:	Donna J Peters
Watershed:	Tributary of Camp Mistake Run	-		

Pursuant to West Virginia Code § 22-6A-7(b), every permit application filed under this section shall be on a form as may be prescribed by the secretary, shall be verified and shall contain the following information: (14) A certification from the operator that (i) it has provided the owners of the surface described in subdivisions (1), (2) and (4), subsection (b), section ten of this article, the information required by subsections (b) and (c), section sixteen of this article; (ii) that the requirement was deemed satisfied as a result of giving the surface owner notice of entry to survey pursuant to subsection (a), section ten of this article six-a; or (iii) the notice requirements of subsection (b), section sixteen of this article were waived in writing by the surface owner; and Pursuant to West Virginia Code § 22-6A-11(b), the applicant shall tender proof of and certify to the secretary that the notice requirements of section ten of this article by the applicant.

Pursuant to West Virginia Code § 22-6A, the Operator has attached proof to this Notice Certification that the Operator has properly served the required parties with the following: *PLEASE CHECK ALL THAT APPLY	OOG OFFICE USE ONLY
□ 1. NOTICE OF SEISMIC ACTIVITY or ■ NOTICE NOT REQUIRED BECAUSE NO SEISMIC ACTIVITY WAS CONDUCTED	RECEIVED/ NOT REQUIRED
□ 2. NOTICE OF ENTRY FOR PLAT SURVEY or ■ NO PLAT SURVEY WAS CONDUCTED	
3. NOTICE OF INTENT TO DRILL or DINOTICE NOT REQUIRED BECAUSE NOTICE OF ENTRY FOR PLAT SURVEY WAS CONDUCTED or	RECEIVED/ NOT REQUIRED
WRITTEN WAIVER BY SURFACE OWNER (PLEASE ATTACH)	
4. NOTICE OF PLANNED OPERATION	
5. PUBLIC NOTICE	
6. NOTICE OF APPLICATION	

Required Attachments:

The Operator shall attach to this Notice Certification Form all Notice Forms and Certifications of Notice that have been provided to the required parties and/or any associated written waivers. For the Public Notice, the operator shall attach a copy of the Certification date verification or the associated Affidavit of Publication. The attached Notice Forms and Certifications of Notice shall serve as proof that the required parties have been noticed as required under West Virginia Code § 22-6A-11(b), the Certification of Notice to the person may be made by affidavit of personal service, the return receipt card or other postal receipt for certified mailing.

Certification of Notice is hereby given:

THEREFORE, I <u>Erin</u> Spine, have read and understand the notice requirements within West Virginia Code § 22-6A. I certify that as required under West Virginia Code § 22-6A, I have served the attached copies of the Notice Forms, identified above, to the required parties through personal service, by registered mail or by any method of delivery that requires a receipt or signature confirmation. I certify under penalty of law that I have personally examined and am familiar with the information submitted in this Notice Certification and all attachments, and that based on my inquiry of those individuals immediately responsible for obtaining the information, I believe that the information is true, accurate and complete. I am aware that there are significant penalties for submitting false information, including the possibility of fine and imprisonment.

Well Operator:	EQT Production Company	Address:	2200 Energy Drive	
By:	Erin Spine	-	Canonsburg PA 15317	
Its:	Regional Land Supervisor	Facsimile:	304-848-0041	
Telephone:	304-848-0035	Email:	espine@eqt.com	
	NOTARY PUBLIC STATE OF WEST VIRGINIA REBECCA L. WANSTREET EOT PRODUCTION COMPANY PO BOC 200	-	orn before me this 4 day of May 2018. 2010 On the second seco	

Oil and Gas Privacy Notice:

The Office of Oil and Gas processes your personal information, such as name, address and telephone number, as part of our regulatory duties. Your personal information may be disclosed to other State agencies or third parties in the normal course of business or as needed to comply with statutory or regulatory requirements, including Freedom of Information Act requests. Our office will appropriately secure your personal information. If you have any questions about our use or your personal information, please contact DEP's Chief Privacy Officer at <u>depprivacyofficer@wv.gov</u>.

RECEIVEL Office of Oil and cas

MAY 0 9 2018

API NO. 47457 0 9 5 0 2 5 OPERATOR WELL NO. WEU4H12	_1	0
OPERATOR WELL NO. WEU4H12	_	V
Well Pad Name: WEU4		

STATE OF WEST VIRGINIA DEPARTMENT OF ENVIRONMENTAL PROTECTION, OFFICE OF OIL AND GAS <u>NOTICE OF APPLICATION</u>

Notice Time Requirement: notice shall be provided no later than the filing date of permit application.

Date of Notice: 5/7/2018 Date Permit Application Filed: 5/7/2018

PERMIT FOR ANY CERTIFICAT WELL WORK CONSTRUCT

CERTIFICATE OF APPROVAL FOR THE CONSTRUCTION OF AN IMPOUNDMENT OR PIT

Delivery method pursuant to West Virginia Code § 22-6A-10(b)

PERSONAL	REGISTERED	METHOD OF DELIVERY THAT REQUIRES A
SERVICE	MAIL	RECEIPT OR SIGNATURE CONFIRMATION

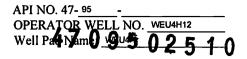
Pursuant to W. Va. Code § 22-6A-10(b) no later than the filing date of the application, the applicant for a permit for any well work or for a certificate of approval for the construction of an impoundment or pit as required by this article shall deliver, by personal service or by registered mail or by any method of delivery that requires a receipt or signature confirmation, copies of the application, the erosion and sediment control plan required by section seven of this article, and the well plat to each of the following persons: (1) The owners of record of the surface of the tract on which the well is or is proposed to be located; (2) The owners of record of the surface tract or tracts overlying the oil and gas leasehold being developed by the proposed well work, if the surface tract is to be used for roads or other land disturbance as described in the erosion and sediment control plan submitted pursuant to subsection (c), section seven of this article; (3) The coal owner, operator or lessee, in the event the tract of land on which the well proposed to be drilled is located [sic] is known to be underlain by one or more coal seams; (4) The owners of record of the surface tract or tracts overlying the oil and gas leasehold being developed by the proposed well work, if the surface tract is to be used for the placement, construction, enlargement, alteration, repair, removal or abandonment of any impoundment or pit as described in section nine of this article; (5) Any surface owner or water purveyor who is known to the applicant to have a water well, spring or water supply source located within one thousand five hundred feet of the center of the well pad which is used to provide water for consumption by humans or domestic animals; and (6) The operator of any natural gas storage field within which the proposed well work activity is to take place. (c)(1) If more than three tenants in common or other co-owners of interests described in subsection (b) of this section hold interests in the lands, the applicant may serve the documents required upon the person described in the records of the sheriff required to be maintained pursuant to section eight, article one, chapter eleven-a of this code. (2) Notwithstanding any provision of this article to the contrary, notice to a lien holder is not notice to a landowner, unless the lien holder is the landowner. W. Va. Code R. § 35-8-5.7.a requires, in part, that the operator shall also provide the Well Site Safety Plan ("WSSP") to the surface owner and any water purveyor or surface owner subject to notice and water testing as provided in section 15 of this rule.

Application Notice WSSP Notice E & S Plan Notice Well Plat Notice is hereby provided to:

SURFACE OWNER(s)	COAL OWNER OR LESSEE	
Name: See Attached	Name: See Attached	
Address:	Address:	_
Name:	COAL OPERATOR	_
Address:	Name:	_
	Address:	
SURFACE OWNER(s) (Road and/or Other Disturbance)		
Name: See Attached	SURFACE OWNER OF WATER WELL	
Address:	AND/OR WATER PURVEYOR(s)	
	Name: See Attached	_
Name:	Address:	
Address:		
·	OPERATOR OF ANY NATURAL GAS STO	RAGE FIELD
SURFACE OWNER(s) (Impoundments or Pits)	Name:	
Name: See Attached	Address:F	
Address:		
	*Please attach additional forms if necessary	or on and Gas

MAY 09 2018

WV Department of Environmental Potectics.



Notice is hereby given:

Pursuant to West Virginia Code § 22-6A-10(b), notice is hereby given that the undersigned well operator has applied for a permit for well work or for a certificate of approval for the construction of an impoundment or pit.

This Notice Shall Include:

Pursuant to W. Va. Code § 22-6A-10(b), this notice shall include: (1) copies of the application; (2) the erosion and sediment control plan required by section seven of this article; and (3) the well plat.

Pursuant to W. Va. Code § 22-6A-10(f), this notice shall include: (1) a statement of the time limits for filing written comments; (2) who may file written comments; (3) the name and address of the secretary for the purpose of filing the comments and obtaining additional information; and (4) a statement that the persons may request, at the time of submitting written comments, notice of the permit decision and a list of persons qualified to test water.

Pursuant to W. Va. Code R. § 35-8-5.7.a, the operator shall provide the Well Site Safety Plan to the surface owner and any water purveyor or surface owner subject to notice and water testing as provided in section 15 of this rule.

Pursuant to W. Va. Code R. § 35-8-15.2.c, this notice shall: (1) contain a statement of the surface owner's and water purveyor's right to request sampling and analysis; (2) advise the surface owner and water purveyor of the rebuttable presumption for contamination or deprivation of a fresh water source or supply; advise the surface owner and water purveyor that refusal to allow the operator to conduct a pre-drilling water well test constitutes a method to rebut the presumption of liability; (3) advise the surface owner and water purveyor of his or her independent right to sample and analyze any water supply at his or her own expense; advise the surface owner and water purveyor whether or not the operator will utilize an independent laboratory to analyze any sample; and (4) advise the surface owner and or water purveyor that he or she can obtain from the Chief a list of water testing laboratories in the subject area capable of and qualified to test water supplies in accordance with standard acceptable methods.

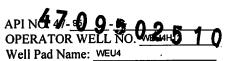
Additional information related to horizontal drilling may be obtained from the Secretary, at the WV Department of Environmental Protection headquarters, located at 601 57th Street, SE, Charleston, WV 25304 (304-926-0450) or by visiting <u>www.dep.wv.gov/oil-and-gas/pages/default.aspx</u>.

Well Location Restrictions

Pursuant to W. Va. Code § 22-6A-12, Wells may not be drilled within two hundred fifty feet measured horizontally from any existing water well or developed spring used for human or domestic animal consumption. The center of well pads may not be located within six hundred twenty-five feet of an occupied dwelling structure, or a building two thousand five hundred square feet or larger used to house or shelter dairy cattle or poultry husbandry. This limitation is applicable to those wells, developed springs, dwellings or agricultural buildings that existed on the date a notice to the surface owner of planned entry for surveying or staking as provided in section ten of this article or a notice of intent to drill a horizontal well as provided in subsection (b), section sixteen of this article was provided, whichever occurs first, and to any dwelling under construction prior to that date. This limitation may be waived by written consent of the surface owner transmitted to the department and recorded in the real property records maintained by the clerk of the county commission for the county in which such property is located. Furthermore, the well operator may be granted a variance by the secretary from these distance restrictions upon submission of a plan which identifies the sufficient measures, facilities or practices to be employed during well site construction, drilling and operations. The variance, if granted, shall include terms and conditions the department requires to ensure the safety and protection of affected persons and property. The terms and conditions may include insurance, bonding and indemnification, as well as technical requirements. (b) No well pad may be prepared or well drilled within one hundred feet measured horizontally from any perennial stream, natural or artificial lake, pond or reservoir, or a wetland, or within three hundred feet of a naturally reproducing trout stream. No well pad may be located within one thousand feet of a surface or ground water intake of a public water supply. The distance from the public water supply as identified by the department shall be measured as follows: (1) For a surface water intake on a lake or reservoir, the distance shall be measured from the boundary of the lake or reservoir. (2) For a surface water intake on a flowing stream, the distance shall be measured from a semicircular radius extending upstream of the surface water intake. (3) For a groundwater source, the distance shall be measured from the wellhead or spring. The department may, in its discretion, waive these distance restrictions upon submission of a plan identifying sufficient measures, facilities or practices to be employed during well site construction, drilling and operations to protect the waters of the state. A waiver, if granted, shall impose any permit conditions as the secretary considers necessary. (c) Notwithstanding the foregoing provisions of this section, nothing contained in this section prevents an operator from conducting the activities permitted or authorized by a Clean Water Act Section 404 permit or other approval from the United States Army Corps of Engineers within any waters of the state or within the restricted by a Clean Water Act Section 404 permit or in this section. (d) The well location restrictions set forth in this section shall not apply to any well on a multiple particular anonGas of the wells was permitted prior to the effective date of this article. (e) The secretary shall, by December 31, 2012, report to the Legislature on the noise, light, dust and volatile organic compounds generated by the drilling of horizontal wells as they relate to the well location restrictions regarding occupied dwelling structures pursuant to this section. Upon a finding, if any, by the secretary that the well location restrictions regarding occupied dwelling structures are inadequate or otherwise require alteration to address the items WV Department of

EnvironmentaBP2018

WW-6A (8-13)



examined in the study required by this subsection, the secretary shall have the authority to propose for promulgation legislative rules establishing guidelines and procedures regarding reasonable levels of noise, light, dust and volatile organic compounds relating to drilling horizontal wells, including reasonable means of mitigating such factors, if necessary.

Water Well Testing:

Pursuant to West Virginia Code § 22-6A-10(d), notification shall be made, with respect to surface landowners identified in subsection (b) or water purveyors identified in subdivision (5), subsection (b) of this section, of the opportunity for testing their water well. The operator shall provide an analysis to such surface landowner or water purveyor at their request.

Water Testing Laboratories:

Pursuant to West Virginia Code § 22-6A-10(i), persons entitled to notice pursuant to subsection (b) of this section may contact the department to ascertain the names and locations of water testing laboratories in the subject area capable and qualified to test water supplies in accordance with standard accepted methods. In compiling that list of names the department shall consult with the state Bureau for Public Health and local health departments. A surface owner and water purveyor has an independent right to sample and analyze any water supply at his or her own expense. The laboratory utilized by the operator shall be approved by the agency as being certified and capable of performing sample analyses in accordance with this section.

Rebuttable Presumption for Contamination or Deprivation of a Fresh Water Source or Supply:

W. Va. Code § 22-6A-18 requires that (b) unless rebutted by one of the defenses established in subsection (c) of this section, in any action for contamination or deprivation of a fresh water source or supply within one thousand five hundred feet of the center of the well pad for horizontal well, there is a rebuttable presumption that the drilling and the oil or gas well or either was the proximate cause of the contamination or deprivation of the fresh water source or supply. (c) In order to rebut the presumption of liability established in subsection (b) of this section, the operator must prove by a preponderance of the evidence one of the following defenses: (1) The pollution existed prior to the drilling or alteration activity as determined by a predrilling or prealteration water well test. (2) The landowner or water purveyor refused to allow the operator access to the property to conduct a predrilling or prealteration water well test. (3) The water supply is not within one thousand five hundred feet of the well. (4) The pollution occurred more than six months after completion of drilling or alteration activities. (5) The pollution occurred as the result of some cause other than the drilling or alteration activity. (d) Any operator electing to preserve its defenses under subdivision (1), subsection (c) of this section shall retain the services of an independent certified laboratory to conduct the predrilling or prealteration water well test. A copy of the results of the test shall be submitted to the department and the surface owner or water purveyor in a manner prescribed by the secretary. (e) Any operator shall replace the water supply of an owner of interest in real property who obtains all or part of that owner's supply of water for domestic, agricultural, industrial or other legitimate use from an underground or surface source with a comparable water supply where the secretary determines that the water supply has been affected by contamination, diminution or interruption proximately caused by the oil or gas operation, unless waived in writing by that owner. (f) The secretary may order the operator conducting the oil or gas operation to: (1) Provide an emergency drinking water supply within twenty-four hours; (2) Provide temporary water supply within seventy-two hours; (3) Within thirty days begin activities to establish a permanent water supply or submit a proposal to the secretary outlining the measures and timetables to be used in establishing a permanent supply. The total time in providing a permanent water supply may not exceed two years. If the operator demonstrates that providing a permanent replacement water supply cannot be completed within two years, the secretary may extend the time frame on case-by-case basis; and (4) Pay all reasonable costs incurred by the real property owner in securing a water supply. (g) A person as described in subsection (b) of this section aggrieved under the provisions of subsections (b), (e) or (f) of this section may seek relief in court... (i) Notwithstanding the denial of the operator of responsibility for the damage to the real property owner's water supply or the status of any appeal on determination of liability for the damage to the real property owner's water supply, the operator may not discontinue providing the required water service until authorized to do so by the secretary or a court of competent jurisdiction.

Written Comment:

Pursuant to West Virginia Code § 22-6A-11(a), all persons described in subsection (b), section ten of this article may file written comments with the secretary as to the location or construction of the applicant's proposed well work within thirty days after the application is filed with the secretary. All persons described in West Virginia Code § 22-6A-10(b) may file written comments as to the location or construction of the applicant's proposed well work to the Secretary at:

Chief, Office of Oil and Gas Department of Environmental Protection 601 57th St. SE Charleston, WV 25304 (304) 926-0450

RECEIVED Office of Oil and Gas

Such persons may request, at the time of submitting written comments, notice of the permit decision and a list of average qualified to test water. NOTE: YOU ARE NOT REQUIRED TO FILE ANY COMMENT.

WV Department of Environmental Protect 18 WW-6A (8-13)

API NO. 47- 95 -	
OPERATOR WELL N	O. WEU4H12
Well Part Vang: OFUL	
033	02510

Time Limits and Methods for Filing Comments.

The law requires these materials to be served on or before the date the operator files its Application. You have **THIRTY (30) DAYS** after the filing date to file your comments. Comments must be filed in person or received in the mail by the Chief's office by the time stated above. You may call the Chief's office to be sure of the date. Check with your postmaster to ensure adequate delivery time or to arrange special expedited handling. If you have been contacted by the well operator and you have signed a "voluntary statement of no objection" to the planned work described in these materials, then the permit may be issued at any time.

Pursuant to West Virginia Code § 22-6A-11(c)(2), Any objections of the affected coal operators and coal seam owners and lessees shall be addressed through the processes and procedures that exist under sections fifteen, seventeen and forty, article six of this chapter, as applicable and as incorporated into this article by section five of this article. The written comments filed by the parties entitled to notice under subdivisions (1), (2), (4), (5) and (6), subsection (b), section ten of this article shall be considered by the secretary in the permit issuance process, but the parties are not entitled to participate in the processes and proceedings that exist under sections fifteen, seventeen or forty, article six of this chapter, as applicable and as incorporated into this article by section five of this article.

Comment Requirements

Your comments must be in writing and include your name, address and telephone number, the well operator's name and well number and the approximate location of the proposed well site including district and county from the application. You may add other documents, such as sketches, maps or photographs to support your comments.

Disclaimer: All comments received will be placed on our web site <u>http://www.dep.wv.gov/oil-and-gas/Horizontal-</u> <u>Permits/Pages/default.aspx</u> and the applicant will automatically be forwarded an email notice that such comments have been submitted. The applicant will be expected to provide a response to comments submitted by any surface owner, water purveyor or natural gas storage operator noticed within the application.

Permit Denial or Condition

The Chief has the power to deny or condition a well work permit. Pursuant to West Virginia Code § 22-6A-8(d), the permit may not be issued or be conditioned, including conditions with respect to the location of the well and access roads prior to issuance if the director determines that:

- (1) The proposed well work will constitute a hazard to the safety of persons;
- (2) The plan for soil erosion and sediment control is not adequate or effective;
- (3) Damage would occur to publicly owned lands or resources; or
- (4) The proposed well work fails to protect fresh water sources or supplies.

A permit may also be denied under West Virginia Code § 22-6A-7(k), the secretary shall deny the issuance of a permit if the secretary determines that the applicant has committed a substantial violation of a previously issued permit for a horizontal well, including the applicable erosion and sediment control plan associated with the previously issued permit, or a substantial violation of one or more of the rules promulgated under this article, and in each instance has failed to abate or seek review of the violation within the time prescribed by the secretary pursuant to the provisions of subdivisions (1) and (2), subsection (a), section five of this article and the rules promulgated hereunder, which time may not be unreasonable.

Pursuant to West Virginia Code § 22-6A-10(g), any person entitled to submit written comments to the secretary pursuant to subsection (a), section eleven of this article, shall also be entitled to receive from the secretary a copy of the permit as issued or a copy of the order modifying or denying the permit if the person requests receipt of them as a part of the written comments submitted concerning the permit application. Such persons may request, at the time of submitting written comments, notice of the permit decision and a list of persons qualified to test water.

RECEIVED Office of Oil and Gas

MAY 09 2018

WW-6A	
(8-13)	

API NO. 47- 95 -					
OPERATOR WELL NO.	WEL	J4H1:	2		
OPERATOR WELL NO. Well Pad Name: WE 5	0	2	E	4	,
	v	-	3	1	(

Notice is hereby given b	Y: SSA
Well Operator: EQT Production	Company
Telephone: 304-848-0035	
Email: espine@eqt.com	

Address: 2200 Energy Drive					
Canonsburg P	PA 15317				
Facsimile:	304-848-0041				

Oil and Gas Privacy Notice:

The Office of Oil and Gas processes your personal information, such as name, address and telephone number, as part of our regulatory duties. Your personal information may be disclosed to other State agencies or third parties in the normal course of business or as needed to comply with statutory or regulatory requirements, including Freedom of Information Act requests. Our office will appropriately secure your personal information. If you have any questions about our use or your personal information, please contact DEP's Chief Privacy Officer at depprivacyofficer@wv.gov.

54	Star B	NOTARY	Child Dates of the local dates	
	化酸金版目	STATE OF WES	TT LIND CLASSES	
1		HODUCTIC	N COMBANY	
()	and a feature	BRIDGEPORT,		
6	Contraction and and and and and and and and and an	My commission expire	us April 07, 2020	

Subscribed and sworn before	me this 4 day of May 2018.
Dureccad	Womstreet Notary Public
My Commission Expires	4-7-2020

RECEIVED Office of Oil and Gas

MAY 09 2018

Surface Owners:

DONNA J PETER 733 RIDGE ROAD WILBUR, WV 26320

Access/ Other Disturbance:

DONNA J PETER 733 RIDGE ROAD WILBUR, WV 26320

JAMES B. and BRENDA J. STONEKING 2 DEERHAVEN DRIVE WHEELING, WV 26003

DIANE L. and GLENN W. MORGAN 590 ISNER CREEK ROAD ELKINS, WV 26241

RICHARD METCALF 415 WILDLIFE LANE BRIDGEPORT, WV 26330

Pit/ Impoundment or AST

DONNA J PETER 733 RIDGE ROAD WILBUR, WV 26320

Coal Owners:

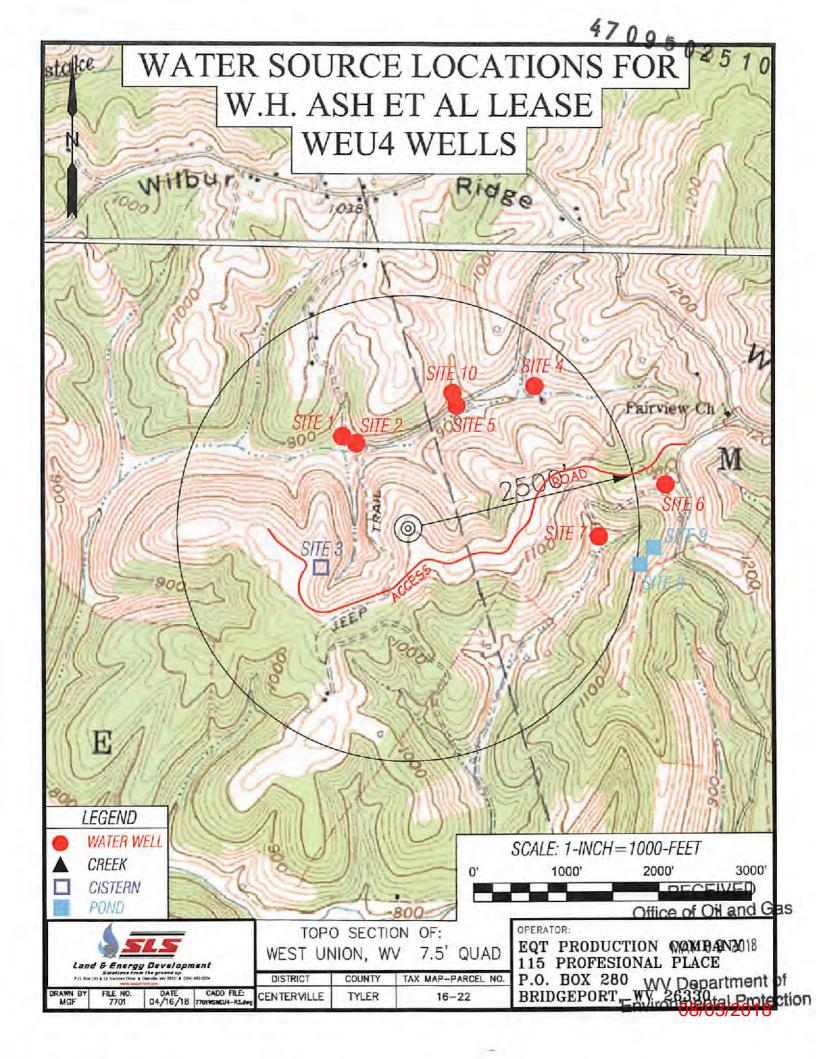
ROSEMARY BRANDON 3013 DELEWARE AVE KENNER LA 70065

4709502510

RECEIVED Office of Oil and Gas

MAY 09 2018

WV Department of Environmentel Protestion



Surface Owners:

DONNA J PETER 733 RIDGE ROAD WILBUR, WV 26320

4709502510

Access/ Other Disturbance:

DONNA J PETER 733 RIDGE ROAD WILBUR, WV 26320

JAMES B. and BRENDA J. STONEKING 2 DEERHAVEN DRIVE WHEELING, WV 26003

DIANE L. and GLENN W. MORGAN 590 ISNER CREEK ROAD ELKINS, WV 26241

RICHARD METCALF 415 WILDLIFE LANE BRIDGEPORT, WV 26330

Pit/ Impoundment or AST

DONNA J PETER 733 RIDGE ROAD WILBUR, WV 26320

Coal Owners:

.

ROSEMARY BRANDON 3013 DELEWARE AVE KENNER LA 70065

> RECEIVED Office of Oil and Gas

> > MAY 09 2018

WV Department of Environmental Protection

08/03/2018

Operator 7el Olog WEU4H12 02510

STATE OF WEST VIRGINIA DEPARTMENT OF ENVIRONMENTAL PROTECTION, OFFICE OF OIL AND GAS <u>NOTICE OF INTENT TO DRILL</u>

Pursuant to W. Va. Code § 22-6A-16(b), the Notice of Intent to Drill is only required if the notice requirements of W. Va. Code § 22-6A-10(a) have NOT been met or if the Notice of Intent to Drill requirement has NOT been waived in writing by the surface owner.

Notice Time Requirement: Notice shall be provided at least TEN (10) days prior to filing a permit application. Date of Notice: <u>02/27/2018</u> Date Permit Application Filed: <u>03/08/2018</u>

Delivery method pursuant to West Virginia Code § 22-6A-16(b)

HAND	CERTIFIED MAIL
DELIVERY	RETURN RECEIPT REQUESTED

Pursuant to W. Va. Code § 22-6A-16(b), at least ten days prior to filing a permit application, an operator shall, by certified mail return receipt requested or hand delivery, give the surface owner notice of its intent to enter upon the surface owner's land for the purpose of drilling a horizontal well: *Provided*, That notice given pursuant to subsection (a), section ten of this article satisfies the requirements of this subsection as of the date the notice was provided to the surface owner: *Provided*, *however*, That the notice requirements of this subsection may be waived in writing by the surface owner. The notice, if required, shall include the name, address, telephone number, and if available, facsimile number and electronic mail address of the operator and the operator's authorized representative.

Notice is hereby provided to the SURFACE OWNER(s):

Name: See Attached	Name: See Attached
Address:	Address:

Notice is hereby given:

Pursuant to West Virginia Code § 22-6A-16(b), notice is hereby given that the undersigned well operator has an intent to enter upon the surface owner's land for the purpose of drilling a horizontal well on the tract of land as follows:

State:	W	LITANAD 02 Eas
County:	Tyler	UTM NAD 83 No
District:	Centerville	Public Road Access:
Quadrangle:	West Union	Generally used farm
Watershed:	Tributary of Camp Mistake Run	

 Easting:
 515441.341

 Northing:
 4357496.873

 ess:
 WV-18

 Donna J Peters
 Donna J Peters

This Notice Shall Include:

Pursuant to West Virginia Code § 22-6A-16(b), this notice shall include the name, address, telephone number, and if available, facsimile number and electronic mail address of the operator and the operator's authorized representative. Additional information related to horizontal drilling may be obtained from the Secretary, at the WV Department of Environmental Protection headquarters, located at 601 57th Street, SE, Charleston, WV 25304 (304-926-0450) or by visiting <u>www.dep.wv.gov/oil-and-gas/pages/default.aspx</u>.

Notice is hereby given by:

Well Operator:	EQT Production Company	Authorized Representative:	Erin Spine	
Address:	2200 Energy Drive	Address:	2200 Energy Drive	
Canonsburg PA 153	117	Canonsburg PA 15317		
Telephone:	304-848-0035	Telephone:	304-848-0035	
Email:	espine@eqt.com	Email:	espine@eqt.com	
Facsimile:	304-848-0041	Facsimile:	304-848-0041	

Oil and Gas Privacy Notice:

The Office of Oil and Gas processes your personal information, such as name, address and telephone number, as part of our regulatory duties. Your personal information may be disclosed to other State agencies or third parties in the normal course of business or as needed to comply with statutory or regulatory requirements, including Freedom of Information Act request Court will appropriately secure your personal information. If you have any questions about our use or your personal information please contact DEP's Chief Privacy Officer at <u>depprivacyofficer@wv.gov</u>.

MAY 09 2018

WV Depastorn Environmental Protection

Surface Owners:

DONNA J PETER 733 RIDGE ROAD WILBUR, WV 26320

Access/ Other Disturbance:

DONNA J PETER 733 RIDGE ROAD WILBUR, WV 26320

JAMES B. and BRENDA J. STONEKING 2 DEERHAVEN DRIVE WHEELING, WV 26003

DIANE L. and GLENN W. MORGAN 590 ISNER CREEK ROAD ELKINS, WV 26241

RICHARD METCALF 415 WILDLIFE LANE BRIDGEPORT, WV 26330

Pit/ Impoundment or AST

DONNA J PETER 733 RIDGE ROAD WILBUR, WV 26320

4709502510

RECEIVED Office of Oil and Gas

MAY 09 2018

WW-6A5 (1/12)

STATE OF WEST VIRGINIA DEPARTMENT OF ENVIRONMENTAL PROTECTION, OFFICE OF OIL AND GAS NOTICE OF PLANNED OPERATION

Notice Time Requirement: notice shall be provided no later than the filing date of permit application. Date of Notice: 05/07/2018 Date Permit Application Filed: 05/07/2018

Delivery method pursuant to West Virginia Code § 22-6A-16(c)

CERTIFIED MAIL		HAND
RETURN RECEIPT RÉQUESTED		DELIVERY

Pursuant to W. Va. Code § 22-6A-16(c), no later than the date for filing the permit application, an operator shall, by certified mail return receipt requested or hand delivery, give the surface owner whose land will be used for the drilling of a horizontal well notice of the planned operation. The notice required by this subsection shall include: (1) A copy of this code section; (2) The information required to be provided by subsection (b), section ten of this article to a surface owner whose land will be used in conjunction with the drilling of a horizontal well; and (3) A proposed surface use and compensation agreement containing an offer of compensation for damages to the surface affected by oil and gas operations to the extent the damages are compensable under article six-b of this chapter. (d) The notices required by this section shall be given to the surface owner at the address listed in the records of the sheriff at the time of notice.

Notice is hereby provided to the SURFACE OWNER(s)

(at the address listed in the records of the sheriff at the time of notice):

Name: See attached	Name: See Attached
Address:	Address:

Notice is hereby given:

Pursuant to West Virginia Code § 22-6A-16(c), notice is hereby given that the undersigned well operator has developed a planned operation on the surface owner's land for the purpose of drilling a horizontal well on the tract of land as follows:

State:	W	UTM NAD 83	Easting:	515441.341	
County:	Tyler	UTMINAD 85	Northing:	4357496.873	
District:	Centerville	Public Road Ac	cess:	WV-18	
Quadrangle:	West Union	Generally used	farm name:	Donna J Peters	
Watershed:	Tributary of Camp Mistake Run				

This Notice Shall Include:

Pursuant to West Virginia Code § 22-6A-16(c), this notice shall include: (1)A copy of this code section; (2) The information required to be provided by W. Va. Code § 22-6A-10(b) to a surface owner whose land will be used in conjunction with the drilling of a horizontal well; and (3) A proposed surface use and compensation agreement containing an offer of compensation for damages to the surface affected by oil and gas operations to the extent the damages are compensable under article six-b of this chapter. Additional information related to horizontal drilling may be obtained from the Secretary, at the WV Department of Environmental Protection headquarters, located at 601 57th Street, SE, Charleston, WV 25304 (304-926-0450) or by visiting <u>www.dep.wv.gov/oil-and-gas/pages/default.aspx</u>.

Well Operator:	EQT Production Company	Address:	2200 Energy Drive
Telephone:	304-848-0035		Canonsburg PA 15317
Email:	espine@eqt.com	Facsimile:	304-848-0041

Oil and Gas Privacy Notice:

The Office of Oil and Gas processes your personal information, such as name, address and telephone number, as part of our regulatory duties. Your personal information may be disclosed to other State agencies or third parties in the normal course of business or as needed to comply with statutory or regulatory requirements, including Freedom of Information Act requests. Our office will appropriately secure your personal information. If you have any questions about our use or your personal information, the Education DEP's Chief Privacy Officer at depprivacyofficer@wv.gov.

MAY 09 2018

Surface Owners:

DONNA J PETER 733 RIDGE ROAD WILBUR, WV 26320

4709502510

Access/ Other Disturbance:

DONNA J PETER 733 RIDGE ROAD WILBUR, WV 26320

JAMES B. and BRENDA J. STONEKING 2 DEERHAVEN DRIVE WHEELING, WV 26003

DIANE L. and GLENN W. MORGAN 590 ISNER CREEK ROAD ELKINS, WV 26241

RICHARD METCALF 415 WILDLIFE LANE BRIDGEPORT, WV 26330

Pit/ Impoundment or AST

DONNA J PETER 733 RIDGE ROAD WILBUR, WV 26320

RECEIVED Office of Oil and Gas

MAY 09 2018

4709902510



west virginia department of transportation **Division of Highways**

1900 Kanawha Boulevard East • Building Five • Room 110 Charleston, West Virginia 25305-0430 • (304) 558-3505

Revised February 28, 2018

Thomas J. Smith, P. E. Secretary of Transportation/ Commissioner of Highways

Jill M. Newman Deputy Commissioner

James A. Martin, Chief Office of Oil and Gas Department of Environmental Protection 601 57th Street, SE Charleston, WV 25304

Subject: DOH Permit for the WEU 4 Well Pad, Tyler County

WEU4H5	WEU4H6	WEU4H10	WEU4H11
WEU4H12	WEU4H13	WEU4H14	WEU4H15

Dear Mr. Martin,

This well site will be accessed from DOH Permit #06-2015-0241 issued to EQT Production Company for access to the State Road for a well site located off of Tyler County Route 58 SLS.

The operator has signed a STATEWIDE OIL AND GAS ROAD MAINTENANCE BONDING AGREEMENT and provided the required Bond. This operator is currently in compliance with the DOH OIL AND GAS POLICY dated January 3, 2012.

Very Truly Yours,

Dary K. Claytow

Gary K. Clayton P.E. Regional Maintenance Engineer Central Office Oil & Gas Coordinator

RECEIVED Office of Oil and Gas

MAY 09 2018

WV Department of Environmental/2004ection

Cc: Nick Bumgardner EQT Production Company CH, OM, D-6 File

95-02510

Anticipated Frac Additives Chemical Names and CAS numbers

r.

Material

Water Sand

Biocide

Friction Reducer

15% Hydrochloric Acid **Corrosion Inhibitor** Corrosion Inhibitor **Gelling Agent Oxidizing Breaker Buffering Agent**

Scale Inhibitor

Ingredient

CAS Number

Hydrotreated light petroleum distillate Tributyl tetradecyl phosphonium	14808-60-7
chloride	64742-47-8
Ammonium chloride	81741-28-8
Hydrochloric Acid	12125-02-9
Propargyl Alcohol	7647-01-0
Methanol	107-19-7
Guar Gum	67-56-1
Sodium Persulfate	9000-30-0
Potassium Carbonate	7775-27-1
	584-08-7

903 DMH 5 H 2018 5-14-18

RECEIVED Office of Oil and Gas

MAY 1 8 2018

WV Department of Environmental Protection

08/03/2018

