

west virginia department of environmental protection

Office of Oil and Gas 601 57th Street, S.E. Charleston, WV 25304 (304) 926-0450 fax: (304) 926-0452

Harold D. Ward, Cabinet Secretary www.dep.wy.gov

Tuesday, April 13, 2021 WELL WORK PERMIT Horizontal 6A / New Drill

ANTERO RESOURCES CORPORATION 1615 WYNKOOP STREET DENVER, CO 80202

Re: Permit approval for PATTY 1H 47-095-02732-00-00

This well work permit is evidence of permission granted to perform the specified well work at the location described on the attached pages and located on the attached plat, subject to the provisions of Chapter 22 of the West Virginia Code of 1931, as amended, and all rules and regulations promulgated thereunder, and to any additional specific conditions and provisions outlined in the pages attached hereto. Notification shall be given by the operator to the Oil and Gas Inspector at least 24 hours prior to the construction of roads, locations, and/or pits for any permitted work. In addition, the well operator shall notify the same inspector 24 hours before any actual well work is commenced and prior to running and cementing casing. Spills or emergency discharges must be promptly reported by the operator to 1-800-642-3074 and to the Oil and Gas Inspector.

Please be advised that form WR-35, Well Operators Report of Well Work is to be submitted to this office within 90 days of completion of permitted well work, as should form WR-34 Discharge Monitoring Report within 30 days of discharge of pits, if applicable. Failure to abide by all statutory and regulatory provisions governing all duties and operations hereunder may result in suspension or revocation of this permit and, in addition, may result in civil and/or criminal penalties being imposed upon the operators.

Per 35 CSR 4-5.2.g this permit will expire in two (2) years from the issue date unless permitted well work is commenced. If there are any questions, please feel free to contact me at (304) 926-0450.

Aartin Chief

Operator's Well Number: PATAY 1H Farm Name: ANTERO RESOURCES CORP. U.S. WELL NUMBER: 47-095-02732-00-00 Horizontal 6A New Drill Date Issued: 4/13/2021

Promoting a healthy environment.

PERMIT CONDITIONS

West Virginia Code § 22-6A-8(d) allows the Office of Oil and Gas to place specific conditions upon this permit. Permit conditions have the same effect as law. <u>Failure to adhere to the specified permit</u> conditions may result in enforcement action.

CONDITIONS

- 1. This proposed activity may require permit coverage from the United States Army Corps of Engineers (USACE). Through this permit, you are hereby being advised to consult with USACE regarding this proposed activity.
- 2. If the operator encounters an unanticipated void, or an anticipated void at an unanticipated depth, the operator shall notify the inspector within 24 hours. Modifications to the casing program may be necessary to comply with W. Va. Code § 22-6A-5a (12), which requires drilling to a minimum depth of thirty feet below the bottom of the void, and installing a minimum of twenty (20) feet of casing. Under no circumstance should the operator drill more than one hundred (100) feet below the bottom of the void or install less than twenty (20) feet of casing below the bottom of the void.
- 3. When compacting fills, each lift before compaction shall not be more than 12 inches in height, and the moisture content of the fill material shall be within limits as determined by the Standard Proctor Density test of the actual soils used in specific engineered fill, ASTM D698, Standard Test Method for Laboratory Compaction Characteristics of Soil Using Standard Effort, to achieve 95 % compaction of the optimum density. Each lift shall be tested for compaction, with a minimum of two tests per lift per acre of fill. All test results shall be maintained on site and available for review.
- 4. Operator shall install signage per § 22-6A-8g (6) (B) at all source water locations included in their approved water management plan within 24 hours of water management plan activation.
- 5. Oil and gas water supply wells will be registered with the Office of Oil and Gas and all such wells will be constructed and plugged in accordance with the standards of the Bureau for Public Health set forth in its Legislative rule entitled *Water Well Regulations*, 64 C.S.R. 19. Operator is to contact the Bureau of Public Health regarding permit requirements. In lieu of plugging, the operator may transfer the well to the surface owner upon agreement of the parties. All drinking water wells within fifteen hundred feet of the water supply well shall be flow tested by the operator upon request of the drinking well owner prior to operating the water supply well.
- 6. Pursuant to the requirements pertaining to the sampling of domestic water supply wells/springs the operator shall, no later than thirty (30) days after receipt of analytical data provide a written copy to the Chief and any of the users who may have requested such analyses.
- 7. 24 hours prior to the initiation of the completion process the operator shall notify the Chief or his designee.
- 8. During the completion process the operator shall monitor annular pressures and report any anomaly noticed to the chief or his designee immediately.
- 9. If any explosion or other accident causing loss of life or serious personal injury occurs in or about a well or well work on a well, the well operator or its contractor shall give notice, stating the particulars of the explosion or accident, to the oil and gas inspector and the Chief, within 24 hours of said accident.
- 10. During the casing and cementing process, in the event cement does not return to the surface, the oil and gas inspector shall be notified within 24 hours.

PERMIT CONDITIONS

11. The operator shall provide to the Office of Oil and Gas the dates of each of the following within 30 days of their occurrence: completion of construction of the well pad, commencement of drilling, cessation of drilling, completion of any other permitted well work, and completion of the well. Such notice shall be provided by sending an email to DEPOOGNotify@wv.gov.

•

1

API NO. 47-095

OPERATOR WELL NO. Patty Unit 1H Well Pad Name: Roma Lou Pad

STATE OF WEST VIRGINIA DEPARTMENT OF ENVIRONMENTAL PROTECTION, OFFICE OF OIL AND GAS WELL WORK PERMIT APPLICATION

1) Well Operator: Ant	tero Resources (Corporat		095 - Tyler		Middlebourne 7.5'
	Doth Linit	111	Operator ID	County		Quadrangle
2) Operator's Well Nun	nber: Patty Unit	IH	Well Pad	Name: Roma	Lou Pad	·····
3) Farm Name/Surface	Owner: Antero R	esources	Corp. Public Road	d Access: Plea	asant Ridge	Road
4) Elevation, current gro	ound: 883'	Ele	evation, proposed j	oost-constructio	on:	
5) Well Type (a) Gas	s X	Oil	Unde	rground Storag	je	
Other						·
(b)If G	as Shallow	<u>X</u>	Deep	<u> </u>		
		<u>X</u>				DmH
6) Existing Pad: Yes or						3-10-21
7) Proposed Target For Marcellus Shale: 6500	•••• •		-	-	• • •	
	·····					······································
 8) Proposed Total Verti 9) Formation at Total V 		larcellus				
10) Proposed Total Mea		2600' MI	 ז		<u></u>	
· -						
11) Proposed Horizonta		201'	4.501			
12) Approximate Fresh	Water Strata Dep		158'			
13) Method to Determin			7-095-00912-000	0		
14) Approximate Saltwa	ater Depths: <u>167</u>	'8'				
15) Approximate Coal S	Seam Depths: 48	3'		<u></u>		
16) Approximate Depth	1 to Possible Void	(coal min	ne, karst, other): <u> </u>	None Anticipat	ed	······
17) Does Proposed well directly overlying or ad			ns Yes	No	<u>x</u>	
(a) If Yes, provide Mi	ine Info: Name:					
	Depth:					
	Seam:					
	Owner:				RE	CENED Gas
					Office o	R 1 5 2021
					MA	R 10 - merit of tion
					Envir	Department of Inmental Protection Page 1 of 3

API NO. 47- 095

OPERATOR WELL NO. Patty Unit 1H Well Pad Name: Roma Lou Pad

_-

WW-6B (04/15)

18)

CASING AND TUBING PROGRAM

ТҮРЕ	<u>Size</u> (in)	<u>New</u> or Used	<u>Grade</u>	<u>Weight per ft.</u> (lb/ft)	<u>FOOTAGE: For</u> <u>Drilling (ft)</u>	INTERVALS: Left in Well (ft)	CEMENT: <u>Fill-up</u> (Cu. Ft.)/CTS
Conductor	20"	New	H-40	94#	80	80	CTS, 77 Cu. Ft.
Fresh Water	13-3/8"	New	J-55	54.5#	300	300	CTS, 574 Cu. Ft.
Coal	9-5/8"	New	J-55	36#	2500	2500	CTS, 1018 Cu. Ft.
Intermediate							
Production	5-1/2"	New	P-110	23#	12600	12600	3058 Cu. Ft
Tubing	2-3/8"	New	N-80	4.7#	······		
Liners							

DmH 2-10-21

					5 10 0	1	
ТҮРЕ	Size (in)	<u>Wellbore</u> Diameter (in)	<u>Wall</u> <u>Thickness</u> <u>(in)</u>	<u>Burst Pressure</u> (psi)	<u>Anticipated</u> <u>Max. Internal</u> <u>Pressure (psi)</u>	<u>Cement</u> <u>Type</u>	<u>Cement</u> <u>Yield</u> (cu. ft./k)
Conductor	20"	24"	0.438"	1530	50	Class A	~1.18
Fresh Water	13-3/8"	17-1/2"	0.38"	2730	1000	Class A	~1.18
Coal	9-5/8"	12-1/4"	0.352"	3520	1500	Class A	~1.18
Intermediate							
Production	5-1/2"	8-3/4" & 8-1/2"	0.415"	12,630	2500	Lead-H/POZ & Tail - H	H/POZ-1.44 & H-1.8
Tubing	2-3/8"	4.778"	0.19"	11,200			a <u></u> a
Liners			· · · · · · · · · · · · · · · · · · ·				

PACKERS

Kind:	N/A		
Sizes:	N/A		
Depths Set:	N/A		

RECEIVED Office of Oil and Gas MAR 15 2021 We Department of Environment Steeled at 3

04/16/2021

WW-6B (10/14)

4	7	0	9	5	0	2	7	3	2
---	---	---	---	---	---	---	---	---	---

API NO. 47- 095 **OPERATOR WELL NO.** Patty Unit 1H Well Pad Name: Roma Lou Pad

19) Describe proposed well work, including the drilling and plugging back of any pilot hole:

Drill, perforate, fracture a new horizontal shallow well and complete Marcellus Shale.

Dm H 3-10-21

20) Describe fracturing/stimulating methods in detail, including anticipated max pressure and max rate:

Antero plans to pump Slickwater into the Marcellus Shale formation in order to ready the well for production. The fluid will be comprised of approximately 99 percent water and sand, with less than 1 percent special-purpose additives as shown in the attached "List of Anticipated Additives Used for Fracturing or Stimulating Well."

Anticipated Max Pressure - 9300 lbs Anticipated Max Rate - 80 bpm

21) Total Area to be disturbed, including roads, stockpile area, pits, etc., (acres); 21.14 acres

22) Area to be disturbed for well pad only, less access road (acres): 12.19 acres

23) Describe centralizer placement for each casing string:

Conductor: no centralizers

Surface Casing: one centralizer 10' above the float shoe, one on the insert float collar and one every 4th joint spaced up the hole to surface.

Intermediate Casing: one centralizer above float joint, one centralizer 5' above float collar and one every 4th collar to surface. Production Casing: one centralizer at shoe joint and one every 3 joints to top of cement in intermediate casing.

24) Describe all cement additives associated with each cement type:

Conductor: no additives, Class A cement.

Surface: Class A cement with 2-3% calcium chloride and 1/4 lb of flake

Intermediate: Class A cement with 1/4 lb of flake, 5 gallons of clay treat

Production: Lead cement- 50/50 Class H/Poz + 1.5% salt + 1% C-45 + 0.5% C-16a + 0.2% C-12 + 0.45% C-20 + 0.05% C-51

Production: Tail cement- Class H + 45 PPS Calcium Carbonate + 1.0% FL-160 + 0.2% ACGB-47 + 0.05% ACSA-51 + 0.2% ACR-20

25) Proposed borehole conditioning procedures:

Conductor: blowhole clean with air, run casing, 10 bbls fresh water.

Surface: blowhole clean with air, trip to conductor shoe, trip to bottom, blowhole clean with air, trip out, run casing, circulate pipe capacity + 40 bbls fresh water followed by 25 bbls bentonite mud, 10 bbls fresh water spacer.

Intermediate: blowhole clean with air, trip to surface casing shoe, trip to bottom, blowhole clean with air, trip out, run casing, circulate 40 bbls brine water followed by 10 bbls fresh water and 25 bbls bentonite mud, pump 10 bbls fresh water.

Production: circulate with 14 lb/gal NaCl mud, trip to middle of lateral, circulate, pump high viscosity sweep, trip to base of curve, pump high viscosity sweep, trip to top of curve, trip to bottom, circulate, pump high viscosity sweep, trip out, run casing, circulate 10 bbls fresh water, pump 48 bbls barite pill, pump 10 bbls fresh water followed by 48 bbls mud flush and 10 bbls water.

*Note: Attach additional sheets as needed.

RECEIVED Office of Oil and Gas MAR 1 5 20 20 f 3 W Department of Environmental Protection

PATTY UNIT 1H (ROMA LOU PAD) - AREA OF REVIEW 35-8-5.11 PAGE 1 4709502732 47095000170000 Patty Unit 1H Antero Antero Resources Corporation Patty Unit 1H - AOR 1,000 FEET WELL SYMBOLS Gas Well 47095025970000 Oil Well February 17, 2021

4	7	0	9	5	0	2	7	3	2
	-	-						-	_

WW-9 (4/16)

API Number 47 - 095 -Operator's Well No. Patty Unit 1H

STATE OF WEST VIRGINIA DEPARTMENT OF ENVIRONMENTAL PROTECTION OFFICE OF OIL AND GAS

FLUIDS/ CUTTINGS DISPOSAL & RECLAMATION PLAN

Operator Name Antero Resources Corporation	OP Code 494507062
Watershed (HUC 10) Outlet Middle Island Creek	Quadrangle Middlebourne 7.5'
Do you anticipate using more than 5,000 bbls of wa	ter to complete the proposed well work? Yes No
Will a pit be used? Yes No	
If so, please describe anticipated pit waste:	No pit will be used at this site (Driting and Flowback Fluids will be stored in tanks. Cuttings will be tanked and hauled off site.)
Will a synthetic liner be used in the pit? Y	
Proposed Disposal Method For Treated Pit	Wastes: Jm 17 3~10~2
Land Application	
	UIC Permit Number_*UIC Permit # will be provided on Form WR-34)
	Future permitted well locations when applicable. API# will be provided on Form WR-34
Other (Explain	y form WW-9 for disposal location) <u>(Meadowfill Landfill Permit #SWF-1032-98)</u> Northwestern Landfill Permit #SWF-1025
F	
Will closed loop system be used? If so, describe:	es, fluids stored in tanks, cuttings removed offsite and taken to landfill.
Drilling medium anticipated for this well (vertical a	Surface - Air/Freshwater, Intermediate -
-If oil based, what type? Synthetic, petrole	
Additives to be used in drilling medium?Please Se	
	II, removed offsite, etcDrill cuttings stored in tanks, removed offsite and taken to landfill.
	ium will be used? (cement, lime, sawdust) N/A
	Meadowfill Landfill (Permit #SWF-1032-98), Northwestern Landfill (Permit # SWF-1025/WV0109410)
-Landin of offsite name/permit number?	
Permittee shall provide written notice to the Office of	of Oil and Gas of any load of drill cuttings or associated waste rejected at any
where it was properly disposed.	be provided within 24 hours of rejection and the permittee shall also disclose
I certify that I understand and agree to the	terms and conditions of the GENERAL WATER POLLUTION PERMIT issued
on August 1, 2005, by the Office of Oil and Gas of the provisions of the permit are enforceable by law. V	he West Virginia Department of Environmental Protection. I understand that the folations of any term or condition of the general permit and/or other applicable
law or regulation can lead to enforcement action.	
I certify under penalty of law that I have	personally examined and am familiar with the information submitted on this
obtaining the information. I believe that the information	that, based on my inquiry of those individuals immediately responsible for mation is true, accurate, and complete. I am aware that there are significant
penalties for submitting false information, including	the possibility of fine or imprisonment.
Company Official Signature	
Company Official (Typed Name) Gretchen Kohler	
Company Official Title Senior Environmental & Reg	ulatory Manager RECEIVED Gas Office of Oil and Gas
	Office of One
toth	MATANCAN OL MARIS LOL
Subscribed and sworn before me this	_ day of _ V / V / V / V / V / V / V / V / V / V
	day of Image: Construction Motary Public W Department of protection Notary Public W Department of protection Notary Public MEGANUGRIFFITH Notary Public Notary Public
M1484 21:	2 7D77
My commission expires 2	STATE OF COLORADO

NOTARY ID 20184011666 MY COMMISSION EXPIRES MARCH 13, 2022

Form WW-9

Operator's Well No. Patty Unit 1H

Antero Resources Corporation

Proposed Revegetation Treatmen	t: Acres Disturbed 21.14	Prevegetation pH
Lime 2-4 Fertilizer type Hay or st	Tons/acre or to correct to pH 6.5	eded)
Fertilizer amount 500	lbs/acre	
Mulch 2-3	Tons/acre	
Main Access Road (4.31	acres) + Access Road 2 (1.05 acres) + Well Pad (12.1	9 acres) + Spoil Pile 1 (1.23 acres) + Topsoil (2.36 acres) = 21.14 Acres
	Seed Mixtu	res
Tempo	rary	Permanent
0.10		

*or type of grass seed reque	ested by surface owner	*or type of grass seed requested by surface own		
See attached Table IV-3 for additional seed type (Roma Lou Pad Design)		See attached Table IV-4A for additional seed type (Roma Lou Pad Design		
Field Bromegrass	40	Tall Fescue	30	
Annual Ryegrass	40	Crownvetch	10-15	
Seed Type	lbs/acre	Seed Type	lbs/acre	

Attach:

Maps(s) of road, location, pit and proposed area for land application (unless engineered plans including this info have been provided). If water from the pit will be land applied, include dimensions ($L \times W \times D$) of the pit, and dimensions ($L \times W$), and area in acreage, of the land application area.

Photocopied section of involved 7.5' topographic sheet.

Plan Approved by:	
Comments:	
Title: 0il + Grr Inspecter Date: 3-10-21	
Title: <u>0,1 + 6rr Trypechr</u> Date: <u>3-10-21</u> Field Reviewed? ()Yes ()No	
	RECEIVED Office of Oil and Gas MAR 1 5 2021
	Office 01 1 5 2021
	WHAN -

WV Department of Environmental Protection

04/16/2021

Form WW-9 Additives Attachment

SURFACE INTERVAL

- 1. Fresh Water
- 2. Soap Foamer AC
- 3. Air

INTERMEDIATE INTERVAL

STIFF FOAM RECIPE:

- 1) 1 ppb Soda Ash / Sodium Carbonate-Alkalinity Control Agent
- 2) 1 ppb Conqor 404 (11.76 ppg) / Corrosion Inhibitor
- 3) 4 ppb KLA-Gard (9.17 ppg) / Amine Acid Complex-Shale Stabilizer
- 4) 1ppb Mil Pac R / Sodium Carboxymethylcellulose-Filtration Control Agent
- 5) 12 ppb KCL / Potassium Chloride-inorganic Salt
- 6) Fresh Water 80 bbls
- 7) Air

PRODUCTION INTERVAL

1.	Alpha 1655
	Salt Inhibitor
2.	Mil-Carb
	Calcium Carbonate
3.	Cottonseed Hulls
	Cellulose-Cottonseed Pellets – LCM Office of Oil and Gas
4.	Mil-Seal
	Vegetable, Cotton & Cellulose-Based Fiber Blend – LCM MAR 1 0 2021
5.	Clay-Trol WV Department of
	Amine Acid Complex – Shale Stabilizer Environmental Protection
6.	Xan-Plex
	Viscosifier For Water Based Muds
7.	Mil-Pac (All Grades)
	Sodium Carboxymethylcellulose – Filtration Control Agent
8.	New Drill
	Anionic Polyacrylamide Copolymer Emulsion – Shale Stabilizer
9.	Caustic Soda
	Sodium Hydroxide – Alkalinity Control
10	. Mil-Lime
	Calcium Hydroxide – Lime
11	LD-9
	Polyether Polyol – Drilling Fluid Defoamer
12	. Mil Mica
	Hydro-Biotite Mica – LCM

13. Escaid 110	
Drilling Fluild Solvent – Aliphatic Hydrocarbon	
14. Ligco	
Highly Oxidized Leonardite – Filteration Control Agent	
15. Super Sweep	
Polypropylene – Hole Cleaning Agent	
16. Sulfatrol K	
Drilling Fluid Additive – Sulfonated Asphalt Residuum	
17. Sodium Chloride, Anhydrous	
Inorganic Salt	
18. D-D	
Drilling Detergent – Surfactant	
19. Terra-Rate	
Organic Surfactant Blend	
20. W.O. Defoam	
Alcohol-Based Defoamer	
21. Perma-Lose HT	
Fluid Loss Reducer For Water-Based Muds	
22. Xan-Plex D	
Polysaccharide Polymer – Drilling Fluid Viscosifier 23. Walnut Shells	
23. Walnut Shells Ground Cellulosic Material – Ground Walnut Shells – L	см
24. Mil-Graphite	
Natural Graphite – LCM	
25. Mil Bar	
Barite – Weighting Agent	
26. X-Cide 102	
Biocide	
27. Soda Ash	
Sodium Carbonate – Alkalinity Control Agent	RECEIVED
28. Clay Trol	Office of Oil
Amine Acid complex – Shale Stabilizer	MAR 1 0 2024
29. Sulfatrol	WIAN & U COLL
Sulfonated Asphalt – Shale Control Additive	WV Department of Environmental Protector
30. Xanvis	ENVIOLUMENTAL PROTECT
Viscosifier For Water-Based Muds	
31. Milstarch	
Starch – Fluid Loss Reducer For Water Based Muds	
32. Mil-Lube	
Drilling Fluid Lubricant	



911 Address 5082 Sellers Road Middlebourne, WV 26149

Well Site Safety Plan

Antero Resources

Well Name: Roma Lou Unit 5H, Fleetwood Unit 1H-2H, Patty Unit 1H-2H & Roy Unit 1H-2H

Pad Location: ROMA LOU PAD

Tyler County/Union District

GPS Coordinates:

DmH 3-10-21

Entrance - Lat 39°48'13.64"/Long -80°96'94.84" (NAD83) Pad Center - Lat 39°48'54.03"/Long -80°97'37.72" (NAD83)

Driving Directions:

From Middlebourne: head northeast on WV-18 N/Main Street toward Court Street/Dodd Street for 0.9 miles - take Sellers Road & Martin Hill Road to Allen Run Road/Pleasant Ridge Road for 5.4 miles - turn left onto Co Road 2/4 for 164 feet - continue onto Sellers Road for 400 feet - turn left to stay on Sellers Road for 3.4 miles - continue onto Allen Run Road/Archer Hill Road/Pleasant Ridge Road for 0.3 miles - continue onto Martin Hill Road for 0.8 miles continue onto Sellers Road 459 feet - continue onto Allen Run Road/Pleasant Ridge Road for 0.3 miles - lease road will be on your right.

Alternate Route:

From Sisterville: head southeast on Diamond Street toward Wells Street for 308 feet - turn right onto WV-2S/Chelsea Street for 0.9 miles - turn right to stay on WV-2 S for 0.3 miles - turn left onto Cow House Road for 3.9 miles - merge onto Co Road 10 for 1.9 miles - continue onto Allen Run Road/Pleasant Ridge Road 0.1 miles - turn left to stay on Allen Run Road/Messing Gas Ridge Road for 0.1 miles - lease road will be on your left. MAR 1 5 2021

EMERGENCY (24 HOUR) CONTACT

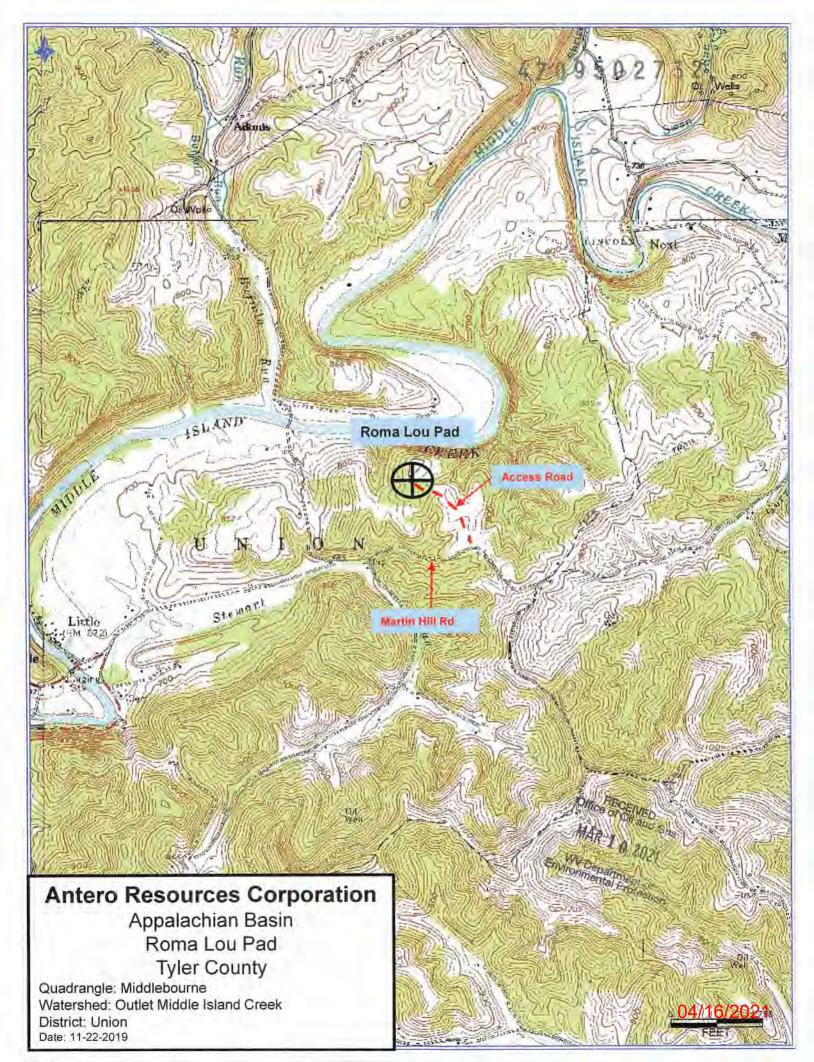
12/09/19

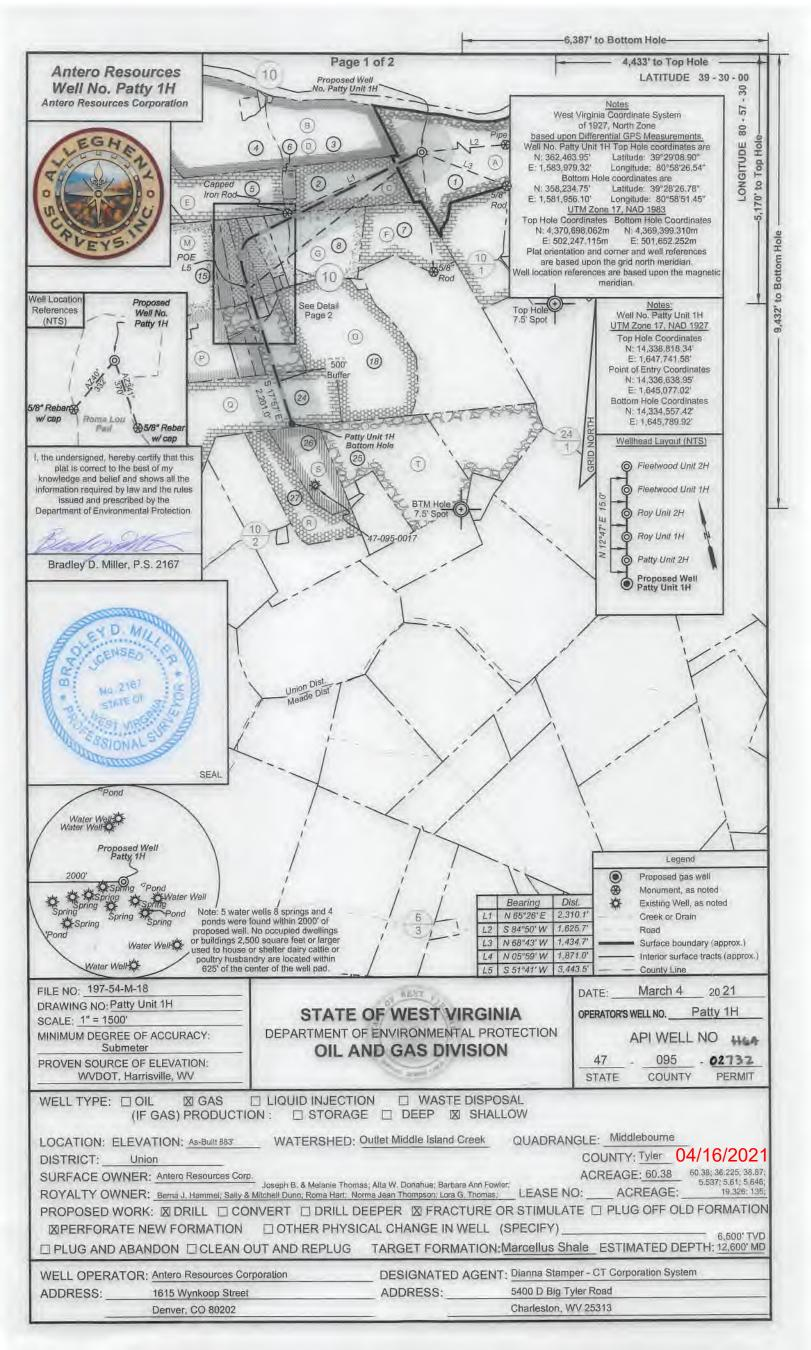
04/16/2021

WV Department of SSP Page 1

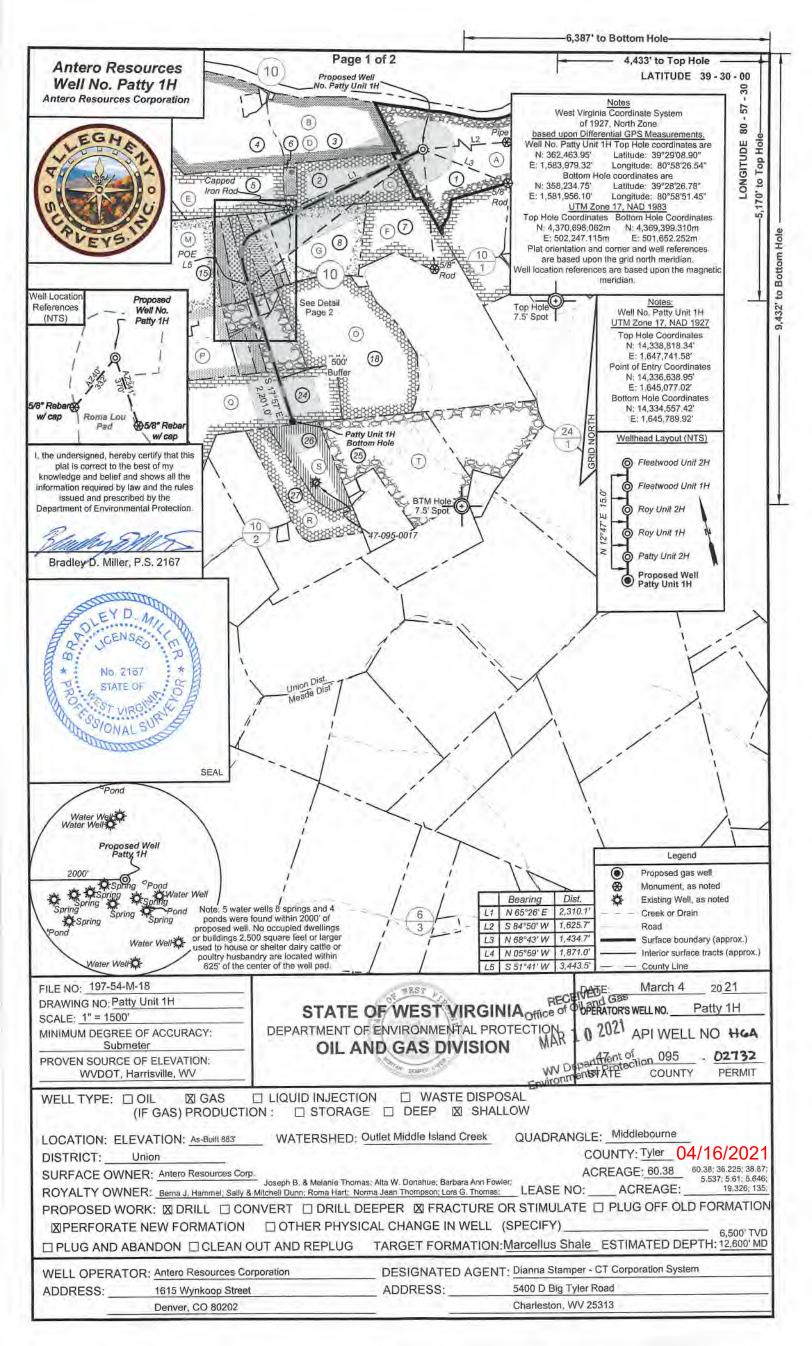
Environmental Protection

1-800-8





	Page 2	1.67	
Antero Resources Well No. Patty 1H Antero Resources Corporation	Page 2	2 07 2	
EGH CHAR			
Leases A Berna J. Hammel B Maurice C. Grove C Sally & Mitchell Dunn D OPEN E OPEN F J&N Management Enterprises, LLC G Roma Hart H OPEN I Norma Jean Thompson J Lora G. Thomas K Joseph B. & Melanie Thomas L Donald M. & Montana Thomas M George A. & Yvonne Starkey N Alta W. Donahue O Michael D. & Carol Wise P OPEN Q Barbara Ann Fowler R Jodie L. Yost S Ruth E. Moore T Donald M. Thomas, et ux		Detail (NTS)	G Capped Iron Rod 9 1 1 1 1 1 1 1 1 1 1 1 1 1 1 1 1 1 1
ID TM/Par Owner 1 10-4.1 Antero Resources Corporation 2 10-4 Kevin L. & Tammy J. Thomas 3 9-9.1 Jennifer K. & Diane M. Thomas 4 9-9 Patrick L. & Tammy J. Thomas 5 9-12 Mary J. Patterson 6 9-13 Kevin L. & Tammy J. Thomas 7 10-5.3 Richard Daniel Bowen 8 9-16 Billy D. & Roma L. Hart 9 9-15.3 Billy D. & Roma L. Thomas Hart 10 9-15 Billy D. & Roma L. Thomas Hart 11 9-15.4 Roma L. Hart 12 9-15.6 Kenneth O. Thomas	Bk/Pg Acres OR12/739 60.38 OR7/290 32.22 AR46/754 40.00 341/695 58.50 176/58 30.00 OR 7/290 2.00 344/814 25.93 154/569 20.00 WB21/443 4.50 277/668 5.40 OR37/260 5.61		
13 9-15.7 Joseph B. & Melanie Thomas 14 9-15.5 Donald M. & Montana Thomas 15 9-14. George A. & Yvonne Starkey 16 9-15.1 James L. & Sandra Menges 17 9-15.2 James L. & Sandra Menges 18 10-7 Michael D. & Carol Wise 19 9-43.4 Kelly Anderson 20 9-43.3 Kelly Anderson 21 9-43.2 Robert V. & Myra L. Butcher 23 9-43.1 Robert V. & Myra L. Butcher 23 9-43.1 Robert V. & Myra L. Butcher 24 9-47 Coastal Lumber Company 25 10-8 Don M. & Montana Thomas 26 9-51 Shirley L. Chapman & Lois J. McPec 27 13-25.3 Clegg Jody Yost	277/664 5.65 277/656 5.56 184/21 65.51 201/143 0.46 221/486 0.46 349/420 71.70 306/450 2.28 284/160 1.34 350/455 15.70 227/187 2.95 219/306 3.92 301/131 67.24 136/131 56.36 6 OR26/323 21.50 354/552 23.75		
FILE NO: <u>197-54-M-18</u> DRAWING NO: <u>Patty Unit 1H</u> SCALE: <u>1" = 1500'</u> MINIMUM DEGREE OF ACCURACY: <u>Submeter</u> PROVEN SOURCE OF ELEVATION: WVDOT, Harrisville, WV	DEPARTMENT OF	OF WEST VIRGINIA ENVIRONMENTAL PROTECTION ND GAS DIVISION	DATE: March 4 20 21 OPERATOR'S WELL NO. Patty 1H API WELL NO Human 47 - 095 STATE COUNTY PERMIT
LOCATION: ELEVATION: As-Built 883 DISTRICT: Union SURFACE OWNER: Antero Resources ROYALTY OWNER: Berns J. Hammel; Se PROPOSED WORK: DRILL	Corp. Joseph B, & Melanie Thomas Ily & Mitchell Dunn; Roma Hart; Norr CONVERT DRILL DE N OTHER PHYSIC	E 🗆 DEEP 🖾 SHALLOW	TE D PLUG OFF OLD FORMATION 6.500' TVD
WELL OPERATOR: Antero Resources		DESIGNATED AGENT: Dianna Stam	per - CT Corporation System
ADDRESS: 1615 Wynkoop St Denver, CO 80202		ADDRESS: 5400 D Big T Charleston, V	and a state of the second s



The state is a second sec	Page 2 of 2	
Antero Resources	Tage 2 01 2	
Well No. Patty 1H Antero Resources Corporation		
intero resources corporation		
CGU		
LEGHE		
TEL		
0		
u A A A A A A A A A A A A A A A A A A A		
C C		
PVEYS.		
Leases		
Berna J. Hammel		
Maurice C. Grove Sally & Mitchell Dunn		
OPEN	I	Detail (NTS) Capped
OPEN J&N Management Enterprises, LLC		E 5 Iron Rod
Roma Hart OPEN		
Norma Jean Thompson		The second secon
Lora G. Thomas Joseph B. & Melanie Thomas		
Donald M. & Montana Thomas		
George A. & Yvonne Starkey Alta W. Donahue		
Michael D. & Carol Wise		
OPEN Barbara Ann Fowler		
Jodie L. Yost		
Ruth E. Moore Donald M. Thomas. et ux		
	Contraction (1997)	
TM/Par Owner	Bk/Pg Acres	
10-4.1 Antero Resources Corporation	OR12/739 60.38	
10-4 Kevin L. & Tammy J. Thomas 9-9.1 Jennifer K. & Diane M. Thomas	OR7/290 32.22 AR46/754 40.00	
g-g Patrick L. & Tammy M. Smith	341/695 58.50	KZPOF T
9-12 Mary J. Patterson 9-13 Kevin L. & Tammy J. Thomas	176/58 30.00 OR 7/290 2.00	
10-5.3 Richard Daniel Bowen 9-16 Billy D. & Roma L. Hart	344/814 25.93 154/569 20.00	
9-15.3 Billy D. & Roma L. Thomas Hart	WB21/443 4.50	
9-15 Billy D. & Roma L. Thomas Hart 1 9-15.4 Roma L. Hart	277/668 5.40 OR33/240 5.53	
9-15.6 Kenneth O. Thomas	WB37/660 5.61	
9-15.7 Joseph B. & Melanie Thomas 9-15.5 Donald M. & Montana Thomas	277/664 5.65 277/656 5.56	
9-14 George A. & Yvonne Starkey	184/21 65.51	
9-15.1 James L. & Sandra Menges 9-15.2 James L. & Sandra Menges	201/143 0.46 221/486 0.46	
Michael D. & Carol Wise	349/420 71.70	
9-43.3 Kelly Anderson	306/450 2.28 284/160 1.34	5 10 1
1 9-43 George A. & Yvonne Starkey	350/455 15.70 227/187 2.95	F V the S
3 9-43.1 Robert V. & Myra L. Butcher	219/305 3.92	
9-47 Coastal Lumber Company 5 10-8 Don M. & Montana Thomas	<u>301/131</u> 67.24 136/131 56.36	
9-51 Shirley L. Chapman & Lois J. McPe	k OR26/323 21.50	
13-25.3 Clegg Jody Yost 'ILE NO: 197-54-M-18	354/552 23.75	DATE: March 4 20 21
RAWING NO: Patty Unit 1H	SE REST P	
SCALE: 1" = 1500'	STATE OF WEST	VIRGINIA RECEIOREDATOR'S WELL NO. Patty 1H
AINIMUM DEGREE OF ACCURACY:	DEPARTMENT OF ENVIRONME	VIRGINIA RECEIVEEDATORS WELL NO. Patty 1H ENTAL PROTEOTION OF OIL and Gas API WELL NO HOL VISION MAP 1 0 2021
Submeter PROVEN SOURCE OF ELEVATION:	OIL AND GAS D	NVISION MAR 1 0 2021 095 02732
WVDOT, Harrisville, WV	CANY SEARCE LIVE	STATE COUNTY PERMI
WELL TYPE: OIL GAS		STE DISPOSAEnvironmental Protect
	TION : STORAGE DEEP	X SHALLOW
OCATION: FLEVATION: As-Built 88	WATERSHED: Outlet Middle Isla	Ind Creek QUADRANGLE: Middlebourne
DISTRICT: Union		COUNTY: Tyler 04/16/202
SURFACE OWNER: Antero Resources	Corp.	ACREAGE: 60.38 60.38; 36.225; 38
	Joseph B. & Melanie Thomas; Alta W. Donahue; B illy & Mitchell Dunn; Roma Hart; Norma Jean Thompson; I	
		ACTURE OR STIMULATE D PLUG OFF OLD FORMATI
	N OTHER PHYSICAL CHANGE	IN WELL (SPECIFY) 6.500'T
□ PLUG AND ABANDON □ CLEA		RMATION: Marcellus Shale_ESTIMATED DEPTH: 12,600'
WELL OPERATOR: Antero Resource	Corporation DESIGNAT	ED AGENT: Dianna Stamper - CT Corporation System
ADDRESS: 1615 Wynkoop S		

WW-6A1 (5/13)

Operator's Well No. Patty Unit 1H

INFORMATION SUPPLIED UNDER WEST VIRGINIA CODE Chapter 22, Article 6A, Section 5(a)(5) IN LIEU OF FILING LEASE(S) AND OTHER CONTINUING CONTRACT(S)

Under the oath required to make the verification on page 1 of this Notice and Application, I depose and say that I am the person who signed the Notice and Application for the Applicant, and that -

- (1) the tract of land is the same tract described in this Application, partly or wholly depicted in the accompanying plat, and described in the Construction and Reclamation Plan;
- (2) the parties and recordation data (if recorded) for lease(s) or other continuing contract(s) by which the Applicant claims the right to extract, produce or market the oil or gas are as follows:

Lease Name or Number	Grantor, Lessor, etc.	Grantee, Lessee, etc.	Royalty	Book/Page
Barbara Ann Fowler Lease				
	Barbara Ann Fowler	Antero Resources Corporation	1/8+	0088/0385

*Partial Assignments to Antero Resources Corporation include 100% rights to extract, produce and market the oil and gas from the Marcellus and any other formations completed with this well.

Acknowledgement of Possible Permitting/Approval In Addition to the Office of Oil and Gas

The permit applicant for the proposed well work addressed in this application hereby acknowledges the possibility of the need for permits and/or approvals from local, state, or federal entities in addition to the DEP, Office of Oil and Gas, including but not limited to the following:

- WV Division of Water and Waste Management
- WV Division of Natural Resources WV Division of Highways
- U.S. Army Corps of Engineers
- U.S. Fish and Wildlife Service

County Floodplain Coordinator

The applicant further acknowledges that any Office of Oil and Gas permit in no way overrides, replaces, or nullifies the need for other permits/approvals that may be necessary and further affirms that all needed permits/approvals should be acquired from the appropriate authority before the affected activity is initiated.

*Co-tenancy utilization – At least 7 mineral owners in tract. At least 75% of the royalty owners have exocuted a lease on the tract. The interests of the remaining co-tengents were acquired	Well Operator: By: Its:	Antero Resources Corporation		
		Tim Rady	(m Vely	
		VP of Land		
pursuant to the Co-tenancy Modernization and Majority Protection Act				Page 1 of 1

Office of Oil and Gas

MAR 1 0 2021

WV Department of Environmental Protection

Operator's Well Number Patty Unit 1H

INFORMATION SUPPLIED UNDER WEST VIRGINIA CODE Chapter 22, Article 6A, Section 5(a)(5) IN LIEU OF FILING LEASE(S) AND OTHER CONTINUING CONTRACT(S)

Under the oath required to make the verification on page 1 of this Notice and Application, I depose and say that I am the person who signed the Notice and Application for the Applicant, and that –

- (1) the tract of land is the same tract described in this Application, partly or wholly depicted in the accompanying plat, and described in the Construction and Reclamation Plan;
- (2) the parties and recordation data (if recorded) for lease(s) or other continuing contract(s) by which the Applicant claims the right to extract, produce or market the oil or gas are as follows:

Grantor, lessor, etc.	Grantee, lessee, etc.	Royalty	Book/Page
<u>Berna J. Hammel Lease</u> Berna J. Hammel	Antero Resources Corporation	1/8+	0392/0778
Sally & Mitchell Dunn Lease Sally & Mitchell Dunn	Antero Resources Corporation	1/8+	0602/0022
<u>Roma Hart Lease</u> Roma Hart	Antero Resources Corporation	1/8+	0429/0537
<u>Norma Jean Thompson Lease</u> Norma Jean Thompson	Antero Resources Corporation	1/8+	0619/0381
<u>Lora G. Thomas Lease</u> Lora G. Thomas	Antero Resources Corporation	1/8+	0467/0489
<u>Alta W. Donahue Lease</u> Alta W. Donahue	Antero Resources Corporation	1/8+	0632/0493

RECEIVED CHAS MAR 1 0 2021 WV Department of Environmental Protection

*Partial Assignments to Antero Resources Corporation include 100% rights to extract, produce and market the oil and gas from the Marcellus and any other formations completed with this well.



West Virginia Department of Environmental Protection Chief, Office of Oil and Gas Attn: Mr. James Martin 601 57th Street SE Charleston, WV 25304

RE: Patty Unit 1H Quadrangle: Middlebourne 7.5' Tyler County/Ellsworth District, West Virginia

Mr. Martin:

Antero Resources Corporation (Antero) is submitting the following application for a new well work permit for the Patty Unit 1H horizontal shallow well. As an authorized representative, I certify that Antero has the right to extract, produce or market the oil or gas for all leases through which the Patty Unit 1H horizontal lateral will drill through including any and all roads crossed under as identified on the attached survey plat.

Sincerely,

Haley West

Haley West Senior Landman

Office of Oil and Gas MAR 1 0 2021 WV Department of Environmental Protection

STATE OF WEST VIRGINIA DEPARTMENT OF ENVIRONMENTAL PROTECTION, OFFICE OF OIL AND GAS NOTICE CERTIFICATION

Date of Notice Certification: 3/4/2

API No. 47- 095	*
Operator's Well No	Patty Unit 1H
	Roma Lou Pad

Notice has been given:

Pursuant to the provisions in West Virginia Code § 22-6A, the Operator has provided the required parties with the Notice Forms listed below for the tract of land as follows:

State:	West Virginia	LITMANAD 02	Easting:	502247.115m	
County:	Tyler	UTM NAD 83	Northing:	4370698.062m	
District:	Ellsworth	Public Road Acc	cess:	Pleasant Ridge Road	
Ouadrangle:	Middlebourne 7.5'	Generally used f	farm name:	Antero Resources Corp.	
Watershed:	Outlet Middle Island Creek				

Pursuant to West Virginia Code § 22-6A-7(b), every permit application filed under this section shall be on a form as may be prescribed by the secretary, shall be verified and shall contain the following information: (14) A certification from the operator that (i) it has provided the owners of the surface described in subdivisions (1), (2) and (4), subsection (b), section ten of this article, the information required by subsections (b) and (c), section sixteen of this article; (ii) that the requirement was deemed satisfied as a result of giving the surface owner notice of entry to survey pursuant to subsection (a), section ten of this article six-a; or (iii) the notice requirements of subsection (b), section sixteen of this article were waived in writing by the surface owner; and Pursuant to West Virginia Code § 22-6A-11(b), the applicant shall tender proof of and certify to the secretary that the notice requirements of section ten of the applicant.

Pursuant to West Virginia Code § 22-6A, the Operator has attached proof to this Notice Certification that the Operator has properly served the required parties with the following: *PLEASE CHECK ALL THAT APPLY	OOG OFFICE USE ONLY
□ 1. NOTICE OF SEISMIC ACTIVITY or ■ NOTICE NOT REQUIRED BECAUSE NO SEISMIC ACTIVITY WAS CONDUCTED	RECEIVED/ NOT REQUIRED
□ 2. NOTICE OF ENTRY FOR PLAT SURVEY or ■ NO PLAT SURVEY WAS CONDUCTED	P RECEIVED
3. NOTICE OF INTENT TO DRILL OF NOTICE NOT REQUIRED BECAUSE NOTICE OF ENTRY FOR PLAT SURVEY WAS CONDUCTED OF	RECEIVED/ NOT REQUIRED
WRITTEN WAIVER BY SURFACE OWNER (PLEASE ATTACH)	
4. NOTICE OF PLANNED OPERATION 6 6 6 6 7 6 7 6 7	s RECEIVED
■ 5. PUBLIC NOTICE MAR 1 0 2021	RECEIVED
6. NOTICE OF APPLICATION WV Department of Environmental Protect	

Required Attachments:

The Operator shall attach to this Notice Certification Form all Notice Forms and Certifications of Notice that have been provided to the required parties and/or any associated written waivers. For the Public Notice, the operator shall attach a copy of the Class II Legal Advertisement with publication date verification or the associated Affidavit of Publication. The attached Notice Forms and Certifications of Notice shall serve as proof that the required parties have been noticed as required under West Virginia Code § 22-6A. Pursuant to West Virginia Code § 22-6A-11(b), the Certification of Notice to the person may be made by affidavit of personal service, the return receipt card or other postal receipt for certified mailing.

Certification of Notice is hereby given:

THEREFORE, | Diana Hoff

, have read and understand the notice requirements within West Virginia Code § 22-6A. I certify that as required under West Virginia Code § 22-6A, I have served the attached copies of the Notice Forms, identified above, to the required parties through personal service, by registered mail or by any method of delivery that requires a receipt or signature confirmation. I certify under penalty of law that I have personally examined and am familiar with the information submitted in this Notice Certification and all attachments, and that based on my inquiry of those individuals immediately responsible for obtaining the information, I believe that the information is true, accurate and complete. I am aware that there are significant penalties for submitting false information, including the possibility of fine and imprisonment.

Well Operator: Antero Resources Corporation		Address:	1615 Wynkoop Street
By:	Diana Hoff Diana O. Hoff		Denver, CO 80202
Its:	Senior VP of Production	Facsimile:	303-357-7315
Telephone:	303-357-7223	Email:	mgriffith@anteroresources.com
MYC	MEGAN GRIFFITH NOTARY PUBLIC STATE OF COLORADO	(M	orn before me this 5-day of MARCA 2021 When the second se

Oil and Gas Privacy Notice:

The Office of Oil and Gas processes your personal information, such as name, address and telephone number, as part of our regulatory duties. Your personal information may be disclosed to other State agencies or third parties in the normal course of business or as needed to comply with statutory or regulatory requirements, including Freedom of Information Act requests. Our office will appropriately secure your personal information. If you have any questions about our use or your personal information, please contact DEP's Chief Privacy Officer at depprivacyofficer@wv.gov.

> RECEIVED Office of Oil and Cos

4709502732

MAR 1 0 2021

WV Department of Environmental Protection

API NO. 47-095 OPERATOR WELL NO. Patty Unit 1H Well Pad Name: Roma Lou Pad

STATE OF WEST VIRGINIA DEPARTMENT OF ENVIRONMENTAL PROTECTION, OFFICE OF OIL AND GAS <u>NOTICE OF APPLICATION</u>

Notice Time Requirement: notice shall be provided no later than the filing date of permit application.

Date of Notice: 3/5/2 Date Permit Application Filed: 3/5/2	
Notice of:	

\checkmark	PERMIT FOR ANY	CERTIFICATE OF APPROVAL FOR THE
	WELL WORK	CONSTRUCTION OF AN IMPOUNDMENT OR PIT

WW-6A

(9-13)

Delivery method pursuant to West Virginia Code § 22-6A-10(b)

PERSONAL	REGISTERED	METHOD OF DELIVERY THAT REQUIRES A
SERVICE	MAIL	RECEIPT OR SIGNATURE CONFIRMATION

Pursuant to W. Va. Code § 22-6A-10(b) no later than the filing date of the application, the applicant for a permit for any well work or for a certificate of approval for the construction of an impoundment or pit as required by this article shall deliver, by personal service or by registered mail or by any method of delivery that requires a receipt or signature confirmation, copies of the application, the erosion and sediment control plan required by section seven of this article, and the well plat to each of the following persons: (1) The owners of record of the surface of the tract on which the well is or is proposed to be located; (2) The owners of record of the surface tract or tracts overlying the oil and gas leasehold being developed by the proposed well work, if the surface tract is to be used for roads or other land disturbance as described in the erosion and sediment control plan submitted pursuant to subsection (c), section seven of this article; (3) The coal owner, operator or lessee, in the event the tract of land on which the well proposed to be drilled is located [sic] is known to be underlain by one or more coal seams: (4) The owners of record of the surface tract or tracts overlying the oil and gas leasehold being developed by the proposed well work, if the surface tract is to be used for the placement, construction, enlargement, alteration, repair, removal or abandonment of any impoundment or pit as described in section nine of this article; (5) Any surface owner or water purveyor who is known to the applicant to have a water well, spring or water supply source located within one thousand five hundred feet of the center of the well pad which is used to provide water for consumption by humans or domestic animals; and (6) The operator of any natural gas storage field within which the proposed well work activity is to take place. (c)(1) If more than three tenants in common or other co-owners of interests described in subsection (b) of this section hold interests in the lands, the applicant may serve the documents required upon the person described in the records of the sheriff required to be maintained pursuant to section eight, article one, chapter eleven-a of this code. (2) Notwithstanding any provision of this article to the contrary, notice to a lien holder is not notice to a landowner, unless the lien holder is the landowner. W. Va. Code R. § 35-8-5.7.a requires, in part, that the operator shall also provide the Well Site Safety Plan ("WSSP") to the surface owner and any water purveyor or surface owner subject to notice and water testing as provided in section 15 of this rule.

Application Notice WSSP Notice E&S Plan Notice Well Plat Notice is hereby provided to:

SURFACE OWNER(s)	
Name: Kevin L. Thomas	- /
Address: 4652 Saltwell Road	_ V
Bridgeport, WV 26330	_ •
Name: Antero Resources Corp.	
Address: 1615 Wynkoop Street	_ V
Denver, CO 80203	_
SURFACE OWNER(s) (Road and/or Other Di	sturbance)
Name: Kevin L. Thomas	_ /
Address: 4652 Saltwell Road	_ 1
Bridgeport, WV 26330	_ / /
Name: Antero Resources Corp.	_ \
Address: 1615 Wynkoop Street	_
Denver, CO 80203	_
□ SURFACE OWNER(s) (Impoundments or Pits)
Name:	_
Address:	_
	_

COAL OWNER OR LESSEE Name: NO DECLARATIONS ON RECORD WITH COUNTY			
On ARON			
COAL OPERATOR	D		
Name: NO DECLARATIONS ON RECORD WITH COUNTY	nd Gas		
Address:			
	12 1		
■ WATER PURVEYOR(s)/OWNER(s) OF WATER WELL, SPRING OR OTHER WATER SUPPLY SOURCE From			
Name: NONE IDENTIFIED	won		
Address:			
OPERATOR OF ANY NATURAL GAS STOR	AGE FIELD		
Name:			
Address:			

*Please attach additional forms if necessary

WW-6A (8-13)

4709502732

API NO. 47- 095 OPERATOR WELL NO. Fatty Unit 1H Well Pad Name: Roma Lou Pad

Notice is hereby given:

Pursuant to West Virginia Code § 22-6A-10(b), notice is hereby given that the undersigned well operator has applied for a permit for well work or for a certificate of approval for the construction of an impoundment or pit.

This Notice Shall Include:

Pursuant to W. Va. Code § 22-6A-10(b), this notice shall include: (1) copies of the application; (2) the erosion and sediment control plan required by section seven of this article; and (3) the well plat.

Pursuant to W. Va. Code § 22-6A-10(f), this notice shall include: (1) a statement of the time limits for filing written comments; (2) who may file written comments: (3) the name and address of the secretary for the purpose of filing the comments and obtaining additional information; and (4) a statement that the persons may request, at the time of submitting written comments, notice of the permit decision and a list of persons qualified to test water.

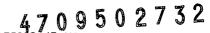
Pursuant to W. Va. Code R. § 35-8-5.7.a. the operator shall provide the Well Site Safety Plan to the surface owner and any water purveyor or surface owner subject to notice and water testing as provided in section 15 of this rule.

Pursuant to W. Va. Code R. § 35-8-15.2.c, this notice shall: (1) contain a statement of the surface owner's and water purveyor's right to request sampling and analysis; (2) advise the surface owner and water purveyor of the rebuttable presumption for contamination or deprivation of a fresh water source or supply; advise the surface owner and water purveyor that refusal to allow the operator to conduct a pre-drilling water well test constitutes a method to rebut the presumption of liability; (3) advise the surface owner and water purveyor of his or her independent right to sample and analyze any water supply at his or her own expense; advise the surface owner and water purveyor whether or not the operator will utilize an independent laboratory to analyze any sample; and (4) advise the surface owner and or water purveyor that he or she can obtain from the Chief a list of water testing laboratories in the subject area capable of and qualified to test water supplies in accordance with standard acceptable methods.

Additional information related to horizontal drilling may be obtained from the Secretary, at the WV Department of Environmental Protection headquarters, located at 601 57th Street, SE, Charleston, WV 25304 (304-926-0450) or by visiting www.dep.wv.gov/oil-office of Oil and Gas

Well Location Restrictions Pursuant to W. Va. Code § 22-6A-12, Wells may not be drilled within two hundred fifty feet measured horizontally from any existing water well or developed spring used for human or domestic animal consumption. The center of wer had smay not be located within six hundred twenty-five feet of an occupied dwelling structure, or a building two thousand five hundred square square used to house or shelter dairy cattle or poultry husbandry. This limitation is applicable to those wells, developed springs, dwellings or agricultural buildings that existed on the date a notice to the surface owner of planned entry for surveying or staking as provided in section ten of this article or a notice of intent to drill a horizontal well as provided in subsection (b), section sixteen of this article was provided, whichever occurs first, and to any dwelling under construction prior to that date. This limitation may be waived by written consent of the surface owner transmitted to the department and recorded in the real property records maintained by the clerk of the county commission for the county in which such property is located. Furthermore, the well operator may be granted a variance by the secretary from these distance restrictions upon submission of a plan which identifies the sufficient measures, facilities or practices to be employed during well site construction, drilling and operations. The variance, if granted, shall include terms and conditions the department requires to ensure the safety and protection of affected persons and property. The terms and conditions may include insurance, bonding and indemnification, as well as technical requirements. (b) No well pad may be prepared or well drilled within one hundred feet measured horizontally from any perennial stream, natural or artificial lake, pond or reservoir, or a wetland, or within three hundred feet of a naturally reproducing trout stream. No well pad may be located within one thousand feet of a surface or ground water intake of a public water supply. The distance from the public water supply as identified by the department shall be measured as follows: (1) For a surface water intake on a lake or reservoir, the distance shall be measured from the boundary of the lake or reservoir. (2) For a surface water intake on a flowing stream, the distance shall be measured from a semicircular radius extending upstream of the surface water intake. (3) For a groundwater source, the distance shall be measured from the wellhead or spring. The department may, in its discretion, waive these distance restrictions upon submission of a plan identifying sufficient measures, facilities or practices to be employed during well site construction, drilling and operations to protect the waters of the state. A waiver, if granted, shall impose any permit conditions as the secretary considers necessary. (c) Notwithstanding the foregoing provisions of this section, nothing contained in this section prevents an operator from conducting the activities permitted or authorized by a Clean Water Act Section 404 permit or other approval from the United States Army Corps of Engineers within any waters of the state or within the restricted areas referenced in this section. (d) The well location restrictions set forth in this section shall not apply to any well on a multiple well pad if at least one of the wells was permitted prior to the effective date of this article. (e) The secretary shall, by December 31, 2012, report to the Legislature on the noise, light, dust and volatile organic compounds generated by the drilling of horizontal wells as they relate to the well location restrictions regarding occupied dwelling structures pursuant to this section. Upon a finding, if any, by the secretary that the well location restrictions regarding occupied dwelling structures are inadequate or otherwise require alteration to address the items

WW-6A (8-13)



OPERATOR WELL NO. Patty Unit 1H Well Pad Name: Roma Lou Pad

examined in the study required by this subsection, the secretary shall have the authority to propose for promulgation legislative rules establishing guidelines and procedures regarding reasonable levels of noise, light, dust and volatile organic compounds relating to drilling horizontal wells, including reasonable means of mitigating such factors, if necessary.

Water Well Testing:

Pursuant to West Virginia Code § 22-6A-10(d), notification shall be made, with respect to surface landowners identified in subsection (b) or water purveyors identified in subdivision (5), subsection (b) of this section, of the opportunity for testing their water well. The operator shall provide an analysis to such surface landowner or water purveyor at their request.

Water Testing Laboratories:

Pursuant to West Virginia Code § 22-6A-10(i), persons entitled to notice pursuant to subsection (b) of this section may contact the department to ascertain the names and locations of water testing laboratories in the subject area capable and qualified to test water supplies in accordance with standard accepted methods. In compiling that list of names the department shall consult with the state Bureau for Public Health and local health departments. A surface owner and water purveyor has an independent right to sample and analyze any water supply at his or her own expense. The laboratory utilized by the operator shall be approved by the agency as being certified and capable of performing sample analyses in accordance with this section.

Rebuttable Presumption for Contamination or Deprivation of a Fresh Water Source or Supply:

W. Va. Code § 22-6A-18 requires that (b) unless rebutted by one of the defenses established in subsection (c) of this section, in any action for contamination or deprivation of a fresh water source or supply within one thousand five hundred feet of the center of the well pad for horizontal well, there is a rebuttable presumption that the drilling and the oil or gas well or either was the proximate cause of the contamination or deprivation of the fresh water source or supply. (c) In order to rebut the presumption of liability established in subsection (b) of this section, the operator must prove by a preponderance of the evidence one of the following defenses: (1) The pollution existed prior to the drilling or alteration activity as determined by a predrilling or prealteration water well test. (2) The landowner or water purveyor refused to allow the operator access to the property to conduct a predrilling or prealteration water well test. (3) The water supply is not within one thousand five hundred feet of the well. (4) The pollution occurred more than six months after completion of drilling or alteration activities. (5) The pollution occurred as the result of some cause other than the drilling or alteration activity. (d) Any operator electing to preserve its defenses under subdivision (1), subsection (c) of this section shall retain the services of an independent certified laboratory to conduct the predrilling or prealteration water well test. A copy of the results of the test shall be submitted to the department and the surface owner or water purveyor in a manner prescribed by the secretary. (e) Any operator shall replace the water supply of an owner of interest in real property who obtains all or part of that owner's supply of water for domestic, agricultural, industrial or other legitimate use from an underground or surface source with a comparable water supply where the secretary determines that the water supply has been affected by contamination, diminution or interruption proximately caused by the oil or gas operation, unless waived in writing by that owner. (f) The secretary may order the operator conducting the oil or gas operation to: (1) Provide an emergency drinking water supply within twenty-four hours; (2) Provide temporary water supply within seventy-two hours; (3) Within thirty days begin activities to establish a permanent water supply or submit a proposal to the secretary outlining the measures and timetables to be used in establishing a permanent supply. The total time in providing a permanent water supply may not exceed two years. If the operator demonstrates that providing a permanent replacement water supply cannot be completed within two years, the secretary may extend the time frame on case-by-case basis; and (4) Pay all reasonable costs incurred by the real property owner in securing a water supply. (g) A person as described in subsection (b) of this section aggrieved under the provisions of subsections (b), (e) or (f) of this section may seek relief in court... (i) Notwithstanding the denial of the operator of responsibility for the damage to the real property owner's water supply or the status of any appeal on determination of liability for the damage to the real property owner's water supply, the operator may not discontinue providing the required water service until authorized to do so by the secretary or a court of competent jurisdiction.

Written Comment:

Pursuant to West Virginia Code § 22-6A-11(a), all persons described in subsection (b), section ten of this article may file written comments with the secretary as to the location or construction of the applicant's proposed well work within the secretary as after the application is filed with the secretary. All persons described in West Virginia Code § 22-6A-10(b) may file written the location or construction of the applicant's proposed well work to the Secretary at:

Chief, Office of Oil and Gas Department of Environmental Protection 601 57th St. SE Charleston, WV 25304 (304) 926-0450

Such persons may request, at the time of submitting written comments, notice of the permit decision and a list of persons qualified to test water. NOTE: YOU ARE NOT REQUIRED TO FILE ANY COMMENT.

MAR 1 0 2021 WV Department of Environmental Protection

WW-6A (8-13) 4709502732

API NO. 47- 095

OPERATOR WELL NO. Patty Unit 1H Well Pad Name: Roma Lou Pad

Time Limits and Methods for Filing Comments.

The law requires these materials to be served on or before the date the operator files its Application. You have **THIRTY (30) DAYS** after the filing date to file your comments. Comments must be filed in person or received in the mail by the Chief's office by the time stated above. You may call the Chief's office to be sure of the date. Check with your postmaster to ensure adequate delivery time or to arrange special expedited handling. If you have been contacted by the well operator and you have signed a "voluntary statement of no objection" to the planned work described in these materials, then the permit may be issued at any time.

Pursuant to West Virginia Code § 22-6A-11(c)(2), Any objections of the affected coal operators and coal seam owners and lessees shall be addressed through the processes and procedures that exist under sections fifteen, seventeen and forty, article six of this chapter, as applicable and as incorporated into this article by section five of this article. The written comments filed by the parties entitled to notice under subdivisions (1), (2), (4), (5) and (6), subsection (b), section ten of this article shall be considered by the secretary in the permit issuance process, but the parties are not entitled to participate in the processes and proceedings that exist under sections fifteen, seventeen or forty, article six of this chapter, as applicable and as incorporated into this article by section five of this article.

Comment Requirements

Your comments must be in writing and include your name, address and telephone number, the well operator's name and well number and the approximate location of the proposed well site including district and county from the application. You may add other documents, such as sketches, maps or photographs to support your comments.

Disclaimer: All comments received will be placed on our web site http://www.dep.wv.gov/oil-and-gas/Horizontal-

<u>Permits/Pages/default.aspx</u> and the applicant will automatically be forwarded an email notice that such comments have been submitted. The applicant will be expected to provide a response to comments submitted by any surface owner, water purveyor or natural gas storage operator noticed within the application.

Permit Denial or Condition

The Chief has the power to deny or condition a well work permit. Pursuant to West Virginia Code § 22-6A-8(d), the permit may not be issued or be conditioned, including conditions with respect to the location of the well and access roads prior to issuance if the director determines that:

- (1) The proposed well work will constitute a hazard to the safety of persons;
- (2) The plan for soil erosion and sediment control is not adequate or effective;
- (3) Damage would occur to publicly owned lands or resources; or
- (4) The proposed well work fails to protect fresh water sources or supplies.

A permit may also be denied under West Virginia Code § 22-6A-7(k), the secretary shall deny the issuance of a permit if the secretary determines that the applicant has committed a substantial violation of a previously issued permit for a horizontal well, including the applicable erosion and sediment control plan associated with the previously issued permit, or a substantial violation of one or more of the rules promulgated under this article, and in each instance has failed to abate or seek review of the violation within the time prescribed by the secretary pursuant to the provisions of subdivisions (1) and (2), subsection (a), section five of this article and the rules promulgated hereunder, which time may not be unreasonable.

Pursuant to West Virginia Code § 22-6A-10(g), any person entitled to submit written comments to the secretary pursuant to subsection (a), section eleven of this article, shall also be entitled to receive from the secretary a copy of the permit as issued or a copy of the order modifying or denying the permit if the person requests receipt of them as a part of the written comments submitted concerning the permit application. Such persons may request, at the time of submitting written comments, notice of the permit decision and a list of persons qualified to test water.

Office of Oil and Gae MAR I 0 2021 WV Department of fironmental Protection

WW-6A	
(8-13)	

API NO. 47- 095 -OPERATOR WELL NO. Patty Unit 1H Well Pad Name: Roma Lou Pad

Notice is hereby given by:

Well Operator: Ar	tero Resources C	Corporation	
Telephone: (303)		Diana O. Hoff	
Email: mgriffith@an	teroresources.com	m W	

Address: 1615 Wynkoop Street		
Denver, CO 80202		
Facsimile:	303-357-7315	

Oil and Gas Privacy Notice:

The Office of Oil and Gas processes your personal information, such as name, address and telephone number, as part of our regulatory duties. Your personal information may be disclosed to other State agencies or third parties in the normal course of business or as needed to comply with statutory or regulatory requirements, including Freedom of Information Act requests. Our office will appropriately secure your personal information. If you have any questions about our use or your personal information, please contact DEP's Chief Privacy Officer at <u>depprivacyofficer@wv.gov</u>.

	the part of the second s
-	MEGAN GRIFFITH
	NOTARY PUBLIC
	STATE OF COLORADO
	NOTARY ID 20184011666
	MY COMMISSION EXPIRES MARCH 13. 2022

day of MARCA 2021 Subscribed and sworn before me this, 13/202 Notary Public 3 My Commission Expires

Office of Oil and Gas MAR 1 0 2021 WV Department of Environmental Protection

Multiple Wells on Roma Lou Pad

STATE OF WEST VIRGINIA DEPARTMENT OF ENVIRONMENTAL PROTECTION, OFFICE OF OIL AND GAS NOTICE OF INTENT TO DRILL

Pursuant to W. Va. Code § 22-6A-16(b), the Notice of Intent to Drill is only required if the notice requirements of W. Va. Code § 22-6A-10(a) have NOT been met or if the Notice of Intent to Drill requirement has NOT been waived in writing by the surface owner.

 Notice Time Requirement: Notice shall be provided at least TEN (10) days prior to filing a permit application.

 Date of Notice:
 02/03/2021

 Date Permit Application Filed:
 03/05/2021

Delivery method pursuant to West Virginia Code § 22-6A-16(b)

	HAND	CERTIFIED MAIL
	DELIVERY	RETURN RECEIPT REQUESTED

Pursuant to W. Va. Code § 22-6A-16(b), at least ten days prior to filing a permit application, an operator shall, by certified mail return receipt requested or hand delivery, give the surface owner notice of its intent to enter upon the surface owner's land for the purpose of drilling a horizontal well: *Provided*, That notice given pursuant to subsection (a), section ten of this article satisfies the requirements of this subsection as of the date the notice was provided to the surface owner: *Provided*, *however*, That the notice requirements of this subsection may be waived in writing by the surface owner. The notice, if required, shall include the name, address, telephone number, and if available, facsimile number and electronic mail address of the operator and the operator's authorized representative.

Notice is hereby provided to the SURFACE OWNER(s):

Name: Kevin L. Thomas
Address: 4652 Saltwell Road
Bridgeport, WV 26330

Notice is hereby given:

Pursuant to West Virginia Code § 22-6A-16(b), notice is hereby given that the undersigned well operator has an intent to enter upon the surface owner's land for the purpose of drilling a horizontal well on the tract of land as follows:

State:	West Virginia	LUTANIAD RD Easting	g: 502247.115m
County:	Tyler	UTM NAD 83 Northi	ng: 4370698.062m
District: Quadrangle:	Ellsworth	Public Road Access:	Pleasant Ridge Road
	Middlebourne 7.5	Generally used farm nan	Antero Resources Corp.
Watershed:	Outlet Middle Island Creek		

This Notice Shall Include:

Pursuant to West Virginia Code § 22-6A-16(b), this notice shall include the name, address, telephone number, and if available, facsimile number and electronic mail address of the operator and the operator's authorized representative. Additional information related to horizontal drilling may be obtained from the Secretary, at the WV Department of Environmental Protection headquarters, located at 601 57th Street, SE, Charleston, WV 25304 (304-926-0450) or by visiting www.dep.wv.gov/oil-and-gas/pages/default.aspx.

Notice is hereby given by:

Well Operator:	Antero Resources Corporation	Authorized Representative:	Matter
Address:	1615 Wynkoop St.	Address:	1615 Wynkoop St.
	Denver, CO 80202		Demerica 80202021
Telephone:	303-357-7223	Telephone:	303-357-7223
Email:	mgriffith@anteroresources.com	Email:	ngriffih@anleroresources.com
Facsimile:	303-357-7315	Facsimile:	303-357-7315

Oil and Gas Privacy Notice:

The Office of Oil and Gas processes your personal information, such as name, address and telephone number, as part of our regulatory duties. Your personal information may be disclosed to other State agencies or third parties in the normal course of business or as needed to comply with statutory or regulatory requirements, including Freedom of Information Act requests. Our office will appropriately secure your personal information. If you have any questions about our use or your personal information, please contact DEP's Chief Privacy Officer at depprivacyofficer@wy.gov.

STATE OF WEST VIRGINIA DEPARTMENT OF ENVIRONMENTAL PROTECTION, OFFICE OF OIL AND GAS NOTICE OF PLANNED OPERATION

Notice Time Requirement: notice shall be provided no later than the filing date of permit application. Date of Notice: 03/05/2021 Date Permit Application Filed: 03/05/2021

Delivery method pursuant to West Virginia Code § 22-6A-16(c)

CERTIFIED MAIL	HAND
RETURN RECEIPT REQUESTED	DELIVERY

Pursuant to W. Va. Code § 22-6A-16(c), no later than the date for filing the permit application, an operator shall, by certified mail return receipt requested or hand delivery, give the surface owner whose land will be used for the drilling of a horizontal well notice of the planned operation. The notice required by this subsection shall include: (1) A copy of this code section; (2) The information required to be provided by subsection (b), section ten of this article to a surface owner whose land will be used in conjunction with the drilling of a horizontal well; and (3) A proposed surface use and compensation agreement containing an offer of compensation for damages to the surface affected by oil and gas operations to the extent the damages are compensable under article six-b of this chapter. (d) The notices required by this section shall be given to the surface owner at the address listed in the records of the sheriff at the time of notice.

Notice is hereby provided to the SURFACE OWNER(s)

(at the address listed in the records of the sheriff at the time of notice):

Name: Kevin L. Thomas	Name: Antero Resources Corporation
Address: 4652 Saltwell Road	Address: 1615 Wynkoop Street
Bridgeport, WV 26330	Denver, CO 80203

Notice is hereby given:

Pursuant to West Virginia Code § 22-6A-16(c), notice is hereby given that the undersigned well operator has developed a planned operation on the surface owner's land for the purpose of drilling a horizontal well on the tract of land as follows:

State:	West Virginia	
County:	Tyler	
District:	Ellsworth	
Quadrangle:	adrangle: Middlebourne 7.5'	
Watershed: Outlet Middle Island Creek		

UTM NAD 83	Easting: Northing:
Public Road Ac	
Generally used	farm name:

a of land as follows:	
502247.115m	-
4370698.062m	
Plesant Ridge Road	
Antero Resources Corp.	
	502247,115m 4370698.062m Plesant Ridge Road

This Notice Shall Include:

Pursuant to West Virginia Code § 22-6A-16(c), this notice shall include: (1)A copy of this code section; (2) The information required to be provided by **W. Va. Code § 22-6A-10(b)** to a surface owner whose land will be used in conjunction with the drilling of a horizontal well; and (3) A proposed surface use and compensation agreement containing an offer of compensation for damages to the surface affected by oil and gas operations to the extent the damages are compensable under article six-b of this chapter. Additional information related to horizontal drilling may be obtained from the Secretary, at the WV Department of Environmental Protection headquarters, located at 601 57th Street, SE, Charleston, WV 25304 (304-926-0450) or by visiting <u>www.dep.wv.gov/oil-and-gas/pages/default.aspx</u>.

Well Operator:	Antero Resources Corporation	Address:	1615 Wynkoop Street
Telephone:	(303) 357-7310		Denver, CO 80202 MAR 1 0 202+
Email:	mgriffith@anteroresources.com	Facsimile:	303-357-7315
Oil and Can Pa	inan Nation		Environmental

Oil and Gas Privacy Notice:

The Office of Oil and Gas processes your personal information, such as name, address and telephone number, as part of our regulatory duties. Your personal information may be disclosed to other State agencies or third parties in the normal course of business or as needed to comply with statutory or regulatory requirements, including Freedom of Information Act requests. Our office will appropriately secure your personal information. If you have any questions about our use or your personal information, please contact DEP's Chief Privacy Officer at deprivacyofficer@wv.gov.



WEST VIRGINIA DEPARTMENT OF TRANSPORTATION

Division of Highways

1900 Kanawha Boulevard East • Building Five • Room 110 Charleston, West Virginia 25305-0430 • (304) 558-3505

Byrd E. White, III Secretary of Transportation/ Commissioner of Highways Jimmy Wriston, P. E. Deputy Secretary/ Deputy Commissioner

March 3, 2021

James A. Martin, Chief Office of Oil and Gas Department of Environmental Protection 601 57th Street, SE Charleston, WV 25304

Subject: DOH Permit for the Roma Lou Pad, Tyler County Patty Unit 1H Well Site

Dear Mr. Martin,

This well site will be accessed from a DOH permit #06-2019-0758 which has been issued to Antero Resources for access to the State Road for a well site located off Tyler County Route 10/1 SLS MP0.59.

This operator is in compliance with §22-6A-20 of the WV Code. Operator has signed a STATEWIDE OIL AND GAS ROAD MAINTENANCE BONDING AGREEMENT and provided the required Bond. This operator is currently in compliance with the DOH OIL AND GAS POLICY dated October 1, 2018. This letter is valid for permitting purposes for one year from the date of this letter.

Very Truly Yours,

Dary & Clayton

Gary K. Clayton, P.E. Regional Mainten acce Engineer Central Office O&G Coordinator MAR 1 0 2021

WV Department of Environmental Protection

Cc: Megan Griffith Antero Resources CH, OM, D-6 File

4709502732 List of Anticipated Additives Used for Fracturing or Stimulating Well

Additives	Chemical Abstract Service Number (CAS #)	
Fresh Water	7732-18-5	
2 Phosphobutane 1,2,4 tricarboxylic acid	37971-36-1	
Ammonium Persulfate	7727-54-0	
Anionic copolymer	Proprietary	
Anionic polymer	Proprietary	
BTEX Free Hydrotreated Heavy Naphtha	64742-48-9	
Cellulase enzyme	Proprietary	
Demulsifier Base	Proprietary	
Ethoxylated alcohol blend	Mixture	
Ethoxylated Nonylphenol	68412-54-4	
Ethoxylated oleylamine	26635-93-8	
Ethylene Glycol	107-21-1	
Glycol Ethers	111-76-2	
Guar gum	9000-30-0	
Hydrogen Chloride	7647-01-0	
Hydrotreated light distillates, non-aromatic, BTEX free	64742-47-8	
Isopropyl alcohol	67-63-0	
liquid, 2,2-dibromo-3-nitrilopropionamide	10222-01-2	
Microparticle	Proprietary	
Petroleum Distillates (BTEX Below Detect)	64742-47-8	
Polyacrylamide	57-55-6	
Propargyl Alcohol	107-19-7	
Propylene Glycol	57-55-6	
Quartz	14808-60-7	
Sillica, crystalline quartz	7631-86-9	
Sodium Chloride	7647-14-5	
Sodium Hydroxide	1310-73-2	
Sugar	57-50-1	
Surfactant	68439-51-0	
Suspending agent (solid)	14808-60-7	
Tar bases, quinoline derivs, benzyl chloride-quaternized	72480-70-7	
Solvent Naphtha, petroleum, heavy aliph	64742-96-7	
Soybean Oil, Me ester	67784-80-9	
Copolymer of Maleic and Acrylic Acid	52255-49-9 15827-60 Sil and G	
DETA phosphonate	15827-60-601 and	
Hexamthylene Triamine Penta	34640500-1	
Phosphino Carboxylic acid polymer	71050-62-9	
Hexamethylene Diamine Tetra	23605-75-5	
2-Propenoic acid, polymer with 2 propenamide	9003-06-9	
Hexamethylene diamine penta (methylene phosphonic acid)	23605-74-5	
Diethylene Glycol	111-46-6	
Methenamine	100-97-0	
Polyethylene polyamine	68603-67-8	
Coco amine	61791-14-8	
2-Propyn-1-olcompound with methyloxirane	38172-91-7	

