

west virginia department of environmental protection

Office of Oil and Gas 601 57<sup>th</sup> Street, S.E. Charleston, WV 25304 (304) 926-0450 fax: (304) 926-0452

Harold D. Ward, Cabinet Secretary www.dep.wv.gov

Monday, December 5, 2022 PERMIT MODIFICATION APPROVAL Horizontal 6A / New Drill

#### ANTERO RESOURCES CORPORATION 1615 WYNKOOP STREET

#### DENVER, CO 80202

Re: Permit Modification Approval for FORSTER UNIT 2H 47-095-02804-00-00

Lateral Extension

#### ANTERO RESOURCES CORPORATION

The Office of Oil and Gas has reviewed the attached permit modification for the above referenced permit. The attached modification has been approved and well work may begin. Please be reminded that the oil and gas inspector is to be notified twenty-four (24) hours before permitted well work is commenced.

If there are any questions, please feel free to contact me at (304) 926-0450,

James A. Martin Chief

Operator's Well Number: FORSTER UNIT 2H Farm Name: ANTERO MIDSTREAM LLC U.S. WELL NUMBER: 47-095-02804-00-00 Horizontal 6A New Drill Date Modification Issued: 12/5/2022

Promoting a healthy environment.

CK# 4014925 11/15/22 \$15000

WW-6B (04/15)

Expedited Mod 4709502804

API NO. 47-095

OPERATOR WELL NO. Forster Unit 2H Well Pad Name: Beech Run Pad

#### STATE OF WEST VIRGINIA DEPARTMENT OF ENVIRONMENTAL PROTECTION, OFFICE OF OIL AND GAS WELL WORK PERMIT APPLICATION

1) Well Operator: Antero Res	sources Corpora	494507062	095-Tyler	Ellsworth F	Porter Falls 7.5'
		Operator ID	County	District (	Quadrangle
2) Operator's Well Number: Fo	orster Unit 2H	Well Pa	ad Name: Bee	ch Run Pad	
3) Farm Name/Surface Owner:	Antero Midstream	n LLC Public Ro	ad Access: Be	ech Run Rd.	
4) Elevation, current ground:	1223' El	evation, proposed	l post-construc	tion:	
5) Well Type (a) Gas X Other	Oil	Une	lerground Stora	age	
	allow X prizontal X	Deep			
6) Existing Pad: Yes or No Ye	S				
7) Proposed Target Formation( Marcellus Shale: 7500' TVD,					
8) Proposed Total Vertical Dep	th: 7500' TVD				
9) Formation at Total Vertical		5			
10) Proposed Total Measured I	Depth: 25200' M	D			
11) Proposed Horizontal Leg L	ength: 15842'				
12) Approximate Fresh Water	Strata Depths:	880'			
<ul><li>13) Method to Determine Fresh</li><li>14) Approximate Saltwater Dep</li></ul>	- mater Depuis.	4709530853000	0		
15) Approximate Coal Seam D	epths: 431'	_			
16) Approximate Depth to Pos	sible Void (coal m	ine, karst, other):	None Anticip	ated	
17) Does Proposed well location directly overlying or adjacent to		ms Yes	N	• X	DEAL
(a) If Yes, provide Mine Info	Name:				RECEIVED Office of Oil and Gas
(-), p.o.,	Depth:				DEC 0 5 2022
	Seam:				WV Department of
	Owner:			E	nvironmental Protectio

Page 1 of 3

9/09/2022 11/30/20

API NO. 47-095

OPERATOR WELL NO. Forster Unit 2H Well Pad Name: Beech Run Pad

WW-6B (04/15)

18)

# CASING AND TUBING PROGRAM

ТҮРЕ	Size (in)	<u>New</u> <u>or</u> <u>Used</u>	Grade	<u>Weight per ft.</u> (lb/ft)	FOOTAGE: For Drilling (ft)	INTERVALS: Left in Well (ft)	CEMENT: Fill-up (Cu. Ft.)/CTS
Conductor	20"	New	X-60	78.67#	100	100	CTS, 96 Cu. Ft.
Fresh Water	13-3/8"	New	J-55	54.5#	930	930	CTS, 969 Cu. Ft.
Coal	9-5/8"	New	J-55	36#	3000	3000	CTS, 1221 Cu. Ft.
Intermediate							
Production	5-1/2"	New	P-110HP	23#	25200	25200	5422 Cu. Ft
Tubing	2-3/8"	New	N-80	4.7#			
Liners							

TYPE	Size (in)	<u>Wellbore</u> <u>Diameter (in)</u>	<u>Wall</u> <u>Thickness</u> <u>(in)</u>	Burst Pressure (psi)	Anticipated Max. Internal Pressure (psi)	Cement Type	<u>Cement</u> <u>Yield</u> (cu. ft./k)	
Conductor	20"	24"	0.375"	2250	50	Class A	~1.18	
Fresh Water	13-3/8"	17-1/2"	0.38"	2730	1000	Class A	~1.18	
Coal	9-5/8"	12-1/4"	0.352"	3520	1500	Class A	~1.18	
Intermediate								
Production	5-1/2"	8-3/4" & 8-1/2"	0.415"	14,360	2500	Class G/H	~1.8	
Tubing	2-3/8"	4.778"	0.19"	11,200				
Liners								

## PACKERS

N/A	
N/A	RECEIVED Office of Oil and Gas
N/A	DEC 0 5 2022
	N/A

WV Department of Environmental Protection

Page 2 of 3

Steve M465 11 60/12/09/2022

WW-6B (10/14)

API NO. 47- 095

OPERATOR WELL NO. Forster Unit 2H Well Pad Name: Besch Run Pad

19) Describe proposed well work, including the drilling and plugging back of any pilot hole:

Drill a new horizontal shallow well into the Marcellus Shale.

\*Antero will be air drilling the fresh water string which makes it difficult to determine when fresh water is encountered. Therefore, we have built in a buffer for the casing setting depth which helps to ensure that all fresh water zones are covered.

20) Describe fracturing/stimulating methods in detail, including anticipated max pressure and max rate:

Antero plans to pump Slickwater into the Marcellus Shale formation in order to ready the well for production. The fluid will be comprised of approximately 99 percent water and sand, with less than 1 percent special-purpose additives as shown in the attached "List of Anticipated Additives Used for Fracturing or Stimulating Well."

Anticipated Max Pressure - 9300 lbs Anticipated Max Rate - 80 bpm

21) Total Area to be disturbed, including roads, stockpile area, pits, etc., (acres): 24.47 acres

22) Area to be disturbed for well pad only, less access road (acres): 12.89 acres

23) Describe centralizer placement for each casing string:

Conductor: no centralizers

Surface Casing: one centralizer 10' above the float shoe, one on the insert float collar and one every 4th joint spaced up the hole to surface.

Intermediate Casing: one centralizer above float joint, one centralizer 5' above float collar and one every 4th collar to surface. Production Casing: one centralizer at shoe joint and one every 3 joints to top of cement in intermediate casing.

24) Describe all cement additives associated with each cement type: RECEIVED Office of Oil and Gas

Conductor: no additives, Class A cement.

Surface: Class A cement with 2-3% calcium chloride and 1/4 lb of flake

Intermediate: Class A cement with 1/4 lb of flake, 5 gallons of clay treat

Production: Lead cement- 50/50 Class H/Poz + 1.5% salt + 1% C-45 + 0.5% C-16a + 0.2% C-12 + 0.45% C-20 + 0.05% C-51 Production: Tail cement- Class H + 45 PPS Calcium Carbonate + 1.0% FL-160 + 0.2% ACGB-47 + 0.05% ACSA-51 + 0.2% ACR-20

DEC 0 5 2022

WV Department of

Environmental Protection

25) Proposed borehole conditioning procedures:

Conductor: blowhole clean with air, run casing, 10 bbls fresh water.

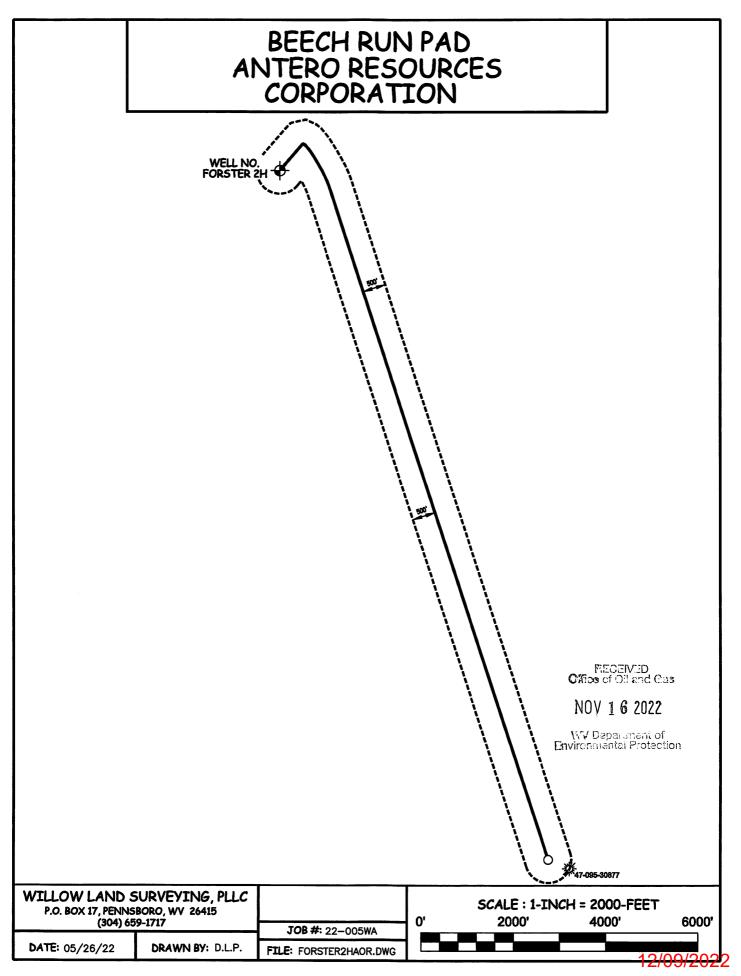
Surface: blowhole clean with air, trip to conductor shoe, trip to bottom, blowhole clean with air, trip out, run casing, circulate pipe capacity + 40 bbls fresh water followed by 25 bbls bentonite mud, 10 bbls fresh water spacer.

Intermediate: blowhole clean with air, trip to surface casing shoe, trip to bottom, blowhole clean with air, trip out, run casing, circulate 40 bbls brine water followed by 10 bbls fresh water and 25 bbls bentonite mud, pump 10 bbls fresh water.

Production: circulate with 14 lb/gal NaCl mud, trip to middle of lateral, circulate, pump high viscosity sweep, trip to base of curve, pump high viscosity sweep, trip to top of curve, trip to bottom, circulate, pump high viscosity sweep, trip out, run casing, circulate 10 bbls fresh water, pump 48 bbls barite pill, pump 10 bbls fresh water followed by 48 bbls mud flush and 10 bbls water.

\*Note: Attach additional sheets as needed.

Steve M944



UWI (APINum)	Well Name	Well Number	Operator	Historical Operator	TD	Perforated Interval (shallowest, deepest)	Perforated Formation(s)	Producible Formation(s) not perf'd
47095308770000	GEORGE W BAILEY 1	2005	MANUFACT LIGHT & HEAT	MANUFACT LIGHT &HEAT	2,029		Big Injun	Berea, Weir, Alexander

.

•

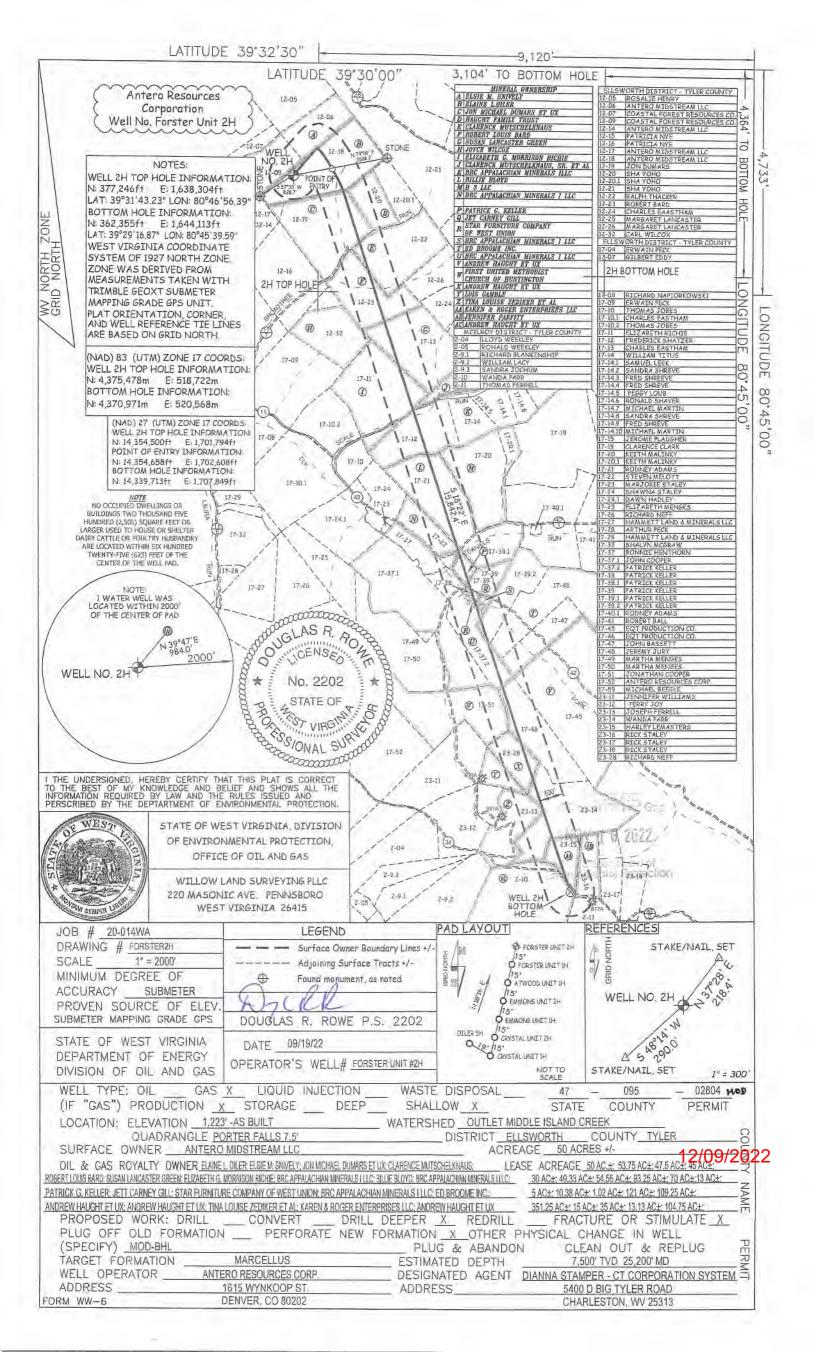
WW Department of Environmental Protection

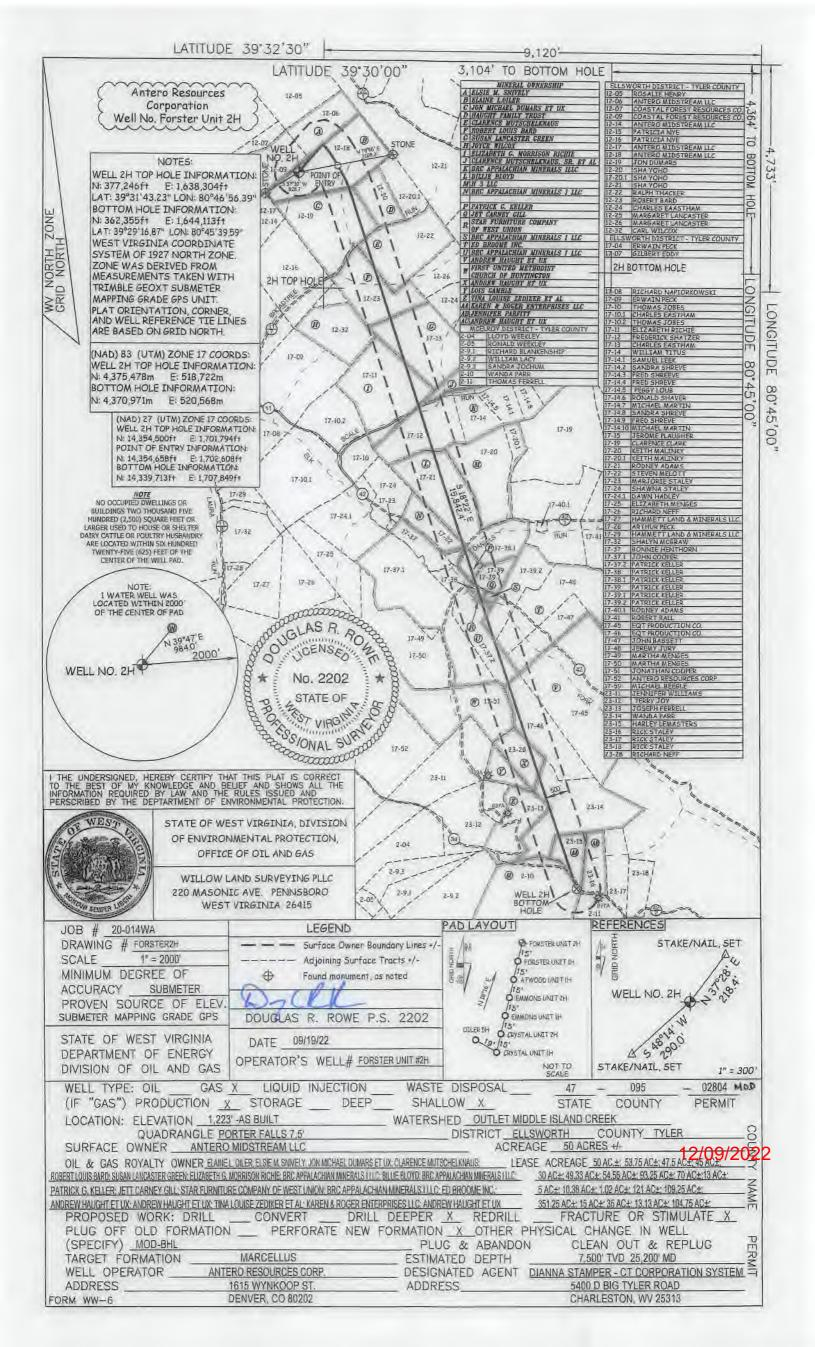
Ciros of Olivard Cas

-

-

•





Operator's Well Number Forster Unit 2H MOD

#### INFORMATION SUPPLIED UNDER WEST VIRGINIA CODE Chapter 22, Article 6A, Section 5(a)(5) IN LIEU OF FILING LEASE(S) AND OTHER CONTINUING CONTRACT(S)

Under the oath required to make the verification on page 1 of this Notice and Application, I depose and say that I am the person who signed the Notice and Application for the Applicant, and that –

- (1) the tract of land is the same tract described in this Application, partly or wholly depicted in the accompanying plat, and described in the Construction and Reclamation Plan;
- (2) the parties and recordation data (if recorded) for lease(s) or other continuing contract(s) by which the Applicant claims the right to extract, produce or market the oil or gas are as follows:

Grantor, lessor, etc.	Grantee, lessee, etc.	Royalty	Book/Page	
B: Elaine L. Oiler Lease				
Elaine L. Oiler	Petroedge Energy LLC	1/8	0399/0725	
Petroedge Energy LLC	Statoil USA Onshore Properties	Assignment	0406/0147	
Statoil USA Onshore Properties	EQT Production Company	Assignment	0539/0239	
			0663/0001	
EQT Production Company	Antero Resources Corporation	Assignment	0003/0001	
A: Elsie M. Snively Lease				
Elsie M. Snively	Statoil USA Onshore Properties Inc	1/8+	0463/0680	
Statoil USA Onshore Properties Inc	EQT Production Company	Assignment	0539/0239	
EQT Production Company	Antero Resources Corporation	Assignment	0663/0001	
C: Jon Michael Dumars et ux Lease				
Jon Michael Dumars et ux	Petroedge Energy LLC	1/8+	0397/0007	
Petroedge Energy LLC	Statoil USA Onshore Properties Inc	Assignment	0406/0147	
Statoil USA Onshore Properties Inc	EQT Production Company	Assignment	0539/0239	
EQT Production Company	Antero Resources Corporation	Assignment	0663/0001	
E: Clarence Mutschelkaus Lease				
Clarence Mustchelkaus	Antero Resources Corporation	1/8+	0156/0242	
F: Robert Louis Bard Lease				
Robert Louis Bard	Petroedge Energy LLC	1/8+	0387/0248	
Petroedge Energy LLC	Statoil USA Onshore Properties Inc	Assignment	0406/0147	
Statoil USA Onshore Properties Inc	EQT Production Company	Assignment	0539/0239	
EQT Production Company	Antero Resources Corporation	Assignment	0663/0001	
G: Susan Lancaster Green Lease		L. GE GEL.		
Susan Lancaster Green	Antero Resources Corporation	1/8+ NOV 1.6 2022	0526/0073	
1: Elizabeth G. Morrison Richie Lease		180 V I 10 2022		
Elizabeth G. Morrison Richie	Statoil USA Onshore Properties Inc	1/8+1 -1-1-1	0438/0685	
Statoil USA Onshore Properties Inc	EQT Production Company	Assignment() - Frotection	0539/0239	
EQT Production Company	Antero Resources Corporation	Assignment	0663/0001	
K: BRC Appalachian Minerals I LLC Lease				
BRC Appalachian Minerals I LLC	BRC Working Interest Company LLC	1/8+	0369/0300	
BRC Appalachian Minerals I LLC	BRC Working Interest Company LLC	Amend	0369/0648	
BRC Working Interest Company LLC	Chesapeake Appalachia, LLC	Assignment	0369/0784	
Chesapeake Appalachia, LLC	Statoil USA Onshore Properties Inc	Assignment	0378/0764	
Statoil USA Onshore Properties Inc	SWN Exchange Titleholder LLC	Assignment	0470/0668	
SWN Exchange Titleholder LLC	SWN Production Company LLC	Merger	0009/0404	
SWN Production Company LLC	Antero Exchange Properties	Assignment	0544/0242	
Antero Exchange Properties	Antero Resources Corporation	Merger	0525/0315	
L: Billie Bloyd Lease				
Billie Bloyd	Petroedge Energy LLC	1/8	0384/0072	
Petroedge Energy LLC	Statoil USA Onshore Properties Inc	Assignment	0406/0147	
Statoil USA Onshore Properties Inc	EQT Production Company	Assignment	0539/0239	
EQT Production Company	Antero Resources Corporation	Assignment	12/09/2022	

Operator's Well Number Forster Unit 2H MOD

#### INFORMATION SUPPLIED UNDER WEST VIRGINIA CODE Chapter 22, Article 6A, Section 5(a)(5) IN LIEU OF FILING LEASE(S) AND OTHER CONTINUING CONTRACT(S)

Under the oath required to make the verification on page 1 of this Notice and Application, I depose and say that I am the person who signed the Notice and Application for the Applicant, and that –

- (1) the tract of land is the same tract described in this Application, partly or wholly depicted in the accompanying plat, and described in the Construction and Reclamation Plan;
- (2) the parties and recordation data (if recorded) for lease(s) or other continuing contract(s) by which the Applicant claims the right to extract, produce or market the oil or gas are as follows:

Grantor, lessor, etc.	Grantee, lessee, etc.	Royalty	Book/Page
N: BRC Appalachian Minerals I LLC Lease			
BRC Appalachian Minerals I LLC	BRC Working Interest Company LLC	1/8+	0369/0300
BRC Appalachian Minerals I LLC	BRC Working Interest Company LLC	Amend	0369/0648
BRC Working Interest Company LLC	Chesapeake Appalachia, LLC	Assignment	0369/0784
Chesapeake Appalachia, LLC	Statoil USA Onshore Properties Inc	Assignment	0378/0764
Statoil USA Onshore Properties Inc	SWN Exchange Titleholder LLC	Assignment	0470/0668
SWN Exchange Titleholder LLC	SWN Production Company LLC	Merger	0009/0404
SWN Production Company LLC	Antero Exchange Properties	Assignment	0544/0242
Antero Exchange Properties	Antero Resources Corporation	Merger	0525/0315
<u>P: Patrick G. Keller Lease</u>			
Patrick G. Keller	Petroedge Energy LLC	1/8+	0383/0316
Petroedge Energy LLC	Statoil USA Onshore Properties Inc	Assignment	0406/0147
Statoil USA Onshore Properties Inc	EQT Production Company	Assignment	0539/0239
EQT Production Company	Antero Resources Corporation	Assignment	0663/0001
Q: Jet Carney Gill Lease	Detree des Franzielle	1 (9 -	0416/0542
Jet Carney Gill	Petroedge Energy LLC	1/8+	0416/0542
Petroedge Energy LLC	Statoil Onshore Properties Inc	Assignment	0406/0147
Statoil USA Onshore Properties Inc	EQT Production Company	Assignment	0539/0239
EQT Production Company	Antero Resources Corporation	Assignment	0663/0001
<u>R: Star Furniture Company of West Union Lea</u>			
Star Furniture Company of West Union	Petroedge Energy LLC	1/8	0385/0847
Petroedge Energy LLC	Statoil USA Onshore Properties Inc	Assignment	0406/0147
Statoil USA Onshore Properties Inc	EQT Production Company	Assignment	0539/0239
EQT Production Company	Antero Resources Corporation	Assignment	0663/0001
<u>S: BRC Appalachian Minerals I LLC Lease</u>			
BRC Appalachian Minerals I LLC	BRC Working Interest Company LLC	1/8+	0369/0300
BRC Appalachian Minerals I LLC	BRC Working Interest Company LLC	Amend	0369/0648
BRC Working Interest Company LLC	Chesapeake Appalachia, LLC	Assignment	0369/0784
Chesapeake Appalachia, LLC	Statoil USA Onshore Properties Inc	Assignment COEIVED Assignment COEIVED	0378/0764
Statoil USA Onshore Properties Inc	SWN Exchange Titleholder LLC	Assignment	0470/0668
SWN Exchange Titleholder LLC	SWN Production Company LLC	Merger	0009/0404
SWN Production Company LLC	Antero Exchange Properties	Assignment 1 C 2022	0544/0242
Antero Exchange Properties	Antero Resources Corporation	Assignment 1 6 2022 Merger	0525/0315
VU: BRC Appalachian Minerals I LLC Lease		MW Department of Environmental Protection	
BRC Appalachian Minerals I LLC	BRC Working Interest Company LLC	1/8+	0369/0300
BRC Appalachian Minerals I LLC	BRC Working Interest Company LLC	Amend	0369/0648
BRC Working Interest Company LLC	Chesapeake Appalachia, LLC	Assignment	0369/0784
Chesapeake Appalachia, LLC	Statoil USA Onshore Properties Inc	Assignment	0378/0764
Statoil USA Onshore Properties Inc	SWN Exchange Titleholder LLC	Assignment	0470/0668
SWN Exchange Titleholder LLC	SWN Production Company LLC	Merger	0009/0404
SWN Production Company LLC	Antero Exchange Properties	Assignment	0544/0242
Antero Exchange Properties	Antero Resources Corporation	Merger	0525/0315

Operator's Well Number Forster Unit 2H MOD

## INFORMATION SUPPLIED UNDER WEST VIRGINIA CODE Chapter 22, Article 6A, Section 5(a)(5) IN LIEU OF FILING LEASE(S) AND OTHER CONTINUING CONTRACT(S)

Under the oath required to make the verification on page 1 of this Notice and Application, I depose and say that I am the person who signed the Notice and Application for the Applicant, and that –

- (1) the tract of land is the same tract described in this Application, partly or wholly depicted in the accompanying plat, and described in the Construction and Reclamation Plan;
- (2) the parties and recordation data (if recorded) for lease(s) or other continuing contract(s) by which the Applicant claims the right to extract, produce or market the oil or gas are as follows:

Grantor, lessor, etc.	Grantee, lessee, etc.	Royalty	Book/Page	
T: Ed Broome Inc Lease				
Ed Broom Inc	Antero Resources Corporation	1/8+	0577/0482	
V: Andrew Haught et ux Lease			1	
Andrew Haught et ux	E.H. Jennings and Bros	1/8	0039/0292	
E.H. Jennings and Bros	Tri-State Gas Company	Assignment	0043/0110	
Tri-State Gas Company	Manufacturer Light and Heat Company	Assignment	0080/0048	
Manufacturer Light and Heat Company	Union Gasoline and Oil Corporation	Assignment	0103/0313	
Union Gasoline and Oil Corporation	A.M. Snider and Duane M. Snider dba Hundred Gas Company	Assignment	0167/0423	
A.M. Snider and Duane M. Snider dba Hundred	Carl D. Perkins	Assignment	0201/0316	
Gas Company				
Carl D. Perkins	Perkins Oil and Gas, Inc	Assignment	0225/0574	
Perkins Oil and Gas, Inc	Stone Energy Corporation	Assignment	0390/0066	
Stone Energy Corporation	EQT Production Company	Assignment	0556/0132	
EQT Production Company	Antero Resources Corporation	Assignment	Permission to Permit	
X: Andrew Haught et ux Lease				
Andrew Haught et ux	E.H. Jennings and Bros	1/8	0039/0292	
E.H. Jennings and Bros	Tri-State Gas Company	Assignment	0043/0110	
Tri-State Gas Company	Manufacturer Light and Heat Company	Assignment	0080/0048	
Manufacturer Light and Heat Company	Union Gasoline and Oil Corporation	Assignment	0103/0313	
Union Gasoline and Oil Corporation	A.M. Snider and Duane M. Snider dba Hundred Gas Company	Assignment	0167/0423	
A.M. Snider and Duane M. Snider dba Hundred Gas Company	Carl D. Perkins	Assignment	0201/0316	
Carl D. Perkins	Perkins Oil and Gas, Inc	Assignment	0225/0574	
Perkins Oil and Gas, Inc	Stone Energy Corporation	Assignment	0390/0066	
Stone Energy Corporation	EQT Production Company	Assignment	0556/0132	
EQT Production Company	Antero Resources Corporation	Assignment	Permission to Permit	
Z: Tina Louise Zediker et al Lease				
Tine Louise Zediker et al	Petroedge Energy LLC	1/8+	0395/0498	
Petroedge Energy LLC	Statoil USA Onshore Properties Inc.	Assignment	0406/0147	
Statoil USA Onshore Properties Inc	EQT Production Company	Assignment	0539/0239	
EQT Production Company	Antero Resources Corporation	Assignment 6 2022	0663/0001	
AA: Karen & Roger Enterprises LLC Lease		1-050 - 200 D		
Karen & Roger Enterprises LLC	Petroedge Energy LLC	1/8+0	0433/0582	
Petroedge Energy LLC	Statoil USA Onshore Properties Inc	Assignment	0406/0147	
Statoil USA Onshore Properties Inc	EQT Production Company	Assignment	0539/0239	
EQT Production Company	Antero Resources Corporation	Assignment	0663/0001	

#### INFORMATION SUPPLIED UNDER WEST VIRGINIA CODE Chapter 22, Article 6A, Section 5(a)(5) IN LIEU OF FILING LEASE(S) AND OTHER CONTINUING CONTRACT(S)

Under the oath required to make the verification on page 1 of this Notice and Application, I depose and say that I am the person who signed the Notice and Application for the Applicant, and that –

- (1) the tract of land is the same tract described in this Application, partly or wholly depicted in the accompanying plat, and described in the Construction and Reclamation Plan;
- (2) the parties and recordation data (if recorded) for lease(s) or other continuing contract(s) by which the Applicant claims the right to extract, produce or market the oil or gas are as follows:

Lease Name or Number <u>AC: Andrew Haught et ux Lease</u>	Grantor, Lessor, etc.	Grantee, Lessee, etc.	Royalty	Book/Page
ι Α C P S	Andrew Haught et ux E.H Jennings and Bros Tri- State Gas Company Manufacturer Light and Heat Company Union Gasoline and Oil Company AM M Snider and Duane M Snider dba Hundro Carl D Perkins Perkins Oil and Gas Inc Stone Energy Corporation C <b>D Production Company</b>	E.H Jennings and Bros Tri-State Gas Company Manufacturer Light and Heat Company Union Gasoline and Oil Company Sinder and Duane M Snider dba Hundred Ga ed Gas Company Carl D Perkins Perkins Oil and Gas Inc Stone Energy Corporation EQT Production Company Antero Resources Corporation	Assignment Assignment Assignment Assignment	39/292 43/110 80/48 103/313 t 167/423 201/316 225/574 390/66 556/132 Permission to Permit

\*Partial Assignments to Antero Resources Corporation include 100% rights to extract, produce and market the oil and gas from the Marcellus and any other formations completed with this well.

The permit applicant for the proposed well work addressed in this application hereby acknowledges the possibility of the need for permits and/or approvals from local, state, or federal entities in addition to the DEP, Office of Oil and Gas, including but not limited to the following:

- WV Division of Water and Waste Management
- WV Division of Natural Resources WV Division of Highways
- U.S. Army Corps of Engineers
- U.S. Fish and Wildlife Service
- County Floodplain Coordinator

The applicant further acknowledges that any Office of Oil and Gas permit in no way overrides, replaces, or nullifies the need for other permits/approvals that may be necessary and further affirms that all needed permits/approvals should be acquired from the appropriate authority before the affected activity is initiated.

Well Operator:	Antero Resources Corporation
By:	Tim Rady ( Lech
Its:	Senior Vice President of Land

**Execution** Version

November 4, 2022

Jarred Detweiler EQT Production Company EQT Plaza 625 Liberty Avenue, Suite 1700 Pittsburgh, PA 15222

#### **RE: Permission to Permit and Drill**

Tyler and Wetzel County, West Virginia

Dear Mr. Detweiler,

Antero Resources Corporation ("Antero") hereby requests permission from EQT Production Company ("EQT") to proceed with Antero's plans to drill one or more horizontal wells in, under, and through certain properties subject to oil and gas interests owned or controlled by EQT located in Tyler and Wetzel County, West Virginia, as more particularly described on Exhibit A to this letter agreement (the "O&G Interests"), and insofar and only insofar as to the Marcellus Rights (the "Properties"), pursuant to the terms and conditions of this letter agreement. Antero and EQT are currently parties to an Acreage Trade Agreement dated December 17, 2021 (as amended from time to time, the "Trade Agreement"), which includes the Properties. Capitalized terms not otherwise defined herein shall have the meanings ascribed to them in the Trade Agreement.

In order to generate mutual goodwill between EQT and Antero, and for one hundred dollars (\$100.00) and other good and valuable consideration, the receipt and sufficiency of which are hereby acknowledged, subject to the terms and conditions of this letter agreement and the Trade Agreement, EQT hereby grants Antero the right to apply for and obtain all applicable governmental permits for the drilling of one or more wellbore laterals in, under, and through the Properties (collectively, "*Wells*") and to drill, complete and produce such Wells.

In the event that Antero and EQT do not consummate the Closing of the Trade Agreement with respect to a Property, then Antero shall have the right to elect to enter into with EQT one (1) or more mutually-agreed joint operating agreements (with each contract area covering a unit) with respect to such Properties, effective as of the date hereof and in each case subject to the terms and conditions of the Trade Agreement.

Antero hereby agrees to release, protect, indemnify, defend and hold harmless EQT from and against any claims, expenses, damages, injuries, claims or obligations or liabilities (including reasonable attorneys' fees) that may be brought by any third party against EQT or its Affiliates to the extent arising out of Antero's drilling or other operations pursuant to this letter agreement and that arise on or after the date of this letter agreement through the Expiration Date (as defined below). This paragraph shall survive (a) the Closing and the assignment or lease, as applicable,

related to the Properties, (b) the execution of a mutually-agreed joint operating agreement with respect to any Properties, or (c) any termination of all or any part of this letter agreement.

Nothing in this letter agreement will diminish any current or future rights of EQT in the Properties or other properties. This letter agreement and the rights and obligations of EQT and Antero hereunder will terminate (on a Property-by-Property basis) upon the earliest of (I) the execution of a mutually-agreed joint operating agreement with respect to such Property, (II) if and when Antero and EQT consummate the Closing of the Trade Agreement with respect to such Property as provided in the Trade Agreement. ("Expiration Date").

If the above meets your approval, please execute in the space provided below and return one signed copy to the letterhead address. Should you have any questions, please contact Jared Hurst at (303) 357-6835.

[Signature Pages Follow.]

Chao China To

NOV 1 6 2022 NV Department of Environmental Protection

# 12/09/2022

Sincerely,

# ANTERO RESOURCES CORPORATION

By: Name: Jared Hurst

Title: Vice President – Land



Signature Page to Letter Agreement

12/09/2022

# AGREED TO AND ACCEPTED:

# EQT PRODUCTION COMPANY

By: Corry Puck

Å,

•

Jul Mo

Name: Corey C. Peck Title: Authorized Agent



Signature Page to Letter Agreement

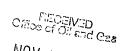
12/09/2022

DocuSign Envelope ID: 9EA13304-5A8D-4/5C-928B-A9CF/EA95B96

-----

# EXHIBIT A PROPERTIES

[See attached.]



NOV 1 6 2022

12/09/2022

THE REPORT OF A CONTRACT OF THE REPORT OF

-

-

2022

# EXHIBIT A PROPERTIES

te Orea Conveyencedurest ind interaction Jenniler Meeker, «/k/» p/o 2-3-28, p/o 2-3-28.1, 2-3-Jenniller Evans Makker, a EQT Production Company 11/26/2018 55.00000 Ellsworth 632 None 14 55.00000 Tyler. 799 28.2. 2-3-28.5. 2-3-28.6. 2-3-28.7 wohiwi ), Maurico Corliste, Jr., a 508 p/0 2 3 9 (A) 18 666 None ECT Production Company 8/15/2019 61.95000 61.95000 Tyler Elisworth widower D. Balph Thacker, a married man dealing in 666 S24 g/n 2-3-9(A) None 12 EQT Production Company | B/14/2019 61.95000 61.95000 Tyler Eliswotth his sole and separate property 10 EQT Production Company 11/21/2018 66,50000 66.50000 Tyler Elimentile 630 204 7-3-74 None Penny Bucher, a widow Ronald L Rogers and EQT Production Combany 7/31/2018 66.50000 66.50000 Tyler Ellsworth 620 405 2-3-24 None x Diane D, Rogers, his wife Thomas J. Rogers and Lois 622 41 2-3-24 None ×. EQT Production Company 8/6/2018 66.50000 66.50000 Tyler Ellsworth I. Rogers, his wife Unda G. Tennis and Keith 673 521 2-3-74 × EQT Production Company 9/11/2018 65.50000 56.50000 Tyler Ellsworth None E. Tennis, her husband lelliney C. Moure and 4 670 408 2-3-24 None 7/31/2019 66.50000 56.50000 Tyler Ellsworth ECT Production Company Violat A. Moore, his wife (tichard C. Moore, a married man dealing in 620 403 2-3-24 EOT Production Company 7/31/2018 66.50000 56.50000 Tyler Elisworth None ιX. his sole and separate property 44.00000 Wetzel 214A 494 Unda Toothman Watkins, x MagnoliaEllsworth p/o 2-1-11, 8-16-64 None Stone Energy Corporation 2/22/2018 44.00000 620 256 a widow Tyler Trustees of Saint Paul's 222A 711 United Methodist Church. 44.00000 Wetzel Tyler Magnolia p/02-1-11, 8-16-64 EQT Production Company 1/16/2019 44,00000 None x 7706 7.59 by its Trustee, Saundra Elisworth Headley Trustees of Saint Faul's A4.00000 Wetzel Magnolla 222A 711 United Methodist Church, × EOT Production Company 1/16/2019 49.33000 2-17-13 None by its Trustee, Saundra Tyler Elisworth 220A 749 Headley 44,00000 Wetzel Muenolià 148A 704 p/02-1-11, 8-15-64 None \* Jo Ann Whitacre Stone Energy Corporation 4/19/2013 -14.00000 344 Tyler Elisworth 435 145A 348 Elaine Woods, dealing in 44.00000 Wetzel Mannolta p/o 2-1-11, 8-16-64 None × Stone Energy Corporation 12/26/2012 44 00000 Elisworth 426 598 ther own right 44,00000 Wetzel 145A 346 Magnolia ÷ 0/02-1-11, 8-16-60 Nane Stone Energy Corporation 1/7/2019 44.00000 Clara Jan Hand Ellsworth 426 592 Tyle 44.00000 Wetzel Magnolia 141A 720 p/02-1-11, 8-16-64 12 None Lisa Samblanet Stone Energy Corporation 1/7/2013 44.00000 421 172 Ellsworth 44.00000 Wetzel Tyler Magnella 144A 303 None ÷ž Stone Energy Corporation 1/30/2013 44.00000 0/07-1-11.8-16-64 Howard Anderson 427 235 Elisworth 44.00000 Wetzel 145A 90 Magnolla Stone Energy Corporation 2/6/2013 0/02-1-11, 8-16-64 None 36 Victor Ine-Weltz 44.00000 Elisworth 425 845 Tyler 141A 783 44.00000 Wetzel Magnolia None x Stone Energy Corporation 1/2/2013 44,00000 0/07-1-11, 8-16-64 Gary L Anderson 421 174 Ellsworth 44.00000 Wetzel Sara A. Fitch, dealing in Magnolla 141A 692 p/o 2-1-11, E-16-64 Mone x Stone Energy Corporation 1/5/2013 44.00000 Ellsworth 421 166 Tyler her own right. 44.00000 Wetzel Magnolia 145A 100 Jason Adams, dealing in p/02-1-11, B-16-64 None :20 Stone Energy Corporation 2/3/2013 44.00000 426 13 Tyler Elisworth his own right 44.00000 Wetzel Magnolia 145A 344 x Joy E Hossman Stone Energy Corporation 2/27/2013 44.00000 p/02-1-11, B-16-64 Nage 426 580 Tyler Elfsworth 44.00000 Wetzel Magnolia 141A /18 Geraldine O'Connell Stone Energy Corporation 1/4/2013 144.00000 p/o 2-1-11, 8-16-64 None 10 Tyler Elisworth 421 170

> Exhibit A Page 1 of 7

1 <del>5</del> -10	Lai de	Lette Dite	es a filos Acus	Conserved Gross Actor	county	Polyia.	Book	<b>r</b> at	Tunyayan interati	Remained inverses	anii Conservate Aniste	Moli Trazi Inversiment	apire Tract	Sport these that
y filling og sællet er sve right	Stone Energy Corporation	12/7/2012	44.00000	44.00000	Wetzei Tyler	Magnolia Elisworth		600	p/a 2-1-11, 0-16-64	None	. Ú.			
rederic Russell Killin	Stone Energy Corporation	12/26/2012	44.00003	44.00000	Wetrel Tyler	Magnolla	145A	391 355	p/o 2-1-11, 8-16-64	None	×			
atliara Lesko Mehle, ealing in her own right	Stone Energy Corporation	3/25/2013	44.00000	44.00000	Wettel Tyler	Magnolia Ellsworth	145A 425	88 757	0/0.2-1-11, 8-16-64	None	×			
oel W. Anderson, II. caling in her own right	Stone Energy Corporation	2/25/2013	44.00000	44.00000	Wettel	Magnolia Effsworth	144A 427	301 233	p/o 2-1-11, 8-15-54	None	Α			
heryl Bruno	Stone Energy Comoration	1/8/2013	44.00000	-44.008000	Wetzel Tyler	Magnolia Ellsworth	141A 421	714	p/o 2-1-11, 8-16-64	None	я.	1		
Jarcy L. Ream	Stone Energy Corporation	1/29/2013	44.00000	44.00000	Water	Magnolia Ellsworth	141A 421	771 176	p/o 2-1-11, 8-16-64	None	2	1		
Alliani Forrest Vau amp, dealing in his own ght	Stone Energy Corporation	4/15/2013	44.00000	A4 00000	Wettel	Magnolia Elisworth	148A 435	1	p/a 2-1-11, 5-15-64	None	х.			
inda Lee Weisch, dealing Inda Lee Weisch, dealing	Stone Energy Corporation	2/20/2013	44,00000	44 00000	Wetze! Tyler	Magnolia Elisworth	144A	297	p/0 2 1-11, 8-16-64	Nane.	x			
baun Adams, deailing in Is own ogst	Stone Energy Corporation	4/27/2013	44 00000	44,00000	Weizei	Magnolia Ellsworth	148A 435		p/o 2-1-11, B-16-64	None	x.			
lana Lasko Calderone	Stone Energy Corporation	2/15/2013	44.00000	44.00000	Wettel	Magnolia	144A 427	335 227	p/o 2-1-11, 8-16-64	None	x			
erry Killin	Stone Energy Corporation	12/21/2012	44.00000	44,00000	Motral	Magnolia Elisworth	145A 427	389 353	p/o 2-1-11_8-16-64	None	x			
Alliam J. Johnson	Stone Energy Corporation	6/25/2013	44.00000	44.00000	Wetrel	Magnolle Ellsworth	148A 435	706 346	p/o 2-1-31, 8-16-61	None	¥.			
ynthia Weltz Boyson	Ston: Energy Corporation	1/30/2013	44,00000	44.00000	Wetzel	Magnolia	145A 425	92 1	p/a 2-1-11, 8-16-64	Nane	×			
nda Toothman Watkins, widow	Stone Energy Corporation	2/25/2013	44.00000	44,00000	Wetzel	Magnolia Ellsworth	214A 427	494 331	p/o 7-1-11. 3-16-64	None	x	· · · · ·		
asanne Stalnaken. ealing in her own right	Stone Energy Corporation	12/12/2012	44.00000	44.00000	Wetrel Tyler	Magnolia Ellaworth	145A 427	387 351	p/o 2-1:11, 8-16-64	None	#			
aniel I, Yoho and Sha M. oho, husband and wife	Petroedge Energy, LLC	10/15/2011	14.00000	14.00000	Tyler	Ellsworth	389	23	2-12-20.1	None	×		100	
letor A. Conaway and rodi H. Conaway. usband and wife	Petroedge Energy, LLC	2/27/2012	52.00000	52.00000	Tyler	Ellsworth	393	515	p/o 2-12-15	None	¥			-
arolyn Diane Myers and andy L Myers, wife and usband	Petroedge Energy, U.C	7/27/2012	52.0000	52.00000	Tyler	Ellsworth	394	72	p/o 2-12-16	None	×			
ames Sherwood Ichmond, a widower	PetroEdge Energy LLC	10/1/2012	49.33000	49.33007	Tyler	Ellsworth	404	436	2-17-13	None	*			
everly Brooks, a single	PetroEdge Energy LLC	10/1/2012	49,33000	49.33000	Tyler	Elisworth	404	432	2-17-13	None			-	
aron Sur Heffin, a widow	PetroEdge Emergy LLC.	10/1/2012	49,33000	49.33000	Tyler	Ellsworth	404	434	2-17-13	None	я			
ouise Fay Holden, a wirrled worsan dealling in er sole and separate roperty	PetroEdge Energy LLC	10/1/2012	49,33000	é9,33000	Tyle:	Elsworth	401	440	2-17-13	Коле	x			
orma Lee Pierce, a Iarried woman dealing in er sole and separate roporty	PetroEdge Energy UC	10/1/2012	49.33000	49,33000	Tyler	Disworth	4D4	das	2-17-13	None	.8			
anie Lou Hamis, a single voman	PetroEige Energy ILC	11/15/2012	49.33000	49.33000	Tyler	Ellsworth	404	812	2-17-12	None	x			
Inda L. Smith, a manied vomini dealing in her sole ind separate property	PetroEdge Energy LLC	10/22/2012	49,33000	49,33000	Tyler	Elisworth	vice	723	2-17-13	№але	8			

Exhibit A Page 2 of 7

Labor	(Sthee	(this in Dave	Leine Gron Al (Ly	Conveyed County: Gross Acres	District	Ree	n Paga	Somer all Male 2.15	Retail (cd Infores)	Entra Convergence	Wolff Tract Instrument	Spitt France	Aple Tract Flat
Ruby Joann Flowers, a single woman	PetroEdge Energy LLC	11/25/2012	49,33000	49.33000 Tyler	Elisworth	405	728	2-17-13	None				
lenny Liz Reedy, asingle women	PetroEdge Friendy, IJC	11/15/2012	49,33000	49.33000 TYler	Elisworth	405	765	2-17-13	None	÷	1		
Robert Flowers, a married man dealing in his sole and separate property	PetroEdge Energy LLC	33/26/2012	49.33000	49.33000 Tyler	Eliswarth	405	730	2-17-13	None	16			
Shirley Ann Drake, a widow	PetroEdge Energy LLC	10/1/2012	49.33000	49.33000 Tyler	Flisworth	406	1	2-17-13	None	×.			
Bornie J. Sisley, a withw	PetroEdge Energy, 11E	1/10/2013	49.33000	49.33000 Tyler	Elisworth	407	378	2-17-15	Mane	-6			
Sandra Lattimer, aka Sandra Buck Lattimer, a single woman	PetroEdge Energy, U.C	3/10/2013	49.33000	49.33000 Tyler	Elfsworth	407	376	2-17-13	None	. 8			
Victoria Crampton, a married woman dealing in her sole and separate property	PetroEdge Energy LLC	12/10/2012	<b>49.33000</b>	49.33000 Tyler	Elleworth	407	173	2-17-13	None	્રક			
Eavi Havris, a matried man dealing in his sole and saparate property	PetroEdge, LLC	12/10/2012	49,33000	-49.83000 Tyler:	El/sworth	407	140	2-17-13	None	×			
Shirley Homer, a/S/a Shirley Buck Homer, a married woman dealing In her sole and separate	PétroEdge Energy, LLC	1/10/2013	49.33000	49.33000 Tyler	Ellsworth	407	374	2-17-13	Mone	x			
property Ruth Ann Gaugherty, a married woman dealing in her sole and separate property	PetroEdge Energy, LLC	1/21/2013	49,33000	49,33000 TYler	Elisworth	407	681	2-17-18	Noné	ń.			
Ronalit A. Stollar, a married man dealing in his sole and separate property	Statoji USA Onshore Properties, Inc.	1/9/2014	49.33125	49,33125 Tyler	Ellsworth	438	682	2-17-13	None	×			
Melanie Lynn Edgar, a widow	Statoil USA Dishore Properties, Inc	1/28/2014	49 33125	49.33125 Tyler	Elisworth	446	837	2-17-13	None	< <u>x</u>			
Taminy Dobolt, a married woman dealing in hersole and senarate property	Statoil USA Onenore Properties, Inc	3/21/2014	49.33125	49,33125 Tyler	Ellsworth	447	423	2-17-13	None	я	T		
Wisty Dollin, a single woman	Statoli USA Onshore Properties, Inc	3/21/2014	48.33125	49.33125 Tyler	Ellsworth	447	426	2-17-13	None	Ä			
lames Dolin, a single man	Statoli USA Onshore Properties, Inc	3/21/2014	49.33125	49.33125 Tyler	Ellsworth	447	420	7-17-13	Noon	R		1	
Stella Goodfellow, a married woman dealing in her sole and separate property		1/16/2015	71.75000	71.75000 Tyler	Elisworth	472	355	p/o 2-17-14 9, p/o 2-17-12	Hone	*			
David Mark Wilcox	Spartan Exploration Co.	n/4/2007	254-37000	29.66875 Tyler	Ellsworth	357	37	2-12-32, 2-17-23, 2-17-24, 7-17- 24.1	All tracts not fisted in the "Conveyed interest" Column are rotained		- <b>x</b>		
Devid Mark Wilcox	Spertan Exploration Co.	4/4/2007	254.37000	50.70000 Tyler	Ellsworth	357	37	p/o 2-12-15, 2-17-6, 2-17-5	All tracts not fixing in the "Conveyed Interest" Column and retained		· *		1
Phillip Ronald Wilcow	Spartan Exploration Co.	4/4/2007	254.37000	29.65875 Tyler	Elisworth	357	41	2-12-32, 2-17-23, 2-17-24, 2-17- 24.1	All tracts not listed in the "Conveyed Interest" Column are retained		(r)		

Exhibit A Page 3 of 7

Lessor	Lesser	Lease Date	Laase Gross Acres	Conveyed Gross Acres	ζουπίγ	District	Bool	e Page	Conveyed Interest	Retained Interest	tull Ecoveyente Lease	Multi Tract Instrument	Split Traci	Split Tract Plat
undrew Haught & Pleasy laught, his wife	E H Jennings and Bros.	8/ <b>1</b> 3/1898	469.00000	125,24000	Tyler	Ellsworth	39	292	2-17-45, 2-17-46, 2-23-14, 2-23- 25 & p/o 2-23-28	Any tracts not listed in the "Conveyed Interest" Column or any portion of a tract depicted as "Retained" on the attached Exhibit A-1-Part 2-43		×	x	Exhibit A-1-Part 2-43
iva Ruth Lawlis, a widow	Petrocdge Energy, LLC	7/15/2013	13,00000	12.34000	) Tyler	Ellsworth	423	489	p/q 2-23-16	Any tracts not listed in the "Conveyed Interest" Column of any partion of a tract depicted as "Retained" on the attached Exhibit A-Is-Part 2-46			x	Exhibit A-1-Part 2-46
Semadine Broadwater Molnar, a widow	Statoil USA Onshore Properties Inc.	7/24/2013	13.00000	12,34000	DTyler	Elisworth	424	113	p/o 2-23-15	Any tracts not listed in the "Conveyed Interest" Column or any portion of a tract depicted as "Retained" on the attached Exhibit A-1-Part 2-46			×	Exhibit A-1-Part 2-46
lougias Underwood, a narried man dealing in is sole and separate roperty	Statoil USA Onshore Properties Inc.	8/29/2013	13.00000	12.34000	b Tyler	Ellsworth	428	145	p/a 2-23-16	Any tracts not listed in the "Conveyed Interest" Column or any portion of a tract depicted as "Retained" on the attached Exhibit A-1-Part 2-46			8	Exhibit A-1-Part 2-46
oni G. Limbers, f/k/a Tom Inderwood, a married voman dealing in her sole nd separate property	Statell USA Onshore	8/15/2013	13.00000	12.34000	Tyler	Elisworth	428	584	p/o 2-23-15	Any tracts not listed in the "Conveyed Interest" Column or any portion of a tract depicted as "Retained" on the attached Exhibit A-1-Part 2-46			х	Exhibit A-1-Part 2-46
thel Virgina Underwood, widaw, by her Attorney- n-Fact, Ralph John inderwood, Jr.	Statoil USA Onshore Properties Inc.	8/30/2013	13.00000	12.34000	) Tyler	Elisworth	428	312	p/o 2-23-16	Any tracts not listed in the "Conveyed Interest" Column or any portion of a tract depicted as "Retained" on the attached Exhibit A-1-Part 2-45			x	Exhibit A-1-Part 2-46
alph John Underwood, -, II, a maried man ealing in his sole and eparate property	Statoil USA Onshore Properties Inc.	8/29/2013	33.00000	12,34000	) Tyler	Elisworth	428	304	0/o 2-23-16	Any tracts not listed in the "Conveyed Interest" Column or any portion of a tract depicted as "Retained" on the attached Exhibit A-1-Part 2-46			×	Exhibit A-1-Part 2-44
dward Earl Underwood, a rigle man	Statoll USA Onshore Properties Inc.	9/4/2013	13.00000	12.34000	) Tyler	Elisworth	428	200	p/o 2-23-16	Any tracts not listed in the "Conveyed Interest" Column or any portion of a tract depicted as "Retained" on the attached Exhibit A-2-Part 2-46			×	Exhibit A-1-Part 2-4

Lessar	Lessee	Lease Date	Lease Gross Acres	Conveyed Gross Acres	Gaunty	Oistrice.	660	. Page	Conveyed Interest	Relained Interest	Full Conveyence Lease	Multi Tract Instrument	Split Tract	Split Tract Flat
Donald Lee Underwood, a married man dealing in his sole and separate property	Statol) USA Onshore Properties Inc.	8/31/2013	13.00000	12.34000	Tyler	Ellsworth	428	228	p/o 2-23-16	Any tracts not listed in the "Conveyed interest" Column or any portion of a tract depicted as "Retained" on the attached Exhibit A-1-Part 2-46			x	Exhibit A-1-Part 2-4
Fred Usle, a widow	Statoil USA Onshore Properties Inc.	8/20/2013	13,00000	12.34000	Tyler	Ellsworth	428	320	p/o 2-23-16	Any tracts not listed in the "Conveyed Interest" Column or any portion of a tract depicted as "Retained" on the attached Exhibit A-1-Part 2-46			*	Exhibit A-1-Part 2-4
Beverly Audberg, a single Woman	Statoil USA Onshore. Properties Inc.	8/29/2013	13.00000	12.34000	Tyler	Elsworth	428	168	p/o 2-23-16	Any tracts not listed in the "Conveyed Interest" Column or any portion of a tract depicted as "Retained" on the attached Exhibit A-1-Part 2-46			×	Exhibit A-1-Part 2-4
Dpal Mae Kunz, a married woman dealing in her sole and separate property	Statoil USA Onshore Properties Inc.	9/4/2013	13.00000	12.34000	Tyler	Elsworth	426	202	p/o 2-23-16	Any tracts not listed in the "Conveyed Interest" Column pr any portion of a tract depicted as "Retained" on the attached Exhibit A-1-Pert 2-46			8	Exhibit A-1-Part 2-4
laiph F. Wilson, a vidower	Statoil USA Onshore Properties Inc.	9/12/2013	13.00000	12.34000	Tyler	Elisworth	431	272	p/a 2-23-16	Any tracts not listed in the "Conveyed Interest" Column or any portion of a tract depicted as "Relained" on the attached Exhibit A-1-Part 2-46			ĸ	Exhibit A-1-Part 7-4
/lcki Underwood, a narried woman dealing in ner sole and separate property	Statoli USA Onshore Properties Inc.	8/29/2013	13.00000	12.34000	Tyler	Ellsworth	431	229	p/o 2-23-16	Any tracts not listed in the "Conveyed Interest" Column or any portion of a tract depicted as "Retained" on the ettached Exhibit A-1-Part 2-66			×	Exhibit A-1-Part 2-4
Aary A. Bassaro, a married roman dealing it her sole nd separate property	Statofl USA Onshore Properties Inc.	9/11/2013	13.00003	12.34000	Tyler	Ellsworth	431	254	p/n 2-23-16	Any tracts not listed in the "Conveyed Interest" Column or any portion of a tract depicted as "Retained" on the attached Exhibit A-1-Part 2-46			×	Exhibit A-1-Part 2-4
enniffer L. Partitt, a narried woman dealing in er sole and separate roperty	Statoll USA Onshore Properties Inc.	9/10/2013	13.00000	12.34000	Tyler	Ellsworth	431	256	p/o 2-23-16	Any tracts not listed in the "Conveyed Interest" Column or any portion of a tract depicted as "Retained" on the atrachett Exhibit A-1-Part 2-46			x	Exhibit A-1-Part 2-

Exhibit A Page 5 of 7

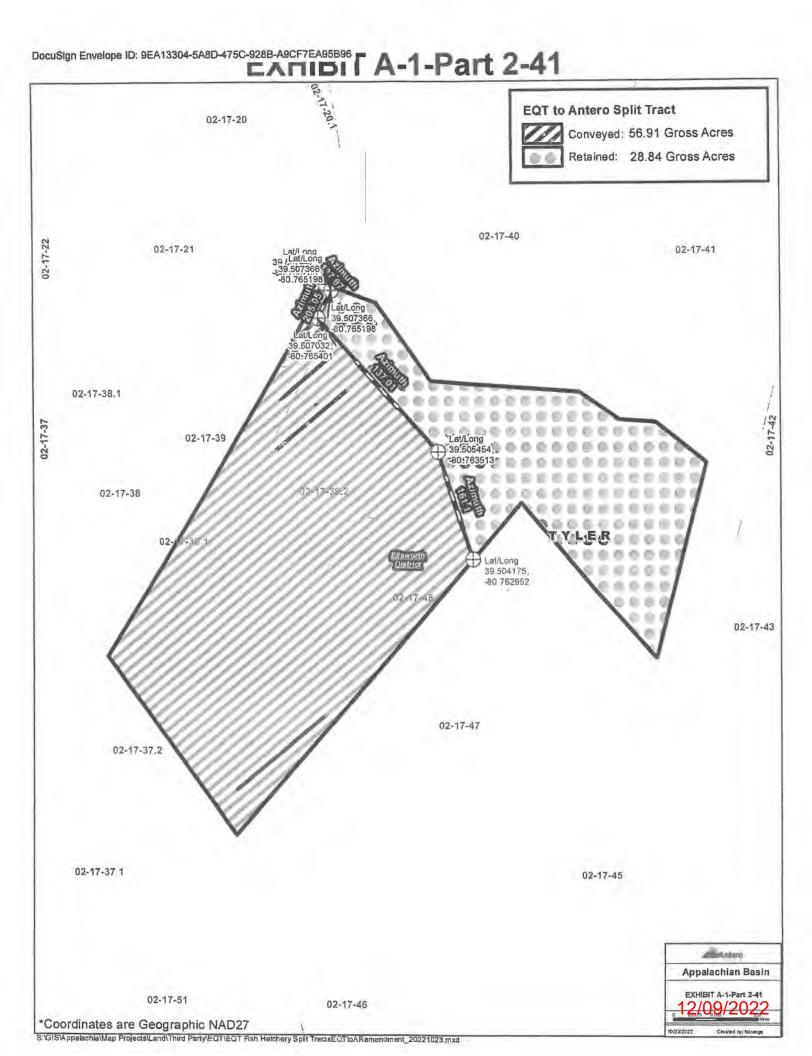
Loner	Lesyon	Le ane Date	Lazie Gross Acres	Conveyed Gross Acres	Source)	cistrint,	600	Palls	Conveyed Informat	Retained Interest	Full Conveyoncs Leaso	MURITIESE Instrument	Split Tract	Split Fract Plat
layse Ann Wifson, ≃ wildow	Statoll USA Onshore: Properiles Inc.	9/12/7013	13.00000	12,34000	Tyler	Elisworth	431	270	p/u 2-23-16	Any tracts not jisted in the "Conveyed Interest" Column crany portion of a trad depicted as "Retained" on the attached Exhibit A-3-Part 240				Exhibit A-J-Part 2-46
Rosemarie Whitney, a married women dealing in her sole and separate property	Statell USA Dishore Properties Inc.	9/12/2013	13,0000	12.34000	Tyler	Elkworth	431.	266	p/o 2-23-16	Any tracts not listed in the "Conveyed interest" Dalumn or any bartlon of a tract depicted as "Retained" on the attached Exhibit A-1-Part 2-46			×	Exhibit A-1-Part 2-46
Mary Kay Campboll, a married woman dealing in her sole and separate property	Statnil USA Onthore Properties Inc.	9/12/2013	13,00000	12,34000	Tyler	Elisworth	431.	265	p/v 2-23-16	Any tracts not listed in the "Epriveyed Interest" Column or any portion of a tract depicted as "lietained" on the attached Exhibit A-1-Part 2-46			x	Exhibit A-1-Part 2-46
Kathryn J. Phillips, f/k/a Kathryn Jean (Kitti) Wilson, a merried woman deoling in her sole and separate property	Statol) USA Onshore Properties Inc.	9/12/2013	13.00000	12.34000	Tyler	Elisworth	931	Z6-1	p/ō 2-23-10	Any tracts not listed in the "Conveyed Interest" Column or any portion of a tract depicted as "Retained" on the attached Exhibit A-1-Part 2-46			ĸ	Exhibit A-2-Part 2-46
Cynthia I. Goodyean, a married vromen dealing in her sole and separate property	Statell USA Onshore Properties Inc.	9/10/2013	13,00000	12 34000	Tyler	Elisworti)	431	2530	p/o 2-23-36	Any tracts not listed in the "Conveyed Interest" Column or any portion of a tract depicted as "Retained" on the attached Exhibit A-1-Part 2-46			÷	Exhibit A-1-Part 2-46
Mary A. Bassaró, a murried woman dealing in her sole and separate property	Statoli USA Onsiroré Properties loc.	9/11/2013	15,50000	4.41000	Tyler	Blswarth	432	553	p/a 2-23-17	Any tracts not listed in the "Conveyed interest" Column or any portion of a Toot depicted as "Retained" on the attached Exhibit A-1-Part 2-47			×.	Exhibit A-1-Part 2-47
let Carrisy (GII), a married man dealing to his sole and separate property	Statell USA Dashore Properties Inc.	10/14/2013	164.00009	56,91000	Tyler	Ellswoyth	435	202	2-17-39, 2, 2-17-47, 2-17-48	Any tracts not listed in the "Conveyed Interest" Column or any portion of a tract depicted as "Retained" on the attached Echibit A-1-Part 2-42 and Exhibit A-1-Part 2-42			×	Exhibit A-1-Part 2-01 and Exhibit A-1-Part 2 42
Rénald Uniterwood, a married man dealing in his sole and sophrate property	Statoil USA Disitore Properties înc	8/29/2013	13.00000	12.34000	Тутет	Elisworth	435	1	p/o 2-23-10.	Any bracts not listed in the "Conveyed Interest" Column meany portion of a tract depicted as "Retained" on the attached Exhibit A-1-Pari 2-45			•	Estribit A-1-Part 2-46

Exhibit A Page 6 of 7

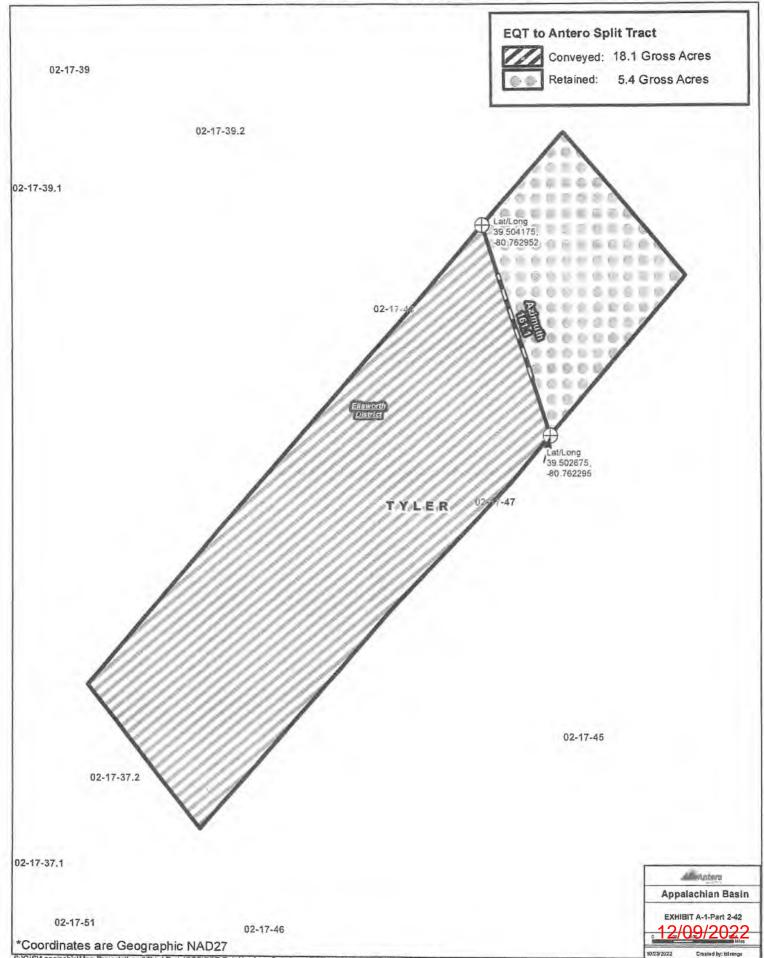
Lessor	Lessee	Lease Date	Lease Gross Acres	Conveyed Gross Acres	County	District	Book	: Page	e Conveyed Interest	Retained Interest	Convoyonco	Vulti Traci nstrument	Split Tract	Split Tract Plat
Katie Underwood, a single woman	Statoil USA Onshore Properties Inc.	9/20/2013	13,00000	12.34000	Tyler	Elisworth	435	11	p/o 2-23-16	Any tracts not listed in the "Conveyed Interest" Column or any portion of a tract depicted as "Retained" on the attached Exhibit A-1-Part 2-45			x	Exhibit A-1-Part 2-46
Margaret Jeanne Wells, f/k/a Margaret Jeanne Gill, a married woman dealing In her sole and separate property	Statoll USA Onshore Properties Inc.	10/18/2013	104.00000	56.91000	Tyler	Elisworth	436	162	2-17-39.2, 2-17-47, 2-17-48	Any tracts not listed in the "Conveyed Interest" Column or any portion of a tract depicted as "Retained" on the attached Exhibit A-1-Part 2-41 and Exhibit A-1-Part 2-42			x	Exhibit A-1-Part 2-41 and Exhibit A-1-Part2- 42
lvey Castleberry, a married woman dealing in her sole and separate property	Statail USA Onshore Properties Inc.	9/19/2013	13.00000	12,34000	Tyler	Ellsworth	437	163	p/o 2-23-16	Any tracts not listed in the "Conveyed Interest" Column or any portion of a tract depicted as "Retained" on the attached Exhibit A-1-Part 2-45			x	Exhibit A-1-Part 2-46
Johanna Tustin, a widow	Stateil USA Onshore Properties Inc.	12/5/2013	104,00000	56,91000	Tyler	Elsworth	438	796	2-17-39.2, 2-17-48	Any tracts not listed in the "Conveyed Interest" Column or any portion of a tract depicted as "Retained" on the attached Exhibit A-1-Part 2-41			×	Exhibit A-1-Part 2-41
Mary A. Bassaro, a married woman dealing in her sole and separate property	EQT Production Company	11/7/2018	13.00000	12.34000	Tyler	Ellsworth	628	69	p/o 2-23-16	Any tracts not listed in the "Conveyed Interest" Column or any portion of a tract depicted as "Retained" on the attached Exhibit A-1-Part 2-46			×	Exhibit A-1-Part 2-46
Bernadine Broadwater Molnar, a widow	EQT Production Company	12/20/2018	13,00000	12.34000	Tyler	Elisworth	631	712	p/a 2-23-16	Any tracts not listed in the "Conveyed Interest" Column or any portion of a tract depicted as "Retained" on the attached Exhibit A-1-Part 2-45			x	Exhibit A-1-Part 2-46

END OF EXHIBIT A

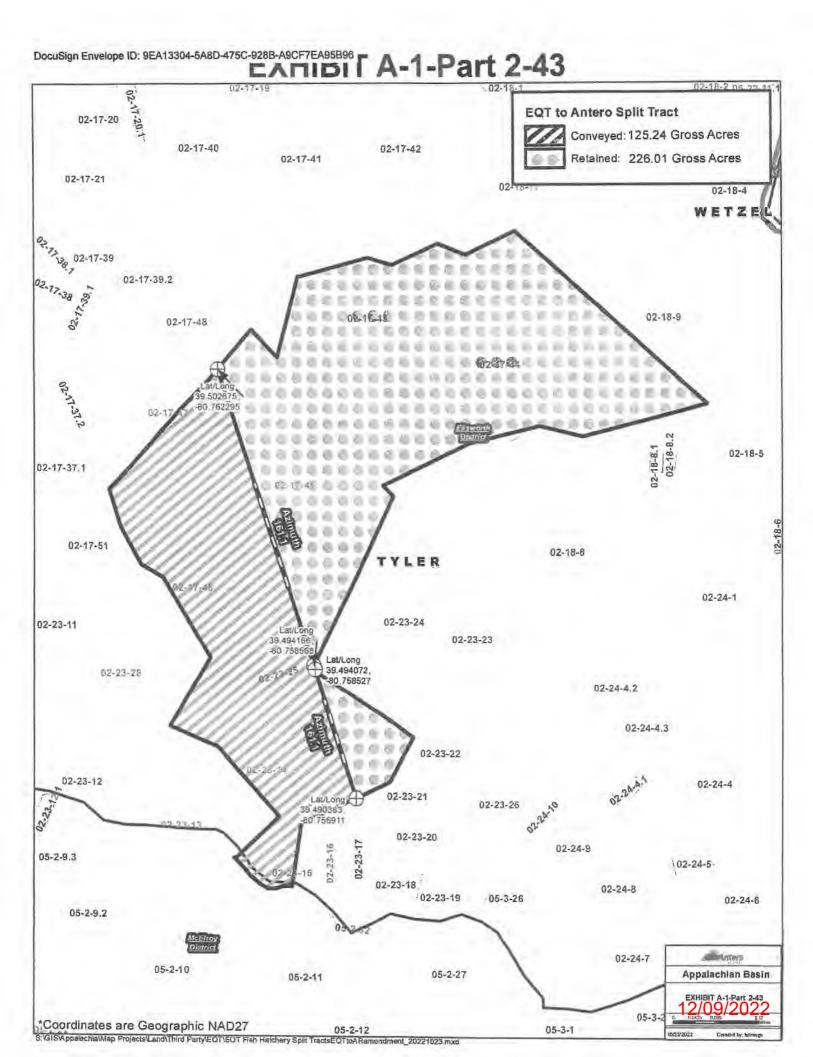
Exhibit A Page 7 of 7



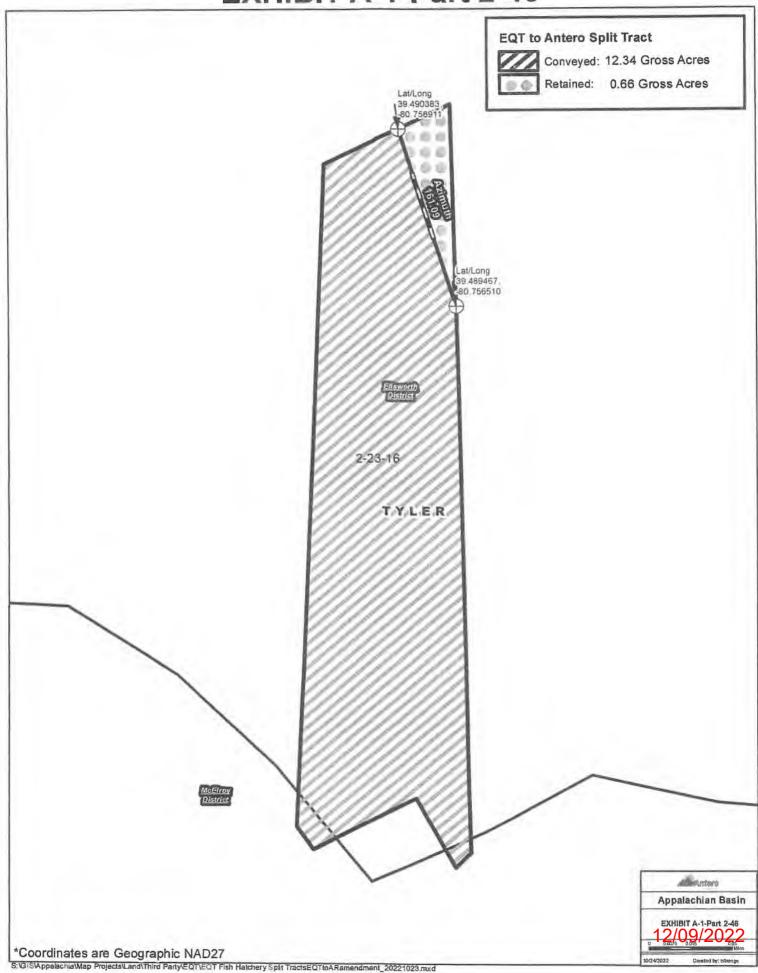
# DocuSign Envelope ID: 9EA13304-5A8D-475C-928B-A9CF7EA95B96 [ A-1-Part 2-42



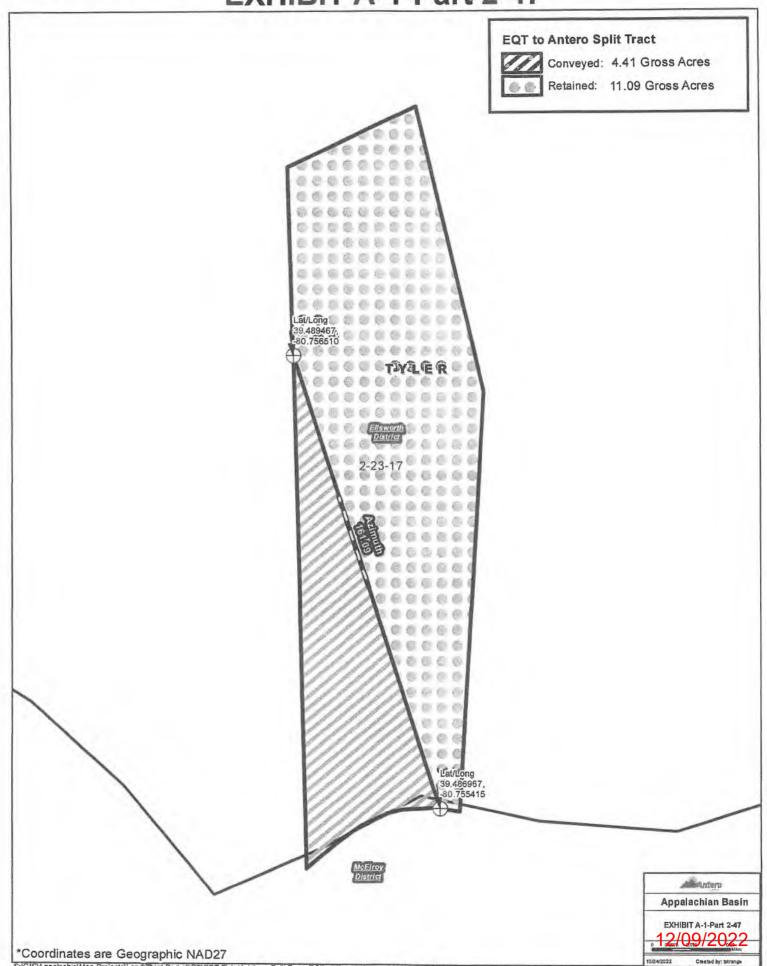
S/GIS/Appalachia/Map Projects/Land/Third Party/EQT/EQT Fish Hatchery Split TractsEQT to A Ramendment\_20221023.mxd







DocuSign Envelope ID: 9EA13304-5A8D-475C-928B-A9CF7EA95B96 T A-1-Part 2-47



S: GIS Appalachia Map Projects Land Third Party EQT / EQT Fish Hatchery Split Tracts EQT to A Ramendment\_20221023.mxd

#### **Certificate Of Completion**

Envelope Id: 9EA133045A8D475C928BA9CF7EA95B96

Subject: Complete with DocuSign: Compiled (Antero-EQT) Permission to Antero to Permit and Drill Executio... Source Envelope:

> Signatures: 1 Initials: 2

Document Pages: 17 **Certificate Pages: 2** AutoNav: Enabled EnvelopeId Stamping: Enabled Time Zone: (UTC-05:00) Eastern Time (US & Canada)

#### **Record Tracking**

Status: Original 11/8/2022 7:09:43 AM

#### Signer Events

Jarred Detweiler jdetweiler@eqt.com Landman IV

**EQT** Corporation

Security Level: Email, Account Authentication (None)

#### **Electronic Record and Signature Disclosure:** Not Offered via DocuSign

#### Matt Eller

meller@eqt.com

Land BD Director

EQT Corporation

Security Level: Email, Account Authentication (None)

#### **Electronic Record and Signature Disclosure:** Not Offered via DocuSign

**Corey Peck** cpeck@eqt.com Managing Director - Land Ops EQT Corporation Security Level: Email, Account Authentication (None)

**Electronic Record and Signature Disclosure:** Not Offered via DocuSign

**In Person Signer Events** 

**Editor Delivery Events** 

**Agent Delivery Events** 

**Intermediary Delivery Ev** 

**Certified Delivery Events** 

**Carbon Copy Events** 

Holder: Jarred Detweiler idetweiler@eat.com

Signature

MD

Signature Adoption: Pre-selected Style Using IP Address: 136.226.48.251

Signature Adoption: Pre-selected Style Using IP Address: 136.226.51.4

ony fick

Signature Adoption: Pre-selected Style Using IP Address: 174.203.111.19 Signed using mobile

3	Signature	Timestamp
	Status	Timestamp
	Status	Timestamp
vents	Status	Timestamp
<b>S</b>	Status	Timestamp
	Status	Timestamp

# Status: Completed

Envelope Originator: Jarred Detweiler 625 Liberty Ave Ste 1700 Pittsburgh, PA 15222 idetweiler@eat.com IP Address: 100.6.91.42

Location: DocuSign

#### Timestamp

Sent: 11/8/2022 7:11:57 AM Viewed: 11/8/2022 7:12:09 AM Signed: 11/8/2022 7:12:14 AM

Sent: 11/8/2022 7:12:17 AM Viewed: 11/8/2022 7:15:27 AM Signed: 11/8/2022 1:04:31 PM

Sent: 11/8/2022 1:04:34 PM Viewed: 11/8/2022 1:47:46 PM Signed: 11/8/2022 1:48:06 PM

DocuSian

Witness Events	Signature	Timestamp
Notary Events	Signature	Timestamp
Envelope Summary Events	Status	Timestamps
Envelope Sent	Hashed/Encrypted	11/8/2022 7:11:57 AM
Certified Delivered	Security Checked	11/8/2022 1:47:46 PM
Signing Complete	Security Checked	11/8/2022 1:48:06 PM
Completed	Security Checked	11/8/2022 1:48:06 PM
Payment Events	Status	Timestamps



Stansberry, Wade A <wade.a.stansberry@wv.gov>

#### Modification Horizontal H6A Well Work Permit API : (47-095-02798, 47-095-02803, & 47-095-02804) 1 message

Stansberry, Wade A <wade.a.stansberry@wv.gov>

Wed, Dec 7, 2022 at 12:05 PM

To: Mallory Stanton <mstanton@anterores.com>, sgaspar@anteroresources.com, Dani DeVito <ddevito@shalepro.com>, ljackson@wvassessor.com, Stephen E McCoy <stephen.e.mccoy@wv.gov>

Attached is the newly issued permits:

#### 47-095-02804 - FORSTER UNIT 2H 47-095-02803 - FORSTER UNIT 1H 47-095-02798 - ATWOOD UNIT 1H

These will serve as your copy.

Thank you,

Wade A. Stansberry

**Environmental Resource Specialist 3** 

West Virginia Department of Environmental Protection

Office of Oil & Gas

601 57th St. SE

Charleston, WV 25304

(304) 926-0499 ext. 41115

(304) 926-0452 fax

Wade.A.Stansberry@wv.gov

3 attachments

₱ 47-095-02803 - mod.pdf 1937K

47-095-02804 - mod.pdf 1982K

**47-095-02798 - mod.pdf** 1936K