

west virginia department of environmental protection

Office of Oil and Gas 601 57th Street, S.E. Charleston, WV 25304 (304) 926-0450 fax: (304) 926-0452

Harold D. Ward, Cabinet Secretary www.dep.wv.gov

Tuesday, May 24, 2022
WELL WORK PLUGGING PERMIT
Vertical Plugging

ROSS AND WHARTON GAS COMPANY, INC. 354 MORTON AVE. BUCKHANNON, WV 26201

Re: Permit approval for 1 47-097-00044-00-00

This well work permit is evidence of permission granted to perform the specified well work at the location described on the attached pages and located on the attached plat, subject to the provisions of Chapter 22 of the West Virginia Code of 1931, as amended, and all rules and regulations promulgated thereunder, and to any additional specific conditions and provisions outlined in the pages attached hereto. Notification shall be given by the operator to the Oil and Gas Inspector at least 24 hours prior to the construction of roads, locations, and/or pits for any permitted work. In addition, the well operator shall notify the same inspector 24 hours before any actual well work is commenced and prior to running and cementing casing. Spills or emergency discharges must be promptly reported by the operator to 1-800-642-3074 and to the Oil and Gas Inspector.

Upon completion of the plugging well work, the above named operator will reclaim the site according to the provisions of WV Code 22-6-30. Please be advised that form WR-38, Affidavit of Plugging and Filling Well, is to be submitted to this office within 90 days of completion of permitted well work, as should form WR-34 Discharge Monitoring Report within 30 days of discharge of pits, if applicable. Failure to abide by all statutory and regulatory provisions governing all duties and operations hereunder may result in suspension or revocation of this permit and, in addition, may result in civil and/or criminal penalties being imposed upon the operators.

Per 35 CSR 4-5.2.g this permit will expire in two (2) years from the issue date unless permitted well work is commenced. If there are any questions, please feel free to contact me at (304) 926-0450.

Operator's Well Number:

Farm Name: YOUNG, F. R. & GRACE

U.S. WELL NUMBER: 47-097-00044-00-00

Vertical Plugging Date Issued: 5/24/2022

PERMIT CONDITIONS

West Virginia Code § 22-6-11 allows the Office of Oil and Gas to place specific conditions upon this permit. Permit conditions have the same effect as law. Failure to adhere to the specified permit conditions may result in enforcement action.

CONDITIONS

- 1. All pits must be lined with a minimum of 20 mil thickness synthetic liner.
- 2. In the event of an accident or explosion causing loss of life or serious personal injury in or about the well or while working on the well, the well operator or its contractor shall give notice, stating the particulars of the accident or explosion, to the oil and gas inspector and the Chief within twenty-four (24) hours.
- 3. Well work activities shall not constitute a hazard to the safety of persons.

WW-4B Rev. 2/01

1) Date March 28	, 2022
2) Operator's	
Well No. F.R. Young #1	
3) API Well No. 47-09	r — 20041

STATE OF WEST VIRGINIA DEPARTMENT OF ENVIRONMENTAL PROTECTION OFFICE OF OIL AND GAS

5)	Location: Ele	evation 1640'	Watershed French		
	Dis	strict Meade	CountyUpshur	QuadrangleAdrain	
~	Mall Convolor	Ross & Wharton Gas Co.	_ 7)Designated Ag	ent Mike Ross	
6)	Well Operator Ross & Wharton Gas Co. Address P.O. Box 219		Address P.O. Box 219		
	mazess	Coalton, WV 26257	_	Coalton, WV 26257	
8)	Oil and Gas I Name Sam W	nspector to be notified ard	9)Plugging Cont Name N/A		
	Address P.O		Address_		
	Buc	khannon, WV 26201			
	Free point an Set cement plus Set 100' cem	The work order for the made recover casing's & turning 3800' to TD (4023') 1 ent plug across casing	bular's, 6% Gel I 00' above top pe cut (3" caswa`	petween plug's rf	
	Free point an Set cement plu Set 100' ceme Set 100' ceme Set 250' ceme Set 100'ceme	d recover casing's & turing 3800' to TD (4023') 1 ent plug across casing ant plug 2200' to 2300' (5 ent plug 1500' to 1750' (E ent plug 700' to 800' (8" o	bular's, 6% Gel I 00' above top pe cut (3" <45,000') th Sand) sig Injun)(elevation	netween plug's rf n plug)(6" casing plug) water protection plug)	
	Free point an Set cement plus Set 100' ceme Set 100' ceme Set 250' ceme Set 100'ceme Set surface plus	d recover casing's & turing 3800' to TD (4023') 1 ent plug across casing ent plug 2200' to 2300' (5 ent plug 1500' to 1750' (Ent plug 700' to 800' (8" on 150' to 0', (10" casing	bular's, 6% Gel I 00' above top pe cut (3" <45,000') th Sand) sig Injun)(elevation	netween plug's rf n plug)(6" casing plug) water protection plug) as necessary,	
	Free point an Set cement plus Set 100' ceme Set 100' ceme Set 250' ceme Set 100'ceme Set surface plus	d recover casing's & turing 3800' to TD (4023') 1 ent plug across casing ant plug 2200' to 2300' (5 ent plug 1500' to 1750' (E ent plug 700' to 800' (8" o	bular's, 6% Gel I 00' above top pe cut (3" <45,000') th Sand) sig Injun)(elevation	netween plug's rf n plug)(6" casing plug) water protection plug)	
	Free point an Set cement plus Set 100' ceme Set 100' ceme Set 250' ceme Set 100'ceme Set surface plus	d recover casing's & turing 3800' to TD (4023') 1 ent plug across casing ent plug 2200' to 2300' (5 ent plug 1500' to 1750' (Ent plug 700' to 800' (8" on 150' to 0', (10" casing	bular's, 6% Gel I 00' above top pe cut (3" <45,000') th Sand) sig Injun)(elevation	netween plug's rf n plug)(6" casing plug) water protection plug) as necessary,	
	Free point an Set cement plus Set 100' ceme Set 100' ceme Set 250' ceme Set 100'ceme Set surface plus	d recover casing's & turing 3800' to TD (4023') 1 ent plug across casing ent plug 2200' to 2300' (5 ent plug 1500' to 1750' (Ent plug 700' to 800' (8" on 150' to 0', (10" casing	bular's, 6% Gel I 00' above top pe cut (3" <45,000') th Sand) sig Injun)(elevation	n plug)(6" casing plug) water protection plug) as necessary, Office of Oil and Gas	

WELL RECORD

Quad. (not given)

Standard Gas Co. Jane Lew, W. Va. F. R. & Grace Young

Aores Well No. District

Company Address

Farm

52 1 Elev. 1640* Meade, County Upsh

District Meade, County Upshur Sur. & Min. F. R. & Braco Young Address French Ck. W. Va. Drilling Commenced ... Completed 8/8/36

Fr. Water 120, 332' Selt " 1758'

Gas Well

0.ASING Size UBed Left in Well 10 155 8½ 743 6~5/8 1741 1741 3 4025 4025

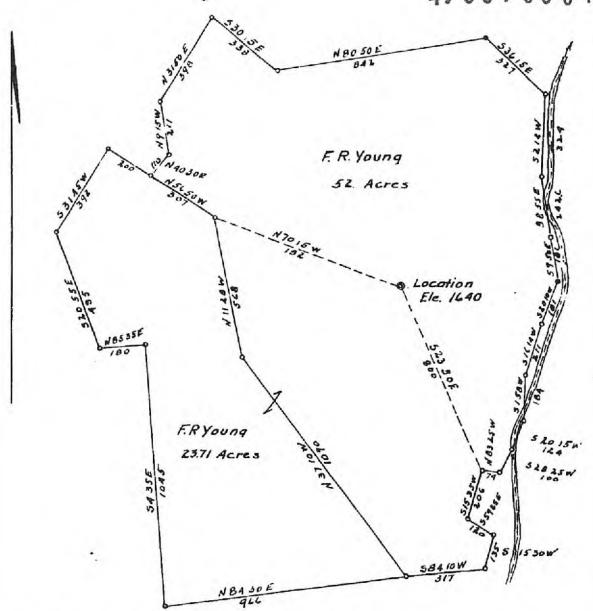
Packer set at 3915*



Formation Color 45	TOP	3050 R	WH Formation	Color &	Top Bose	Rewi	
Little Dunkard Big Dunkard 1st Selt Send 2nd Selt Send Red Rock Lime Red Rock Little Lime Pencil Cave Big Lime Big Injun Squaw Send Gentz Red Rock Send Gorden Strey Gorden Strey Gorden Send Hard Lime Slate & Shells Gritty Lime Slate & Shells Slate & Shells	250 320 685 945 1049 1153 1150 1270 1332 1430 1558 1650 1685 1687 1740 2014 2069 2120 2207 2287 2246 2410 2690 2750 2840 2927 3275 3585 3585 3595	300 580 760 1029 1133 1150 1250 1332 1430 1552 1646 1685 1687 1735 1765 2044 2087 2287 2287 2287 2346 8410 2590 2750 2840 2750 2840 2750 2840 2957 3150 3275 3585 3595 3902	133				29/202
Sendon Sand	8963	4025	Gas 2	903 –12 ft		Office of C	IVED il and Gas 5 2022

of Proposed Location of Well Nº 1 of the Standard Gas Co. of Jane Lew Une Farm of F.R. Young consisting of Sic Acres in Meade District
Upshur County West Virginia

4709700044



I the undersigned hereby certify that this map is correct and shows all the information to the best of my knowledge and belief required by the oil and gas section of the mining laws of West Virginia

Scale 300 Ft.: I inch April 1936

J.A Helm Engr.

Acknowledged before me a Notory Public

1: 4 de af April 1936

My commission expires Oct. 18 1938

Notary Public

RECEIVED Office of Oil and G

MAY - 5 202

WV Department of Environmental Protection

UPS-44

WW-4A Revised 6-07 097000449

1) Date:

2) Operator's Well Number

F.R. Young #1

3) API Well No.: 47 -

097

00044

STATE OF WEST VIRGINIA DEPARTMENT OF ENVIRONMENTAL PROTECTION, OFFICE OF OIL AND GAS NOTICE OF APPLICATION TO PLUG AND ABANDON A WELL

and the second s	ner(s) to be served:	5) (a) Coal Operator		
(a) Name	Roberta Thome	Name	N/A	
Address	45205 Telegrapph Rd.	Address		
	Elyria, OH 44035			
(b) Name			ner(s) with Declaration	1
Address	-	Name	N/A	
		Address		
(c) Name		Name		
Address		Address		
6) Inspector	Sam Ward	(c) Coal Less	see with Declaration	
Address	P.O. Box 2327	Name	N/A	
riddross	Buckhannon, WV 26201	Address	(#10	
Telephone	1-304-389-7583		-	
2. de 40. march				
well (2) The p	application to Plug and Abandon a Wests and the plugging work order; and plat (surveyor's map) showing the well you received these documents is that you lou are not required to take any action at all.	location on Form WW-6.		
(1) The well (2) The particular three reason However, y Take notice accompany Protection, the Applica	its and the plugging work order; and plat (surveyor's map) showing the well you received these documents is that you!	location on Form WW-6, have rights regarding the applica nia Code, the undersigned well on ndon a well with the Chief of the cribed on the attached Application gistered or certified mail or deli-	ntion which are summarized in the operator proposes to file or has for Office of Oil and Gas, West View and depicted on the attached	the instructions on the reverses side. Iled this Notice and Application and rginia Department of Environmental Form WW-6. Copies of this Notice, named above (or by publication in
(1) The well (2) The particular the reason However, y Take notice accompany Protection, the Applica	its and the plugging work order; and plat (surveyor's map) showing the well you received these documents is that you lou are not required to take any action at all. It that under Chapter 22-6 of the West Virgining documents for a permit to plug and abar with respect to the well at the location descrition, and the plat have been mailed by rejumstances) on or before the day of mailing of Well Ope:	location on Form WW-6, have rights regarding the application and Code, the undersigned well on the attached Application of the delivery to the Chief. Ross & Wharton Gas	pperator proposes to file or has f office of Oil and Gas, West Vi on and depicted on the attached evered by hand to the person(s)	the instructions on the reverses side. Iled this Notice and Application and rginia Department of Environmental Form WW-6. Copies of this Notice.
(1) The well (2) The particular the reason However, y Take notice accompany Protection, the Applica	its and the plugging work order; and plat (surveyor's map) showing the well you received these documents is that you hou are not required to take any action at all. It that under Chapter 22-6 of the West Virgining documents for a permit to plug and abar with respect to the well at the location descrition, and the plat have been mailed by rejumstances) on or before the day of mailing of Well Oper By:	have rights regarding the application on Form WW-6, have rights regarding the application of the undersigned well of the cribed on the attached Application of the cribed or certified mail or deliver to the Chief. Tator Ross & Wharton Gas	pperator proposes to file or has f office of Oil and Gas, West Vi on and depicted on the attached evered by hand to the person(s)	the instructions on the reverses side. iled this Notice and Application and rginia Department of Environmental Form WW-6. Copies of this Notice, named above (or by publication in RECEIVED Office of Oil and Gas
(1) The well (2) The particular the reason However, y Take notice accompany Protection, the Applica	its and the plugging work order; and plat (surveyor's map) showing the well you received these documents is that you hou are not required to take any action at all. It that under Chapter 22-6 of the West Virging documents for a permit to plug and abar with respect to the well at the location destroon, and the plat have been mailed by repumstances) on or before the day of mailing of Well Oper By: Its:	have rights regarding the application on Form WW-6, have rights regarding the application of the entire of the ent	pperator proposes to file or has f office of Oil and Gas, West Vi on and depicted on the attached evered by hand to the person(s)	the instructions on the reverses side. Iled this Notice and Application and rginia Department of Environmental Form WW-6. Copies of this Notice, named above (or by publication in
(1) The well (2) The particular the reason However, y Take notice accompany Protection, the Applica	its and the plugging work order; and plat (surveyor's map) showing the well you received these documents is that you hou are not required to take any action at all. It that under Chapter 22-6 of the West Virgining documents for a permit to plug and abar with respect to the well at the location descrition, and the plat have been mailed by rejumstances) on or before the day of mailing of Well Oper By:	have rights regarding the application on Form WW-6, have rights regarding the application of the entire of the ent	pperator proposes to file or has f office of Oil and Gas, West Vi on and depicted on the attached evered by hand to the person(s)	the instructions on the reverses side. filed this Notice and Application and rginia Department of Environmental Form WW-6. Copies of this Notice, named above (or by publication in RECEIVED Office of Oil and Gas MAY - 5 2022
(1) The well (2) The rason However, y Take notice accompany Protection, the Applica	its and the plugging work order; and olat (surveyor's map) showing the well you received these documents is that you lou are not required to take any action at all. It that under Chapter 22-6 of the West Virging documents for a permit to plug and abar with respect to the well at the location descrition, and the plat have been mailed by rejumstances) on or before the day of mailing of Well Oper By: Its: Address	nia Code, the undersigned well on the attached Application on the attached Application of the delivery to the Chief. Ross & Wharton Gas President P.O. Box 219 Coalton, WV 26257	pperator proposes to file or has f office of Oil and Gas, West Vi on and depicted on the attached evered by hand to the person(s)	the instructions on the reverses side. iled this Notice and Application and rginia Department of Environmental Form WW-6. Copies of this Notice, named above (or by publication in RECEIVED Office of Oil and Gas
(1) The well (2) The particular the reason However, y Take notice accompany Protection, the Applica	its and the plugging work order; and plat (surveyor's map) showing the well you received these documents is that you hou are not required to take any action at all. It that under Chapter 22-6 of the West Virging documents for a permit to plug and abar with respect to the well at the location destroon, and the plat have been mailed by repumstances) on or before the day of mailing of Well Oper By: Its:	nia Code, the undersigned well on the attached Application on the attached Application of the delivery to the Chief. Ross & Wharton Gas President P.O. Box 219 Coalton, WV 26257	pperator proposes to file or has f office of Oil and Gas, West Vi on and depicted on the attached evered by hand to the person(s)	the instructions on the reverses side. iled this Notice and Application and rginia Department of Environmental Form WW-6. Copies of this Notice, named above (or by publication in RECEIVED Office of Oil and Gas MAY - 5 2022 WV Department of

Oil and Gas Privacy Notice

The Office of Oil and Gas processes your personal information, such as name, address and phone number, as a part of our regulatory duties. Your personal information may be disclosed to other State agencies or third parties in the normal course of business or as needed to comply with statutory or regulatory requirements, including Freedom of Information Act requests. Our office will appropriately secure your personal information. If you have any questions about our use of your personal information, please contact DEP's Chief Privacy Officer at depprivacyoffier@wv.gov. 05/27/2022

See Reverse for Instructions For delivery information, visit our website at www.usps.com Postmark Here Street and Api No. or PO Box No. 44035 8,34 3.55 1.96 PS Form 3800, April 2015 PSN 7530 02 000 9047 | Helum Reveils (bardopy) | S |
Helum Reveils (bardopy)	S
Certified Mail Resentated Delivery	S
Adult Signature Required	S
Adult Signature Respired	S

GENTIFIED WINNEY RECEIP

Domestic Mail Only

2497

7337

7020 1810 0001

00 Mes
5 co 262
E 28 00 4 H
1988
SGE N
SPOS ₂
FR 30 7
18 34 5 20 B
2 1P
STEEL WANT
54.1900
SECTION AND ADDRESS.

SENDER: COMPLETE THIS SECTION

COMPLETE THIS SECTION ON DELIVERY

A. Signature

Complete items 1, 2, and 3.

 Print your name and address on the reverse so that we can return the card to you.

Attach this card to the back of the mailpiece, or on the front if space permits. 1. Article Addressed to:

☐ Agent ☐ Addressee

C. Date of Delivery

B. Received by (Printed Name)

D. is delivery address different from Item 1? \(\text{TVs}\) if YES, enter delivery address below: \(\text{INO}\)

45205 Telegraph Road Roberta Thorne

9590 9402 7153 1251 0796 90 த். Article Number (Transfer from service label)

Elyria OH 44035

D Phority Mall Express®

D Registered Mall*
Delivery

Signeture Confirmation*
D Signeture Confirmation*
P Restricted Delivery

Adult Signature
Adult Signature
Adult Signature
Adult Signature
Cartified Maille
Collect on Delivery
Collect on Delivery Restricted Delivery
Cover 5500)

2442

PS Form 3811, July 2020 PSN 7530-02-000-9053

RECEIVED e of Oil and

WV Department of Environmental Protection

SURFACE OWNER WAIVER

4709700044P

Operator's Well Number

47-097-00044 F. R. Young #1

INSTRUCTIONS TO SURFACE OWNERS NAMED ON PAGE WW4-A

The well operator named on page WW-4A is applying for a permit from the State to plug and abandon a well. (Note: If the surface tract is owned by more than three persons, then these materials were served on you because your name appeared on the Sheriff's tax ticket on the land or because you actually occupy the surface tract. In either case, you may be the only owner who will actually receive these materials.) See Chapter 22 of the West Virginia Code. Well work permits are valid for 24 months. If you do not own any interest in the surface tract, please forward these materials to the true owner immediately if you know who it is. Also, please notify the well operator and the Office of Oil and Gas.

NOTE: YOU ARE NOT REQUIRED TO FILE ANY COMMENT. WHERE TO FILE COMMENTS AND OBTAIN ADDITIONAL INFORMATION:

Chief, Office of Oil and Gas
Department of Environmental Protection
601 57th St. SE
Charleston, WV 25304
(304) 926-0450

Time Limits and methods for filing comments. The law requires these materials to be served on or before the date the operator files his Application. You have FIVE (5) DAYS after the filing date to file your comments. Comments must be filed in person or received in the mail by the Chief's office by the time stated above. You may call the Chief's office to be sure of the date. Check with your postmaster to ensure adequate delivery time or to arrange special expedited handling. If you have been contacted by the well operator and you have signed a "voluntary statement of no objection" to the planned work described in these materials, then the permit may be issued at any time.

<u>Comments must be in writing.</u> Your comments must include your name, address and telephone number, the well operator's name and well number and the approximate location of the proposed well site including district and county from the application. You may add other documents, such as sketches, maps or photographs to support your comments.

The Chief has the power to deny or condition a well work permit based on comments on the following grounds:

RECEIVED
Office of Oil and Gas

- 1) The proposed well work will constitute a hazard to the safety of persons.
- 2) The soil erosion and sediment control plan is not adequate or effective;

3) Damage would occur to publicly owned lands or resources;

4) The proposed well work fails to protect fresh water sources or supplies;

MAY - 5 2022

WV Department of

5) The applicant has committed a substantial violation of a previous permit or a substantial violation of one or more of the rules promulgated under Chapter 22, and has failed to abate or seek review of the violation...".

If you want a copy of the permit as it is issued or a copy of the order denying the permit, you should request a copy from the Chief.

VOLUNTARY STATEMENT OF NO OBJECTION

I hereby state that I have read the instructions to surface owners and that I have received copies of a Notice and Application For A Permit To Plug And Abandon on Forms WW-4A and WW-4B, and a survey plat.

I further state that I have no objection to a permit being issued on the FOR EXECUTION BY A NATURAL ETC.	hose materials.	he planned wor		materials, and I have no ON BY A CORPORATION,
Signature	Date	Name By		
5		Its		Date
			Signature	05/27/2022

4709700044 P

STATE OF WEST VIRGINIA DEPARTMENT OF ENVIRONMENTAL PROTECTION OFFICE OF OIL AND GAS FLUIDS/ CUTTINGS DISPOSAL & RECLAMATION PLAN

Operator Name Ross & Wharton Gas Co.	OP Code 306580
	Quadrangle Adrain
Do you anticipate using more than 5,000 bbls of water to cor	galete the proposed well work? Yes No
Will a pit be used? Yes No	ANY WELL EFFLUENT WILL BE CONTAINED IN TAUKS BEFORE DISPOSING OFF. SITE.
If so, please describe anticipated pit waste:	gwm
Will a synthetic liner be used in the pit? Yes	No If so, what ml.?
Proposed Disposal Method For Treated Pit Wastes:	
	vide a completed form WW-9-GPP)
	mit Number)
	(W) Of the section (Section)
Other (Explain	VW-9 for disposallocation)
Other (Explain	All
Will closed loop systembe used? If so, describe:	
Drilling medium anticipated for this well (vertical and horize	ontal)? Air, freshwater, oil based, etc.
-If oil based, what type? Synthetic, petroleum, etc.	
Additives to be used in drilling medium?	
Drill cuttings disposal method? Leave in pit, landfill, remov	ed offsite, etc
-If left in pit and plan to solidify what medium will	be used? (cement, lime, sawdust)
-Landfill or offsite name/permit number?	
West Virginia solid waste facility. The notice shall be provide	d Cas of any load of drill cuttings or associated waste rejected at any ded within 24 hours of rejection and the permittee shall also disclose
where it was properly disposed.	
on April 1, 2016, by the Office of Oil and Gas of the West	nd conditions of the GENERAL WATER POLLUTION PERMIT issued Virginia Department of Environmental Protection. I understand that the
provisions of the permit are enforceable by law. Violations	of any term or condition of the general permit and/or other applicable law
or regulation can lead to enforcement action.	ally examined and am familiar with the information submitted on this
application form and all attachments thereto and that, based	on my inquiry of those individuals immediately responsible for o braining
the information, I believe that the information is true, acc submitting false information, including the possibility of fin	urate, and complete. I am aware that there are significant penalties for
7-1 100	e or imprisonment. RECEIVED Office of Oil and Gas
Company Official Signature / Cittle / Red	MAY - 5 2022
Company Official (Typed Name) Mike Ross	
Company Official Title President	WV Department of Environmental Protection
1.	
Subscribed and swom before me this 28 th/ day o	r April , 20 ≥2.
	Notary Public
Maria	Motary Public Official Seal
wy contamission expires	My Comm. Expires Sep 17, 2025
L September 27, 2025	20 Gum Street Buckhannon WV 2020:
	05/27/2022

47097000446

Operator's Well No. F. R. Young #1

	ent: Acres Disturbed	Preveg etation p	oH 6.5
Lime 2	Tons/acre or to correct to pl	H 6.5	
Fertilizer type 10-20)-20		
Fertilizer amount 500	0	lbs/acre	
Mulch_Hay	Tons	s/acre	
	<u>Se</u>	ed Mixtures	
Tem	nporary	Perm	anent
Seed Type	lbs/acre	Seed Type	lbs/acre
Fescue	30	Fescue	30
Contractor's Mix		Contractor's Mix	
provided). If water from the p	it will be land applied, provide	water volume, include dimensions (I	uding this info have been , W, D) of the pit, and dimensions
provided). If water from the p (L, W), and area in acres, of the Photocopied section of involve	oit will be land applied, provide the land application area. red 7.5' topographic sheet.	water volume, include dimensions (I	, W.D) of the pit, and dimensions
provided). If water from the p (L, W), and area in acres, of the Photocopied section of involve Plan Approved by:	oit will be land applied, provide the land application area. red 7.5' topographic sheet.	water volume, include dimensions (I	, W.D) of the pit, and dimensions
provided). If water from the p (L, W), and area in acres, of the Photocopied section of involved Plan Approved by:	oit will be land applied, provide the land application area. red 7.5' topographic sheet.	water volume, include dimensions (I	, W.D) of the pit, and dimensions
provided). If water from the p L, W), and area in acres, of the Photocopied section of involve Plan Approved by:	oit will be land applied, provide the land application area. red 7.5' topographic sheet.	water volume, include dimensions (I	, W.D) of the pit, and dimensions
provided). If water from the p L, W), and area in acres, of the Photocopied section of involve Plan Approved by:	oit will be land applied, provide the land application area. red 7.5' topographic sheet.	water volume, include dimensions (I	, W.D) of the pit, and dimensions
provided). If water from the p L, W), and area in acres, of the Photocopied section of involve Plan Approved by:	oit will be land applied, provide the land application area. red 7.5' topographic sheet.	water volume, include dimensions (I	, W.D) of the pit, and dimensions
provided). If water from the p (L, W), and area in acres, of the Photocopied section of involved Plan Approved by:	oit will be land applied, provide the land application area. red 7.5' topographic sheet.	water volume, include dimensions (I	, W.D) of the pit, and dimensions
provided). If water from the p (L, W), and area in acres, of the Photocopied section of involve Plan Approved by:	oit will be land applied, provide the land application area. red 7.5' topographic sheet.	water volume, include dimensions (I	, W.D) of the pit, and dimensions
provided). If water from the p (L, W), and area in acres, of the Photocopied section of involved Plan Approved by:	oit will be land applied, provide the land application area. red 7.5' topographic sheet.	water volume, include dimensions (I	, W. D) of the pit, and dimensions
provided). If water from the p (L, W), and area in acres, of the Photocopied section of involve	oit will be land applied, provide the land application area. red 7.5' topographic sheet.	water volume, include dimensions (I	RECEIVED Office of Oil and O

WW-9- GPP Rev. 5/16

47,09 7 0 0 0 4 4 P

Operator's Well No. F. R. Young #1

STATE OF WEST VIRGINIA DEPARTMENT OF ENVIRONMENTAL PROTECTION OFFICE OF OIL AND GAS

GROUNDWATER PROTECTION PLAN

	Quad: Adrain
Watershed (HUC 10): French Creek Farm Name:	
. List the procedures used for the treatment and discharge of fluids groundwater.	s. Include a list of all operations that could contaminate t
N/A	
. Describe procedures and equipment used to protect groundwater	quality from the list of potential contaminant sources abo
N/A	
List the closest water body, distance to closest water body, an discharge area.	d distance from closest Well Head Protection Area to t
. List the closest water body, distance to closest water body, an discharge area. Brush Run	d distance from closest Well Head Protection Area to t
discharge area.	
discharge area.	RECEIVED Office of Oil and Gas
discharge area.	
discharge area. Brush Run	RECEIVED Office of Oil and Gas MAY - 5 2022 WV Department of Environmental Protection
Brush Run Summarize all activities at your facility that are already regulated	RECEIVED Office of Oil and Gas MAY - 5 2022 WV Department of Environmental Protection
discharge area. Brush Run	RECEIVED Office of Oil and Gas MAY - 5 2022 WV Department of Environmental Protection

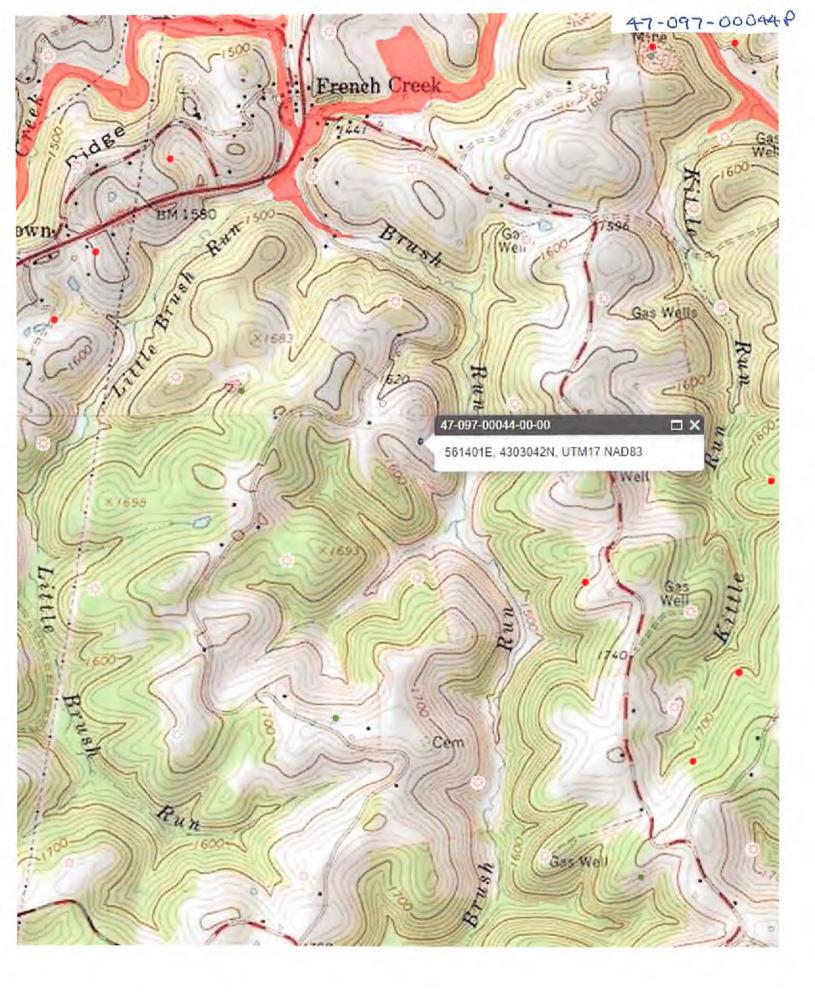
WW-9- GPP Rev. 5/16

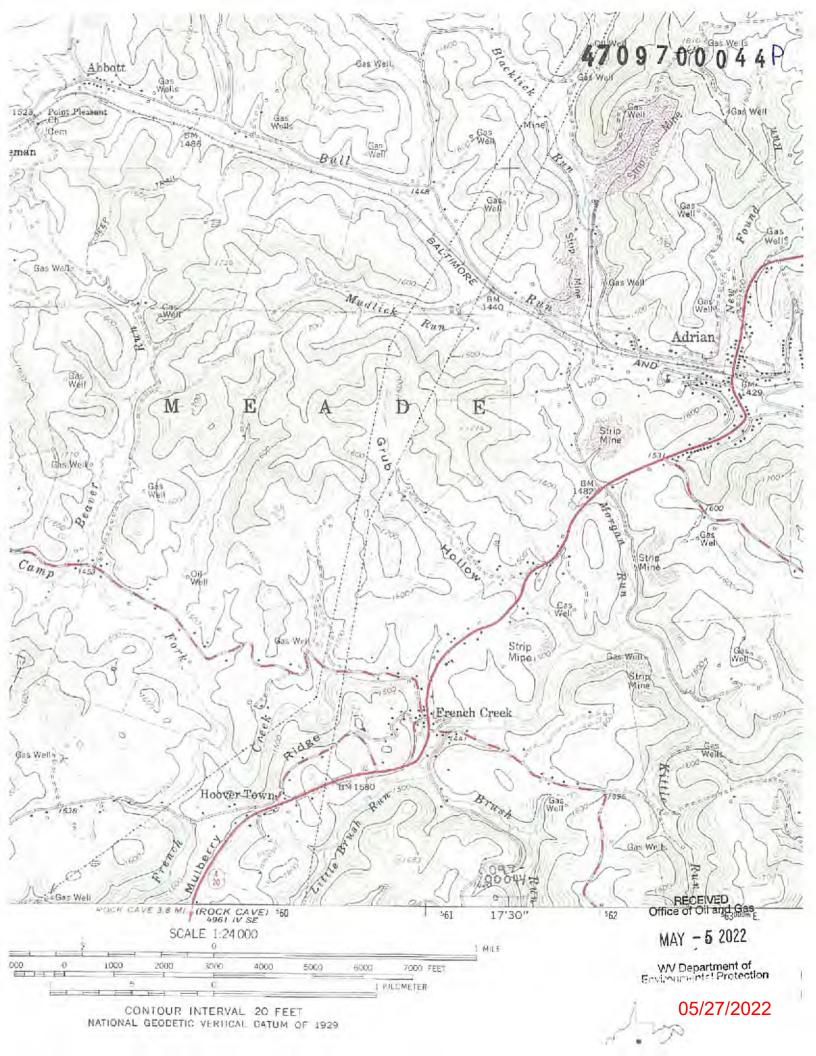
4709700044P

API Number 47 - 097 - 00044

Operator's Well No. f. R. Young #1

N/A	
Provide a statement that no waste material will be us	ed for deicing or fill material on the property.
No material will be used	
Describe the groundwater protection instruction and provide direction on how to prevent groundwater cor	d training to be provided to the employees. Job procedures shall ntamination.
N/A	
	A.
Provide provisions and frequency for inspections of	all CDD alamanta and anni-
	Office of Oil and Gas
N/A	MAY - 5 2022
	WV Department of Environmental Protection
ignature: tillike Roxt	
ate: April 28 2022	







West Virginia Department of Environmental Protection Office of Oil and Gas WELL LOCATION FORM: GPS

WELLL	OCATION FORM: GF	3
API: 47-097-00044	WELL NO.:	1
FARM NAME: F.R. You		
RESPONSIBLE PARTY NAMI	E: Mike Ross	
COUNTY: Upshur	bistrict: N	leade
QUADRANGLE: Adrain		
SURFACE OWNER: Robe	rta Thome	
ROYALTY OWNER:		
UTM GPS NORTHING: 430	3 042	
UTM GPS EASTING: 5614		TION: 1640'
preparing a new well location plat above well. The Office of Oil and the following requirements: 1. Datum: NAD 1983, Zo height above mean sea 2. Accuracy to Datum – 3 3. Data Collection Metho Survey grade GPS : Post	Gas will not accept GPS coordinate Units: to level (MSL) – meters. 3.05 meters d:	ates that do not meet
	-Time Differential	RECEIVED
Mapping Grade GPS: Po	ost Processed Differential	Office of Oil and Gas
R	eal-Time Differential	MAY - 5 2022
4. Letter size copy of the I the undersigned, hereby certify the belief and shows all the information prescribed by the Office of Oil and	his data is correct to the best of months of the regular required by law and the regular	well location. Environmental Protection by knowledge and tions issued and
tike Ross	President	April as, asaa
Signature	Title	Date 05/27/2022

Natalie Reeder

From:

Natalie Reeder

Sent:

Monday, May 2, 2022 2:23 PM

To:

'Stansberry, Wade A'

Subject:

Plugging Application -F R Young #1

Attachments:

SKM_224e19031318000.pdf

Mr. Stansberry,

Attached is a plugging application for the F. R. Young #1 well, API #47-097-00044, located in Upshur county. I will put a hard copy in the mail to you this evening.

If you have any questions or problems, please let me know.

Thank you.

From: bizhub@citynet.net <>

Sent: Wednesday, March 13, 2019 7:01 PM

To: nreeder@mikerossinc.com Subject: Message from KM_224e RECEIVED
Office of Oil and Gas

MAY - 5 2022

WV Department of Environmental Protection



Stansberry, Wade A <wade.a.stansberry@wv.gov>

Plugging Vertical Well Work Permits API: (47-097-00044 & 47-097-01235)

1 message

Stansberry, Wade A <wade.a.stansberry@wv.gov>

Tue, May 24, 2022 at 11:43 AM

To: Natalie Reeder Natalie Reeder Na

I have attached a copy of the newly issued well permit numbers:

47-097-00044 - 1 47-097-01235 - 1

These will serve as your copy.

Thank you,

Wade A. Stansberry

Environmental Resource Specialist 3

West Virginia Department of Environmental Protection

Office of Oil & Gas

601 57th St. SE

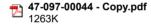
Charleston, WV 25304

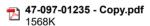
(304) 926-0499 ext. 41115

(304) 926-0452 fax

Wade.A.Stansberry@wv.gov

4 attachments





IR-8 Blank.pdf 237K

IR-8 Blank.pdf