

west virginia department of environmental protection

Office of Oil and Gas 601 57th Street, S.E. Charleston, WV 25304 (304) 926-0450 fax: (304) 926-0452

Austin Caperton, Cabinet Secretary www.dep.wv.gov

Tuesday, May 29, 2018 WELL WORK PERMIT Horizontal 6A / New Drill

ARSENAL RESOURCES LLC 6031 WALLACE ROAD EXTENSION SUITE 603

WEXFORD, PA 15090

Re: Permit approval for FLAMCO 217

47-097-03863-00-00

This well work permit is evidence of permission granted to perform the specified well work at the location described on the attached pages and located on the attached plat, subject to the provisions of Chapter 22 of the West Virginia Code of 1931, as amended, and all rules and regulations promulgated thereunder, and to any additional specific conditions and provisions outlined in the pages attached hereto. Notification shall be given by the operator to the Oil and Gas Inspector at least 24 hours prior to the construction of roads, locations, and/or pits for any permitted work. In addition, the well operator shall notify the same inspector 24 hours before any actual well work is commenced and prior to running and cementing casing. Spills or emergency discharges must be promptly reported by the operator to 1-800-642-3074 and to the Oil and Gas Inspector.

Please be advised that form WR-35, Well Operators Report of Well Work is to be submitted to this office within 90 days of completion of permitted well work, as should form WR-34 Discharge Monitoring Report within 30 days of discharge of pits, if applicable. Failure to abide by all statutory and regulatory provisions governing all duties and operations hereunder may result in suspension or revocation of this permit and, in addition, may result in civil and/or criminal penalties being imposed upon the operators.

Per 35 CSR 4-5.2.g this permit will expire in two (2) years from the issue date unless permitted well work is commenced. If there are any questions, please feel free to contact me at (304) 926-0450.

James A. Martin

Chief

Operator's Well Number: FLAMCO 217
Farm Name: FLAMCO INC.

U.S. WELL NUMBER: 47-097-03863-00-00

Horizontal 6A New Drill Date Issued: 5/29/2018

API N	umber:	

PERMIT CONDITIONS

West Virginia Code § 22-6A-8(d) allows the Office of Oil and Gas to place specific conditions upon this permit. Permit conditions have the same effect as law. Failure to adhere to the specified permit conditions may result in enforcement action.

CONDITIONS

- This proposed activity may require permit coverage from the United States Army Corps of Engineers (USACE). Through this permit, you are hereby being advised to consult with USACE regarding this proposed activity.
- 2. If the operator encounters an unanticipated void, or an anticipated void at an unanticipated depth, the operator shall notify the inspector within 24 hours. Modifications to the casing program may be necessary to comply with W. Va. Code § 22-6A-5a (12), which requires drilling to a minimum depth of thirty feet below the bottom of the void, and installing a minimum of twenty (20) feet of casing. Under no circumstance should the operator drill more than one hundred (100) feet below the bottom of the void or install less than twenty (20) feet of casing below the bottom of the void.
- 3. When compacting fills, each lift before compaction shall not be more than 12 inches in height, and the moisture content of the fill material shall be within limits as determined by the Standard Proctor Density test of the actual soils used in specific engineered fill, ASTM D698, Standard Test Method for Laboratory Compaction Characteristics of Soil Using Standard Effort, to achieve 95 % compaction of the optimum density. Each lift shall be tested for compaction, with a minimum of two tests per lift per acre of fill. All test results shall be maintained on site and available for review.
- 4. Operator shall install signage per § 22-6A-8g (6) (B) at all source water locations included in their approved water management plan within 24 hours of water management plan activation.
- 5. Oil and gas water supply wells will be registered with the Office of Oil and Gas and all such wells will be constructed and plugged in accordance with the standards of the Bureau for Public Health set forth in its Legislative rule entitled *Water Well Regulations*, 64 C.S.R. 19. Operator is to contact the Bureau of Public Health regarding permit requirements. In lieu of plugging, the operator may transfer the well to the surface owner upon agreement of the parties. All drinking water wells within fifteen hundred feet of the water supply well shall be flow tested by the operator upon request of the drinking well owner prior to operating the water supply well.
- 6. Pursuant to the requirements pertaining to the sampling of domestic water supply wells/springs the operator shall, no later than thirty (30) days after receipt of analytical data provide a written copy to the Chief and any of the users who may have requested such analyses.
- 7. 24 hours prior to the initiation of the completion process the operator shall notify the Chief or his designee.
- 8. During the completion process the operator shall monitor annular pressures and report any anomaly noticed to the chief or his designee immediately.
- 9. If any explosion or other accident causing loss of life or serious personal injury occurs in or about a well or well work on a well, the well operator or its contractor shall give notice, stating the particulars of the explosion or accident, to the oil and gas inspector and the Chief, within 24 hours of said accident.
- 10. During the casing and cementing process, in the event cement does not return to the surface, the oil and gas inspector shall be notified within 24 hours.

API Number:

PERMIT CONDITIONS

11. The operator shall provide to the Office of Oil and Gas the dates of each of the following within 30 days of their occurrence: completion of construction of the well pad, commencement of drilling, cessation of drilling, completion of any other permitted well work, and completion of the well. Such notice shall be provided by sending an email to DEPOOGNotify@wv.gov.

WW-6B (04/15)

API NO. 47- <u>097</u>		
OPERATOR WELL	NO.	Flamco 217
Well Pad Name:	Flamco	

STATE OF WEST VIRGINIA DEPARTMENT OF ENVIRONMENTAL PROTECTION, OFFICE OF OIL AND GAS WELL WORK PERMIT APPLICATION

1) Well Operator: Arsenal Resources		S	494519412	Upshur	Banks	Goshen	
		Operator ID	County	District	Quadrangle		
2) Operator's Well Number: Flamco 217			17	Well Pa	ad Name: Flam	co	
3) Farm Name/Su	rface Owne	r: Flamco	o Inc.	Public Ro	oad Access: Rou	ıte 20	
4) Elevation, curre	ent ground:	2132.9)E	levation, proposed	l post-constructi	on: 2132.9	9
5) Well Type (a	ı) Gas X		Oil	Unc	derground Stora	ge	
O	ther						
(b)If Gas S	Shallow	X	Deep			
		Horizontal	<u>X</u>				
6) Existing Pad: Y	_						
7) Proposed Targe Target Formation							ed Pressure- 0.5 psi/ft
8) Proposed Total							
9) Formation at To			Marcellus	s			
10) Proposed Tota		-	15670 ft				
11) Proposed Hori	izontal Leg	Length:	7512.2ft				
12) Approximate		_	epths:	550.0ft			
13) Method to De	termine Fre	sh Water I	Depths:	Offsetting well reported wa	ter depths (097-02760,	097-02771, 097-	02786, 097-03042, 097-02758)
14) Approximate				er Expected			
15) Approximate					0', Middle Kitta	nning Coal	- 330'
16) Approximate						-	
17) Does Proposed directly overlying				ms Yes	No	None Kn	own
(a) If Vac ====:	do Mina Inf	o: Name	> •				
(a) If Yes, provide	ae mine ini	o: Name Deptl					RECEIVED Office of Oil and Gas
		Seam					
		Owne	-				FEB 21 2018
		₩11					WV Department of Environmental Protection

WW-6B (04/15) API NO. 47-097 -

OPERATOR WELL NO. Flamco 217

Well Pad Name: Flamco

18)

CASING AND TUBING PROGRAM

TYPE	Size (in)	New or Used	<u>Grade</u>	Weight per ft. (lb/ft)	FOOTAGE: For Drilling (ft)	INTERVALS: Left in Well (ft)	CEMENT: Fill-up (Cu. Ft.)/CTS
Conductor	24	New	H-40	94	80	80	CTS
Fresh Water	13.375	New	J-55	54.5	600	600	CTS
Coal							
Intermediate	9.625	New	J-55	40	4,100	4,100	CTS
Production	5.5	New	P-110	20	15,670	15,670	TOC @ 3,950
Tubing							
Liners							

Byr 0'Herm

ТҮРЕ	Size (in)	Wellbore Diameter (in)	Wall Thickness (in)	Burst Pressure (psi)	Anticipated Max. Internal Pressure (psi)	Cement Type	Cement Yield (cu. ft./k)
Conductor	24	36			0	Class A, 3% CaCl2	1.2
Fresh Water	13.375	17.5	0.38	2,730	900	Class A, 3% CaCl2	1.2
Coal							
Intermediate	9.625	12.25	0.395	3,950	1,500	Class A, 3% CaCl2	1.29
Production	5.5	8.5-8.75	0.361	12,640	9,500	Class A/50:50 Poz	1.29/1.34
Tubing					5,000		
Liners					N/A		

PACKERS

Kind:		
Sizes:		
Depths Set:		
		 DECENTE

Office of Oil and Gas

FEB 2 1 2018

WV Department of Environmental Protection WW-6B (10/14)

API NO. 47- 097		
OPERATOR WELL	NO.	Flamco 217
Well Pad Name:	Flamo	•

19) Describe proposed well work, including the drilling and plugging back of any pilot hole:

The well will be started with a conductor rig drilling a 36" hole to Conductor programmed depth then running 24" casing and circulate cement back to surface. The conductor rig will move out and the drilling rig will move in and rig up. The drilling rig will then spud a 17 ½" hole and drill to fresh water casing (Surface) to the programmed depth, Run 13- 3/8" casing and cement to surface. The rig will continue drilling a 12- ¼" intermediate hole to the programmed depth, run 9- 5/8" casing and cement to surface. The rig will then continue to drill an 8- ¾" hole to a designed KOP. We will then start drilling the curve and lateral section to the programmed total measured depth, run 5 ½" casing and cement according to the program.

20) Describe fracturing/stimulating methods in detail, including anticipated max pressure and max rate:

The well will be completed using a plug and perforation method and stimulated with a slickwater and sand slurry. The anticipated maximum rate will be 90 bpm and the maximum pressure will be 9,500 psi.

- 21) Total Area to be disturbed, including roads, stockpile area, pits, etc., (acres): 7.78
- 22) Area to be disturbed for well pad only, less access road (acres): 3.63
- 23) Describe centralizer placement for each casing string:

24"- No centralizers 13 3/8" – one bow spring centralizer on every other joint 9 5/8" – one bow spring centralizer every third joint from TD to surface $5 \frac{1}{2}$ " – one semi rigid centralizer on every joint from TD of casing to end of curve. Then every other joint to KOP. Every third joint from KOP to 2,000'; there will be no centralizers from 2,000 to surface.

24) Describe all cement additives associated with each cement type:

24" will be grouted from surface. The 13 3/8" casing will be cemented to surface with Class A cement and no greater than 3% CaCl (calcium chloride). The 9 5/8" casing will be cemented to surface with Class A cement, & no greater than 3% calcium chloride. The 5 1/2" production string will be cemented back to 3,950' (+/- 150' above the casing shoe for the 9 5/8") with Class A and 50/50 Poz cement retarded (to extend pumpability) cellophane flaked for fluid loss, Bentonite gel as an extender (increased pumpability and fluid loss), a defoaming agent to decrease cement foaming during mixing to insure the cement is of proper weight to placement and possibly gypsum gas blocking additive to aid in blocking/gas migration (in combination with other additive mentioned here, helps cement achieve a "right angle" set) during the plastic phase of the cement set-up.

25) Proposed borehole conditioning procedures:

Top holes will be drilled with fresh water to KOP. At KOP, the wellbore will be loaded with synthetic oil based mud, barite-weighted mud system with such properties as to build a filter-cake on the bore-hole. This will provide lubricity as well as stabilizing the well bore. We will begin rotating the drill string and mud will be circulated upon reaching TD until no further cuttings are observed coming across the shaker screens. Once clean mud is circulated back to surface, we will pull three stands of drill pipe, load the hole. The weight indicator on the rig will be monitored for any occurrences of drag and if any, additional hole cleaning efforts will be applied to that section of the well.

*Note: Attach additional sheets as needed.

WV Department of Environmental Protection **Page 3.013**

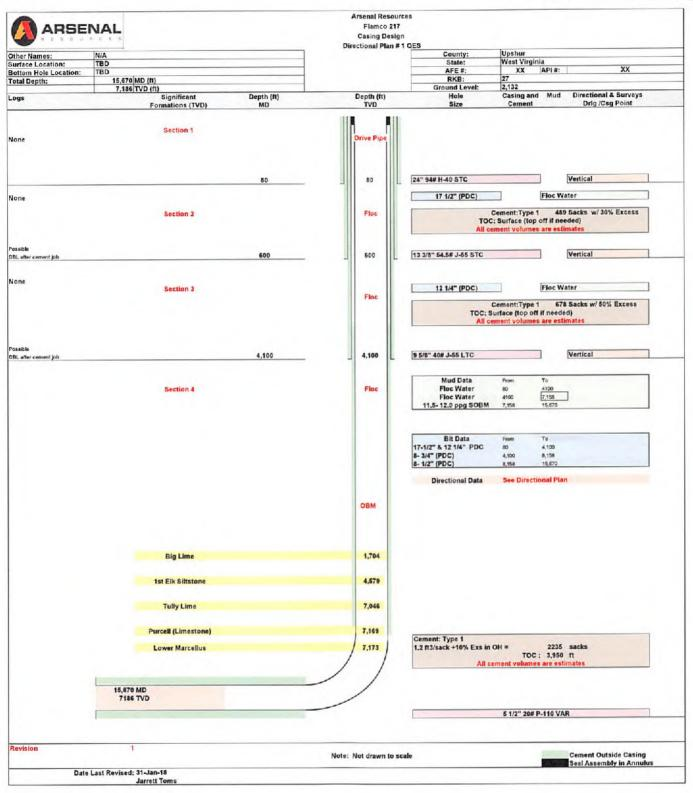
Flamco #217				
	CEMENT ADDITIVES			
	Name	Purpose		
Additive #1:	Bentonite	Helping fluid loss, reducing free water		
Additive #2:	Calcium Chloride	Accelerator for low temp application		
Additive #3:	Celloflake	Loss circulation additive		
Additive #4:	Gypsum	Used for thixotropic properties		
Additive #5:	Lignosulfonate	Low temp cement retarder		
Additive #6:	Naphthalene Based	Used to improve rheological properties of cement		
	Dispersant			
Additive #7:	Cellulose	Help with fluid loss		

RECEIVED Office of Oil and Gas

FEB 2 1 2018

WV Department of Environmental Protection

06/01/2018



RECEIVED Office of Oil and Gas

FEB 2 1 2018

WV Department of Environmental Protection

06/01/2018



Purpose

The purpose of this pad-specific Hydraulic Fracturing Monitoring Plan is to identify and notify conventional well operators near Arsenal Resources hydraulic fracturing in Upshur County, WV prior to hydraulic fracturing at the following ARSENAL RESOURCES wells on the Flamco 217 Pad.

Due to the apparent presence of unique geological conditions, the potential for communication between deep geologic zones exists in this area. This potential communication, via natural gas, water, or both, may occur between hydraulically fractured wells in the Marcellus formation (approximately 7,200'TVD) and existing conventional natural gas wells in partially-depleted, relatively high permeability reservoirs at depths shallower than the Marcellus.

ARSENAL RESOURCES has determined there are no existing active or inactive wells within the 500' offset of the Flamco 217 wellbore.



WW-9 (4/16)

API Number 47 -	097	
Operator's	Well No	Elamco 217

STATE OF WEST VIRGINIA DEPARTMENT OF ENVIRONMENTAL PROTECTION OFFICE OF OIL AND GAS

FLUIDS/ CUTTINGS DISPOSAL & RECLAMA	
	OP Code 494519412
Watershed (HUC 10) Right Fork of the Little Kanawha Quadrangle G	
Do you anticipate using more than 5,000 bbls of water to complete the proposed well will a pit be used? Yes No	II work? Yes ✓ No
If so, please describe anticipated pit waste:	
Will a synthetic liner be used in the pit? Yes No If so,	, what ml.?
Proposed Disposal Method For Treated Pit Wastes:	
Land Application	
Underground Injection (UIC Permit Number	
Reuse (at API Number Various	• • • • • • • • • • • • • • • • • • • •
Off Site Disposal (Supply form WW-9 for disposal locati Other (Explain	ion)
Offici (Explain_	
Will closed loop system be used? If so, describe: Yes, the closed loop system will contain all of the drilling	ing medium and drill cuttings on location and then be taken to a landfill.
Orilling medium anticipated for this well (vertical and horizontal)? Air, freshwater,	
-If oil based, what type? Synthetic, petroleum, etc. Synthetic	
additives to be used in drilling medium?Bentonite, Soap & Polymer Sticks, Soda ash, Sodium E	Bicarbonate, Defoamer, Base Oil, Emulsifiers, Lime, Barite
Orill cuttings disposal method? Leave in pit, landfill, removed offsite, etc. Landfill	
-If left in pit and plan to solidify what medium will be used? (cement, lime	e, sawdust) N/A
-Landfill or offsite name/permit number? Meadowfill Landfill/Waste Management	
Permittee shall provide written notice to the Office of Oil and Gas of any load of dril West Virginia solid waste facility. The notice shall be provided within 24 hours of re where it was properly disposed.	Il cuttings or associated waste rejected at any ejection and the permittee shall also disclose
I certify that I understand and agree to the terms and conditions of the GER on August 1, 2005, by the Office of Oil and Gas of the West Virginia Department of provisions of the permit are enforceable by law. Violations of any term or conditions or regulation can lead to enforcement action. I certify under penalty of law that I have personally examined and am application form and all attachments thereto and that, based on my inquiry of obtaining the information, I believe that the information is true, accurate, and companies for submitting false information, including the possibility of fine or imprison.	f Environmental Protection. I understand that the ion of the general permit and/or other applicable familiar with the information submitted on this those individuals immediately responsible for omplete. I am aware that there are significant
Company Official Signature WWS U1	Office of Oil and
Company Official (Typed Name) William Veigel	
Company Official Title Designated Agent	FEB 21 20
1-74	WV Departme
Subscribed and swom before methis 16 ^{7H} day of FEB.	, 20/8Environment
swelvelas Jos	Notary Public OFFICIAL SEAL
My commission expires 9/15/2071	NOTARY PUBLIC STATE OF WEST VIRGINIA
	CAROLINDA FLANAGAN

Operator's Well No.	Flamco 217
-	

Proposed Revegetation Treatm	ent: Acres Disturbed 3.0	Prevegetation p	H Unknown
Lime 2.67	Tons/acre or to correc	t to pH 6.4	
Fertilizer type 10-20)-20		
Fertilizer amount 10	00	lbs/acre	
Mulch3-4		Tons/acre	
		Seed Mixtures	
Tem	porary	Perm	anent
Seed Type	lbs/acre	Seed Type	lbs/acre
Orchard Grass	129	Orchard Grass	129
Rye	93	Rye	93
Clover	24	Clover	24
	45	Timethy	45
provided). If water from the pi acreage, of the land application	and proposed area for land t will be land applied, incl n area.	Timothy I application (unless engineered plans include dimensions (L x W x D) of the pit, an	ding this info have beer
Attach: Maps(s) of road, location, pit a provided). If water from the pi acreage, of the land application Photocopied section of involve Plan Approved by:	and proposed area for land twill be land applied, including area. Ed 7.5' topographic sheet.	l application (unless engineered plans inclu	iding this info have been d dimensions (L x W), a
Attach: Maps(s) of road, location, pit a provided). If water from the pi acreage, of the land application Photocopied section of involve Plan Approved by: Re-seed ar	and proposed area for land t will be land applied, including area. Ed 7.5' topographic sheet. Grann () 'Harry and mulch all distu	l application (unless engineered plans included dimensions (L x W x D) of the pit, and the pit,	ding this info have been d dimensions (L x W), a
Attach: Maps(s) of road, location, pit a provided). If water from the pi acreage, of the land application Photocopied section of involve Plan Approved by: Comments: Re-seed ar per regulation. Upg	and proposed area for land t will be land applied, including area. Ed 7.5' topographic sheet. Grade erosion an	l application (unless engineered plans include dimensions (L x W x D) of the pit, an	ding this info have been d dimensions (L x W), a sonably possibles where needs
Attach: Maps(s) of road, location, pit a provided). If water from the pi acreage, of the land application Photocopied section of involve Plan Approved by: Comments: Re-seed ar per regulation. Upg	and proposed area for land t will be land applied, including area. Ed 7.5' topographic sheet. Grade erosion an	l application (unless engineered plans included dimensions (L x W x D) of the pit, and urbed areas as soon as read sediment control measured.	ding this info have been d dimensions (L x W), a sonably possibles where needs
Attach: Maps(s) of road, location, pit a provided). If water from the pi acreage, of the land application Photocopied section of involve Plan Approved by: Comments: Re-seed ar per regulation. Upg	and proposed area for land t will be land applied, including area. Ed 7.5' topographic sheet. Grade erosion an	l application (unless engineered plans included dimensions (L x W x D) of the pit, and urbed areas as soon as read sediment control measured.	ding this info have been d dimensions (L x W), a sonably possibles where needs
Attach: Maps(s) of road, location, pit a provided). If water from the pi acreage, of the land application Photocopied section of involve Plan Approved by: Comments: Re-seed ar per regulation. Upg	and proposed area for land t will be land applied, including area. Ed 7.5' topographic sheet. Grade erosion an	l application (unless engineered plans included dimensions (L x W x D) of the pit, and urbed areas as soon as read sediment control measured.	ding this info have been d dimensions (L x W), a sonably possibles where needs
Attach: Maps(s) of road, location, pit a provided). If water from the pi acreage, of the land application Photocopied section of involve Plan Approved by: Comments: Re-seed ar per regulation. Upg	and proposed area for land t will be land applied, including area. Ed 7.5' topographic sheet. Grade erosion an	l application (unless engineered plans included dimensions (L x W x D) of the pit, and urbed areas as soon as read sediment control measured.	ding this info have been d dimensions (L x W), a sonably possibles where needs
Attach: Maps(s) of road, location, pit a provided). If water from the pi acreage, of the land application Photocopied section of involve Plan Approved by: Comments: Re-seed ar per regulation. Upg	and proposed area for land t will be land applied, including area. Ed 7.5' topographic sheet. Grade erosion an	l application (unless engineered plans included dimensions (L x W x D) of the pit, and urbed areas as soon as read sediment control measured.	ding this info have been d dimensions (L x W), a sonably possibles where needs
Attach: Maps(s) of road, location, pit a provided). If water from the pi acreage, of the land application Photocopied section of involve Plan Approved by: Comments: Re-seed ar per regulation. Upg	and proposed area for land t will be land applied, including area. Ed 7.5' topographic sheet. Id mulch all disturbance erosion and mia Erosion and	l application (unless engineered plans included dimensions (L x W x D) of the pit, and urbed areas as soon as read sediment control measured.	ading this info have been d dimensions (L x W), a sonably possibles where need anual.



SITE SAFETY PLAN

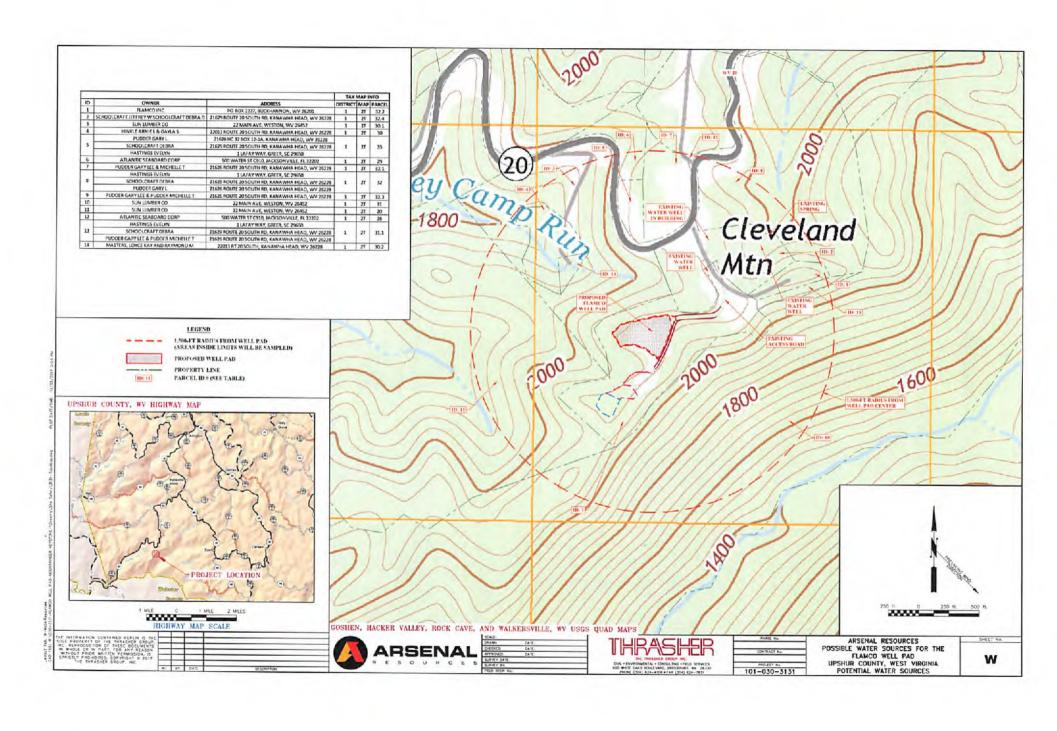
FLAMCO #217 WELL PAD

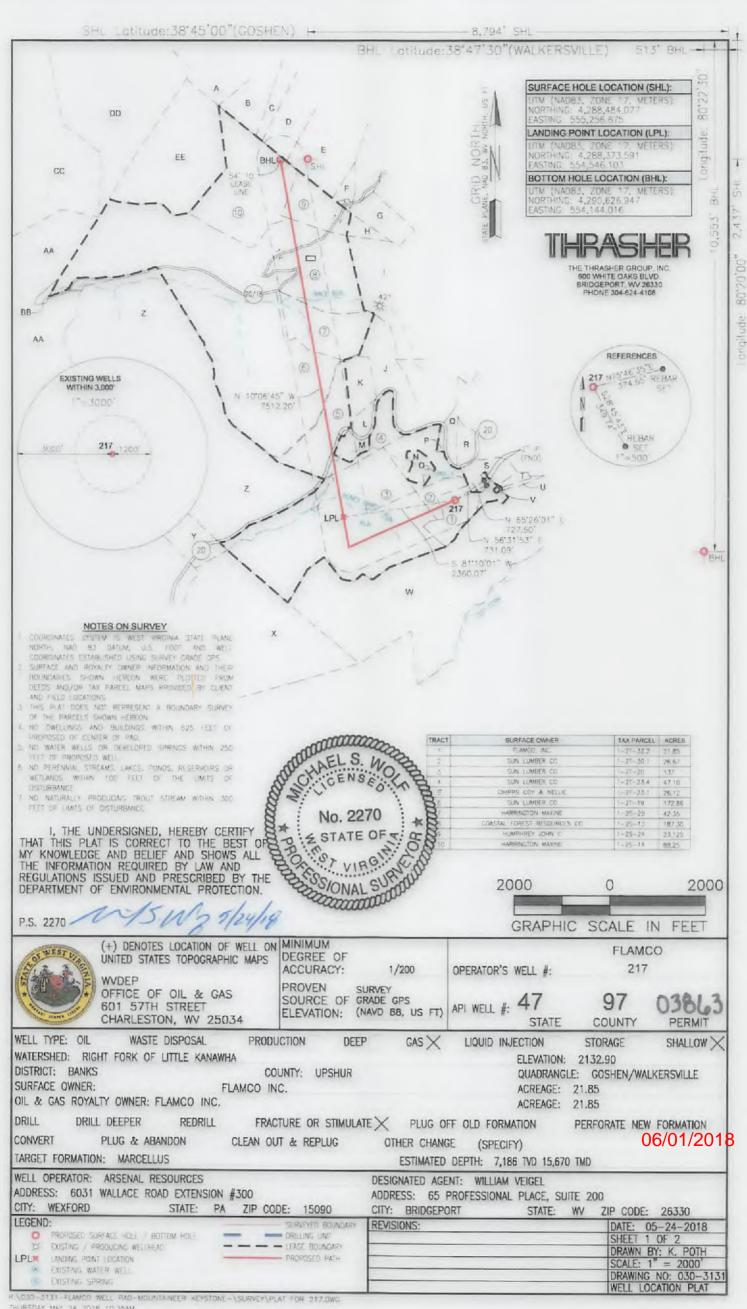
911 Address:

260 RJ Pudder Drive

Rock Cave, WV 26234

Bugaro 1/2mi





TRACT	SURFACE OWNERS "ADJOINERS"	TAX PARCE
Α	JAMES L & MICHAEL D CRIM	1-25-15
В	ANNA GRAY, GEORGE SUY & GEORGE GUY JR DAVIDSON	1-25-19
C	ANNA GRAY & GEORGE GUY DAVIDSON	1-25-20
D	ANNA GRAY, GEORGE GUY & GEORGE GUY UR DAVIDSON	1-25-21
E	ANNA GRAY, GEORGE GUY & GEORGE GUY JR DAVIDSON	1-25-23
F	GEORGE GUY DAVIDSON	1-25-35.1
G	JACK DAVIDSON	1-25-33
Н	JOHN C HUMPHREY	1-25-34
1	ATLANTIC SEABOARD CORP	1-25-27
J	JILL K & RUSSELL E PHILLIPS JR	1-21-24
K	COY & NELUE CHIPPS	1-27-23.3
L	COY & NELLIE CHIPPS	1-21-23.2
M	JEFFREY A ANDERSON; MICHAEL ALLEN ANDERSON	1-21-23
N	ARNIE L & GAYLA S HINKLE	1-21-30
0	LOYCE KAY MASTERS; RAYMOND M MASTERS	1-21-30.2
P	EVELYN HASTINGS	1-21-35
Q	ATLANTIC SEABOARD CORP	1-21-29
R	GARY LEE & MICHELLE T PUDDER	1-21-32.1
S	JEFFREY W SCHOLLCRAFT: DEBRA D SCHOOLCRAFT	1-21-32.4
T	GARY LEE & MICHELLE T PUDDER	1-21-32.3
U	EVELYN HASTINGS ET AL	1-21-31-1
V	ADRIAN PUBLIC SERVICE DISTRICT	1-21-32.5
W	SUN LUMBER CO	1-27-31
X	SUN LUMBER CO	1-21-15
Y	HEARTWOOD FORESTLAND FUND IV LIMITED PARTNERSHIP	1-21-17
Z	HEARTWOOD FORESTLAND FUND IV LIMITED PARTNERSHIP	1-25-12
AA	WILLIAM C LOWTHER	1-15-10
BB	SCOTTIE, HAROLD: CLYDE MCGRAW; MARSHALL HARRISON	1-25-61
CC	HEARTWOOD FORESTLAND FUND IV LIMITED PARTNERSHIP	1-25-09
DD	RUTHBELL LUMBER CO	1-25-08
EE	DAVID A HARRINGTON	1-25-15

06/01/2018

REVISIONS:	DATE: 05-28-2018
	SHEET 2 OF 2
	DRAWN BY: K. POTH
	SCALE: 1" = 2000'
	DRAWING NO: 030-3131
	WELL LOCATION PLAT

WW-6A1
(5/13)

Operator's Well No.	Flamco 217

INFORMATION SUPPLIED UNDER WEST VIRGINIA CODE Chapter 22, Article 6A, Section 5(a)(5) IN LIEU OF FILING LEASE(S) AND OTHER CONTINUING CONTRACT(S)

Under the oath required to make the verification on page 1 of this Notice and Application, I depose and say that I am the person who signed the Notice and Application for the Applicant, and that —

- (1) the tract of land is the same tract described in this Application, partly or wholly depicted in the accompanying plat, and described in the Construction and Reclamation Plan;
- (2) the parties and recordation data (if recorded) for lease(s) or other continuing contract(s) by which the Applicant claims the right to extract, produce or market the oil or gas are as follows:

Lease Name or				
Number	Grantor, Lessor, etc.	Grantee, Lessee, etc.	Royalty	Book/Page
			 -	

See Attached

Acknowledgement of Possible Permitting/Approval In Addition to the Office of Oil and Gas

The permit applicant for the proposed well work addressed in this application hereby acknowledges the possibility of the need for permits and/or approvals from local, state, or federal entities in addition to the DEP.

RECEIVED Office of Oil and Gas, including but not limited to the following:

Office of Oil and Gas

• WV Division of Water and Waste Management

FEB 2 1 2018

- WV Division of Natural Resources WV Division of Highways
- U.S. Army Corps of Engineers
- U.S. Fish and Wildlife Service
- County Floodplain Coordinator

WV Department of Environmental Protection

The applicant further acknowledges that any Office of Oil and Gas permit in no way overrides, replaces, or nullifies the need for other permits/approvals that may be necessary and further affirms that all needed permits/approvals should be acquired from the appropriate authority before the affected activity is initiated.

Well Operator:	Arsenal Resources	11.//	
By:	William Veigel	WWE//	
Its:	Designated Agent		

Page 1 of ____

Attachment to WW-6A1, Flamco 217

Letter Designation/Number Designation on Plat	Grantor, Lessor, Assignor, etc.	Grantee, Lessee, Assignee, etc.	Royalty	Book/Page	Acreage
1, 2, 3 [Lease 00007286]	Enervest Holding, L.P. and CGAS Properties, L.P	Statoil USA Onshore Properties, Inc.	18%	100/281	523
	Statoil USA Onshore Properties, Inc.	Alliance Petroleum Corporation		57/438	
	Alliance Petroleum Corporation	Mar Key, LLC		59/522	
	Enervest Holding, L.P. and CGAS Properties, L.P	Mar Key, LLC		102/416	
2, 3, 4, 5, 6, 7, 8, 9 [Lease 00007284]	Enervest Holding, L.P. and CGAS Properties, L.P	Statoil USA Onshore Properties, Inc.	18%	100/269	719
	Statoil USA Onshore Properties, Inc.	Alliance Petroleum Corporation		57/438	
	Alliance Petroleum Corporation	Mar Key, LLC		59/522	
	Enervest Holding, L.P. and CGAS Properties, L.P	Mar Key, LLC		102/406	
6, 8, 9, 10 [Lease 00007285]	Enervest Holding, L.P. and CGAS Properties, L.P	Statoil USA Onshore Properties, Inc.	18%	100/275	669
	Statoil USA Onshore Properties, Inc.	Alliance Petroleum Corporation		57/438	
	Alliance Petroleum Corporation	Mar Key, LLC		59/522	
	Enervest Holding, L.P. and CGAS Properties, L.P	Mar Key, LLC		102/411	

Office of Oil and Gas
FEB 2 1 2018
WV Department of Environmental Protection

West Virginia Secretary of State — Online Data Services

Business and Licensing

Online Data Services Help

Business Organization Detail

NOTICE: The West Virginia Secretary of State's Office makes every reasonable effort to ensure the accuracy of information. However, we make no representation or warranty as to the correctness or completeness of the information. If information is missing from this page, it is not in the The West Virginia Secretary of State's database.

MAR KEY LLC

Organization Information								
Org Type	Effective Date	Established Date	Filing Date	Charter	Class	Sec Type	Termination Date	Termination Reason
LLC Limited Liability Company	7/11/2011		7/11/2011	Domestic	Profit			

Business Purpose	2111 - Mining, Quarrying, Oil & Gas Extraction - Oil and Gas Extraction - Crude Oil and Natural Gas Extraction	Capital Stock		
Charter County		Control Number	99Q1F	
Charter State	W	Excess Acres		Office of (
At Will Term	Α	Member Managed	MBR	FEB 2 WV Os. as Environmenta
At Will Term Years		Par Value		

Authorized Shares	

Addresses		
Туре	Address	
Designated Office Address	65 PROFESSIONAL PLACE SUITE 200 BRIDGEPORT, WV, 26330	
Mailing Address	6031 WALLACE ROAD EXTENSION SUITE 300 WEXFORD, PA, 15090 USA	
Notice of Process Address	CORPORATION SERVICE COMPANY 209 WEST WASHINGTON STREET CHARLESTON, WV, 25302	
Principal Office Address	6031 WALLACE ROAD EXTENSION SUITE 300 WEXFORD, PA, 15090 USA	
Туре	Address	

Officers		
Туре	Name/Address	
Member	ARSENAL RESOURCES ENERGY LLC 6031 WALLACE ROAD EXTENSION SUITE 300 WEXFORD, PA, 15090	
Organizer	PAUL M HERZING 560 EPSILON DR. PITTSBURGH, PA, 15238 USA	Off. RE
Туре	Name/Address	Office of

Annual Reports	Environment af Fretection
Date filed	
	06/01/2018

Page 3 of 3

Date filed	
5/8/2012	
6/28/2013	
4/28/2014	
6/30/2015	
6/20/2016	
3/30/2017	

For more information, please contact the Secretary of State's Office at 304-558-8000.

Tuesday, November 28, 2017 — 9:44 AM

© 2017 State of West Virginia

Office of Oil and Gas
FEB 2.1 2018

WV Department of Environmental Protection



People Powered. Asset Strong.

February 2, 2018

Mr. James Martin, Chief of Oil and Gas West Virginia Department of Environmental Protection 601 57th Street, SE Charleston, WV 25304

RE: Ownership of Roadways; Flamco 217

Dear Mr. Martin:

In preparation of filing a permit application for the above referenced well, the Title Department of Arsenal Resources has conducted a thorough title examination in order to determine the ownership of the oil and gas underlying all roadways crossed by the proposed well. The findings of the title examination show that some of the roadways crossed by the proposed well are owned in fee by the West Virginia Department of Transportation, Division of Highways and that some are only right of ways. If owned in fee by the West Virginia Department of Transportation, Division of Highways, a lease covering its interest in the roadway or roadways has been properly obtained and provided in the application materials. If a right of way only, the oil and gas underlying such roadway or roadways is owned by the adjoining landowners and is also covered by the leaseholds provided in the application materials.

If you have any questions, concerns or need further information, please do not hesitate to contact me at the address listed below.

Sincerely,

Ryan Brode Title Attorney

Office of Oil and Gas

FEB 2 1 2018

WV Department of Environmental Protection

6031 Wallace Road Ext, Suite 300 Wexford, PA 15090 P: 724-940-1100 F: 800-428-0981 www.arsenairesources.com

STATE OF WEST VIRGINIA DEPARTMENT OF ENVIRONMENTAL PROTECTION, OFFICE OF OIL AND GAS NOTICE CERTIFICATION

Date of Notic	ce Certification: 2/19/18	-		API No. 4'	7_ 097 _	
Date of Notice Certification.			Operator's Well No. Flamco 217			
					Name: Flamco	
Notice has I	been given: ne provisions in West Virginia Code	e § 22-6A, th	e Operator has pro			vith the Notice Forms listed
below for the	tract of land as follows:					
State:	West Virginia		UTM NAD 83	Easting:	555,256.675	
County:	Upshur			Northing:	4,288,484.077	
District:	Banks		Public Road Acc		Route 20	
Quadrangle:	Goshen		Generally used f	farm name:	Flamco, Inc.	
Watershed:	Right Fork of the Little Kanawha					
information r of giving the requirements Virginia Codo of this article	ed the owners of the surface desc equired by subsections (b) and (c), surface owner notice of entry to of subsection (b), section sixteen e § 22-6A-11(b), the applicant shal have been completed by the applic	section sixte survey pursu of this artic I tender proo ant.	en of this article; () ant to subsection le were waived in f of and certify to attached proof to	ii) that the re (a), section writing by the secretary	quirement was ten of this arti the surface ov that the notice	deemed satisfied as a result cle six-a; or (iii) the notice vner; and Pursuant to West
	erator has properly served the requi ECK ALL THAT APPLY	red parties w	ith the following:			OOG OFFICE USE ONLY
□ 1. NO	TICE OF SEISMIC ACTIVITY of		TICE NOT REQUI			☐ RECEIVED/ NOT REQUIRED
■ 2. NO	TICE OF ENTRY FOR PLAT SUF	RVEY or	NO PLAT SURV	EY WAS C	ONDUCTED	RECEIVED
☐ 3. NO	TICE OF INTENT TO DRILL 0	NOTICE	TICE NOT REQUI OF ENTRY FOR ONDUCTED or			☐ RECEIVED/ NOT REQUIRED
			ITTEN WAIVER LEASE ATTACH		CE OWNER	
■ 4. NO	TICE OF PLANNED OPERATION	N				RECEIVED
■ 5. PUI	BLIC NOTICE				7 11	RECEIVED
■ 6, NO	TICE OF APPLICATION					RECEIVED

Required Attachments:

The Operator shall attach to this Notice Certification Form all Notice Forms and Certifications of Notice that have been provided to the required parties and/or any associated written waivers. For the Public Notice, the operator shall attach a copy of the Class II Legal Advertisement with publication date verification or the associated Affidavit of Publication. The attached Notice Forms and Certifications of Notice shall serve as proof that the required parties have been noticed as required under West Virginia Code § 22-6A. Pursuant to West Virginia Code § 22-6A-11(b), the Certification of Notice to the person may be made by affidavit of personal Service Gas the return receipt card or other postal receipt for certified mailing.

FEB 21 2018

WW-6AC (1/12)

By:

Certification of Notice is hereby given:

THEREFORE, I William Veigel , have read and understand the notice requirements within West Virginia Code § 22-6A. I certify that as required under West Virginia Code § 22-6A, I have served the attached copies of the Notice Forms, identified above, to the required parties through personal service, by registered mail or by any method of delivery that requires a receipt or signature confirmation. I certify under penalty of law that I have personally examined and am familiar with the information submitted in this Notice Certification and all attachments, and that based on my inquiry of those individuals immediately responsible for obtaining the information, I believe that the information is true, accurate and complete. I am aware that there are significant penalties for submitting false information, including the possibility of the and imprisonment.

Well Operator: Arsenal Resources

William Veigel

Its: Designated Agent

Telephone: 724-940-1224

Address: 6031 Wallace Road Extension, Suite 300

Wexford, PA 15090

Facsimile: 304-848-9134

Email: cflanagan@arsenalresources.com

OFFICIAL SEAL
NOTARY SINCHARY PUBLIC
STATE OF WEST VIRGINIA
CAROLINDA FLANAGAN
PO Box 603
Lumberport WV 26366
My Commission Expires September 15, 2021

Subscribed and sworn before me this 19Th day of FEB, 2018

Notary Public

My Commission Expires

Oil and Gas Privacy Notice:

The Office of Oil and Gas processes your personal information, such as name, address and telephone number, as part of our regulatory duties. Your personal information may be disclosed to other State agencies or third parties in the normal course of business or as needed to comply with statutory or regulatory requirements, including Freedom of Information Act requests. Our office will appropriately secure your personal information. If you have any questions about our use or your personal information, please contact DEP's Chief Privacy Officer at deprivacyofficer@wv.gov.

Office of Own to Gas

FEB 2 1 2018

W Deplate Franciscon

API NO. 47- 097 OPERATOR WELL NO. Flamco 217
Well Pad Name: Flamco

STATE OF WEST VIRGINIA DEPARTMENT OF ENVIRONMENTAL PROTECTION, OFFICE OF OIL AND GAS NOTICE OF APPLICATION

Notice Time Requirement: notice shall be provided no later than	the filing date of permit application.	
Date of Notice: 2/19/18 Date Permit Application Filed: 2/19	9/18	
PERMIT FOR ANY CERTIFICATE OF APPROVED WELL WORK CONSTRUCTION OF AN	OVAL FOR THE N IMPOUNDMENT OR PIT	
Delivery method pursuant to West Virginia Code § 22-6A-10(b	b)	
	D OF DELIVERY THAT REQUIRES A T OR SIGNATURE CONFIRMATION	
certificate of approval for the construction of an impoundment or pit a registered mail or by any method of delivery that requires a receipt or sediment control plan required by section seven of this article, and the the surface of the tract on which the well is or is proposed to be locate oil and gas leasehold being developed by the proposed well work, if the described in the crosion and sediment control plan submitted pursuant operator or lessee, in the event the tract of land on which the well proposed well work, if the surface tract is to be used for the placement, construct impoundment or pit as described in section nine of this article; (5) Any have a water well, spring or water supply source located within one the provide water for consumption by humans or domestic animals; and (6 proposed well work activity is to take place. (c)(1) If more than three to subsection (b) of this section hold interests in the lands, the applicant records of the sheriff required to be maintained pursuant to section eight provision of this article to the contrary, notice to a lien holder is not not code R. § 35-8-5.7.a requires, in part, that the operator shall also provide water purveyor or surface owner subject to notice and water testing as	signature confirmation, copies of the application, the well plat to each of the following persons: (1) The ed; (2) The owners of record of the surface tract or to the surface tract is to be used for roads or other land at to subsection (c), section seven of this article; (3) The posed to be drilled is located [sic] is known to be unto overlying the oil and gas leasehold being developed tion, enlargement, alteration, repair, removal or abates surface owner or water purveyor who is known to thousand five hundred feet of the center of the well particles of the operator of any natural gas storage field with tenants in common or other co-owners of interests do may serve the documents required upon the person of ght, article one, chapter eleven-a of this code. (2) No otice to a landowner, unless the lien holder is the land wide the Well Site Safety Plan ("WSSP") to the surface provided in section 15 of this rule.	e erosion and owners of record of racts overlying the disturbance as The coal owner, derlain by one or ed by the proposed undonment of any the applicant to ad which is used to in which the escribed in described in the otwithstanding any indowner. W. Va.
	Z COAL OWNER OR LESSEE Name: Blaze Minerals, LLC	1
	Address: 520 Folly Road, Suite P285	
Buckhannon, WV 26201	Charleston, SC 29412	
Name:	Z COAL OPERATOR	
	Name: Blaze Minerals, LLC	/
	Address: 520 Folly Road, Suite P285	
SURFACE OWNER(s) (Road and/or Other Disturbance)	Charleston, SC 29412	
Name: See Attached	SURFACE OWNER OF WATER WELL	
Address:	AND/OR WATER PURVEYOR(s) Name: See Attached	
Name:	Address:	
Address:		C a la company
	OPERATOR OF ANY NATURAL GAS STOR	AGE FIELD
	Name:	
	Address:	BECTURE
Address:		Office of San A Bas
3	*Please attach additional forms if necessary	FEB 2 1 2018
		Environmental Prospora

APINO. 47-097 7 0 9 7 0 3 8 6 3

OPERATOR WELL NO. Flamco 217

Well Pad Name: Flamco

Notice is hereby given:

Pursuant to West Virginia Code § 22-6A-10(b), notice is hereby given that the undersigned well operator has applied for a permit for well work or for a certificate of approval for the construction of an impoundment or pit.

This Notice Shall Include:

Pursuant to W. Va. Code § 22-6A-10(b), this notice shall include: (1) copies of the application; (2) the crosion and sediment control plan required by section seven of this article; and (3) the well plat.

Pursuant to W. Va. Code § 22-6A-10(f), this notice shall include: (1) a statement of the time limits for filing written comments; (2) who may file written comments; (3) the name and address of the secretary for the purpose of filing the comments and obtaining additional information; and (4) a statement that the persons may request, at the time of submitting written comments, notice of the permit decision and a list of persons qualified to test water.

Pursuant to W. Va. Code R. § 35-8-5.7.a, the operator shall provide the Well Site Safety Plan to the surface owner and any water purveyor or surface owner subject to notice and water testing as provided in section 15 of this rule.

Pursuant to W. Va. Code R. § 35-8-15.2.c, this notice shall: (1) contain a statement of the surface owner's and water purveyor's right to request sampling and analysis; (2) advise the surface owner and water purveyor of the rebuttable presumption for contamination or deprivation of a fresh water source or supply; advise the surface owner and water purveyor that refusal to allow the operator to conduct a pre-drilling water well test constitutes a method to rebut the presumption of liability; (3) advise the surface owner and water purveyor of his or her independent right to sample and analyze any water supply at his or her own expense; advise the surface owner and water purveyor whether or not the operator will utilize an independent laboratory to analyze any sample; and (4) advise the surface owner and or water purveyor that he or she can obtain from the Chief a list of water testing laboratories in the subject area capable of and qualified to test water supplies in accordance with standard acceptable methods.

Additional information related to horizontal drilling may be obtained from the Secretary, at the WV Department of Environmental Protection headquarters, located at 601 57th Street, SE, Charleston, WV 25304 (304-926-0450) or by visiting www.dep.wv.gov/oil-and-gas/pages/default.aspx.

Well Location Restrictions

Pursuant to W. Va. Code § 22-6A-12, Wells may not be drilled within two hundred fifty feet measured horizontally from any existing water well or developed spring used for human or domestic animal consumption. The center of well pads may not be located within six hundred twenty-five feet of an occupied dwelling structure, or a building two thousand five hundred square feet or larger used to house or shelter dairy cattle or poultry husbandry. This limitation is applicable to those wells, developed springs, dwellings or agricultural buildings that existed on the date a notice to the surface owner of planned entry for surveying or staking as provided in section ten of this article or a notice of intent to drill a horizontal well as provided in subsection (b), section sixteen of this article was provided, whichever occurs first, and to any dwelling under construction prior to that date. This limitation may be waived by written consent of the surface owner transmitted to the department and recorded in the real property records maintained by the clerk of the county commission for the county in which such property is located. Furthermore, the well operator may be granted a variance by the secretary from these distance restrictions upon submission of a plan which identifies the sufficient measures, facilities or practices to be employed during well site construction, drilling and operations. The variance, if granted, shall include terms and conditions the department requires to ensure the safety and protection of affected persons and property. The terms and conditions may include insurance, bonding and indemnification, as well as technical requirements. (b) No well pad may be prepared or well drilled within one hundred feet measured horizontally from any perennial stream, natural or artificial lake, pond or reservoir, or a wetland, or within three hundred feet of a naturally reproducing trout stream. No well pad may be located within one thousand feet of a surface or ground water intake of a public water supply. The distance from the public water supply as identified by the department shall be measured as follows: (1) For a surface water intake on a lake or reservoir, the distance shall be measured from the boundary of the lake or reservoir. (2) For a surface water intake on a flowing stream, the distance shall be measured from a semicircular radius extending upstream of the surface water intake. (3) For a groundwater source, the distance shall be measured from the wellhead or spring. The department may, in its discretion, waive these distance restrictions upon submission of a plan identifying sufficient measures, facilities or practices to be employed during well site construction, drilling and operations to protect the waters of the state. A waiver, if granted, shall impose any permit conditions as the secretary considers necessary. (c) Notwithstanding the foregoing provisions of this section, nothing contained in this section prevents an operator from conducting the activities permitted or authorized by a Clean Water Act Section 404 permit or other approval from the United States Army Corps of Engineers within any waters of the state or within the restricted areas referenced in this section, (d) The well location restrictions set forth in this section shall not apply to any well on a multiple well pad if at least one of the wells was permitted prior to the effective date of this article. (e) The secretary shall, by December 31, 2012, report to the Legislature on the noise, light, dust and volatile organic compounds generated by the drilling of horizontal wells as they relate to the well location restrictions regarding occupied dwelling structures pursuant to this section. Upon a finding, if any, by the secretary that as the well location restrictions regarding occupied dwelling structures are inadequate or otherwise require alteration to address the items

API NO. 47- 097 OPERATOR WELL NO. Flamco 217
Well Pad Name: Flamco

examined in the study required by this subsection, the secretary shall have the authority to propose for promulgation legislative rules establishing guidelines and procedures regarding reasonable levels of noise, light, dust and volatile organic compounds relating to drilling horizontal wells, including reasonable means of mitigating such factors, if necessary.

Water Well Testing:

Pursuant to West Virginia Code § 22-6A-10(d), notification shall be made, with respect to surface landowners identified in subsection (b) or water purveyors identified in subdivision (5), subsection (b) of this section, of the opportunity for testing their water well. The operator shall provide an analysis to such surface landowner or water purveyor at their request.

Water Testing Laboratories:

Pursuant to West Virginia Code § 22-6A-10(i), persons entitled to notice pursuant to subsection (b) of this section may contact the department to ascertain the names and locations of water testing laboratories in the subject area capable and qualified to test water supplies in accordance with standard accepted methods. In compiling that list of names the department shall consult with the state Bureau for Public Health and local health departments. A surface owner and water purveyor has an independent right to sample and analyze any water supply at his or her own expense. The laboratory utilized by the operator shall be approved by the agency as being certified and capable of performing sample analyses in accordance with this section.

Rebuttable Presumption for Contamination or Deprivation of a Fresh Water Source or Supply:

W. Va. Code § 22-6A-18 requires that (b) unless rebutted by one of the defenses established in subsection (c) of this section, in any action for contamination or deprivation of a fresh water source or supply within one thousand five hundred feet of the center of the well pad for horizontal well, there is a rebuttable presumption that the drilling and the oil or gas well or either was the proximate cause of the contamination or deprivation of the fresh water source or supply. (c) In order to rebut the presumption of liability established in subsection (b) of this section, the operator must prove by a preponderance of the evidence one of the following defenses: (1) The pollution existed prior to the drilling or alteration activity as determined by a predrilling or prealteration water well test. (2) The landowner or water purveyor refused to allow the operator access to the property to conduct a predrilling or prealteration water well test. (3) The water supply is not within one thousand five hundred feet of the well. (4) The pollution occurred more than six months after completion of drilling or alteration activities. (5) The pollution occurred as the result of some cause other than the drilling or alteration activity. (d) Any operator electing to preserve its defenses under subdivision (1), subsection (c) of this section shall retain the services of an independent certified laboratory to conduct the predrilling or prealteration water well test. A copy of the results of the test shall be submitted to the department and the surface owner or water purveyor in a manner prescribed by the secretary. (e) Any operator shall replace the water supply of an owner of interest in real property who obtains all or part of that owner's supply of water for domestic, agricultural, industrial or other legitimate use from an underground or surface source with a comparable water supply where the secretary determines that the water supply has been affected by contamination, diminution or interruption proximately caused by the oil or gas operation, unless waived in writing by that owner. (f) The secretary may order the operator conducting the oil or gas operation to: (1) Provide an emergency drinking water supply within twenty-four hours; (2) Provide temporary water supply within seventy-two hours; (3) Within thirty days begin activities to establish a permanent water supply or submit a proposal to the secretary outlining the measures and timetables to be used in establishing a permanent supply. The total time in providing a permanent water supply may not exceed two years. If the operator demonstrates that providing a permanent replacement water supply cannot be completed within two years, the secretary may extend the time frame on case-by-case basis; and (4) Pay all reasonable costs incurred by the real property owner in securing a water supply. (g) A person as described in subsection (b) of this section aggrieved under the provisions of subsections (b), (e) or (f) of this section may seek relief in court... (i) Notwithstanding the denial of the operator of responsibility for the damage to the real property owner's water supply or the status of any appeal on determination of liability for the damage to the real property owner's water supply, the operator may not discontinue providing the required water service until authorized to do so by the secretary or a court of competent jurisdiction.

Written Comment:

Pursuant to West Virginia Code § 22-6A-11(a), all persons described in subsection (b), section ten of this article may file written comments with the secretary as to the location or construction of the applicant's proposed well work within thirty days after the application is filed with the secretary. All persons described in West Virginia Code § 22-6A-10(b) may file written comments as to the location or construction of the applicant's proposed well work to the Secretary at:

Chief, Office of Oil and Gas

Chief, Office of Oil and Gas
Department of Environmental Protection
601 57th St. SE
Charleston, WV 25304
(304) 926-0450

FEB 21 2018

WV Department of the protection

(304) 926-0450

Wy Department of Wy Department of Environmental Protection Such persons may request, at the time of submitting written comments, notice of the permit decision and a list of persons qualified to test water. NOTE: YOU ARE NOT REQUIRED TO FILE ANY COMMENT.

API NO. 47-697 0 9 7 0 3 8 6 3
OPERATOR WELL NO. Flamco 217
Well Pad Name: Flamco

Time Limits and Methods for Filing Comments.

The law requires these materials to be served on or before the date the operator files its Application. You have THIRTY (30) DAYS after the filing date to file your comments. Comments must be filed in person or received in the mail by the Chief's office by the time stated above. You may call the Chief's office to be sure of the date. Check with your postmaster to ensure adequate delivery time or to arrange special expedited handling. If you have been contacted by the well operator and you have signed a "voluntary statement of no objection" to the planned work described in these materials, then the permit may be issued at any time.

Pursuant to West Virginia Code § 22-6A-11(c)(2), Any objections of the affected coal operators and coal seam owners and lessees shall be addressed through the processes and procedures that exist under sections fifteen, seventeen and forty, article six of this chapter, as applicable and as incorporated into this article by section five of this article. The written comments filed by the parties entitled to notice under subdivisions (1), (2), (4), (5) and (6), subsection (b), section ten of this article shall be considered by the secretary in the permit issuance process, but the parties are not entitled to participate in the processes and proceedings that exist under sections fifteen, seventeen or forty, article six of this chapter, as applicable and as incorporated into this article by section five of this article.

Comment Requirements

Your comments must be in writing and include your name, address and telephone number, the well operator's name and well number and the approximate location of the proposed well site including district and county from the application. You may add other documents, such as sketches, maps or photographs to support your comments.

Disclaimer: All comments received will be placed on our web site http://www.dep.wv.gov/oil-and-gas/Horizontal-Permits/Pages/default.aspx and the applicant will automatically be forwarded an email notice that such comments have been submitted. The applicant will be expected to provide a response to comments submitted by any surface owner, water purveyor or natural gas storage operator noticed within the application.

Permit Denial or Condition

The Chief has the power to deny or condition a well work permit. Pursuant to West Virginia Code § 22-6A-8(d), the permit may not be issued or be conditioned, including conditions with respect to the location of the well and access roads prior to issuance if the director determines that:

- (1) The proposed well work will constitute a hazard to the safety of persons;
- (2) The plan for soil erosion and sediment control is not adequate or effective;
- (3) Damage would occur to publicly owned lands or resources; or
- (4) The proposed well work fails to protect fresh water sources or supplies.

A permit may also be denied under West Virginia Code § 22-6A-7(k), the secretary shall deny the issuance of a permit if the secretary determines that the applicant has committed a substantial violation of a previously issued permit for a horizontal well, including the applicable erosion and sediment control plan associated with the previously issued permit, or a substantial violation of one or more of the rules promulgated under this article, and in each instance has failed to abate or seek review of the violation within the time prescribed by the secretary pursuant to the provisions of subdivisions (1) and (2), subsection (a), section five of this article and the rules promulgated hereunder, which time may not be unreasonable.

Pursuant to West Virginia Code § 22-6A-10(g), any person entitled to submit written comments to the secretary pursuant to subsection (a), section eleven of this article, shall also be entitled to receive from the secretary a copy of the permit as issued or a copy of the order modifying or denying the permit if the person requests receipt of them as a part of the written comments submitted concerning the permit application. Such persons may request, at the time of submitting written comments, notice of the permit decision and a list of persons qualified to test water.



API NO. 47-09, 7 0 9 7 0 3 8 6 3

OPERATOR WELL NO. Flamco 217

day of FEB.

Well Pad Name: Flamco

Notice is hereby given by:

Well Operator: Arsenal Resources

Telephone: 724-940-1224

Email: cflanagan@arsenalresources.com

Address: 6031 Wallace Road Extension 300

Wexford, PA 15090

Facsimile: 304-848-9134

Oil and Gas Privacy Notice:

The Office of Oil and Gas processes your personal information, such as name, address and telephone number, as part of our regulatory duties. Your personal information may be disclosed to other State agencies or third parties in the normal course of business or as needed to comply with statutory or regulatory requirements, including Freedom of Information Act requests. Our office will appropriately secure your personal information. If you have any questions about our use or your personal information, please contact DEP's Chief Privacy Officer at deprivacyofficer@wv.gov.

OFFICIAL SEAL NOTARY PUBLIC STATE OF WEST VIRGINIA CAROLINDA FLANAGAN PO BOX 603

Lumberport WV 26396 My Commission Explres September 15, 2021 Subscribed and sworn before me this 19Th

Notary Public

My Commission Expires

Office of Oil and Gas
FEB 21 2018

WV Department of Environmental Protection

Arsenal Resources Flamco Pad WW-6A Notice of Application (Attachment)

Surface Owner(s) (Road and/or Other Disturbance):

Flamco Inc.
P.O. Box 2227

Buckhannon, WV 26201

Jeffrey & Debra Schoolcraft / 21629 Route 20 South Road Kanawha Head, WV 26228

Evelyn Hastings 1 Lafay Way Greer, SC 29650

Gary Lee & Michele T Pudder 21626 Route 20 South Road Kanawha Head, WV 26228

Surface Owner of Water Well and/or Water Purveyor(s):

Flamco Inc. P.O. Box 2227 Buckhannon, WV 26201

Jeffrey & Debra Schoolcraft 21629 Route 20 South Road Kanawha Head, WV 26228

Evelyn Hastings 1 Lafay Way Greer, SC 29650

office of Oil and Gas
FEB 21 2018

WV Department of Environmental Protection

06/01/2018

Gary Lee & Michele T Pudder 21626 Route 20 South Road Kanawha Head, WV 26228

Arnie L. & Gayla S. Hinkle 22011 Route 20 South Road / Kanawha Head, WV 26228

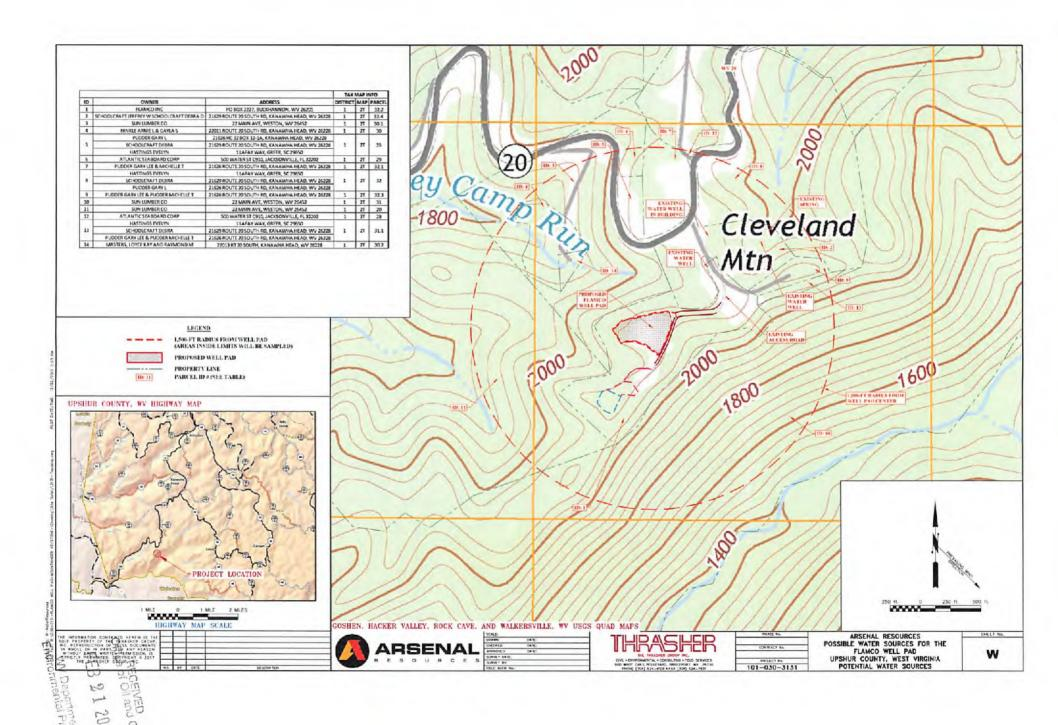
Atlantic Seaboard Corp 500 Water Street C910 Jacksonville, FL 32202

Raymond Master 22013 Route 20 South Road Kanawha Head, WV 26228

Sun Lumber Company 22 Main Avenue Weston, WV 26452

office of Oil and Gas
FEB 21 2018

WV Department of Environmental Protection
06/01/2018



WW-6A3 (1/12)

Operator Well No. Flamco 217

STATE OF WEST VIRGINIA DEPARTMENT OF ENVIRONMENTAL PROTECTION, OFFICE OF OIL AND GAS NOTICE OF ENTRY FOR PLAT SURVEY

	equirement: Notice shall be prov	ed at least SEVEN (7) days but no more than FORTY-FIVE (45) days prior to
entry Date of Notice:	10/19/16 Date of Pla	ed Entry: 10/26/16
Delivery metho	d pursuant to West Virginia C	e § 22-6A-10a
☐ PERSONA		■ METHOD OF DELIVERY THAT REQUIRES A
SERVICE	MAIL	RECEIPT OR SIGNATURE CONFIRMATION
on to the surface but no more that beneath such tra owner of minera and Sediment Co Secretary, which	e tract to conduct any plat survey in forty-five days prior to such en ct that has filed a declaration pur ils underlying such tract in the co- ontrol Manual and the statutes an in statement shall include contact ce owner to obtain copies from the	or to filing a permit application, the operator shall provide notice of planned entry equired pursuant to this article. Such notice shall be provided at least seven days to: (1) The surface owner of such tract; (2) to any owner or lessee of coal seams ant to section thirty-six, article six, chapter twenty-two of this code; and (3) any ty tax records. The notice shall include a statement that copies of the state Erosion rules related to oil and gas exploration and production may be obtained from the formation, including the address for a web page on the Secretary's web site, to secretary.
■ SURFACE		■ COAL OWNER OR LESSEE
Name: Flamco, Inc.	V	Name: Blaze Minerals, LLC
Address: P.O. Bo		Address: 520 Folty Road, Suite P285
Buckhannon, WV 26201		Charleston, WV 25301
Name:		April 1 and
Address:		■ MINERAL OWNER(s)
		Name: EnerVest Appalachia / EnerVest East LP
		Address: 300 Capital Street, Suite 700
Address:		Charleston, WV 25301
		*please attach additional forms if necessary
a plat survey on State:w		Approx. Latitude & Longitude: Public Road Access: 38.743000, -80.36400 Route 20
20.78.30.39.40	anks	Watershed: Right Fork of the Little Kanawha
Quadrangle: G	oshen	Generally used farm name: Flamco, Inc.
may be obtained Charleston, WV	from the Secretary, at the WV I 25304 (304-926-0450). Copies the Secretary by visiting	

Oil and Gas Privacy Notice:

The Office of Oil and Gas processes your personal information, such as name, address and telephone number, as part of our regulatory duties. Your personal information may be disclosed to other State agencies or third parties in the normal course of business or as needed to comply with statutory or regulatory requirements, including Freedom of Information Act requests. Our office will appropriately secure your personal information. If you have any questions about our use or your personal information, please contact DEP's Chief Privacy Officer at deepprivacyofficer@wv.gov.

WW-6A5 (1/12) Operator Well No. Flamco 217

STATE OF WEST VIRGINIA DEPARTMENT OF ENVIRONMENTAL PROTECTION, OFFICE OF OIL AND GAS NOTICE OF PLANNED OPERATION

	Requirement: notice shall be prove:		o later than the filing pplication Filed:		application.
Delivery met	hod pursuant to West Virginia C	ode § :	22-6A-16(c)		
■ CERTIF	FIED MAIL		HAND		
	N RECEIPT REQUESTED	_	DELIVERY		
return receipt the planned of required to be drilling of a hadamages to the (d) The notice of notice.	requested or hand delivery, give the peration. The notice required by provided by subsection (b), section for izontal well; and (3) A propose a surface affected by oil and gas of a required by this section shall be	this so this so n ten o ed surfa peration given t	ace owner whose land absection shall include f this article to a surface use and compens as to the extent the date to the surface owner a	will be used for de: (1) A copy ace owner whose ation agreement mages are com	cation, an operator shall, by certified mail or the drilling of a horizontal well notice of of this code section; (2) The information se land will be used in conjunction with the at containing an offer of compensation for pensable under article six-b of this chapter, sted in the records of the sheriff at the time
	by provided to the SURFACE C is listed in the records of the sheriff				
Name: Flamco, I			Name:		
Address: P.O. I		3	Address	:	
Buckhannon, WV	26201				
State: County:	the surface owner's land for the pu West Virginia Upshur	rpose o	UTM NAD 8	3 Easting: Northing:	act of land as follows: 555,256.675 4,288,484.077
District:	Banks		Public Road		Route 20
Quadrangle:	Goshen		Generally use	d farm name:	Flamco, Inc.
Watershed:	Right Fork of the Little Kanawha		_		
to be provide horizontal we surface affect information re	Test Virginia Code § 22-6A-16(c), d by W. Va. Code § 22-6A-10(b) ll; and (3) A proposed surface use ed by oil and gas operations to the elated to horizontal drilling may be located at 601 57th Street, SE,	to a : and co e exter be obta	surface owner whose impensation agreement the damages are co- lined from the Secret	land will be unt containing arompensable und ary, at the WV	code section; (2) The information required used in conjunction with the drilling of a noffer of compensation for damages to the der article six-b of this chapter. Additional Department of Environmental Protection or by visiting www.dep.wv.gov/oil-and-protection
Well Operator	: Arsenal Resources		Address:	6031 Wallace Road	Extension, Suite 300
Telephone:	724-940-1224			Wexford, PA 15090	
Email:	cflanagan@arsenalresources.com		Facsimile:	304-848-9134	
	Privacy Notice:				telephone number, as part of our regulatory

The Office of Oil and Gas processes your personal information, such as name, address and telephone number, as part of our regulatory duties. Your personal information may be disclosed to other State agencies or third parties in the normal course of business or as needed to comply with statutory or regulatory requirements, including Freedom of Information Act requests. Our office will appropriately secure your personal information. If you have any questions about our use or your personal information, please contact DEP's Chief Privacy Officer at deprivacyofficer@wv.gov.

office of Oil and Gas
FEB 2.1 2018

WV Department of Environmental Projection 06/01/2018



WEST VIRGINIA DEPARTMENT OF TRANSPORTATION

Division of Highways

1900 Kanawha Boulevard East • Building Five • Room 110 Charleston, West Virginia 25305-0430 • (304) 558-3505

Revised February 20, 2018

Thomas J. Smith, P. E. Secretary of Transportation/ Commissioner of Highways

Jill M. Newman Deputy Commissioner

James A. Martin, Chief Office of Oil and Gas Department of Environmental Protection 601 57th Street, SE Charleston, WV 25304

Subject: DOH Permit for the Flamco Pad, Upshur County Flamco 217H

Dear Mr. Martin,

The West Virginia Division of Highways has transferred Permit #07-2016-0546 for the subject site to ARSENAL Resources for access to the State Road for the well site located off of WV-20 F in Upshur County.

The operator has signed a DISTRICT WIDE OIL AND GAS ROAD MAINTENANCE BONDING AGREEMENT for DOH District 4 and provided the required Bond. This operator is currently in compliance with the DOH OIL AND GAS POLICY dated January 3, 2012.

Very Truly Yours,

Gary K. Clayton

Regional Maintenance Engineer

Dany L. Clayton

Central Office Oil &Gas Coordinator

Cc: Kelly Davis

ARSENAL Resources

CH, OM, D-7

File

RECEIVED Office of Gil and Gas

FEB 2 1 2018

WV Department of Environmental Protestion

06/01/2018

Flamco #217						
FRACTURING ADDITIVES						
PURPOSE TRADE NAME CAS #						
Additive #1:	Friction Reducer	WFRA-405	Proprietary			
Additive #2:	Scale Inhibitor	SI-1000	7440-21-3			
Additive #3:	Biocide	BIOCLEAR 2000	25314-61-8			
Additive #4:	Gelling Agent	LGC-15	9000-30-0			
Additive #5:	Corrosion Inhibitor	AI-300	111-76-2			
Additive #6:	Gel Breaker	AP-One	7727-54-0			
Additive #7:	Acid	HCI - 7.5%	7647-01-0			

RECEIVED Office of Oil and Gas

FEB 21 2018



ARSENAL RESOURCES

AS-BUILT PLANS FOR THE

FLAMCO WELL PAD

BANKS DISTRICT, UPSHUR COUNTY, WV **JUNE 2017**



APPROXIMATELY & 0 mi ON WV 20.

2 TURN LEFT ONTO EXISTING ACCESS ROAD.

AS-BUILT SITE COORDINATES

Contribute Little Well Fed Contribut Access Road Reginating Table Ped Control WWID-6 Lettitude N.3.8,743,700* N.3.8,745,730* N.3.8,745,745* N 38.745738* W 80.362551* 636127.5121. N 80, 165061* 63483 £.120 ft WVE3-S Longitude WVE3-S Northing WVE3-S Easting USM 58-17 Northing 2140965,732 (2110307.701 h

FROM THE INTERSECTION OF WV 4 AND WV 20 TRAVE. SQUITE

DISTU	RBANCE SI	MMA
Property Dwoer	WellPad	Total Die

Existing API Number 47-097-03862

Affroy W. School proft (1 27 32)

Coordinate Label	Well Number 211
WV83-51 atitude	N 38.743345"
WV83-5 Longitude	W 80.354032*
WV83-5 Northing	E35453.090 ft
WV83-5 Easting	214989 L415 ft
TM 83-17 Northing	4288487.850 m

CONTACT INFORMATION

R DRADBES OCAR PERCENT, WASTERNAMEN

COOL CARRES

SURFACE HOLE COORDINATES.

Coordinate Label	Well Number 211		
WV83-S1atitude	N 38.743345"		
WV83-5 Longitude	W 80354032*		
WV83-5 Northing	635453,090 ft		
WV83-5 Earting	214989 L415 H		
UTM 83-17 Northing	4288487.850 m		
OTM 83.17 Fasting	- 4 Sr e2 r2 23		



AS-BUILT WILL PAD SECTIONS AS-BUILT TANK PAD PLAN AS-BUILT TAKE PART PROPER IS ASSBUILT TANK PAD SHUTTONS

WYDEP OOG

ACCEPTED AS-BUILT 10 / 12 / 2017

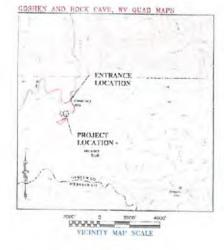
I hoseby certify that I am a licensed engineer in the State of West Vicense This As-Built certifies, to the best of my knowledge, information and belief; the Well Pad and Tank Pad constructed by Huffman Construction, in Under County, WV on behalf of Arsenal Resources, has been constructed in general mance to the plans and specifications and, in my professional opinion, is in compliance with applicable laws, civiles, and ordinances.



133	APPROVED FOR PERMITS	DATE:	01/25/17	BY:	RBM
113	APPROVED FOR BID	DATE:	05/08/17	BY:	RBM
	APPROVED FOR CONSTRUCTION	DATE:	05/15/17	BY:	RBM

HE THERASHER CRALE INC

600 WHITE DAKS BOULEVARD - HR DCEPORT, WV 26330 PHONE (304) 524-4108 - FAX (304) 524-7831



ENTRANCE LOCATION

PROJECT

HIGHWAY MAP SCALE

WIE O

UPSHUR COUNTY, WY HIGHWAY MAP

ONE CALL UTILITY SYSTEM CONTACT INFO

OTH GRACTOR SHALL NOTIFY THE ONE CALL SYSTEM OF THE SHALL SHALL NOTIFY THE ONE CALL SYSTEM OF THE SHALL SHAL

INE ORDERWATER CONTAINED REGIN IS THE BOLF PEDFERTY OF THE THANKER EMBER, WC. REPROCEEDINGS SIZES DOCUMEN'S IN NUMBER OF IT WAS, ON NAMED WITHOUT PROBLEMS THE PERSONNEL IN SIZES. PRODUCTION OF SIZES.

CONTROLLED IN 2021 OF THE PERSONNEL CONTROLLED IN 2021 OF THE THANKER EDGE, IC.

WEST VIRGINIA

PROJECT LOCATION

Disturbance (Ac.)

