

west virginia department of environmental protection

Office of Oil and Gas 601 57th Street, S.E. Charleston, WV 25304 (304) 926-0450 fax: (304) 926-0452

Austin Caperton, Cabinet Secretary www.dep.wv.gov

Tuesday, November 13, 2018 WELL WORK PLUGGING PERMIT Vertical Plugging

CONSOLIDATION COAL COMPANY 1 BRIDGE STREET

MONONGAH, WV 265540000

Re: Permit approval for 7215 47-103-01066-00-00

This well work permit is evidence of permission granted to perform the specified well work at the location described on the attached pages and located on the attached plat, subject to the provisions of Chapter 22 of the West Virginia Code of 1931, as amended, and all rules and regulations promulgated thereunder, and to any additional specific conditions and provisions outlined in the pages attached hereto. Notification shall be given by the operator to the Oil and Gas Inspector at least 24 hours prior to the construction of roads, locations, and/or pits for any permitted work. In addition, the well operator shall notify the same inspector 24 hours before any actual well work is commenced and prior to running and cementing casing. Spills or emergency discharges must be promptly reported by the operator to 1-800-642-3074 and to the Oil and Gas Inspector.

Upon completion of the plugging well work, the above named operator will reclaim the site according to the provisions of WV Code 22-6-30. Please be advised that form WR-38, Affidavit of Plugging and Filling Well, is to be submitted to this office within 90 days of completion of permitted well work, as should form WR-34 Discharge Monitoring Report within 30 days of discharge of pits, if applicable. Failure to abide by all statutory and regulatory provisions governing all duties and operations hereunder may result in suspension or revocation of this permit and, in addition, may result in civil and/or criminal penalties being imposed upon the operators.

Per 35 CSR 4-5.2.g this permit will expire in two (2) years from the issue date unless permitted well work is commenced. If there are any questions, please feel free to contact me at (304) 926-0450.

James A. Martin

Chief hoffert.

Operator's Well Number: 7215 Farm Name: PETERSON, B. W. U.S. WELL NUMBER: 47-103-01066-00-00 Vertical Plugging Date Issued: 11/13/2018

Promoting a healthy environment.

PERMIT CONDITIONS

47-103-01066P 11/16/2018

West Virginia Code §22-6-11 allows the Office of Oil and Gas to place specific conditions upon this permit. Permit conditions have the same effect as law. Failure to adhere to the specified permit conditions may result in enforcement action.

CONDITIONS

- 1. All pits must be lined with a minimum of 20 mil thickness synthetic liner.
- 2. In the event of an accident or explosion causing loss of life or serious personal injury in or about the well or while working on the well, the well operator or its contractor shall give notice, stating the particulars of the accident or explosion, to the oil and gas inspector and the Chief within twenty-four (24) hours.
- 3. Well work activities shall not constitute a hazard to the safety of persons.

		4	7-103-010666
	-4B ≠. 2≠01	1) Date SEPTEMBER 19, 20 18 2) Operator's Well No. 7215 3) API Well No. 47- 44 - 2004	11/16/2018
	DEPARTMENT OF ENVIR	EST VIRGINIA RONMENTAL PROTECTION OIL AND GAS	
	APPLICATION FOR A PERM	MIT TO PLUG AND ABANDON	
4	Well Type: Oil X / Gas / Liquid	d injection/ Waste disposal /	
	(If "Gas, Production or Uno	derground storage Deep/ Shallow	6
51	Location: Elevation 1122.86	Watershed SOUTH FORK FISHING CREEK	
2	District GRANT	County WETZEL Quadrangle FOLSOM, WV 7.5'	
	and a state of the		
61		7) Designated Agent DAVID RODDY	
	Address 1 BRIDGE STREET MONONGAH, WV 26554	Address 1 BRIDGE STREET MONONGAH, WV 26554	2
	MONONGAIN, WV 20334	MUNUNGAH, WV 20554	
Ð	Oil and Gas Inspector to be notified	9) Plugging Contractor	
	Name DEREK HAUGHT	Name	
	Address P.O. BOX 85	Address	
	SMITHVILLE, WV 26178		
			2
10)	Work Order: The work order for the mann	mer of plugging this well is as follows;	
	SEE EXHIBN 1		
	5		
	67 1		

Notification must be given to the district oil and gas inspector 24 hours before permitted work can commence.

MSHA 101 C

Work order approved by inspector _	Derek M. Haught	Date	9/27/18	
	V			

EXHIBIT NO. 1

From the experience and technology developed since 1970 in plugging oil and gas wells for mining through, Consolidation Coal Northern West Virginia Operations will utilize the following method to plug all future wells.

SOLID PLUG METHOD

(a) If active well: clean out to total depth and plug back according to state regulations to minimum of 200 feet below lowest minable coal seam

(b) If abandoned well: clean out to first plug 200 feet below lowest minable coal seam.

(c) Circulate through tubing or drill steel an expanding Class A cement plug from a minimum of 200 feet below lowest minable coal seam to a point 100 feet above minable coal.

*Well produced through 2017, so it's considered an active well

- 1. Pull 2" production casing
- 2. Clean hole to total depth; 2995'
- 3. Gel hole to 2995' and set class A cement plug from 2995' to 2280'
- 4. Freepoint, cut and pull 5 3/16" casing
- 5. Plug with expanding Class A cement from 2280 to 200' below the Pittsburgh Coal seam. From their plug with expanding cement to 100' above the highest minable coal seam.
- 6. Circulate through tubing or drill steel and expanding Class A cement plug from 100' above coal seam to surface.
- 7. Install monument.

Office of Oll and Gas

47-103-01066P 11/16/2018

SEP 2 6 2018

Economical Evaluation

47-103-01066 P 11/16/2018

U.S. Department of Labor

Mine Safety and Health Administration 4015 Wilson Boulevard Arlington, Virginia 22203-1984

JUL 13 2001

MSHA 101 C

EXEMPTION

Petition for Modification

In the matter of Consolidation Coal Company Robinson Run No. 95 I.D. No. 46-01318

Docket No. M-2001-015-C

PROPOSED DECISION AND ORDER

On February 6, 2001, a petition was filed seeking a modification of the application of 30 CFR 75.1700 to Petitioner's Robinson Run No. 95 Mine. The Petitioner alleges that the alternative method outlined in the petition will at all times guarantee no less than the same measure of protection afforded by the standard.

The alternative method proposed by the petitioner is similar to that approved under similar petitions for modification with the exception of certain terms and conditions. Specifically, the District Manager has the authority to allow mining within 300 feet without plugging, and to accept wells cleaned and plugged prior to the effective date of this Order if the plugging methods are documented and meet the terms and conditions of this Order.

MSHA personnel conducted an investigation of the petition and filed a report of their findings and recommendations with the Administrator for Coal Mine Safety and Health. After a careful review of the entire record, including the petition and MSHA's investigative report and recommendation, this Proposed Decision and Order (PDO) is issued.

Finding of Fact and Conclusion of Law

The alternative method proposed by the Petitioner (as amended by MSHA) will at all times guarantee no less than the same measure of protection afforded the miners under 30 CFR 75.1700.

The petitioner reports that more than 550 oil and gas wells have been plugged and more than 475 plugged wells have been successfully mined through since the company first received modifications to the application of the standard at several of its other mines. Further, the petitioner adopted the special terms and condition MSHA imposed in Docket No. M-1990-066-C for the Shoemaker Mine. The petitioner plans to clean out and plug all wells including those with existing plugging affidavits, prior to mining through.



2

Typically, the wells are less than 2000 feet deep. The Robinson Run No. 95 Mine is extracting coal on the Pittsburgh Coal Seam. There are old workings on the coal seams above, and coal seams which are greater than 24 inches thick both above and below the current mine workings at various locations. Generally, the Pittsburgh Coal Seam is 200 to 700 feet from the surface depending upon the topography. The majority of the wells which will be plugged were drilled before 1930 prior to enactment of any drilling or plugging standards. Also, many of the well were abandoned before federal or state regulations became effective.

Unless the existing records show that an abandoned well was plugged using techniques equivalent to this proposed decision and order's terms and condition, and that information is submitted and accepted in accordance with Paragraph 2(s) as providing the required level of safety by the District Manager, the well shall be again cleaned, inadequate plugging materials drilled out and the well plugged in accordance with the terms and conditions of this proposed decision and order before such wells may be cut through or approached within the allowed limits. The summary information provided by the petition suggests that special attention to securing and interpreting the suite of drill logs required by Paragraph 1(a)(4) is needed to ensure that, at a minimum, the expanding cement plug extends from at least 200 feet below the lowest minable seam through 100 feet above the highest minable seam, unless the seams are separated by an interval greater than 300 feet, in which case each seam may be plugged individually.

On the basis of the petition and the findings of MSHA's investigation, Consolidation Coal Company is granted a modification of the application of 30 CFR 75.1700 to its Robinson Run No. 95 Mine. The mine is currently plugging and cutting through oil and gas wells using the special terms and conditions granted in the Proposed Decision and Order for Docket No. M-1979-261-C finalized August 18, 1980. This PDO will supercede the terms and conditions of that Order when it becomes effective.

ORDER

Wherefore, pursuant to the authority delegated by the Secretary of Labor to the Administrator for Coal Mine Safety and Health, and pursuant to Section 101(c) of the Federal Mine Safety and Health Act of 1977, 30 U.S.C., sec. 811(c), it is ordered that Consolidation Coal Company's Petition for Modification of the application of 30 CFR 75.1700 at the Robinson Run No. 95 Mine is hereby: i k

ير اف

- GRANTED, for mining through or near (whenever the safety barrier diameter is reduced to a distance less than the District Manager would approve pursuant to Section 75.1700) plugged oil or gas wells penetrating the Pittsburgh seam and other minable coal seams, conditioned upon compliance with the following terms and conditions:
- Procedures to be utilized when plugging oil or gas wells.
 - a. <u>Cleaning out and preparing oil and gas wells.</u> Prior to plugging an oil or gas well, the following procedure shall be followed:
 - (1) A diligent effort shall be made to clean the borehole to the original total depth. If this depth cannot be reached, the borehole shall be cleaned out to a depth which would permit the placement of at least 200 feet of expanding cement below the base of the lowest minable coal bed.
 - (2) When cleaning the borehole, a diligent effort shall be made to remove all the casing in the borehole. If it is not possible to remove all casing, the casing which remains shall be perforated, or ripped, at intervals spaced close enough to permit expanding cement slurry to infiltrate the annulus between the casing and the borehole wall for a distance of at least 200 feet below the base of the lowest minable coal bed.
 - (3) If the cleaned-out borehole produces gas, a mechanical bridge plug shall be placed in the borehole in a competent stratum at least 200 feet below the base of the lowest minable coal bed, but above the top of the uppermost hydrocarbon-producing stratum. If it is not possible to set a mechanical bridge plug, a substantial brush plug may be used in place of the mechanical bridge plug.
 - (4) A suite of logs shall be made consisting of a caliper survey, directional deviation survey, and log(s) suitable for determining the top and bottom of the lowest minable coal bed and

ໍ່າ

а "К. ж

potential hydrocarbon producing strata and the location for the bridge plug.

- (5) If the uppermost hydrocarbon-producing stratum is within 200 feet of the base of the lowest minable coal bed, properly placed mechanical bridge plugs or a suitable brush plug described in Subparagraph (a) (3) shall be used to isolate the hydrocarbon producing stratum from the expanding cement plug. Nevertheless, a minimum of 200 feet of expanding cement shall be placed below the lowest minable coal bed.
- (6) The wellbore shall be completely filled and circulated with a gel that inhibits any flow of gas, supports the walls of the borehole, and increases the density of the expanding cement. This gel shall be pumped through open-end tubing run to a point approximately 20 feet above the bottom of the cleaned out area of the borehole or bridge plug.
- b. <u>Plugging oil or gas wells to the surface.</u> The following procedures shall be utilized when plugging gas or oil wells to the surface:
 - (1) A cement plug shall be set in the wellbore by pumping an expanding cement slurry down the tubing to displace the gel and fill the borehole to the surface. (As an alternative, the cement slurry may be pumped down the tubing so that the borehole is filled with Portland cement or a Portland cement-fly ash mixture from a point approximately 100 feet above the top of the lowest minable coal bed to the surface with an expanding cement plug extending from at least 200 feet below the lowest minable coal bed to the bottom of the Portland cement.) There shall be at least 200 feet of expanding cement below the base of the lowest minable coal bed.
 - (2) A small quantity of steel turnings, or other small magnetic particles, shall be embedded in the top of the cement near the surface to serve as a permanent magnetic monument of the borehole.

્રા. સંસ

- c. <u>Plugging oil or gas wells using the vent pipe</u> <u>method.</u> The following procedures shall be utilized when using the vent pipe method for plugging oil and gas wells:
 - (1) A 4%-inch or larger vent pipe shall be run into the wellbore to a depth of 100 feet below the lowest minable coal bed and swedged to a smaller diameter pipe, if desired, which will extend to a point approximately 20 feet above the bottom of the cleaned out area of the borehole or bridge plug.
 - (2) A cement plug shall be set in the wellbore by pumping an expanding cement slurry, Portland cement, or a Portland cement-fly ash mixture down the tubing to displace the gel so that the borehole is filled with cement. The borehole and the vent pipe shall be filled with expanding cement for a minimum of 200 feet below the base of the lowest minable coal bed. The top of the expanding cement shall extend upward to a point approximately 100 feet above the top of the lowest minable coal bed.
 - (3) All fluid shall be evacuated from the vent pipe to facilitate testing for gases. During the evacuation of fluid, the expanding cement shall not be disturbed.
 - (4) The top of the vent pipe shall be protected to prevent liquids or solids from entering the wellbore, but permit ready access to the full internal diameter of the vent pipe when necessary.
- d. <u>Plugging oil and gas wells for use as degasifica-</u> <u>tion boreholes.</u> The following procedures shall be utilized when plugging oil or gas wells for subsequent use as degasification boreholes:
 - A cement plug shall be set in the wellbore by pumping an expanding cement slurry down the tubing to displace the gel and provide at least 200 feet of expanding cement below the lowest minable coal bed. The top of the

expanding cement shall extend upward to a point above the top of the coal bed being mined. This distance shall be based on the average height of the roof strata breakage for the mine.

- (2) To facilitate methane drainage, degasification casing of suitable diameter, slotted or perforated throughout its lower 150 to 200 feet, shall be set in the borehole to a point 10 to 30 feet above the top of the expanding cement.
- (3) The annulus between the degasification casing and the borehole wall shall be cemented from a point immediately above the slots or perforations to the surface.
- (4) The degasification casing shall be cleaned out for its total length.
- (5) The top of the degasification casing shall be fitted with a wellhead equipped as required by the District Manager. Such equipment may include check valves, shut-in valves, sampling port, flame arrestor equipment, and security fencing.
- 2. The following cut-through procedures (a-t) apply whenever the petitioner reduces the safety barrier diameter to a distance less than the District Manager would approve pursuant to Section 75.1700 or proceeds with an intent to cut through a plugged well:
 - a. Prior to reducing the safety barrier to a distance less than the District Manager would approve pursuant to Section 75.1700 or proceeding with an intent to cut through a plugged well, the operator shall notify the District Manager or his designee.
 - b. The MSHA District Manager or designee may conduct a conference prior to mining through any plugged well to review and approve the specific procedures for mining through the well. Representatives of the operator, the representative of the miners, and the appropriate State agency shall be informed, within a reasonable time prior to the conference, and be given an opportunity to attend

and participate. This meeting may be called by the operator.

- c. Mining in close proximity to or through a plugged well shall be done on a shift approved by the District Manager or designee.
- d. The District Manager or designee, representative of the miners, and the appropriate State agency shall be notified by the operator in sufficient time prior to the mining through operation in order to have an opportunity to have representatives present.
- e. When using continuous mining equipment, drivage sights shall be installed at the last open crosscut near the place to be mined to ensure intersection of the well. The drivage sites shall not be more than 50 feet from the well. When using longwall mining methods, drivage sights shall be installed on 10-foot centers for a distance of 50 feet in advance of the well bore. The drivage sights shall be installed in the headgate and tailgate.
- f. Firefighting equipment, including fire extinguishers, rock dust, and sufficient fire hose to reach the working face area of the mining through shall be available when either the conventional or continuous mining method is used. The fire hose shall be located in the last open crosscut of the entry or room. All fire hoses shall be ready for operation during the mining through.
- g. Sufficient supplies of roof support and ventilation materials shall be available and located at the last open crosscut. In addition, an emergency plug and/or plugs shall be available in the immediate area of the cut through.
- h. The quantity of air required by the approved mine ventilation plan, but not less than 6,000 cubic feet of air per minute for scrubber equipped continuous miners or not less than 9,000 cubic feet per minute for continuous miner sections using auxiliary fans or line brattice only, shall be used to ventilate the working face during the mining through operation. The quantity of air

ء ويلام ۽ اير خوا

> required by the ventilation plan, but not less than 30,000 cfm, shall reach the working face of each future longwall during the mine-through operation.

- i. Equipment shall be checked for permissibility and serviced on the shift prior to mining through the well.
- j. The methane monitor(s) on the continuous mining machine or the longwall shear and face shall be calibrated on the shift prior to mining through the well.
- k. When mining is in progress, tests for methane shall be made with a hand-held methane detector at least every 10 minutes from the time that mining with the continuous mining machine is within 30 feet of the well until the well is intersected and immediately prior to mining through. When mining with longwall mining equipment, the tests for methane shall be made at least every 10 minutes when the longwall face is within 10 feet of the well. During the actual cutting through process, no individual shall be allowed on the return side until mining through has been completed and the area has been examined and declared safe.
- 1. When using continuous mining methods, the working place shall be free from accumulations of coal dust and coal spillages, and rock dust shall be placed on the roof, rib and floor to within 20 feet of the face when mining through or near the well on the shift or shifts during which the cut through will occur. On longwall sections rock dusting shall be conducted and placed on the roof, rib, and floor up to both headgate and tailgate gob.
- m. When the wellbore is intersected, all equipment shall be deenergized and the place thoroughly examined and determined safe before mining is resumed. Any well casing shall be removed and no open flame shall be permitted in the area until adequate ventilation has been established around the wellbore.

و مو^{ينا} م

- n. After a well has been intersected and the working place determined safe, mining shall continue inby the well a sufficient distance to permit adequate ventilation around the area of the wellbore.
- o. No person shall be permitted in the area of the mining through operation except those actually engaged in the operation, company personnel, representatives of the miners, personnel from MSHA, and personnel from the appropriate State agency.
- p. The mining through operation shall be under the direct supervision of a certified official. Instructions concerning the mining through operation shall be issued only by the certified official in charge.
- q. MSHA personnel may interrupt or halt the mining through operation when it is necessary for the safety of the miners.
- r. A copy of the petition shall be maintained at the mine and be available to the miners.
- s. The Petitioner shall file a plugging affidavit setting forth the persons who participated in the work, a description of the plugging work, and a certification by the Petitioner that the well has been plugged as described.
- t. Within 60 days after this PDO becomes final, the Petitioner shall submit proposed revisions for its approved 30 CFR Part 48 training plan to the Coal Mine Safety and Health District Manager. These proposed revisions shall include initial and refresher training regarding compliance with the terms and conditions stated in the PDO.

Any party to this action desiring a hearing on this matter must file in accordance with 30 CFR 44.14, within 30 days. The request for hearing must be filed with the Administrator for Coal Mine Safety and Health, 4015 Wilson Boulevard, Arlington, Virginia 22203.

If a hearing is requested, the request shall contain a concise summary of position on the issues of fact or law desired to be raised by the party requesting the hearing, including specific t's

objections to the proposed decision. A party other than Petitioner who has requested a hearing shall also comment upon all issues of fact or law presented in the petition, and any party to this action requesting a hearing may indicate a desired hearing site. If no request for a hearing is filed within 30 days after service thereof, the Decision and Order will become final and must be posted by the operator on the mine bulletin board at the mine.

Michael U. Lawless Deputy Administrator for Coal Mine Safety and Health

11

Certificate of Service

I hereby certify that a copy of this proposed decision was served personally or mailed, postage prepaid, this <u>13</u>²⁰⁰ day of <u>July</u>, 2001 to: Robert M. Vukas, Esq. CONSOL, Inc. Consol Plaza 1800 Washington Road Pittsburgh, Pennsylvania 15241-1421

Addressee of Record Mr. James Siko, Superintendent Consolidation Coal Company Robinson Run No. 95 RT. 2, Box 152 Mannington, West Virginia 26582

Ms. Joyce A. Hanula United Mine Workers of America 8315 Lee Highway Fairfax, Virginia 22031-2215

Ian 7. 2 SUSAN Y. LEE

Mine Safety and Health Technician

cc: Mr. Ronald L. Harris

11/16/2018

Protection


- ElvEb

47-103-010661

Well No. 77 (Owood B. 24. 1 Brant 1 tine Laco No. District Hetzel Rig built by Custiy. Wall drilled by to. Perm D.y. Loda. B- driffing Curinatic 2-2.5 NOTION. Cr plaind LUCK FOILIATION. 4-27- 1:07 YUP. SAL DA Commenced to chiefe 2289 By Sugar and 2356 2775 2310 Thirty Doct Dan 2565 2920 Prairider Jund 2955 2973 Stray Jund 29.51 2755 which as 2490 Potal Lysta 2975 that 5-26-30-20gt aliges de Benis # je. シビノ 1.30 40 50 2.40. Orl: CHARDED TO PET IS POLL D Sec.18 Tringand to 11.4 1.4 Tr L. TAL Well Not In Cat. In. 1. t In. Post 5.4 In, 53/16 In. F. 4 In. 2383 2332 7.4 ľπ., 2382 Politica a) sund Cl. I store fit . inthe -2.6.2. P.L

103-1066

47-103-010668 11/16/2018



	•	THANRE WILL	07 G	្តរដ្ឋ	I.	1717.1. Old	TID T	₩.	12	Transition Dest Comp	nd tas tatian	dift as Maj la	Wuff Um
15		714	la.	First	· fn.	Fnst.	ba.	Pre	In.	l'une	ha.	Post	· 816,
57	h	2383	•	235	2 :		•	235	\$			5	
				~	1			•	J				. .
	1	\$. • .	•		1 				7
								815	:		• .		•-
•		7 .	_		• .				2		•		:

WM Department of Environmial Protection

7.103.7066

WELL DETENSINATION REPORT. MAR 1 0 1980 DATE PARTICIPANTS BUYLA-SELLER CODE Penozoil WELL DPERATORS Company Consol FIRST PURCHASER: 00422 OTHER: W. Vo. Department of Alinos, Oil & Gas Division WELL DETERMINATION FILE NUMBER 790706 .108.103. 1066 Use Above, file Number on all Communications Rotating to Determinations of this Well CHECK PACH ITEN AS COMPLETE OR KOTE WHAT IS SSINC ITEN NO. hot completed FEHC-121 1 Iteps ames IV-1 - Agent 4 14-2 - Well Permit IV-6 = Well Plat . •. ۳, . 1V-35, Well Record " Despening Drilling WV Department of Environmental Protection Office of Oil and Gas IV-36- Cos-Oil Testi Gas Only Was 011 Produced? 2018 1 IV-39- Annual Production 0 IV-40- 90 day Production **Days off Line:** 2 SEP IV-42- Application for Certification. . Conclet 10'- 17 1V Form /51 - 52 -54 ðË' 57 - 38. Complete Signed 18 - 28 Other: Survey Geological Charte Structure Map 1:4000 Mip Well Tabilation Cas Analy: BATE COMMENTED Date Completedi -25-02 (\$) reapbaod 4-217-67 (5) 2981-2990 Production Depth: (5)stran Sand Production Formation: Final OPEN PION (5) 1800 of: C.273 R.P. 🧙 (5) (6) Qther.Gas Trut: 9047/ (1) Ave. Delly Gas from Annhal Production: (365 Ave. Daily Gas from 90-day anding w/1-120 days (8) (12)3 Line Pressurer 1 (8) 51G from Doily Report Oll Production : 10 From Completion Report (5) Dees lease leventory indicatemphaneed recovery being donor ... (10-17) 1s affidavit signed? (10-17) Notar[zed] Does efficial well meand with the Department confirm the submitted information? yes Additional Informatic Dice computer program confirms Dulled Course from 3 poestous . mend-available . . -17X

47-103-01066P 11/16/2018



west virginia department of environmental protection

Office of Oil and Gas 601 57th Street, S.E. Charleston, WV 25304 (304) 926-0450 fax: (304) 926-0452

Austin Caperton, Cabinet Secretary www.dep.wv.gov

Wednesday, July 11, 2018 NOTICE OF FINAL ACTION TO TRANSFEREE

CONSOLIDATION COAL COMPANY 1 BRIDGE STREET

MONONGAH, WV 265540000

This is to inform you that wells on the enclosed document met the transfer criteria and were transferred to your bond. Wells that did not meet transfer criteria were not transferred.

You are by this letter being informed that you have accepted all responsibility for compliance with the provisions of Chapter 22 et seq. of the West Virginia Code of 1931, as amended, and all the rules and regulations promulgated thereunder, for the wells transferred to your bond.

If you have any questions concerning this notice, contact this office at the above address. Please include the transfer number, effective date, and the API number(s) of the well(s) in question in your correspondence.

Thank you in advance for your cooperation.

James A. Martin

Chief

9

Promoting a healthy environment.

County	Wetzel	Wetzel
Operator	CONSOLIDATION COAL COMPANY	CONSOLIDATION COAL COMPANY
WellName	63	17
VellType WellStatus	AC	AC
WellType		VERT
API	47-103-01064 VERT	47-103-01066 VERT
Transfer # Transfer Status API	147437 Approved	147437 Approved

WW Department of Environmential Protection

SEP 2 6 2018

PECENTD Office of Oil and Gas

47-103-01066P 11/16/2018

	1)	Environmental Pro	pinia Department of dection Charleston,	Record No		
This is to a	cknowledge that		25301 3-01066			1
District	Grant					-
Well No	77	Farm name	PETERSON, B W			1
	ansferred from:					1
The transfer		Company: American Energy	- Marcallus II C			1
Code # 4945	and the second second second	Address 3501 NW 63 rd Stre		05		1
To:		11001000 00011111 00 010	one onlanding only, on rai	00		,
The transfere	00	Company. Ascent Resource	es - Marcellus, LLC			1
Code #		Address 3501 NW 63rd Street	and the second	15		1
thirty day cin the Chief.	cular that will be r	sibility for any noncompliance ssued after review of your appli	ication for transfer, or as of	herwise set forth by a	agreeme	nt with
compliance t The transfer agent is	by producing or pl	duction for the period in excess agging within 120 days of appro and designated an agent on fo Eric Gillespie	wal of the application Ye	s_No		
Address.	"Bern (nerrig)	The second se	20, Parkersburg, WV 26101		_	
	as has booded the	e said well by (check one):	20, Parkersburg, WV 20101	train training a		- 1
Identified by	Securities		Surety bond Lette	Aug. 31*, 2015		
Issuing autho	ority Argonaut	Insurance Company	Id No:	SUR0025487		1
		Transferor A By Sutt	and the second se			
Notary Public My Commiss Taken, subse Notary Public	cribed and swom t	2.5/15 Transferee As By Its FOOLS refore me this 10 do	story Technic w vol July 20.15 Sent Resources - Marcellus HUS Story Technic usu av of July 20.15	CLLC	RECEIVED Office of Oil and Gas	2018

411/16/2018/066

				Reco	of Min					
OP-77 (05-01)		tate of West	Viminia	Reco						
			nental Protect	ion						
		rieston, WV								
This is to acknowedg	e that the well: Af	PI No.	47-103-106	6						
District GRANT										
Well No 77		Farm Name	PETERSON, B	w						
Is hereby Transferred	from		7212/00/192							
The Tranferor	Сотралу	Fast Ret	sources. Inc.							
Code # 308122	Address		x 5519, Vienna	. WV 26	105					
To:										
The Transferee	Company	H.G. Ene	rgy, LLC							
Code # 494497948	Address		5519, Vienna	a. WV 26	105					
Transfer approval and re thirty day circular that will the Chief										
	I am do when he to -	period in exces	ss of 12 months.	the transfe	eree agrees to		ell into			
						No				
compliance by producing	or plugging within 1	20 days of app			X Yes		ar The			
compliance by producing The transferee has regis	or plugging within 1	20 days of app					Sas The			
compliance by producing The transferee has regis agent is	or plugging within 1 tered and designate	20 days of app					Sas The			
compliance by producing The transferee has regis agent is Designated Agent (Nam	(or plugging within 1 tered and designate () Mike I	120 days of app of an agent on Kinsich	Form OP-1, when	ch is on file			Sas The			
compliance by producing The transferee has regis agent is Designated Agent (Nam Address	or plugging within 1 tered and designate a) Mike I P.O.1	120 days of app of an agent on Kinsch Box 5519, V		ch is on file			Gas The			
compliance by producing The transferee has regis agent is Designated Agent (Nam Address	or plugging within 1 tered and designate a) Mike I P.O. I	120 days of app of an agent on Kinsch Box 5519, Vi check one)	Form OP-1, white	ch is on file	with the Office		as The			
compliance by producing The transferee has regis agent is Designated Agent (Nam Address. The transferee has bond Securities	(or plugging within 1 tered and designate () Mike I P O I led the said well by (120 days of app of an agent on Kinsch Box 5519, Vi check one)	Form OP-1, when	ch is on file			Sas The			
compliance by producing The transferee has regis agent is Designated Agent (Nam Address The transferee has bond Securities	(or plugging within 1 tered and designate () Mike I P O I led the said well by (120 days of app of an agent on Kinsch Box 5519, Vi check one)	Form OP-1, white	ch is on file \$105 Letter o	with the Office		šas The			
agent is Designated Agent (Nam Address The transferee has bond	or plugging within 1 tered and designate () Mike I P O I ed the said well by (r Cash X	120 days of app of an agent on Kinsch Box 5519, Vi check one)	Form OP-1, whe	ch is on file \$105 Letter o	with the Office		šas The			
compliance by producing The transferee has regis agent is Designated Agent (Nam- Address. The transferee has bond Securities Identified by: Amount: Issuing Authority	or plugging within 1 tered and designate b) Mike 1 P.O. 1 ed the said well by (r Cash X \$50,000.00	120 days of app of an agent on Kinsch Box 5519, Vi check one)	Form OP-1, where lenna, WV 26 y Bond	ch is on file \$105 Letter o	f Credit		àas The			
compliance by producing The transferee has regis agent is Designated Agent (Nam Address. The transferee has bond Securities Identified by: Amount: Issuing Authority	or plugging within 5 tered and designate b) Mike 1 P O. 1 ed the said well by (Cash X \$50,000.00 C/F	120 days of apy d an agent on Kirsch Box 5519, V check one) Sureh	Form OP-1, white lenna, WV 26 Bond	ch is on file \$105 Letter o e Jurces, Inc.	f Credit	a of Oil and C	àas The			ion
compliance by producing The transferee has regis agent is Designated Agent (Nam, Address The transferee has bond Securities Identified by: Amount: Issuing Authority DTATE O THMO	er plugging within 1 tered and designate e) Mike i P O I ed the said well by (r Casin X \$50,000,00 CIF FICIAL SEAL TANY PUBLIC SF WEST VIRGINIA THY P. ROUSH O Bis 8019	120 days of apy d an agent on Kinsch Box 5519, V check one) Surety Transferor	Form OP-1, white lenna, WV 26 Bond	ch is on file 3105 Letter o e Jurces, Inc. <i>Autom</i>	f Credit	a of Oil and C	àas The		118	it of itection
compliance by producing The transferee has regis agent is Designated Agent (Nam Address. The transferee has bond Securities Identified by: Amount: Issuing Authority STATE O TIMO P Vena. 1	or plugging within 5 tered and designate b) Mike 1 P O. 1 ed the said well by (c Cash X \$50,000 00 CIF FICIAL SEAL TARY PUBLIC SY WEST VIRGINIA THY P. ROUSH	I20 days of apy d an agent on Kirsch Box 5519, V check one) Surety Transferor By:	Form OP-1, when lenna, WV 26 r Bond Bond Effective Date ID No: C East Alexan Attorney-in	ch is on file 3105 Letter o e Jurces, Inc. <i>Autom</i>	f Credit	a of Oil and C	àas The	l Gas	2018	Prote
compliance by producing The transferee has regis agent is Designated Agent (Nam Address. The transferee has bond Securities Identified by: Amount: Issuing Authority STATE O TIMO P Vena. 1	er plugging within 1 tered and designate e) Mike I P O I ed the said well by (r Cash X \$50,000,00 CIF FICIAL SEAL TARY PUBLIC SF WEST VIRGINIA THY P. ROUSH 0 Bis \$519 ised Vigna 20105	I20 days of apy d an agent on Kirsch Box 5519, V check one) Sureh Transferor By: Its:	Form OP-1, when lenna, WV 26 vBond Effective Date Dot Effective Date Dot Attorney-e	ch is on file 3105 Letter o e Jurces. Inc. Autom n-Fact	f Credit	a of Oil and C	àas The	EIVED Cit and Gas	2 6 2018	Protect
compliance by producing The transferee has regis agent is Designated Agent (Nam, Address. The transferee has bond Securities Identified by: Amount: Issuing Authority State Time State Time State Time State State	or plugging within 1 tered and designate a) Mike I P O I ed the said well by (o Cash X \$50,000,00 CIF FICIAL SEAL TARY PUBLIC SF WEST VIRGINIA THY P. ROUSH O Bai 5019 Hell Virgina 20105 Polyana 20105	I20 days of apy d an agent on Kirsch Box 5519, V check one) Sureh Transferor By: Its:	Form OP-1, when lenna, WV 26 vBond Effective Date Dot Effective Date Dot Attorney-e	ch is on file 3105 Letter o e ources, Inc. Accord muany	f Credit	a of Oil and C	àas The	ECEIVED of Cill and Gas	262	/ Toportraent of
compliance by producing The transferee has regis agent is Designated Agent (Name Address. The transferee has bond Securities Identified by: Amount: Issuing Authority Issuing Authority International State of Notary Public My commission expire Off	or plugging within 1 tered and designate b) Mike I P O I ed the said well by (r Cash X \$50,000,00 C:F FICIAL SEAL TARY PUBLIC SF WEST VIRGINIA THY P ROUSH 0 Bis 1619 Intel Vigna 20105 PENDING MISTING PENDING MISTING PENDING PENDING MISTING PENDING PENDING MIST	I20 days of apy of an agent on Kirtsch Box 5519, V check one) Surety Transferor By. Its: 13th	Form OP-1, when lenna, WV 26 vBond Effective Date Dot Effective Date Dot Attorney-e	Letter o Letter o Letter o Letter o Letter o n-Fact muary Tenothy P	f Credit	a of Oil and C	àas The	EIVED Cit and Gas	6 2	Protect
compliance by producing The transferee has regis agent is Designated Agent (Nam, Address. The transferee has bond Securities	or plugging within 5 tered and designate b) Mike 1 P O 1 ed the said well by (r Cash X S50,000,00 CIF FICIAL SEAL TARY PLUSIC F WEST VIRGINIA THY P. ROUSH 0 Bix 5019 Net Virgins 20105 Prévanciation display	I20 days of apy d an agent on Kirsch Box 5519, V check one) Sureh Transferor By: Its 13th 13th 26, 2020	Form OP-1, whe	Letter o Letter o Letter o Letter o Letter o n-Fact muary Tenothy P	f Credit	a of Oil and C	àas The	ECEIVED of Cill and Gas	EP 2 6 2	Protect
compliance by producing The transferee has regis agent is Designated Agent (Name Address. The transferee has bond Securities Identified by: Amount: Issuing Authority Issuing	or plugging within 5 tered and designate b) Mike 1 P O. 1 ed the said well by (Cash X S50.000 00 CIF FICIAL SEAL TARY PUBLIC FWEST VIRGINIA THY P ROUSH O Bis 5019 test Vigna 20105 Fishermidefold, mentor S April PICIAL SEAL ARY PUBLIC FWEST VIRGINIA HY P ROUSH O Bis 5019 test VIRGINIA HY P ROUSH O Bis 5019 test VIRGINIA HY P ROUSH O Bis 5019	120 days of apy d an agent on Kirsch Box 5519, V check one) Sureh Transferor By: Its: 13th 26, 2020 Transferee:	Form OP-1, whe	ch is on file 3105 Letter o e Jurces, Inc. Arrothy F muary Tenothy F my, LLC MMA	f Credit	a of Oil and C	àas The	ECEIVED of Cill and Gas	EP 2 6 2	Protect
compliance by producing The transferee has regis agent is Designated Agent (Namy Address. The transferee has bond Securities I Identified by: Amount Issuing Authority Issuing Authority	or plugging within 1 tered and designate b) Mike I P O I ed the said well by (Cash X S50.000 00 CIF FICIAL SEAL TARY PUBLIC SF WEST VIRGINIA THY P ROUSH INST VIRGINIA THY P ROUSH S April INCIAL SEAL ARY PUBLIC S April INCIAL SEAL ARY PUBLIC S April	I20 days of apy d an agent on Kirsch Box 5519, V check one) Sureh Transferor By: Its 13th 26, 2020 Transferee: By	Form OP-1, whe	ch is on file 3105 Letter o e Jurces, Inc. Arrothy F muary Tenothy F my, LLC MMA	f Credit	a of Oil and C	àas The	ECEIVED of Cill and Gas	EP 2 6 2	Protect
compliance by producing The transferee has regis agent is Designated Agent (Namy Address. The transferee has bond Securities	or plugging within 5 tered and designate b) Mike 1 P O 1 ed the said well by (r Cash X S50,000,00 CIF FICIAL SEAL TARY PUBLIC FWEST VIRGINIA THY P. ROUSH 0 Box 5519 Net Virgins 20105 Prévanciations response S April PICIAL SEAL ARY PUBLIC F WEST VIRGINIA HY P. ROUSH 0 Box 5519 Net Virgins 20105 FWEST VIRGINIA HY P. ROUSH 0 Box 5519 S April PICIAL SEAL ARY PUBLIC F WEST VIRGINIA HY P. ROUSH 0 Box 5519 FWEST VIRGINIA HY P. ROUSH 1 Box 5515 FWEST VIRGINIA HY P. ROUSH 1 Box 5515 FWEST VIRGINIA	I20 days of apy d an agent on Kirsch Box 5519, V check one) Sureh Transferor By: Its: 13th 26, 2020 Transferee: By: Ra.	Form OP-1, whe	ch is on file 3105 Letter o e surces. Inc. Aucus n-Fact anuary Timothy P Ty, LLC MA ad Agent	r with the Office of Credit	a of Oil and C	àas The	ECEIVED of Cill and Gas	EP 2 6 2	Tratect

in and a

ili pur finatilio nel 1-1

WW-4A Revised 6-07 1) Date: SEPTEMBER 19, 2018

2) Operator's Well Number

7215

47-103-01066P

11/16/2018

3) API Well No.: 47 - 103 - 01066

STATE OF WEST VIRGINIA DEPARTMENT OF ENVIRONMENTAL PROTECTION, OFFICE OF OIL AND GAS NOTICE 0F APPLICATION TO PLUG AND ABANDON A WELL

		ner(s) to be served:	5) (a) Coal Operator		
(a) N	lame	JAMES E. & GARY B. TUCKER	Name	CONSOLIDATION COAL CO.	
Add	ress	1100 TAYLOR STREET	Address	1 BRIDGE STREET	
		CLARKSBURG, WV 26301		MONONGAH, WV 26554	100
(b) N	Name		(b) Coal Own	ner(s) with Declaration	
Add	ress		Name		
			Address		
(c) N	Jame		Name		
Add			Address		
6) Inspe	ector	DEREK HAUGHT	(c) Coal Less	ee with Declaration	
Addr		P.O. BOX 85	Name		
		SMITHVILLE, WV 26178	Address		
Telep	phone	(304) 206-7613			_

TO THE PERSONS NAMED ABOVE: You should have received this Form and the following documents:

- (1) The application to Plug and Abandon a Well on Form WW-4B, which sets out the parties involved in the work and describes the well its and the plugging work order; and
- (2) The plat (surveyor's map) showing the well location on Form WW-6.

The reason you received these documents is that you have rights regarding the application which are summarized in the instructions on the reverses side. However, you are not required to take any action at all.

Take notice that under Chapter 22-6 of the West Virginia Code, the undersigned well operator proposes to file or has filed this Notice and Application and accompanying documents for a permit to plug and abandon a well with the Chief of the Office of Oil and Gas, West Virginia Department of Environmental Protection, with respect to the well at the location described on the attached Application and depicted on the attached Form WW-6. Copies of this Notice, the Application, and the plat have been mailed by registered or certified mail or delivered by hand to the person(s) named above (or by publication in certain circumstances) on or before the day of mailing or delivery to the Chief.

Well Operato	CONSOLIDATION COAL COMPANY	
30000000000000000000000000000000000000	DAVID RODDY	
OFFICIAL SEAL ITS	PROJECT ENGINEER	
NOTARY PUBLIC Address	1 BRIDGE STREET	
RICHARD WALTON 520 PROSPECT AVE	MONONGAH, WV 26554	
FAIRMONT, WV 20554 MY COMM. EXP. JUNE 20, 2022 Tephone	(304) 534-4748	Office of On and Gas
Subscribed and sworn before this 21st	day of _ September 2018	SEP 2 6 2018
My Commission Expires Time 2	Notary Public	Kon commented Projection

Oil and Gas Privacy Notice

The Office of Oil and Gas processes your personal information, such as name, address and phone number, as a part of our regulatory duties. Your personal information may be disclosed to other State agencies or third parties in the normal course of business or as needed to comply with statutory or regulatory requirements, including Freedom of Information Act requests. Our office will appropriately secure your personal information. If you have any questions about our use of your personal information, please contact DEP's Chief Privacy Officer at <u>depprivacyoffier@wv.gov</u>.

	47-103-01066	96
	11/16/201	8
WW-9	100 01066	0
(5/16)	API Number 47 - 103 - 01008 Operator's Well No.	
DEPARTMENT OF ENV OFFICE	F WEST VIRGINIA VIRONMENTAL PROTECTION OF OIL AND GAS POSAL & RECLAMATION PLAN	
Operator Name Consolidation Coal Company	OP Code 10950	
Watershed (HUC 10) SOUTH FORK FISHING CREEK	Quadrangle FOLSOM, WV 7.5'	
Do you anticipate using more than 5,000 bbls of water to com Will a pit be used? Yes No	plete the proposed well work? Yes No	
If so, please describe anticipated pit waste:		
Will a synthetic liner be used in the pit? Yes	No 🖌 If so, what ml.?	
Proposed Disposal Method For Treated Pit Wastes:	Office of Cli und B	100
Land Application (if selected provi		
Underground Injection (UIC Perm Reuse (at API Number	nit Number)	
Off Site Disposal (Supply form W Other (Explain Tanks, see attached	W-9 for disposal location) Environmental France	lan.
Will closed loop systembe used? If so, describe: Yes. Gel cir		
Drilling medium anticipated for this well (vertical and horizor	ntal)? Air, freshwater, oil based, etc. Gel or Cement	
-If oil based, what type? Synthetic, petroleum, etc		
Additives to be used in drilling medium? Bentonite, Bicarbonate	e of Soda	
Drill cuttings disposal method? Leave in pit, landfill, removed	d offsite, etc. Shaker cutting buried on site.	
-If left in pit and plan to solidify what medium will b	be used? (cement, lime, sawdust) N/A	
-Landfill or offsite name/permit number? N/A		
	Gas of any load of drill cuttings or associated waste rejected at any ed within 24 hours of rejection and the permittee shall also disclose	

I certify that I understand and agree to the terms and conditions of the GENERAL WATER POLLUTION PERMIT issued on April 1, 2016, by the Office of Oil and Gas of the West Virginia Department of Environmental Protection. I understand that the provisions of the permit are enforceable by law. Violations of any term or condition of the general permit and/or other applicable law or regulation can lead to enforcement action.

I certify under penalty of law that I have personally examined and am familiar with the information submitted on this application form and all attachments thereto and that, based on my inquiry of those individuals immediately responsible for obtaining the information, I believe that the information is true, accurate, and complete. I am aware that there are significant penalties for submitting false information, including the possibility of fine or imprisonment.

Company Official Signature David Roddy	
Company Official Title Project Engineer	
Subscribed and sworn before me this 21 day of September	Notary Public State OF West Virginia
My commission expires June 20, 2022	RICHARD WALTON S20 PROSPECT AVE FAIRMONT, WV 20654 MY COMM. EXP. JUNE 20, 2022

Form WW-9				47 -103 -01 066 P 11/16/2018
		Operator's W	ell No.	
Proposed Revegetation Treatm	ent: Acres Disturbed 1	Preveg etation pl	ł	
Lime 3	Tons/acre or to correct	t to pH 6.0		
Fertilizer type 10-20	-20 or equivalent			
Fertilizer amount 500)	lbs/acre		
Mukh 2		_Tons/acre		
		Seed Mixtures		
Tem	porar y	Perma	nent	
Seed Type	lbs/acre	Seed Type	lbs/acre	
See Attachment	100	See Attachment	100	<u>.</u>
Attach:				-
Maps(s) of road, location, pit a provided). If water from the pit	t will be land applied, pro- e land application area.	application (unless engineered plans includ vide water volume, include dimensions (L,	ling this info have been W, D) of the pit, and dime	■ nsions
Maps(s) of road, location, pit a provided). If water from the pit (L, W), and area in acres, of the Photocopied section of involve	t will be land applied, pro- e land application area, d 7.5' topographic sheet.	vide water volume, include dimensions {L,	W, D) of the pit, and dime	-
Maps(s) of road, location, pit a provided). If water from the pit (L, W), and area in acres, of the Photocopied section of involve Plan Approved by:	t will be land applied, pro- e land application area. ed 7.5' topographic sheet. ek M. Haught	vide water volume, include dimensions (L,	W, D) of the pit, and dime	-
Maps(s) of road, location, pit a provided). If water from the pit (L, W), and area in acres, of the Photocopied section of involve Plan Approved by:	t will be land applied, pro- e land application area. ed 7.5' topographic sheet. ek M. Haught	vide water volume, include dimensions {L,	W, D) of the pit, and dime	-
Maps(s) of road, location, pit a provided). If water from the pit (L, W), and area in acres, of the Photocopied section of involve Plan Approved by:	t will be land applied, pro- e land application area. ed 7.5' topographic sheet. ek M. Haught	vide water volume, include dimensions (L,	W, D) of the pit, and dime	-
Maps(s) of road, location, pit a provided). If water from the pit (L, W), and area in acres, of the Photocopied section of involve Plan Approved by:	t will be land applied, pro- e land application area. ed 7.5' topographic sheet. ek M. Haught	vide water volume, include dimensions (L,	W, D) of the pit, and dime	-
Maps(s) of road, location, pit a provided). If water from the pit (L, W), and area in acres, of the Photocopied section of involve Plan Approved by:	t will be land applied, pro- e land application area. ed 7.5' topographic sheet. ek M. Haught	vide water volume, include dimensions (L,	W, D) of the pit, and dime	-
Maps(s) of road, location, pit a provided). If water from the pit (L, W), and area in acres, of the Photocopied section of involve Plan Approved by:	t will be land applied, pro- e land application area. ed 7.5' topographic sheet. ek M. Haught	vide water volume, include dimensions (L,	W, D) of the pit, and dime	-
Maps(s) of road, location, pit a provided). If water from the pit (L, W), and area in acres, of the Photocopied section of involve Plan Approved by:	t will be land applied, pro- e land application area. ed 7.5' topographic sheet. ek M. Haught	vide water volume, include dimensions (L,	W, D) of the pit, and dime	-
Maps(s) of road, location, pit a provided). If water from the pit (L, W), and area in acres, of the Photocopied section of involve Plan Approved by:	t will be land applied, pro- e land application area. ed 7.5' topographic sheet. ek M. Haught	vide water volume, include dimensions (L,	W, D) of the pit, and dime	-

47-103-010661 11/16/2018

Consolidation Coal Company Northern West Virginia Operations 1 Bridge Street Monongah, WV 26554

 phone:
 304-534-4748

 fax:
 304-534-4739

 e-mail:
 ronnieharsh@consolenergy.com

 web:
 www.coalsource.com

*Name: RONNIE HARSH *title: Project Engineer

April. 7, 2014

Department of Environmental Protection Office of Oil and Gas 601 57th Street, SE Charleston, WV 25304-2345 Phone: (304) 926-0499 Fax: (304) 926-0452

To Whom It May Concern:

As per the Department of Environmental Protection, Office of Oil and Gas request, Consolidation Coal Company, Northern West Virginia Operations, submits the following procedures utilizing pit waste.

Upon submitting a well work application (without general permit for Oil and Gas Pit Waste Discharge Application), Consolidation Coal Company, Northern West Virginia Operations, will construct no pits, but instead will use mud tanks to contain all drilling muds.

Once the well is completed, that material (minus the cave material) will be trucked to the next well to be plugged or to DEP impoundment facilities number U-78-83, U-104-83, or U-1011-93.

Sincerely,

Roma Nund

Ronnie Harsh Project Engineer

RECEIVED Office of Cil and Gas

SEP 2 6 2018

WV Department of Environmental Protection

HARD

Ø0 Ø0

7

25

DORM

5

NOTICE TO CONSUMERS "Notice: Arbitration/conciliation/mediation required by several states. Under the seed laws of several states, arbitration, mediation, or conditation is required as a prorequisite to maintaining a legal action based upon the failure of seed, to which this action based upon the failure of seed, to which this notice is attached, to produce as represented. The consumer shall file a complaint (sworn for AP, FL, IN, MS, SC, TX, WA; signed only CA, IO, NO, SD) along with the required ting fee (where applicable) with the Commissioner/Director/Secretary of Agriculture, Seed Commissioner (IN), or Chief Activaliture Others within such time as to normit Agricultural Officer within such time as to permit inspection of the crops, plants, or trees by the designated agency and the seedsman from whom the seed was purchased. A copy of the complaint shall be sent to the selfer by certified or registered mail or as otherwise provided by state statue."

NOTICE TO BUYER: WE WARRANT THAT SEEDS WE SELL WILL CONFORM TO THE LABEL DESCRIPTION REQUIRED UNDER STATE AND FEDERAL LAWS, WITHIN RECOGNIZED TOLERANCES. WE MAKE NO WARRANTIES, EXPRESSED OR IMPLIED, OF MERCHANTABILITY, FITNESS FOR PURPOSE, OR OTHERWISE, WHICH WOULD EXTEND BEYOND SUCH DESCRIPTIONS, AND IN ANY EVENT OUR LIABILITY FOR BREACH OF ANY WARRANTY OR CONTRACT WITH RESPECT TO SUCH SEED IS LIMITED TO THE PURCHASE PHICE OF SUCH ISFEDS.

* 1064 E MAIN HWY 60 HOUSE #2 * MOREHEAD KY 40351 * AMS # 4923



90 85

85 85

60

ŌŌ

ORG OR OR

0Ŕ Or

cań Can

OŔ

896392-31 .00 .60 .40 .40 .83 .83 .91

MIXTURE-CORSTAL SEED 2015 LOT NO:7M1000 CROP: 58 INERT: INERT: 1.56 NET kind Annual RYEGRASS HARDGRASS COATING MATERIAL PERENNIAL RYEGRASS LOVER OATING MATERIAL MOTH BIRDSFOOT TREFOIL CORTING MATERIAL LADINO CLOVER CORTING MATERIAL

VARIETY MAGNUM POTOMAC	
l inn Not stated	
CLIMAX Not stateo	
SEMINOLE	

WT 50 WEED SEED:

.26

Memo Treatments

NOXIOUS WEEDS PER LB:

RECEIVED Office of Oil and Gas

SEP 2 6 2018

WV Department of Environmental Protection

47-103-01066 P 11/16/2018

WW-9- GPP Rev. 5/16

N/A

	age		of
API Number 47 -	103	-	01066
Operator's Well No	. 7	21	5

Quad: FOLSOM, WV 7.5'

STATE OF WEST VIRGINIA DEPARTMENT OF ENVIRONMENTAL PROTECTION OFFICE OF OIL AND GAS GROUNDWATER PROTECTION PLAN

Operator Name: CONSOLIDATION COAL COMPANY

Watershed (HUC 10): SOUTH FORK FISHING CREEK

Farm Name:

 List the procedures used for the treatment and discharge of fluids. Include a list of all operations that could contaminate the groundwater.

2. Describe procedures and equipment used to protect groundwater quality from the list of potential contaminant sources above.

 List the closest water body, distance to closest water body, and distance from closest Well Head Protection Area to the discharge area.

4. Summarize all activities at your facility that are already regulated for groundwater protection.

THICE IVED

SEP 2 6 2018

5. Discuss any existing groundwater quality data for your facility or an adjacent property.

Volto remaining

47-103-01066P 11/16/2018

WW-9- GPP Rev. 5/16

Γ

Pa	Page		of	
API Number 47	103		01066	
Operator's Well No.				

:	
t já	

6. Provide a statement that no waste material will be used for deicing or fill material on the property.

-	
∟ 7.	Describe the groundwater protection instruction and training to be provided to the employees. Job procedures shall provide direction on how to prevent groundwater contamination.

8. Provide provisions and frequency for inspections of all GPP elements and equipment.

Signature:

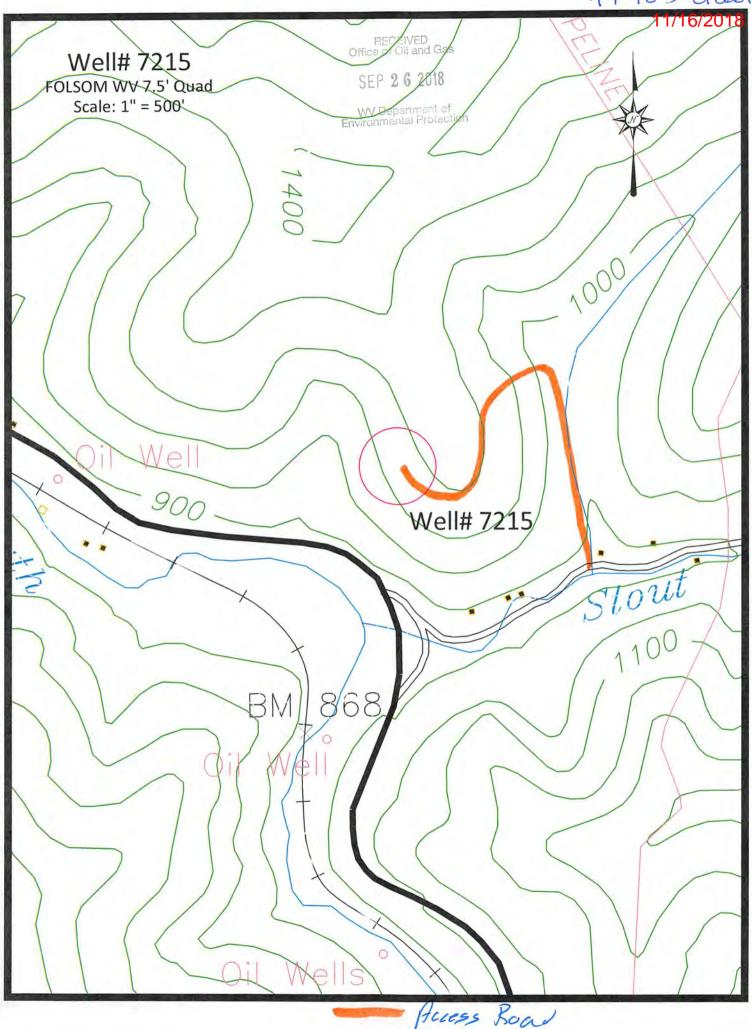
Date: _____

RECEIVED Office of Oil and Gas

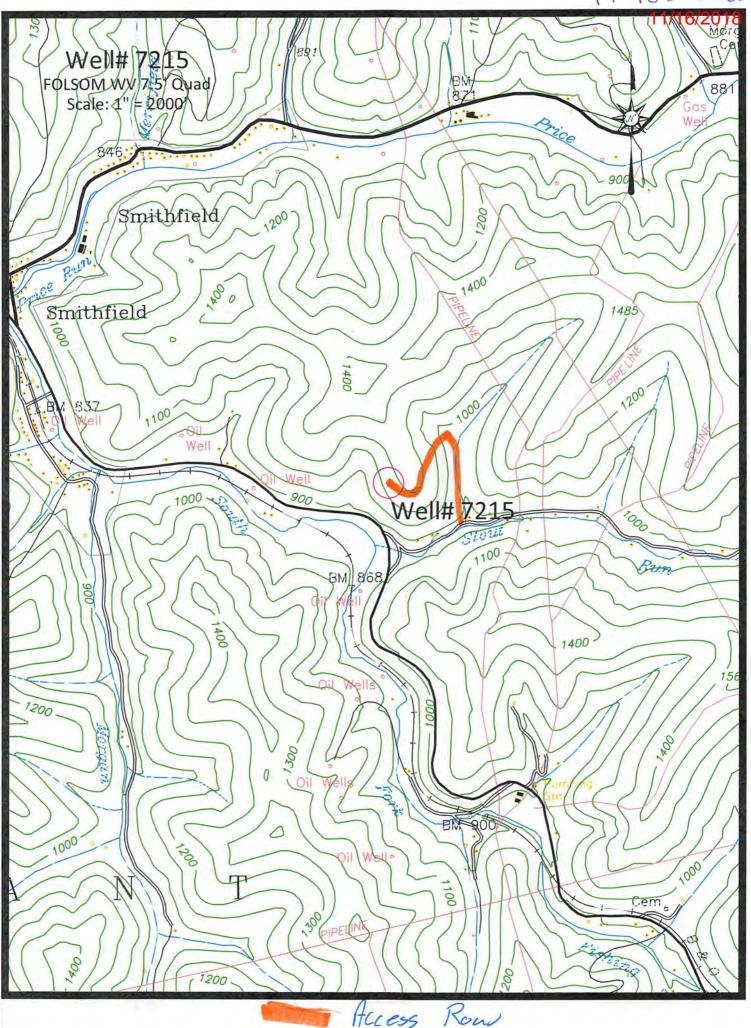
SEP 2 6 2018

WV Department of Environmental Protection

47-103-01066P



47-103-01066P



47-103-01065t 11/16/2018

	a Department of Office of Oi VELL LOCATIO	l and Gas	Protection
	03-01066	WELL NO.:	7215
FARM NAME: B	. W. PETERS	ON	
RESPONSIBLE PAR	TY NAME: CONS	OLIDATION COA	L COMPANY
COUNTY: W	ETZEL	DISTRICT: GF	RANT
QUADRANGLE:	OLSOM WV	7.5'	
SURFACE OWNER:	JAMES E. &	GARY B. TUC	CKER
ROYALTY OWNER			
UTM GPS NORTHI	NG: 4,371,484	4 m	
UTM GPS EASTING	539,162 n	GPS ELEVATI	ion: 342 m
preparing a new well le	named above has chose ocation plat for a pluggi of Oil and Gas will not ents:	ng permit or assigned A	PI number on the

- 1. Datum: NAD 1983, Zone: 17 North, Coordinate Units: meters, Altitude: height above mean sea level (MSL) meters.
- 2. Accuracy to Datum 3.05 meters
- 3. Data Collection Method:

Survey grade GPS X : Post Processed Differential

Real-Time Differential X

Mapping Grade GPS : Post Processed Differential

Real-Time Differential

4. Letter size copy of the topography map showing the well location. I the undersigned, hereby certify this data is correct to the best of my knowledge and belief and shows all the information required by law and the regulations issued and

prescribed by the Office of Oil and Gas.

Signature

Professional Surveyor

Title

SEPTEMBER 19, 2018

Office-of Culand Gas

SEP 2 6 2018

WW Concerned of

Environmental Protection

Date

