

west virginia department of environmental protection

Office of Oil and Gas 601 57th Street, S.E. Charleston, WV 25304 (304) 926-0450 fax: (304) 926-0452

Austin Caperton, Cabinet Secretary www.dep.wv.gov

Friday, April 20, 2018 WELL WORK PERMIT Vertical / Plugging

CONSOLIDATION COAL COMPANY 1 BRIDGE STREET

MONONGAH, WV 265540000

Re: Permit approval for 7140 47-103-01872-00-00

This well work permit is evidence of permission granted to perform the specified well work at the location described on the attached pages and located on the attached plat, subject to the provisions of Chapter 22 of the West Virginia Code of 1931, as amended, and all rules and regulations promulgated thereunder, and to any additional specific conditions and provisions outlined in the pages attached hereto. Notification shall be given by the operator to the Oil and Gas Inspector at least 24 hours prior to the construction of roads, locations, and/or pits for any permitted work. In addition, the well operator shall notify the same inspector 24 hours before any actual well work is commenced and prior to running and cementing casing. Spills or emergency discharges must be promptly reported by the operator to 1-800-642-3074 and to the Oil and Gas Inspector.

Please be advised that form WR-35, Well Operators Report of Well Work is to be submitted to this office within 90 days of completion of permitted well work, as should form WR-34 Discharge Monitoring Report within 30 days of discharge of pits, if applicable. Failure to abide by all statutory and regulatory provisions governing all duties and operations hereunder may result in suspension or revocation of this permit and, in addition, may result in civil and/or criminal penalties being imposed upon the operators.

Per 35 CSR 4-5.2.g this permit will expire in two (2) years from the issue date unless permitted well work is commenced. If there are any questions, please feel free to contact me at (304) 926-0450.

Operator's Well Number: 7140

Farm Name: MICHAEL W. & ANGIE LEE

James A. Martin

Chief

U.S. WELL NUMBER: 47-103-01872-00-00

Vertical Plugging
Date Issued: 4/20/2018

PERMIT CONDITIONS

West Virginia Code §22-6-11 allows the Office of Oil and Gas to place specific conditions upon this permit. Permit conditions have the same effect as law. <u>Failure to adhere to the specified permit conditions may result in enforcement action.</u>

CONDITIONS

- 1. All pits must be lined with a minimum of 20 mil thickness synthetic liner.
- 2. In the event of an accident or explosion causing loss of life or serious personal injury in or about the well or while working on the well, the well operator or its contractor shall give notice, stating the particulars of the accident or explosion, to the oil and gas inspector and the Chief within twenty-four (24) hours.
- 3. Well work activities shall not constitute a hazard to the safety of persons.

WW-4B Rev. 2/01

1) Date	MARCH	30	,	20	18	
2) Opera	tor's					
Well	No.	714	40			
3) API W	ell No.	47-	103	_	01872	

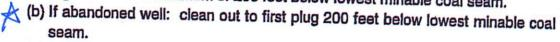
	STATE OF WEST VIRGINIA DEPARTMENT OF ENVIRONMENTAL PROTECTION OFFICE OF OIL AND GAS
	APPLICATION FOR A PERMIT TO PLUG AND ABANDON
4)	Well Type: Oil X / Gas / Liquid injection / Waste disposal / (If "Gas, Production or Underground storage) Deep / Shallow
5)	Location: Elevation 965.00' Watershed SOUTH FORK FISHING CREEK District GRANT County WETZEL Quadrangle FOLSOM, WV 7.5'
6)	Well Operator Address Address CONSOLIDATION COAL COMPANY 1 BRIDGE STREET MONONGAH, WV 26554 7) Designated Agent DAVID RODDY Address 1 BRIDGE STREET MONONGAH, WV 26554
8)	Oil and Gas Inspector to be notified 9) Plugging Contractor Name DEREK HAUGHT Name Address P.O. BOX 85 Address
	SMITHVILLE, WV 26178
10)	Work Order: The work order for the manner of plugging this well is as follows: SEE EXHIBIT NO. MSHA 101C EXEMPTION
C UUUS COO	
and the same of th	fication must be given to the district oil and gas inspector 24 hours before permitted can commence.
Work	order approved by inspector

EXHIBIT NO.1

From the experience and technology developed since 1970 in plugging oil and gas wells for mining through, Consolidation Coal's Northern West Virginia Operations will utilize the following method to plug all future wells.

SOLID PLUG METHOD

(a) If active well: clean out to total depth and plug back according to state regulations to a minimum of 200 feet below lowest minable coal seam.



(c) Circulate through tubing or drill steel an expanding Class A cement plug from a minimum of 200 feet below minable coal seam to a point 100 feet above minable coal.

Circulate through tubing or drill steel an expanding Class A cement plug from 100 feet above coal seam to surface.

A monument will be installed with API No. and stating "solid plug".

THAS WELL HAS BEEN PREVIOUSLY PLUGGED.

DMH 4/18/18

U.S. Department of Labor

Mine Safety and Health Administration 4015 Wilson Boulevard Arlington, Virginia 22203-1984



JUL 13 2001

In the matter of Consolidation Coal Company Robinson Run No. 95 I.D. No. 46-01318 Petition for Modification

Docket No. M-2001-015-C

PROPOSED DECISION AND ORDER

On February 6, 2001, a petition was filed seeking a modification of the application of 30 CFR 75.1700 to Petitioner's Robinson Run No. 95 Mine. The Petitioner alleges that the alternative method outlined in the petition will at all times guarantee no less than the same measure of protection afforded by the standard.

The alternative method proposed by the petitioner is similar to that approved under similar petitions for modification with the exception of certain terms and conditions. Specifically, the District Manager has the authority to allow mining within 300 feet without plugging, and to accept wells cleaned and plugged prior to the effective date of this Order if the plugging methods are documented and meet the terms and conditions of this Order.

MSHA personnel conducted an investigation of the petition and filed a report of their findings and recommendations with the Administrator for Coal Mine Safety and Health. After a careful review of the entire record, including the petition and MSHA's investigative report and recommendation, this Proposed Decision and Order (PDO) is issued.

Finding of Fact and Conclusion of Law

The alternative method proposed by the Petitioner (as amended by MSHA) will at all times guarantee no less than the same measure of protection afforded the miners under 30 CFR 75.1700.

The petitioner reports that more than 550 oil and gas wells have been plugged and more than 475 plugged wells have been successfully mined through since the company first received modifications to the application of the standard at several of its other mines. Further, the petitioner adopted the special terms and condition MSHA imposed in Docket No. M-1990-066-C for the Shoemaker Mine. The petitioner plans to clean out and plug all wells including those with existing plugging affidavits, prior to mining through.

Typically, the wells are less than 2000 feet deep. The Robinson Run No. 95 Mine is extracting coal on the Pittsburgh Coal Seam. There are old workings on the coal seams above, and coal seams which are greater than 24 inches thick both above and below the current mine workings at various locations. Generally, the Pittsburgh Coal Seam is 200 to 700 feet from the surface depending upon the topography. The majority of the wells which will be plugged were drilled before 1930 prior to enactment of any drilling or plugging standards. Also, many of the well were abandoned before federal or state regulations became effective.

Unless the existing records show that an abandoned well was plugged using techniques equivalent to this proposed decision and order's terms and condition, and that information is submitted and accepted in accordance with Paragraph 2(s) as providing the required level of safety by the District Manager, the well shall be again cleaned, inadequate plugging materials drilled out and the well plugged in accordance with the terms and conditions of this proposed decision and order before such wells may be cut through or approached within the allowed limits. The summary information provided by the petition suggests that special attention to securing and interpreting the suite of drill logs required by Paragraph 1(a)(4) is needed to ensure that, at a minimum, the expanding cement plug extends from at least 200 feet below the lowest minable seam through 100 feet above the highest minable seam, unless the seams are separated by an interval greater than 300 feet, in which case each seam may be plugged individually.

On the basis of the petition and the findings of MSHA's investigation, Consolidation Coal Company is granted a modification of the application of 30 CFR 75.1700 to its Robinson Run No. 95 Mine. The mine is currently plugging and cutting through oil and gas wells using the special terms and conditions granted in the Proposed Decision and Order for Docket No. M-1979-261-C finalized August 18, 1980. This PDO will supercede the terms and conditions of that Order when it becomes effective.

<u>ORDER</u>

Wherefore, pursuant to the authority delegated by the Secretary of Labor to the Administrator for Coal Mine Safety and Health, and pursuant to Section 101(c) of the Federal Mine Safety and Health Act of 1977, 30 U.S.C., sec. 811(c), it is ordered that Consolidation Coal Company's Petition for Modification of the application of 30 CFR 75.1700 at the Robinson Run No. 95 Mine is hereby:

GRANTED, for mining through or near (whenever the safety barrier diameter is reduced to a distance less than the District Manager would approve pursuant to Section 75.1700) plugged oil or gas wells penetrating the Pittsburgh seam and other minable coal seams, conditioned upon compliance with the following terms and conditions:

- 1. Procedures to be utilized when plugging oil or gas wells.
 - a. <u>Cleaning out and preparing oil and gas wells.</u>
 Prior to plugging an oil or gas well, the following procedure shall be followed:
 - (1) A diligent effort shall be made to clean the borehole to the original total depth. If this depth cannot be reached, the borehole shall be cleaned out to a depth which would permit the placement of at least 200 feet of expanding cement below the base of the lowest minable coal bed.
 - (2) When cleaning the borehole, a diligent effort shall be made to remove all the casing in the borehole. If it is not possible to remove all casing, the casing which remains shall be perforated, or ripped, at intervals spaced close enough to permit expanding cement slurry to infiltrate the annulus between the casing and the borehole wall for a distance of at least 200 feet below the base of the lowest minable coal bed.
 - (3) If the cleaned-out borehole produces gas, a mechanical bridge plug shall be placed in the borehole in a competent stratum at least 200 feet below the base of the lowest minable coal bed, but above the top of the uppermost hydrocarbon-producing stratum. If it is not possible to set a mechanical bridge plug, a substantial brush plug may be used in place of the mechanical bridge plug.
 - (4) A suite of logs shall be made consisting of a caliper survey, directional deviation survey, and log(s) suitable for determining the top and bottom of the lowest minable coal bed and

potential hydrocarbon producing strata and the location for the bridge plug.

- (5) If the uppermost hydrocarbon-producing stratum is within 200 feet of the base of the lowest minable coal bed, properly placed mechanical bridge plugs or a suitable brush plug described in Subparagraph (a) (3) shall be used to isolate the hydrocarbon producing stratum from the expanding cement plug.

 Nevertheless, a minimum of 200 feet of expanding cement shall be placed below the lowest minable coal bed.
- (6) The wellbore shall be completely filled and circulated with a gel that inhibits any flow of gas, supports the walls of the borehole, and increases the density of the expanding cement. This gel shall be pumped through open-end tubing run to a point approximately 20 feet above the bottom of the cleaned out area of the borehole or bridge plug.
- b. <u>Plugging oil or gas wells to the surface.</u> The following procedures shall be utilized when plugging gas or oil wells to the surface:
 - (1) A cement plug shall be set in the wellbore by pumping an expanding cement slurry down the tubing to displace the gel and fill the borehole to the surface. (As an alternative, the cement slurry may be pumped down the tubing so that the borehole is filled with Portland cement or a Portland cement-fly ash mixture from a point approximately 100 feet above the top of the lowest minable coal bed to the surface with an expanding cement plug extending from at least 200 feet below the lowest minable coal bed to the bottom of the Portland cement.) There shall be at least 200 feet of expanding cement below the base of the lowest minable coal bed.
 - (2) A small quantity of steel turnings, or other small magnetic particles, shall be embedded in the top of the cement near the surface to serve as a permanent magnetic monument of the borehole.

- c. Plugging oil or gas wells using the vent pipe method. The following procedures shall be utilized when using the vent pipe method for plugging oil and gas wells:
 - (1) A 4%-inch or larger vent pipe shall be run into the wellbore to a depth of 100 feet below the lowest minable coal bed and swedged to a smaller diameter pipe, if desired, which will extend to a point approximately 20 feet above the bottom of the cleaned out area of the borehole or bridge plug.
 - (2) A cement plug shall be set in the wellbore by pumping an expanding cement slurry, Portland cement, or a Portland cement-fly ash mixture down the tubing to displace the gel so that the borehole is filled with cement. The borehole and the vent pipe shall be filled with expanding cement for a minimum of 200 feet below the base of the lowest minable coal bed. The top of the expanding cement shall extend upward to a point approximately 100 feet above the top of the lowest minable coal bed.
 - (3) All fluid shall be evacuated from the vent pipe to facilitate testing for gases. During the evacuation of fluid, the expanding cement shall not be disturbed.
 - (4) The top of the vent pipe shall be protected to prevent liquids or solids from entering the wellbore, but permit ready access to the full internal diameter of the vent pipe when necessary.
- d. <u>Plugging oil</u> and gas wells for use as degasification boreholes. The following procedures shall be utilized when plugging oil or gas wells for subsequent use as degasification boreholes:
 - (1) A cement plug shall be set in the wellbore by pumping an expanding cement slurry down the tubing to displace the gel and provide at least 200 feet of expanding cement below the lowest minable coal bed. The top of the

expanding cement shall extend upward to a point above the top of the coal bed being mined. This distance shall be based on the average height of the roof strata breakage for the mine.

- (2) To facilitate methane drainage, degasification casing of suitable diameter, slotted or perforated throughout its lower 150 to 200 feet, shall be set in the borehole to a point 10 to 30 feet above the top of the expanding cement.
- (3) The annulus between the degasification casing and the borehole wall shall be cemented from a point immediately above the slots or perforations to the surface.
- (4) The degasification casing shall be cleaned out for its total length.
- (5) The top of the degasification casing shall be fitted with a wellhead equipped as required by the District Manager. Such equipment may include check valves, shut-in valves, sampling port, flame arrestor equipment, and security fencing.
- 2. The following cut-through procedures (a-t) apply whenever the petitioner reduces the safety barrier diameter to a distance less than the District Manager would approve pursuant to Section 75.1700 or proceeds with an intent to cut through a plugged well:
 - a. Prior to reducing the safety barrier to a distance less than the District Manager would approve pursuant to Section 75.1700 or proceeding with an intent to cut through a plugged well, the operator shall notify the District Manager or his designee.
 - b. The MSHA District Manager or designee may conduct a conference prior to mining through any plugged well to review and approve the specific procedures for mining through the well. Representatives of the operator, the representative of the miners, and the appropriate State agency shall be informed, within a reasonable time prior to the conference, and be given an opportunity to attend

and participate. This meeting may be called by the operator.

- c. Mining in close proximity to or through a plugged well shall be done on a shift approved by the District Manager or designee.
- d. The District Manager or designee, representative of the miners, and the appropriate State agency shall be notified by the operator in sufficient time prior to the mining through operation in order to have an opportunity to have representatives present.
- e. When using continuous mining equipment, drivage sights shall be installed at the last open crosscut near the place to be mined to ensure intersection of the well. The drivage sites shall not be more than 50 feet from the well. When using longwall mining methods, drivage sights shall be installed on 10-foot centers for a distance of 50 feet in advance of the well bore. The drivage sights shall be installed in the headgate and tailgate.
- f. Firefighting equipment, including fire extinguishers, rock dust, and sufficient fire hose to reach the working face area of the mining through shall be available when either the conventional or continuous mining method is used. The fire hose shall be located in the last open crosscut of the entry or room. All fire hoses shall be ready for operation during the mining through.
- g. Sufficient supplies of roof support and ventilation materials shall be available and located at the last open crosscut. In addition, an emergency plug and/or plugs shall be available in the immediate area of the cut through.
- h. The quantity of air required by the approved mine ventilation plan, but not less than 6,000 cubic feet of air per minute for scrubber equipped continuous miners or not less than 9,000 cubic feet per minute for continuous miner sections using auxiliary fans or line brattice only, shall be used to ventilate the working face during the mining through operation. The quantity of air

required by the ventilation plan, but not less than 30,000 cfm, shall reach the working face of each future longwall during the mine-through operation.

- i. Equipment shall be checked for permissibility and serviced on the shift prior to mining through the well.
- j. The methane monitor(s) on the continuous mining machine or the longwall shear and face shall be calibrated on the shift prior to mining through the well.
- k. When mining is in progress, tests for methane shall be made with a hand-held methane detector at least every 10 minutes from the time that mining with the continuous mining machine is within 30 feet of the well until the well is intersected and immediately prior to mining through. When mining with longwall mining equipment, the tests for methane shall be made at least every 10 minutes when the longwall face is within 10 feet of the well. During the actual cutting through process, no individual shall be allowed on the return side until mining through has been completed and the area has been examined and declared safe.
- When using continuous mining methods, the working place shall be free from accumulations of coal dust and coal spillages, and rock dust shall be placed on the roof, rib and floor to within 20 feet of the face when mining through or near the well on the shift or shifts during which the cut through will occur. On longwall sections rock dusting shall be conducted and placed on the roof, rib, and floor up to both headgate and tailgate gob.
- m. When the wellbore is intersected, all equipment shall be deenergized and the place thoroughly examined and determined safe before mining is resumed. Any well casing shall be removed and no open flame shall be permitted in the area until adequate ventilation has been established around the wellbore.

- n. After a well has been intersected and the working place determined safe, mining shall continue inby the well a sufficient distance to permit adequate ventilation around the area of the wellbore.
- o. No person shall be permitted in the area of the mining through operation except those actually engaged in the operation, company personnel, representatives of the miners, personnel from MSHA, and personnel from the appropriate State agency.
- p. The mining through operation shall be under the direct supervision of a certified official. Instructions concerning the mining through operation shall be issued only by the certified official in charge.
- q. MSHA personnel may interrupt or halt the mining through operation when it is necessary for the safety of the miners.
- r. A copy of the petition shall be maintained at the mine and be available to the miners.
- s. The Petitioner shall file a plugging affidavit setting forth the persons who participated in the work, a description of the plugging work, and a certification by the Petitioner that the well has been plugged as described.
- t. Within 60 days after this PDO becomes final, the Petitioner shall submit proposed revisions for its approved 30 CFR Part 48 training plan to the Coal Mine Safety and Health District Manager. These proposed revisions shall include initial and refresher training regarding compliance with the terms and conditions stated in the PDO.

Any party to this action desiring a hearing on this matter must file in accordance with 30 CFR 44.14, within 30 days. The request for hearing must be filed with the Administrator for Coal Mine Safety and Health, 4015 Wilson Boulevard, Arlington, Virginia 22203.

If a hearing is requested, the request shall contain a concise summary of position on the issues of fact or law desired to be raised by the party requesting the hearing, including specific objections to the proposed decision. A party other than Petitioner who has requested a hearing shall also comment upon all issues of fact or law presented in the petition, and any party to this action requesting a hearing may indicate a desired hearing site. If no request for a hearing is filed within 30 days after service thereof, the Decision and Order will become final and must be posted by the operator on the mine bulletin board at the mine.

Michael (./Lawless Deputy Administrator

for Coal Mine Safety and Health

objections to the proposed decision. A party other than Petitioner who has requested a hearing shall also comment upon all issues of fact or law presented in the petition, and any party to this action requesting a hearing may indicate a desired hearing site. If no request for a hearing is filed within 30 days after service thereof, the Decision and Order will become final and must be posted by the operator on the mine bulletin board at the mine.

Michael G./Lawless Deputy Administrator

for Coal Mine Safety and Health

Certificate of Service

I hereby certify that a copy of this proposed decision was served personally or mailed, postage prepaid, this 1.3 day of Tuled, 2001 to:

Robert M. Vukas, Esq. CONSOL, Inc. Consol Plaza 1800 Washington Road Pittsburgh, Pennsylvania 15241-1421

Addressee of Record Mr. James Siko, Superintendent Consolidation Coal Company Robinson Run No. 95 RT. 2, Box 152 Mannington, West Virginia 26582 Ms. Joyce A. Hanula United Mine Workers of America 8315 Lee Highway Fairfax, Virginia 22031-2215

SUSAN Y. LEE

Mine Safety and Health Technician

cc: Mr. Ronald L. Harris

Rev (5-01) WR-38 DATE: 03-December-02

"NOTE: Affidavit Revised 12-3-02"

API # 47-103-01872-P

STATE OF WEST VIRGINIA DEPARTMENT OF ENVIRONMENTAL PROTECTION OFFICE OF OIL AND GAS

AFFIDAVIT OF PLUGGING AND FILLING WELL

AFFIDAVIT SHOULD BE IN TRIPLICATE, one copy mailed to the Department, one copy to be retained by the Well Operator and the third copy (and extra copies if required) should be mailed to each coal operator at their respective addresses.

Farm name	_COEN, MICHAEL	. & ANGIE_Operato	r Well No.: Cod	n #1		
LOCATION	Elevation:	982 Feet	_Quadrangle: _	Fotsom		
	District Gran	nt	County	Wetzel		
	Labtude7310	Feet South of	39_Deg3	0_Min 00 Sec		
	Longitude:799	0Feet West o	x/80Deg	30Min00Sec	C .	
Well Type	OIL _X_ GAS					
Company	Unknown - DEP (Contract Plugging	Cost Operator	None	RECENTER	
, ,	1356 Hansford Stre		or Owner		Official O	
	Charleston, WV 25	5301	• • • • • • • • • • • • • • • • • • • •		, ,,,,,,,,,,,,,,,,,,,,,,,,,,,,,,,,,,,,,	
			Coal Operator			
Agent:	lames Martin		or Owner		The state of the s	
_	_				WI CHE THE	• •
Permit Issue	ed Date:02/21/20	102			Section	
			AFFIRALIST			
STATE	OF WEST VIRGINI		AFFIDAVIT			
	or treat valous.			•		
County	y	89				
Bdl Sh	reves and Da	wid Frank be	ing first duly se	om according to law de	nnge and say that they	
				ils and were employed		
well open	ator, and participa	ted in the work o	d physicia (and filling the above	e well, and Rodney	
Dillon, an	d David Belcher	Oil and Ga	s Inspector r	epresenting the Secre	etary say that said	
Work was c	commenced on th	be15th day	ofOctober_	, 2002, and that	the well was plugged	
	n the following mai					
TYPE	FROM	TO		IPE REMOVED	LEFT	
Cament 60:		115 feet	None fo	und in well bore	<u> </u>	
Cement 40:	sx 62 feet	Surface	l l		"Metal Plat wAPI 2feet	
					under Ground Lovel and	
			i		3 feet 7 csg welded to	
					plat underneath in	
					wellbore	
			- L D.// OF		*Offset API monument	
		 		son out to 510 feet	Ciara and ciara	
				saring 74 degrees		
				4/ feet.	payment inspaces service	
Danner	no of monument	*Underground Al	عدد الأملس المام ال	ADI manumont	caving of wellbore wells and that the work of	
Minimum an	d filling and well we	Urborground Al	רון אונגון שמקטוז קובקן. מחודה איבה אל	October, 2002_	man frank frank avorat on	
And furti	her dependents saith	not	_2001_ GSF CI _	, 2002_		
		me this day	e od	19	Office of Oil a	En
0				······································	of Oil	ind o-
My commit	ssion expires:				100	".u Ga
•					APR 1 3 2	2010
		Notary Public			• •	
	(. 1 72			WV Departme Environmental Pro	
Oil and (3as Inspector	a d N D A	har David	Belcher	~ ivironmental b	nt of
					WV Departme Environmental Pro	rection

Rev (5-01) WR-38 DATE **01-November-02**

API # 47-103-01872-P

STATE OF WEST VIRGINIA DEPARTMENT OF ENVIRONMENTAL PROTECTION OFFICE OF OIL AND GAS

AFFIDAVIT OF PLUGGING AND FILLING WELL

AFFIDAVIT SHOULD BE IN TRIPLICATE, one copy mailed to the Department, one copy to be retained by the Well Operator and the third copy (and extra copies if required) should be mailed to each coal operator at their respective addresses.

	Etevation District Gran		Quadrangle	Folsom Wetzel		
			County		RECEIVED GRE	
				30Min00_	Sec Office of Ca & Cas	
			o,		NOV 0 4 2002	
Ven Type C	OIL _X GAS _				MOA O 1	
					WV Department of Environmental Profession	
			Cost Operator	None	ENVIOLITED BY CO.	
	356 Hensford Stro		or Owner			ļ
C	harleston, WV 25	KUI	Cani Oanento	•		ļ
ceci le	mas Martin		or Owner			i
			O Carlo			- 1
emut Issued	Date _02/21/20	02				i
			AFFIDAVIT			i
	WEST VIRGINIA	•				1
County of	Wistzei	88.				
	_		_			1
Ball Sivre	wesand_0	evid Frank	being first duly	sworn according to	law depose and say that)
					employed by the above	ŀ
						i
China was	Copuration, and pu	nicapation of the	work or proggarę) and mungine (above well, and _Rodney	1
Dillon, and	David Belcher	Onl and (Gas Inspector i	epresenting the S	iecretary, say that ead	
Dillon and work was co	David Belcher mmenced on th	Oxl and (Gas Inspector i	epresenting the S	above well, and _Rodney lecrotary, say that said that the well was plugged	
Dillon. and rork was co and falled in	David Belcher mmenced on th the following men	Oxland (e 15th de ner	Gas inspector in orOctober_	epresonting the S	ecrotory, say that said that the well was plugged	
Dillon. and work was co and ficied in TYPE	David Belcher Instrumenced on the the following men FROM	Oil and (e15th da inerTO	Gas Inspector in October_	epresenting the S 2002 and the PIPE REMOVED	iecretary, say that ead	
Dillon and rork was co and feled in TYPE Cement 60sx	David Belcher Immenced on the the forlowing men FROM 500 feet	Ox and (e15thda inerTO 115 feet	Gas Inspector in October_	epresonting the S	ecrotory, say that said that the well was plugged LEFT	
Dillon and rork was co and feled in TYPE Cement 60sx	David Belcher Immenced on the the forlowing men FROM 500 feet	Oil and (e15th da inerTO	Gas Inspector in October_	epresenting the S 2002 and the PIPE REMOVED	ecrotory, say that said that the well was plugged	
Dillon and work was co and felsed in TYPE Cement 60sx	David Belcher Immenced on the the forlowing men FROM 500 feet	Ox and (e15thda inerTO 115 feet	Gas Inspector in October_	epresenting the S 2002 and the PIPE REMOVED	that the well was plugged LEFT Metal Plat WAPI 2feet under Ground Level and	
Dillon and work was co and felsed in TYPE Cement 60sx	David Belcher Immenced on the the forlowing men FROM 500 feet	Ox and (e15thda inerTO 115 feet	Gas Inspector in October_	epresenting the S 2002 and the PIPE REMOVED	that the well was plugged LEFT Metal Plat WAPI 2feet	
Dillon and work was co and felse in TYPE Cement 60sx	David Belcher Immenced on the the forlowing men FROM 500 feet	Ox and (e15thda inerTO 115 feet	Gas Inspector in October_	epresenting the S 2002 and the PIPE REMOVED	LEFT Metal Plat w/API 2feet under Ground Level and 3 feet 7*csg welded to	
Dillon and work was co and felse in TYPE Cement 60sx	David Belcher Immenced on the the forlowing men FROM 500 feet	Ox and (e15thda inerTO 115 feet	Gas Inspector in October_	epresenting the S 2002 and the PIPE REMOVED	LEFT Metal Plat w/API 2feet under Ground Level and 3 feet 7*csg welded to plat undermeath in	
Dillon and work was co and felsed in TYPE	David Belcher Immenced on the the forlowing men FROM 500 feet	Ox and (e15thda inerTO 115 feet	Gas Inspector in of October None for	epresenting the S 2002 and the PIPE REMOVED	that the well was plugged LEFT Metal Pist wAPI 2feet under Ground Level and 3 feet 7'csg welded to plat undermeath an wellbore Offset API monument	
Dillon and work was co and felse in TYPE Cement 60sx	David Belcher Immenced on the the forlowing men FROM 500 feet	Ox and (e15thda inerTO 115 feet	Gas Inspector in of October None for	epresenting the S 2002 and the PIPE REMOVED sund in well bore	that the well was plugged LEFT Metal Pist wAPI 2feet under Ground Level and 3 feet 7'csg welded to plat undermeath an wellbore Offset API monument	
Dillon and work was co and felse in TYPE Cement 60sx	David Belcher Immenced on the the forlowing men FROM 500 feet	Ox and (e15thda inerTO 115 feet	Gas Inspector in of October None for	epresenting the S 2002 and the PIPE REMOVED sund in well bore	that the well was plugged LEFT Metal Pist wAPI 2feet under Ground Level and 3 feet 7'csg welded to plat undermeath an wellbore Offset API monument	EIVE
Dillon and work was co and feled in TYPE Cement 60sx Cement 40sx	David Belcher_ mmenced on the following men FROM 500 feet 62 feet	Orland (e15th dainer TO115 feet Surface	Gas inspector in or October Name for Orill-Classes	epresenting the S 2002 and to PIPE REMOVED sund in well bore pan out to 510 feet	LEFT Metal Plat w/API 2feet under Ground Level and 3 feet 7'csg welded to plat undermeath in wellbore Offset API monument Clean out w/gs-mud REC system imposed sevel/ge of C	
Dillon and work was co and foliad in TYPE Cement 60sx Cement 40sx	David Belcher_ mmenced on the following men FROM 500 feet 62 feet	Orl and (e	Gas Inspector in of October October October October October Orill-Ck	epresenting the S 2002 and to PIPE REMOVED Build in well bore pain out to 510 foot	LEFT Metal Plat w/API 2feet under Ground Level and 3 feet 7'csg welded to plat undermeath in wellbore Offset API monument Clean out w/gs-mud REC system imposed sevel/ge of C	
Dillon and work was co and foliad in TYPE Cement 60sx Cement 40sx Description stugging and	David Belcher mmenced on the following men FROM 500 feet 62 feet	Orl and to a surface Underground / as completed on the	Gas Inspector in of October October October October October Orill-Ck	epresenting the S 2002 and to PIPE REMOVED sund in well bore pan out to 510 feet	LEFT Atetal Piet wAPI 2feet under Ground Level and 3 feet 7'csg welded to plat undermeath an wellbore Offset API monument Clean out wige-mud REC system imposed severalics of C	" an 3 20
Dillon, and york was cound felect in TYPE Cement 80sx Cement 40sx Description 4ugging and And further	David Belcher Immenced on the the following men FROM 500 feet 62 feet in of monument. filling said well well freeponents seath	Oil and to a street of the completed on the completed on the column of t	Gas Inspector in ofOctober_ None forOrill-Classes	epresenting the S 2002 and to	LEFT Atetal Piet wAPI 2feet under Ground Level and 3 feet 7'csg welded to plat undermeath an wellbore Offset API monument Clean out wige-mud REC system imposed severalics of C	" an 3 20
Dillon, and york was cound felect in TYPE Cement 80sx Cement 40sx Description 4ugging and And further	David Belcher Immenced on the the following men FROM 500 feet 62 feet in of monument. filling said well well freeponents seath	Oil and to a street of the completed on the completed on the column of t	Gas Inspector in ofOctober_ None forOrill-Classes	epresenting the S 2002 and to PIPE REMOVED Build in well bore pain out to 510 foot	LEFT Atetal Piet wAPI 2feet under Ground Level and 3 feet 7'csg welded to plat undermeath an wellbore Offset API monument Clean out wige-mud REC system imposed severalics of C	" an 3 20
Description Description Description And further Sworn and	David Belcher Immenced on the the following men FROM 500 feet 62 feet in of monument: filling said well well to deponents saith subscribe before	Otland (e15th dainer	Gas Inspector in ofOctober_ None forOrill-Classes	epresenting the S 2002 and to	LEFT Atetal Piet wAPI 2feet under Ground Level and 3 feet 7'csg welded to plat undermeath an wellbore Offset API monument Clean out wige-mud REC system imposed severalics of C	" an 3 20
Description Description Description Description Augging and And furthe	David Belcher Immenced on the the following men FROM 500 feet 62 feet in of monument. filling said well well freeponents seath	Otland (e15th dainer	Gas Inspector in ofOctober_ None forOrill-Classes	epresenting the S 2002 and to	LEFT Atetal Piet wAPI 2feet under Ground Level and 3 feet 7'csg welded to plat undermeath an wellbore Offset API monument Clean out wige-mud REC system imposed severalics of C	" an 3 20
Description and profit was cound feled in TYPE Cement 60sx Cement 40sx Cement 40sx And furthe Sworn and	David Belcher Immenced on the the following men FROM 500 feet 62 feet in of monument: filling said well well to deponents saith subscribe before	Ot and to a series of the seri	Gas Inspector in ofOctober_ None forOctober_ None forOrill-Classes	epresenting the S 2002 and to	LEFT Metal Plat w/API 2feet under Ground Level and 3 feet 7'csg welded to plat undermeath in wellbore Offset API monument Clean out w/gs-mud REC system imposed several ce of certain of wellbore walls that the work of APR 1	" an 3 20
Description and park was cound feled in TYPE Cement 60sx Cement 40sx Description and furthe Sworn and	David Belcher Immenced on the the following men FROM 500 feet 62 feet in of monument: filling said well well to deponents saith subscribe before	Otland (e15th dainer	Gas Inspector in ofOctober_ None forOctober_ None forOrill-Classes	epresenting the S 2002 and to	LEFT Metal Pigt wAPI 2feet under Ground Level and 3 feet 7 cag welded to plat undermeath or wellbore Offset API monument Clean out wige-mud REC system imposed severelice of C caveng of wellbore waits I that the work of Environmental P Garreg	" an 3 20
Dillon and work was cound foliage in TYPE Cement 80sx Cement 40sx And further Sworn and My commiss	David Belcher Immenced on the the following men FROM 500 feet 62 feet in of monument: filling said well well to deponents saith subscribe before	Ot and de	Gas Inspector in ofOctober_ None forOctober_ None forOrill-Classes	epresenting the S 2002 and to	LEFT Atetal Piet wAPI 2feet under Ground Level and 3 feet 7'csg welded to plat undermeath an wellbore Offset API monument Clean out wige-mud REC system imposed severalics of C	20 Pent Protes

WW-4A	
Revised	6-07

1) Date:	MARCH 30, 2	2018			
2) Operator's Well Number	mber				
	7140				
3) API Well No.: 47 -	103	-		01872	

STATE OF WEST VIRGINIA DEPARTMENT OF ENVIRONMENTAL PROTECTION, OFFICE OF OIL AND GAS NOTICE OF APPLICATION TO PLUG AND ABANDON A WELL

(a) Name Address	mer(s) to be served: MICHAEL W. & ANGIE LEE COEN	5) (a) Coal Operator Name	CONSOLIDATION COAL CO.
	DT 4 DOV 40		
	RT. 1 BOX 48	Address	1 BRIDGE STREET
	FOLSOM, WV 26348		MONONGAH, WV 26554
(b) Name		(b) Coal Ow	ner(s) with Declaration
Address		Namo	
	-	Address	
(c) Name		Name	
Address		Address	
Haaress			
) Imamastan	DEREK HAUGHT	(a) Coal Loa	see with Declaration
) Inspector			see with Declaration
Address	P.O. BOX 85	Name	
m 1 1	SMITHVILLE, WV 26178	Address	
Telephone	(304) 206-7613		
Take notice accompany Protection, the Applica	ou are not required to take any action at all. that under Chapter 22-6 of the West Virgin ing documents for a permit to plug and aban with respect to the well at the location descr	ia Code, the undersigned well of don a well with the Chief of the ribed on the attached Application istered or certified mail or deli	operator proposes to file or has filed this Notice and Application and e Office of Oil and Gas, West Virginia Department of Environmenta on and depicted on the attached Form WW-6. Copies of this Notice ivered by hand to the person(s) named above (or by publication in
			, ,
	Well Oper	ator CONSOLIDATION CO	AL COMPANY
	By:	DAVID RODDY	Office of Oil and Gas
	Its:	PROJECT ENGINEER	
	Address	1 BRIDGE STREET	APR 1 3 2018
WEST	OFFICIAL SEAL	MONONGAH, WV 265	554
	Notary Public, State of West Virginia JANET L LIEVING Telephone	(304) 534-4748	WV Department of Environmental Protection
門劃造崎門	199 Broadview Avenue		El Wiching Rai Tiologion
A STANDARD	Fairmont, WV 26554		. 1
	ly commission expires June 13, 2024 17	(In	11 2010
		dow of	ω
	sworn before me this and	day of Clar	Notary Public
	sworn before me this and	day of Ciping	Notary Public

The Office of Oil and Gas processes your personal information, such as name, address and phone number, as a part of our regulatory duties. Your personal information may be disclosed to other State agencies or third parties in the normal course of business or as needed to comply with statutory or regulatory requirements, including Freedom of Information Act requests. Our office will appropriately secure your personal information. If you have any questions about our use of your personal information, please contact DEP's Chief Privacy Officer at depprivacyoffier@wv.gov.

WW-9 (5/16)

API Number 47 -	103 _	01872
Operator's Well No.	7140	

STATE OF WEST VIRGINIA DEPARTMENT OF ENVIRONMENTAL PROTECTION OFFICE OF OIL AND GAS FLUIDS/ CUTTINGS DISPOSAL & RECLAMATION PLAN

FLUIDS/ CUTTINGS DISPOSAL & P	ECLAMATION FLAN
Operator Name_ Consolidation Coal Company	OP Code 10950
Watershed (HUC 10) SOUTH FORK FISHING CREEK Quad	Irangle FOLSOM, WV 7.5'
Do you anticipate using more than 5,000 bbls of water to complete the prowing will a pit be used? Yes No V	posed well work? Yes No
If so, please describe anticipated pit waste:	
Will a synthetic liner be used in the pit? Yes No	If so, what ml.?
Proposed Disposal Method For Treated Pit Wastes:	
Land Application (if selected provide a complet Underground Injection (UIC Permit Number_ Reuse (at API Number_ Off Site Disposal (Supply form WW-9 for disposal (Explain_Tanks, see attached letter))
Will closed loop systembe used? If so, describe: Yes. Gel circulated from	tank thru well bore and returned to tank
Drilling medium anticipated for this well (vertical and horizontal)? Air, fr	eshwater, oil based, etc. Gel or Cement
-If oil based, what type? Synthetic, petroleum, etc	·
Additives to be used in drilling medium? Bentonite, Bicarbonate of Soda	
Drill cuttings disposal method? Leave in pit, landfill, removed offsite, etc	Shaker cutting buried on site.
-If left in pit and plan to solidify what medium will be used? (cer	ment, lime, sawdust) N/A
-Landfill or offsite name/permit number? N/A	
Permittee shall provide written notice to the Office of Oil and Gas of any l West Virginia solid waste facility. The notice shall be provided within 24 where it was properly disposed.	
I certify that I understand and agree to the terms and conditions on April 1, 2016, by the Office of Oil and Gas of the West Virginia Depa provisions of the permit are enforceable by law. Violations of any term or or regulation can lead to enforcement action. I certify under penalty of law that I have personally examined application form and all attachments thereto and that, based on my inquiry the information, I believe that the information is true, accurate, and con submitting false information, including the possibility of fine or imprisonn	artment of Environmental Protection. I understand that the condition of the general permit and/or other applicable law and am familiar with the information submitted on this of those individuals immediately responsible for o btaining uplete. I am aware that there are significant penalties for RECEIVED Office of Oil and Gas
Company Official Signature	APR 1 3 2018
Company Official (Typed-Name) David Roddy Company Official Title Project Engineer	WV Department of Environmental Protection
Company Official Title 110jest Engineer	Environmental Frotestion
OFFICIAL SEAL Subscribed and Sworth the Period Result In Swort Violet day of JANET L LIEVING 199 Broadview Avenue Fairment, WV 26854 My commission expires June 13, 2024 My commission expires June 13, 2024	20/8 Pricing Notary Public 2024 04/20/2018

Form WW-9	Operator's	Well No. 7/40
Proposed Revegetation Treatment: Acres Disturbed 1	Preveg etation	рН
Lime 3 Tons/acre or to correct	t to pH 6.0	
Fertilizer type 10-20-20 or equivalent		
Fertilizer amount 500	lbs/acre	
Mulch_2	_Tons/acre	
	Seed Mixtures	
Temporary	Pern	nanent
Seed Type lbs/acre	Seed Type	lbs/acre
See Attachment 100	See Attachment	100
Maps(s) of road, location, pit and proposed area for land provided). If water from the pit will be land applied, pro (L, W), and area in acres, of the land application area. Photocopied section of involved 7.5' topographic sheet. Plan Approved by: Dersk M. Haug	ovide water volume, include dimensions (L, W, D) of the pit, and dimen
Comments:		
	0.1	
Title: Oil & Gas Inspector	Date: 4/18/18	
Field Reviewed? (X)Yes ()No	

Consolidation Coal Company Northern West Virginia Operations 1 Bridge Street Monongah, WV 26554

phone: 304-534-4748 fax:

304-534-4739

e-mail: ronnieharsh@consolenergy.com

web: www.coalsource.com

*Name: RONNIE HARSH *title: Project Engineer

April. 7, 2014

Department of Environmental Protection Office of Oil and Gas 601 57th Street, SE Charleston, WV 25304-2345 Phone: (304) 926-0499 Fax: (304) 926-0452

To Whom It May Concern:

As per the Department of Environmental Protection, Office of Oil and Gas request, Consolidation Coal Company, Northern West Virginia Operations, submits the following procedures utilizing pit waste.

Upon submitting a well work application (without general permit for Oil and Gas Pit Waste Discharge Application), Consolidation Coal Company, Northern West Virginia Operations, will construct no pits, but instead will use mud tanks to contain all drilling muds.

Once the well is completed, that material (minus the cave material) will be trucked to the next well to be plugged or to DEP impoundment facilities number U-78-83, U-104-83, or U-1011-93.

Sincerely,

Ronnie Harsh **Project Engineer**

RECEIVED
Office of Oil and Gas

APR 1 3 2018

WV Department of Environmental Protection

CAUDILL SEED

* 1064 E MAIN HWY 60 HOUSE #2 * MOREHEAD KY 40351 * AMS # 4923



NOTICE TO CONSUMERS

"Notice: Arbitration/conciliation/mediation required by several states. Under the seed laws of several states, arbitration, mediation, or conciliation is required as a prerequisite to maintaining a legal action based upon the failure of seed, to which this notice is attached, to produce as represented. The consumer shall file a complaint (sworn for AR, FL, IN, MS, SC, TX, WA: signed only CA, ID, ND, SD) along with the required filing fee (where applicable) with the Commissioner/Director/Secretary of Agriculture, Seed Commissioner (IN), or Chief Agricultural Officer within such time as to permit inspection of the crops, plants, or trees by the designated agency and the seedsman from whom the seed was purchased. A copy of the complaint shall be yent to the seller by certified or registered mail or as otherwise provided by state statue."

NOTICE TO BUYER WE WARRANT THAT SEEDS WE SELL WILL CONFORM TO THE LABEL DESCRIPTION REQUIRED UNDER STATE AND FEDERAL LAWS, WITHIN RECOGNIZED TOLERANCES. WE MAKE NO WARRANTIES, EXPRESSED OR IMPLIED, OF MERCHANTABILITY, PITNESS FOR PURPOSE, OR OTHERWISE, WHICH WOULD EXTEND BEYOND SUCH DESCRIPTIONS, AND IN ANY EVENT OUR LIABILITY FOR BREACH OF ANY WARRANTY OR CONTRACT WITH RESPECT TO SUCH SEED IS LIMITED TO THE PURCHASE PHICE OF SUCH SEED.

D 2015			711000		
ERT: 1.56 WEED SEED:	. 26				
VARIETY MAGNUM POTOMAC LINN NOT STATED CLIMAX NOT STATED SEMINOLE		ORG OR OR OR CAN OR CAN	PURE 96 00 111 39 85 00 85 00 19 60 85 00 95 00 19 60 85 00 19 60 85 00 19 60 85 00 19 19 19 19 19 19 19 19 19 19 19 19 19	HARD . 00 . 00 . 00 . 00 . 00 . 00 7 . 00 7 . 00 25 . 00	DORM TEST .00 10/16 .00 11/16 .00 11/16 .00 12/16 .00 12/16 .00 12/16 .00 11/16 .00 11/16 .00 11/16 .00 8/16
	PET LIT 50 VARIETY MAGNUM POTOMAC LINN NOT STATED CLIMAX NOT STATED	PET LIT 50 ERT: 1.56 WEED SEED: .26 VARIETY MAGNUM POTOMAC LINN NOT STATED CLIMAX NOT STATED	ERT: 1.56 WEED SEED: .26 VARIETY ORG OR	NET HT 50	NET HT 50

Memo Treatments

NOXIOUS WEEDS PER LB:

RECEIVED Office of Oil and Gas

APR 1 3 2018

WV Department of Environmental Protection WW-9- GPP Rev. 5/16

N/A

Pa	ige	of	
API Number 47 -	103	 01872	
Operator's Well No.			

STATE OF WEST VIRGINIA DEPARTMENT OF ENVIRONMENTAL PROTECTION OFFICE OF OIL AND GAS

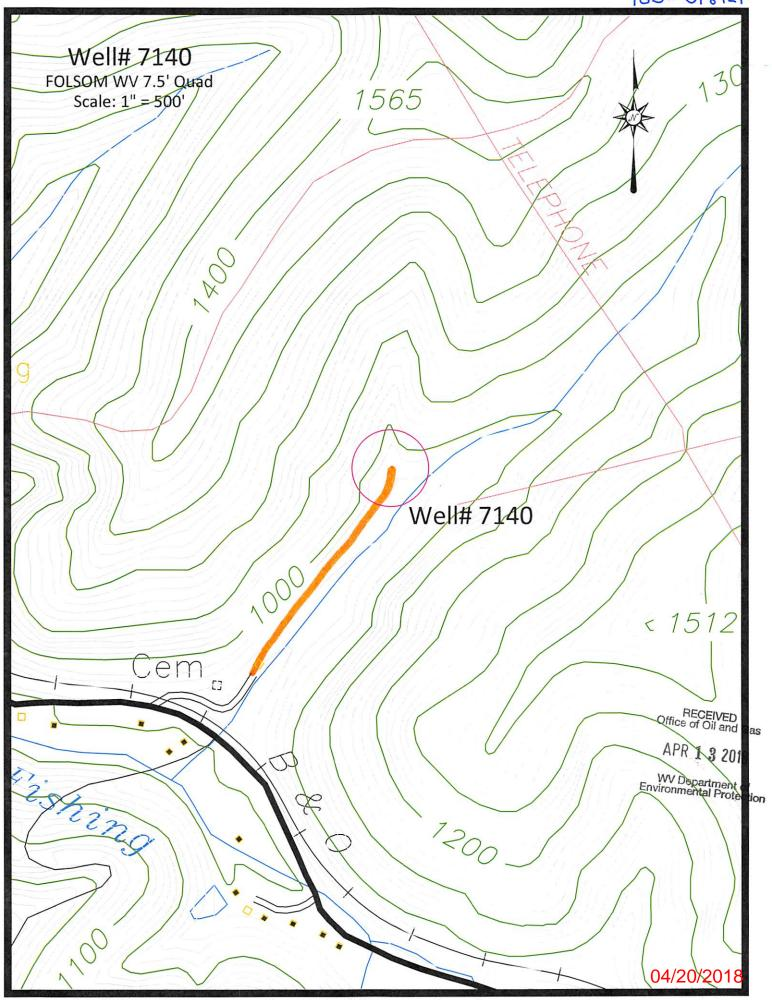
GROUNDWATER PROTECTION PLAN

GROONDW ATER TRO	TECHON TEXAN
Operator Name: CONSOLIDATION COAL COMPANY	
Watershed (HUC 10): SOUTH FORK FISHING CREEK	Quad: FOLSOM, WV 7.5'
Farm Name:	
List the procedures used for the treatment and discharge of fluigroundwater.	ds. Include a list of all operations that could contaminate the
2. Describe procedures and equipment used to protect groundwate	rquality from the list of potential contaminant sources above.
 List the closest water body, distance to closest water body, a discharge area. 	nd distance from closest Well Head Protection Area to the
 Summarize all activities at your facility that are already regulate 	ed for groundwater protection. RECEIVED Office of Oil and Ga
	APR 1 8 2018
	WV Department of Environmental Protection
9	Environmental

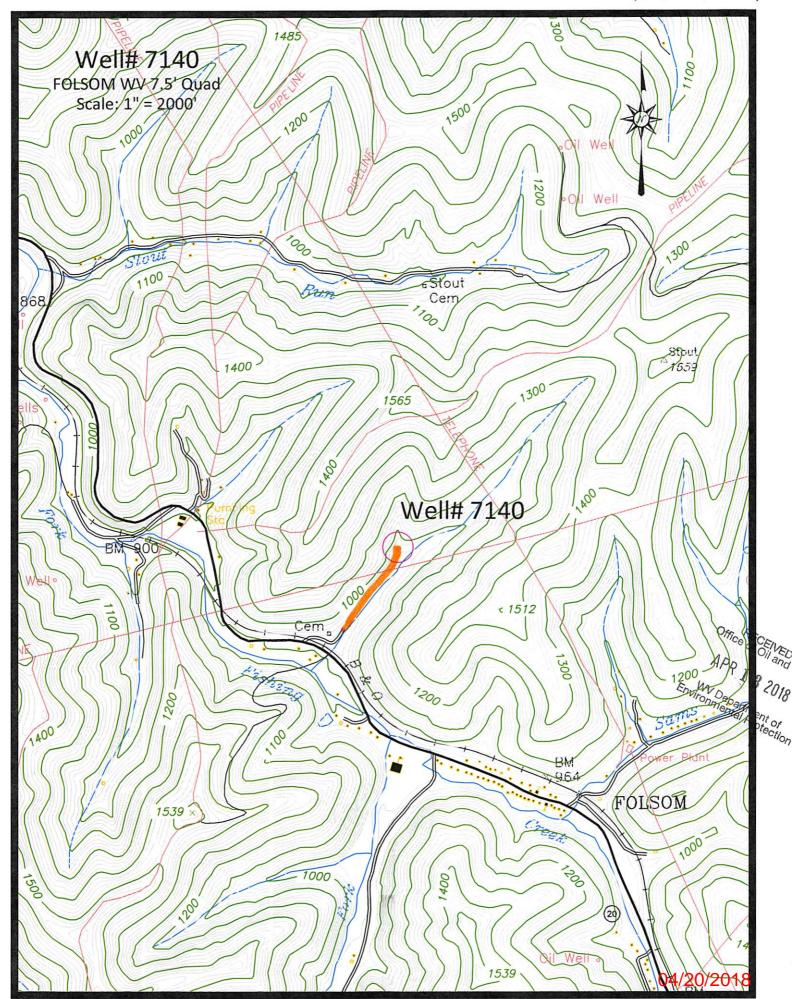
5. Discuss any existing groundwater quality data for your facility or an adjacent property.

WW-9- GPP Rev. 5/16	N/A	Pag A PI Number 47 Operator's Well No	103 - 01872
			· ·
6. Provide a statement that no	waste material will be used for deicing	g or fill material on the property.	
7. Describe the groundwater p	protection instruction and training to	be provided to the employees. J	ob procedures shall
provide direction on how to	prevent groundwater contamination.		
3. Provide provisions and freq	uency for inspections of all GPP eleme	ents and equipment.	
			Office of Oil and Gar
			APR 1 3 2018
			Environmental Protection
Signature:			- Protectio
Date:			

103-018728



Access Road



Access Road

103-018728 FOLSOM QUADRANGLE WEST VIRGINIA 7.5 MINUTE SERIES (TOPOGRAPHIC) NE/4 CENTER POINT 15' QUADRANGLE 80°30' 542 540 1 710 000 FEET 539 32'30" 39°30′ 4372 di Wel Stout 4371 86 810u 360 000 FEET Pumping .370 WELL #7140 BM Well Run PIPELINE Sams Power Plant 4369 Folsom RECEIVED Office of Oil and Gas APR 1 3 2018 WV Department of Environmental Protection O.F.Wella OFWIN Manion 4368 Oil Well HARRISON Well 27'30" Oil Welle 4367 O) Well 04/20/2018 'Folsom; WV' Scale: 1" = 0.379Mi 610Mt 2,000Ft, 1 Mi = 2.640", 1 cm = 240Mt



West Virginia Department of Environmental Protection Office of Oil and Gas

WELL LOCATION FORM: GPS

	WELL LO	CATION	OKM: GP3			
API:	47-103-0187	2	WELL NO.:	7140	_	
FARM NAME	E:_ELZINA F	HOOD			_	
RESPONSIBI	LE PARTY NAME: _ WETZEL	CONSOLIE	OATION COA	L COMPANY		
COUNTY:	WETZEL	D	ISTRICT: GF	RANT		
OHADRANG	$_{ ext{LE}}.$ FOLSOM	1 WV 7.5'				
SURFACE O	wner: MICHA	EL W. &	ANGIE LEI	E COEN	_	
DOVALTYO	WMED.				-	
UTM GPS NO	orthing: 4,3 sting: 540,	70,141 m		(965)		
UTM GPS EA	.sting:540,	563 m	GPS ELEVATION	(965 ¹) _{ON:} 294 m	_	
preparing a new above well. The the following re 1. Date heig 2. Acc 3. Date Survey grad	le Party named above v well location plat for e Office of Oil and Ga equirements: um: NAD 1983, Zone that above mean sea lev uracy to Datum – 3.05 a Collection Method: de GPS: Post Pro Real-Ti rade GPS: Post	r a plugging per as will not accept to 17 North, Coo vel (MSL) – me meters	rmit or assigned A of GPS coordinates rdinate Units: met ters.	PI number on the sthat do not meet ers, Altitude: Office	RECEIVED ce of Oil and Gas PR 1 3 2018 Department of nmental Protection	
	Real			Enviro	nmental Protection	
4. Letter size copy of the topography map showing the well location. I the undersigned, hereby certify this data is correct to the best of my knowledge and belief and shows all the information required by law and the regulations issued and prescribed by the Office of Oil and Gas.						
X3.	Le		al Surveyor	MARCH 30, 2018	3	
Signature		Tit	le	Date	04/20/2049	

