

west virginia department of environmental protection

Office of Oil and Gas 601 57th Street, S.E. Charleston, WV 25304 (304) 926-0450 fax: (304) 926-0452

Austin Caperton, Cabinet Secretary www.dep.wv.gov

Wednesday, July 11, 2018
WELL WORK PLUGGING PERMIT
Vertical Plugging

CONSOLIDATION COAL COMPANY
1 BRIDGE STREET

MONONGAH, WV 265540000

Re: Permit approval for 7142 47-103-03241-00-00

This well work permit is evidence of permission granted to perform the specified well work at the location described on the attached pages and located on the attached plat, subject to the provisions of Chapter 22 of the West Virginia Code of 1931, as amended, and all rules and regulations promulgated thereunder, and to any additional specific conditions and provisions outlined in the pages attached hereto. Notification shall be given by the operator to the Oil and Gas Inspector at least 24 hours prior to the construction of roads, locations, and/or pits for any permitted work. In addition, the well operator shall notify the same inspector 24 hours before any actual well work is commenced and prior to running and cementing casing. Spills or emergency discharges must be promptly reported by the operator to 1-800-642-3074 and to the Oil and Gas Inspector.

Upon completion of the plugging well work, the above named operator will reclaim the site according to the provisions of WV Code 22-6-30. Please be advised that form WR-38, Affidavit of Plugging and Filling Well, is to be submitted to this office within 90 days of completion of permitted well work, as should form WR-34 Discharge Monitoring Report within 30 days of discharge of pits, if applicable. Failure to abide by all statutory and regulatory provisions governing all duties and operations hereunder may result in suspension or revocation of this permit and, in addition, may result in civil and/or criminal penalties being imposed upon the operators.

Per 35 CSR 4-5.2.g this permit will expire in two (2) years from the issue date unless permitted well work is commenced. If there are any questions, please feel free to contact me at (304) 926-0450.

James A. Martin

Chief

Operator's Well Number: 7142

Farm Name: CONSOLIDATION COAL COM

U.S. WELL NUMBER: 47-103-03241-00-00

Vertical Plugging
Date Issued: 7/11/2018

PERMIT CONDITIONS

West Virginia Code §22-6-11 allows the Office of Oil and Gas to place specific conditions upon this permit. Permit conditions have the same effect as law. Failure to adhere to the specified permit conditions may result in enforcement action.

CONDITIONS

- 1. All pits must be lined with a minimum of 20 mil thickness synthetic liner.
- 2. In the event of an accident or explosion causing loss of life or serious personal injury in or about the well or while working on the well, the well operator or its contractor shall give notice, stating the particulars of the accident or explosion, to the oil and gas inspector and the Chief within twenty-four (24) hours.
- 3. Well work activities shall not constitute a hazard to the safety of persons.

WW-4B Rev. 2/01

1) Date	JUNE 2	.6	10	18
2)Operat	or's			
Well N	o.	7142		
3) API We	il No.	4 - 10		

STATE OF WEST VIRGINIA DEPARTMENT OF ENVIRONMENTAL PROTECTION OFFICE OF OIL AND GAS

PARUIDUS APT 47-103-70975 WV GES

APPLICATION FOR A PERMIT TO PLUG AND ABANDON

5)	Location: Elevation 1127.51' District GRANT	Watershed SOUTH FORK FISHING CREEK County WETZEL Quadrangle FOLSOM, WV 7.5'
6/	Mell Operator CONSOLIDATION COAL COMPAN Address 1 BRIDGE STREET MONONGAH, WV 26554	
8)	Oil and Gas Inspector to be notified Name DEREK HAUGHT Address P.O. BOX 85 SMITHVILLE, WV 26178	9)Plugging Contractor Name Address
0)	Work Order: The work order for the ma	nner of plugging this well is as follows:
0)	SEE EXHIBIT NO \$	
0)	SEE EXHIBIT NO	
(0)	SEE EXHIBIT NO \$	

EXHIBIT NO.1

From the experience and technology developed since 1970 in plugging oil and gas wells for mining through, Consolidation Coal's Northern West Virginia Operations will utilize the following method to plug all future wells.

SOLID PLUG METHOD

- (a) If active well: clean out to total depth and plug back according to state regulations to a minimum of 200 feet below lowest minable coal seam.
- (b) If abandoned well: clean out to first plug 200 feet below lowest minable coal seam.
 - (c) Circulate through tubing or drill steel an expanding Class A cement plug from a minimum of 200 feet below minable coal seam to a point 100 feet above minable coal.

Circulate through tubing or drill steel an expanding Class A cement plug from 100 feet above coal seam to surface.

A monument will be installed with API No. and stating "solid plug".

Office of Oil and Gas

JUN 29 2018

WV Department of Environmental Protection

U.S. Department of Labor

Mine Safety and Health Administration 4015 Wilson Boulevard Arlington, Virginia 22203-1984



JUL 13 2001

MSHA 101C

In the matter of Consolidation Coal Company Robinson Run No. 95 I.D. No. 46-01318

Exemption Petition for Modification

Docket No. M-2001-015-C

PROPOSED DECISION AND ORDER

On February 6, 2001, a petition was filed seeking a modification of the application of 30 CFR 75.1700 to Petitioner's Robinson Run No. 95 Mine. The Petitioner alleges that the alternative method outlined in the petition will at all times guarantee no less than the same measure of protection afforded by the standard.

The alternative method proposed by the petitioner is similar to that approved under similar petitions for modification with the exception of certain terms and conditions. Specifically, the District Manager has the authority to allow mining within 300 feet without plugging, and to accept wells cleaned and plugged prior to the effective date of this Order if the plugging methods are documented and meet the terms and conditions of this Order.

MSHA personnel conducted an investigation of the petition and filed a report of their findings and recommendations with the Administrator for Coal Mine Safety and Health. After a careful review of the entire record, including the petition and MSHA's investigative report and recommendation, this Proposed Decision and Order (PDO) is issued.

Finding of Fact and Conclusion of Law

The alternative method proposed by the Petitioner (as amended by MSHA) will at all times guarantee no less than the same measure of protection afforded the miners under 30 CFR 75.1700.

The petitioner reports that more than 550 oil and gas wells have been plugged and more than 475 plugged wells have been successfully mined through since the company first received modifications to the application of the standard at several of its other mines. Further, the petitioner adopted the special terms and condition MSHA imposed in Docket No. M-1990-066-C for the Shoemaker Mine. The petitioner plans to clean out and plug all wells including those with existing plugging affidavits, prior to mining through.

, i

Typically, the wells are less than 2000 feet deep. The Robinson Run No. 95 Mine is extracting coal on the Pittsburgh Coal Seam. There are old workings on the coal seams above, and coal seams which are greater than 24 inches thick both above and below the current mine workings at various locations. Generally, the Pittsburgh Coal Seam is 200 to 700 feet from the surface depending upon the topography. The majority of the wells which will be plugged were drilled before 1930 prior to enactment of any drilling or plugging standards. Also, many of the well were abandoned before federal or state regulations became effective.

Unless the existing records show that an abandoned well was plugged using techniques equivalent to this proposed decision and order's terms and condition, and that information is submitted and accepted in accordance with Paragraph 2(s) as providing the required level of safety by the District Manager, the well shall be again cleaned, inadequate plugging materials drilled out and the well plugged in accordance with the terms and conditions of this proposed decision and order before such wells may be cut through or approached within the allowed limits. The summary information provided by the petition suggests that special attention to securing and interpreting the suite of drill logs required by Paragraph 1(a)(4) is needed to ensure that, at a minimum, the expanding cement plug extends from at least 200 feet below the lowest minable seam through 100 feet above the highest minable seam, unless the seams are separated by an interval greater than 300 feet, in which case each seam may be plugged individually.

On the basis of the petition and the findings of MSHA's investigation, Consolidation Coal Company is granted a modification of the application of 30 CFR 75.1700 to its Robinson Run No. 95 Mine. The mine is currently plugging and cutting through oil and gas wells using the special terms and conditions granted in the Proposed Decision and Order for Docket No. M-1979-261-C finalized August 18, 1980. This PDO will supercede the terms and conditions of that Order when it becomes effective.

ORDER

Wherefore, pursuant to the authority delegated by the Secretary of Labor to the Administrator for Coal Mine Safety and Health, and pursuant to Section 101(c) of the Federal Mine Safety and Health Act of 1977, 30 U.S.C., sec. 811(c), it is ordered that Consolidation Coal Company's Petition for Modification of the application of 30 CFR 75.1700 at the Robinson Run No. 95 Mine is hereby:

. ;

GRANTED, for mining through or near (whenever the safety barrier diameter is reduced to a distance less than the District Manager would approve pursuant to Section 75.1700) plugged oil or gas wells penetrating the Pittsburgh seam and other minable coal seams, conditioned upon compliance with the following terms and conditions:

- 1. Procedures to be utilized when plugging oil or gas wells.
 - a. <u>Cleaning out and preparing oil and gas wells.</u>

 Prior to plugging an oil or gas well, the following procedure shall be followed:
 - (1) A diligent effort shall be made to clean the borehole to the original total depth. If this depth cannot be reached, the borehole shall be cleaned out to a depth which would permit the placement of at least 200 feet of expanding cement below the base of the lowest minable coal bed.
 - (2) When cleaning the borehole, a diligent effort shall be made to remove all the casing in the borehole. If it is not possible to remove all casing, the casing which remains shall be perforated, or ripped, at intervals spaced close enough to permit expanding cement slurry to infiltrate the annulus between the casing and the borehole wall for a distance of at least 200 feet below the base of the lowest minable coal bed.
 - (3) If the cleaned-out borehole produces gas, a mechanical bridge plug shall be placed in the borehole in a competent stratum at least 200 feet below the base of the lowest minable coal bed, but above the top of the uppermost hydrocarbon-producing stratum. If it is not possible to set a mechanical bridge plug, a substantial brush plug may be used in place of the mechanical bridge plug.
 - (4) A suite of logs shall be made consisting of a caliper survey, directional deviation survey, and log(s) suitable for determining the top and bottom of the lowest minable coal bed and

potential hydrocarbon producing strata and the location for the bridge plug.

- (5) If the uppermost hydrocarbon-producing stratum is within 200 feet of the base of the lowest minable coal bed, properly placed mechanical bridge plugs or a suitable brush plug described in Subparagraph (a)(3) shall be used to isolate the hydrocarbon producing stratum from the expanding cement plug.

 Nevertheless, a minimum of 200 feet of expanding cement shall be placed below the lowest minable coal bed.
- (6) The wellbore shall be completely filled and circulated with a gel that inhibits any flow of gas, supports the walls of the borehole, and increases the density of the expanding cement. This gel shall be pumped through open-end tubing run to a point approximately 20 feet above the bottom of the cleaned out area of the borehole or bridge plug.
- b. <u>Plugging oil or gas wells to the surface.</u> The following procedures shall be utilized when plugging gas or oil wells to the surface:
 - (1) A cement plug shall be set in the wellbore by pumping an expanding cement slurry down the tubing to displace the gel and fill the borehole to the surface. (As an alternative, the cement slurry may be pumped down the tubing so that the borehole is filled with Portland cement or a Portland cement-fly ash mixture from a point approximately 100 feet above the top of the lowest minable coal bed to the surface with an expanding cement plug extending from at least 200 feet below the lowest minable coal bed to the bottom of the Portland cement.) There shall be at least 200 feet of expanding cement below the base of the lowest minable coal bed.
 - (2) A small quantity of steel turnings, or other small magnetic particles, shall be embedded in the top of the cement near the surface to serve as a permanent magnetic monument of the borehole.

, i i

- c. Plugging oil or gas wells using the vent pipe method. The following procedures shall be utilized when using the vent pipe method for plugging oil and gas wells:
 - (1) A 4%-inch or larger vent pipe shall be run into the wellbore to a depth of 100 feet below the lowest minable coal bed and swedged to a smaller diameter pipe, if desired, which will extend to a point approximately 20 feet above the bottom of the cleaned out area of the borehole or bridge plug.
 - (2) A cement plug shall be set in the wellbore by pumping an expanding cement slurry, Portland cement, or a Portland cement-fly ash mixture down the tubing to displace the gel so that the borehole is filled with cement. The borehole and the vent pipe shall be filled with expanding cement for a minimum of 200 feet below the base of the lowest minable coal bed. The top of the expanding cement shall extend upward to a point approximately 100 feet above the top of the lowest minable coal bed.
 - (3) All fluid shall be evacuated from the vent pipe to facilitate testing for gases. During the evacuation of fluid, the expanding cement shall not be disturbed.
 - (4) The top of the vent pipe shall be protected to prevent liquids or solids from entering the wellbore, but permit ready access to the full internal diameter of the vent pipe when necessary.
- d. <u>Plugging oil and gas wells for use as degasification boreholes.</u> The following procedures shall be utilized when plugging oil or gas wells for subsequent use as degasification boreholes:
 - (1) A cement plug shall be set in the wellbore by pumping an expanding cement slurry down the tubing to displace the gel and provide at least 200 feet of expanding cement below the lowest minable coal bed. The top of the

expanding cement shall extend upward to a point above the top of the coal bed being mined. This distance shall be based on the average height of the roof strata breakage for the mine.

- (2) To facilitate methane drainage, degasification casing of suitable diameter, slotted or perforated throughout its lower 150 to 200 feet, shall be set in the borehole to a point 10 to 30 feet above the top of the expanding cement.
- (3) The annulus between the degasification casing and the borehole wall shall be cemented from a point immediately above the slots or perforations to the surface.
- (4) The degasification casing shall be cleaned out for its total length.
- (5) The top of the degasification casing shall be fitted with a wellhead equipped as required by the District Manager. Such equipment may include check valves, shut-in valves, sampling port, flame arrestor equipment, and security fencing.
- 2. The following cut-through procedures (a-t) apply whenever the petitioner reduces the safety barrier diameter to a distance less than the District Manager would approve pursuant to Section 75.1700 or proceeds with an intent to cut through a plugged well:
 - a. Prior to reducing the safety barrier to a distance less than the District Manager would approve pursuant to Section 75.1700 or proceeding with an intent to cut through a plugged well, the operator shall notify the District Manager or his designee.
 - b. The MSHA District Manager or designee may conduct a conference prior to mining through any plugged well to review and approve the specific procedures for mining through the well. Representatives of the operator, the representative of the miners, and the appropriate State agency shall be informed, within a reasonable time prior to the conference, and be given an opportunity to attend

. . .

and participate. This meeting may be called by the operator.

- c. Mining in close proximity to or through a plugged well shall be done on a shift approved by the District Manager or designee.
- d. The District Manager or designee, representative of the miners, and the appropriate State agency shall be notified by the operator in sufficient time prior to the mining through operation in order to have an opportunity to have representatives present.
- e. When using continuous mining equipment, drivage sights shall be installed at the last open crosscut near the place to be mined to ensure intersection of the well. The drivage sites shall not be more than 50 feet from the well. When using longwall mining methods, drivage sights shall be installed on 10-foot centers for a distance of 50 feet in advance of the well bore. The drivage sights shall be installed in the headgate and tailgate.
- f. Firefighting equipment, including fire extinguishers, rock dust, and sufficient fire hose to reach the working face area of the mining through shall be available when either the conventional or continuous mining method is used. The fire hose shall be located in the last open crosscut of the entry or room. All fire hoses shall be ready for operation during the mining through.
- g. Sufficient supplies of roof support and ventilation materials shall be available and located at the last open crosscut. In addition, an emergency plug and/or plugs shall be available in the immediate area of the cut through.
- h. The quantity of air required by the approved mine ventilation plan, but not less than 6,000 cubic feet of air per minute for scrubber equipped continuous miners or not less than 9,000 cubic feet per minute for continuous miner sections using auxiliary fans or line brattice only, shall be used to ventilate the working face during the mining through operation. The quantity of air

required by the ventilation plan, but not less than 30,000 cfm, shall reach the working face of each future longwall during the mine-through operation.

- i. Equipment shall be checked for permissibility and serviced on the shift prior to mining through the well.
- j. The methane monitor(s) on the continuous mining machine or the longwall shear and face shall be calibrated on the shift prior to mining through the well.
- k. When mining is in progress, tests for methane shall be made with a hand-held methane detector at least every 10 minutes from the time that mining with the continuous mining machine is within 30 feet of the well until the well is intersected and immediately prior to mining through. When mining with longwall mining equipment, the tests for methane shall be made at least every 10 minutes when the longwall face is within 10 feet of the well. During the actual cutting through process, no individual shall be allowed on the return side until mining through has been completed and the area has been examined and declared safe.
- When using continuous mining methods, the working place shall be free from accumulations of coal dust and coal spillages, and rock dust shall be placed on the roof, rib and floor to within 20 feet of the face when mining through or near the well on the shift or shifts during which the cut through will occur. On longwall sections rock dusting shall be conducted and placed on the roof, rib, and floor up to both headgate and tailgate gob.
- m. When the wellbore is intersected, all equipment shall be deenergized and the place thoroughly examined and determined safe before mining is resumed. Any well casing shall be removed and no open flame shall be permitted in the area until adequate ventilation has been established around the wellbore.

- n. After a well has been intersected and the working place determined safe, mining shall continue inby the well a sufficient distance to permit adequate ventilation around the area of the wellbore.
- No person shall be permitted in the area of the mining through operation except those actually engaged in the operation, company personnel, representatives of the miners, personnel from MSHA, and personnel from the appropriate State agency.
- p. The mining through operation shall be under the direct supervision of a certified official. Instructions concerning the mining through operation shall be issued only by the certified official in charge.
- q. MSHA personnel may interrupt or halt the mining through operation when it is necessary for the safety of the miners.
- r. A copy of the petition shall be maintained at the mine and be available to the miners.
- s. The Petitioner shall file a plugging affidavit setting forth the persons who participated in the work, a description of the plugging work, and a certification by the Petitioner that the well has been plugged as described.
- t. Within 60 days after this PDO becomes final, the Petitioner shall submit proposed revisions for its approved 30 CFR Part 48 training plan to the Coal Mine Safety and Health District Manager. These proposed revisions shall include initial and refresher training regarding compliance with the terms and conditions stated in the PDO.

Any party to this action desiring a hearing on this matter must file in accordance with 30 CFR 44.14, within 30 days. The request for hearing must be filed with the Administrator for Coal Mine Safety and Health, 4015 Wilson Boulevard, Arlington, Virginia 22203.

If a hearing is requested, the request shall contain a concise summary of position on the issues of fact or law desired to be raised by the party requesting the hearing, including specific

objections to the proposed decision. A party other than Petitioner who has requested a hearing shall also comment upon all issues of fact or law presented in the petition, and any party to this action requesting a hearing may indicate a desired hearing site. If no request for a hearing is filed within 30 days after service thereof, the Decision and Order will become final and must be posted by the operator on the mine bulletin board at the mine.

Michael f. Lawless Deputy Administrator

for Coal Mine Safety and Health

Certificate of Service

I hereby certify that a copy of this proposed decision was served personally or mailed, postage prepaid, this 13 day of _______, 2001 to:

Robert M. Vukas, Esq. CONSOL, Inc. Consol Plaza 1800 Washington Road Pittsburgh, Pennsylvania 15241-1421

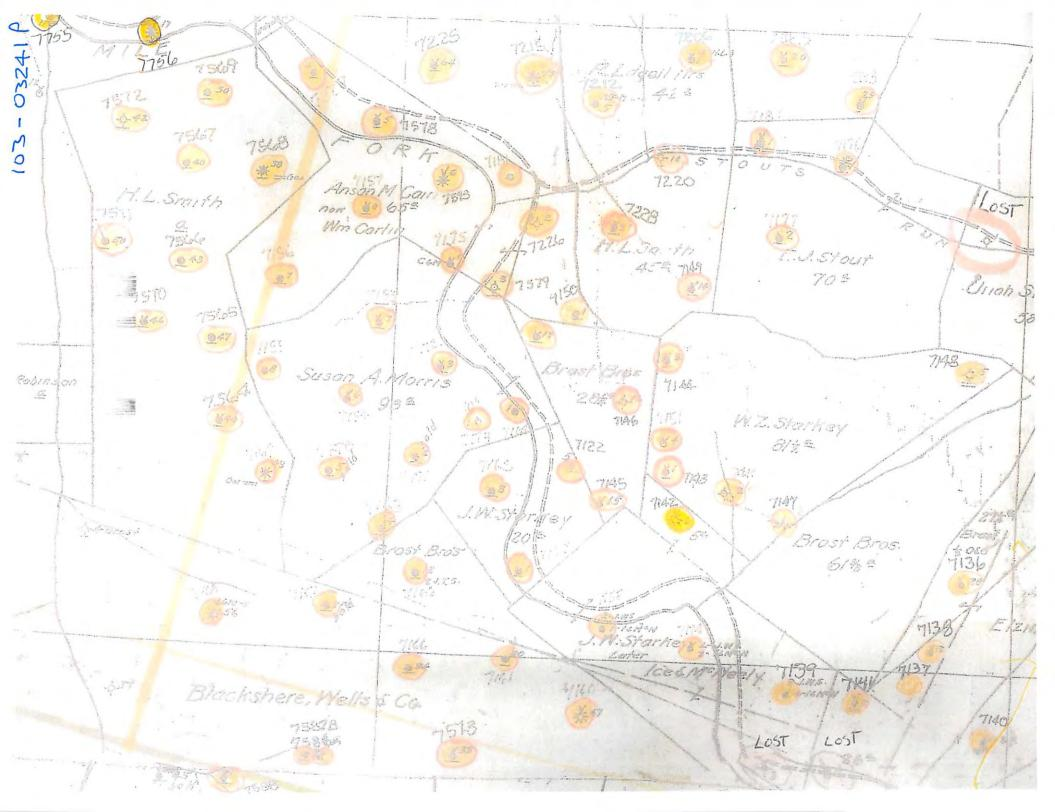
R.

Addressee of Record Mr. James Siko, Superintendent Consolidation Coal Company Robinson Run No. 95 RT. 2, Box 152 Mannington, West Virginia 26582 Ms. Joyce A. Hanula United Mine Workers of America 8315 Lee Highway Fairfax, Virginia 22031-2215

SUSAN Y. LEE

Mine Safety and Health Technician

cc: Mr. Ronald L. Harris



WW-4A Revised 6-07

1) Date:	JUNE 26, 2018	
2) Operator's Well I	Number	
	7142	
	7142	
714	42	

STATE OF WEST VIRGINIA DEPARTMENT OF ENVIRONMENTAL PROTECTION, OFFICE OF OIL AND GAS NOTICE OF APPLICATION TO PLUG AND ABANDON A WELL

DATION COAL CO. STREET AH, WV 26554 AUGHT 85 LE, WV 26178 7613			Name Address Name Address	1 BRIDGE MONONG wner(s) wit	DATION COAL C STREET AH, WV 26554 th Declaration		
AUGHT 85 LE, WV 26178			(b) Coal O Name Address Name Address	MONONG wner(s) wi	AH, WV 26554	on	
AUGHT 85 LE, WV 26178			Name Address Name Address	wner(s) wi		on	
85 LE, WV 26178			Name Address Name Address		th Declaration	on	
85 LE, WV 26178			Address Name Address				
85 LE, WV 26178			Name Address				
85 LE, WV 26178			Address				
85 LE, WV 26178			Address				
85 LE, WV 26178							
85 LE, WV 26178			/\ O 11	_			
LE, WV 26178			(c) Coal Le	essee with	Declaration		
			Name			Office of	CEIVED
7613			Address			1001	Oil and Gas
						JUN 2	9 2010
							2018
chapter 22-6 of the W is for a permit to plug to the well at the loca plat have been mail n or before the day of	and aband tion described by regi	don a well well with the done is the constant of the done is the d	with the Chief of the attached Applicate the control of the contro	the Office of O tion and depict	il and Gas, West ed on the attache	s filed this Notice Virginia Departm d Form WW-6.	e and Application a nent of Environment Copies of this Notice
s for a permit to plug to the well at the loca plat have been mail	and aband tion described by regi	don a well well with the done is the constant of the done is the d	with the Chief of the attached Applicate the control of the contro	the Office of O tion and depict	il and Gas, West ed on the attache	s filed this Notice Virginia Departm d Form WW-6.	e and Application a nent of Environment Copies of this Notice
s for a permit to plug to the well at the loca plat have been mail n or before the day of	and abandation described by regimailing or	don a well with the don't have the don't have the don't have to be don't have the	vith the Chief of attached Applica entified mail or duthe Chief.	the Office of O tion and depict delivered by ha	il and Gas, West ed on the attache nd to the person(s filed this Notice Virginia Departm d Form WW-6.	e and Application a nent of Environment Copies of this Notice
s for a permit to plug to the well at the loca plat have been mail n or before the day of We	and abandition described by reginaling or	don a well with the don't have the don't have the don't have to be don't have the	with the Chief of the attached Applicate the control of the contro	the Office of O tion and depict delivered by ha	il and Gas, West ed on the attache nd to the person(s filed this Notice Virginia Departm d Form WW-6.	e and Application a nent of Environment Copies of this Notice
s for a permit to plug to the well at the local plat have been mail n or before the day of We By	and abandation described by regimailing or	don a well with the don't delivery to the deli	vith the Chief of attached Applica entified mail or duthe Chief.	the Office of O tion and depict delivered by ha	il and Gas, West ed on the attache nd to the person(s filed this Notice Virginia Departm d Form WW-6.	e and Application a nent of Environment Copies of this Notice
s for a permit to plug to the well at the loca plat have been mail n or before the day of We By Its	and abandation described by regimailing or	don a well with the dot on the istered or correct delivery to the delivery to	vith the Chief of attached Applica entified mail or duthe Chief. ONSOLIDATION COVID RODDY OJECT ENGINER	the Office of O tion and depict elivered by ha	il and Gas, West ed on the attache nd to the person(s filed this Notice Virginia Departm d Form WW-6.	e and Application a nent of Environment Copies of this Notice
s for a permit to plug to the well at the loca plat have been mail n or before the day of We By Its	and abandation described by regimailing or	don a well with the dot on the istered or correct delivery to the delivery to	with the Chief of attached Applica entified mail or duthe Chief. ONSOLIDATION COVID RODDY	the Office of O tion and depict elivered by ha	il and Gas, West ed on the attache nd to the person(s filed this Notice Virginia Departm d Form WW-6.	e and Application a nent of Environment Copies of this Notice
s for a permit to plug to the well at the loca plat have been mail n or before the day of We By Its	and abandation described by regimailing or	don a well with the dot on the istered or correct the delivery to the delivery	vith the Chief of attached Applica entified mail or duthe Chief. ONSOLIDATION COVID RODDY OJECT ENGINER	the Office of O tion and depict elivered by ha	il and Gas, West ed on the attache nd to the person(s filed this Notice Virginia Departm d Form WW-6.	e and Application a nent of Environment Copies of this Notice
	to Plug and Aband plugging work orde or's map) showing these documents is t	to Plug and Abandon a We olugging work order; and or's map) showing the well	to Plug and Abandon a Well on Form plugging work order; and or's map) showing the well location or these documents is that you have rights re	to Plug and Abandon a Well on Form WW-4B, whicolugging work order; and or's map) showing the well location on Form WW-6. these documents is that you have rights regarding the apple.	to Plug and Abandon a Well on Form WW-4B, which sets out the olugging work order; and or's map) showing the well location on Form WW-6. these documents is that you have rights regarding the application which a	to Plug and Abandon a Well on Form WW-4B, which sets out the parties involved olugging work order; and	or's map) showing the well location on Form WW-6.

The Office of Oil and Gas processes your personal information, such as name, address and phone number, as a part of our regulatory duties. Your personal information may be disclosed to other State agencies or third parties in the normal course of business or as needed to comply with statutory or regulatory requirements, including Freedom of Information Act requests. Our office will appropriately secure your personal information. If you have any questions about our use of your personal information, please contact DEP's Chief Privacy Officer at depprivacyoffier@wv.gov.

WW-9 (5/16)

API Number 47 -	103	14	
Operator's Well No.	7/	4)	

STATE OF WEST VIRGINIA DEPARTMENT OF ENVIRONMENTAL PROTECTION OFFICE OF OIL AND GAS

FLUIDS/ CUTTINGS DISPOSAL & RECLAMATION PLAN

Operator Name Consolidation Coal Company OP Code 10950
Watershed (HUC 10) SOUTH FORK FISHING CREEK Quadrangle FOLSOM, WV 7.5'
Do you anticipate using more than 5,000 bbls of water to complete the proposed well work? Yes No
Will a pit be used? Yes No 🗸
If so, please describe anticipated pit waste:
Will a synthetic liner be used in the pit? Yes No If so, what ml.?
Proposed Disposal Method For Treated Pit Wastes:
Land Application (if selected provide a completed form WW-9-GPP)
Underground Injection (UIC Permit Number)
Reuse (at API Number)
Off Site Disposal (Supply form WW-9 for disposal location) Other (Explain_ Tanks, see attached letter
Will closed loop systembe used? If so, describe: Yes. Gel circulated from tank thru well bore and returned to tank
Drilling medium anticipated for this well (vertical and horizontal)? Air, freshwater, oil based, etc. Gel or Cement
-If oil based, what type? Synthetic, petroleum, etc
Additives to be used in drilling medium? Bentonite, Bicarbonate of Soda Office of Oil and Ge Drill cuttings disposal method? Leave in pit landfill removed offsite etc. Shaker cutting buried on site.
Drill cuttings disposal method? Leave in pit, landfill, removed offsite, etc. Shaker cutting buried on site. JUN 29 2018
-If left in pit and plan to solidify what medium will be used? (cement, lime, sawdust) N/A
-If left in pit and plan to solidify what medium will be used? (cement, lime, sawdust) N/A -Landfill or offsite name/permit number? N/A -Landfill or offsite name/permit number? N/A
Permittee shall provide written notice to the Office of Oil and Gas of any load of drill cuttings or associated waste rejected at any West Virginia solid waste facility. The notice shall be provided within 24 hours of rejection and the permittee shall also disclose
where it was properly disposed.
I certify that I understand and agree to the terms and conditions of the GENERAL WATER POLLUTION PERMIT issued on April 1, 2016, by the Office of Oil and Gas of the West Virginia Department of Environmental Protection. I understand that the provisions of the permit are enforceable by law. Violations of any term or condition of the general permit and/or other applicable law or regulation can lead to enforcement action. I certify under penalty of law that I have personally examined and am familiar with the information submitted on this application form and all attachments thereto and that, based on my inquiry of those individuals immediately responsible for obtaining the information, I believe that the information is true, accurate, and complete. I am aware that there are significant penalties for submitting false information, including the possibility of fine or imprisonment.
Company Official Signature In South
Company Official (Typed Name) DAVID RODDY
Company Official Title Project Engineer
Subscribed and sworn before me this 27th day of June OFFICIAL SEAL Notary Public, State of West Virginia JANET L LIEVING 199 Broadview Avenue Fairmont, WV 26554 My commission expires My commission expires

Operator's Well No.

roposed Revegetation Treatm	ent: Acres Disturbed 1	Preveg etation pH	None of the second seco
Lime 3	Tons/acre or to correct to	рН 6.0	
Fertilizer type 10-20	-20 or equivalent		
Fertilizer amount 500		lbs/acre	
Mulch 2	To	ens/acre	
	<u> </u>	Seed Mixtures	
Tem	porary	Perman	ent
Seed Type See Attachment	lbs/acre	Seed Type See Attachment	lbs/acre
Attach:	nd numbered area for land an	plication (unless angineered plans includi	ing this info hove been
Maps(s) of road, location, pit a	will be land applied, provide e land application area.	plication (unless engineered plans includi e water volume, include dimensions (L, V	
Maps(s) of road, location, pit a provided). If water from the pit L. W), and area in acres, of the Photocopied section of involve	t will be land applied, provide e land application area. d 7.5' topographic sheet.	e water volume, include dimensions (L, V	V, D) of the pit, and d
Maps(s) of road, location, pit a provided). If water from the pit L. W), and area in acres, of the Photocopied section of involve	t will be land applied, provide land application area. d 7.5' topographic sheet. ak M. Haught		V, D) of the pit, and d
Maps(s) of road, location, pit a provided). If water from the pit L W), and area in acres, of the Photocopied section of involve Plan Approved by:	t will be land applied, provide land application area. d 7.5' topographic sheet. ak M. Haught	e water volume, include dimensions (L, V	V, D) of the pit, and d
Maps(s) of road, location, pit a provided). If water from the pit L W), and area in acres, of the Photocopied section of involve Plan Approved by:	t will be land applied, provide le land application area. d 7.5' topographic sheet. DEM. Haught	e water volume, include dimensions (L, V	V, D) of the pit, and d
Maps(s) of road, location, pit a provided). If water from the pit L W), and area in acres, of the Photocopied section of involve Plan Approved by:	t will be land applied, provide le land application area. d 7.5' topographic sheet. DEM. Haught	e water volume, include dimensions (L, V	V, D) of the pit, and d
Maps(s) of road, location, pit a provided). If water from the pit L W), and area in acres, of the Photocopied section of involve Plan Approved by:	t will be land applied, provide le land application area. d 7.5' topographic sheet. DEM. Haught	e water volume, include dimensions (L, V	V, D) of the pit, and d
Maps(s) of road, location, pit a provided). If water from the pit L W), and area in acres, of the Photocopied section of involve Plan Approved by:	t will be land applied, provide le land application area. d 7.5' topographic sheet. DEM. Haught	e water volume, include dimensions (L. V	V, D) of the pit, and d
Maps(s) of road, location, pit a provided). If water from the pit L W), and area in acres, of the Photocopied section of involve Plan Approved by:	t will be land applied, provide land application area. d 7.5' topographic sheet. DEM. Haught	e water volume, include dimensions (L. V	V, D) of the pit, and d
Maps(s) of road, location, pit a provided). If water from the pit L W), and area in acres, of the Photocopied section of involve Plan Approved by:	t will be land applied, provide land application area. d 7.5' topographic sheet. DEM. Haught	e water volume, include dimensions (L. V	V, D) of the pit, and d

(A) () | | S | D • 1064 E MAIN HUY 60 HOUSE #2 • MOREHEAD KY 40351 • RMS # 4923

7711022

NOTICE TO CONSUMERS

"Notice: Arbitration/concilization/mediation required by several states. Under the seed laws of several states, arbitration, mediation, or conciliation is required as a prorequisite to maintaining a legal action based upon the faiture of seed, to which this notice is attached, to produce as represented. The consumer shall be a complaint (sworn for AR, FL, IN, MS, SC, TX, WA; signed only CA, ID, ND, SD) along with the required ting tee (where applicable) with the Commissioner/Director/Secretary of Agriculture, Seed Commissioner (IN), or Chief Agricultural Officer within such time as to permit inspection of the crops, plants, or trees by the designated agency and the seedsman from whom the seed was purchased. A copy of the complaint shall be want to the selter by certified or registered mail or as otherwise provided by state status."

NOTICE TO BUYER: WE WARRANT
THAT SEEDS WE SELL WILL CONFORM
TO TAC LABEL DESCRIPTION REQUIRED
UNDER STATE AND FEDERAL LAWS,
WITHIN RECOGNIZED TOLERANCES. WE
MAKE NO WARRANTIES, EXPRESSED
OT IMPUED, OF MERCHANTABILITY,
HTNESS FOR PURPOSE, OR OTHERWISE,
WHICH WOULD EXTEND BYOND SUCH
DESCRIPTIONS, AND IN ANY EVENT OUR
LIABILITY FOR BREACH OF ANY WARRANTY
OR COMPACT WITH RESPECT TO SUCH
SEED IS LIMITED TO THE PURCHASE
PHICE OF SUCH SEEDS.

MIXTURE-COASTAL S LOT NO:7M1000				711888		
LOT NO:7M1000 CROP: .58	INERT: 1.56 WEED SEED:	. 26				
KIND ANNUAL RYEGRASS ORCHARDGRASS	VARIETY MAGNUM POTOMAC		ORG OR OR	PURE GERM 29.40 90.00 11.39 85.00	HARD .00	DORM TEST .00 10/16 .00 11/16
COATING MATERIAL PERENNIAL RYEGRASS CLOVER COATING MATERIAL	LINN NOT STATED		OŘ OR	8.00 .00 19.60 85.00 6.40 85.00	00. 00. 00. 00. 00.	.00 10/16 .00 11/16 .00 11/16 .00 12/16 .00 12/16 .00 12/16 .00 11/16 .00 11/16 .00 8/16
TIMOTHY BIRDSFOOT TREFOIL CONTING MATERIAL	CLIMAX NOT STATED		CAN CAN	9.80 85.00 2.83 83.00	7.00 7.00 7.00	.00 12/16 .00 10/16 .00 11/16 .00 11/16
LADINO CLOVER COATING MATERIAL	SEMINOLE		OŔ		25.00	.00 8/16 .00 8/16

Memo Treatments

NOXIOUS WEEDS PER LB:

Office of Oil and Gas

JUN 29 2018

WV Department of Environmental Protection

Consolidation Coal Company Northern West Virginia Operations 1 Bridge Street Monongah, WV 26554

phone: 304-534-4748 fax:

304-534-4739

e-mail: ronnieharsh@consolenergy.com

web: www.coalsource.com

*Name: RONNIE HARSH *title: Project Engineer

April. 7, 2014

Department of Environmental Protection Office of Oil and Gas 601 57th Street, SE Charleston, WV 25304-2345 Phone: (304) 926-0499 Fax: (304) 926-0452

To Whom It May Concern:

As per the Department of Environmental Protection, Office of Oil and Gas request, Consolidation Coal Company, Northern West Virginia Operations, submits the following procedures utilizing pit waste.

Upon submitting a well work application (without general permit for Oil and Gas Pit Waste Discharge Application), Consolidation Coal Company, Northern West Virginia Operations, will construct no pits, but instead will use mud tanks to contain all drilling muds.

Once the well is completed, that material (minus the cave material) will be trucked to the next well to be plugged or to DEP impoundment facilities number U-78-83, U-104-83, SS,

RECEIVED

Office of Oil and Gas or U-1011-93.

JUN 29 2018 WV Department of Environmental Protection

Sincerely,

Ronnie Harsh **Project Engineer** WW-9- GPP Rev. 5/16

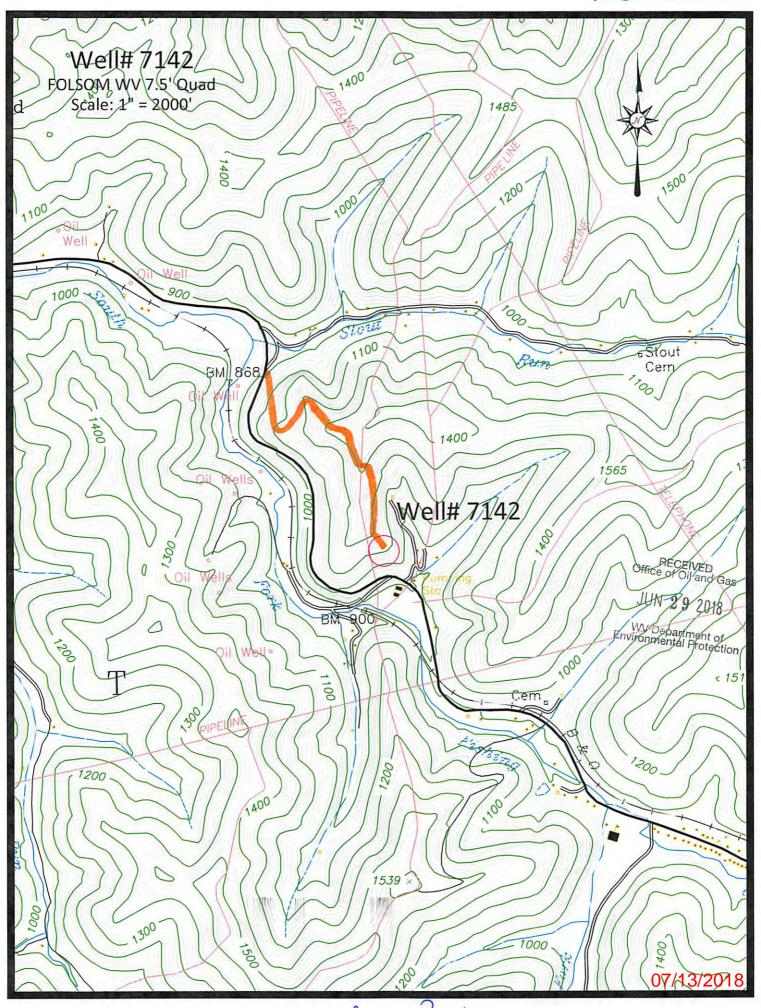
N/A

Pa	ge		of
API Number 47 -	103	-	
Operator's Well No.		714	1

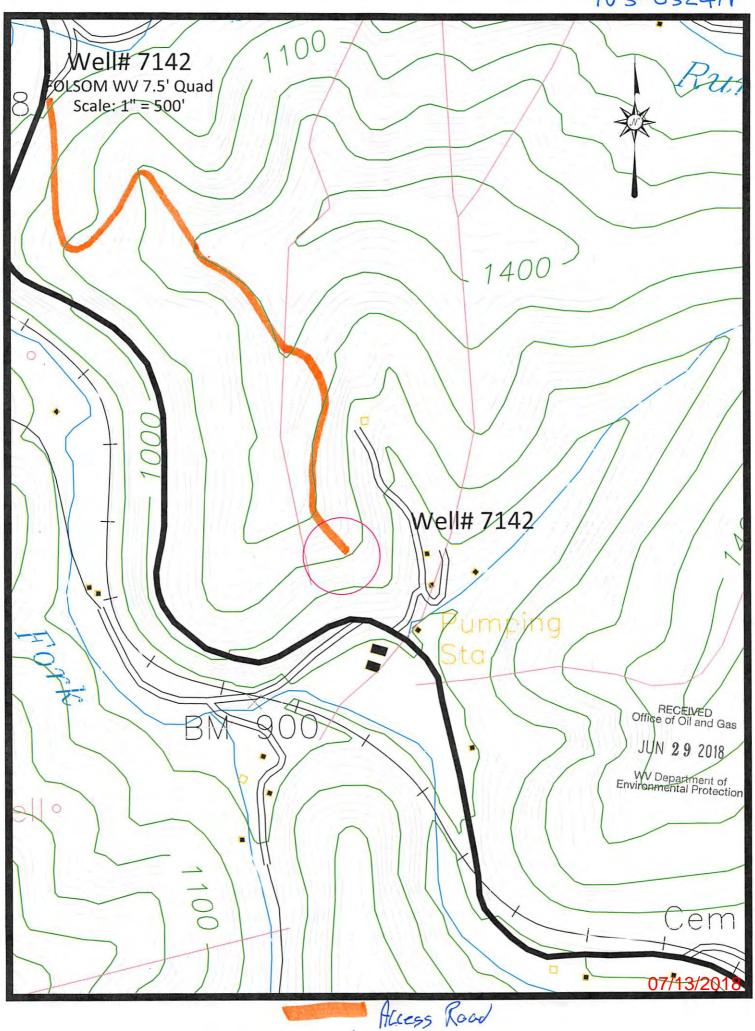
STATE OF WEST VIRGINIA DEPARTMENT OF ENVIRONMENTAL PROTECTION OFFICE OF OIL AND GAS GROUNDWATER PROTECTION PLAN

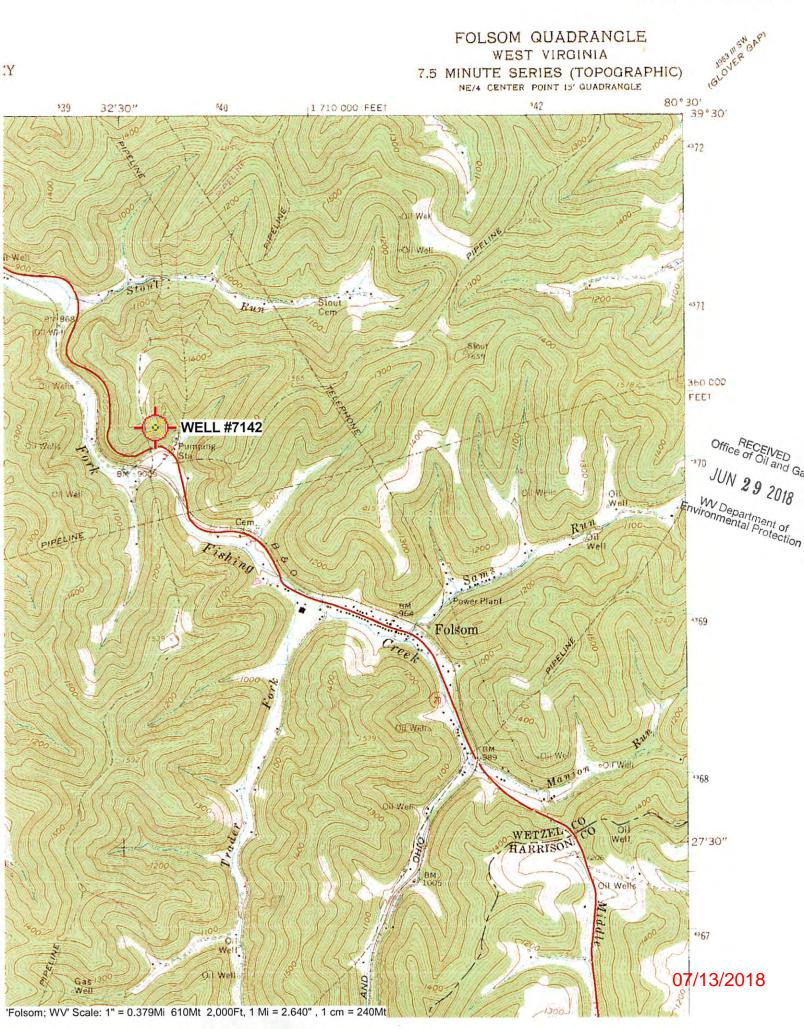
atershed (HUC 10): SOUTH FORK FISHING CREEK	Quad: FOLSOM, WV 7.5'
arm Name:	
List the procedures used for the treatment and discharge of flugroundwater.	ids. Include a list of all operations that could contaminate the
Describe procedures and equipment used to protect groundwar	erquality from the list of potential contaminant sources above
List the closest water body, distance to closest water body, discharge area.	and distance from closest Well Head Protection Area to th
	Office of Oil and Gas
	Office of Oil and Gas JUN 29 2018
	Office of Oil and Gas
	Office of Oil and Gas JUN 29 2018 WV Department of Environmental Protection
discharge area.	Office of Oil and Gas JUN 29 2018 WV Department of Environmental Protection
discharge area.	Office of Oil and Gas JUN 29 2018 WV Department of Environmental Protection

N/A	API Number 471	eof
ste material will be used for deicin	g or fill material on the property.	
tection instruction and training to event groundwater contamination.	be provided to the employees. J	ob procedures shall
		Office of Oil and Gas
ncy for inspections of all GPP elen	nents and equipment.	WV Department of Environmental Protection
	ste material will be used for deicin	ste material will be used for deicing or fill material on the property. tection instruction and training to be provided to the employees. Jevent groundwater contamination.



Arress Road







West Virginia Department of Environmental Protection Office of Oil and Gas

WELL LOCATION FORM: GPS

_{АРІ:} 47-103-	WELL NO.:	7142
FARM NAME: J. W. ST.	ARKEY	
RESPONSIBLE PARTY NAME:	: CONSOLIDATION CO	DAL COMPANY
COUNTY: WETZEL		
OUADRANGLE: FOLSO	M WV 7.5'	
SURFACE OWNER: CONS	SOLIDATION COAL	CO.
ROYALTY OWNER:		
1 1	270 200 m	
UTM GPS EASTING: 539	9,641 m GPS ELEVA	TION: 344 m
The Responsible Party named above preparing a new well location plat to above well. The Office of Oil and O	for a plugging permit or assigne Gas will not accept GPS coording	d API number on the nates that do not meet
preparing a new well location plat of above well. The Office of Oil and O the following requirements: 1. Datum: NAD 1983, Zor height above mean sea l 2. Accuracy to Datum – 3. 3. Data Collection Method	for a plugging permit or assigne Gas will not accept GPS coordin ne: 17 North, Coordinate Units: level (MSL) – meters. .05 meters d:	d API number on the nates that do not meet
preparing a new well location plat is above well. The Office of Oil and Othe following requirements: 1. Datum: NAD 1983, Zor height above mean sea It. 2. Accuracy to Datum – 3. 3. Data Collection Method Survey grade GPS: Post F	for a plugging permit or assigne Gas will not accept GPS coordin ne: 17 North, Coordinate Units: level (MSL) – meters05 meters d: Processed Differential Time Differential	d API number on the lates that do not meet RE Office of meters, Altitude:
preparing a new well location plat of above well. The Office of Oil and Othe following requirements: 1. Datum: NAD 1983, Zor height above mean sea legal 2. Accuracy to Datum – 3. 3. Data Collection Method Survey grade GPS: Post F	for a plugging permit or assigne Gas will not accept GPS coordin ne: 17 North, Coordinate Units: level (MSL) – meters05 meters d: Processed Differential Time Differential	d API number on the lates that do not meet RE Office of meters, Altitude:
preparing a new well location plat of above well. The Office of Oil and Othe following requirements: 1. Datum: NAD 1983, Zor height above mean sea legist 2. Accuracy to Datum – 3. 3. Data Collection Method Survey grade GPS: Post Free Real-Year Mapping Grade GPS: Post Free Post Free Real-Year P	for a plugging permit or assigne Gas will not accept GPS coordin ne: 17 North, Coordinate Units: level (MSL) – meters05 meters d: Processed Differential	d API number on the lates that do not meet RE Office of meters, Altitude:
preparing a new well location plat of above well. The Office of Oil and Othe following requirements: 1. Datum: NAD 1983, Zornheight above mean sea legist above mean sea legist above mean sea legist above mean sea legist above grade GPS: Post Post Post Post Post Post Post Post	for a plugging permit or assigne Gas will not accept GPS coordin ne: 17 North, Coordinate Units: level (MSL) – meters05 meters d: Processed Differential ost Processed Differential st Processed Differential ost Processed Differential ost Processed Differential st Processed Differential on required by law and the regular	d API number on the lates that do not meet RE Office of meters, Altitude: JUN Environment well location. ny knowledge and
preparing a new well location plat to above well. The Office of Oil and Othe following requirements: 1. Datum: NAD 1983, Zorn height above mean sea location and the following requirements: 1. Datum: NAD 1983, Zorn height above mean sea location and the location plat to the following requirements: 1. Datum: NAD 1983, Zorn height above mean sea location and the location and the location and the location and the location plat to the following requirements: 1. Datum: NAD 1983, Zorn height above mean sea location and the locatio	for a plugging permit or assigne Gas will not accept GPS coordin ne: 17 North, Coordinate Units: level (MSL) – meters05 meters d: Processed Differential ost Processed Differential st Processed Differential ost Processed Differential ost Processed Differential st Processed Differential on required by law and the regular	well location. ny knowledge and attentions issued and

