

west virginia department of environmental protection

Office of Oil and Gas 601 57th Street, S.E. Charleston, WV 25304 (304) 926-0450 fax: (304) 926-0452

Austin Caperton, Cabinet Secretary www.dep.wv.gov

Monday, October 22, 2018
WELL WORK PLUGGING PERMIT
Not Available Plugging

CONSOLIDATION COAL COMPANY 1 BRIDGE STREET

MONONGAH, WV 265540000

Re: Permit approval for 6339A 47-103-03257-00-00

This well work permit is evidence of permission granted to perform the specified well work at the location described on the attached pages and located on the attached plat, subject to the provisions of Chapter 22 of the West Virginia Code of 1931, as amended, and all rules and regulations promulgated thereunder, and to any additional specific conditions and provisions outlined in the pages attached hereto. Notification shall be given by the operator to the Oil and Gas Inspector at least 24 hours prior to the construction of roads, locations, and/or pits for any permitted work. In addition, the well operator shall notify the same inspector 24 hours before any actual well work is commenced and prior to running and cementing casing. Spills or emergency discharges must be promptly reported by the operator to 1-800-642-3074 and to the Oil and Gas Inspector.

Upon completion of the plugging well work, the above named operator will reclaim the site according to the provisions of WV Code 22-6-30. Please be advised that form WR-38, Affidavit of Plugging and Filling Well, is to be submitted to this office within 90 days of completion of permitted well work, as should form WR-34 Discharge Monitoring Report within 30 days of discharge of pits, if applicable. Failure to abide by all statutory and regulatory provisions governing all duties and operations hereunder may result in suspension or revocation of this permit and, in addition, may result in civil and/or criminal penalties being imposed upon the operators.

Per 35 CSR 4-5.2.g this permit will expire in two (2) years from the issue date unless permitted well work is commenced. If there are any questions, please feel free to contact me at (304) 926-0450.

James A. Martin

Chief

Operator's Well Number: 6339A

Farm Name: COASTAL FOREST RESOURC

U.S. WELL NUMBER: 47-103-03257-00-00

Not Available Plugging
Date Issued: 10/22/2018

Promoting a healthy environment.

PERMIT CONDITIONS

West Virginia Code §22-6-11 allows the Office of Oil and Gas to place specific conditions upon this permit. Permit conditions have the same effect as law. Failure to adhere to the specified permit conditions may result in enforcement action.

CONDITIONS

- 1. All pits must be lined with a minimum of 20 mil thickness synthetic liner.
- 2. In the event of an accident or explosion causing loss of life or serious personal injury in or about the well or while working on the well, the well operator or its contractor shall give notice, stating the particulars of the accident or explosion, to the oil and gas inspector and the Chief within twenty-four (24) hours.
- 3. Well work activities shall not constitute a hazard to the safety of persons.

WW-4B Rev. 2/01

1) Date	SEF	TEME	BER 1	3,	20	18
2) Opera	tor	¹ s				
Well	No.		63	339A		
3) API W	ell	No.	47-	103	-	
2111			_		-	03-70

9/27/18

STATE OF WEST VIRGINIA DEPARTMENT OF ENVIRONMENTAL PROTECTION OFFICE OF OIL AND GAS

	(If "Gas, Production or Un	nderground storage Deep / Shallow
5)	Location: Elevation 1206.37	Watershed PRICE FORK OF TEN MILE RUN OF PRICES RUN OF SOUTH FORK FISHING CREEK
	District GRANT	County WETZEL Quadrangle WALLACE, WV 7.5
6)	Well Operator CONSOLIDATION COAL COMPANY	7) Designated Agent DAVID RODDY
	Address 1 BRIDGE STREET	Address 1 BRIDGE STREET
	MONONGAH, WV 26554	MONONGAH, WV 26554
8)	Oil and Gas Inspector to be notified	9) Plugging Contractor
	Name DEREK HAUGHT	Name
	Address P.O. BOX 85	Address
0)	SEE EXHIBIT NO. 1	nner of plugging this well is as follows:
0)	Work Order: The work order for the man	nner of plugging this well is as follows:
0)	Work Order: The work order for the man	
0)	Work Order: The work order for the man	
00)	Work Order: The work order for the man	
0)	Work Order: The work order for the man	
0)	Work Order: The work order for the man	

Derek M. Haught

Work order approved by inspector _

EXHIBIT NO.1

From the experience and technology developed since 1970 in plugging oil and gas wells for mining through, Consolidation Coal's Northern West Virginia Operations will utilize the following method to plug all future wells.

SOLID PLUG METHOD

- (a) If active well: clean out to total depth and plug back according to state regulations to a minimum of 200 feet below lowest minable coal seam.
- (b) If abandoned well: clean out to first plug 200 feet below lowest minable coal seam.
- (c) Circulate through tubing or drill steel an expanding Class A cement plug from a minimum of 200 feet below minable coal seam to a point 100 feet above minable coal.

Circulate through tubing or drill steel an expanding Class A cement plug from 100 feet above coal seam to surface.

A monument will be installed with API No. and stating "solid plug".

RECEIVED
Office of Oil and Gas

SEP 2 4 2018

U.S. Department of Labor

Mine Safety and Health Administration 4015 Wilson Boulevard Arlington, Virginia 22203-1984



JUL 13 2001

In the matter of Consolidation Coal Company Robinson Run No. 95 I.D. No. 46-01318 MSHA LOIC Petition for Modification

Docket No. M-2001-015-C

PROPOSED DECISION AND ORDER

On February 6, 2001, a petition was filed seeking a modification of the application of 30 CFR 75.1700 to Petitioner's Robinson Run No. 95 Mine. The Petitioner alleges that the alternative method outlined in the petition will at all times guarantee no less than the same measure of protection afforded by the standard.

The alternative method proposed by the petitioner is similar to that approved under similar petitions for modification with the exception of certain terms and conditions. Specifically, the District Manager has the authority to allow mining within 300 feet without plugging, and to accept wells cleaned and plugged prior to the effective date of this Order if the plugging methods are documented and meet the terms and conditions of this Order.

MSHA personnel conducted an investigation of the petition and filed a report of their findings and recommendations with the Administrator for Coal Mine Safety and Health. After a careful review of the entire record, including the petition and MSHA's investigative report and recommendation, this Proposed Decision and Order (PDO) is issued.

Finding of Fact and Conclusion of Law

The alternative method proposed by the Petitioner (as amended by MSHA) will at all times guarantee no less than the same measure of protection afforded the miners under 30 CFR 75.1700.

The petitioner reports that more than 550 oil and gas wells have been plugged and more than 475 plugged wells have been successfully mined through since the company first received modifications to the application of the standard at several of its other mines. Further, the petitioner adopted the special terms and condition MSHA imposed in Docket No. M-1990-066-C for the Shoemaker Mine. The petitioner plans to clean out and plug all wells including those with existing plugging affidavits, prior to mining through.

Typically, the wells are less than 2000 feet deep. The Robinson Run No. 95 Mine is extracting coal on the Pittsburgh Coal Seam. There are old workings on the coal seams above, and coal seams which are greater than 24 inches thick both above and below the current mine workings at various locations. Generally, the Pittsburgh Coal Seam is 200 to 700 feet from the surface depending upon the topography. The majority of the wells which will be plugged were drilled before 1930 prior to enactment of any drilling or plugging standards. Also, many of the well were abandoned before federal or state regulations became effective.

Unless the existing records show that an abandoned well was plugged using techniques equivalent to this proposed decision and order's terms and condition, and that information is submitted and accepted in accordance with Paragraph 2(s) as providing the required level of safety by the District Manager, the well shall be again cleaned, inadequate plugging materials drilled out and the well plugged in accordance with the terms and conditions of this proposed decision and order before such wells may be cut through or approached within the allowed limits. The summary information provided by the petition suggests that special attention to securing and interpreting the suite of drill logs required by Paragraph 1(a)(4) is needed to ensure that, at a minimum, the expanding cement plug extends from at least 200 feet below the lowest minable seam through 100 feet above the highest minable seam, unless the seams are separated by an interval greater than 300 feet, in which case each seam may be plugged individually.

On the basis of the petition and the findings of MSHA's investigation, Consolidation Coal Company is granted a modification of the application of 30 CFR 75.1700 to its Robinson Run No. 95 Mine. The mine is currently plugging and cutting through oil and gas wells using the special terms and conditions granted in the Proposed Decision and Order for Docket No. M-1979-261-C finalized August 18, 1980. This PDO will supercede the terms and conditions of that Order when it becomes effective.

ORDER

Wherefore, pursuant to the authority delegated by the Secretary of Labor to the Administrator for Coal Mine Safety and Health, and pursuant to Section 101(c) of the Federal Mine Safety and Health Act of 1977, 30 U.S.C., sec. 811(c), it is ordered that Consolidation Coal Company's Petition for Modification of the application of 30 CFR 75.1700 at the Robinson Run No. 95 Mine is hereby:

. . . k

يز إلى

GRANTED, for mining through or near (whenever the safety barrier diameter is reduced to a distance less than the District Manager would approve pursuant to Section 75.1700) plugged oil or gas wells penetrating the Pittsburgh seam and other minable coal seams, conditioned upon compliance with the following terms and conditions:

- 1. Procedures to be utilized when plugging oil or gas wells.
 - a. <u>Cleaning out and preparing oil and gas wells.</u>
 Prior to plugging an oil or gas well, the following procedure shall be followed:
 - (1) A diligent effort shall be made to clean the borehole to the original total depth. If this depth cannot be reached, the borehole shall be cleaned out to a depth which would permit the placement of at least 200 feet of expanding cement below the base of the lowest minable coal bed.
 - (2) When cleaning the borehole, a diligent effort shall be made to remove all the casing in the borehole. If it is not possible to remove all casing, the casing which remains shall be perforated, or ripped, at intervals spaced close enough to permit expanding cement slurry to infiltrate the annulus between the casing and the borehole wall for a distance of at least 200 feet below the base of the lowest minable coal bed.
 - (3) If the cleaned-out borehole produces gas, a mechanical bridge plug shall be placed in the borehole in a competent stratum at least 200 feet below the base of the lowest minable coal bed, but above the top of the uppermost hydrocarbon-producing stratum. If it is not possible to set a mechanical bridge plug, a substantial brush plug may be used in place of the mechanical bridge plug.
 - (4) A suite of logs shall be made consisting of a caliper survey, directional deviation survey, and log(s) suitable for determining the top and bottom of the lowest minable coal bed and

i., "1

. P. .

potential hydrocarbon producing strata and the location for the bridge plug.

- (5) If the uppermost hydrocarbon-producing stratum is within 200 feet of the base of the lowest minable coal bed, properly placed mechanical bridge plugs or a suitable brush plug described in Subparagraph (a) (3) shall be used to isolate the hydrocarbon producing stratum from the expanding cement plug.

 Nevertheless, a minimum of 200 feet of expanding cement shall be placed below the lowest minable coal bed.
- (6) The wellbore shall be completely filled and circulated with a gel that inhibits any flow of gas, supports the walls of the borehole, and increases the density of the expanding cement. This gel shall be pumped through open-end tubing run to a point approximately 20 feet above the bottom of the cleaned out area of the borehole or bridge plug.
- b. <u>Plugging oil or gas wells to the surface.</u> The following procedures shall be utilized when plugging gas or oil wells to the surface:
 - (1) A cement plug shall be set in the wellbore by pumping an expanding cement slurry down the tubing to displace the gel and fill the borehole to the surface. (As an alternative, the cement slurry may be pumped down the tubing so that the borehole is filled with Portland cement or a Portland cement-fly ash mixture from a point approximately 100 feet above the top of the lowest minable coal bed to the surface with an expanding cement plug extending from at least 200 feet below the lowest minable coal bed to the bottom of the Portland cement.) There shall be at least 200 feet of expanding cement below the base of the lowest minable coal bed.
 - (2) A small quantity of steel turnings, or other small magnetic particles, shall be embedded in the top of the cement near the surface to serve as a permanent magnetic monument of the borehole.

- c. Plugging oil or gas wells using the vent pipe method. The following procedures shall be utilized when using the vent pipe method for plugging oil and gas wells:
 - (1) A 4%-inch or larger vent pipe shall be run into the wellbore to a depth of 100 feet below the lowest minable coal bed and swedged to a smaller diameter pipe, if desired, which will extend to a point approximately 20 feet above the bottom of the cleaned out area of the borehole or bridge plug.
 - (2) A cement plug shall be set in the wellbore by pumping an expanding cement slurry, Portland cement, or a Portland cement-fly ash mixture down the tubing to displace the gel so that the borehole is filled with cement. The borehole and the vent pipe shall be filled with expanding cement for a minimum of 200 feet below the base of the lowest minable coal bed. The top of the expanding cement shall extend upward to a point approximately 100 feet above the top of the lowest minable coal bed.
 - (3) All fluid shall be evacuated from the vent pipe to facilitate testing for gases. During the evacuation of fluid, the expanding cement shall not be disturbed.
 - (4) The top of the vent pipe shall be protected to prevent liquids or solids from entering the wellbore, but permit ready access to the full internal diameter of the vent pipe when necessary.
- d. <u>Plugging oil and gas wells for use as degasification boreholes.</u> The following procedures shall be utilized when plugging oil or gas wells for subsequent use as degasification boreholes:
 - (1) A cement plug shall be set in the wellbore by pumping an expanding cement slurry down the tubing to displace the gel and provide at least 200 feet of expanding cement below the lowest minable coal bed. The top of the

expanding cement shall extend upward to a point above the top of the coal bed being mined. This distance shall be based on the average height of the roof strata breakage for the mine.

- (2) To facilitate methane drainage, degasification casing of suitable diameter, slotted or perforated throughout its lower 150 to 200 feet, shall be set in the borehole to a point 10 to 30 feet above the top of the expanding cement.
- (3) The annulus between the degasification casing and the borehole wall shall be cemented from a point immediately above the slots or perforations to the surface.
- (4) The degasification casing shall be cleaned out for its total length.
- (5) The top of the degasification casing shall be fitted with a wellhead equipped as required by the District Manager. Such equipment may include check valves, shut-in valves, sampling port, flame arrestor equipment, and security fencing.
- 2. The following cut-through procedures (a-t) apply whenever the petitioner reduces the safety barrier diameter to a distance less than the District Manager would approve pursuant to Section 75.1700 or proceeds with an intent to cut through a plugged well:
 - a. Prior to reducing the safety barrier to a distance less than the District Manager would approve pursuant to Section 75.1700 or proceeding with an intent to cut through a plugged well, the operator shall notify the District Manager or his designee.
 - b. The MSHA District Manager or designee may conduct a conference prior to mining through any plugged well to review and approve the specific procedures for mining through the well. Representatives of the operator, the representative of the miners, and the appropriate State agency shall be informed, within a reasonable time prior to the conference, and be given an opportunity to attend

, w i

and participate. This meeting may be called by the operator.

- c. Mining in close proximity to or through a plugged well shall be done on a shift approved by the District Manager or designee.
- d. The District Manager or designee, representative of the miners, and the appropriate State agency shall be notified by the operator in sufficient time prior to the mining through operation in order to have an opportunity to have representatives present.
- e. When using continuous mining equipment, drivage sights shall be installed at the last open crosscut near the place to be mined to ensure intersection of the well. The drivage sites shall not be more than 50 feet from the well. When using longwall mining methods, drivage sights shall be installed on 10-foot centers for a distance of 50 feet in advance of the well bore. The drivage sights shall be installed in the headgate and tailgate.
- f. Firefighting equipment, including fire extinguishers, rock dust, and sufficient fire hose to reach the working face area of the mining through shall be available when either the conventional or continuous mining method is used. The fire hose shall be located in the last open crosscut of the entry or room. All fire hoses shall be ready for operation during the mining through.
- g. Sufficient supplies of roof support and ventilation materials shall be available and located at the last open crosscut. In addition, an emergency plug and/or plugs shall be available in the immediate area of the cut through.
- h. The quantity of air required by the approved mine ventilation plan, but not less than 6,000 cubic feet of air per minute for scrubber equipped continuous miners or not less than 9,000 cubic feet per minute for continuous miner sections using auxiliary fans or line brattice only, shall be used to ventilate the working face during the mining through operation. The quantity of air

, at 1 ...

required by the ventilation plan, but not less than 30,000 cfm, shall reach the working face of each future longwall during the mine-through operation.

- i. Equipment shall be checked for permissibility and serviced on the shift prior to mining through the well.
- j. The methane monitor(s) on the continuous mining machine or the longwall shear and face shall be calibrated on the shift prior to mining through the well.
- k. When mining is in progress, tests for methane shall be made with a hand-held methane detector at least every 10 minutes from the time that mining with the continuous mining machine is within 30 feet of the well until the well is intersected and immediately prior to mining through. When mining with longwall mining equipment, the tests for methane shall be made at least every 10 minutes when the longwall face is within 10 feet of the well. During the actual cutting through process, no individual shall be allowed on the return side until mining through has been completed and the area has been examined and declared safe.
- 1. When using continuous mining methods, the working place shall be free from accumulations of coal dust and coal spillages, and rock dust shall be placed on the roof, rib and floor to within 20 feet of the face when mining through or near the well on the shift or shifts during which the cut through will occur. On longwall sections rock dusting shall be conducted and placed on the roof, rib, and floor up to both headgate and tailgate gob.
- m. When the wellbore is intersected, all equipment shall be deenergized and the place thoroughly examined and determined safe before mining is resumed. Any well casing shall be removed and no open flame shall be permitted in the area until adequate ventilation has been established around the wellbore.

e per e

- n. After a well has been intersected and the working place determined safe, mining shall continue inby the well a sufficient distance to permit adequate ventilation around the area of the wellbore.
- No person shall be permitted in the area of the mining through operation except those actually engaged in the operation, company personnel, representatives of the miners, personnel from MSHA, and personnel from the appropriate State agency.
- p. The mining through operation shall be under the direct supervision of a certified official. Instructions concerning the mining through operation shall be issued only by the certified official in charge.
- q. MSHA personnel may interrupt or halt the mining through operation when it is necessary for the safety of the miners.
- r. A copy of the petition shall be maintained at the mine and be available to the miners.
- s. The Petitioner shall file a plugging affidavit setting forth the persons who participated in the work, a description of the plugging work, and a certification by the Petitioner that the well has been plugged as described.
- t. Within 60 days after this PDO becomes final, the Petitioner shall submit proposed revisions for its approved 30 CFR Part 48 training plan to the Coal Mine Safety and Health District Manager. These proposed revisions shall include initial and refresher training regarding compliance with the terms and conditions stated in the PDO.

Any party to this action desiring a hearing on this matter must file in accordance with 30 CFR 44.14, within 30 days. The request for hearing must be filed with the Administrator for Coal Mine Safety and Health, 4015 Wilson Boulevard, Arlington, Virginia 22203.

If a hearing is requested, the request shall contain a concise summary of position on the issues of fact or law desired to be raised by the party requesting the hearing, including specific

P .

objections to the proposed decision. A party other than Petitioner who has requested a hearing shall also comment upon all issues of fact or law presented in the petition, and any party to this action requesting a hearing may indicate a desired hearing site. If no request for a hearing is filed within 30 days after service thereof, the Decision and Order will become final and must be posted by the operator on the mine bulletin board at the mine.

Michael U./Lawless Deputy Administrator

for Coal Mine Safety and Health

Certificate of Service

I hereby certify that a copy of this proposed decision was served personally or mailed, postage prepaid, this 13 day of _______, 2001 to:

Robert M. Vukas, Esq. CONSOL, Inc. Consol Plaza 1800 Washington Road Pittsburgh, Pennsylvania 15241-1421

Addressee of Record Mr. James Siko, Superintendent Consolidation Coal Company Robinson Run No. 95 RT. 2, Box 152 Mannington, West Virginia 26582 Ms. Joyce A. Hanula
United Mine Workers
of America
8315 Lee Highway
Fairfax, Virginia 22031-2215

SUSAN Y. LEE

Mine Safety and Health Technician

cc: Mr. Ronald L. Harris



Select County:	(103) Wetzel	*	Select datatypes:	(Check All)		
Enter Permit #:	70712		Location .	* Production	d	Plugging
0.00	-		* Owner/Completion	Stratigraphy	4	Sample
Get Data	Reset		Pay/Show/Water	→ Logs	4	Btm Hole Loc

Table Descriptions
County Code Translations
Permit-Numbering Series
Usage Notes
Contact Information
Disclaimer
WYGES Main
"Pipefine-Plus" New

WV Geological & Economic Survey.

Well: County = 103 Permit = 70712

Report Time: Monday, September 10, 2018 5;44:37 AM

Location Information: View Map

API COUNTY PERMIT TAX DISTRICT QUAD 75 QUAD 15 LAT DD LON DD UTME UTMN 4710370712 Wetzel 70712 Grant Wallace Clarksburg 39.489345 -80.493678 543539.9 4371204.3

There is no Bottom Hole Location data for this well

Owner Information:

40000000

Completion Information:

API CMP_DT SPUD_DT ELEV DATUM FIELD DEEPEST_FM DEEPEST_FMT INITIAL_CLASS FINAL_CLASS TYPE RIG CMP_MTHD TVD TMD NEW_FTG KOD G_BEF G_AFT O_BEF O_AFT NGL_BEF NGL_AFT P_BEF TI_BEF P_AFT TI_AFT BH_P_BE 4710370712 44- 44- 44-

There is no Pay data for this well

There is no Production Gas data for this well

There is no Production Oil data for this well ** some operators may have reported NGL under Oil

There is no Production NGL data for this well ** some operators may have reported NGL under Oil

There is no Production Water data for this well

There is no Stratigraphy data for this well

There is no Wireline (E-Log) data for this well

There is no Plugging data for this well

There is no Sample data for this well

SEP 2 4 2018

WV Department of Environmental Protection

47-103-03257 P

FORMERLY APT No. 47-103-70712

WW-4A Revised 6-07

SEPTEMBER 13, 2018 1) Date: 2) Operator's Well Number

6339A

3) API Well No.: 47 -

103

STATE OF WEST VIRGINIA DEPARTMENT OF ENVIRONMENTAL PROTECTION, OFFICE OF OIL AND GAS

(a) Name	COASTAL FOREST RESOURCES	Name CONSOLIDATION COAL C	00.
Address	PO BOX 709	Address 1 BRIDGE STREET	
	BUCKHANNON, WV 26201	MONONGAH, WV 26554	
(b) Name	-	(b) Coal Owner(s) with Declarati	on
Address		Name	
		Address	
(c) Name		Name	
Address		Address	
Inspector	DEREK HAUGHT	(c) Coal Lessee with Declaration	
Address	P.O. BOX 85	Name	
	SMITHVILLE, WV 26178	Address	
Telephone	(304) 206-7613		
(1) The well (2) The	application to Plug and Abandon a Well o its and the plugging work order; and plat (surveyor's map) showing the well loca	You should have received this Form and the on Form WW-4B, which sets out the parties involvation on Form WW-6. rights regarding the application which are summarized in the s	ved in the work and describes the
(1) The well (2) The The reason However, Take notic accompany Protection, the Applic	application to Plug and Abandon a Well of its and the plugging work order; and plat (surveyor's map) showing the well locally you received these documents is that you have you are not required to take any action at all. The that under Chapter 22-6 of the West Virginia Ching documents for a permit to plug and abandon with respect to the well at the location describes	on Form WW-4B, which sets out the parties involved ation on Form WW-6. Tights regarding the application which are summarized in the control of the office of Oil and Gas, West of the attached application and depicted on the attacher of the ortifice of ortheattacher of the ortheattacher of certified mail or delivered by hand to the person	red in the work and describes the notice in the instructions on the reverses side. Is filed this Notice and Application and Virginia Department of Environmental deform WW-6. Copies of this Notice,
(1) The well (2) The The reason However, Take notic accompany Protection, the Applic certain circ	application to Plug and Abandon a Well of its and the plugging work order; and plat (surveyor's map) showing the well locally you received these documents is that you have you are not required to take any action at all. The entire that under Chapter 22-6 of the West Virginia Coving documents for a permit to plug and abandon with respect to the well at the location described ation, and the plat have been mailed by register turnstances) on or before the day of mailing or described to the well at the location.	on Form WW-4B, which sets out the parties involved ation on Form WW-6. Trights regarding the application which are summarized it code, the undersigned well operator proposes to file or have a well with the Chief of the Office of Oil and Gas, West do not not attached Application and depicted on the attached or certified mail or delivered by hand to the person divery to the Chief.	red in the work and describes the notice in the instructions on the reverses side. Is filed this Notice and Application and Virginia Department of Environmental of Form WW-6. Copies of this Notice,
(1) The well (2) The The reason However, Take notic accompany Protection, the Applic certain circ	application to Plug and Abandon a Well of its and the plugging work order; and plat (surveyor's map) showing the well locally you received these documents is that you have you are not required to take any action at all. The state of the west Virginia Coping documents for a permit to plug and abandon with respect to the well at the location describeration, and the plat have been mailed by register turnstances) on or before the day of mailing or describeration. Well Operate By:	on Form WW-4B, which sets out the parties involved ation on Form WW-6. Trights regarding the application which are summarized it code, the undersigned well operator proposes to file or had a well with the Chief of the Office of Oil and Gas, West don the attached Application and depicted on the attachered or certified mail or delivered by hand to the person divery to the Chief. Or CONSOLIDATION COAL COMPANY DAVID RODDY	red in the work and describes the notice in the instructions on the reverses side. Is filed this Notice and Application and Virginia Department of Environmental deform WW-6. Copies of this Notice,
(1) The well (2) The The reason However, Take notic accompany Protection, the Applic certain circ	application to Plug and Abandon a Well of its and the plugging work order; and plat (surveyor's map) showing the well locally you received these documents is that you have you are not required to take any action at all. The that under Chapter 22-6 of the West Virginia Coving documents for a permit to plug and abandon with respect to the well at the location described ation, and the plat have been mailed by register turnstances) on or before the day of mailing or described at the location described at the location described at the plat have been mailed by register turnstances) on or before the day of mailing or described at the location described at the locati	on Form WW-4B, which sets out the parties involved ation on Form WW-6. Trights regarding the application which are summarized it code, the undersigned well operator proposes to file or has a well with the Chief of the Office of Oil and Gas, West do not the attached Application and depicted on the attached red or certified mail or delivered by hand to the person divery to the Chief. Or CONSOLIDATION COAL COMPANY DAVID RODDY PROJECT ENGINEER	red in the work and describes the notice in the instructions on the reverses side. Is filed this Notice and Application and Virginia Department of Environmental deform WW-6. Copies of this Notice.
(1) The well (2) The The reason However, Take notic accompany Protection, the Applic certain circ	application to Plug and Abandon a Well of its and the plugging work order; and plat (surveyor's map) showing the well locally you received these documents is that you have you are not required to take any action at all. The that under Chapter 22-6 of the West Virginia Coving documents for a permit to plug and abandon with respect to the well at the location described ation, and the plat have been mailed by register numstances) on or before the day of mailing or described at the location described at the plat have been mailed by register numstances) on or before the day of mailing or described at the location	on Form WW-4B, which sets out the parties involved ation on Form WW-6. Trights regarding the application which are summarized in the content of the content	red in the work and describes the name of the instructions on the reverses side. In the instruction in
(1) The well (2) The The reason However, Take notic accompany Protection, the Applic certain circ	application to Plug and Abandon a Well of its and the plugging work order; and plat (surveyor's map) showing the well locally our received these documents is that you have you are not required to take any action at all. The that under Chapter 22-6 of the West Virginia Coving documents for a permit to plug and abandon with respect to the well at the location described ation, and the plat have been mailed by register aumstances) on or before the day of mailing or described at the location described at the lo	on Form WW-4B, which sets out the parties involved ation on Form WW-6. Trights regarding the application which are summarized in the control of the office of the office of the office of the office of the attached on the attached Application and depicted on the attached red or certified mail or delivered by hand to the person of the control of the office of the of	red in the work and describes the name of the instructions on the reverses side. Is filed this Notice and Application and Virginia Department of Environmental deform WW-6. Copies of this Notice, s) named above (or by publication in
(1) The well (2) The The reason However, Take notic accompany Protection, the Applic certain circ	application to Plug and Abandon a Well of its and the plugging work order; and plat (surveyor's map) showing the well locally you received these documents is that you have you are not required to take any action at all. The that under Chapter 22-6 of the West Virginia Coving documents for a permit to plug and abandon with respect to the well at the location described ation, and the plat have been mailed by register numstances) on or before the day of mailing or described at the location described at the plat have been mailed by register numstances) on or before the day of mailing or described at the location	on Form WW-4B, which sets out the parties involved ation on Form WW-6. Trights regarding the application which are summarized in the content of the content	red in the work and describes the notice in the instructions on the reverses side. Is filed this Notice and Application and Virginia Department of Environmental deform WW-6. Copies of this Notice,

Oil and Gas Privacy Notice

The Office of Oil and Gas processes your personal information, such as name, address and phone number, as a part of our regulatory duties. Your personal information may be disclosed to other State agencies or third parties in the normal course of business or as needed to comply with statutory or regulatory requirements, including Freedom of Information Act requests. Our office will appropriately secure your personal information. If you have any questions about our use of your personal information, please contact DEP's Chief Privacy Officer at depprivacyoffier@wv.gov.

STATE OF WEST VINGSOM

WW-9 (5/16)

API Number 47 -	103
Operator's Well No.	6339A

STATE OF WEST VIRGINIA DEPARTMENT OF ENVIRONMENTAL PROTECTION OFFICE OF OIL AND GAS FLUIDS/ CUTTINGS DISPOSAL & RECLAMATION PLAN

Operator Name C	Consolidation Coal Company OP Code 10950
Watershed (HUC	10) PRICE FORK OF TEN MLE RUN OF PRICES RUN OF SOUTH FORK FISHING CREEK Quadrangle WALLACE, WV 7.5"
Do you anticipate	using more than 5,000 bbls of water to complete the proposed well work? Yes No
Will a pit be used	1? Yes No
	ase describe anticipated pit waste:
Will a sy	/nthetic liner be used in the pit? Yes No ✓ If so, what ml.?
Proposed	d Disposal Method For Treated Pit Wastes:
	Land Application (if selected provide a completed form WW-9-GPP) Underground Injection (UIC Permit Number) Reuse (at API Number)
	Off Site Disposal (Supply form WW-9 for disposal location) Other (Explain Tanks, see attached letter
Will closed loop s	systembe used? If so, describe: Yes. Gel circulated from tank thru well bore and returned to tank
Drilling medium	anticipated for this well (vertical and horizontal)? Air, freshwater, oil based, etc. Gel or Cement
-If oil ba	sed, what type? Synthetic, petroleum, etc
Additives to be us	sed in drilling medium? Bentonite, Bicarbonate of Soda
Drill cuttings disp	oosal method? Leave in pit, landfill, removed offsite, etc. Shaker cutting buried on site
-If left in	pit and plan to solidify what medium will be used? (cement, lime, sawdust) N/A
-Landfill	or offsite name/permit number? N/A
Permittee shall pro West Virginia sol where it was prop	ovide written notice to the Office of Oil and Gas of any load of drill cuttings or associated waste rejected at any id waste facility. The notice shall be provided within 24 hours of rejection and the permittee shall also disclose erly disposed.
on April 1, 2016, provisions of the provisions of the regulation can I certify application form a the information, I	that I understand and agree to the terms and conditions of the GENERAL WATER POLLUTION PERMIT issued by the Office of Oil and Cas of the West Virginia Department of Environmental Protection. I understand that the permit are enforceable by law. Violations of any term or condition of the general permit and/or other applicable law lead to enforcement action. under penalty of law that I have personally examined and am familiar with the information submitted on this and all attachments thereto and that, based on my inquiry of those individuals immediately responsible for obtaining believe that the information is true, accurate, and complete. I am aware that there are significant penalties for information, including the possibility of fine or imprisonment.
Company Official	Signature
Company Official	(Typed Name) DAVID RODDY
Company Official	Title Project Engineer
Subscribed and sv	Notas Publisher Medical September 201/8, 28 MINISTER SERVICE S
My commission e	

Proposed Revegetation Treatme	ent: Acres Disturbed	Preveg etation pH	-
Lime 3	Tons/acre or to correct to	_{pH} 6.0	
Fertilizer type 10-20-	-20 or equivalent	_	
Fertilizer amount 500		_lbs/acre	
Mulch 2	То	ons/acre	
	5	Seed Mixtures	
Temp	orary	Perman	ent
Seed Type	lbs/acre	Seed Type	lbs/acre
See Attachment	100	See Attachment	100
Maps(s) of road, location, pit at provided). If water from the pit (L, W), and area in acres, of the	will be land applied, provide land application area.	plication (unless engineered plans includi e water volume, include dimensions (L, \	ing this info have been w, D) of the pit, and o
provided). If water from the pit (L, W), and area in acres, of the Photocopied section of involved	will be land applied, provide land application area. d 7.5' topographic sheet.	e water volume, include dimensions (L, \	W, D) of the pit, and
Maps(s) of road, location, pit at provided). If water from the pit (L, W), and area in acres, of the Photocopied section of involved Plan Approved by: Description	will be land applied, provide land application area. d 7.5' topographic sheet.	e water volume, include dimensions (L, V	W, D) of the pit, and o
Maps(s) of road, location, pit as provided). If water from the pit (L, W), and area in acres, of the Photocopied section of involved	will be land applied, provide land application area. d 7.5' topographic sheet.	e water volume, include dimensions (L, \	W, D) of the pit, and o
Maps(s) of road, location, pit at provided). If water from the pit (L, W), and area in acres, of the Photocopied section of involved Plan Approved by: Description	will be land applied, provide land application area. d 7.5' topographic sheet.	e water volume, include dimensions (L, V	W, D) of the pit, and o
Maps(s) of road, location, pit at provided). If water from the pit (L, W), and area in acres, of the Photocopied section of involved Plan Approved by: Description	will be land applied, provide land application area. d 7.5' topographic sheet.	e water volume, include dimensions (L, V	W, D) of the pit, and o
Maps(s) of road, location, pit at provided). If water from the pit (L, W), and area in acres, of the Photocopied section of involved Plan Approved by: Description	will be land applied, provide land application area. d 7.5' topographic sheet.	e water volume, include dimensions (L, V	W, D) of the pit, and o
Maps(s) of road, location, pit at provided). If water from the pit (L, W), and area in acres, of the Photocopied section of involved Plan Approved by: Description	will be land applied, provide land application area. d 7.5' topographic sheet.	e water volume, include dimensions (L, V	W, D) of the pit, and o
Maps(s) of road, location, pit at provided). If water from the pit (L, W), and area in acres, of the Photocopied section of involved Plan Approved by: Description	will be land applied, provide land application area. d 7.5' topographic sheet.	e water volume, include dimensions (L, V	W, D) of the pit, and o
Maps(s) of road, location, pit at provided). If water from the pit (L, W), and area in acres, of the Photocopied section of involved Plan Approved by: Description	will be land applied, provide land application area. d 7.5' topographic sheet.	e water volume, include dimensions (L, V	W, D) of the pit, and o
Maps(s) of road, location, pit at provided). If water from the pit (L, W), and area in acres, of the Photocopied section of involved Plan Approved by: Description	will be land applied, provide land application area. d 7.5' topographic sheet. k M. Haught	e water volume, include dimensions (L, V	W, D) of the pit, and o

* 1064 E MAIN HWY 60 HOUSE *2 * MOREHEAD KY 40351 * AMS * 4923



NOTICE TO CONSUMERS

"Notice: Arbitration/concileation/mediatron required by several states. Under the seed laws of several states, arbitration, mediation, or conditation is required as a prerequisite to maintaining a legal action based upon the failure of seed, to which this notice is attached, to produce as represented. The nounce is attached, no produce as represented. The consumer shall file a complaint (sworn for AR, FL, IN, MS, SC, TX, WA; signed only CA, ID, ND, SD) along with the required timp fee (where applicable) with the Commissioner/Director/Secretary of Agriculture, Seed Commissioner (IN), or Chief Agricultural Officer within such time as to permit inspection of the crops, plants, α trees by the designated agency and the seedsman from whom the seed was purchased. A copy of the complaint shall be sent to the seller by certified or registered mail or as otherwise provided by state statue."

NOTICE TO BUYER WE WARRANT THAT SEEDS WE SELL WILL CONFORM TO THE LABEL DESCRIPTION REQUIRED UNDER STATE AND FEDERAL LAWS. WITHIN RECOGNIZED TOLERANCES. WE MAKE NO WARRANTIES, EXPRESSED OR IMPLIED, OF MERCHANTABILITY. FTINESS FOR PURPOSE, OR OTHERWISE. WHICHWOULD EXTEND BEYOND SUCH DESCRIPTIONS, AND IN ANY EVENT CUR LIABILITY FOR BREACH OF ANY WARRANTY OR CONTRACT WITH RESPECT TO SUCH SEED IS LIMITED TO THE PURCHASE PHICE OF SUCH SEEDS.

MIXTURE-COASTAL S				711080		
LOT NO:7M1000 CROP: .58	INERT: 1.56 WEED SEED:	. 26				
KIND ANNUAL RYEGRASS ORCHARDGRASS COATING MATERIA	VARIETY MAGNUM POTOMAC		ORG OR OR	PURE GERM 29.40 90.00 11.39 85.00	HARD .00	DORM TEST .00 10/16 .00 11/16
CONTING MATERIAL PERENNIAL RYEGRASS CLOVER CONTING MATERIAL	LINN NOT STATED		oŕ or	8.00 .00 19.60 85.00 6.40 85.00 3.40 .00	.00 .00 .00 .00 .00 .00	.00 11/16 .00 11/16 .00 12/16
TIMOTHY BIRDSFOOT TREFOIL CORTING MATERIAL	CLIMAX NOT STATED		cań Cań	9.80 85.00 2.83 83.00	.00 .00 7.00	.00 12/16 .00 10/16 .00 11/16
LADING CLOVER COATING MATERIAL	SEMINOLE		OŔ	1.91 .00 3.17 60.00 1	. 00 25. 00 28. 25	.00 11/16 .00 8/16

Memo Treatments

NOXIOUS WEEDS PER LB:

RECEIVED Office of Oil and Gas

SEP 2 4 2018

WV Department of **Environmental Protection**

Consolidation Coal Company Northern West Virginia Operations 1 Bridge Street Monongah, WV 26554

phone: 304-534-4748

fax:

304-534-4739 e-mail: ronnieharsh@consolenergy.com

web:

www.coalsource.com

*Name: RONNIE HARSH *title: Project Engineer

April. 7, 2014

Department of Environmental Protection Office of Oil and Gas 601 57th Street, SE Charleston, WV 25304-2345 Phone: (304) 926-0499 Fax: (304) 926-0452

To Whom It May Concern:

As per the Department of Environmental Protection, Office of Oil and Gas request, Consolidation Coal Company, Northern West Virginia Operations, submits the following procedures utilizing pit waste.

Upon submitting a well work application (without general permit for Oil and Gas Pit Waste Discharge Application), Consolidation Coal Company, Northern West Virginia Operations, will construct no pits, but instead will use mud tanks to contain all drilling muds.

Once the well is completed, that material (minus the cave material) will be trucked to the next well to be plugged or to DEP impoundment facilities number U-78-83, U-104-83, or U-1011-93.

Sincerely,

Ronnie Harsh **Project Engineer**

RECEIVED Office of Oil and Gas

SEP 2 4 2018

WV Department of Environmental Protection WW-9- GPP Rev. 5/16

N/A

Page 0 of 2

API Number 47 - 103
Operator's Well No. 633715

STATE OF WEST VIRGINIA DEPARTMENT OF ENVIRONMENTAL PROTECTION OFFICE OF OIL AND GAS GROUNDWATER PROTECTION PLAN

att CI	shed (HUC 10): PRICE FORK OF TEN MILE RUN OF PRICES RUN OF SOUTH FORK FISHING CREEK Quad; WALLACE, WV 7.5'
	Name:
9.111.3	Address.
	ist the procedures used for the treatment and discharge of fluids. Include a list of all operations that could contaminate the roundwater.
De	escribe procedures and equipment used to protect groundwater quality from the list of potential contaminant sources above.
	grand process of the second se
	st the closest water body, distance to closest water body, and distance from closest Well Head Protection Area to the scharge area.
ī	
Su	ummarize all activities at your facility that are already regulated for groundwater protection.
Su	ımmarize all activities at your facility that are already regulated for groundwater protection.
Su	immarize all activities at your facility that are already regulated for groundwater protection. RECEIVE

SEP 2 4 2018

5. Discuss any existing groundwater quality data for your facility or an adjacent property.

WV Department of Environmental Protection


WW-9- GPP Rev. 5/16	N/A	Page 2 of 2 API Number 47 - 103 - Operator's Well No. 6339 A
6. Provide a statement that n	o waste material will be used for deicing	g or fill material on the property.
7. Describe the groundwater provide direction on how	r protection instruction and training to to prevent groundwater contamination.	be provided to the employees. Job procedures shall
8. Provide provisions and fre	equency for inspections of all GPP eleme	nts and equipment.
Signature:		RECEIVED Office of Oil and G

Date:

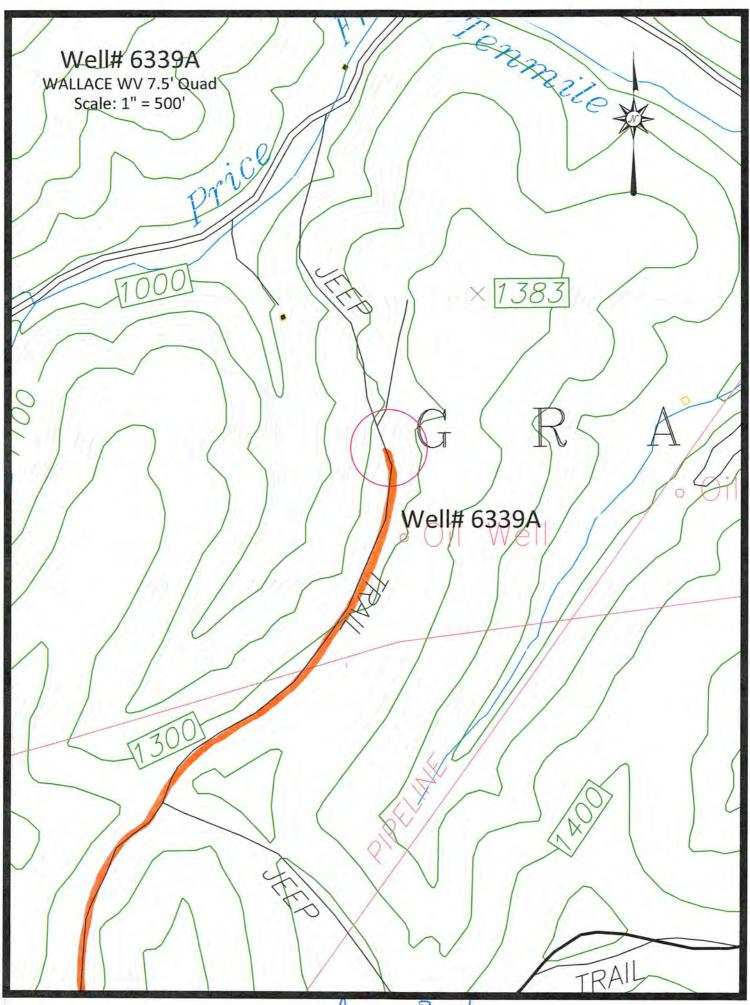
SEP 2 4 2018

WV Department of Environmental Protection

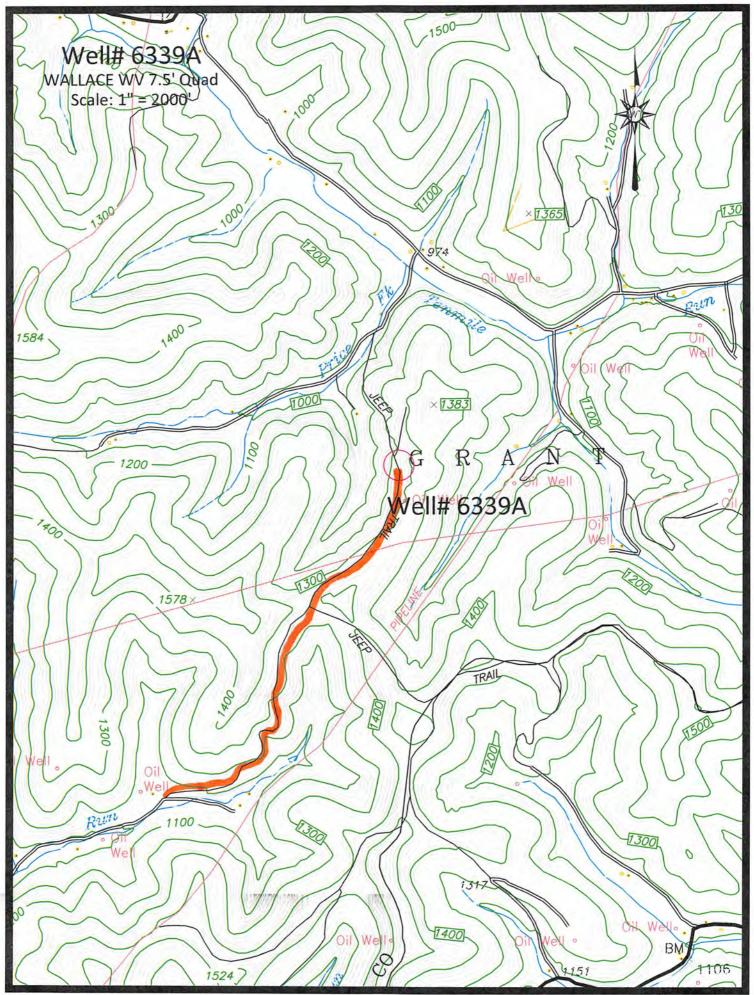
REPLACES API NO 47-103-70712



 $http://deparcgis1/ooggis/index.html?x = 543525 \& y = 4371198 \& datum = NAD83 \& pntlabel = ... \\ 10/16/2018 = 10/16/2018 + 10/16/2018$



-Access Road



Access Row


WW-7 8-30-06



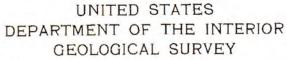
West Virginia Department of Environmental Protection Office of Oil and Gas

WELL LOCATION FORM: GPS

	" ELL LOC!	******	OILLII GI S	252341	
API: 4	7-103-0325	7	WELL NO.:	6339A	
FARM NAME: _	O. P. MCIN	TYRE			
RESPONSIBLE	PARTY NAME: CO		DATION COA		IY
COUNTY:	WETZEL	D	ISTRICT: GF	RANT	5
QUADRANGLE:	WALLACE	, WV 7	.5'		
SURFACE OWN	COACTA		EST RESC	URCES	
ROYALTY OWN	NER:				
UTM GPS NORT	THING: 4,371	,218 m		(1206")	
UTM GPS EAST	ING: 543,54	12 m	GPS ELEVATI	000	
above well. The O the following requ 1. Datum: height a 2. Accurac 3. Data Co	rell location plat for a ffice of Oil and Gas wirements: NAD 1983, Zone: 17 above mean sea level cy to Datum – 3.05 mollection Method: GPS × : Post Proces	vill not acce 7 North, Coo (MSL) – mo eters	pt GPS coordinate ordinate Units: me eters.	s that do not me	
Survey grade C		Differentia			SEP 2 4 2018
Manning Grad	e GPS : Post Pro				
Mapping Grade		me Differer			WV Department of Environmental Protection
I the undersigned, belief and shows a	size copy of the topo hereby certify this dat Il the information requ Office of Oil and Gas.	graphy ma a is correct uired by law	p showing the we to the best of my k and the regulation	nowledge and as issued and	
X3.X	P	- 19 M.	al Surveyor	SEPTEMBER 13, 2	2018
Signature		Ti	le	Date	



SEP 2 4 2018



WV Department of Environmental Protection

