

west virginia department of environmental protection

Office of Oil and Gas 601 57th Street, S.E. Charleston, WV 25304 (304) 926-0450 fax: (304) 926-0452

Austin Caperton, Cabinet Secretary www.dep.wv.gov

Tuesday, September 10, 2019
WELL WORK PLUGGING PERMIT
Not Available Plugging

CONSOLIDATION COAL COMPANY 1 BRIDGE STREET MONONGAH, WV 26554

Re: Permit approval for 4601 47-103-03320-00-00

This well work permit is evidence of permission granted to perform the specified well work at the location described on the attached pages and located on the attached plat, subject to the provisions of Chapter 22 of the West Virginia Code of 1931, as amended, and all rules and regulations promulgated thereunder, and to any additional specific conditions and provisions outlined in the pages attached hereto. Notification shall be given by the operator to the Oil and Gas Inspector at least 24 hours prior to the construction of roads, locations, and/or pits for any permitted work. In addition, the well operator shall notify the same inspector 24 hours before any actual well work is commenced and prior to running and cementing casing. Spills or emergency discharges must be promptly reported by the operator to 1-800-642-3074 and to the Oil and Gas Inspector.

Upon completion of the plugging well work, the above named operator will reclaim the site according to the provisions of WV Code 22-6-30. Please be advised that form WR-38, Affidavit of Plugging and Filling Well, is to be submitted to this office within 90 days of completion of permitted well work, as should form WR-34 Discharge Monitoring Report within 30 days of discharge of pits, if applicable. Failure to abide by all statutory and regulatory provisions governing all duties and operations hereunder may result in suspension or revocation of this permit and, in addition, may result in civil and/or criminal penalties being imposed upon the operators.

Per 35 CSR 4-5.2.g this permit will expire in two (2) years from the issue date unless permitted well work is commenced. If there are any questions, please feel free to contact me at (304) 926-0450.

James A. Martin Chief

Operator's Well Number: 4601

Farm Name: ENVIRO CON LTD. & ESTHER

U.S. WELL NUMBER: 47-103-03320-00-00

Not Available Plugging Date Issued: 9/10/2019

I

PERMIT CONDITIONS

West Virginia Code §22-6-11 allows the Office of Oil and Gas to place specific conditions upon this permit. Permit conditions have the same effect as law. Failure to adhere to the specified permit conditions may result in enforcement action.

CONDITIONS

- 1. All pits must be lined with a minimum of 20 mil thickness synthetic liner.
- 2. In the event of an accident or explosion causing loss of life or serious personal injury in or about the well or while working on the well, the well operator or its contractor shall give notice, stating the particulars of the accident or explosion, to the oil and gas inspector and the Chief within twenty-four (24) hours.
- 3. Well work activities shall not constitute a hazard to the safety of persons.

WW-4B Rev. 2/01

ORIGINAL APT No 47-103-71348

1) Date MAY 27 , 20 19 2) Operator's Well No. 4601 3) API Well No. 47- 103 - 71346

STATE OF WEST VIRGINIA DEPARTMENT OF ENVIRONMENTAL PROTECTION OFFICE OF OIL AND GAS

5)	Well Type: Oil / Gas _X / Liqui (If "Gas, Production or Un Location: Elevation 1199.94' District CHURCH Well Operator Address CONSOLIDATION COAL COMPANY 1 BRIDGE STREET MONONGAH, WV 26554	derground storage Watershed WEST \	
6)	Location: Elevation 1199.94' District CHURCH Well Operator Address 1 BRIDGE STREET	Watershed WEST \ County WETZEL	/IRGINIA FORK OF FISH CREEK
6)	Well Operator Address CONSOLIDATION COAL COMPANY BRIDGE STREET	County WETZEL	
	Well Operator CONSOLIDATION COAL COMPANY Address 1 BRIDGE STREET		Quadrangle HUNDRED, WV,PA 7.5'
	Address 1 BRIDGE STREET	7) Designated Age	
8)			nt DAVID RODDY
8)	MONONGAH, WV 26554	Addre	SS 1 BRIDGE STREET
8)			MONONGAH, WV 26554
	Oil and Gas Inspector to be notified Name DEREK HAUGHT		actor
	Address P.O. BOX 85	Address	
	SMITHVILLE, WV 26178	_	
	MSHA LUIC EXEM	PTION	
Noti work	fication must be given to the district o can commence.	il and gas inspect	or 24 hours before permitted
		/	CIEMO
Nork	order approved by inspector Derse 7	n. Haught	Date 6/5/19

EXHIBIT NO.1

From the experience and technology developed since 1970 in plugging oil and gas wells for mining through, Consolidation Coal's Northern West Virginia Operations will utilize the following method to plug all future wells.

SOLID PLUG METHOD

(a) If active well: clean out to total depth and plug back according to state regulations to a minimum of 200 feet below lowest minable coal seam.



- (b) If abandoned well: clean out to first plug 200 feet below lowest minable coal seam.
- (c) Circulate through tubing or drill steel an expanding Class A cement plug from a minimum of 200 feet below minable coal seam to a point 100 feet above minable coal.

Circulate through tubing or drill steel an expanding Class A cement plug from 100 feet above coal seam to surface.

A monument will be installed with API No. and stating "solid plug".

RECEIVED
Office of Oil and Gas

JUN 03 2019

WV Department of Environmental Protection In the matter of:
The Marion County Coal Company
Marion County Mine
I.D. No. 46-01433

KSH A 101 C

KSH A 101 C

Petition for modification

Docket No. M-2016-017-C

DECISION AND ORDER

On May 31, 2016, a petition was filed seeking a modification of the application of 30 C.F.R. § 75.1700 to The Marion County Coal Company's Marion County Mine located in Marion County, West Virginia. The Petitioner filed the petition to permit an alternative method of compliance with the standard with respect to vertical to horizontal oil and gas wells into the underground coal seams. The petitioner request to amend their current Proposed Decision Order (PDO) grant by MSHA on June 4, 1991, under Docket M-1990-156-C formerly known as Consolidation Coal Company, Loveridge No. 22 Mine to the alternate method stipulated in the April 29, 2013 PDO granted to ACI Tygart Valley, Leer Mine.

The Petitioner alleges that the proposed alternative method will at all times guarantee no less than the same measure of protection afforded miners under 30 C.F.R. § 75.1700 as that provided by the standard, which states:

§ 75.1700 Oil and gas wells.

Each operator of a coal mine shall take reasonable measures to locate oil and gas wells penetrating coalbeds or any underground area of a coal mine. When located, such operator shall establish and maintain barriers around such oil and gas wells in accordance with State laws and regulations, except that such barriers shall not be less than 300 feet in diameter, unless the Secretary or his authorized representative permits a lesser barrier consistent with the applicable State laws and regulations where such lesser barrier will be adequate to protect against hazards from such wells to the miners in such mine, or unless the Secretary or his authorized representative requires a greater barrier where the depth of the mine, other geologic conditions, or other factors warrant such a greater barrier.

The Petition addresses items for which District Manager approval is required, procedures for cleaning out and preparing oil and gas wells prior to plugging or replugging, procedures for plugging or re-plugging oil or gas wells to the surface, procedures for plugging or re-plugging oil or gas wells for use as degasification boreholes, alternative procedures for preparing and plugging or re-plugging oil or gas wells, and procedures after approval has been granted to mine through a plugged or replugged well.

Between July 20, 2016 and August 3, 2016, MSHA personnel conducted an investigation of the petition and filed a report of their findings with the Administrator for Coal Mine Safety and Health. The modification granted under Docket No. M-1990-156-C will be superseded and replaced by this amended modification granted under Docket No. M-2016-017-C after this Proposed Amended Decision and Order becomes final.

The mine is represented by United Mine Workers of America (UMWA), AFL-CIO, CLC-1638 with miners' representatives and did not file any questions or comments on behalf of the miners.

After review of the parties' submissions and Joint Motion for Settlement, the following Decision and Order is issued.

FINDINGS OF FACT AND CONCLUSIONS OF LAW

The Marion County Mine employs approximately 712 miners and produces approximately 50,000 tons of bituminous coal per day from the Pittsburgh #8 coal seam with an average mine height of 66 inches. At this time, there are no coal seams being mined below (i.e., stratigraphically down section from) the Pittsburgh seam. The mine is accessed through 2 slope and 12 air shafts. The mine operates 3 production shifts per day, 5 days per week, on five working sections, two longwall and three advancing gate sections utilizing continuous mining machines. The mine liberates 11,659,131 cubic feet of methane on a daily basis.

Although MSHA has granted modifications of this standard at different mines over the years, changing circumstances in oil and gas drilling technology and practices compels MSHA to reconsider the safest approach to mining around or through such wells. In recent years, changes in hydraulic fracturing (fracking) technology, marketplace and resource conditions have led to an increase in the number and depth of oil and gas wells penetrating the Pittsburgh #8 and other coal seams. Since deeper wells are usually associated with higher well pressures, modifications of § 75.1700 must include appropriate measures to better protect miners. In addition to the risks associated with higher well pressures, MSHA is concerned that operators may be preparing and plugging wells to inadequate depths for convenience or to lower costs, which may result in reduced safety for miners.

This Decision and Order reflects the settlement between the Petitioner's proposal and the amended terms and conditions first set forth by MSHA, under the terms set forth below. The major points of compromise include the following:

1. Making a diligent effort to remove the casing to the original total depth. If all of the casing can be removed, or if the well contains no casing, the operator shall

prepare the well for plugging, and use seals described below, for wells less than 4,000' depth to seal to 200 feet below the coal seam to be mined, or the lowest mineable seam, whichever is lower, or for wells 4,000' deep or greater, seal 400 feet below the coal seam to be mined, or lowest mineable seam, whichever is lower. MSHA retains the right to review and direct the operator's sealing protocol, in the event geologic or well conditions require further measures. As used in this Proposed Amended Decision and Order, in order to make a diligent effort to remove the casing, the operator shall pull a minimum of 150% of casing string weight and/or have made at least three attempts to spear or overshot to grip the casing for the required minimum pull effort. Where casing string length is unknown, a 3,000' casing string will be assumed. The operator shall keep a record of these efforts, including casing length and weights, and make available for MSHA review. The District Manager reserves the right to require additional measures in efforts to remove casing, as appropriate.

- 2. Unknown total depth. If the total depth of the well is unknown the operator must contact the District Manager before proceeding. MSHA believes, by including this step in the process, that miner safety will be better served because the Petitioner and the District Manager can work together to evaluate the conditions of the well to be plugged as well as the safest way to accomplish the plugging. MSHA and the operator will work cooperatively to establish a communications protocol, so that the operator may contact the District Manager while working outside normal working hours.
- 3. Cement. Cement is specified to be used as a plugging material, instead of an unnamed "approved equivalent," as requested by Petitioner.
- 4. Wells vary in depth. The terms and conditions required by MSHA will require operator to prepare these wells for safe intersection by making a diligent effort to remove casing to the total depth if possible, then: cleaning to and setting a plug at least 200' below the coal seam to be mined or lowest mineable seam, whichever is lower; or for wells 4,000' or greater, to at least 400 feet below the coal seam to be mined, or lowest mineable seam, whichever is lower. The operator will then plug from either the attainable bottom or the newly installed plug, as applicable, by pumping expanding cement slurry and pressurizing to at least 200 psi. If the total depth is not reached and casing cannot be removed, these alternative methods included in this proposed decision and order have proven to be safe and effective when properly implemented.
- 5. Notification Where the operator is required to notify the District Manager pursuant to the terms of this Proposed Decision and Order, the method of notification will be set forth in the cut-through procedures for each well. The

District Manager agrees to provide a number wherein he or his designee is available at all times.

Therefore, the terms and conditions as amended will at all times guarantee no less than the same measure of protection afforded the miners under 30 C.F.R. § 75.1700 for all wells regardless of depth. On the basis of the Petition, comments received, the findings of MSHA's investigation, and the Joint Motion for Settlement by the parties, the Marion County Coal Company is granted a modification of the application of 30 C.F.R. § 75.1700 to its Marion County Mine.

ORDER

Under the authority delegated by the Secretary of Labor to the Administrator for Coal Mine Safety and Health, and under § 101(c) of the Federal Mine Safety and Health Act of 1977, 30 U.S.C. § 811(c), and 30 C.F.R. Part 44, a modification of the application of 30 C.F.R. § 75.1700 at The Marion County Coal Company's Marion County Mine is hereby:

GRANTED, subject to the following terms and conditions:

1. DISTRICT MANAGER APPROVAL REQUIRED

- a. The type of oil or gas well that will be considered under this Petition includes wells that have been depleted of oil or gas production or have not produced oil or gas and may have been plugged, or active conventional vertical wells which are not producing gas or oil, subject to the provisions below. Unconventional wells in the Marcellus, Utica, and all other unconventional shale oil and gas wells are not subject to this modification. Nothing in these provisions is meant to lessen, diminish, or substitute any provision found in applicable state laws or regulations.
- b. A safety barrier of 300 feet in diameter (150 feet between any mined area and a well) shall be maintained around all oil and gas wells (defined herein to include all active, inactive, abandoned, shut-in, previously plugged wells, water injection wells, and carbon dioxide sequestration wells) until approval to proceed with mining has been obtained from the District Manager. Wells that were drilled into potential oil or gas producing formations that did not produce commercial quantities of either gas or oil (exploratory wells, wildcat wells or dry holes) are classified as oil or gas wells by MSHA.
- c. Prior to mining within the safety barrier around any well that the mine plans to intersect, the mine operator shall provide to the District Manager a sworn affidavit or declaration executed by a company official, the person at the mine

who is in charge of health and safety at the mine, stating that all mandatory procedures for cleaning out, preparing, and plugging each gas or oil well have been completed as described by the terms and conditions of this order.

The affidavit or declaration must be accompanied by all logs, electronic or otherwise, described in subparagraphs 2(a)(2) and 2(a)(3) below and any other records described in those subparagraphs which the District Manager may request. The District Manager will review the affidavit or declaration, the logs and any other records that have been requested, and may inspect the well itself, and will then determine if the operator has complied with the procedures for cleaning out, preparing, and plugging each well as described by the terms and conditions of this Order. If the District Manager determines that the procedures have been complied with, he will provide his approval, and the mine operator may then mine within the safety barrier of the well, subject to the terms of this Order.

If well intersection is not planned, the mine operator may request a permit to reduce the 300 foot diameter of the safety barrier that does not include intersection of the well. The District Manager may require documents and information that help verify the accuracy of the location of the well in respect to the mine maps and mining projections. This information may include survey closure data, down-hole well deviation logs, historical well intersection location data and any additional data required by the District Manager. If the District Manager determines that the proposed barrier reduction is reasonable, he will provide his approval, and the mine operator may then mine within the safety barrier of the well.

d. The terms and conditions of this Order apply to all types of underground coal mining.

2. MANDATORY PROCEDURES FOR CLEANING OUT, PREPARING, PLUGGING, AND RE-PLUGGING OIL OR GAS WELLS

a. MANDATORY PROCEDURES FOR CLEANING OUT AND PREPARING VERTICAL OIL AND GAS WELLS PRIOR TO PLUGGING OR RE-PLUGGING

The mine operator shall test for gas emissions inside the hole before cleaning out, preparing, plugging, and re-plugging oil and gas wells. The District Manager shall be contacted if the well is actively producing gas.

(1) A diligent effort shall be made to remove all the casing in the well and clean the well to 200'below the coal seam to be mined, or the lowest

mineable coal seam, whichever is lower, or for wells 4,000' or greater, clean the well to 400'below the coal seam to be mined, or the lowest mineable coal seam, whichever is lower.

If the total depth of the well is less than 4,000 feet, the operator shall completely clean out the well from the surface to at least 200 feet below the coal seam to be mined, unless the District Manager requires cleaning to a greater depth based on his judgment as to what is required due to the geological strata, or due to the pressure within the well. The operator shall provide the District Manager with all information it possesses concerning the geological nature of the strata and the pressure of the well. If the total depth of the well is 4,000 feet, or greater, the operator shall completely clean out the well from the surface to at least 400 feet below the coal seam to be mined. Wells of this greater depth are under greater pressure, so the 400 feet requirement provides greater protection for miners. The operator shall make a diligent effort to remove all material from the entire diameter of the well, wall to wall. If the total depth of the well is unknown and there is no historical information, the mine operator must contact the District Manager before proceeding.

Where active wells which are no longer producing are being cleaned and prepared subject to this order, the operator must: 1) attempt to remove all of the casing using a diligent effort, and comply with all other applicable provisions in this order, or 2) if the casing cannot be removed from the total depth, must be filled with cement from the lowest possible depth to 200 feet below the seam to be mined or lowest mineable coal seam, whichever is lower for wells less than 4,000', or 400 feet below the seam to be mined or lowest mineable coal seam, whichever is lower, for wells 4,000' or greater, and the other applicable provisions in this order still apply, or 3) if the casing cannot be removed it shall be perforated from 200 feet below the coal seam to be mined, or lowest mineable seam, whichever is lower, or 400 feet below the seam to be mined or lowest mineable coal seam, whichever is lower, for wells 4,000' or greater, and the annuli shall be cemented or otherwise filled, and the other applicable provisions in this order still apply.

(2) The operator shall prepare down-hole logs for each well. Logs shall consist of a caliper survey, a bond log if appropriate, a deviation survey, and a gamma survey for determining the top, bottom, and thickness of all coal seams down to the coal seam to be mined, or the lowest mineable coal seam, whichever is lower, potential hydrocarbon producing strata and the location of any existing bridge plug. In addition, a journal shall be maintained describing the depth of each material encountered; the nature

of each material encountered; bit size and type used to drill each portion of the hole; length and type of each material used to plug the well; length of casing(s) removed, perforated or ripped or left in place; any sections where casing was cut or milled; and other pertinent information concerning cleaning and sealing the well. Invoices, work-orders, and other records relating to all work on the well shall be maintained as part of this journal and provided to MSHA upon request.

(3) When cleaning out the well as provided for in subparagraph (a)(1), the operator shall make a diligent effort to remove all of the casing in the well. Thereafter, the well should be plugged to the attainable bottom, at least 200 feet below the coal seam to be mined or lowest mineable seam, whichever is lower, by pumping expanding cement slurry and pressurizing to at least 200 psi. If the casing cannot be removed, it must be cut, milled, perforated or ripped at sufficient intervals to facilitate the removal of any remaining casing in the coal seam by the mining equipment. Any casing which remains shall be perforated or ripped to permit the injection of cement into voids within and around the well. All casing remaining at the coal seam to be mined shall be perforated or ripped at least every 5 feet from 10 feet below the coal seam to 10 feet above the coal seam.

Perforations or rips are required at least every 50 feet from 200 feet (400 feet if the total well depth is 4,000 feet or greater) below the base of the lowest mineable coal seam up to 100 feet above the uppermost mineable coal seam. For perforations in the Pittsburgh Seam, see Appendix A. The mine operator must take appropriate steps to ensure that the annulus between the casing and the well walls are filled with expanding (minimum 0.5% expansion upon setting) cement and contain no voids.

Jet/sand cutting is one method for ripping or perforating casing with three or more strings of casing in the Pittsburgh coal seam in preparation for mining. This method uses compressed nitrogen gas and sand to cut the well casings as outlined in Appendix A. On active wells cuts start at 200' above the bottom of the casing at 200' intervals, to 200' below the bottom of the Pittsburgh coal seam where Appendix A outlines cut interval minimums.

If it is not possible to remove all of the casing, the operator shall notify the District Manager before any other work is performed. If the well cannot be cleaned out or the casing removed, the operator shall prepare the well as described from the surface to at least 200 feet below the base of the lowest mineable coal seam for wells less than 4000 feet in depth and

400 feet below the lowest mineable coal seam for wells 4000 feet or greater, unless the District Manager requires cleaning out and removal of casing to a greater depth based on his judgement as to what is required due to geological strata, or due to the pressure within the well.

If the operator, using a casing bond log, can demonstrate to the satisfaction of the District Manager that all annuli in the well are already adequately sealed with cement, then the operator will not be required to perforate or rip the casing for that particular well. When multiple casing and tubing strings are present in the coal horizon(s), any casing which remains shall be ripped or perforated and filled with expanding cement as indicated above. An acceptable casing bond log for each casing and tubing string is needed if used in lieu of ripping or perforating multiple strings.

(4) If the District Manager concludes that the completely cleaned-out well is emitting excessive amounts of gas, the operator must place a mechanical bridge plug in the well.

It must be placed in a competent stratum at least 200 feet (400 feet if the total well depth is 4,000 feet or greater) below the base of the lowest mineable coal seam, but above the top of the uppermost hydrocarbon-producing stratum, unless the District Manager requires a greater distance based on his judgment that it is required due to the geological strata, or due to the pressure within the well. The operator shall provide the District Manager with all information it possesses concerning the geological nature of the strata and the pressure of the well. If it is not possible to set a mechanical bridge plug, an appropriately sized packer may be used. The mine operator shall document what has been done to "kill the well" and plug the hydrocarbon producing strata.

(5) If the upper-most hydrocarbon-producing stratum is within 300 feet of the base of the coal seam to be mined, or lowest mineable seam, whichever is lower, the operator shall properly place mechanical bridge plugs as described in subparagraph (a)(4) to isolate the hydrocarbon-producing stratum from the expanding cement plug.

Nevertheless, the operator shall place a minimum of 200 feet (400 feet if the total well depth is 4,000 feet or greater) of expanding cement below the coal seam to be mined, or lowest mineable seam, whichever is lower, unless the District Manager requires a greater distance based on his judgment that it is required due to the geological strata, or due to the pressure within the well.

b. MANDATORY PROCEDURES FOR PLUGGING OR RE-PLUGGING OIL OR GAS WELLS TO THE SURFACE

After completely cleaning out the well as specified in paragraph 2(a) above, the following procedures shall be used to plug or re-plug wells:

- (1) The operator shall pump expanding cement slurry down the well to form a plug which runs from at least 200 feet (400 feet if the total well depth is 4,000 feet or greater) below the base of the coal seam to be mined, or lowest mineable seam, whichever is lower, (or lower if required by the District Manager based on his judgment that a lower depth is required due to the geological strata, or due to the pressure within the well) to the surface. The expanding cement will be placed in the well under a pressure of at least 200 pounds per square inch. Portland cement or a lightweight cement mixture may be used to fill the area from 100 feet above the top of the uppermost mineable coal seam (or higher if required by the District Manager based on his judgment that a higher distance is required due to the geological strata, or due to the pressure within the well) to the surface.
- (2) The operator shall embed steel turnings or other small magnetic particles in the top of the cement near the surface to serve as a permanent magnetic monument of the well. In the alternative, a 4-inch or larger diameter casing, set in cement, shall extend at least 36 inches above the ground level with the API well number engraved or welded on the casing. When the hole cannot be marked with a physical monument (e.g. prime farmland), high-resolution GPS coordinates (one-half meter resolution) are required.

c. MANDATORY PROCEDURES FOR PLUGGING OR RE-PLUGGING OIL AND GAS WELLS FOR USE AS DEGASIFICATION WELLS

After completely cleaning out the well as specified in paragraph 2(a) above, the following procedures shall be utilized when plugging or re-plugging wells that are to be used as degasification wells:

(1) The operator shall set a cement plug in the well by pumping an expanding cement slurry down the tubing to provide at least 200 feet (400 feet if the total well depth is 4,000 feet or greater) of expanding cement below the coal seam to be mined, or lowest mineable seam, whichever is lower, unless the District Manager requires a greater depth based on his judgment that a greater depth is required due to the geological strata, or due to the pressure within the well. The expanding cement will be placed in the well under a pressure of at least 200 pounds

per square inch. The top of the expanding cement shall extend at least 50 feet above the top of the coal seam being mined, unless the District Manager requires a greater distance based on his judgment that a greater distance is required due to the geological strata, or due to the pressure within the well.

- (2) The operator shall securely grout into the bedrock of the upper portion of the degasification well a suitable casing in order to protect it. The remainder of this well may be cased or uncased.
- (3) The operator shall fit the top of the degasification casing with a wellhead equipped as required by the District Manager in the approved ventilation plan. Such equipment may include check valves, shut-in valves, sampling ports, flame arrestor equipment, and security fencing.
- (4) Operation of the degasification well shall be addressed in the approved ventilation plan. This may include periodic tests of methane levels and limits on the minimum methane concentrations that may be extracted.
- (5) After the area of the coal mine that is degassed by a well is sealed or the coal mine is abandoned, the operator must plug all degasification wells using the following procedures:
 - (i) The operator shall insert a tube to the bottom of the well or, if not possible, to within 100 feet above the coal seam being mined. Any blockage must be removed to ensure that the tube can be inserted to this depth.
 - (ii) The operator shall set a cement plug in the well by pumping Portland cement or a lightweight cement mixture down the tubing until the well is filled to the surface.
 - (iii) The operator shall embed steel turnings or other small magnetic particles in the top of the cement near the surface to serve as a permanent magnetic monument of the well. In the alternative, a 4inch or larger casing, set in cement, shall extend at least 36 inches above the ground level with the API well number engraved or welded on the casing.
 - (iv) This provision does not apply to traditional degasification holes which have not intersected the seam to be mined, have not commercially produced gas and have no API number.

d. <u>MANDATORY ALTERNATIVE PROCEDURES FOR PREPARING AND PLUGGING OR RE-PLUGGING OIL OR GAS WELLS</u>

The following provisions apply to all wells which the operator determines, and with which the MSHA District Manager agrees, cannot be completely cleaned out due to damage to the well caused by subsidence, caving, or other factors.

- (1) The operator shall drill a hole adjacent and parallel to the well, to a depth of at least 200 feet (400 feet if the total well depth is 4,000 feet or greater) below the coal seam to be mined, or lowest mineable seam, whichever is lower, unless the District Manager requires a greater depth based on his judgment that a greater depth is required due to the geological strata, or due to the pressure within the well.
- (2) The operator shall use a geophysical sensing device to locate any casing which may remain in the well.
- (3) If the well contains casing(s), the operator shall drill into the well from the parallel hole. From 10 feet below the coal seam to 10 feet above the coal seam, the operator shall perforate or rip all casings at least every 5 feet. Beyond this distance, the operator shall perforate or rip at least every 50 feet from at least 200 feet (400 feet if the total well depth is 4,000 feet or greater) below the base of the coal seam to be mined, or lowest mineable seam, whichever is lower, up to 100 feet above the seam being mined, unless the District Manager requires a greater distance based on his judgment that a greater distance is required due to the geological strata, or due to the pressure within the well. The diagram shown in Appendix A is representative of the locations of the perforations or ripping that must be done.

The operator shall fill the annulus between the casings and between the casings and the well wall with expanding (minimum 0.5% expansion upon setting) cement, and shall ensure that these areas contain no voids. If the operator, using a casing bond log, can demonstrate to the satisfaction of the District Manager that the annulus of the well is adequately sealed with cement, then the operator will not be required to perforate or rip the casing for that particular well, or fill these areas with cement. When multiple casing and tubing strings are present in the coal horizon(s), any casing which remains shall be ripped or perforated and filled with expanding cement as indicated above. An acceptable casing bond log for each casing and tubing string is needed if used in lieu of

ripping or perforating multiple strings.

- (4) Where the operator determines, and the District Manager agrees, that there is insufficient casing in the well to allow the method outlined in subparagraph (d)(3) to be used, then the operator shall use a horizontal hydraulic fracturing technique to intercept the original well. From at least 200 feet (400 feet if the total well depth is 4,000 feet or greater) below the base of the coal seam to be mined, or lowest mineable seam, whichever is lower, to a point at least 50 feet above the seam being mined, the operator shall fracture in at least six places at intervals to be agreed upon by the operator and the District Manager after considering the geological strata and the pressure within the well. The operator shall then pump expanding cement into the fractured well in sufficient quantities and in a manner which fills all intercepted voids.
- (5) The operator shall prepare down-hole logs for each well. Logs shall consist of a caliper survey, a bond log if applicable, a deviation survey, and a gamma log for determining the top, bottom, and thickness of all coal seams down to the coal seam to be mined, or lowest mineable seam, whichever is lower, potential hydrocarbon producing strata and the location of any existing bridge plug. The operator may obtain the logs from the adjacent hole rather than the well if the condition of the well makes it impractical to insert the equipment necessary to obtain the log.
- (6) A journal shall be maintained describing the depth of each material encountered; the nature of each material encountered; bit size and type used to drill each portion of the hole; length and type of each material used to plug the well; length of casing(s) removed, perforated or ripped or left in place; any sections where casing was cut or milled; and other pertinent information concerning sealing the well. Invoices, work-orders, and other records relating to all work on the well shall be maintained as part of this journal and provided to MSHA upon request.
- (7) After the operator has plugged the well as described in subparagraphs (d)(3) and/or (d)(4), the operator shall plug the adjacent hole, from the bottom to the surface, with Portland cement or a lightweight cement mixture.

The operator shall embed steel turnings or other small magnetic particles in the top of the cement near the surface to serve as a permanent magnetic monument of the well. In the alternative, a 4-inch or larger casing, set in cement, shall extend at least 36 inches above the ground level.

A combination of the methods outlined in subparagraphs (d)(3) and (d)(4) may have to be used in a single well, depending upon the conditions of the hole and the presence of casings. The operator and the District Manager shall discuss the nature of each hole. The District Manager may require that more than one method be utilized. The mine operator may submit an alternative plan to the District Manager for approval to use different methods to address wells that cannot be completely cleaned out. The District Manager may require additional documentation and certification by a registered petroleum engineer to support the proposed alternative methods.

3. MANDATORY PROCEDURES WHEN MINING WITHIN A 100-FOOT DIAMETER BARRIER AROUND WELL

- a. A representative of the operator, a representative of the miners, the appropriate State agency, or the MSHA District Manager may request that a conference be conducted prior to intersecting any plugged or re-plugged well. Upon receipt of any such request, the District Manager shall schedule such a conference. The party requesting the conference shall notify all other parties listed above within a reasonable time prior to the conference to provide opportunity for participation. The purpose of the conference shall be to review, evaluate, and accommodate any abnormal or unusual circumstance related to the condition of the well or surrounding strata when such conditions are encountered.
- b. The operator shall intersect a well on a shift approved by the District Manager. The operator shall notify the District Manager and the miners' representative in sufficient time prior to intersecting a well in order to provide an opportunity to have representatives present.
- c. When using continuous mining methods, the operator shall install drivage sights at the last open crosscut near the place to be mined to ensure intersection of the well. The drivage sites shall not be more than 50 feet from the well. When using longwall-mining methods, distance markers shall be installed on 5-foot centers for a distance of 50 feet in advance of the well in the headgate entry and in the tailgate entry.
- d. The operator shall ensure that fire-fighting equipment including fire extinguishers, rock dust, and sufficient fire hose to reach the working face area of the well intersection (when either the conventional or continuous mining method is used) is available and operable during all well intersections. The fire hose shall be located in the last open crosscut of the entry or room. The operator shall maintain the water line to the belt

conveyor tailpiece along with a sufficient amount of fire hose to reach the farthest point of penetration on the section. When the longwall mining method is used, a hose to the longwall water supply is sufficient.

- e. The operator shall ensure that sufficient supplies of roof support and ventilation materials shall be available and located at the last open crosscut. In addition, emergency plugs and suitable sealing materials shall be available in the immediate area of the well intersection.
- f. On the shift prior to intersecting the well, the operator shall service all equipment and check it for permissibility. Water sprays, water pressures, and water flow rates used for dust and spark suppression shall be examined and any deficiencies corrected.
- g. The operator shall calibrate the methane monitor(s) on the longwall, continuous mining machine, or cutting machine and loading machine on the shift prior to intersecting the well.
- h. When mining is in progress, the operator shall perform tests for methane with a handheld methane detector at least every 10 minutes from the time that mining with the continuous mining machine or longwall face is within 30 feet of the well until the well is intersected. During the actual cutting process, no individual shall be allowed on the return side until the well intersection has been completed, and the area has been examined and declared safe. All workplace examinations on the return side of the shearer will be conducted while the shearer is idle. The operator's most current Approved Ventilation Plan will be followed at all times unless the District Manager deems a greater air velocity for the intersect is necessary.
- i. When using continuous or conventional mining methods, the working place shall be free from accumulations of coal dust and coal spillages, and rock dust shall be placed on the roof, rib, and floor to within 20 feet of the face when intersecting the well. On longwall sections, rock dusting shall be conducted and placed on the roof, rib, and floor up to both the headgate and tailgate gob.
- j. When the well is intersected, the operator shall de-energize all equipment, and thoroughly examine and determine the area to be safe before permitting mining to resume.
- k. After a well has been intersected and the working place determined to be safe, mining shall continue inby the well a sufficient distance to permit adequate ventilation around the area of the well.

- If the casing is cut or milled at the coal seam level, the use of torches should not be necessary. However, in rare instances, torches may be used for inadequately or inaccurately cut or milled casings. No open flame shall be permitted in the area until adequate ventilation has been established around the well bore and methane levels of less than 1.0% are present in all areas that will be exposed to flames and sparks from the torch. The operator shall apply a thick layer of rock dust to the roof, face, floor, ribs and any exposed coal within 20 feet of the casing prior to the use of torches.
- m. Non-sparking (brass) tools will be available and will be used exclusively to expose and examine cased wells.
- n. No person shall be permitted in the area of the well intersection except those actually engaged in the operation, including company personnel, representatives of the miners, personnel from MSHA, and personnel from the appropriate State agency.
- o. The operator shall alert all personnel in the mine to the planned intersection of the well prior to their going underground if the planned intersection is to occur during their shift. This warning shall be repeated for all shifts until the well has been mined through.
- p. The well intersection shall be under the direct supervision of a certified individual. Instructions concerning the well intersection shall be issued only by the certified individual in charge.
- q. If the mine operator cannot find the well in the longwall panel or if a development section misses the anticipated intersection, the operator shall cease mining to examine for hazardous conditions at the projected location of the well, notify the District Manager, and take reasonable measures to locate the well, including visual observation/inspection or through survey data. Mining may resume if the well is located and no hazardous conditions exist. If the well cannot be located, the mine operator shall work with District Manager to resolve any issues before mining resumes.
- r. The provisions of this Order do not impair the authority of representatives of MSHA to interrupt or halt the well intersection, and to issue a withdrawal order, when they deem it necessary for the safety of the miners. MSHA may order an interruption or cessation of the well

intersection and/or a withdrawal of personnel by issuing either a verbal or written order to that effect to a representative of the operator, which order shall include the basis for the order. Operations in the affected area of the mine may not resume until a representative of MSHA permits resumption. The mine operator and miners shall comply with verbal or written MSHA orders immediately. All verbal orders shall be committed to writing within a reasonable time as conditions permit.

- s. A copy of this Order shall be maintained at the mine and be available to the miners.
- t. If the well is not plugged to the total depth of all minable coal seams identified in the core hole logs, any coal seams beneath the lowest plug will remain subject to the barrier requirements of 30 C.F.R. § 75.1700, should those coal seams be developed in the future.
- u. All necessary safety precautions and safe practices according to Industry Standards, required by MSHA regulations and State regulatory agencies having jurisdiction over the plugging site will be followed to provide the upmost protection to the miners involved in the process.
- v. All miners involved in the plugging or re-plugging operations will be trained on the contents of this Petition prior to starting the process and a copy of this Petition will be posted at the well site until the plugging or replugging has been completed.
- w. Mechanical bridge plugs should incorporate the best available technologies that are either required or recognized by the State regulatory agency and/or oil and gas industry.
- x. Within 30 days after this Order becomes final, the operator shall submit proposed revisions for its approved 30 C.F.R. Part 48 training plan to the District Manager. These proposed revisions shall include initial and refresher training on compliance with the terms and conditions stated in the Order. The operator shall provide all miners involved in well intersection with training on the requirements of this Order prior to mining within 150 feet of the next well intended to be mined through.
- y. The responsible person required under 30 C.F.R. § 75.1501 Emergency Evacuations, is responsible for well intersection emergencies. The well intersection procedures should be reviewed by the responsible person prior to any planned intersection.

z. Within 30 days after this Order becomes final, the operator shall submit proposed revisions for its approved mine emergency evacuation and firefighting program of instruction required under 30 C.F.R § 75.1502. The operator will revise the program of instruction to include the hazards and evacuation procedures to be used for well intersections. All underground miners will be trained in this revised plan within 30 days of submittal.

SUBJECT TO THE ABOVE TERMS AND CONDITIONS, and under the authority delegated by the Secretary of Labor to the Administrator for Coal Mine Safety and Health, and under § 101(c) of the Federal Mine Safety and Health Act of 1977, 30 U.S.C. § 811(c), and 30 C.F.R. Part 44, a modification of the application of 30 C.F.R. § 75.1700 at The Marion County Coal Company's Marion County Mine is hereby GRANTED.

DISTRIBUTION:

Winfield Wilson
Office of the Solicitor, U.S. Dept. of Labor
201 12th St S, Suite 401
Arlington, VA 22202

Christopher D. Pence Hardy Pence PLLC 500 Lee Street East, Suite 701 Charleston, WV 25301


Stephen Gigliotti
Coal Mine Safety & Health, Safety Division
Mine Safety and Health Administration, U.S. Dept. of Labor
201 12th St S, Suite 401
Arlington, VA 22202

Sheila McConnell
Office of Standards Regulations and Variances
Mine Safety and Health Administration, U.S. Dept. of Labor
201 12th St S, Suite 401
Arlington, VA 22202

David Roddy Marion County Coal Company 1 Bridge Street Monongah, WV 26554

Greg J. Norman, Director West Virginia Office of Miners' Health Safety & Training #7 Players Club Dr. Suite 2 Charleston WV 25311

Ricky L. Rinehart UMWA Representative, Marion County Coal Mine 67 Cellular Drive Mannington, West Virginia 26582



Gas

Office of Oil and RECEIVED

201

00

0

WV Department

Environmental

Friday, May 24, 2019 4:30:18 AM





elect County:	(103) Wetzel	*	Select datatypes:	(Check All)		
nter Permit #:	71348		Location	✓ Production	1	Plugging
0.10-1-	I British I		✓ Owner/Completion	✓ Stratigraphy	1	Sample
Get Data	Reset		✓ Pay/Show/Water	Logs	1	Btm Hole Loc

Table Descriptions County Code Translations Permit-Numbering Series Usage Notes Contact Information "Pipeline-Plus" New

WV Geological & Economic Survey:

Well: County = 103 Permit = 71348

Location Information: View Map

COUNTY PERMIT TAX DISTRICT QUAD 75 QUAD 15 LAT DD LON DD UTME UTMN
Wetzel 71348 Church Hundred Mannington 39.649042 -80.398825 551578.1 4388978.2 4710371348 Wetzel 71348 Church

There is no Bottom Hole Location data for this well

Owner Information:

unknown Prpty Map Whistler & Lowdin

API CMP_DT SPUD_DT ELEV DATUM FIELD DEEPEST_FM DEEPEST_FMT INITIAL_CLASS FINAL_CLASS TYPE CMP MTHD TVD TMD NEW FTG KOD G BEF G AFT O BEF O AFT NGL BEF NGL AFT P BEF T BEF P AFT TLAFT BH P BE RIG unclassified not available unknown unknown

There is no Pay data for this well

There is no Production Gas data for this well

There is no Production Oil data for this well ** some operators may have reported NGL under Oil

There is no Production NGL data for this well ** some operators may have reported NGL under Oil

There is no Production Water data for this well

There is no Stratigraphy data for this well

There is no Wireline (E-Log) data for this well

There is no Plugging data for this well

There is no Sample data for this well

WW-4A Revised 6-07

1) Date:	MAY 27, 20	MAY 27, 2019				
2) Operator's Well Nu	mber					
	4601					
3) API Well No.: 47 -	103		71348			

STATE OF WEST VIRGINIA DEPARTMENT OF ENVIRONMENTAL PROTECTION, OFFICE OF OIL AND GAS NOTICE OF APPLICATION TO PLUG AND ABANDON A WELL

Address	P.O. BOX 2156	/	Address	1 BRIDGE STREET	
E-0.2222400000	FAIRMONT, WV 26555			MONONGAH, WV 26554	
(b) Name			(b) Coal Ov	vner(s) with Declaration	1
Address			Name		
			Address		
(c) Name			Name	-	
Address			Address		
3) Inspector	DEREK HAUGHT		(c) Coal Le	ssee with Declaration	
Address	P.O. BOX 85		Name	see with political	
323111.241	SMITHVILLE, WV 26178		Address	-	
Telephone	(304) 206-7613				
			Para MAN (D. 1)		15 0 0 0
(1) The well (2) The The reason However,	application to Plug and A its and the plugging work plat (surveyor's map) show you received these documen you are not required to take an	bandon a Well on order; and wing the well locat ts is that you have r y action at all.	tion on Form WW-6,	eation which are summarized in t	d in the work and describes the
(1) The well (2) The The reason However, y Take notic accompany Protection, the Applie	application to Plug and A its and the plugging work plat (surveyor's map) show you received these document you are not required to take an e that under Chapter 22-6 of thing documents for a permit to with respect to the well at the	bandon a Well on order; and wing the well locat ts is that you have r y action at all the West Virginia Co o plug and abandon a e location described i mailed by registere	tion on Form WW-6, eights regarding the appli- ode, the undersigned well a well with the Chief of the on the attached Applicated or certified mail or de	eation which are summarized in to operator proposes to file or has fi to Office of Oil and Gas, West Vision and depicted on the attached I	
(1) The well (2) The The reason However, y Take notic accompany Protection, the Applie	application to Plug and A its and the plugging work plat (surveyor's map) show you received these document you are not required to take an e that under Chapter 22-6 of thing documents for a permit to with respect to the well at thation, and the plat have been	bandon a Well on order; and wing the well locat ts is that you have r y action at all the West Virginia Co o plug and abandon a e location described i mailed by registere	tion on Form WW-6, eights regarding the appli- ode, the undersigned well a well with the Chief of the on the attached Applicated or certified mail or de	eation which are summarized in to operator proposes to file or has fi to Office of Oil and Gas, West Vision and depicted on the attached I	the instructions on the reverses side iled this Notice and Application and rginia Department of Environmenta Form WW-6. Copies of this Notice
(1) The well (2) The The reason However, y Take notic accompany Protection, the Applie	application to Plug and A its and the plugging work plat (surveyor's map) show you received these document you are not required to take an e that under Chapter 22-6 of thing documents for a permit to with respect to the well at thation, and the plat have been	bandon a Well on order; and wing the well locat ts is that you have r y action at all the West Virginia Co o plug and abandon a e location described i mailed by registere	rights regarding the appli- ode, the undersigned well a well with the Chief of the on the attached Applicate ed or certified mail or de- ivery to the Chief.	operator proposes to file or has file Office of Oil and Gas, West Vision and depicted on the attached blivered by hand to the person(s)	the instructions on the reverses side iled this Notice and Application and rginia Department of Environmenta Form WW-6. Copies of this Notice
(1) The well (2) The The reason However, y Take notic accompany Protection, the Applie	application to Plug and A its and the plugging work plat (surveyor's map) show you received these document on are not required to take an e that under Chapter 22-6 of twing documents for a permit to with respect to the well at the ation, and the plat have been numstances) on or before the d	bandon a Well on order; and wing the well local ts is that you have r y action at all the West Virginia Co o plug and abandon a e location described i mailed by registere ay of mailing or deli	rights regarding the appli- ode, the undersigned well a well with the Chief of the on the attached Applicate ed or certified mail or de- ivery to the Chief.	operator proposes to file or has file Office of Oil and Gas, West Vision and depicted on the attached blivered by hand to the person(s)	the instructions on the reverses side iled this Notice and Application and rginia Department of Environmenta Form WW-6. Copies of this Notice
(1) The well (2) The The reusor However, y Take notic accompany Protection, the Applie	application to Plug and A its and the plugging work plat (surveyor's map) show you received these document on are not required to take an e that under Chapter 22-6 of the wing documents for a permit to with respect to the well at the ation, and the plat have been constances) on or before the description.	bandon a Well on order; and wing the well locates is that you have reparted a vaction at all. The West Virginia Coopling and abandon a coopling and c	tion on Form WW-6, rights regarding the applicate well with the Chief of the on the attached Applicated or certified mail or delivery to the Chief. CONSOLIDATION Comments	cation which are summarized in to operator proposes to file or has fine Office of Oil and Gas, West Vision and depicted on the attached blivered by hand to the person(s)	the instructions on the reverses side iled this Notice and Application and rginia Department of Environmenta Form WW-6. Copies of this Notice
(1) The well (2) The The reason However, y Take notic accompany Protection, the Applie	application to Plug and A its and the plugging work plat (surveyor's map) show you received these document on are not required to take an e that under Chapter 22-6 of the with respect to the well at the ation, and the plat have been constances) on or before the distribution.	bandon a Well on order; and wing the well locate is is that you have repaired a plug and abandon a coloration described in mailed by registere ay of mailing or deliwell Operator	rights regarding the applicate the undersigned well as well with the Chief of the on the attached Applicate do recruised or certified mail or delivery to the Chief. CONSOLIDATION CONS	cation which are summarized in to operator proposes to file or has fine Office of Oil and Gas, West Vision and depicted on the attached blivered by hand to the person(s)	the instructions on the reverses side iled this Notice and Application and rginia Department of Environmenta Form WW-6. Copies of this Notice
(1) The well (2) The The reason However, year Take notic accompany Protection, the Applic certain circ	application to Plug and A its and the plugging work plat (surveyor's map) show you received these document on are not required to take an e that under Chapter 22-6 of the wing documents for a permit to with respect to the well at the ation, and the plat have been constances) on or before the demonstrances on or before the demonstrances. PRIMITED TRANSPORTED TO SEAL STATE OF WEST VIPOLIC RICHARD WALTON 520 PROSPECT AVE	bandon a Well on order; and wing the well locate is that you have represented the West Virginia Cooping and abandon a cooping a cooping and a cooping	rights regarding the applicate ode, the undersigned well a well with the Chief of the on the attached Applicate of or certified mail or detected or certified mail or certified mail or de	operator proposes to file or has fine Office of Oil and Gas, West Vision and depicted on the attached livered by hand to the person(s)	the instructions on the reverses side iled this Notice and Application and rginia Department of Environmenta Form WW-6. Copies of this Notice named above (or by publication in
(1) The well (2) The The reason However, year Take notic accompany Protection, the Applic certain circ	application to Plug and A its and the plugging work plat (surveyor's map) show you received these document you are not required to take an e that under Chapter 22-6 of thing documents for a permit to with respect to the well at the ation, and the plat have been numstances) on or before the demonstrances on or before the demonstrances.	bandon a Well on order; and wing the well locate is that you have represented the West Virginia Cooping and abandon a cooping a cooping and a cooping	rights regarding the applicate ode, the undersigned well a well with the Chief of the on the attached Applicate of certified mail or delivery to the Chief. CONSOLIDATION	operator proposes to file or has fine Office of Oil and Gas, West Vision and depicted on the attached livered by hand to the person(s)	the instructions on the reverses side iled this Notice and Application and rginia Department of Environmenta Form WW-6. Copies of this Notice
well (2) The The reason However, y Take notic accompany Protection, the Applie certain circ	application to Plug and A its and the plugging work plat (surveyor's map) show you received these document on are not required to take an e that under Chapter 22-6 of the wing documents for a permit to with respect to the well at the ation, and the plat have been constances) on or before the demonstrances on or before the demonstrances. PRIMITED TRANSPORTED TO SEAL STATE OF WEST VIPOLIC RICHARD WALTON 520 PROSPECT AVE	bandon a Well on order; and wing the well locate is is that you have represented the West Virginia Cooping and abandon a cooping a cooping and a cooping a coopi	tion on Form WW-6. rights regarding the applicate of the undersigned well as well with the Chief of the on the attached Applicate of or certified mail or delivery to the Chief. CONSOLIDATION CONSO	operator proposes to file or has fine Office of Oil and Gas, West Vision and depicted on the attached livered by hand to the person(s)	the instructions on the reverses side filed this Notice and Application and rginia Department of Environmenta Form WW-6. Copies of this Notice named above (or by publication in the content of the conte

Oil and Gas Privacy Notice

The Office of Oil and Gas processes your personal information, such as name, address and phone number, as a part of our regulatory duties. Your personal information may be disclosed to other State agencies or third parties in the normal course of business or as needed to comply with statutory or regulatory requirements, including Freedom of Information Act requests. Our office will appropriately secure your personal information. If you have any questions about our use of your personal information, please contact DEP's Chief Privacy Officer at depprivacyoffier wv.gov.

277	CERTIFIED MAIL® RECEIPT Domestic Mail Only
n n	For delivery information, visit our website at www.usps.com*. OFFICIAL USE Certified Mail Fee
0000	Stria Services & Fees (check box, add fee as appropriate) Return Receipt (nardcopy) \$ Return Receipt (clectronic) \$ Cartified Mail Restricted Delivery \$ Adult Signature Required \$ Adult Signature Required \$ Adult Signature Restricted Delivery \$
17 2680	Postage S Total Postage and Fees S Sent To Find Colun 3 Ecthy Clank Street and Apt. No. 197 PO Box No.
707	Street and Apt. No. of PO Box No. O' BOX 2156 City, State, 21P+4 Fall Mont July 3655 PS Form 3800, April 2015 PSN 7530-02-0009037 See Reverse for Instructions

RECEIVED
Office of Oil and Gas

JUN 03 2019

WV Department of Environmental Protection WW-9 (5/16)

API Number 47 -	103	71348
Operator's Well No.	4601	

STATE OF WEST VIRGINIA DEPARTMENT OF ENVIRONMENTAL PROTECTION OFFICE OF OIL AND GAS FLUIDS/ CUTTINGS DISPOSAL & RECLAMATION PLAN

Operator Name_Consolidation Coal Company	OP Code 10950
Watershed (HUC 10) WEST VIRGINIA FORK OF FISH CREEK Quadrangle	HUNDRED, WV.PA.7.5'
Do you anticipate using more than 5,000 bbls of water to complete the proposed w	ell work? Yes No 🗸
Will a pit be used? Yes No V	
If so, please describe anticipated pit waste:	40
Will a synthetic liner be used in the pit? Yes No 🗸 If s	so, what ml.?
Proposed Disposal Method For Treated Pit Wastes:	DMH 6/5/19
Land Application (if selected provide a completed form	WW-9-GPP)
Underground Injection (UIC Permit Number Reuse (at API Number	
Off Site Disposal (Supply form WW-9 for disposal loca Other (Explain Tanks, see attached letter	ation)
Will closed loop systembe used? If so, describe: Yes. Gel circulated from tank thru	well bore and returned to tank
Drilling medium anticipated for this well (vertical and horizontal)? Air, freshwater	r, oil based, etc. Gel or Cement
-If oil based, what type? Synthetic, petroleum, etc	
Additives to be used in drilling medium? Bentonite, Bicarbonate of Soda	
Drill cuttings disposal method? Leave in pit, landfill, removed offsite, etc. Shaker	cutting buried on site.
-If left in pit and plan to solidify what medium will be used? (cement, lim	c, sawdust) N/A
-Landfill or offsite name/permit number? N/A	
Permittee shall provide written notice to the Office of Oil and Gas of any load of di West Virginia solid waste facility. The notice shall be provided within 24 hours of where it was properly disposed.	A. C. P. I. M. C. P. I. S. I. M. C. M. C. C. M. M. M. C. C. M. C.
I certify that I understand and agree to the terms and conditions of the GE on April 1, 2016, by the Office of Oil and Gas of the West Virginia Department of provisions of the permit are enforceable by law. Violations of any term or condition or regulation can lead to enforcement action. I certify under penalty of law that I have personally examined and am application form and all attachments thereto and that, based on my inquiry of those the information, I believe that the information is true, accurate, and complete. I submitting false information, including the possibility of fine or imprisonment. Company Official Signature Company Official Title Project Engineer	of Environmental Protection. I understand that the in of the general permit and/or other applicable law a familiar with the information submitted on this eindividuals immediately responsible for obtaining
Subscribed and swom before me this 28 day of New day	Nostrate Dic State Of West Williams
My commission expires The 20, 2022	NOST COLOR STATEMENT OF WEST WINDOWS AND THE WAS THE COLOR OF WEST WINDOWS AND THE WAS THE COLOR OF WEST WINDOWS AND THE COLOR OF WAS THE COLOR OF WEST WIND THE COLOR OF WEST WAS THE COLOR OF WEST WIND THE

47-103-03320f
Operator's Well No. 4601

	Time 3	Tons/acre or to	correct to pu 6.0		
		-20-20 or equivalent			
	Fertilizer amount		lbs/acre		
	Mulch 2		Tons/acre		
			Seed Mixtures		
	Т	emporary		Perma	nent
	Seed Type	lbs/acre		Seed Type	lbs/acre
See	Attachment	100	See	Attachment	100
Maps(s) provided L, W),	d). If water from the and area in acres, o	oit and proposed area for pit will be land applie f the land application a plyed 7.5° topographic s		engineered plans including include dimensions (L,	ling this info have been W, D) of the pit, and dis
provided (L, W), Photoco	d). If water from the and area in acres, o pied section of inve	e pit will be land applie f the land application a plyed 7.5' topographic s	d, provide water volume, rea. sheet.	engineered plans include include dimensions (L,	ling this info have been W, D) of the pit, and di
Maps(s) provided (L, W), Photoco	d). If water from the and area in acres, o pied section of inve	pit will be land applie f the land application a	d, provide water volume, rea. sheet.	engineered plans includinclude dimensions (L,	W, D) of the pit, and di
Maps(s) provided (L, W), Photoco	d). If water from the and area in acres, o pied section of inventors proved by:	e pit will be land applie f the land applie f the land application a plyed 7.5' topographic strake M. Haug.	d, provide water volume, rea. sheet.	include dimensions (L,	W, D) of the pit, and di
Maps(s) provided (L, W), Photoco	d). If water from the and area in acres, o pied section of inventors proved by:	e pit will be land applie f the land applie f the land application a plyed 7.5' topographic strake M. Haug.	d, provide water volume, rea. sheet.	include dimensions (L,	W, D) of the pit, and di
Maps(s) provided (L, W), Photoco	d). If water from the and area in acres, o pied section of inventors proved by:	e pit will be land applie f the land applie f the land application a plyed 7.5' topographic strake M. Haug.	d, provide water volume, rea. sheet.	include dimensions (L,	W, D) of the pit, and di
Maps(s) provided (L, W), Photoco	d). If water from the and area in acres, o pied section of inventors proved by:	e pit will be land applie f the land applie f the land application a plyed 7.5' topographic strake M. Haug.	d, provide water volume, rea. sheet.	include dimensions (L,	W, D) of the pit, and di
Maps(s) provided (L, W), Photoco	d). If water from the and area in acres, o pied section of inventors proved by:	e pit will be land applie f the land applie f the land application a plyed 7.5' topographic strake M. Haug.	d, provide water volume, rea. sheet.	include dimensions (L,	W, D) of the pit, and di
Maps(s) provided (L, W), Photoco	d). If water from the and area in acres, o pied section of inventors proved by:	e pit will be land applie f the land applie f the land application a plyed 7.5' topographic strake M. Haug.	d, provide water volume, rea. sheet.	include dimensions (L,	W, D) of the pit, and di
Maps(s) provided (L, W), Photoco	d). If water from the and area in acres, o pied section of inventors proved by:	e pit will be land applie f the land applie f the land application a plyed 7.5' topographic strake M. Haug.	d, provide water volume, rea. sheet.	include dimensions (L,	W, D) of the pit, and di
Maps(s) provided (L, W), Photoco Plan Ap	d). If water from the and area in acres, o pied section of inventors proved by:	e pit will be land applie f the land applie f the land application a plyed 7.5' topographic s	d, provide water volume, rea. sheet.	include dimensions (L,	W, D) of the pit, and di

WW-9- GPP Rev. 5/16

N/A

Page	_01	
API Number 47 - 103 -	71348	
Operator's Well No. 460	/	

STATE OF WEST VIRGINIA DEPARTMENT OF ENVIRONMENTAL PROTECTION OFFICE OF OIL AND GAS GROUNDWATER PROTECTION PLAN

Operato	r Name: CO	DNSOLIDATION COA	AL COMPANY		
			ORK OF FISH CREEK	Quad: HUNDRED, W	/V,PA 7.5'
	the procedur undwater.	es used for the treatm	nent and discharge of flui	ds. Include a list of all operations	that could contaminate the
2. Des	cribe procedu	res and equipment us	sed to protect groundwate	rquality from the list of potential c	ontaminant sources above
	the closest v	vater body, distance	to closest water body, a	nd distance from closest Well He	ad Protection Area to the
					RECEIVED Office of Oil and Gas
4. Sun	nmarize all ac	tivities at your facility	y that are already regulate	ed for groundwater protection.	JUN 03 2019
					WV Department of Environmental Protection

5. Discuss any existing groundwater quality data for your facility or an adjacent property.

WW-9- GPP Rev. 5/16	N/A	Page API Number 47 - 10 Operator's Well No	2 of 2 3 - 71348 460/
6. Provide a statement that n	o waste material will be used for deicing o	or fill material on the property.	
7. Describe the groundwater provide direction on how	r protection instruction and training to be to prevent groundwater contamination.	e provided to the employees. Jo	b procedures shall
8. Provide provisions and fre	equency for inspections of all GPP elemen	ts and equipment.	
			RECEIVED Office of Oil and Gas
			JUN 03 2019
			WV Department of Environmental Protection
Signature:			CHANOULIGHT 1 1979 282

Date:

Consolidation Coal Company Northern West Virginia Operations 1 Bridge Street Monongah, WV 26554

phone: 304-534-4748

fax: 304-534-4739

e-mail: ronnieharsh@consolenergy.com

www.coalsource.com web:

*Name: RONNIE HARSH *title: Project Engineer

April. 7, 2014

Department of Environmental Protection Office of Oil and Gas 601 57th Street, SE Charleston, WV 25304-2345 Phone: (304) 926-0499 Fax: (304) 926-0452

To Whom It May Concern:

As per the Department of Environmental Protection, Office of Oil and Gas request, Consolidation Coal Company, Northern West Virginia Operations, submits the following procedures utilizing pit waste.

Upon submitting a well work application (without general permit for Oil and Gas Pit Waste Discharge Application), Consolidation Coal Company, Northern West Virginia Operations, will construct no pits, but instead will use mud tanks to contain all drilling muds.

Once the well is completed, that material (minus the cave material) will be trucked to the next well to be plugged or to DEP impoundment facilities number U-78-83, U-104-83, or U-1011-93.

Sincerely,

Ronnie Harsh **Project Engineer**

Rome Wand

RECEIVED Office of Oil and Gas

JUN 03 2019

WV Department of **Environmental Protection** AUDILI SI--) • 1854 E MAIN HWY 68 HOUSE •2 • MOREHEAD KY 48351 • AMS = 4923

NOTICE TO CONSUMERS

Notice Arbitation/condiction/mediation required
by several states. Under the seed learn of several
strates, michigation, mediation, or condiction is striem, whitetion, medistion, or conclision is recurred as a prorequisite to maintaining a legal action based upon the balars of seed, to which this notice is stached, to produce as represented. The consumer that is a complaint (swom for AP, FL, IN, MS, SC, TX, WA, signed only CA, ID, ND, SD) along with the required thing he where applicable with the Commissions (Director/Secretary of Audicultus, Sand Commissions IPA, or Chief with the Commissions All rector/Secretary of Agriculture, Seed Commissions (M), or Chief Agricultural Officer within such time as to permit in specion of the crops, plants, or trees by the designated agency and the seedsman from whom the seed was purchased. A copy of the complaint shall be went to the seller by cardiad or registered and on a schedules of controlled to see setting." small or as otherwise provided by state statue."

NOTICE TO BUYER WE WARRANT THAT SEEDS WE SELL WILL CONFORM TO THE LABEL DESCRIPTION REQUIRED UNDER STATE AND FEDERAL LAWS.
WITHIN RECOGNIZED TOLERANCES. WE
MAKE NO WARRANTIES. EXPRESSED OT IMPUED, OF MERCHANTABILITY, FITNESS FOR PLIEPOSE, OR OTHERWISE, WHICHWOULD EXTEND BEYOND SUCH DESCRIPTIONS, AND IN ANY EVENT OUR LIABILITY FOR BREACH OF ANY WARRANTY OR COMPACT WITH RESPECT TO SUCH SEED IS LIMITED TO THE PURCHASE PHICE OF SUCH SEEDS.

MIXTURE-COASTAL S LOT NO:7M1000 CROP: .58	EED 2015 INERT: 1.56 HEED SEED:	. 26		711 888		
KIND ANNUAL RYEGRASS ORCHARDGRASS CONTING MATERIAL PERENNIAL RYEGRASS CLOVER CONTING MATERIAL TIMOTHY BIRDSFOOT TREFOIL CONTING MATERIAL LADING CLOVER CONTING MATERIAL LADING CLOVER CONTING MATERIAL	VARIETY MAGNUM POTOMAC LINN NOT STATED CLIMAX NOT STATEO SEMINOLE		Secondary Second	FURE 29.40 98.00 111.39 85.00 85.00 19.60 85.00 6.40 85.00 99.00 9	HARD - 00 - 00 - 00 - 00 - 00 - 00 - 00 - 0	DORM TEST 90 10/16 90 11/16 90 11/16 90 11/16 90 12/16 90 12/16 90 11/16 90 11/16 90 11/16 90 8/16 90 8/16

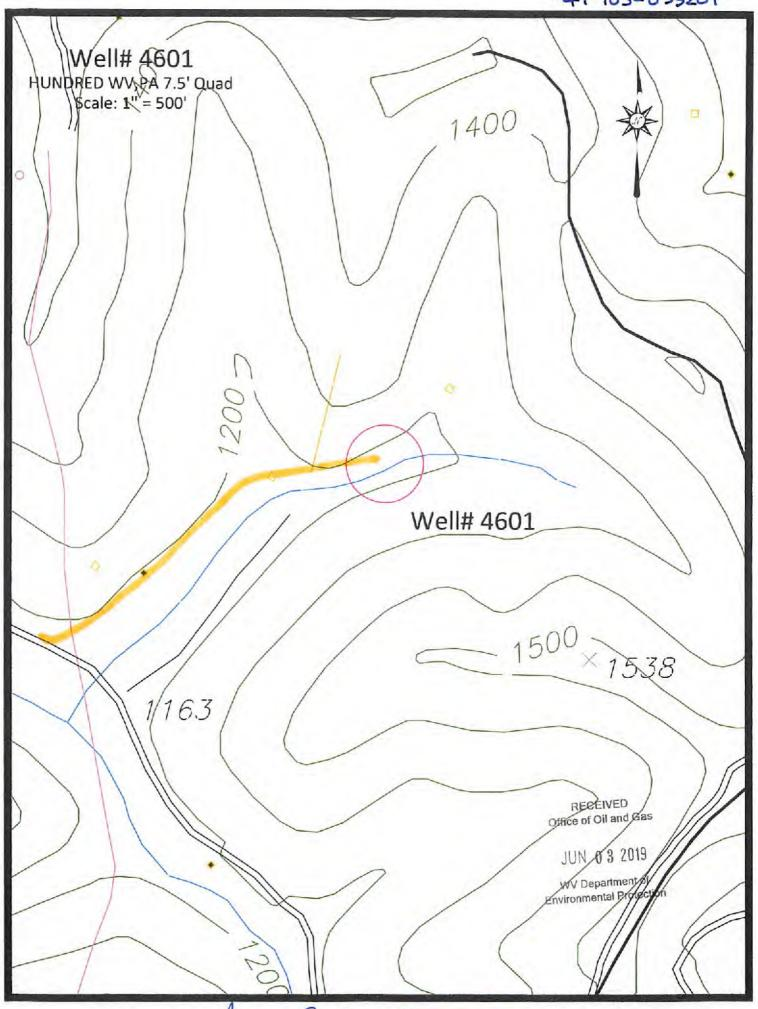
Memo Treatments

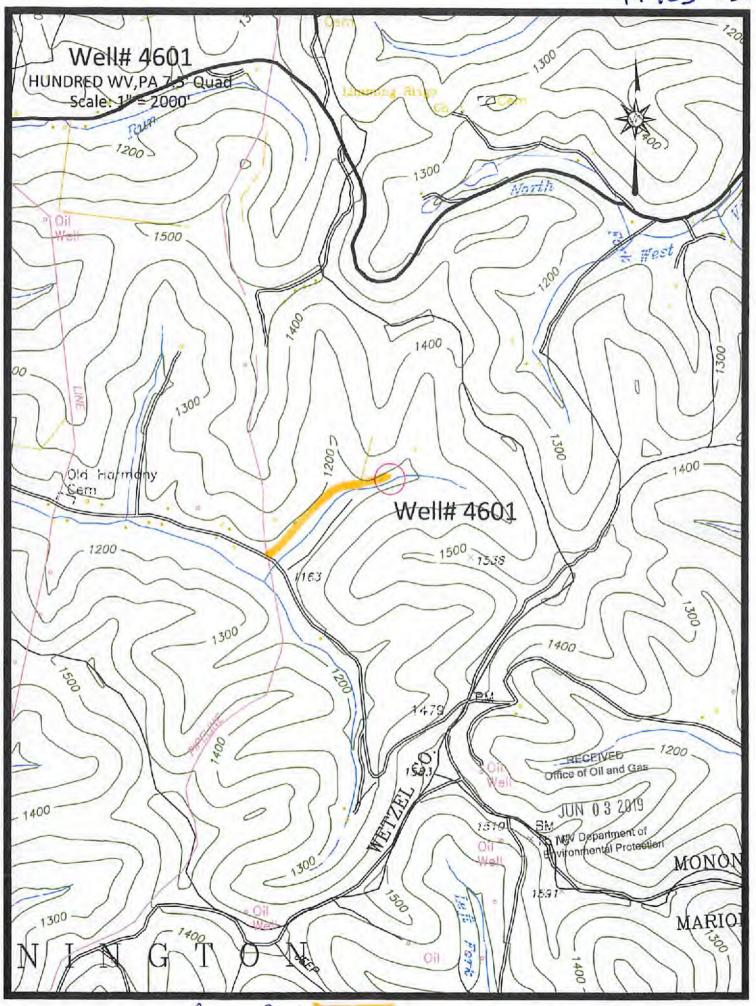
NOXIOUS WEEDS PER LO

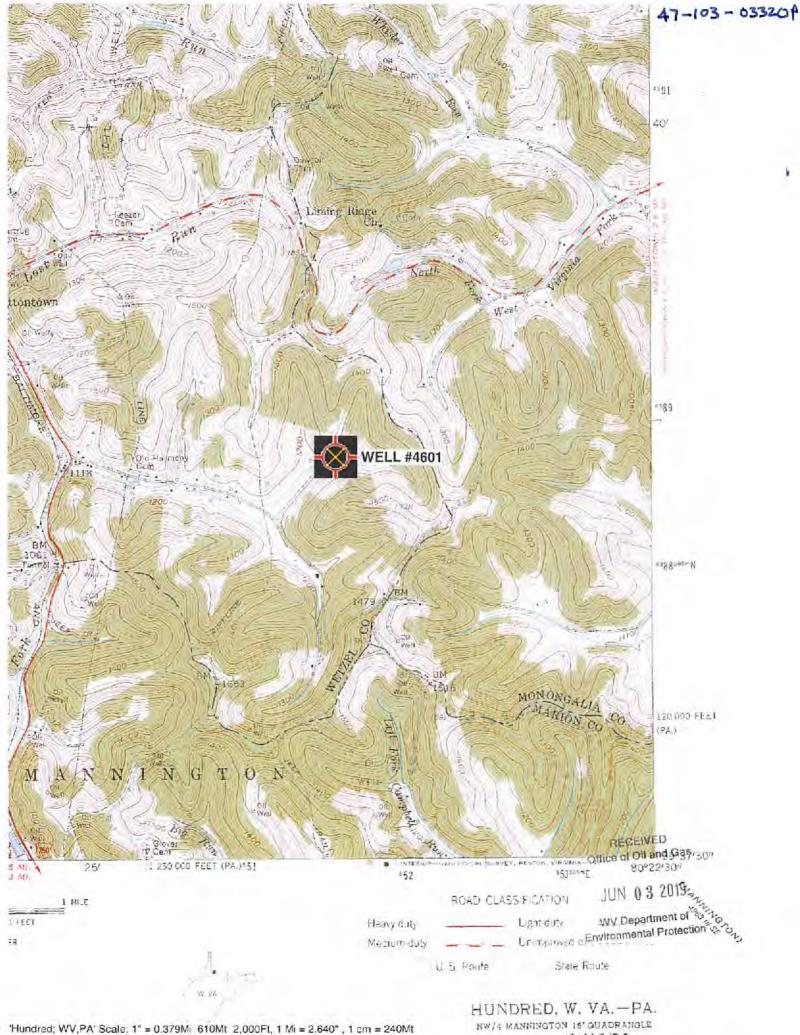
RECEIVED Office of Oil and Gas

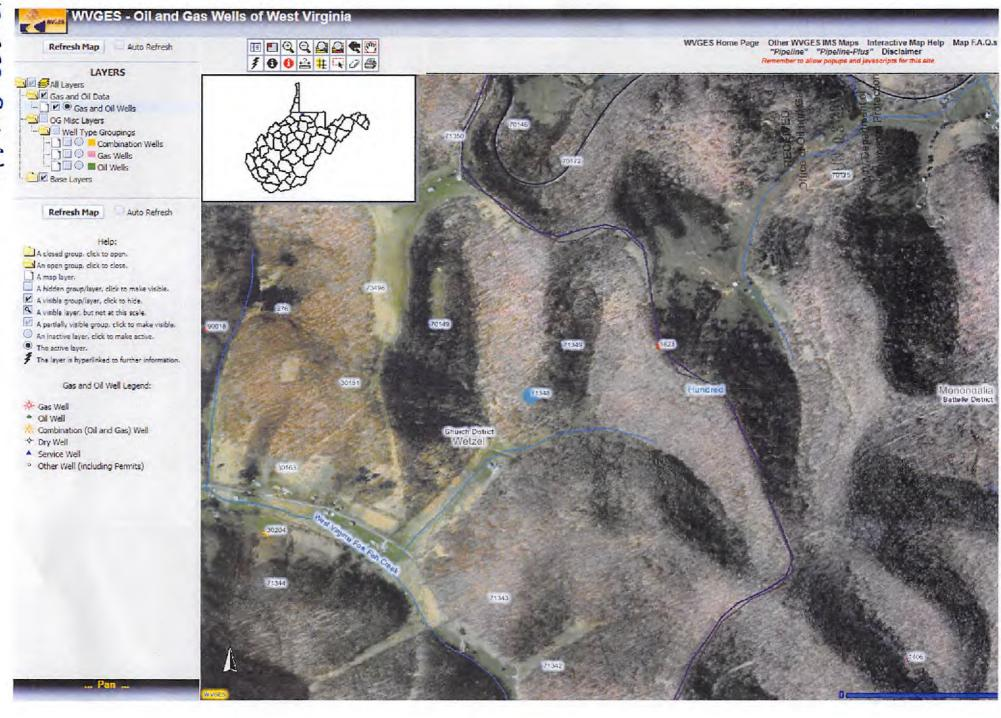
JUN 03 2019

WV Department of Environmental Protection











West Virginia Department of Environmental Protection Office of Oil and Gas

WELL LOCATION FORM: GPS

API: 47-103	-71348	WELL NO.:	4601
	NRY WHISTLE		
RESPONSIBLE PARTY	NAME: CONSOL	IDATION COA	L COMPANY
COUNTY: WETZEL		DISTRICT: CHURCH	
QUADRANGLE: HU	NDRED WV,F	PA 7.5'	
SURFACE OWNER:			ESTHER H. CLARK)
ROYALTY OWNER:			
UTM GPS NORTHING:	4,388,859 r	n	(1199.94')
UTM GPS EASTING:	551,645 m	GPS ELEVATION	_{DN:} 366 m
above well. The Office of C the following requirements 1. Datum: NAD 19 height above me 2. Accuracy to Data 3. Data Collection	: 983, Zone: 17 North, C ean sea level (MSL) – r tum – 3.05 meters	oordinate Units: met	
Survey grade GPS: Post Processed Differential			RECEIVED Office of Oil and Gas
Mapping Grade GPS	Real-Time Different : Post Processed Di	ial X	JUN 03 2019
_	Real-Time Differ		WV Department of Environmental Protection
4. Letter size copy I the undersigned, hereby c belief and shows all the info prescribed by the Office of	ormation required by la	et to the best of my k	nowledge and
13. La	Profession	nal Surveyor	MAY 27, 2019
Signature		Title	Date