

west virginia department of environmental protection

Office of Oil and Gas 601 57th Street, S.E. Charleston, WV 25304 (304) 926-0450 fax: (304) 926-0452

Austin Caperton, Cabinet Secretary <u>www.dep.wv.gov</u>

Thursday, July 16, 2020 WELL WORK PERMIT Horizontal 6A / New Drill

EQT PRODUCTION COMPANY 625 LIBERTY AVE., SUITE 1700 PITTSBURGH, PA 15222

Re: Permit approval for SIZEMORE 11H

47-103-03349-00-00

This well work permit is evidence of permission granted to perform the specified well work at the location described on the attached pages and located on the attached plat, subject to the provisions of Chapter 22 of the West Virginia Code of 1931, as amended, and all rules and regulations promulgated thereunder, and to any additional specific conditions and provisions outlined in the pages attached hereto. Notification shall be given by the operator to the Oil and Gas Inspector at least 24 hours prior to the construction of roads, locations, and/or pits for any permitted work. In addition, the well operator shall notify the same inspector 24 hours before any actual well work is commenced and prior to running and cementing casing. Spills or emergency discharges must be promptly reported by the operator to 1-800-642-3074 and to the Oil and Gas Inspector.

Please be advised that form WR-35, Well Operators Report of Well Work is to be submitted to this office within 90 days of completion of permitted well work, as should form WR-34 Discharge Monitoring Report within 30 days of discharge of pits, if applicable. Failure to abide by all statutory and regulatory provisions governing all duties and operations hereunder may result in suspension or revocation of this permit and, in addition, may result in civil and/or criminal penalties being imposed upon the operators.

Per 35 CSR 4-5.2.g this permit will expire in two (2) years from the issue date unless permitted well work is commenced. If there are any questions, please feel free to contact me at (304) 926-0450.

James A. Martin Chief

Operator's Well Number: SIZEMORE 11H

Farm Name: ANTHONY W. & KIMBERLY A

U.S. WELL NUMBER: 47-103-03349-00-00

Horizontal 6A New Drill Date Issued: 7/16/2020

API N	umber:	

PERMIT CONDITIONS

West Virginia Code § 22-6A-8(d) allows the Office of Oil and Gas to place specific conditions upon this permit. Permit conditions have the same effect as law. <u>Failure to adhere to the specified permit conditions may result in enforcement action</u>.

CONDITIONS

- This proposed activity may require permit coverage from the United States Army Corps of Engineers
 (USACE). Through this permit, you are hereby being advised to consult with USACE regarding this proposed
 activity.
- 2. If the operator encounters an unanticipated void, or an anticipated void at an unanticipated depth, the operator shall notify the inspector within 24 hours. Modifications to the casing program may be necessary to comply with W. Va. Code § 22-6A-5a (12), which requires drilling to a minimum depth of thirty feet below the bottom of the void, and installing a minimum of twenty (20) feet of casing. Under no circumstance should the operator drill more than one hundred (100) feet below the bottom of the void or install less than twenty (20) feet of casing below the bottom of the void.
- 3. When compacting fills, each lift before compaction shall not be more than 12 inches in height, and the moisture content of the fill material shall be within limits as determined by the Standard Proctor Density test of the actual soils used in specific engineered fill, ASTM D698, Standard Test Method for Laboratory Compaction Characteristics of Soil Using Standard Effort, to achieve 95 % compaction of the optimum density. Each lift shall be tested for compaction, with a minimum of two tests per lift per acre of fill. All test results shall be maintained on site and available for review.
- 4. Operator shall install signage per § 22-6A-8g (6) (B) at all source water locations included in their approved water management plan within 24 hours of water management plan activation.
- 5. Oil and gas water supply wells will be registered with the Office of Oil and Gas and all such wells will be constructed and plugged in accordance with the standards of the Bureau for Public Health set forth in its Legislative rule entitled Water Well Regulations, 64 C.S.R. 19. Operator is to contact the Bureau of Public Health regarding permit requirements. In lieu of plugging, the operator may transfer the well to the surface owner upon agreement of the parties. All drinking water wells within fifteen hundred feet of the water supply well shall be flow tested by the operator upon request of the drinking well owner prior to operating the water supply well.
- 6. Pursuant to the requirements pertaining to the sampling of domestic water supply wells/springs the operator shall, no later than thirty (30) days after receipt of analytical data provide a written copy to the Chief and any of the users who may have requested such analyses.
- 7. 24 hours prior to the initiation of the completion process the operator shall notify the Chief or his designee.
- 8. During the completion process the operator shall monitor annular pressures and report any anomaly noticed to the chief or his designee immediately.
- 9. If any explosion or other accident causing loss of life or serious personal injury occurs in or about a well or well work on a well, the well operator or its contractor shall give notice, stating the particulars of the explosion or accident, to the oil and gas inspector and the Chief, within 24 hours of said accident.
- 10. During the casing and cementing process, in the event cement does not return to the surface, the oil and gas inspector shall be notified within 24 hours.

API Num	ber:

PERMIT CONDITIONS

11. The operator shall provide to the Office of Oil and Gas the dates of each of the following within 30 days of their occurrence: completion of construction of the well pad, commencement of drilling, cessation of drilling, completion of any other permitted well work, and completion of the well. Such notice shall be provided by sending an email to DEPOOGNotify@wv.gov.

WW-6B (04/15)

API NO. 47	_
OPERATOR WELL NO. 11H	_
Well Pad Name: Sizemore	_

STATE OF WEST VIRGINIA DEPARTMENT OF ENVIRONMENTAL PROTECTION, OFFICE OF OIL AND GAS WELL WORK PERMIT APPLICATION

1) Well Operator: EQT Production	n Company	306686	Wetzel	Center	Littleton
•		Operator ID	County	District	Quadrangle
2) Operator's Well Number: 11H		Well P	ad Name: Size	emore	
3) Farm Name/Surface Owner: And	hony W. Size	emore Public R	oad Access: C	R 7/16	
4) Elevation, current ground: 114	18' (built) El	evation, propose	d post-construc	ction: 1148'	(built)
5) Well Type (a) Gas X	Oil	Un	derground Stor	age	
Other					
(b)If Gas Shallov	v <u>X</u>	Deep			-
Horizo	ntal X			DMH 5	100 100
6) Existing Pad: Yes or No Yes				DMAY 3,	128/20
7) Proposed Target Formation(s), D Marcellus, 7,335', 50', 2,620 psi	epth(s), Antic	ipated Thickness	and Expected	Pressure(s):	D -
8) Proposed Total Vertical Depth:	7,150'	/			RECEIVED Office of Oil and Gas
9) Formation at Total Vertical Dept					JUN 0 2 2020
10) Proposed Total Measured Depth	a: <u>8,324'</u>	/			WV Department of Environmental Protection
11) Proposed Horizontal Leg Lengt	h: <u>0'</u>				rotection
12) Approximate Fresh Water Strate	a Depths:	176', 682', 717	'/		
13) Method to Determine Fresh Wa	ter Depths:	Offset Wells 47-	103-02120; 47-	-103-02121;	47-103-02580 /
14) Approximate Saltwater Depths:	1,859'	/			
15) Approximate Coal Seam Depth	s: <u>527'-531';</u>	754.5'-761', 888	'-891' /		
16) Approximate Depth to Possible	Void (coal mi	ine, karst, other)	N/A		·
17) Does Proposed well location co directly overlying or adjacent to an		ms Yes	N	ло <u>х</u>	
(a) If Vac provide Mine Info. N	ame:				
\	epth:				
	eam:				<u> </u>
	wner:				
O	VV 11C1 .				

4710303349

WW-6B (04/15)

API NO. 47	
OPERATOR WELL N	O. 11H
Well Pad Name: Siz	zemore

18)

CASING AND TUBING PROGRAM

ТҮРЕ	Size (in)	New or Used	Grade	Weight per ft. (lb/ft)	FOOTAGE: For Drilling (ft)	INTERVALS: Left in Well (ft)	CEMENT: Fill-up (Cu. Ft.)/CTS
Conductor	26	New	A-500	85.6	40	40 /	60 ft^3 / CTS
Fresh Water	13 3/8	New	J-55	54.5	1041	1041 /	911 ft^3 / CTS
Coal							
Intermediate	9 5/8	New	A-500	40	2463	2463 🗸	958 ft^3 / CTS
Production	5 1/2	New	P-110	20	8324	8324 /	500' above intermediate casing
Tubing							
Liners							

DMH 5/28/20

TYPE	Size (in)	Wellbore Diameter (in)	<u>Wall</u> <u>Thickness</u> (in)	Burst Pressure (psi)	Anticipated Max. Internal Pressure (psi)	Cement Type	Cement Yield (cu. ft./k)
Conductor	26	30	0.312	1050	18	Class A	1.18
Fresh Water	13 3/8	17 1/2	0.380	2730	2184	Class A / Type 1	1.13 - 1.19
Coal							
Intermediate	9 5/8	12 3/8	0.395	3950	3160	Class A / Type 1	1.13 - 1.19
Production	5 1/2	8 1/2	0.361	14360	11488	Class A/H	1.04 - 2.098
Tubing							
Liners							

RECEIVED
Office of Oil and Gas

JUN 0 2 2020

PACKERS

	<u>PACKERS</u>	WV Department of Environmental Protection		
Kind:				
Sizes:				
Depths Set:				

WW-6B (10/14)

API NO. 47	
OPERATOR WELL	NO. 11H
Well Pad Name:	Sizemore

19) Describe proposed well work, including the drilling and plugging back of any pilot hole:

Drill well to the Hamilton Formation. Drill the vertical, kick off and drill curve. This operation will be completed to accommodate future Marcellus well drilling.

DMH 5/28/20

20) Describe fracturing/stimulating methods in detail, including anticipated max pressure and max rate:

Hydraulic fracturing is completed in accordance with state regulations using water recycled from previously fractured wells and obtained from freshwater sources. This water is mixed with sand and a small percentage (less than 0.1%) of chemicals (including 15% Hydrochloric acid, friction reducer, biocide, and scale inhibitor), referred to in the industry as a "slickwater" completion. Maximum anticipated internal casing pressure is expected to be approximately 10,000 psi, maximum anticipated treating rates are expected to average approximately 100 bpm. Stage lengths vary from 150 to 300 feet. Average approximately 350,000 gallons of water per stage. Sand sizes vary from 100 mesh to 20/40 mesh. Average approximately 200,000-600,000 pounds of proppant per stage.

- 21) Total Area to be disturbed, including roads, stockpile area, pits, etc., (acres): N/A Site built
- 22) Area to be disturbed for well pad only, less access road (acres): N/A Site built
- 23) Describe centralizer placement for each casing string:
- Surface: Bow spring centralizers One centralizer at the shoe and one spaced every 500'.
- Intermediate: Bow spring centralizers

 One centralizer at the shoe and one spaced every 500'.
- Production: One solid body centralizer spaced every joint from production residing is hoe to KOP

JUN 0 2 2020

24) Describe all cement additives associated with each cement type:

WV Deparament of Environmental Protection

Conductor: Class A no additives

Surface: Calcium Chloride. Used to speed the setting of cement slurries

Intermediate: Calcium Chloride. Used to speed the setting of cement slurries.

Production: Calcium Carbonate, Fluid Loss, Extender, Dispersent, Viscosifier, Defoamer, POZ, Bonding Agent, Retarder,

Anti-Settling/Suspension Agent

25) Proposed borehole conditioning procedures:

Surface: Circulate hole clean while rotating & reciprocating the drill string until cuttings diminish at surface.

Intermediate: Circulate hole clean while rotating & reciprocating the drill string until cuttings diminish at surface.

Production: Perform a cleanup cycle by pumping 3-8 bottoms up or until the shakers are clean. Check volume of cuttings coming across the shakers every 15 minutes.

^{*}Note: Attach additional sheets as needed.

Sizemore Measurement to Groundwater

Miles

0.4

0 0.050.1

0.2

0.3

Map Key

SB423 Wellhead Protection Area


Groundwater Intake (non-public water supply)

Surface Water Intake (non-public water supply)

Groundwater Intake (public water supply)

Surface Water Intake (public water supply)





Disclaimer:

This product is for informational purposes and may not have been prepared for, or be suitable for legal, engineering, or surveying purposes. Users of this information should review or consult the primary data and information sources to ascertain the appropriate usage of the information.

WW-6RW (1-12) BOP ACQUISITION 2547 WASHINGTON ROAD BLDG. 700 - SUITE 720 UPPER SAINT CLAIR PA 15241-2557

API NO. 47OPERATOR WELL NO. 11H
Well Pad Name: Sizemore

STATE OF WEST VIRGINIA

WELL LOCATION RESTRICTION WAIVER

The well operator, _EQT Production Company is applying for a permit from the State of West Virginia to conduct oil or gas well work. Please be advised that well work permits are valid for twenty-four (24) months.

Well Location Restrictions

Pursuant to West Virginia Code § 22-6A-12(a), Wells may not be drilled within two hundred fifty feet measured horizontally from any existing water well or developed spring used for human or domestic animal consumption. The center of well pads may not be located within six hundred twenty-five feet of an occupied dwelling structure, or a building two thousand five hundred square feet or larger used to house or shelter dairy cattle or poultry husbandry. This limitation is applicable to those wells, developed springs, dwellings or agricultural buildings that existed on the date a notice to the surface owner of planned entry for surveying or staking as provided in section ten of this article or a notice of intent to drill a horizontal well as provided in subsection (b), section sixteen of this article was provided, whichever occurs first, and to any dwelling under construction prior to that date. This limitation may be waived by written consent of the surface owner transmitted to the department and recorded in the real property records maintained by the clerk of the county commission for the county in which such property is located. Furthermore, the well operator may be granted a variance by the secretary from these distance restrictions upon submission of a plan which identifies the sufficient measures, facilities or practices to be employed during well site construction, drilling and operations. The variance, if granted, shall include terms and conditions the department requires to ensure the safety and protection of affected persons and property. The terms and conditions may include insurance, bonding and indemnification, as well as technical requirements.

tate:	the well plat, all for proposed well we West Virginia	I) through, inclu ork on the tract of land as follow UTM NAD 83 Eas	ws:		# 1 B	12:36
County:	Wetzel	UTM NAD 83 Nor	-		思	9
District:	Center	Public Road Acces		Anthem Rd. (County Rou	ite 7/16)	72
Quadrangle:	Littleton	Generally used far	m name:	Sizemore	-	
Vatershed:	Sugar Run				00	
further state	that I have no objection to the planne	d work described in these mate	erials, and	I have no objection	1 to a permit being	
ssued on tho	se materials and I therefore waive all					
	RESTRICTIONS BEING WAIVE	107		TON BY A NATU	RAL PERSON	
Please check	k all that apply	Signat	ure:	the art	intel N Dera	v
TEXISTIN	NG WATER WELLS	Print N	Vame: Ant	kony W. Sizemore and Kim	berly A. Sizemore	
	WELLS	Date:	9	1-11-70	Offic RECEIVE	
DEVEL	OPED SPRINGS	FOR	EXECUT	TION BY A CORP	Offic RECEIVED	0
			any:		JUNA	aas
DWELI	LINGS	By:			2 2020	
T ACDICI	H TUDAL DUM DINGS	Its:	275		Environmental Protection	
1 AGRICU	JLTURAL BUILDINGS	Signat	ure:		of Prof. of	
7-11-0		Date	10	2	otection of the chip	חי
	r: EQT Production Company	Signature:	for	30		
y: John Zavatch	ialist - Permitting	Telephone: 72	4-746-9073	0		
Drainet Canal						

The Office of Oil and Gas processes your personal information, such as name, address and telephone number, as part of our regulatory duties. Your personal information may be disclosed to other State agencies or third parties in the normal course of business or as needed to comply with statutory or regulatory requirements, including Freedom of Information Act requests. Our office will appropriately secure your personal information. If you have any questions about our use or your personal information, please contact DEP's Chief Privacy Officer at deprivacyofficer@wv.gov.

EQT Production

Hydraulic Fracturing Monitoring Plan

Pad ID: Sizemore

County: Wetzel

June 1, 2020

Office of Oil and Gas

JUN 0 2 2020

Environmental Protection

Purpose

The purpose of this pad-specific Hydraulic Fracturing Monitoring Plan is to identify and notify conventional well operators near EQT hydraulic fracturing in Wetzel County, WV prior to hydraulic fracturing at the following EQT wells on the Sizemore pad: 3H, 5H, 7H, 9H, 11H, 13H, 15H and 17H.

Due to the requirements under 35CSR8 5.11, the permittee is required to review the area surrounding the proposed well pad so as to identify and evaluate potential conduits for unintended fracture propagation.

A report is required to be submitted along with a well work permit application.

The plan is being implemented as an additional safety measure to be utilized in conjunction with existing best management practices and emergency action plans for the site. These additional measures include coordination with well operators of the timing and location of the hydraulic fracturing, establishment of measures well operators should implement, and assurance that the OOG is notified of the timeline, as well as any issues that may arise during fracturing.

1. **Communications with Well Operators**

EQT, using available data (WV Geological Survey, WVDEP website, and IHS data service), has identified all known wells and well operators within 500 feet of this pad and the lateral sections that are known or could reasonably be expected to be within range of the fracture propagation. A map showing these wells along with a list of the wells and operators is included in **Attachment A**.

EQT will notify these operators of the hydraulic fracturing schedule for these wells, and coordinate with them throughout the fracturing process.

EQT will recommend to these operators at a minimum to:

- 1. Inspect their surface equipment prior to fracturing to establish integrity and establish pre-
- frac well conditions

 Observe wells closely during and after fracturing and monitor for abnormal increases in 22020 2.
- Inspect or install master valves or other necessary equipment for wellhead integrity capable 3. of a pressure recommended by EQT
- 4. Notify the OOG and EQT if any changes in water, gas production, pressure, or other anomalies are identified

2. Reporting

EQT will provide information relating to the hydraulic fracturing schedule, communication with other operators, and ongoing monitoring of the work upon request of OOG or immediately in the event of any noted abnormalities.

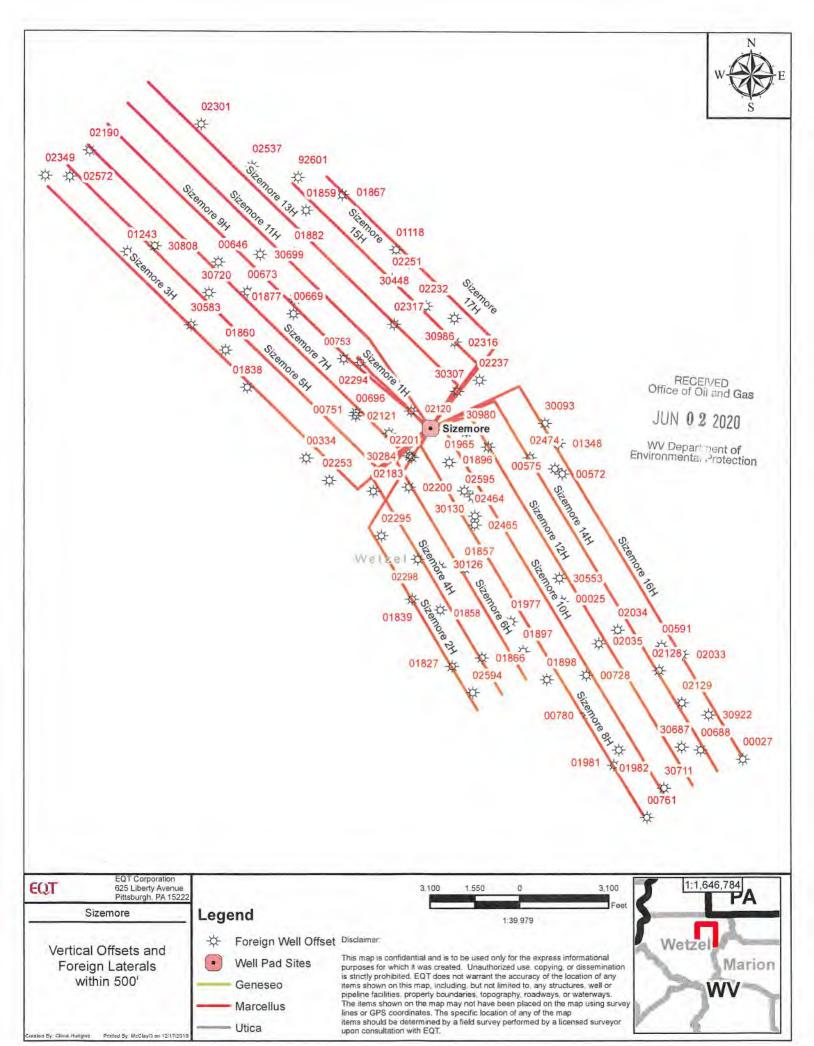
WellID	WellStatus	date	FmatTD	Permit	RemarksPRO	Operator	Longitude	Latitude	DatumEleva	TotalDepth-SS	Total Depth
4710300025	GAS	6/12/1930	Tillacio	00025	Memarks No	MANUFACTURERS LIGHT & HEAT	-80.5133	39.6292	1240.0000	-1982.0000	3222.0000
4710300027	GAS	8/27/1930		00027		MANUFACTURERS LIGHT & HEAT	-80.4911	39.6141	1250.0000	-1104.0000	2354.0000
4710300334	DRY	11/5/1946		00334		A S ISINMINGER	-80.5447	39.6429	1170.0000	-600.0000	1770.0000
4710300572	UNK	22,0,20		00572		F M CHISLER	-80.5132	39.6413	1418.0000		1418.0000
4710300575	OIL	8/12/1967		00575		F M CHISLER	-80.5141	39.6418	1407.0000	-1985.0000	3392.0000
4710300591	UNK	0, ==, == 0		00591		R M CHISLER	-80.5010	39.6249	1240.0000		1240.0000
4710300646	UNK	5/19/1900		00646	BNJ	EPC	-80.5555	39.6615	1466.0000	-552.0000	2018.0000
4710300669	GAS-P	4/21/1904		00669		CNG	-80.5462	39.6566	1196.0000		1196.0000
4710300673	GAS	9/27/1904		00673	BNJ	CNG	-80.5519	39.6587	1020.0000	-1245.0000	2265.0000
4710300688	GAS	8/20/1914		00688	BNJGDN	EPC	-80.4963	39.6150	0.0000	-2455.0000	2455.0000
4710300696	GAS	1/2/1917		00696	GDN4SD	EPC	-80.5386	39.6469	0.0000	-3339.0000	3339.0000
4710300728	GAS	12/28/1918		00728	4SD	MANUFACTURERS L& H	-80.5103	39.6222	1300.0000	-1842.0000	3142.0000
4710300751	GAS	11/24/1905		00751	NCR	EPC	-80.5385	39.6472	0.0000	-2550.0000	2550.0000
4710300753	GAS			00753	NCR	EPC	-80.5400	39.6523	0.0000		0.0000
4710300761	GAS	2/3/1914		00761	NCR	EPC	-80.5030	39.6086	1240.0000	-2011.0000	3251.0000
4710300780	GAS			00780	NCR	EPC	-80.5103	39.6186	0.0000	-3363.0000	3363.0000
4710301118	OIL	8/30/1904		01118	GDN	PENNZOIL	-80.5335	39.6626	1190.0000	-1942.0000	3132.0000
4710301243	PLUG			01243	WERBER	PENNZOIL	-80.5667	39.6625	1250.0000		1250.0000
4710301348	UNK	2/22/1928		01348		MANUFACTURERS L& H	-80.5136	39.6442	1500.0000	-1838.0000	3338.0000
4710301827	UNK	7/20/2001		01827			-80.5269	39.6231	1299.0000	-2358.0000	3657.0000
4710301838	GAS	9/14/2001		01838	4SD	DAC	-80.5520	39.6496	1342.0000	-4342.0000	5684.0000
4710301839	GAS	8/11/2001		01839	GDN	DAC	-80.5318	39.6294	1566.0000	-2357.0000	3923.0000
4710301857	GAS	11/3/2001		01857	BNJGDN	DAC	-80.5252	39.6323	1625.0000	-2060.0000	3685.0000
4710301858	GAS	10/27/2001		01858	BNJGDN	DAC	-80.5283	39.6284	1461.0000	-2245.0000	3706.0000
4710301859	GAS	10/9/2001		01859	BNJGDN	DAC	-80.5446	39.6664	1258.0000	-2264.0000	3522.0000
4710301860	GAS	9/24/2001		01860	4SDBNJ	DAC	-80.5546	39.6532	1340.0000	-2271.0000	3611.0000
4710301866	GAS	11/12/2001		01866	GDN	DAC	-80.5232	39.6239	1596.0000	-2256.0000	3852.0000
4710301867	GAS	12/10/2001		01867	BNJGDN	DAC	-80.5401	39.6679	1296.0000	-2292.0000	3588.0000
4710301877	GAS	6/17/2002		01877	4SDBNJ	DAC	-80.5461	39.6580	1275.0000	-2354.0000	3629.0000
4710301882	GAS	7/30/2002		01882	GDN	DAC	-80.5461	39.6624	1281.0000	-2070.0000	3351.0000
4710301896	GAS	10/6/2002		01896	GDNBNJ		-80.5271	39.6424	1159.0000	-2282.0000	3441.0000
4710301897	GAS	9/20/2002		01897	GDN		-80.5181	39.6245	1405.0000	-2223.0000	3628.0000
4710301898	GAS	9/27/2002		01898	GDNBNJ		-80.5152	39.6218	1407.0000	-2233.0000	3640.0000
4710301965	GAS	8/12/2003		01965	GDN	DAC	-80.5223	39.6439	1392.0000	-2116.0000	3508.0000
4710301977	GAS	10/6/2003		01977	BNJGDN	DAC	-80.5196	39.6273	1247.0000	-2194.0000	3441.0000
4710301981	GAS	11/10/2003		01981	BNJGDS	DAC	-80.5070	39.6136	1195.0000	-2261.0000	3456.0000
4710301982	GAS	11/18/2003		01982	GDN	DAC	-80.5064	39.6150	1378.0000	-2289.0000	3667.0000
4710302033	СВМ	5/5/2005		02033	PGH	DYNATEC ENERGY	-80.4985	39.6241	1221.0000	-33.0000	1254.0000
4710302034	СВМ	4/27/2005	_	02034	PGH	DYNATEC ENERGY	-80.5064	39.6264	1187.0000	-23.0000	1210.0000
4710302035	GAS	11/11/2004	Env	02035	GDNBNJ	DAC	-80.5087	39.6252	1408.0000	-2276.0000	3684.0000
4710302120	UNK	11/7/2005		02120	BNJ	DAC	-80.5318	39.6473	1199.0000	-2351.0000	3550.0000
4710302121	UNK	11/14/2005	7 7 E	02121	BNJ	DAC	-80.5345		1374.0000		3610.0000
4710302128	UNK	10/15/2005		021928	BNJ/GDN	DAC	-80.5013	39.6226	1320.0000	-2280.0000	3600.0000
4710302129	GAS	10/23/2005	Ta O	∪ &1. 29	BNJ/GDN	DAC	-80.4986		1339.0000	-2261.0000	3600.0000
4710302183	GAS	7/8/2006 3	(2) (6)	041 0 50	BNJGDN	DAC	-80.5364 -80.5712	39.6397 39.6721		-2269.0000 -3500.0000	3700.0000 3500.0000
4710302190	GAS	9/8/2006	* & .	\$0 2 300	BNJ/GDN	DAC	-80.5713 -80.5321	39.6721 39.6401	0.0000	-3340.0000	3340.0000
4710302200	GAS	11/14/2005 10/15/2005 10/23/2005 7/8/2006 9/8/2006 10/14/2	\(\frac{2}{3}\)	5 HY 200	BNJ/GDN	DAC	-00.5521	33.0401	0.0000	-3340.0000	3340.0000
		3	ON 02 2020								
			Ø								

4710302201	GAS	10/8/2006	02201	BNJGDN	DAC	-80.5317	39.6429	0.0000	-3650.0000	3650.0000
4710302232	GAS	5/26/2007	02232	BNJGDSGDN5SDBYD	DAC	-80.5299	39.6573	1360.0000	-2210.0000	3570.0000
4710302237	GAS	6/23/2007	02237	BNJGDN5SDBYD	DAC	-80.5233	39.6502	1162.0000	-2232.0000	3394.0000
4710302251	GAS	6/16/2007	02251	BNJ/GDN	DAC	-80.5340	39.6598	1389.0000	-2196.0000	3585.0000
4710302253	GAS	8/11/2007	02253	BNJ/GDN	DAC	-80.5418	39.6408	1463.0000	-2217.0000	3680.0000
4710302294	GAS	10/16/2007	02294	BNJGDN5SD	DAC	-80.5380	39.6520	1285.0000	-2205.0000	3490.0000
4710302295	GAS	12/22/2007	02295	GDN	DAC	-80.5355	39.6355	1343.0000	-2281.0000	3624.0000
4710302298	GAS	10/23/2007	02298	5SDGDSSS	DAC	-80.5310	39.6332	1260.0000	-2320.0000	3580.0000
4710302301	GAS	11/16/2007	02301	SL/BNJ	DAC	-80.5575	39.6746	1382.0000	-2158.0000	3540.0000
4710302316	GAS	7/26/2008	02316	BNJ	DAC	-80.5264	39.6539	1321.0000	-2313.0000	3634.0000
4710302317	GAS	12/15/2007	02317	BLM/GDN	DAC	-80.5338	39.6556	1373.0000	-2230.0000	3603.0000
4710302349	GAS	8/23/2008	02349	GDN	DAC	-80.5768	39.6698	1362.0000	-2240.0000	3602.0000
4710302464	CBM	1/10/2010	02464		DOMINION COAL BED METHANE	-80.5240	39.6373	1218.0000	-53.0000	1271.0000
4710302465	CBM	12/2/2009	02465		DOMINION COAL BED METHANE	-80.5240	39.6365	1321.0000	-29.0000	1350.0000
4710302474	GAS	8/7/2009	02474	BYDBNJ5SD4SDGDS	DAC	-80.5171	39.6428	1289.0000	-2294.0000	3583.0000
₹ 4710302537	GAS	3/2/2010	02537	HTV	GRENADIER ENERGY	-80.5513	39.6706	1391.0000	-6332.0000	7723.0000 🛩
×4710302572	GAS	7/29/2010	02572		GRENADIER ENERGY PARTNERS	-80.5738	39.6697	1332.0000	-5168.0000	6500.0000 [★]
4710302594	СВМ	2/9/2011	02594		CONSOL GAS	-80.5244	39.6206	1216.0000	636.0000	580.0000
4710302595	СВМ	2/9/2011	02595	PGH	CONSOL GAS	-80.5242	39.6392	1197.0000	-132.0000	1329.0000
471030292601	GAS	10/17/2014	92601		STATOIL USA ONSHORE PROP	-80.5456	39.6696	1471.0000	-12289.0000	13760.0000
4710330093	GAS		LOWER HUR(30093		MANUFACT LIGHT	-80.5153	39.6461	1397.0000	-2060.0000	3457.0000
4710330126	OIL GS		30126		OPER IN MIN.OWN	-80.5283	39.6325	1421.0000	-1969.0000	3390.0000
4710330130	OIL		30130		OPER IN MIN.OWN	-80.5253	39.6397	1185.0000	-1880.0000	3065.0000
4710330284	O&G	12/2/1925	30284		H E MILLIKEN	-80.5319	39.6431	1232.0000	-1984.0000	3216.0000
4710330307	OIL	4/19/1939	LOWER HUR(30307		SOUTH PENN	-80.5261	39.6492	1116.0000	-1985.0000	3101.0000
4710330448	OIL GS	3/30/1901	LOWER HUR(30448		SOUTH PENN	-80.5319	39.6614	1138.0000	-1848.0000	2986.0000
4710330553	GAS	2/6/1923	30553		MANUFACT LIGHT	-80.5136	39.6314	1394.0000	-2022.0000	3416.0000
4710330583	O&G	4/21/1904	30583		RANDALL-ZOGG	-80.5589	39.6556	1043.0000	-1874.0000	2917.0000
4710330687	GAS	11/28/1913	30687		HOPE NAT GAS	-80.4986	39.6153	1306.0000	-1910.0000	3216.0000
4710330699	GAS		30699		OPER IN MIN.OWN	-80.5503	39.6622	1226.0000	-1174.0000	2400.0000
4710330711	OIL		LOWER HUR(30711		OPER IN MIN.OWN	-80.5008	39.6114	1331.0000	-1895.0000	3226.0000
4710330720	OIL GS	3/27/1905	LOWER HUR(30720		SOUTH PENN	-80.5567	39.6586	1034.0000	-1869.0000	2903.0000
4710330808	GAS	4/22/1920	30808		HOPE NAT GAS	-80.5633	39.6631	1466.0000	-1052.0000	2518.0000
4710330922	GAS	9/20/1917	LOWER HUR(30922		MANUFACT LIGHT	-80.4953	39.6183	1.0000	-3265.0000	3266.0000
4710330980	GAS	5/29/1907	LOWER HUR(30980		HOPE NAT GAS	-80.5250	39.6453	1341.0000	-2009.0000	3350.0000
4710330986	UNK		30986		OPER IN MIN.OWN	-80.5264	39.6561	1.0000	-2359.0000	2360.0000

Office of Oil and Gas

JUN 02 2020

WV Department of Environmental Protection





west virginia department of environmental profection

Office of Oil and Gas 601 57th Street, SE Charleston, WV 25304 (304) 926-0450 (304) 926-0452 fax

Earl Ray Tomblin, Governor Randy C. Huffman, Cabinet Secretary dep.wv.gov

March 18, 2014

Nabors Completion & Production Services Company 1380 Route 286 Hwy E #121 Indiana PA 15701

Re: Cement Variance Request

Dear Sir or Madam,

This agency is approving a variance request for the cement blend listed below to be used on surface and coal protection strings for the drilling of oil and gas wells in the state of West Virginia. The variance cannot be used without requesting its use on a permit application and approval by this agency:

Type 1 (2% Calcium Chloride-Accelerator, 0.25% Super Flake-Lost Circulation, 5.2% Water, 94% Type "1" Cement)

Office of Oil and Gas

If you have any questions regarding this matter feel free to contact me at 304-926-0499, ext. 1653.

JUN 0 2 2020

WV Department of Environmental Protection

James Peterson

Environmental Resources Specialist / Permitting

Promoting a healthy environment.



west virginia department of environmental protection

Office of Oil and Gas 601 57th Street, SE Charleston, WV 25304 (304) 926-0450 (304) 926-0452 fax Earl Ray Tomblin, Governor Randy C. Huffman, Cabinet Secretary dep.wv.gov

BEFORE THE OFFICE OF OIL AND GAS DEPARTMENT OF ENVIRONMENTAL PROTECTION STATE OF WEST VIRGINIA

IN THE MATTER OF A VARIANCE FROM)	ORDER NO.	2014 - 17
REGULATION 35 CSR § 4-11.4/11.5/14.1)		
AND 35 CSR § 8-9.2.h. 4/5/6/8 OF THE)		
THE OPERATIONAL)		
REGULATIONS OF CEMENTING OIL)		
AND GAS WELLS)		

REPORT OF THE OFFICE

Nabors Completion & Production Services Co. requests approval of a different cement blend for use in cementing surface and coal protection casing of oil and gas wells.

FINDINGS OF FACT

- 1.) Nabors Completion & Production Services Co. proposes the following cement blend:
 - 2% Calcium Chloride (Accelerator)
 - 0.25 % Super Flake (Lost Circulation)
 - 94% Type "I" Cement
 - 5.20 % Water
- Laboratory testing results indicate that the blend listed in Fact No.1 will achieve a 500
 psi compressive strength within 6 hours and a 2,435 psi compressive strength within 24
 hours.

W Department of Environmental Protection

10N 02 2020

PECEIVED Office of Oil and Gas

Promoting a healthy environment.

CONCLUSIONS OF LAW

Pursuant to Articles 6 and 6A, Chapter 22 of the Code of West Virginia, the Office of Oil and Gas has jurisdiction over the subject matter embraced in said notice, and the persons interested therein, and jurisdiction to promulgate the hereinafter prescribed Order.

Pursuant to 35 CSR § 4-11.5 and 35 CSR § 8-9.2.h.8 the Chief of the Office of Oil and Gas may approve different cement blends upon the well operator providing satisfactory proof that different cement types are adequate.

ORDER

It is ordered that Nabors Completion & Production Services Co. may use the cement blend listed in Findings of Fact No.1 for the cementing of surface and coal protection casing of oil and gas wells in the State as may be requested by oil and gas operators. The waiting time on the cement blend shall be 8 hours. The cement blend shall be mixed in strict accordance with the specifications for each blend and weight measurements made on-site to assure the cement slurries meet the minimum weight specifications. A sample shall be collected and, if after 8 hours the cement is not set up, additional time will be required. Nabors Completion & Production Services Co. shall keep a record of cement blend jobs in which the cement blend approved under this order is to be used and made available to the Office of Oil and Gas upon request.

Dated this, the 18th day of March, 2014.

RECEIVED
Office of Oil and Gas

JUN 0 2 2020

IN THE NAME OF THE STATE OF WEST VIRGINIA

WV Department of Environmental Protection

OFFICE OF OIL AND GAS DEPARTMENT OF ENVIRONMENTAL PROTECTION OF THE STATE OF WEST VIRGINIA

James Martin, Chief Office of Oil and Gas

WEST VIRGINIA GEOLOGICAL PROGNOSIS

Horizontal Well PUD ID

1148 GL

v 2017.4 Enertia # 123456

Drilling Objectives:
County:

Landing Point

Toe location

Marcellus

Wetzel Littleton

Quad: Elevation: Surface location

Recommended Azimuth

Northing: Northing: Northing: 1161 KB 0.00 0.00 0.00

0 Degrees

Easting: Easting: Easting: 0.00 0.00 0.00

TVD: 7335 Recommended LP to TD: 0,000'

ESTIMATED FORMATION TOPS

Derived from Pilot Hole 4710302580

ESTIMATED FORMATION TOPS	De	rived from Pilot Ho	10.4710302380		
Formation	Top (TVD)	Base (TVD)	Lithology	Comments	
Fresh Water Zone	1	717		EW (a) 176,682,717	
Waynesburg	527	531 Coa	ď		
Sewickley	754.5	761 Coa	d		
Pittsburgh	888	891 Coa	d	SW @ 1859	
Big Injun		2363 San	dstone		
Int. csg pt	2463				
Berea	2507	2761 San	dstone	Not in storage	
Top Devonian	2847				
Gantz	2847	3033 Silt	y Sand		
Fifty foot	3033	3101 Silt	y Sand		
Thirty foot	3101	3133 Silt	y Sand		
Bayard	3185	3631 Silt	y Sand	Base of Offset Well Perforations at 3026' TVD	
Speechley	3694	3772 Silt	y Sand	and the second of the second o	
Balltown A	3772	4089 Silt	y Sand		
Alexander	5657	6100 Silt	y Sand		
Elk	6100	6880 Silt	y Sand		Top RR Base RR
Elks	6880	6880 Gra	y Shales and Silts	PEOPIL -	No red rock listed in offset complet
Sonyea	6880	7031 Gra	y shale	Office of Oil an	D.
Middlesex	7031	7075 Sha	le	and the children	d Gas
Genesee	7075	7154 Gra	y shale interbedded	2000	
Geneseo	7154	7184 Bla	ck Shale	JUN () 2, 21	20
Tully	7184	7206 Lin	nestone	~ ~ (.)	20
Hamilton	7206	7312 Gra	y shale with some	JUN 0 2 20 WV Departmen Environmental Prof	PACE AND ADDRESS OF THE PACE A
Marcellus	7312	7362 Bla	ck Shale	Environmentalian	t of
Purcell	7331	7333 Lin	nestone	onnental Prot	ection
-Lateral Zone	7335			Start Lateral at 7335'	
Cherry Valley	7345	7347 Lin	nestone		
Onondaga	7362	Lin	iestone		
Pilot Hole TD	7462				

Target Thickness	50 feet	
Max Anticipated Rock Pressure	2620 PSI	

Comments:

Note that this is a TVD prog for a horizontal well (azimuth of 0 degrees; target formation = Marcellus). All measurements taken from estimated KB elevation. Water and coal information estimated from surrounding well data.

Intermediate casing point is recommended beneath the Big Injun to shut off any water production from the Upper Devonian sands. Intermediate casing should be cemented into the surface string, per WV regulations.

The estimated landing point TVD is 7335', rig geologist may adjust landing point. After the well is landed, drill to reported bed dips/ geologists' recommendation. The geologic structure is unknown at this time.

LATERAL DRILLING TOLERANCES

 Mapview - Lateral:
 Deviate as little as possible to the left or right of the planned wellbore.

 Mapview - TD:
 DO NOT EXTEND beyond recommended wellbore to avoid leaseline.

RECOMMENDED CASING POINTS

Fresh Water/Coal	CSG OD	13 3/8	CSG DEPTH:	1041	Below Pittsburgh
Intermediate 1:	CSG OD	9 5/8	CSG DEPTH:	2463	Beneath Big Injun Base
Production:	CSG OD	5 1/2	CSG DEPTH: @ TD		

Wellbore Dlagram **EQT Production** County: Well: Sizemore 11H Wetzel Pad: State: West Virginia Sizemore Elevation: 1148' GL 1161' KB Conductor @ 40' 26", 85.6#, A-500, cement to surface w/ Class A 1,041' Surface @ 13-3/8", 54.5#, J-55, cement to surface w/ Class A/Type I RECEIVED Office of Oil and Gas JUN 0 2 2020 WV Department of Environmental Protection 2,463' Intermediate @ 9-5/8", 40#, A-500, cement to surface w/ Class A/Type I DMH 5/28/20 8,324' MD / 7,150' TVD **Production** @ 5-1/2", 20#, P-110, cement to 500' inside 9-5/8" w/ Class A/H Formation: Marcellus NOT TO SCALE

Environmental Protection



June 1, 2020

Mr. Taylor Brewer West Virginia Department of Environmental Protection Office of Oil and Gas 601 57th Street SE Charleston, WV 25304

Re: Casing on Sizemore 11H

Dear Mr. Brewer,

The 13-3/8" surface casing will be set at 1,041' KB, 150' below the deepest workable coal seam and 324' below the deepest fresh water. The 9-5/8" intermediate string will be set at 2,463' KB, 100' below the base of the Big Injun formation.

If you have any questions, please do not hesitate to contact me at 724-746-9073. 46-907 C. RECEIVED Office of Oil and Gas

Sincerely,

John Zavatchan

Landman - Permitting

Enc.

PI Number 47 -	ļ	4	7	1	0	3	0	3	3	4	9
49 Maria 1912 1911 1917 1 1 1 1 1 1 1 1 1 1 1 1 1 1 1	-										

Member, Pennsylvania Association of Notaries

Operator's Well No. Sizemore 11H

STATE OF WEST VIRGINIA DEPARTMENT OF ENVIRONMENTAL PROTECTION OFFICE OF OIL AND GAS

FLUIDS/ CUTTINGS DISPOSAL & RECLAMATION PLAN

Operator Name EQT Production Company OP Code 306686	
Watershed (HUC 10) Tributary of Sugar Run Quadrangle Littleton	
Do you anticipate using more than 5,000 bbls of water to complete the proposed well work? Yes No	
Will a pit be used? Yes No 🗸	
If so, please describe anticipated pit waste: N/A	-
Will a synthetic liner be used in the pit? Yes No If so, what ml.? N/A	DOLL
Proposed Disposal Method For Treated Pit Wastes:	2-4-20
Land Application	2 / 3.0
Underground Injection (UIC Permit Number 0014, 8462, 4037	_)
Reuse (at API Number Various	_)
Off Site Disposal (Supply form WW-9 for disposal location) Other (Explain	. /
Other (Explain)	- V
Will closed loop system be used? If so, describe: Yes, The closed loop system will remove drill cuttings from the drilling fluid. The drill cuttings a then prepared for transportation to an off-site disposal facility.	irė.
Drilling medium anticipated for this well (vertical and horizontal)? Air, freshwater, oil based, etc. See Attached	
-If oil based, what type? Synthetic, petroleum, etc. Synthetic Mud	
Additives to be used in drilling medium? See Attached Office of Oil a	ED Ind Geo
Drill cuttings disposal method? Leave in pit, landfill, removed offsite, etc. Landfill	non-
-If left in pit and plan to solidify what medium will be used? (cement, lime, sawdust) N/A Environment of the control of the c	/< U
-If left in pit and plan to solidify what medium will be used? (cement, lime, sawdust) N/A $E_{NV r_{OnriverNell}}^{WV r_{OnriverNell}}$ -Landfill or offsite name/permit number? See Attached List	of Sction
Permittee shall provide written notice to the Office of Oil and Gas of any load of drill cuttings or associated waste rejected West Virginia solid waste facility. The notice shall be provided within 24 hours of rejection and the permittee shall also diswhere it was properly disposed.	
I certify that I understand and agree to the terms and conditions of the GENERAL WATER POLLUTION PERM on August 1, 2005, by the Office of Oil and Gas of the West Virginia Department of Environmental Protection. I understand provisions of the permit are enforceable by law. Violations of any term or condition of the general permit and/or other law or regulation can lead to enforcement action. I certify under penalty of law that I have personally examined and am familiar with the information submitted application form and all attachments thereto and that, based on my inquiry of those individuals immediately responsitioning the information, I believe that the information is true, accurate, and complete. I am aware that there are spenalties for submitting false information, including the possibility of line or imprisonment. Company Official Signature Company Official Title Project Specialist - Permitting	nd that the applicable ed on this onsible for
Company Official Title Project Specialist - Fernitality	
And .	-
Subscribed and sworn before me this 3rd day of February , 20 20 Notary Public	
1.11 20 2.22	
Olivia Pishione Allegher My commission exp	nnsylvania - Notary Sea ori, Notary Public ny County ires October 25, 2023 umber 1359968

WW-9 Attachment

Drilling medium anticipated for this well (vertical and horizontal)? Air, freshwater, oil based, etc.

 Air is used to drill the top-hole sections of the wellbore (surface, intermediate, and pilot). Water based mud may be necessary depending on hole conditions to stabilize and drill the intermediate section. The pilot hole, curve, and lateral sections will be drilled with either air, water based mud, or oil based mud.

Additives to be used in drilling medium?

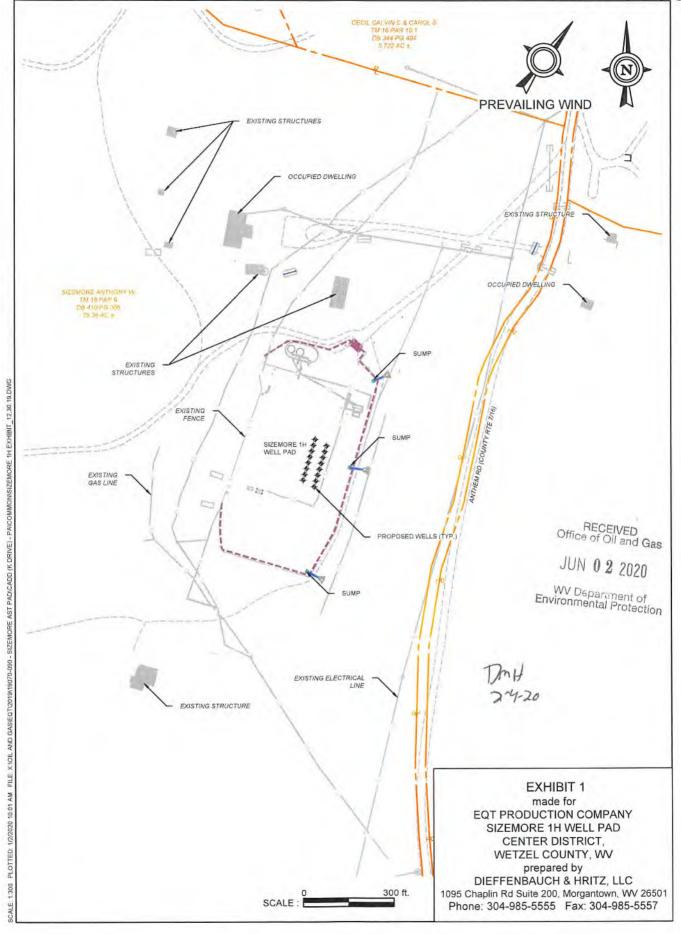
Air - biodegradable oil lubricant, detergent, defoaming, water. Water based mud – Barite, viscosifer, alkalinity control, lime, filtration control, deflocculates, biodegradable oil lubricant, defoaming, walnut shell, salt, x-cide, carbonates. Oil based mud – synthetic base oil, emulsifier, salt, lime, viscosifer, alkalinity control, filtration control, deflocculates, biodegradable oil lubricant, defoaming, carbonates.

Office of Oil and Gas

JUN 0 2 2020

WV Department of Environmental Protection

	ment: Acres Disturbed N	o additional disturbance Prevegetation	ı pH
Lime		ct to pH 6.5	
Fertilizer type Gra			
	/3	lbs/acre	
		Seed Mixtures	
Te	mporary	· · · · · · · · · · · · · · · · · · ·	rmanent
Seed Type	lbs/acre	Seed Type	lbs/acre
KY-31	40	Orchard Grass	15
Alsike Clover	5	Alsike Clover	5
Annual Rye	15		
Maps(s) of road, location, pit provided). If water from the pacreage, of the land application of involutions of involutions.	pit will be land applied, incon area	d application (unless engineered plans in clude dimensions (L x W x D) of the pit,	cluding this info have beer and dimensions (L x W), a
provided). If water from the pacreage, of the land application of involved section of involved to the part of the land application of involved to the land application of involved to the land application of the land applica	pit will be land applied, ind on area ved 7.5' topographic sheet.	clude dimensions (L x W x D) of the pit,	and dimensions (L x W), a
provided). If water from the pacreage, of the land application of involved section of involved approved by:	pit will be land applied, incon area ved 7.5' topographic sheet.	clude dimensions (L x W x D) of the pit,	RECEIVED Office of Oil and Gas
provided). If water from the pacreage, of the land application of involved section of involved approved by:	pit will be land applied, incon area ved 7.5' topographic sheet.	clude dimensions (L x W x D) of the pit,	and dimensions (L x W), a
provided). If water from the pacreage, of the land application of involved section of involved approved by:	pit will be land applied, incon area ved 7.5' topographic sheet.	clude dimensions (L x W x D) of the pit,	RECEIVED Office of Oil and Gas
provided). If water from the pacreage, of the land application of involved section of involved approved by:	pit will be land applied, incon area ved 7.5' topographic sheet.	clude dimensions (L x W x D) of the pit,	RECEIVED Office of Oil and Gas JUN 0 2 2020
provided). If water from the pacreage, of the land application of involved section of involved approved by:	pit will be land applied, incon area ved 7.5' topographic sheet.	clude dimensions (L x W x D) of the pit,	RECEIVED Office of Oil and Gas JUN 0 2 2020
provided). If water from the pacreage, of the land application of involved section of involved approved by:	pit will be land applied, incon area ved 7.5' topographic sheet.	clude dimensions (L x W x D) of the pit,	RECEIVED Office of Oil and Gas JUN 0 2 2020
provided). If water from the pacreage, of the land application of involved section of involved approved by:	pit will be land applied, incon area ved 7.5' topographic sheet.	clude dimensions (L x W x D) of the pit,	RECEIVED Office of Oil and Gas JUN 0 2 2020
provided). If water from the pacreage, of the land application of involved section of involved approved by:	pit will be land applied, incon area ved 7.5' topographic sheet.	clude dimensions (L x W x D) of the pit,	RECEIVED Office of Oil and Gas JUN 0 2 2020



EQT Production Water Plan Offsite Disposals for Unconventional Wells									
acility Name	Address	Address 2	City		Zip	Phone	County	State	Permit Number
 	P.O. Box 391	Address 2	Williamstown	wv	26187		Noble	ОН	3390
WS Trucking Inc.	P.O. BOX 391	 	Williamstown	- 1000	20107	740-310-3380	Nobie	1011	3330
road Street Energy LLC	37 West Broad Street	Suite 1100	Columbus	ОН	43215	740-516-5381	Washingotn	ОН	8462
road Street Energy LLC	37 West Bload Street	Juite 1100	Columbus	-1011	43213	740-310-3381	Washingoth	1011	10402
AD Liquid Assets Disposal Inc.	226 Rankin Road		Washington	PA	15301	724-350-2760	Ohio	lwv	USEPA WV 0014
To ciquia Assets Disposar Inc.	220 Harrist Hoda		- vvusiiiiigtoii	+	10001	12100000		1	
riad Energy	PO Box 430		Reno	ОН	45773	740-516-6021	Noble	ОН	4037
						740-374-2940			
i County Waste Water Management, Inc.	1487 Toms Run Road		Holbrook	PA	15341	724-627-7178	Greene	PA	TC-1009
						724-499-5647			
ng Excavating Co. Advance Waste Services	101 River Park Drive		New Castle	PA	16101		Lawrence	PA	PAR000029132
/aste Management - Meadowfill Landfill	Rt. 2, Box 68 Dawson Drive		Bridgeport	wv	16330	304-326-6027	Harrison	wv	SWF-1032-98
									Approval #100785WV
aste Management - Northwestern Landfill	512 E. Dry Road		Parkersburg	wv	26104	304-428-0602	Wood	wv	SWF-1025 WV-0109400
·		ļ							
PEX Landfill	11 County Road 78	PO Box 57	Amsterdam	ОН	43903	740-543-4389	Jefferson	ОН	06-08438
dvanced Disposal - Chestnut Valley Landfill	1184 McClellandtown Road		McClellandtown	PA	15458	724-437-7336	Fayette	PA	100419
					1			-	1,000=0
Vestmoreland Sanitary Landfill	901 Tyrol Boulevard		Belle Vernon	PA	15012	/24-929-7694	Westmoreland	PA	100277
	004 N. 41 4 4 5 1 1 1		Mantina Farm	ОН	43935	740-609-3800	Dolmont.	ОН	2014-541
ustin Master Services	801 North 1st Street	 	Martins Ferry	ОН	43935	740-609-3800	Beimont	Оп	2014-341
almont Calida Control	77505 Cadiz-New Athers Road		Cadiz	ОН	43907	740-942-1739	Harrison	ОН	2015-511
elmont Solids Control	77505 Cadiz-New Athers Road		Cauiz	Un	43307	740-342-1733	Tiarrison	011	2013-311
iversified Resources	3111 Braun Rd.	+	Belpre	ОН	45714	740-401-0413	Washington	ОН	
iversified Resources	SIII bradii Nu.	-	Венрге	 	1371	740 401 0413	vvasimigton		
		<u> </u>							34-031-27177
			Coshocton	ОН	43812	740-610-1512		ОН	34-031-27178
uckeye Brine	23986 Airport Road					724-591-4393	Coshocton	İ	34-031-27241
entral Environmental Services	28333 West Belpre Pike		Coolville	ОН	45723	304-488-0701	Athens	ОН	
luverra - Nichols	10555 Veto Road		Belpre	ОН	45714	330-232-5041	Washington	ОН	34-119-2-8776
	10555 Veto Road								
uverra - Goff	9350 East Pike Road	<u>Q</u>	Norwich	ОН	43767	330-232-5041	Muskingum	ОН	34-167-2-3862
		1							
uverra - Wolf	5480 State Route 5	0 <u>7</u>	Newton Falls	ОН	44444	330-232-5041	Trumbull	ОН	34-155-2-1893
	nta O	of City			ļ			ļ	
luverra - Pander	5310 State Route 5	│ ≅ 型	Newton Falls	ОН	44444	330-232-5041	Trumbull	ОН	34-155-2-3795
		हुन <u>।</u>	<u> </u>			<u> </u>		ļ	
Nuverra - AnnaRock D-1	3549 Warner Road Et 020	20	Fowler	ОН	44418	330-232-5041	Trumbull	ОН	34-155-2-2403
	or O	ຼດ	I	ı	1	1	l	1	

.,			- I	45772	740-374-2940		ОН	
		Reno	ОН	45773	412-443-4397	W/a ship stop	ОН	34-167-2-9577
FQ Helen	199 Bowersock Road				740-236-2135	wasnington		34-107-2-9377
				1	740-374-2940			
		Dexter City	ОН	45727	412-443-4397		Юн	34-121-24037
FQ Dexter	38505 Marietta Rd.			1.0.0	740-236-2135	Noble		34-121-24086
					740-374-2940			
		Ellenboro	wv	26346	412-443-4397		wv	
FQ Ritchie	122 Lonesome Pine Rd			ļ	740-236-2135	Ritchie		47-085-09721
		<u> </u>		-				34-105-2-3619
				1	740-374-2940			34-105-2-3652
		Portland	ОН	45770	412-443-4397		ОН	34-105-2-3637
FQ Mills	53610 TS Rd 706				740-236-2135	Meigs		34-105-2-3651
						-		
Petta Enterprises - OH	745 North 3rd Street	Cambridge	ОН	43725	614-477-1368	Guernsey	он	Ohio Chiefs Order 25-019
Petta Enterprises - WV	38 Technology Dr.	Tridelphia	wv	26059	740-255-5727	Ohio	wv	
Deep Rock Disposal	2341 OH-821	Marietta	ОН	45750	304-629-0176	Washington	ОН	34-167-2-9766

WV Department of Environmental Protection

Office of Oil and Gas



Site Specific Safety and Environmental Plan

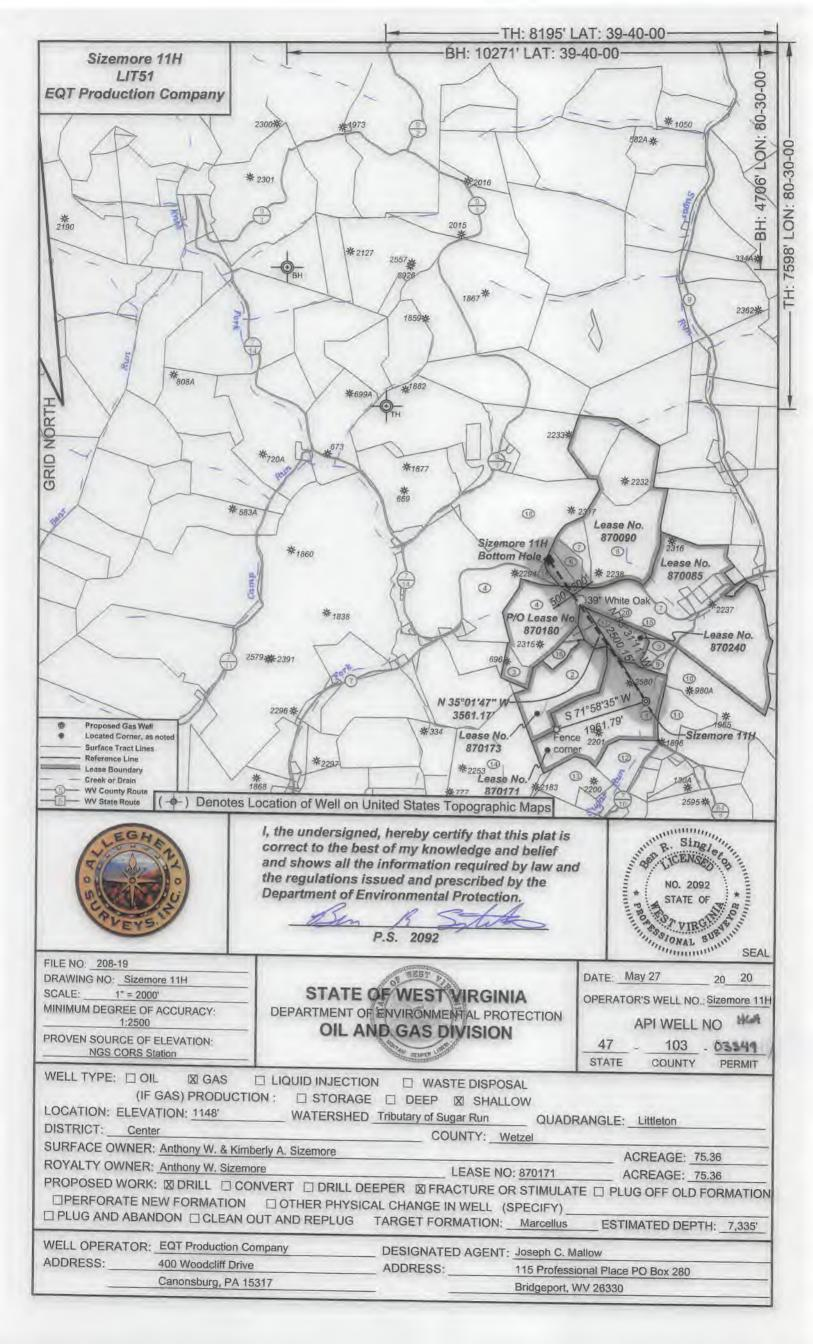
LIT51 Pad Center Wetzel County, WV

RECEIVED Office of Oil and Gas

JUN 0 2 2020

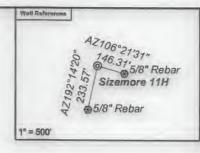
WV Department of Environmental Protection

Sizemore 1H	3H	5H	For Wells:	9H	11H	13H
15H	17H			National Property Control of the Con		
Date Prep	ared: Febr	uary 20, 2019		2		
EQT Prod	uction	A T	w	V Oil and G	as Inspector	-
Project S	pecialist - F	Permitting	0	il and Gas I	nspector	
Title			Tit	le		
Date	13/20	3		24-20		



Sizemore 11H LIT51 **EQT Production Company**

Tract I.D.	Tax Map No.	Parcel No.	County	District	Surface Tract Owner	Acres
1	16	0	Wetzel	Center	Anthony Sizemore	75,38
2	18	8	Wetzel	Center	Larry D. Roberts	44.50
3	16	6	Wetzel	Center	Marilyn E. Thomas	70.97
4	12	0	Wetzel	Center	Nancy E. Jolliffe	44.77
5	16	10	Wetzel	Center	Gelvin C. & Carol Gedi	2.18
6	12	22.3	Watzel	Center	EQT Production Company	6.78
7	12	22	Wetzel	Center	Reda M. Amos, et al.	14.77
-9	12	23	Wetzel	Center	Reda M, Amos, et al.	55.30
g	16	10,1	Wetzel	Center	Ray & Cassandra Stoneking	5.72
10	16	12	Weizel	Center	Thomas Jones, et al.	34.20
11	16	11	Wetzel	Center	Earl Null, et al.	20,00
12	16	33	Watzel	Center	Anthony W. & Kimberly A. Sizemore	20,64
13	16	31	Wetzel	Center	Devana D. & Kelly M. Reed	18.25
14	16	28	Wetzel	Center	William J. Morris Revocable Trust	93,25
15	12	31	Weizel	Center	John S. Starkey, et al.	22,50
16	18	7	Wetzel	Center	Larry D. Roberts	4.40
17	12	30	Wetzel	Center	Bryan & Heather Rizor	1.50
18	12	21	Wetzel	Center	Jamle L. & Melissa G. Dent	78.30
19	12	19.6	Wetzel	Center	EQT Production Company	1.70
20	12	24	Weizel	Ceriter	Matthew L. Kennedy	87.67

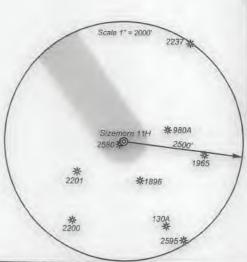


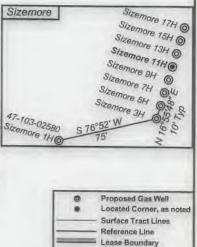
Notes:
Sizemore 11H coordinates are
NAD 27 N: 418,988.03 E: 1,710,215.98
NAD 27 Lat: 39,645807 Long: -80.529100
NAD 83 UTM N: 4,388,561.73 E: 540,419.39
Sizemore 11H Bottom Hole coordinates are
NAD 27 N: 421,904.11 E: 1,708,171.86
NAD 27 Lat: 39,653748 Long: -80.536478
NAD 83 UTM N: 4,389,439.73 E: 539,781.82
West Virginia Coordinate system of 1927 (North Zone) based upon Differential GPS Measurements.
Plat orientation, corner and well ties are based upon the grid north meridian.
Well location references are based upon the grid north meridian.

meridian. UTM coordinates are NAD83, Zone 17, Meters.

Lease No.	Owner	Acres
870240	William Palmer, et al.	22.5
870180	Nancy E. Jolliffe, et al.	173.8
870085	Charles Lee Roberts, et ux., et al.	95.87
870090	Lloyd & Nancy Postlethwait, et al.	140
870173	Larry & Sharon Roberts	48.9

Sizemore







I, the undersigned, hereby certify that this plat is correct to the best of my knowledge and belief and shows all the information required by law and the regulations issued and prescribed by the Department of Environmental Protection.

P.S. 2092



Creek or Drain WV County Route

FILE NO: 208-19 WEST P DRAWING NO: Sizemore 11H STATE OF WEST VIRGINIA SCALE: 1" = 2000" DEPARTMENT OF ENVIRONMENTAL PROTECTION MINIMUM DEGREE OF ACCURACY: 1:2500 OIL AND GAS DIVISION PROVEN SOURCE OF ELEVATION:

Canonsburg, PA 15317

DATE: May 27 OPERATOR'S WELL NO .: Sizemore 11H API WELL NO 47 103 . 03349

Bridgeport, WV 26330

NGS CORS Station	SPACE	STATE COUNTY PERMIT
(IF GAS) PRODUCTIO LOCATION: ELEVATION: 1148' DISTRICT: Center	WATERSHED Tributary of Sugar Run COUNTY: Wetze	QUADRANGLE: Littleton
SURFACE OWNER: Anthony W. & Kimbe		ACREAGE: 75.36
ROYALTY OWNER: Anthony W. Sizemor		70171 ACREAGE: 75.36
LIPERFORATE NEW FORMATION	IVERT □ DRILL DEEPER ☒ FRACTURE OR S □ OTHER PHYSICAL CHANGE IN WELL (SPE UT AND REPLUG TARGET FORMATION:M	TIMULATE PLUG OFF OLD FORMATION
WELL OPERATOR: EQT Production Cor ADDRESS: 400 Woodcliff Drive	DEGIGIATIED AGENT, GO	seph C. Mallow

WW-6A	1
(5/13)	

Operator's	Well No.	Sizemore 11H	
------------	----------	--------------	--

INFORMATION SUPPLIED UNDER WEST VIRGINIA CODE Chapter 22, Article 6A, Section 5(a)(5) IN LIEU OF FILING LEASE(S) AND OTHER CONTINUING CONTRACT(S)

Under the oath required to make the verification on page 1 of this Notice and Application, I depose and say that I am the person who signed the Notice and Application for the Applicant, and that –

- (1) the tract of land is the same tract described in this Application, partly or wholly depicted in the accompanying plat, and described in the Construction and Reclamation Plan;
- (2) the parties and recordation data (if recorded) for lease(s) or other continuing contract(s) by which the Applicant claims the right to extract, produce or market the oil or gas are as follows:

Lease Name or
Number Grantor, Lessor, etc. Grantee, Lessee, etc. Royalty Book/Page

See Attached

Office of Oil and Gas

JUN 0 2 2020

WV Department of Environmental Protection

Acknowledgement of Possible Permitting/Approval In Addition to the Office of Oil and Gas

The permit applicant for the proposed well work addressed in this application hereby acknowledges the possibility of the need for permits and/or approvals from local, state, or federal entities in addition to the DEP, Office of Oil and Gas, including but not limited to the following:

- WV Division of Water and Waste Management
- WV Division of Natural Resources WV Division of Highways
- · U.S. Army Corps of Engineers
- U.S. Fish and Wildlife Service
- County Floodplain Coordinator

The applicant further acknowledges that any Office of Oil and Gas permit in no way overrides, replaces, or nullifies the need for other permits/approvals that may be necessary and further affirms that all needed permits/approvals should be acquired from the appropriate authority before the affected activity is initiated.

Well Operator: EQT Production Company

By: John Zavatchan

Its: Project Specialist - Permitting

ease No.			Grantor, Lessor, etc.	Grantee, Lessee, etc.	Royalty	Book/Page
	070474	/				
	<u>870171</u>	•	Anthony W. Sizemore	**	*	
			James Sizemore and Donna Sizemore	Drilling Appalachian Corporation		OG 84A-516
			Drilling Appalachian Corporation	Grenadier Energy Partners, LLC		OG 124A/9 & 136A/538
			Drilling Appalachian Corporation	Statoil USA Onshore Properties Inc.		OG 138A/54
			Grenadier Energy Partners, LLC	Statoil USA Onshore Properties Inc.		OG 138A/1
			Statoil USA Onshore Properties Inc.	EQT Production Company		OG 175A/707
;	870173	√	Larry & Sharon Roberts	**		
			Larry Roberts and Sharon K. Roberts, h/w	Drilling Appalachian Corporation		OG 90A/190
			Drilling Appalachian Corporation	Grenadier Energy Partners, LLC		OG 124A/9 & 136A/538
			Drilling Appalachian Corporation			OG 124A/9 & 136A/936 OG 138A/54
			Grenadier Energy Partners, LLC	Statoil USA Onshore Properties Inc. Statoil USA Onshore Properties Inc.		
			Statoil USA Onshore Properties Inc.	EQT Production Company		OG 138A/1 OG 175A/707
		,	otatoli don olisitole i toperaes ilit.	EQT Production Company		OG 1/5A//U/
į	<u>870240</u>	/	William Palmer, et al.	**	•	
			William A. Palmer, a single man	Drilling Appalachian Corporation		OG 112A/264
			Drilling Appalachian Corporation	Grenadier Energy Partners, LLC		OG 116A/878 & 135A/
			Drilling Appalachian Corporation	Statoil USA Onshore Properties Inc.		OG 138A/54
			Grenadier Energy Partners, LLC	Statoil USA Onshore Properties Inc.		OG 138A/1
			Statoil USA Onshore Properties Inc.	EQT Production Company		OG 175A/707
		1		_		
į	<u>870085</u>	•	Charles Lee Roberts, et ux., et al.			
			Charles Lee Roberts and Shirley E. Roberts, h/w	Drilling Appalachian Corporation		OG 84A/452
			Drilling Appalachian Corporation	Grenadier Energy Partners, LLC		OG 124A/9 & 136A/538
			Drilling Appalachian Corporation	Statoil USA Onshore Properties Inc.		OG 138A/54
			Grenadier Energy Partners, LLC	Statoil USA Onshore Properties Inc.		OG 138A/1
			Statoil USA Onshore Properties Inc.	EQT Production Company		OG 175A/707
:	870180	1	Nancy E. Jolliffe, et al.	**	•	
•		•	Joe B. Jolliffe	Drilling Appalachian Corporation		OG 89A/439
			Drilling Appalachian Corporation	Grenadier Energy Partners, LLC		OG 124A/9 & 136A/538
			Drilling Appalachian Corporation	Statoil USA Onshore Properties Inc.		OG 138A/54
			Grenadier Energy Partners, LLC	Statoil USA Onshore Properties Inc.		OG 138A/1
			Statoil USA Onshore Properties Inc.	EQT Production Company		OG 175A/707
		/				
į	<u>870090</u>	✓	Lloyd & Nancy Postlethwait, et al.	***	•	
			Lloyd Postlethwait and Nancy Postlethwait	Drilling Appalachian Corporation		OG 85A/667
			Drilling Appalachian Corporation	Grenadier Energy Partners, LLC		OG 124A/9 & 136A/538
			Drilling Appalachian Corporation	Statoil USA Onshore Properties Inc.		OG 138A/54
			Grenadier Energy Partners, LLC	Statoil USA Onshore Properties Inc.		OG 138A/1
			Statoil USA Onshore Properties Inc.	EQT Production Company RECE	IVED	OG 175A/707
			** Per West Virginia Code Section 22-6-8.	Statoil USA Onshore Properties Inc. EQT Production Company RECE Office of ()	iil and	Gas
			. S. T.SS. Yilginia Good Goodon EL G G.	JUN 02	202	n
				340	402	U
				WV Departm	20-4	_

WV Department of Environmental Protection



EQT Production Company 400 Woodcliff Drive Canonsburg, PA 15317 www.eqt.com

John Zavatchan Landman - Permitting O:724-746-9073 izavatchan@eqt.com

June 1, 2020

Mr. Taylor Brewer West Virginia Department of Environmental Protection Office of Oil and Gas 601 57th Street SE Charleston, WV 25304

Re: Sizemore 11H Gas Well Center District, Wetzel County

Dear Mr. Brewer,

EQT Production Company is applying for a new well work permit for the well referenced above. Upon information and belief, the Operator's lease and/ or other real property rights permit it to conduct drilling operations for the subject well in the location shown on the plat, including under any public roads that the well lateral crosses.

Sincerely,

John Zavatchan

Landman - Permitting

Office of Oil and Gas

JUN 0 2 2020

WV Department of Environmental Protection

Date of Notice Certification: 06/01/2020

STATE OF WEST VIRGINIA DEPARTMENT OF ENVIRONMENTAL PROTECTION, OFFICE OF OIL AND GAS $\frac{\text{NOTICE CERTIFICATION}}{\text{NOTICE CERTIFICATION}}$

API No. 47-

		Operator's Well N	0. 11H
		Well Pad Name: _	Sizemore
Notice has b			
Pursuant to th	e provisions in West Virginia Code	§ 22-6A, the Operator has provided the required page	arties with the Notice Forms listed
	tract of land as follows:		
State:	West Virginia	UTM NAD 83 Easting: 540419.3	9
County:	Wetzel	Northing: 4388561	.73
District:	Center	Public Road Access: CR 7/16	
Quadrangle:	Littleton	Generally used farm name: Anthony	W. and Kimberly A. Sizemore
Watershed:	Tributary of Sugar Run		
it has provide information re of giving the requirements Virginia Code	ed the owners of the surface descri- equired by subsections (b) and (c), so surface owner notice of entry to su of subsection (b), section sixteen of	hall contain the following information: (14) A cerbed in subdivisions (1), (2) and (4), subsection (action sixteen of this article; (ii) that the requirement rever pursuant to subsection (a), section ten of the first article were waived in writing by the surfacender proof of and certify to the secretary that the first.	(b), section ten of this article, the ent was deemed satisfied as a resul- nis article six-a; or (iii) the notice face owner; and Pursuant to Wes
that the Oper	West Virginia Code § 22-6A, the Operator has properly served the require ECK ALL THAT APPLY	perator has attached proof to this Notice Certificated parties with the following:	OOG OFFICE USE ONLY
□ 1. №	TICE OF SEISMIC ACTIVITY or	■ NOTICE NOT REQUIRED BECAUSE NO SEISMIC ACTIVITY WAS CONDUCTED	RECEIVED/
☐ 2. NO	TICE OF ENTRY FOR PLAT SURV	VEY or 🔳 NO PLAT SURVEY WAS CONDUC	CTED RECEIVED
■ 3. NOT	FICE OF INTENT TO DRILL or	☐ NOTICE NOT REQUIRED BECAUSE NOTICE OF ENTRY FOR PLAT SURVEY WAS CONDUCTED or	☐ RECEIVED/ NOT REQUIRED
		WRITTEN WAIVER BY SURFACE OW (PLEASE ATTACH) Office of Oil and (NER Sas
■ 4. NO	ΓICE OF PLANNED OPERATION	JUN 02 2020	RECEIVED
■ 5. PUE	BLIC NOTICE	WV Department of Environmental Protect	RECEIVED
■ 6. NO	TICE OF APPLICATION		RECEIVED

Required Attachments:

The Operator shall attach to this Notice Certification Form all Notice Forms and Certifications of Notice that have been provided to the required parties and/or any associated written waivers. For the Public Notice, the operator shall attach a copy of the Class II Legal Advertisement with publication date verification or the associated Affidavit of Publication. The attached Notice Forms and Certifications of Notice shall serve as proof that the required parties have been noticed as required under West Virginia Code § 22-6A. Pursuant to West Virginia Code § 22-6A-11(b), the Certification of Notice to the person may be made by affidavit of personal service, the return receipt card or other postal receipt for certified mailing.

Certification of Notice is hereby given:

THEREFORE, I John Zavatchan , have read and understand the notice requirements within West Virginia Code § 22-6A. I certify that as required under West Virginia Code § 22-6A, I have served the attached copies of the Notice Forms, identified above, to the required parties through personal service, by registered mail or by any method of delivery that requires a receipt or signature confirmation. I certify under penalty of law that I have personally examined and am familiar with the information submitted in this Notice Certification and all attachments, and that based on my inquiry of those individuals immediately responsible for obtaining the information, I believe that the information is true, accurate and complete. I am aware that there are significant penalties for submitting false information, including the possibility of fine and imprisonment.

Well Operator: EQT Production Company

By: John Zavatchan

Its: Project Specialist - Permitting

Telephone: 724-746-9073

Address: 400 Woodcliff Drive

Canonsburg, PA 15317

Email: jzavatchan@eqt.com

412-395-2974

NOTARY SEAL

Commonwealth of Pennsylvania - Notary Seal
Olivia Pishioneri, Notary Public
Allegheny County

My commission expires October 25, 2023 Commission number 1359968

Member, Pennsylvania Association of Notaries

Subscribed and sworn before me this

Notary Public

My Commission Expires

Facsimile:

Oil and Gas Privacy Notice:

The Office of Oil and Gas processes your personal information, such as name, address and telephone number, as part of our regulatory duties. Your personal information may be disclosed to other State agencies or third parties in the normal course of business or as needed to comply with statutory or regulatory requirements, including Freedom of Information Act requests. Our office will appropriately secure your personal information. If you have any questions about our use or your personal information, please contact DEP's Chief Privacy Officer at depprivacyofficer@wv.gov.

Office of Oil and Gas

JUN 0 2 2020

WV Department of Environmental Protection WW-6A (9-13)

API NO. 47			
OPERATOR WELL NO.	11H		
Well Pad Name: Sizemore			

STATE OF WEST VIRGINIA DEPARTMENT OF ENVIRONMENTAL PROTECTION, OFFICE OF OIL AND GAS NOTICE OF APPLICATION

Notice Time Requirement: notice shall be provided no later than the filing date of permit application. Date of Notice: 5/29/2020 Date Permit Application Filed: 6/1/2020 Notice of: ✓ PERMIT FOR ANY ☐ CERTIFICATE OF APPROVAL FOR THE WELL WORK CONSTRUCTION OF AN IMPOUNDMENT OR PIT Delivery method pursuant to West Virginia Code § 22-6A-10(b) ☐ REGISTERED ✓ METHOD OF DELIVERY THAT REQUIRES A ☐ PERSONAL SERVICE MAIL RECEIPT OR SIGNATURE CONFIRMATION Pursuant to W. Va. Code § 22-6A-10(b) no later than the filing date of the application, the applicant for a permit for any well work or for a certificate of approval for the construction of an impoundment or pit as required by this article shall deliver, by personal service or by registered mail or by any method of delivery that requires a receipt or signature confirmation, copies of the application, the erosion and sediment control plan required by section seven of this article, and the well plat to each of the following persons: (1) The owners of record of the surface of the tract on which the well is or is proposed to be located; (2) The owners of record of the surface tract or tracts overlying the oil and gas leasehold being developed by the proposed well work, if the surface tract is to be used for roads or other land disturbance as described in the erosion and sediment control plan submitted pursuant to subsection (c), section seven of this article; (3) The coal owner, operator or lessee, in the event the tract of land on which the well proposed to be drilled is located [sic] is known to be underlain by one or more coal seams; (4) The owners of record of the surface tract or tracts overlying the oil and gas leasehold being developed by the proposed well work, if the surface tract is to be used for the placement, construction, enlargement, alteration, repair, removal or abandonment of any impoundment or pit as described in section nine of this article; (5) Any surface owner or water purveyor who is known to the applicant to have a water well, spring or water supply source located within one thousand five hundred feet of the center of the well pad which is used to provide water for consumption by humans or domestic animals; and (6) The operator of any natural gas storage field within which the proposed well work activity is to take place. (c)(1) If more than three tenants in common or other co-owners of interests described in subsection (b) of this section hold interests in the lands, the applicant may serve the documents required upon the person described in the records of the sheriff required to be maintained pursuant to section eight, article one, chapter eleven-a of this code. (2) Notwithstanding any provision of this article to the contrary, notice to a lien holder is not notice to a landowner, unless the lien holder is the landowner. W. Va. Code R. § 35-8-5.7.a requires, in part, that the operator shall also provide the Well Site Safety Plan ("WSSP") to the surface owner and any Office of Oil and Gas water purveyor or surface owner subject to notice and water testing as provided in section 15 of this rule. JUN 02 2020 ☑ Application Notice ☑ WSSP Notice ☑ E&S Plan Notice ☑ Well Plat Notice is hereby provided to: WV Department of Environmental Protection ☐ SURFACE OWNER(s) COAL OWNER OR LESSEE Name: See AttachedList Name: See AttachedList Address: Address: COAL OPERATOR Name: Address: SURFACE OWNER(s) (Road and/or Other Disturbance) Name: See AttachedList ☑ SURFACE OWNER OF WATER WELL AND/OR WATER PURVEYOR(s) Address: Name: See AttachedList Name: _____ Address: Address: ____ □ OPERATOR OF ANY NATURAL GAS STORAGE FIELD Name: ☑ SURFACE OWNER(s) (Impoundments or Pits) Name: See AttachedList Address: Address: *Please attach additional forms if necessary

WW-6A
(8-13)

API NO. 47-	
OPERATOR WELL NO), 11H
Well Pad Name: Sizemore	

Notice is hereby given:

Pursuant to West Virginia Code § 22-6A-10(b), notice is hereby given that the undersigned well operator has applied for a permit for well work or for a certificate of approval for the construction of an impoundment or pit.

This Notice Shall Include:

Pursuant to W. Va. Code § 22-6A-10(b), this notice shall include: (1) copies of the application; (2) the erosion and sediment control plan required by section seven of this article; and (3) the well plat.

Pursuant to W. Va. Code § 22-6A-10(f), this notice shall include: (1) a statement of the time limits for filing written comments; (2) who may file written comments: (3) the name and address of the secretary for the purpose of filing the comments and obtaining additional information; and (4) a statement that the persons may request, at the time of submitting written comments, notice of the permit decision and a list of persons qualified to test water.

Pursuant to W. Va. Code R. § 35-8-5.7:a. the operator shall provide the Well Site Safety Plan to the surface owner and any water purveyor or surface owner subject to notice and water testing as provided in section 15 of this rule.

Pursuant to W. Va. Code R. § 35-8-15.2.c, this notice shall: (1) contain a statement of the surface owner's and water purveyor's right to request sampling and analysis; (2) advise the surface owner and water purveyor of the rebuttable presumption for contamination or deprivation of a fresh water source or supply; advise the surface owner and water purveyor that refusal to allow the operator to conduct a pre-drilling water well test constitutes a method to rebut the presumption of liability; (3) advise the surface owner and water purveyor of his or her independent right to sample and analyze any water supply at his or her own expense; advise the surface owner and water purveyor whether or not the operator will utilize an independent laboratory to analyze any sample; and (4) advise the surface owner and or water purveyor that he or she can obtain from the Chief a list of water testing laboratories in the subject area capable of and qualified to test water supplies in accordance with standard acceptable methods.

Additional information related to horizontal drilling may be obtained from the Secretary, at the WV Department of Environmental and Gas Additional information related to horizontal drilling may be obtained from the Secretary, at the www.depwy.gov/oil-Protection headquarters, located at 601 57th Street, SE, Charleston, WV 25304 (304-926-0450) or by visiting www.depwy.gov/oil-2 2020

Well Location Restrictions

Environmental Profine Pursuant to W. Va. Code § 22-6A-12, Wells may not be drilled within two hundred fifty feet measured horizontally from any existingion water well or developed spring used for human or domestic animal consumption. The center of well pads may not be located within six hundred twenty-five feet of an occupied dwelling structure, or a building two thousand five hundred square feet or larger used to house or shelter dairy cattle or poultry husbandry. This limitation is applicable to those wells, developed springs, dwellings or agricultural buildings that existed on the date a notice to the surface owner of planned entry for surveying or staking as provided in section ten of this article or a notice of intent to drill a horizontal well as provided in subsection (b), section sixteen of this article was provided, whichever occurs first, and to any dwelling under construction prior to that date. This limitation may be waived by written consent of the surface owner transmitted to the department and recorded in the real property records maintained by the clerk of the county commission for the county in which such property is located. Furthermore, the well operator may be granted a variance by the secretary from these distance restrictions upon submission of a plan which identifies the sufficient measures, facilities or practices to be employed during well site construction, drilling and operations. The variance, if granted, shall include terms and conditions the department requires to ensure the safety and protection of affected persons and property. The terms and conditions may include insurance, bonding and indemnification, as well as technical requirements, (b) No well pad may be prepared or well drilled within one hundred feet measured horizontally from any perennial stream, natural or artificial lake, pond or reservoir, or a wetland, or within three hundred feet of a naturally reproducing trout stream. No well pad may be located within one thousand feet of a surface or ground water intake of a public water supply. The distance from the public water supply as identified by the department shall be measured as follows: (1) For a surface water intake on a lake or reservoir, the distance shall be measured from the boundary of the lake or reservoir. (2) For a surface water intake on a flowing stream, the distance shall be measured from a semicircular radius extending upstream of the surface water intake. (3) For a groundwater source, the distance shall be measured from the wellhead or spring. The department may, in its discretion, waive these distance restrictions upon submission of a plan identifying sufficient measures, facilities or practices to be employed during well site construction, drilling and operations to protect the waters of the state. A waiver, if granted, shall impose any permit conditions as the secretary considers necessary. (c) Notwithstanding the foregoing provisions of this section, nothing contained in this section prevents an operator from conducting the activities permitted or authorized by a Clean Water Act Section 404 permit or other approval from the United States Army Corps of Engineers within any waters of the state or within the restricted areas referenced in this section. (d) The well location restrictions set forth in this section shall not apply to any well on a multiple well pad if at least one of the wells was permitted prior to the effective date of this article. (e) The secretary shall, by December 31, 2012, report to the Legislature on the noise, light, dust and volatile organic compounds generated by the drilling of horizontal wells as they relate to the well location restrictions regarding occupied dwelling structures pursuant to this section. Upon a finding, if any, by the secretary that the well location restrictions regarding occupied dwelling structures are inadequate or otherwise require alteration to address the items

WW-6A (8-13)

API NO. 4/	
OPERATOR WELL NO. 11H	
Well Pad Name: Sizemore	•

examined in the study required by this subsection, the secretary shall have the authority to propose for promulgation legislative rules establishing guidelines and procedures regarding reasonable levels of noise, light, dust and volatile organic compounds relating to drilling horizontal wells, including reasonable means of mitigating such factors, if necessary.

Water Well Testing:

Pursuant to West Virginia Code § 22-6A-10(d), notification shall be made, with respect to surface landowners identified in subsection (b) or water purveyors identified in subdivision (5), subsection (b) of this section, of the opportunity for testing their water well. The operator shall provide an analysis to such surface landowner or water purveyor at their request.

Water Testing Laboratories:

Pursuant to West Virginia Code § 22-6A-10(i), persons entitled to notice pursuant to subsection (b) of this section may contact the department to ascertain the names and locations of water testing laboratories in the subject area capable and qualified to test water supplies in accordance with standard accepted methods. In compiling that list of names the department shall consult with the state Bureau for Public Health and local health departments. A surface owner and water purveyor has an independent right to sample and analyze any water supply at his or her own expense. The laboratory utilized by the operator shall be approved by the agency as being certified and capable of performing sample analyses in accordance with this section.

Rebuttable Presumption for Contamination or Deprivation of a Fresh Water Source or Supply:

W. Va. Code § 22-6A-18 requires that (b) unless rebutted by one of the defenses established in subsection (c) of this section, in any action for contamination or deprivation of a fresh water source or supply within one thousand five hundred feet of the center of the well pad for horizontal well, there is a rebuttable presumption that the drilling and the oil or gas well or either was the proximate cause of the contamination or deprivation of the fresh water source or supply. (c) In order to rebut the presumption of liability established in subsection (b) of this section, the operator must prove by a preponderance of the evidence one of the following defenses: (1) The pollution existed prior to the drilling or alteration activity as determined by a predrilling or prealteration water well test. (2) The landowner or water purveyor refused to allow the operator access to the property to conduct a predrilling or prealteration water well test. (3) The water supply is not within one thousand five hundred feet of the well. (4) The pollution occurred more than six months after completion of drilling or alteration activities. (5) The pollution occurred as the result of some cause other than the drilling or alteration activity. (d) Any operator electing to preserve its defenses under subdivision (1), subsection (c) of this section shall retain the services of an independent certified laboratory to conduct the predrilling or prealteration water well test. A copy of the results of the test shall be submitted to the department and the surface owner or water purveyor in a manner prescribed by the secretary. (e) Any operator shall replace the water supply of an owner of interest in real property who obtains all or part of that owner's supply of water for domestic, agricultural, industrial or other legitimate use from an underground or surface source with a comparable water supply where the secretary determines that the water supply has been affected by contamination, diminution or interruption proximately caused by the oil or gas operation, unless waived in writing by that owner. (f) The secretary may order the operator conducting the oil or gas operation to: (1) Provide an emergency drinking water supply within twenty-four hours; (2) Provide temporary water supply within seventy-two hours; (3) Within thirty days begin activities to establish a permanent water supply or submit a proposal to the secretary outlining the measures and timetables to be used in establishing a permanent supply. The total time in providing a permanent water supply may not exceed two years. If the operator demonstrates that providing a permanent replacement water supply cannot be completed within two years, the secretary may extend the time frame on case-by-case basis; and (4) Pay all reasonable costs incurred by the real property owner in securing a water supply. (g) A person as described in subsection (b) of this section aggrieved under the provisions of subsections (b), (e) or (f) of this section may seek relief in court... (i) Notwithstanding the denial of the operator of responsibility for the damage to the real property owner's water supply or the status of any appeal on determination of liability for the damage to the real property owner's water supply, the operator may not discontinue providing the required water service until authorized to do so by the secretary or a court of competent jurisdiction.

Written Comment:

Written Comment:

Pursuant to West Virginia Code § 22-6A-11(a), all persons described in subsection (b), section ten of this article may be written.

Pursuant to West Virginia Code § 22-6A-11(a), all persons described in subsection (b), section ten of this article may be written.

Gas comments with the secretary as to the location or construction of the applicant's proposed well work within thirty days after the application is filed with the secretary. All persons described in West Virginia Code § 22-6A-10(b) may file written with the secretary. location or construction of the applicant's proposed well work to the Secretary at: WV Department of Environmental Protection

Chief, Office of Oil and Gas Department of Environmental Protection 601 57th St. SE Charleston, WV 25304 (304) 926-0450

Such persons may request, at the time of submitting written comments, notice of the permit decision and a list of persons qualified to test water. NOTE: YOU ARE NOT REQUIRED TO FILE ANY COMMENT.

W	W-6A
(8-	-13)

API NO. 47-	. A		
OPERATOR WE	LL NO.	11H	
Well Pad Name:	Sizemore		

Time Limits and Methods for Filing Comments.

The law requires these materials to be served on or before the date the operator files its Application. You have **THIRTY** (30) **DAYS** after the filing date to file your comments. Comments must be filed in person or received in the mail by the Chief's office by the time stated above. You may call the Chief's office to be sure of the date. Check with your postmaster to ensure adequate delivery time or to arrange special expedited handling. If you have been contacted by the well operator and you have signed a "voluntary statement of no objection" to the planned work described in these materials, then the permit may be issued at any time.

Pursuant to West Virginia Code § 22-6A-11(c)(2), Any objections of the affected coal operators and coal seam owners and lessees shall be addressed through the processes and procedures that exist under sections fifteen, seventeen and forty, article six of this chapter, as applicable and as incorporated into this article by section five of this article. The written comments filed by the parties entitled to notice under subdivisions (1), (2), (4), (5) and (6), subsection (b), section ten of this article shall be considered by the secretary in the permit issuance process, but the parties are not entitled to participate in the processes and proceedings that exist under sections fifteen, seventeen or forty, article six of this chapter, as applicable and as incorporated into this article by section five of this article.

Comment Requirements

Your comments must be in writing and include your name, address and telephone number, the well operator's name and well number and the approximate location of the proposed well site including district and county from the application. You may add other documents, such as sketches, maps or photographs to support your comments.

Disclaimer: All comments received will be placed on our web site http://www.dep.wv.gov/oil-and-gas/Horizontal-Permits/Pages/default.aspx and the applicant will automatically be forwarded an email notice that such comments have been submitted. The applicant will be expected to provide a response to comments submitted by any surface owner, water purveyor or natural gas storage operator noticed within the application.

Permit Denial or Condition

The Chief has the power to deny or condition a well work permit. Pursuant to West Virginia Code § 22-6A-8(d), the permit may not be issued or be conditioned, including conditions with respect to the location of the well and access roads prior to issuance including conditions with respect to the location of the well and access roads prior to issuance including conditions with respect to the location of the well and access roads prior to issuance including conditions with respect to the location of the well and access roads prior to issuance including conditions with respect to the location of the well and access roads prior to issuance including conditions with respect to the location of the well and access roads prior to issuance including conditions with respect to the location of the well and access roads prior to issuance including conditions with respect to the location of the well and access roads prior to issuance including conditions with respect to the location of the well and access roads prior to issuance including conditions with respect to the location of the well and access roads prior to issuance including conditions with respect to the location of the well and access roads prior to issuance including conditions with respect to the location of the well and access roads prior to issuance including conditions.

- (1) The proposed well work will constitute a hazard to the safety of persons;
- (2) The plan for soil erosion and sediment control is not adequate or effective;
- (3) Damage would occur to publicly owned lands or resources; or
- (4) The proposed well work fails to protect fresh water sources or supplies.

JUN 0 2 2020

WV Department of Environmental Protection

A permit may also be denied under West Virginia Code § 22-6A-7(k), the secretary shall deny the issuance of a permit if the secretary determines that the applicant has committed a substantial violation of a previously issued permit for a horizontal well, including the applicable erosion and sediment control plan associated with the previously issued permit, or a substantial violation of one or more of the rules promulgated under this article, and in each instance has failed to abate or seek review of the violation within the time prescribed by the secretary pursuant to the provisions of subdivisions (1) and (2), subsection (a), section five of this article and the rules promulgated hereunder, which time may not be unreasonable.

Pursuant to West Virginia Code § 22-6A-10(g), any person entitled to submit written comments to the secretary pursuant to subsection (a), section eleven of this article, shall also be entitled to receive from the secretary a copy of the permit as issued or a copy of the order modifying or denying the permit if the person requests receipt of them as a part of the written comments submitted concerning the permit application. Such persons may request, at the time of submitting written comments, notice of the permit decision and a list of persons qualified to test water.

WW-6A	
(8-13)	

API NO. 47-___OPERATOR WELL NO. 11H
Well Pad Name: Sizemore

Notice is hereby given by:

Well Operator: EQT Production Company Telephone: 724-746-9073

Email: jzavatchan@eqt.com

Address: 400 Woodcliff Drive
Canonsburg, PA 15317
Facsimile: 412-395-2974

Oil and Gas Privacy Notice:

The Office of Oil and Gas processes your personal information, such as name, address and telephone number, as part of our regulatory duties. Your personal information may be disclosed to other State agencies or third parties in the normal course of business or as needed to comply with statutory or regulatory requirements, including Freedom of Information Act requests. Our office will appropriately secure your personal information. If you have any questions about our use or your personal information, please contact DEP's Chief Privacy Officer at depprivacyofficer awv.gov.

Commonwealth of Pennsylvania - Notary Seal Olivia Pishioneri, Notary Public Allegheny County My commission expires October 25, 2023 Commission number 1359968

Member, Pennsylvania Association of Notaries

Subscribed and sworn before me this day of June, 2026.

Notary Public

My Commission Expires_

RECEIVED Office of Oil and Gas

JUN 0 2 2020

WV Department of Environmental Protection

Surface Owners:

Anthony W. and Kimberly A. Sizemore 63 Styles Run Road Metz, WV 26585

Surface Owners (road, AST, or other disturbance):

Anthony W. and Kimberly A. Sizemore 63 Styles Run Road Metz, WV 26585

Water Supply Owners within 1,500'

Anthony W. and Kimberly A. Sizemore 63 Styles Run Road Metz, WV 26585

Calvin & Carol Cecil & Edna Lemasters 6111 Hornet Highway Hundred, WV 26575

Gregory and Adair Wood 621 Mt. Herman Road Wileyville, WV 26581

John Starkey 759 Veterans Highway New Martinsville, WV 26155

Larry Roberts 543 Delta Road Wileyville, WV 26581

Nathan Sizemore 330 Mt. Herman Road Wileyville, WV 26581

Ray and Cassandra Stoneking 130 Delta Road Wileyville, WV 26581

Thomas and Theresa Jones 291 Mount Herman Road Littleton, WV 26581

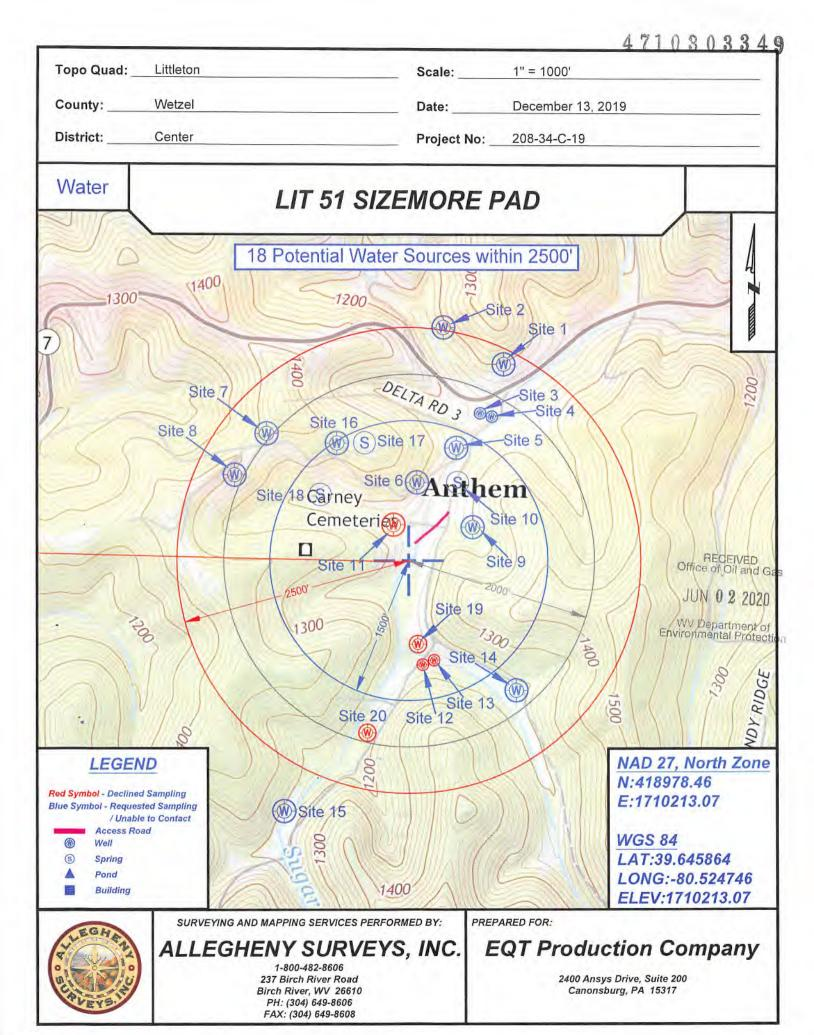
Coal Owner

Anthony W. Sizemore 63 Styles Run Road Metz, WV 26585

New Gauley Coal Corp. 5260 Irwin Road Huntington, WV 25705-3247 RECEIVED
Office of Oil and Gas

JUN 02 2020

WV Department of Environmental Protection



STATE OF WEST VIRGINIA DEPARTMENT OF ENVIRONMENTAL PROTECTION, OFFICE OF OIL AND GAS NOTICE OF INTENT TO DRILL

Pursuant to W. Va. Code § 22-6A-16(b), the Notice of Intent to Drill is only required if the notice requirements of W. Va. Code § 22-6A-10(a) have NOT been met or if the Notice of Intent to Drill requirement has NOT been waived in writing by the surface owner.

Date of Notice		Notice shall be		t TEN (10) days prio Application Filed: 06		permit applic	ation.		
Delivery me	thod pursuant	o West Virgi	nia Code § 22-6A	A-16(b)					
☐ HAND		CERTIFIED	MAII						
DELIVE			CEIPT REQUES	STED					
receipt reque drilling a hor of this subsec- subsection m and if availab	sted or hand del izontal well: P. tion as of the day be waived in the facsimile nu	ivery, give the rovided, That at the notice with writing by the mber and elect	surface owner no notice given purs was provided to the surface owner. ' ronic mail address	for to filing a permit a potice of its intent to e uant to subsection (a ne surface owner: <i>Pr</i> . The notice, if requires of the operator and	enter upon to a), section to covided, how ed, shall incl	he surface ow en of this artic vever, That the lude the name	ner's la ele satis e notice , addres	nd for the profices the requirements, telephon	ourpose of uirements nts of this
	reby provided W. and Kimberly A. Siz		FACE OWNE	R(s): Name:					
Address: 63 S		-,,,,,,		Address:					
Colo de dia Calue Con	WV 26585			radiess.					
	Vest Virginia C			reby given that the u			has an	intent to e	enter upon
Pursuant to V	Vest Virginia C			tal well on the tract of			has an	Dro	enter upon EIVED Fit and Gas
Pursuant to V the surface of State:	Vest Virginia C wner's land for West Virginia			utal well on the tract of UTM NAD 83 Public Road Acces	of land as for Easting: Northing: ss:	ollows: 540419,39	has an	Dro	Ha war
Pursuant to V the surface of State: County: District: Quadrangle:	Vest Virginia Commer's land for West Virginia Wetzel			utal well on the tract of UTM NAD 83	of land as for Easting: Northing: ss:	540419,39 4388561,73		Office of C	EIVED Hand Gas 2 2020
Pursuant to V the surface of State: County: District: Quadrangle: Watershed:	West Virginia Comer's land for West Virginia West Virginia Wetzel Center Littleton Tributary of Sugar	the purpose of		utal well on the tract of UTM NAD 83 Public Road Acces	of land as for Easting: Northing: ss:	540419,39 4388561.73 CR 7/16	Kimberly A	Office of C	EIVED Hand Gas 2 2020
Pursuant to V the surface of State: County: District: Quadrangle: Watershed: This Notice Pursuant to facsimile nur related to ho	West Virginia Comer's land for West Virginia West Virginia West Virginia Conter Littleton Tributary of Sugar Shall Include West Virginia Comber and electrizontal drilling	Run E: Code § 22-6A onic mail add may be obtain	-16(b), this notices of the operated from the Sec	utal well on the tract of UTM NAD 83 Public Road Acces	of land as for Easting: Northing: ss: rm name: name, add r's authoriz epartment of	540419,39 4388561.73 CR 7/16 Anthony W. and ress, telephoned representa	Environment August 1980 August	Office of Control of C	EIVED Trand Gas 2 2020 Ment of Protection available, formation dquarters,
Pursuant to V the surface of State: County: District: Quadrangle: Watershed: This Notice Pursuant to facsimile nur related to ho located at 60 Notice is he	West Virginia Comer's land for West Virginia Wetzel Center Littleton Tributary of Sugar Shall Include West Virginia Comber and electrizontal drilling 1 57th Street, SE	Run Code § 22-6A onic mail add may be obtai , Charleston, V	-16(b), this notices of the operated from the Sec	Public Road Access Generally used far the shall include the stor and the operator retary, at the WV Do 226-0450) or by visit	of land as for Easting: Northing: sss: rm name: name, add r's authoriz epartment of	540419,39 4388561,73 CR 7/16 Anthony W. and ress, telephored representa of Environme ep.wv.gov/oil	Environment August 1980 August	Office of Control of C	EIVED Trand Gas 2 2020 Ment of Protection available, formation dquarters,
Pursuant to V the surface of State: County: District: Quadrangle: Watershed: This Notice Pursuant to facsimile nur related to ho located at 60 Notice is he	West Virginia Comer's land for West Virginia Wetzel Center Littleton Tributary of Sugar Shall Include West Virginia mber and electrizontal drilling	Run Code § 22-6A onic mail add may be obtai , Charleston, V	-16(b), this notices of the operated from the Sec	Public Road Access Generally used far the shall include the stor and the operator retary, at the WV Do 226-0450) or by visit	of land as for Easting: Northing: sss: rm name: name, add r's authoriz epartment of	540419,39 4388561,73 CR 7/16 Anthony W. and ress, telephored representa of Environme ep.wv.gov/oil	Em Em ne numb tive. Ao ntal Pro- and-ga	Office of Control of C	EIVED Trand Gas 2 2020 Ment of Protection available, formation dquarters,
Pursuant to V the surface of State: County: District: Quadrangle: Watershed: This Notice Pursuant to facsimile nur related to ho located at 60 Notice is he	West Virginia Comer's land for West Virginia Wetzel Center Littleton Tributary of Sugar Shall Include West Virginia Comber and electrizontal drilling 1 57th Street, SE	the purpose of Run E: Code § 22-6A onic mail add may be obtain, Charleston, V C: Company	-16(b), this notices of the operated from the Sec	Public Road Access Generally used far the shall include the stor and the operator retary, at the WV Do 226-0450) or by visit	of land as for Easting: Northing: sss: rm name: name, add r's authoriz epartment of	540419,39 4388561,73 CR 7/16 Anthony W. and ress, telephored representa of Environme ep.wv.gov/oil	Kimberly A End tive. Ac ntal Pro- and-ga	Office of Control of C	EIVED Trand Gas 2 2020 Ment of Protection available, formation dquarters,
Pursuant to V the surface of State: County: District: Quadrangle: Watershed: This Notice Pursuant to facsimile nur related to ho located at 60 Notice is he Well Operator	West Virginia Comer's land for West Virginia Wetzel Center Littleton Tributary of Sugar Shall Include West Virginia on the sugar Shall Include West Virgin	Run 2: Code § 22-6A onic mail add may be obtai , Charleston, V Company	-16(b), this notices of the operated from the Sec	Public Road Access Generally used far the shall include the stor and the operator retary, at the WV Do 226-0450) or by visit Authorized Rep Address:	of land as for Easting: Northing: sss: rm name: name, add r's authoriz epartment of	540419,39 4388561,73 CR 7/16 Anthony W. and ress, telephored representation of Environme ep.wv.gov/oil	Kimberly A Environmental Pro -and-ga	Office of Control of C	EIVED Trand Gas 2 2020 Ment of Protection available, formation dquarters,
Pursuant to V the surface of State: County: District: Quadrangle: Watershed: This Notice Pursuant to facsimile nur related to ho located at 60 Notice is he Well Operator	West Virginia Comer's land for West Virginia West Virginia West Virginia West Virginia Center Littleton Tributary of Sugar Shall Include West Virginia on the sugar Tributary of Sugar Shall Include West Virginia on the sugar Tributary of Sugar Shall Include West Virginia on the sugar Tributary of Sugar Shall Include West Virginia on the sugar Tributary of Sugar EQT Production Tributary of Sugar Shall Include Tributary of Sugar EQT Production Tributary of Sugar	Run 2: Code § 22-6A onic mail add may be obtai , Charleston, V Company	-16(b), this notices of the operated from the Sec	Public Road Access Generally used far the shall include the stor and the operator retary, at the WV Do 226-0450) or by visit	of land as for Easting: Northing: sss: rm name: name, add r's authoriz epartment of	540419,39 4388561.73 CR 7/16 Anthony W. and ress, telephoned representation Environme. ep.wv.gov/oil	Kimberly A Environment numb tive. Ac ntal Pro- and-ga an Drive	Office of Control of C	EIVED Trand Gas 2 2020 Ment of Protection available, formation dquarters,
Pursuant to V the surface of State: County: District: Quadrangle: Watershed: This Notice Pursuant to facsimile nur related to ho located at 60 Notice is he Well Operato Address:	West Virginia Comer's land for West Virginia West Virginia Wetzel Center Littleton Tributary of Sugar Shall Include West Virginia Comber and electrizontal drilling 1 57th Street, SE Preby given by Dr: EQT Production 400 Woodcliff E Canonsburg, PA	Run Code § 22-6A onic mail add may be obtain , Charleston, V Company orive 15317	-16(b), this notices of the operated from the Sec	Public Road Access Generally used far the shall include the stor and the operator retary, at the WV Do 226-0450) or by visit Authorized Rep Address:	of land as for Easting: Northing: sss: rm name: name, add r's authoriz epartment of	ollows: 540419,39 4388561.73 CR 7/16 Anthony W. and ress, telephored representa of Environme ep.wv.gov/oil John Zavatch 400 Woodclift Canonsburg, Pr	Kimberly A Erro te numb tive. Ac ntal Pro -and-ga an Drive A 15317	Office of Control of C	EIVED If and Gas 2 2020 Ment of Protection available, formation dquarters,

Oil and Gas Privacy Notice:

The Office of Oil and Gas processes your personal information, such as name, address and telephone number, as part of our regulatory duties. Your personal information may be disclosed to other State agencies or third parties in the normal course of business or as needed to comply with statutory or regulatory requirements, including Freedom of Information Act requests. Our office will appropriately secure your personal information. If you have any questions about our use or your personal information, please contact DEP's Chief Privacy Officer at depprivacyofficer@wv.gov.

STATE OF WEST VIRGINIA DEPARTMENT OF ENVIRONMENTAL PROTECTION, OFFICE OF OIL AND GAS NOTICE OF PLANNED OPERATION

Notice Time Date of Notic				later than the filing plication Filed: 06/0		application.		
Delivery met	thod pursuant to	West Virginia	Code § 2	2-6A-16(c)				
■ CERTI	FIED MAIL			HAND				
	RN RECEIPT RE	QUESTED		DELIVERY				
return receipt the planned of required to be drilling of a d damages to th (d) The notice of notice. Notice is her	requested or han operation. The r e provided by sub horizontal well; ne surface affecte	d delivery, give notice required by section (b), section (d), section (d) A proposed by oil and gas as section shall be the SURFACE	the surface by this sur- tion ten of sed surface operation e given to OWNER		will be used for le: (1) A copy ace owner who ation agreement mages are com	or the drilling of a of this code sect se land will be use at containing an of opensable under ar	horizontal tion; (2) Tl ed in conju offer of cor ticle six-b	well notice of ne information notion with the npensation for of this chapter.
			n at the ti	Name:				
Name: Anthony	titlened imiteeril in mee							
Address: 63 St	tyles Run Road	1		Address	1			
Address: 63 St Metz.	tyles Run Road WV 26585			Address	3			
Address: 63 St Metz. Notice is her Pursuant to W operation on State: County: District:	eby given: Vest Virginia Coc the surface owne West Virginia Wetzel Center	le § 22-6A-16(c)	, notice is purpose of	s hereby given that the f drilling a horizonta UTM NAD 8 Public Road	te undersigned I well on the tra Easting: Northing:	540419.39 4388561.73 GR 7/15	ows;	Office of Oil and G
Address: 63 St Metz. Notice is her Pursuant to W operation on State: County: District:	eby given: Vest Virginia Coc the surface owne West Virginia	le § 22-6A-16(c)	, notice is ourpose o	s hereby given that the f drilling a horizonta UTM NAD 8 Public Road	te undersigned I well on the tra Easting: Northing:	540419.39 4388561.73 GR 7/15	OWS;	Office of Oil and o
Notice is her Pursuant to Woperation on State: County: District: Quadrangle: Watershed: This Notice S Pursuant to W to be provide horizontal we surface affect information r headquarters,	eby given: Vest Virginia Coc the surface owne West Virginia Wetzel Center Littleton Tributary of Sugar Ro Shall Include: Vest Virginia Coc ed by W. Va. Co ed by W. Va. Co ed by oil and gar related to horizon located at 601	de § 22-6A-16(c) de § 22-6A-16(c) ode § 22-6A-10(posed surface us is operations to total drilling may), this not b) to a s se and con the extens	s hereby given that the f drilling a horizonta UTM NAD 8 Public Road	te undersigned I well on the tra 3 Easting: Northing: Access: d farm name: A copy of this land will be not containing a ompensable unary, at the WV	act of land as follo 540419.39 4388561.73 GR 7/16 Anthony W. and Kimbs code section; (2) used in conjuncting n offer of compender article six-b of	The inform on with this ation for of this chap Environme	Office of Oil and of JUN 0 2 Z020 WWV Department of Vironmental Protection required e drilling of a damages to the ter. Additional intal Protection
Notice is her Pursuant to W operation on State: County: District: Quadrangle: Watershed; This Notice S Pursuant to V to be provide horizontal we surface affect information r headquarters, gas/pages/def	eby given: Vest Virginia Coc the surface owne West Virginia Wetzel Center Littleton Tributary of Sugar Rn Shall Include: Vest Virginia Coc ed by W. Va. Co edl; and (3) A pro ted by oil and ga related to horizon located at 601 fault.aspx.	de § 22-6A-16(c) r's land for the p de § 22-6A-16(c) ode § 22-6A-10(l) oposed surface us soperations to to tal drilling may 57 th Street, SE,), this not b) to a s se and con the extens	s hereby given that the farilling a horizonta with the UTM NAD 8 Public Road and Generally use whose mensation agreement the damages are content from the Secret eston, WV 25304	Easting: Easting: Northing: Access: A copy of this land will be not containing a property at the WX (304-926-0450)	act of land as follows a section of land as follows a section; (2) used in conjunction offer of compender article six-b of Department of It or by visiting years.	The inform on with this ation for of this chap Environme	Office of Oil and of JUN 0 2 Z020 WV Department of vironmental Protection required e drilling of a damages to the ter. Additional intal Protection
Notice is her Pursuant to Woperation on State: County: District: Quadrangle: Watershed; This Notice Sepursuant to Woperation on State: Watershed; Watershed: Watershe	eby given: Vest Virginia Coc the surface owne West Virginia Wetzel Center Littleton Tributary of Sugar Rn Shall Include: Vest Virginia Coc ed by W. Va. Cell; and (3) A pro ted by oil and ga related to horizon located at 601 fault.aspx.	de § 22-6A-16(c) r's land for the p de § 22-6A-16(c) ode § 22-6A-10(l) oposed surface us soperations to to tal drilling may 57 th Street, SE,), this not b) to a s se and con the extens	s hereby given that the f drilling a horizonta UTM NAD 8 Public Road A Generally use Cice shall include: (1) urface owner whose mpensation agreement the damages are contend from the Secret	Easting: Easting: Northing: Access: A copy of this land will be not containing a company, at the WV (304-926-0450)	act of land as follows	The inform on with this ation for of this chap Environme	Office of Oil and of JUN 0 2 Z020 WV Department of vironmental Protection required e drilling of a damages to the ter. Additional intal Protection
Address: 63 St Metz. Notice is her Pursuant to W operation on State: County: District: Quadrangle: Watershed: This Notice S Pursuant to V to be provide horizontal we surface affect information r	eby given: Vest Virginia Coc the surface owne West Virginia Wetzel Center Littleton Tributary of Sugar Rn Shall Include: Vest Virginia Coc ed by W. Va. Co edl; and (3) A pro ted by oil and ga related to horizon located at 601 fault.aspx.	de § 22-6A-16(c) de § 22-6A-16(c) de § 22-6A-10(c) de § 2-6A-10(c) posed surface us soperations to total drilling may 57th Street, SE,), this not b) to a s se and con the extens	s hereby given that the farilling a horizonta with the UTM NAD 8 Public Road and Generally use whose mensation agreement the damages are content from the Secret eston, WV 25304	Easting: Easting: Northing: Access: A copy of this land will be not containing a property at the WX (304-926-0450)	act of land as follows	The inform on with this ation for of this chap Environme	Office of Oil and of JUN 0 2 Z020 WWV Department of vironmental Protection required e drilling of a damages to the ter. Additional intal Protection

Oil and Gas Privacy Notice:

The Office of Oil and Gas processes your personal information, such as name, address and telephone number, as part of our regulatory duties. Your personal information may be disclosed to other State agencies or third parties in the normal course of business or as needed to comply with statutory or regulatory requirements, including Freedom of Information Act requests. Our office will appropriately secure your personal information. If you have any questions about our use or your personal information, please contact DEP's Chief Privacy Officer at deprivacyofficer@wv.gov.



WEST VIRGINIA DEPARTMENT OF TRANSPORTATION Division of Highways

1900 Kanawha Boulevard East • Building Five • Room 110 Charleston, West Virginia 25305-0430 • (304) 558-3505

December 10, 2019

Byrd E. White, III Secretary of Transportation/ Commissioner of Highways

> Jimmy Wriston, P. E. Deputy Secretary/ Deputy Commissioner

James A. Martin, Chief Office of Oil and Gas Department of Environmental Protection 601 57th Street, SE Charleston, WV 25304

Subject: DOH Permit for the James Sizemore Pad, Wetzel County

Sizemore 3H Sizemore 11H Sizemore 5H Sizemore 13H Sizemore 7H Sizemore 15H Sizemore 9H Sizemore 17H

Dear Mr. Martin,

Office of Oil and Gas
JUN 0 2 2020

This well site will be accessed from a DOH permit #06-2010-0264 which has been transferred to EQT Production Company for access to the State Road for a well site located not in the Protection Wetzel County Route 6 SLS.

This operator is in compliance with §22-6A-20 of the WV Code. Operator has signed a STATEWIDE OIL AND GAS ROAD MAINTENANCE BONDING AGREEMENT and provided the required Bond. This operator is currently in compliance with the DOH OIL AND GAS POLICY dated October 1, 2018.

Very Truly Yours,

Gary K. Clayton, P.E.

Regional Maintenance Engineer Central Office O&G Coordinator

Dary K. Clayton

Cc: John Zavatchan

EQT Production Company

CH, OM, D-6

File

Anticipated Frac Additives Chemical Names and CAS numbers

<u>Material</u>	<u>Ingredient</u>	CAS Number
Water		
Sand	Hydrotreated light petroleum distillate Tributyl tetradecyl phosphonium	14808-60-7
Friction Reducer	chloride	64742-47-8
Biocide	Ammonium chloride	81741-28-8
Scale Inhibitor	Hydrochloric Acid	12125-02-9
15% Hydrochloric Acid	Propargyl Alcohol	7647-01-0
Corrosion Inhibitor	Methanol	107-19-7
Corrosion Inhibitor	Guar Gum	67-56-1
Gelling Agent	Sodium Persulfate	9000-30-0
Oxidizing Breaker	Potassium Carbonate	7775-27-1
Buffering Agent		584-08-7




EROSION & SEDIMENT CONTROL PLAN SIZEMORE 1H WELL PAD MODIFICATION

CENTER DISTRICT, WETZEL COUNTY, WV FOR

EQT PRODUCTION COMPANY









PROJECT NO. 19070-090 JANUARY 2020

DIEFFENBAUCH & HRITZ, LLC





DMH 5/28/20

INDEX TITLE SHEET AS-BUILT SITE PLAN PROPOSED SITE PLAN ROPOSED RESTORATION PLAN

ASSEST TACCESS BOAD PROFILE WELL PAD TYPICAL SECTIONS



JUN 0 2 2020



