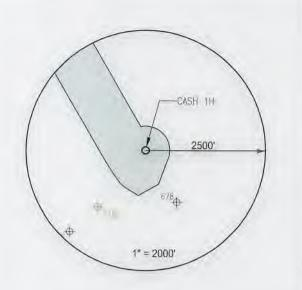
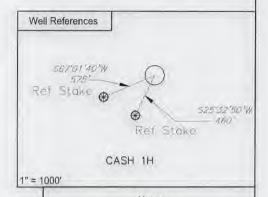
Cash 1H Cash **EQT Production Company**

Tract ID.	Tax Map No.	Parcel No.	County	District	Surface Tract Owner	Acres	
1	15	58.0	Wetzel	Center	John R. & Phyllis R. Bohrer	52.95	
2	19	8.0	Wetzel	Center	CharlesO, & Sherlene J. Phillips	89.94	
3	19	7.0	Wetzel	Center	Brandi L. Briggs & Sharon Sue Long	67.11	
4	15	45.0	Wetzel	Center	No Info	17.94	
5	15	44.0	Wetzel	Center	John R. & Phyllis R. Bohrer	43.80	
6	15	30.0	Wetzel	Center	Owen E. & Saloma D. Schmucker	25.75	
7	15	17.0	Wetzel	Center	Jonathan W White	41.50	
8	15	28.0	Wetzel	Center	Owen E. & Saloma D. Schmucker	29.00	
9	15	14.0	Wetzel	Center	Owen E. & Saloma D. Schmücker	1.00	
10	15	13.0	Wetzel	Center	Owen E. & Saloma D. Schmucker	0.44	
11	15	15.0	Wetzel	Center	Owen E. & Saloma D. Schmucker	10.12	
12	15	11.0	Wetzel	Center	Owen E, & Saloma D. Schmucker	9.80	
13	15	9.0	Wetzel	Center	Kenneth R. McCall	8.02	
14	15	8.0	Wetzel	Center	David W. & Rachel M. Morris	25.00	
15	14	10.0	Wetzel	Center	Johnny Kenneth & Debrah K. Greathouse	122.00	
16	11	29.0	Wetzel	Center	Edward M., II & Judith Q. Kauffman, Jeffrey M. Kauffman and Jennifer M. Stake	42.50	
17	11	28.0	Wetzel	Center	McLain Living Trust	36.90	
18	10	57.0	Wetzel	Center	McLain Living Trust	38.00	
19	10	44.0	Wetzel	Center	Danny C. Briggs and Diana L. Briggs	22.20	
20	10	43.0	Wetzel	Center	Louise Maxine & Jack Morris	22.76	

20 10	43.0 WELZET CETTET LOUISE WIAXITIE & TACK WOTTIS	22.70		
Lease	Owner	Acres		
215535	Green Dot Farm, Inc., et al.	121.18 ac		
120250	Jeanne Anne Lambert, et al	150 ac		
110102	Acropots, inc., et al.	43.8 ac		
136368	Owen E. Schmucker and Saloma D. Schmucker, et al.	77 41875 ac		
120326004	Owen E. Schmucker and Saloma D. Schmucker, et al.	52 45 ac		
174986	Ronald Richard Morris, Sr., et al	10.122 ac		
103122	William B. Franck and Pamela S. Franck. Trustees of the William B. and Pamela. S. Franck Joint Revocable Living Trust dated 2/12/2018, et al.	8.9 ac		
120326015	Mary Colleen Olson, et al.	125,1625 ac		
216185	Drilling Appalachian Corporation, et al.	122 ac		
218160	Green Dot Farm, Inc.	45 14 ac		
131242	Green Dol Farm, Inc., et al.	36.9 ac		
168019	Green Dot Farm, Inc., et al.	38 ac		
119576	Green Dot Farm, Inc., et al	47.5 ac		





Notes: CASH 1H coordinates are NAD 27 N: 413,402,914 E: 1,694,689,297 NAD 27 Lat: 39.629973 Long: -80,583995 NAD 83 UTM N: 4,386,781.032 E: 535,717.278

CASH 1H Landing Point coordinates are NAD 27 N: 413,572,682 E: 1,694,196,636 NAD 27 Lat: 39,630423 Long: -80,585752 NAD 83 UTM N: 4,386,830,244 E: 535,566,319

CASH1H Bottom Hole coordinates are NAD 27 N: 423,111.560 E: 1,688,656,583 NAD 27 Lat: 39,656424 Long: -80,605836 NAD 83 UTM N: 4,389,708.140 E: 533,830,045

West Virginia Coordinates system of 1927 (North Zone) based upon Differential GPS Measurements Plat orientation, Corner and well ties are based upon the grid north meridian

Well location references are based upon the grid north meridian.

UTM coordinates are NAD83, Zone 17, Meters.




CASH 12H O CASH 7H CASH 8H O CASH 5H CASH 6H O CASH 5H CASH 6H O CASH 3H CASH 4H O CASH 1H 47-103-03398

CASH PAD

I, the undersigned, hereby certify that this plat is correct to the best of my knowledge and belief and shows all the information required by law and the regulations issued and prescribed by the Department of Environmental Protection.

1 I S 687



					SEAL		
FILE NO: DRAWING NO:	-	OF WEST LI		DATE: JUI	Y 14 2	20 22	
SCALE: 1" = 1000'	114	OF WEST VIRGINIA	ECTION 47	OPERATORS WELL NO:		Cash 1H	
MINIMUM DEGREE OF ACCURACY: 1:2500		ENVIRONMENTAL PROT		100	ELL NO	MOD	
PROVEN SOURCE OF ELEVATION: NGS CORS Station		SATANI SEMPER UNITE		To work	/3. VA. 15. 1	03398	
NGS CORS Station		SEMPER		STATE	COUNTY	PERMIT	
WELL TYPE: ☐ OIL ☐ GAS	☐ LIQUID INJECTION	☐ WASTE DISPOSAL					
(IF GAS) PRODUCTION	: STORAGE	☐ DEEP ☐ SHALLOV					
LOCATION ELEVATION: 1501'	WATERSHED:	Little Fishing Creek	QUADRA	NGLE:	Littleton		
DISTRICT: Center		COUNTY: Wetze	el				
SURFACE OWNER: John R. & Ph	yllis R. Bohrer			ACREAC	SE: 52.9	5 ±	
ROYALTY OWNER: Green Dot Fa	rm, Inc., et al.	LEASE NO:	LEASE NO: 215535 ACREAGE: 121.18±				
PROPOSED WORK: DRILL C	ONVERT DRILL DE	EPER FRACTURE OR	STIMULAT	TE PLUG	FF OLD FC	DRMATION	
☐ PERFORATE NEW FORMATION	☐ OTHER PHYSIC	CAL CHANGE IN WELL (SP	ECIFY)				
☐ PLUG AND ABANDON ☐ CLEAN	OUT AND REPLUG	TARGET FORMATION:	Marcellus	ESTIMAT	ED DEPTH	: 7,577'	
WELL OPERATOR: EQT Production	Company	DESIGNATED AGENT:	Joseph C	Mallow			
ADDRESS: 400 Woodcliff I	ADDRESS:	427 Mids	427 Midstate Drive				
Canonsburg, F	PA 15317		ourg, WV 26301				
31		-	Oldinobi	uig, ** * 2000 i			

