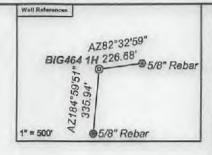
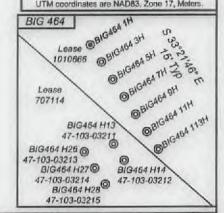


BIG464 1H **BIG464 EQT Production Company**

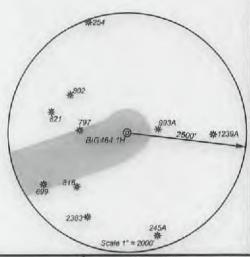
Tract (.D.	Tan Map No.	Parcel No.	County	District	Surface Tract Owner	Acres
1	14	34	Wetzel	Grant	EQT Production Company	25,25
2	20	1	Wetzel	Grant	Constal Forest Resources Company	520,00
3	15	27	Wetzel	Grant	Beverly Lynn Barr Life Estate	10.00
4	14	27	Wetzel	Direct	EQT Production Company	22.00
6	14	20	Wetzel	Grant	ECT Production Company	120.50
6	15	15	Wetzel	Grant	Donald J. D'Lunky	25.00
7	14	45	Wetzsi	Grant	Costial Forest Resources Company	11.08
8	34	44	Wetzel	Grant	Mabel F. Box	11,00
0	14	43	Wetzel	Grant	Matel F. Barr	11.01
10.	14.	42	Wetzel	Grant	Donald J. D'Lusky	311.00
-11	14	33	Wetzsi	Grant	After H. II. Hilde B. Comway	108.00
12	10	D	Wetzel	Grant	Donald J. D'Lucky	20.18
13	1.0	. 6	Wetzni	Grant.	Donald J. D'Lusky, Jr.	71,50
14	5.6	40.	Wintzel	Grant	Donald J. O'Lusky, Jr.	131.00
15	14	31	Wetzel	Grant	Donald J. D'Lusky, Jr.	19,00
18	14	32	Wetzel	Great	Mary Jane Bysrd	13.30
17	18	8	Wetzel	Grant	Coastal Forest Resources Company	332.90
27			Wetzel	Chint	No Tax Map & Parcel Information	



Notes: BIG464 1H coordinates are NAD 27 N: 390,493.54 E: 1,713,381.48 NAD 27 Lat: 39.567680 Long: -80.516715 NAD 83 UTM N: 4,379,896.63 E: 541,528.39 NAD 27 N: 389,768,94 E: 1,709,838,54 NAD 27 N: 389,768,94 E: 1,709,838,54 NAD 27 Lat: 39,565580 Long: -80,529252 NAD 83 UTM N: 4,379,657,82 E: 540,452,65 NAD 83 UTM N: 4,379,657.82 E: 540,452,65
BIG464 1H Bottom Hole coordinates are
NAD 27 N: 390,207.89 E: 1,709,574.78
NAD 27 Lat: 39.566,777 Long: -80.530205
NAD 83 UTM N: 4,379,790.21 E: 540,370.07
West Virginia Coordinate system of 1927 (North Zone)
based upon Differential GPS Measurements.
Plat orientation, corner and well ties are based upon
the grid north meridian.
Well location references are based upon the grid north
meridian.
UTM coordinates are NAD83, Zone 17, Meters.




Lease No.	Owner	Acres
707114	Ridgetop Royalties, LLC, et al.	78
300645	Carman Lee Allen, et al.	858
712711	Barbara Lynne Metheny, et al.	108





I, the undersigned, hereby certify that this plat is correct to the best of my knowledge and belief and shows all the information required by law and the regulations issued and prescribed by the Department of Environmental Protection.

P.S. 2092



FILE NO: 125-16 STATE OF WEST VIRGINIA DRAWING NO: BIG464 1H SCALE: 1" = 2000' DEPARTMENT OF ENVIRONMENTAL PROTECTION MINIMUM DEGREE OF ACCURACY: 1:2500 OIL AND GAS DIVISION PROVEN SOURCE OF ELEVATION: NGS CORS Station

DATE: May 18 21 20 OPERATOR'S WELL NO .: BIG464 1H API WELL NO - 03431 103 47

COUNTY PERMIT

STATE

				VICE AND AND AND ADDRESS OF THE PARTY OF THE	10000
WELL TYPE: ☐ OIL ☑ GA (IF GAS) PRO	DUCTION: STORAG	GE DEEP X SHA	LLOW		
LOCATION: ELEVATION: 1246	WATERSHE	D Wiley Fork	QUADRAN	GLE: Big Run	
DISTRICT: Grant		COUNTY:	Wetzel	00/42/2024	
SURFACE OWNER: EQT Produ	ection Company			08/13/2021 ACREAGE: 25.25	
ROYALTY OWNER: Ridgetop I	Royalties, LLC, et al.	LEASE	NO: 1010666	ACREAGE: 32	
PROPOSED WORK: ☑ DRILL □PERFORATE NEW FORMA	□ CONVERT □ DRILL	DEEPER STRACTURE		☐ PLUG OFF OLD FORM	IATION
☐ PLUG AND ABANDON ☐ CL	LEAN OUT AND REPLUG	TARGET FORMATION	N: Marcellus	ESTIMATED DEPTH: _7	7,399'
WELL OPERATOR: EQT Produ	iction Company	DESIGNATED AGEN	T: Joseph C. Mallo	seph C. Mallow	
ADDRESS: 400 Woods	liff Drive	_ ADDRESS:	115 Professional Place PO Box 280		
Canonsburg	g, PA 15317		Bridgeport, WV	26330	