

west virginia department of environmental protection

Office of Oil and Gas 601 57th Street, S.E. Charleston, WV 25304 (304) 926-0450 fax: (304) 926-0452

Harold D. Ward, Cabinet Secretary www.dep.wv.gov

Monday, March 7, 2022 WELL WORK PLUGGING PERMIT Vertical Plugging

WEST VIRGINIA LAND RESOURCES. INC. 46226 NATIONAL ROAD WEST ST. CLAIRSVILLE, OH 43950

Re: Permit approval for WEST VIRGINIA LAND RESOURCES/ WELL NO. 7275 47-103-03489-00-00

This well work permit is evidence of permission granted to perform the specified well work at the location described on the attached pages and located on the attached plat, subject to the provisions of Chapter 22 of the West Virginia Code of 1931, as amended, and all rules and regulations promulgated thereunder, and to any additional specific conditions and provisions outlined in the pages attached hereto. Notification shall be given by the operator to the Oil and Gas Inspector at least 24 hours prior to the construction of roads, locations, and/or pits for any permitted work. In addition, the well operator shall notify the same inspector 24 hours before any actual well work is commenced and prior to running and cementing casing. Spills or emergency discharges must be promptly reported by the operator to 1-800-642-3074 and to the Oil and Gas Inspector.

Upon completion of the plugging well work, the above named operator will reclaim the site according to the provisions of WV Code 22-6-30. Please be advised that form WR-38, Affidavit of Plugging and Filling Well, is to be submitted to this office within 90 days of completion of permitted well work, as should form WR-34 Discharge Monitoring Report within 30 days of discharge of pits, if applicable. Failure to abide by all statutory and regulatory provisions governing all duties and operations hereunder may result in suspension or revocation of this permit and, in addition, may result in civil and/or criminal penalties being imposed upon the operators.

Per 35 CSR 4-5.2.g this permit will expire in two (2) years from the issue date unless permitted well work is commenced. If there are any questions, please feel free to contact me at (304) 926-0450.

Operator's Well Number:

WEST VIRGINIA LAND RES

Farm Name:

COASTAL FOREST RESOUR

U.S. WELL NUMBER: 47-103-03489-00-00

Vertical Plugging

Date Issued: 3/7/2022



PERMIT CONDITIONS

West Virginia Code § 22-6-11 allows the Office of Oil and Gas to place specific conditions upon this permit. Permit conditions have the same effect as law. Failure to adhere to the specified permit conditions may result in enforcement action.

CONDITIONS

- 1. All pits must be lined with a minimum of 20 mil thickness synthetic liner.
- 2. In the event of an accident or explosion causing loss of life or serious personal injury in or about the well or while working on the well, the well operator or its contractor shall give notice, stating the particulars of the accident or explosion, to the oil and gas inspector and the Chief within twenty-four (24) hours.
- 3. Well work activities shall not constitute a hazard to the safety of persons.

WW-4B Rev. 2/01

1) Date	FEB	RUA	RY	15,	20	22
2)Opera	ator	3				
Well				727	5	
3) API V	Well	No.	47-	103	-	70233

STATE OF WEST VIRGINIA DEPARTMENT OF ENVIRONMENTAL PROTECTION OFFICE OF OIL AND GAS

	APPLICATION FOR A PERM	MIT TO PLUG AND ABANDON
4)	Well Type: Oil X / Gas/ Liquid	d injection/ Waste disposal/
	(If "Gas, Production or Und	derground storage) Deep/ Shallow
5)	Location: Elevation 1170.15'	Watershed PRICE RUN OF SOUTH FORK FISHING CREEK
	District GRANT	County WETZEL Quadrangle BIG RUN W.VA
6)	Well Operator WEST VIRGINIA LAND RESOURCES INC.	7) Designated Agent DAVID RODDY
	Address 1 BRIDGE STREET	Address 1 BRIDGE STREET
	MONONGAH, WV 26554	MONONGAH, WV 26554
8)	Oil and Gas Inspector to be notified	9) Plugging Contractor
	Name BRYAN HARRIS	Name
	Address P.O. BOX 157	Address
	VOLGA, WV 26238	
	SEE EXHIBIT NO 1 \$, MSHA LOIC EXEMPTION	THIS WELL WAS ORIGINALLY APT NO 47-103-7023
		RECEIVED Office of Oil and Ges
		FEB 2 5 2022
	fication must be given to the district of can commence.	WV Department of il and gas inspector 24 hours EBराष्ट्रकालनाम्बर्धकालिये
Work	order approved by inspector	mª Lighty Date 3/5/2022
		TECH AMPLEST.

EXHIBIT NO. 1

From the experience and technology developed since 1970 in plugging oil and gas wells for mining through, Consolidation Coal Northern West Virginia Operations will utilize the following method to plug all future wells.

SOLID PLUG METHOD

(a) If active well: clean out to total depth and plug back according to state regulations to minimum of 200 feet below lowest minable coal seam



- (b) If abandoned well: clean out to at least 200 feet below lowest minable coal seam.
- (c) Circulate through tubing or drill steel an expanding Class A cement plug from a minimum of 200 feet below lowest minable coal seam to a point 100 feet above minable coal.

RECEIVED
Office of Oil and Gas

FEB 2 5 2022

... CRPNI.... Matrict. "etgal County. W. Va. By Johns Cas Co. Dievation idead up Jan. 30, 1924. Brilling commonsed Feb. 6, 1924; completed March 22, 1924. second drilling commenced June 27, 1927; completed July 17, 1927. Conductor, 8'; 10" casing, 250'; 84", 1983'; 66", 2174'; liner, 50", 630'. 238,080 on. ft. gas at 1876-18821. 479,520 cm. ft. gas at 2227-2233*.
Well shot Sept. 1, 1927, with 20 qts.; top, 3049*; bettem, 3057*. Record & Bantern Petroleum Co. Hell Record book of Clifton Uil & Gas Co.

	Dop. Bottom.
Hapletown (Serickley) Coal	880 - 885
Pittoburgh Coal (1 bailer water)	985 - 992
Big Punkard Sand	1483 - 1525
First Salt Sand (show gas. 1760*)	1742 - 1762
Second Salt Sand (show gas, 1876-1882)	1840 - 1918
Third Sait Sand	1946 - 2038
Little line	2126 - 2141
Pencil Core	2141 - 2147
Sig Mas	2147 - 2193
Big Injun Sand (gas show, 2216') (gas, 2227-2233') ////	21.93 - 2438
Total dapth	2303
(Reduced hele to 5" at 3044")	• •
Gordon Sand (oil, 3052-3057*)	3044
Total depth	305

RECEIVED Office of Oil and Gas

FEB 2 5 2022

· • • • • • • • • • • • • • • • • • • •	-	31762	
	Letitud •		6
		1	දිග 30,00
			స్ట
			පී
		`	
		Į.	
		ļ	
•			
		ļ	
		Ì	
	·	_	
		9	
		Longitude	
		ď	
		•	
		·	
•			
	1206-		
	12.85s . 1.41w		
	•.]	
		·	_
			ا ا
	7	opo Location	
	7.5' 100	15' Loc	
		(calc.)	·
Company Johns Gas (,		1
			1
Farm 3 W Peterson *	5]
LALM TO MIKANSON			
		L LOCATION PLAT	
15' Quad (sec.)			1
	County	y <u>103</u> Permit <u>70233</u>	Į
7.5' Quad Big Run		TOTAL TOTAL	
	l l		1
_	1		li .
District Grant		03/11/	2022



Select County: (103) Wetzel Enter Permit #: 70233

Reset

Select datatypes: (Check All) Location

Production Stratigraphy

Plugging Sample

Permit-Numbering Series Usage Notes Disclaimer

Contact Information WVGES Main "Pipeline-Plus" New

Table Descriptions

County Code Translations

Report Time: Saturday, March 05, 2022 12:25:10 PM

Get Data

Pay/Show/Water

Owner/Completion

Logs

Btm Hole Loc

WV Geological & Economic Survey:

Well: County = 103 Permit = 70233

Location Information: View Map

COUNTY PERMIT TAX DISTRICT QUAD 75 QUAD 15 LAT DD LON DD API UTME 4710370233 Wetzel 70233 Grant Big Run Littleton 39.500423 -80.526206 540736.2 4372418.5

There is no Bottom Hole Location data for this well

Owner Information:

SURFACE OWNER WELL_NUM CO_NUM LEASE LEASE_NUM MINERAL_OWN OPERATOR_AT_COMPLETION PROP_VD PROP_TRGT_FM TFM_ CMP DT SUFFIX STATUS 4710370233 3/22/1924 Original Loc Completed W B Peterson Johns Gas Co.

Completion Information:

TVD TMD NEW FTG KOD G BEF CMP DT SPUD DT ELEV DATUM FIELD DEEPEST FM DEEPEST FMT INITIAL CLASS FINAL CLASS TYPE RIG CMP MTHD 4710370233 3/22/1924 2/6/1924 Smithfield Gordon Gordon unclassified unclassified Oil and Gas unknown unknown 3057 3057

Pay/Show/Water Information:

API	CMP_DT	ACTIVITY	PRODUCT	SECTION	DEPTH_TOP	FM_TOP	DEPTH_BOT	FM_BOT	G_BEF	G_AFT	O_BEF	O_AFT	WATER_QNTY
4710370233	3/22/1924	Show	Gas	Vertical			1760	1st Salt Sand	0	0			
4710370233	3/22/1924	Pay	Gas	Vertical	1876	2nd Salt Sand	1882	2nd Salt Sand	0	0			
4710370233	3/22/1924	Show	Gas	Vertical			2216	Big Injun (undiff)	0	0			
4710370233	3/22/1924	Pay	Gas	Vertical	2227	Big Injun (undiff)	2233	Big Injun (undiff)	0	0			
4710370233	3/22/1924	Pay	Oil	Vertical	3052	Gordon	3057	Gordon	0	0			

There is no Production Gas data for this well

There is no Production Oil data for this well ** some operators may have reported NGL under Oil

There is no Production NGL data for this well ** some operators may have reported NGL under Oil

There is no Production Water data for this well

Stratigraphy Information:

API	SUFFIX	FM	FM QUALITY	DEPTH TOP	DEPTH QUALITY	THICKNESS	THICKNESS QUALITY	ELEV	DATUM
		Sewickley coal	Well Record	880	Reasonable	5	Reasonable		unknown
4710370233	Original Loc	Pittsburgh coal	Well Record	985	Reasonable	7	Reasonable		unknown
		Mahonig Ss/Big Dunk	Well Record	1483	Reasonable	42	Reasonable		unknown
4710370233	Original Loc	1st Salt Sand	Well Record	1742	Reasonable	20	Reasonable		unknown
4710370233	Original Loc	2nd Salt Sand	Well Record	1840	Reasonable	78	Reasonable		unknown
4710370233	Original Loc	3rd Salt Sand	Well Record	1946	Reasonable	92	Reasonable		unknown
4710370233	Original Loc	Little Lime	Well Record	2126	Reasonable	15	Reasonable		unknown
4710370233	Original Loc	Pencil Cave	Well Record	2141	Reasonable	6	Reasonable		unknown
4710370233	Original Loc	Big Lime	Well Record	2147	Reasonable	46	Reasonable		unknown
4710370233	Original Loc	Big Injun (undiff)	Well Record	2193	Reasonable	245	Reasonable		unknown
4710370233			Well Record	3044	Reasonable	0	Reasonable		unknown

There is no Wireline (E-Log) data for this well

co 00 00



West Virginia Geological & Economic Survey

Pipeline-Plus

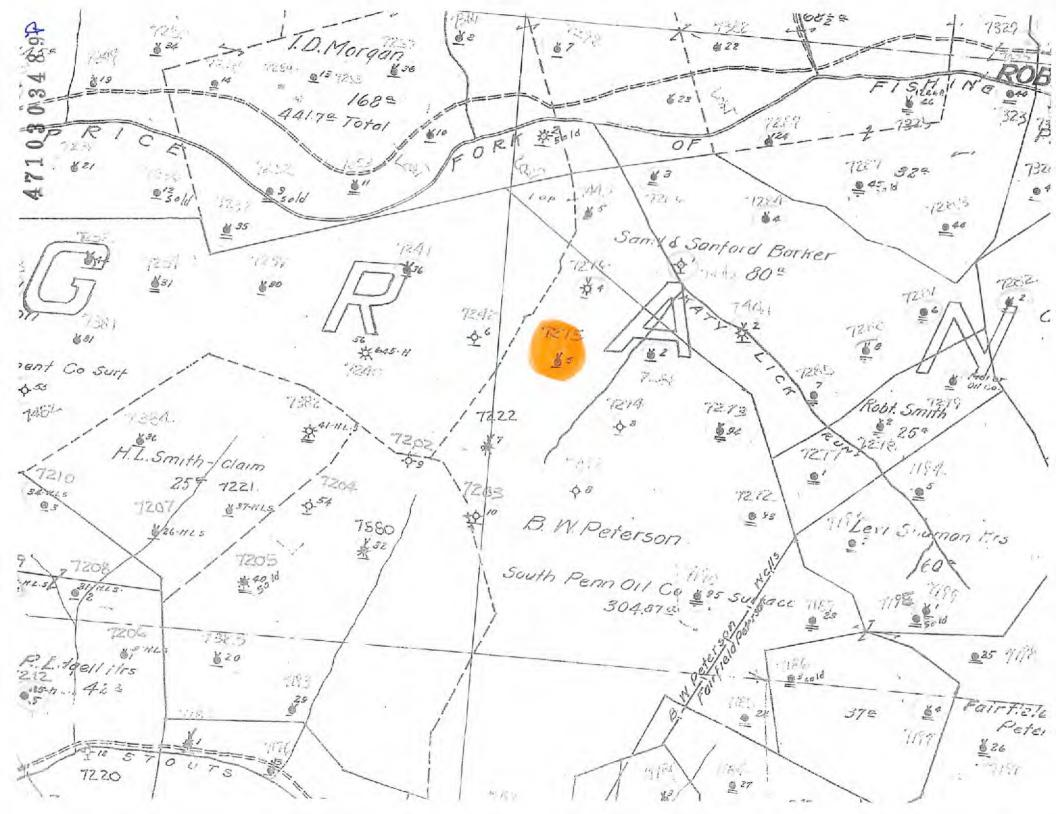
About = Interactive Mapping = Oil&Gas Well Header Data Search = "Pipeline" = File Repositories = Scanned Records Search = Slabbed Core Photos

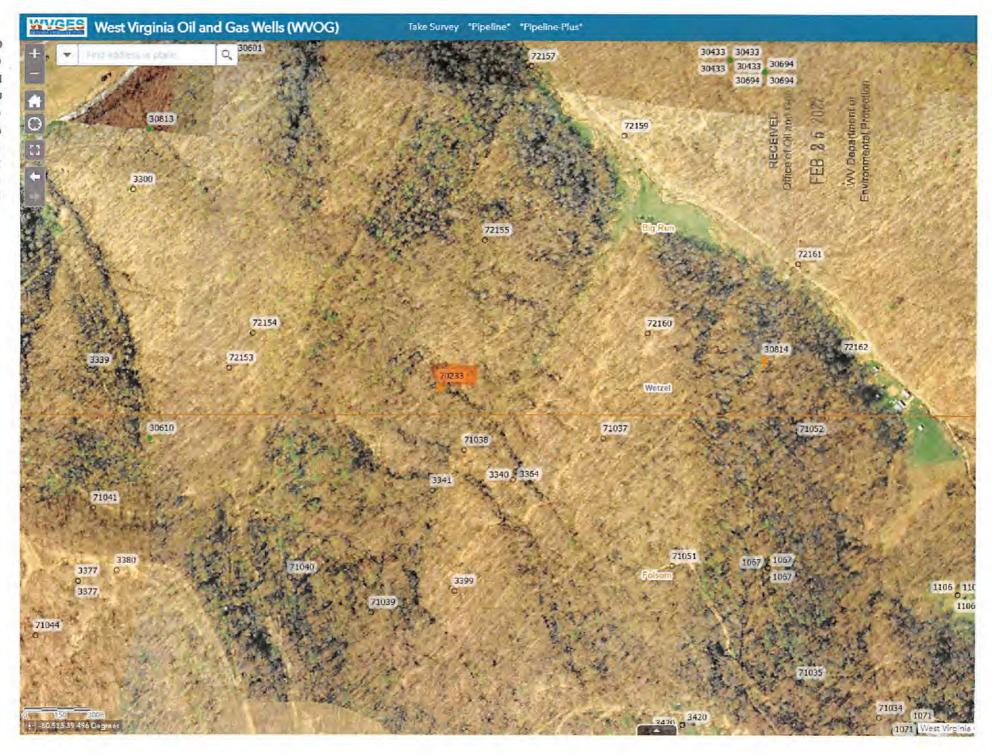
API#: 4710370233		Well Type:	*	
County:	*	Total Vertical Depth TVD(ft) >=		
7.5 Minute Quad:	~	Completion Year =		
Type of Log:	~	Operator at Completion (contains):	minimum 3 characters if searching	
Log Bottom (ft) >=		Last Producing Operator (contains):	minimum 3 characters if searching	
has Scanned Log(s):		Surface Owner (contains):	minimum 3 characters if searching	
has Digitized Log(s):		Field Name (contains):	minimum 3 characters if searching	
has Sample Desc Scan:		Company Number (contains):	minimum 3 characters if searching	
has Slabbed Core Photo(s):		Mineral Owner (contains):		
Horizontal/Deviated Well:				
Results/Page: 100 ✔		Please enter or select criteria to perform database search. The application uses		
Order By: API	~	an "and" operator between search fields. So required field criteria is not met. Error mess		
Search Reset		The state of the s	To the state of th	

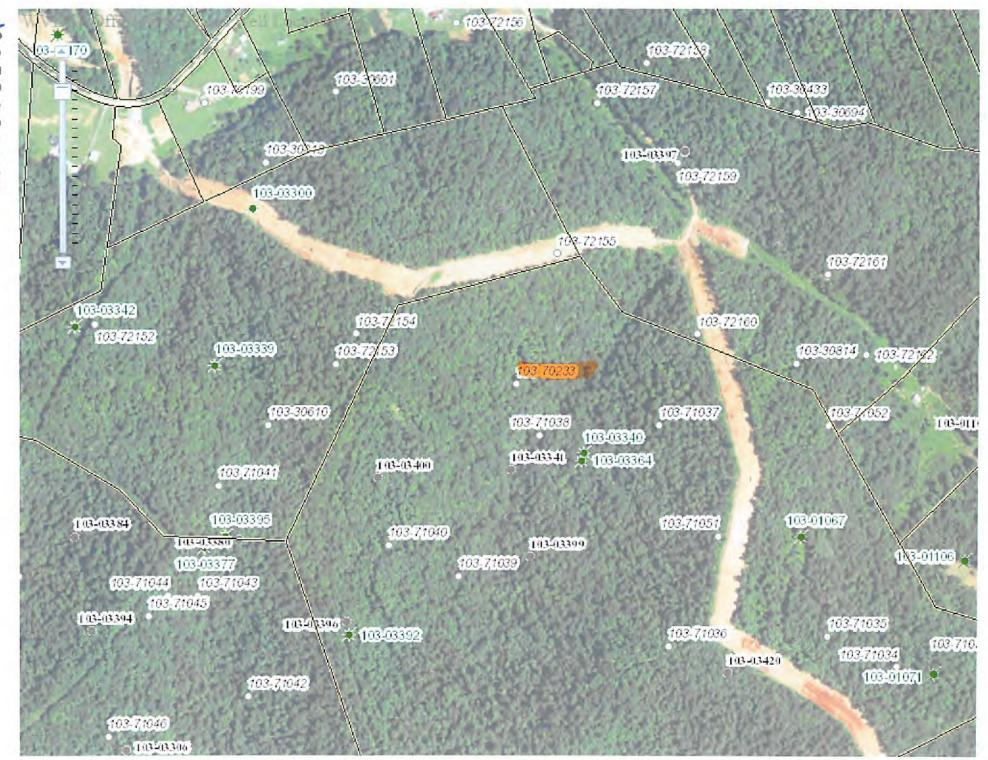
RECEIVED Office of Oil and Gas WV Department of Environmental Protection FEB 2 5 2022

1 Records Found, showing page 1 of 1 at 100 records per page

Operator at Producing Owner Well Comp Mineral Unit/Lease Lease TVD MI 7.5 Tax Logs Log Suffix Comp Well Pipeline Map ELog DLog Scans County DD Long DD Lat UTME UTMN Status Completion Operator Year Type Owner Name Scans Weizel -80.526206 39.500423 540736.2 4372418.5 Big Run Grant Original Location Completed 1924 Oil and Gas Johns Gas Co. W B Peterson 3057







70233

WW-4A Revised 6-07

4) Surface Owner(s) to be served:

1) Date:	Date: FEBRUARY 15, 2022				
2) Operator's We	ll Number				
-, operators its	7275				

STATE OF WEST VIRGINIA DEPARTMENT OF ENVIRONMENTAL PROTECTION, OFFICE OF OIL AND GAS NOTICE OF APPLICATION TO PLUG AND ABANDON A WELL

5) (a) Coal Operator

3) API Well No.: 47 -

(a) Name	OGNOTIVE CONCOL	RESOURCES COMPAN	NY Name	WEST VIRGINIA LAND RESOUR	RCES INC.
Address	P.O. BOX 1023		Address	1 BRIDGE STREET	
	HAVANA, FL 3233	3		MONONGAH, WV 26554	
(b) Name			(b) Coal Ov	vner(s) with Declaration	
Address			Name	**************************************	
			Address	·	
			-		
(c) Name			Name	-	
Address			Address		
			_		
6) Inspector	BRYAN HARRIS		(c) Coal Les	ssee with Declaration	
Address	P.O. BOX 157		Name		
	VOLGA, WV 26238		Address		
Telephone	(304) 553-6087				
The reason y However, yo Take notice	ou are not required to take that under Chapter 22-6	nents is that you have rig any action at all.	this regarding the applications the undersigned well	cation which are summarized in the operator proposes to file or has filed	this Notice and Application and
The reason y However, yo Take notice accompanyi Protection, y the Applicat	you received these document are not required to take that under Chapter 22-6 ng documents for a permit vith respect to the well at ion, and the plat have b	nents is that you have rig any action at all. of the West Virginia Cod it to plug and abandon a v t the location described on	this regarding the applications, the undersigned well with the Chief of the the attached Application or certified mail or de		this Notice and Application and the Department of Environmenta in WW-6. Copies of this Notice
The reason y However, yo Take notice accompanyi Protection, y the Applicat	you received these document are not required to take that under Chapter 22-6 ng documents for a permit vith respect to the well at ion, and the plat have b	ments is that you have rig any action at all. of the West Virginia Cod it to plug and abandon a v t the location described on seen mailed by registered	this regarding the applications, the undersigned well with the Chief of the the attached Application or certified mail or de	operator proposes to file or has filed to Office of Oil and Gas, West Virgir tion and depicted on the attached For	this Notice and Application and the Department of Environmenta in WW-6. Copies of this Notice
The reason y However, yo Take notice accompanyi Protection, y the Applicat	you received these document are not required to take that under Chapter 22-6 ng documents for a permit vith respect to the well at ion, and the plat have b	nents is that you have rig any action at all. of the West Virginia Cod it to plug and abandon a v t the location described or seen mailed by registered are day of mailing or delive	this regarding the applications, the undersigned well with the Chief of the the attached Application or certified mail or de	operator proposes to file or has filed ne Office of Oil and Gas, West Virgir ion and depicted on the attached For livered by hand to the person(s) nar	this Notice and Application and the Department of Environmenta in WW-6. Copies of this Notice
The reason y However, yo Take notice accompanyn Protection, y the Applicat certain circu	you received these docum ou are not required to take that under Chapter 22-6 ng documents for a permit with respect to the well at tion, and the plat have b instances) on or before the	nents is that you have rig any action at all. of the West Virginia Cod it to plug and abandon a v t the location described or seen mailed by registered are day of mailing or delive	this regarding the applications the undersigned well with the Chief of the or certified mail or deepy to the Chief.	operator proposes to file or has filed ne Office of Oil and Gas, West Virgir ion and depicted on the attached For livered by hand to the person(s) nar	this Notice and Application and the Department of Environmenta in WW-6. Copies of this Notice
The reason y However, yo Take notice accompanyii Protection, y the Applicat certain circu	you received these document are not required to take that under Chapter 22-6 and documents for a permit with respect to the well at ion, and the plat have be instances) on or before the SFAL - NOTARY PUBLIC	ments is that you have rig e any action at all. of the West Virginia Cod it to plug and abandon a v t the location described or seen mailed by registered he day of mailing or delive	this regarding the applications the undersigned well with the Chief of the national or determined the Chief. WEST VIRGINIA LAN	operator proposes to file or has filed to Office of Oil and Gas, West Virgir ion and depicted on the attached For livered by hand to the person(s) nar	this Notice and Application and a Department of Environmenta in WW-6. Copies of this Notice
The reason y However, yo Take notice accompanyin Protection, y the Applicat certain circu	you received these document are not required to take that under Chapter 22-6 ing documents for a permit with respect to the well at ion, and the plat have b instances) on or before the season of the control of the co	ments is that you have rig e any action at all. of the West Virginia Cod it to plug and abandon a vi- t the location described or even mailed by registered he day of mailing or deliver Well Operator By:	this regarding the applications the attached Application or certified mail or deery to the Chief. WEST VIRGINIA LANDAVID RODDY	operator proposes to file or has filed to Office of Oil and Gas, West Virgir ion and depicted on the attached For livered by hand to the person(s) nar	this Notice and Application and a Department of Environmenta in WW-6. Copies of this Notice
The reason y However, yo Take notice accompanyin Protection, y the Applicat certain circu	you received these document are not required to take that under Chapter 22-6 ng documents for a permit with respect to the well at ion, and the plat have be instances) on or before the seal. NOTARY PUBLIC E OF WEST VIRIGINIA ICHARD WALTON BROADWAY AVENUE	ments is that you have rige any action at all. of the West Virginia Cod it to plug and abandon a vit the location described on the mailed by registered are day of mailing or deliver Well Operator By: Its:	this regarding the application of the attached Application or certified mail or deepy to the Chief. WEST VIRGINIA LANDAVID RODDY PROJECT ENGINEE	operator proposes to file or has filed one Office of Oil and Gas, West Virgin ion and depicted on the attached For livered by hand to the person(s) man of the person of t	this Notice and Application and a Department of Environmenta in WW-6. Copies of this Notice
The reason y However, yo Take notice accompanyin Protection, y the Applicat certain circu	you received these document are not required to take that under Chapter 22-6 ing documents for a permit with respect to the well at ion, and the plat have b instances) on or before the season of the control of the co	ments is that you have rige any action at all. of the West Virginia Cod it to plug and abandon a vit the location described on the mailed by registered are day of mailing or deliver Well Operator By: Its:	this regarding the application of the attached Application or certified mail or deepy to the Chief. WEST VIRGINIA LANDAVID RODDY PROJECT ENGINEER 1 BRIDGE STREET	operator proposes to file or has filed one Office of Oil and Gas, West Virgin ion and depicted on the attached For livered by hand to the person(s) man of the person of t	this Notice and Application and nia Department of Environmenta m WW-6. Copies of this Notice med above (or by publication in
The reason of However, you Take notice accompanying Protection, with Application certain circuits and the Application of Protection of the Application of the Applica	you received these document are not required to take that under Chapter 22-6 and documents for a permit with respect to the well at ion, and the plat have be instances) on or before the seal NOTARY PUBLIC BE OF WEST VIRGINIA IGHARD WALTON BROADWAY AVENUE TOTALLY W 26330	ments is that you have rige any action at all. of the West Virginia Cod it to plug and abandon a virtue location described on been mailed by registered at day of mailing or delive Well Operator By: Its: Address	this regarding the application of the attached Application or certified mail or deepy to the Chief. WEST VIRGINIA LANDAVID RODDY PROJECT ENGINEE 1 BRIDGE STREET MONONGAH, WV 26	operator proposes to file or has filed one Office of Oil and Gas, West Virgin ion and depicted on the attached For livered by hand to the person(s) man of the person of t	this Notice and Application and Department of Environmenta m WW-6. Copies of this Notice med above (or by publication in
The reason y However, yo Take notice accompanyii Protection, y the Applicat certain circu	you received these document are not required to take that under Chapter 22-6 ng documents for a permit with respect to the well at a comment of the plat have be mistances) on or before the seal NOTARY PUBLIC E OF WEST VIRGINIA IGHARD WALTON BROADWAY AVENUE 10EPORT, WY 26330 1 mg 20, 2022	ments is that you have rige any action at all. of the West Virginia Cod it to plug and abandon a very the location described or seen mailed by registered are day of mailing or delived well Operator By: Its: Address Telephone	well with the Chief of the national determination of the national or determination of the Chief. WEST VIRGINIA LANDAVID RODDY PROJECT ENGINEET MONONGAH, WV 26 (304) 534-4748	operator proposes to file or has filed the Office of Oil and Gas, West Virgin ion and depicted on the attached For livered by hand to the person(s) nat the person of the	this Notice and Application and Department of Environmenta m WW-6. Copies of this Notice med above (or by publication in
The reason y However, yo Take notice accompanyin Protection, y the Applicat certain circu	you received these document are not required to take that under Chapter 22-6 and documents for a permit with respect to the well at ion, and the plat have be instances) on or before the seal NOTARY PUBLIC BE OF WEST VIRGINIA IGHARD WALTON BROADWAY AVENUE TOTALLY W 26330	ments is that you have rige any action at all. of the West Virginia Cod it to plug and abandon a very the location described or seen mailed by registered are day of mailing or delived well Operator By: Its: Address Telephone	this regarding the application of the attached Application or certified mail or deepy to the Chief. WEST VIRGINIA LANDAVID RODDY PROJECT ENGINEE 1 BRIDGE STREET MONONGAH, WV 26	operator proposes to file or has filed one Office of Oil and Gas, West Virginion and depicted on the attached For livered by hand to the person(s) nat ID RESOURCES INC.	this Notice and Application and Department of Environmental WW-6. Copies of this Notice, med above (or by publication in RECEIVED Office of Oil and Gas
The reason y However, yo Take notice accompanyin Protection, y the Applicat certain circu OFFICIAL STATE RI 441 PRI V.Ca	you received these document are not required to take that under Chapter 22-6 and documents for a permit with respect to the well at aion, and the plat have be instances) on or before the seal NOTARY PUBLIC BE OF WEST VIRGINIA ICHARD WALTON BROADWAY AVENUE TO PORT OF THE PORT OF	ments is that you have rige any action at all. of the West Virginia Cod it to plug and abandon a very the location described or seen mailed by registered at day of mailing or deliver well Operator By: Its: Address Telephone his John Market St. Address	well with the Chief of the or certified mail or deery to the Chief. WEST VIRGINIA LANDAVID RODDY PROJECT ENGINEET MONONGAH, WV 26 (304) 534-4748	operator proposes to file or has filed the Office of Oil and Gas, West Virgin ion and depicted on the attached For livered by hand to the person(s) nat the person of the	RECEIVED Office of Oil and Gas FEB 2 5 2022
The reason y However, yo Take notice accompanyii Protection, y the Applicat certain circu OFFICIAL STATE RI 441 BRII AV Gu	you received these document are not required to take that under Chapter 22-6 and documents for a permit with respect to the well at aion, and the plat have be instances) on or before the seal NOTARY PUBLIC BE OF WEST VIRGINIA ICHARD WALTON BROADWAY AVENUE TO PORT OF THE PORT OF	ments is that you have rige any action at all. of the West Virginia Cod it to plug and abandon a very the location described or seen mailed by registered at day of mailing or deliver well Operator By: Its: Address Telephone his John Market St. Address	well with the Chief of the national determination of the national or determination of the Chief. WEST VIRGINIA LANDAVID RODDY PROJECT ENGINEET MONONGAH, WV 26 (304) 534-4748	operator proposes to file or has filed one Office of Oil and Gas, West Virginion and depicted on the attached For livered by hand to the person(s) nat ID RESOURCES INC.	this Notice and Application and Department of Environmental WW-6. Copies of this Notice, med above (or by publication in RECEIVED Office of Oil and Gas

The Office of Oil and Gas processes your personal information, such as name, address and phone number, as a part of our regulatory duties. Your personal information may be disclosed to other State agencies or third parties in the normal course of business or as needed to comply with statutory or regulatory requirements, including Freedom of Information Act requests. Our office will appropriately secure your personal information. If you have any questions about our use of your personal information, please contact DEP's Chief Privacy Officer at depprivacyoffier@wv.gov.

Harrison County Mine

29	CERTIFIED MAIL® RECEIPT Domestic Mail Only
0702 60	For delivery information, visit our website at www.usps.com®. OFFICIAL USE Certified Mail Fee \$ Extra Services & Fees (check box, add fee as appropriate) Return Receipt (hardcopy) Return Receipt (electronic) \$ Fostmark
1000 0910	Certified Mall Rostricted Delivery \$ Here Adult Signature Required \$ Adult Signature Restricted Delivery \$ Postage \$ Total Postage and Fees
7019 0	S Sent To Coaste FUSE St ReSources Street and Apt. No., or PO Box No. City, State, 2/P+4 PARAM, FL 32333 PS Form 3800, April 2015 PSN 7530-02-000-9047 See Reverse for Instructions

U.S. Postal Service

RECEIVED
Office of Oil and Gas

FEB 2 5 2022

API No.	47-103-70233
Farm Name	
Well No.	7275

INSTRUCTIONS TO COAL OPERATORS OWNERS AND LESSEE

The well operator named on the obverse side of WW-4 (B) is about to abandon the well described in the enclosed materials and will commence the work of plugging and abandoning said well on the date the inspector is notified. Which date shall not be less then five days after the day on which this notice and application so mailed is received, or in due course should be received by the Department of Environmental Protection Office of Oil & Gas.

This notice and application is given to you in order that your respective representatives may be present at the plugging and filling of said well. You are further notified that whether you are represented or not the operator will proceed to plug and fill said well in the manner required by Section 24, Article 6, Chapter 22 of the Code and given in detail on obverse side of this application.

NOTE: If you wish this well to be plugged according to 22-6-24(d) then as per Regulation 35CSR4-13.9 you must complete and return to this office on form OB-16 "Request by Coal Operator, Owner, or Lessee for plugging" prior to the issuance of this plugging permit.

1	A	1	٠	T	V	k	1	D
1	rv	- 2	٦.	1	Y	r	4	м

The undersigned coal operator	/ owner	/ lessee	/ of the coal under this well locat	ion
has examined this proposed plugging wo	ork order. The un	dersigned has	no objection to the work proposed to	be
done at this location, provided, the wel	l operator has co	omplied with a	all applicable requirements of the W	est
Virginia Code and the governing regulati	ions.			

Date: 2-18-22

RECEIVED Office of Oil and Gas

FEB 2 5 2022

WW-9 (5/16)

API Number 47 -	103		70233
Operator's Well No.	72	75	

STATE OF WEST VIRGINIA DEPARTMENT OF ENVIRONMENTAL PROTECTION OFFICE OF OIL AND GAS

FLUIDS/ CUTTINGS DISPOSAL & RECLAMATION PLAN	
Operator Name WEST VIRGINIA LAND RESOURCES INC. OP Code	
Watershed (HUC 10) PRICE RUN OF SOUTH FORK FISHING CREEK Quadrangle BIG RUN W.VA	
Do you anticipate using more than 5,000 bbls of water to complete the proposed well work? Yes	No 🗸
If so, please describe anticipated pit waste:	
Will a synthetic liner be used in the pit? Yes No V If so, what ml.?	
Proposed Disposal Method For Treated Pit Wastes:	
Land Application (if selected provide a completed form WW-9-GPP) Underground Injection (UIC Permit Number))
Off Site Disposal (Supply form WW-9 for disposal location) Other (Explain_ Tanks, see attached letter	
Will closed loop system be used? If so, describe: Yes. Gel circulated from tank thru well bore and returned to	tank
Drilling medium anticipated for this well (vertical and horizontal)? Air, freshwater, oil based, etc. Gel or Co	ement
-If oil based, what type? Synthetic, petroleum, etc.	
Additives to be used in drilling medium? Bentonite, Bicarbonate of Soda	
Drill cuttings disposal method? Leave in pir, landfill, removed offsite, etc. Shaker cutting buried on site.	
-If left in pit and plan to solidify what medium will be used? (cement, lime, sawdust) N/A	
-Landfill or offsite name/permit number? N/A	
Permittee shall provide written notice to the Office of Oil and Cas of any load of drill cuttings or associated West Virginia solid waste facility. The notice shall be provided within 24 hours of rejection and the permitte where it was properly disposed.	waste rejected at any ee shall also disclose
I certify that I understand and agree to the terms and conditions of the GENERAL WATER POLL on April 1, 2016, by the Office of Oil and Cas of the West Virginia Department of Environmental Protection provisions of the permit are enforceable by law. Violations of any term or condition of the general permit are or regulation can lead to enforcement action. I certify under penalty of law that I have personally examined and am familiar with the information form and all attachments thereto and that, based on my inquiry of those individuals immediately the information. I believe that the information is true, accurate, and complete. I am aware that there are submitting false information, including the possibility of fine or imprisonment.	on. I understand that the nd/or other applicable law nation submitted on this responsible for o btaining significant penalties for
Company Official Signature	RECEIVED Office of Oil and Gas
Company Official (Typed Name) David Roddy	FFD -
Company Official Title Project Engineer	FEB 2 5 2022
	WV Department of
Subscribed and sworn before me this 15th day of february , 20 22	Environmental Protection
My commission expires My 2022	CHICIAL SEAL - NOTARY PUBLIC STATE OF WEST VIRGINIA KICENSE WALTON 4 O SVAVAY 2002 SPINGEPOHT, WY 26330 My Commission Expires June 20, 2022

Consolidation Coal Company Northern West Virginia Operations 1 Bridge Street Monongah, WV 26554

phone: 304-534-4748

fax: 304-534-4739

e-mail: ronnieharsh@consolenergy.com

web: www.coalsource.com

*Name: RONNIE HARSH *title: Project Engineer

April. 7, 2014

Department of Environmental Protection Office of Oil and Gas 601 57th Street, SE Charleston, WV 25304-2345 Phone: (304) 926-0499 Fax: (304) 926-0452

To Whom It May Concern:

As per the Department of Environmental Protection, Office of Oil and Gas request, Consolidation Coal Company, Northern West Virginia Operations, submits the following procedures utilizing pit waste.

Upon submitting a well work application (without general permit for Oil and Gas Pit Waste Discharge Application), Consolidation Coal Company, Northern West Virginia Operations, will construct no pits, but instead will use mud tanks to contain all drilling muds.

Once the well is completed, that material (minus the cave material) will be trucked to the next well to be plugged or to DEP impoundment facilities number U-78-83, U-104-83, or U-1011-93.

Sincerely,

Ronnie Harsh Project Engineer

RECEIVED
Office of Oil and Gas

FEB 25 2022

Lime 3	Tons/acre or to con	rect to pH 6.0			
Fertilizer type 10-20-	-20 or equivalent				
Fertilizer amount 500		lbs/acre			
Mulch 2		Tons/acre			
		Seed Mixtures			
Temporary		Permanent			
Seed Type	lbs/acre	Seed Type	lbs/acre		
See Attachment	100	See Attachment	160		
ttach: laps(s) of road, location, pit as rovided). If water from the pit , W), and area in acres, of the notocopied section of involved	will be land applied, p land application area.		ing this info have been W, D) of the pit, and dimensions		
laps(s) of road, location, pit at rovided). If water from the pit , W), and area in acres, of the notocopied section of involved	will be land applied, pe land application area.	provide water volume, include dimensions (L, V	ing this info have been W, D) of the pit, and dimensions		
laps(s) of road, location, pit are rovided). If water from the pit , W), and area in acres, of the	will be land applied, pe land application area.	provide water volume, include dimensions (L, V	ing this info have been W, D) of the pit, and dimensions		
aps(s) of road, location, pit at ovided). If water from the pit , W), and area in acres, of the notocopied section of involved	will be land applied, pe land application area.	provide water volume, include dimensions (L, V	ing this info have been W, D) of the pit, and dimensions		
aps(s) of road, location, pit at ovided). If water from the pit , W), and area in acres, of the notocopied section of involved	will be land applied, pe land application area.	provide water volume, include dimensions (L, V	ing this info have been W, D) of the pit, and dimensions		
laps(s) of road, location, pit at rovided). If water from the pit , W), and area in acres, of the notocopied section of involved	will be land applied, pe land application area.	provide water volume, include dimensions (L, V	W, D) of the pit, and dimensions		
aps(s) of road, location, pit at ovided). If water from the pit , W), and area in acres, of the notocopied section of involved	will be land applied, pe land application area.	provide water volume, include dimensions (L, V	RECEIVED Office of Oil and G		
aps(s) of road, location, pit at ovided). If water from the pit , W), and area in acres, of the notocopied section of involved	will be land applied, pe land application area.	provide water volume, include dimensions (L, V	W, D) of the pit, and dimensions		



NOTICE TO CONSUMERS

"Notice: Arbitration/conditation/mediation required by several states. Under the sood laws of several states, withintion, mediation, or conditation is required as a prorequisite to maintaining a legal action based upon the taken of sood, to which this notice is stached, to produce as represented. The consumer field lies a complaint [severa to AR, FL, IN, MS, SC, TX, WA; signed only CA, ID, ND, SC) stong with the required ting lies (where applicable) with the Commissions (FM), or Chief Agricultural Oticor within such time as to permit inspection of the crops, plants, or trees by the designated agency and the seedsman from whom the tested was purchased. A copy of the complaint shall be sent to the safer by cartified or registered might on act otherwise provided by state status."

NOTICE TO BUYER WE WARRANT THAT SEEDS WE SELL WILL CONFORM TO THE LASEL DESCRIPTION REQUIRED UNDER STATE AND FEDERAL LAWS. WITHIN RECOGNIZED TO LERANCES. WE MAKE NO WARRANTIES, EOPRESSED ON IMPLIED, OF MERCHANTABUTY, HTTNESS FOR PURPOSE, ON OTHERWISE, WHICH WOULD EXTEND BEYOND SUCH DESCRIPTIONS, AND IN NAY EVENT OUR LABILITY FOR BREACH OF ANY WARRANTY OR COMPACT WITH RESPECT TO SUCH SEED IS LUMITED TO THE PURCHASE PHICE OF SUCH ISEEDS.

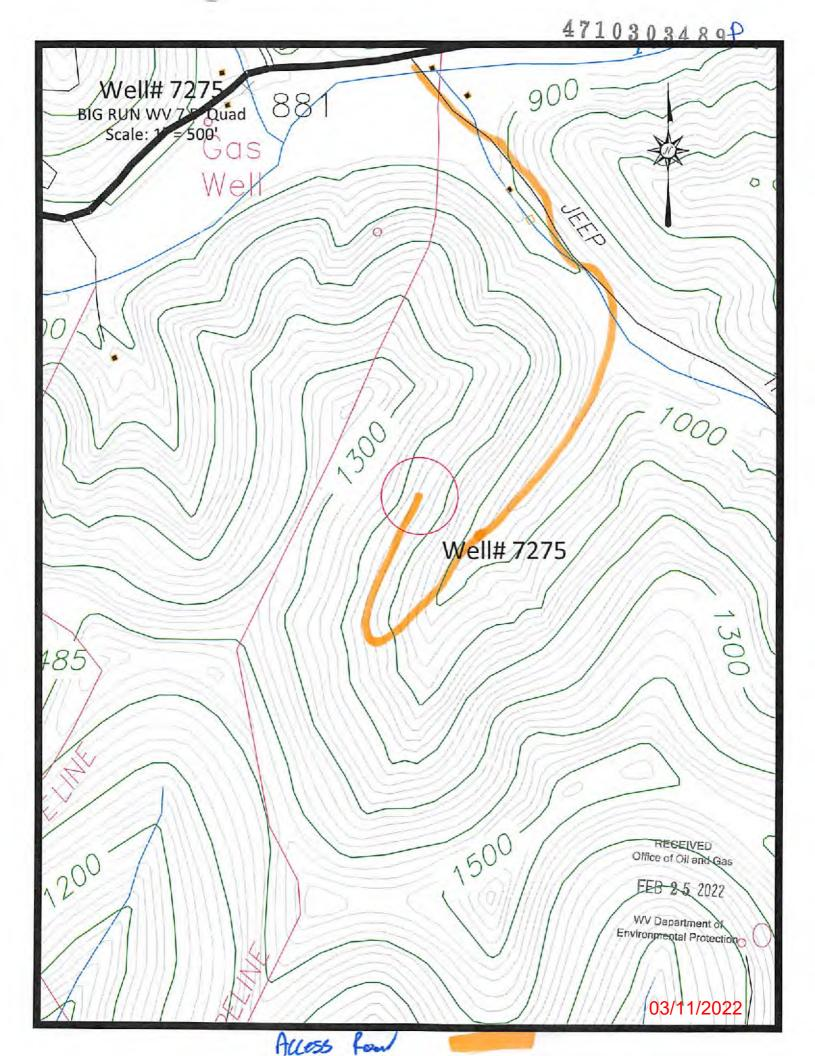
MIXTURE-COASTAL				711085		
LOT NO: 7H1000 CROP: .58	INERT: 1.56 WEED SEED:	.26				
KIND ANNIAL RYEGRASS ORCHARDGRASS ORCHARDGRASS CONTING MATERIAL PERENNIAL RYEGRASS CLOUER CONTING MATERIAL TIMOTHY BIROSFOOT TREFOIL CONTING MATERIAL LADINO CLOVER CONTING MATERIAL	VARIETY HAGNUM POTOMRC LINN NOT STATED CLIMAX NOT STATED SEMINOLE		· 50. 223. 553. 553.	PURE 98 50 80 90 90 90 90 90 90 90 90 90 90 90 90 90	HRRD - 600 - 600 - 600 - 600 - 600 - 7 - 600 - 6	DORM TEST -90 10/16 -90 11/16 -90 11/16 -90 12/16 -90 12/16 -90 11/16 -90 11/16 -90 11/16 -90 11/16 -90 11/16 -90 11/16

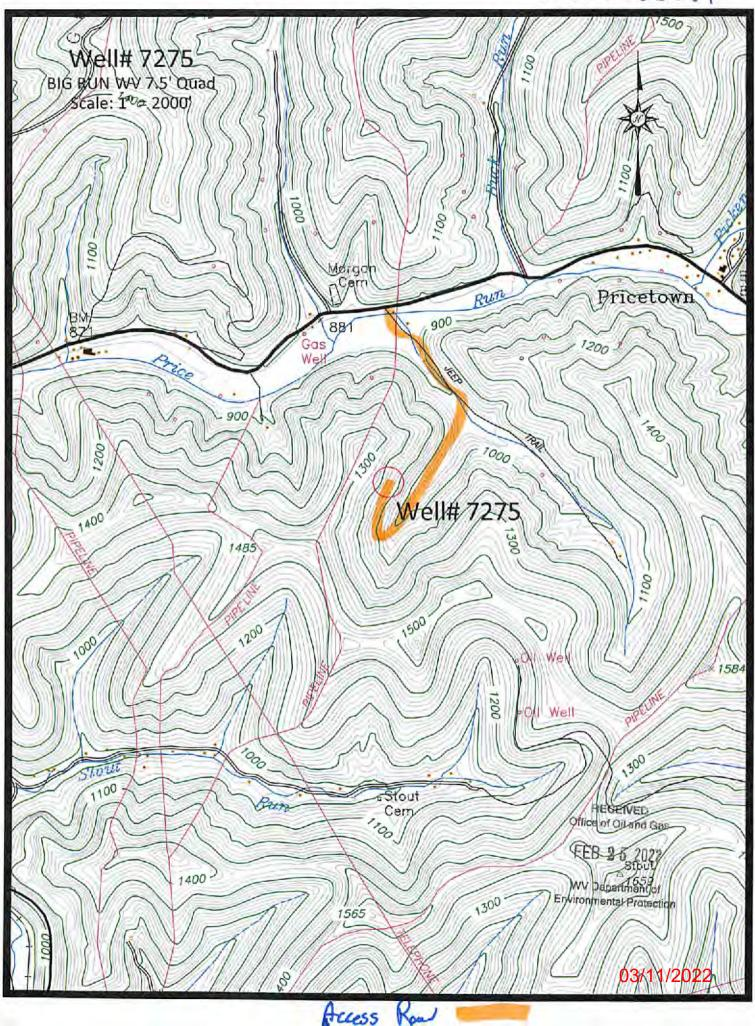
Memo Treatments

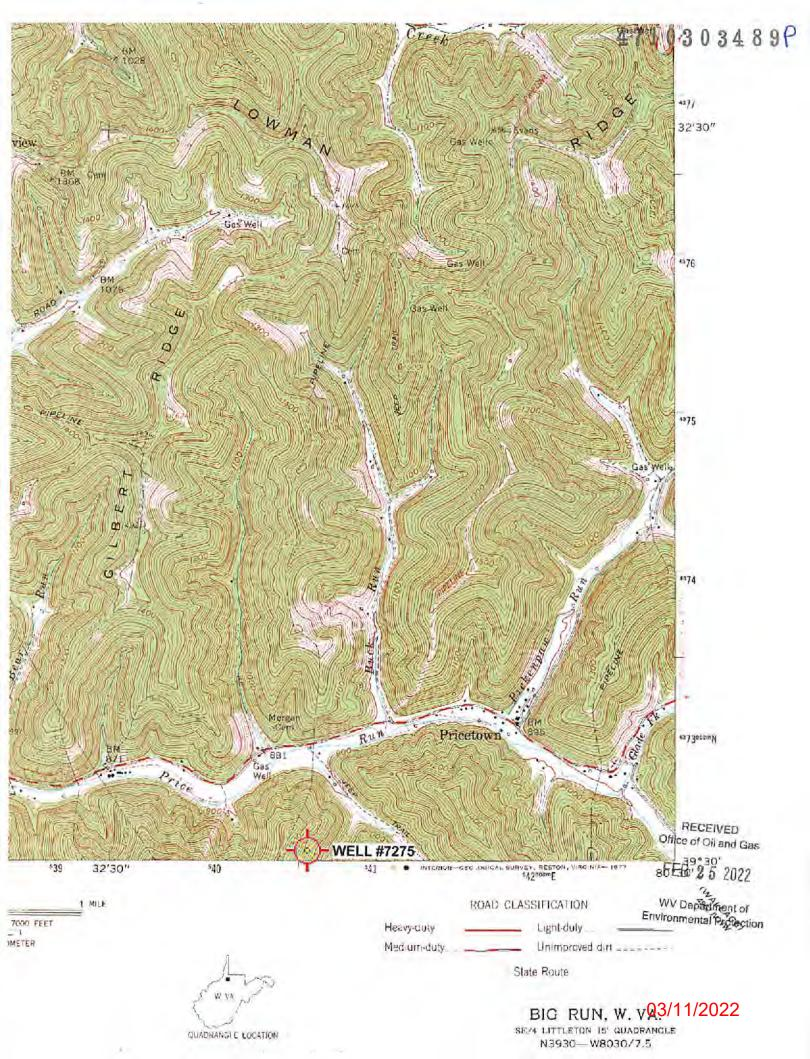
NOXIOUS NEEDS PER LB:

RECEIVED
Office of Oil and Gas

FEB 2 5 2022









West Virginia Department of Environmental Protection Office of Oil and Gas

WELL LOCATION FORM: GPS 47-103-70233 WELL NO.: 7275 API: **B. W. PETERSON** RESPONSIBLE PARTY NAME: WEST VIRGINIA LAND RESOURCES INC. COUNTY: WETZEL DISTRICT: GRANT QUADRANGLE: BIG RUN W.VA SURFACE OWNER: COASTAL FOREST RESOURCES COMPANY ROYALTY OWNER: UTM GPS NORTHING: 4,372,441 m 11711 UTM GPS EASTING: 540,681 m GPS ELEVATION: 357 m The Responsible Party named above has chosen to submit GPS coordinates in lieu of preparing a new well location plat for a plugging permit or assigned API number on the above well. The Office of Oil and Gas will not accept GPS coordinates that do not meet the following requirements: Datum: NAD 1983, Zone: 17 North, Coordinate Units: meters, Altitude: height above mean sea level (MSL) - meters. 2. Accuracy to Datum - 3.05 meters Data Collection Method: Survey grade GPS : Post Processed Differential Real-Time Differential _____ X : Post Processed Differential X FEB 2 5 2022 WV Department of Real-Time Differential Environmental Protection Letter size copy of the topography map showing the well location. I the undersigned, hereby certify this data is correct to the best of my knowledge and belief and shows all the information required by law and the regulations issued and prescribed by the Office of Ol and Gas. Professional Surveyor **FEBRUARY 15, 2022**

Title

Date



Stansberry, Wade A <wade.a.stansberry@wv.gov>

Plugging Vertical Well Work Permit (API: 47-103-01571, 03486 - 03491)

1 message

Stansberry, Wade A <wade.a.stansberry@wv.gov>

Mon, Mar 7, 2022 at 12:59 PM

To: Jay Hores <jayhores@coalsource.com>, David Roddy <davidroddy@coalsource.com>, "Greynolds, Kenneth L" <kenneth.l.greynolds@wv.gov>, Scott Lemley <slemley@wvassessor.com>

I have attached a copy of the newly issued well permit number. This will serve as your copy.

47-103-01571 - I. D. MORGAN 9

47-103-03486 - WEST VIRGINIA LAND RESOURCES / WELL NO. 7242

47-103-03487 - WEST VIRGINIA LAND RESOURCES / WELL NO. 7276

47-103-03488 - WEST VIRGINIA LAND RESOURCES / WELL NO. 7273

47-103-03489 - WEST VIRGINIA LAND RESOURCES / WELL NO. 7275

47-103-03490 - WEST VIRGINIA LAND RESOURCES / WELL NO. 7277

47-103-03491 - WEST VIRGINIA LAND RESOURCES / WELL NO. 7253

If you have any questions, then please contact us here at the Office of Oil and Gas.

Terry, I have the paper copy here at the office with a filled in IR-8.

Thank you,

Wade A. Stansberry

Environmental Resource Specialist 3

West Virginia Department of Environmental Protection

Office of Oil & Gas

601 57th St. SE

Charleston, WV 25304

(304) 926-0499 ext. 41115

(304) 926-0452 fax

Wade.A.Stansberry@wv.gov

8 attachments

47-103-01571 - Copy.pdf

47-103-03486 - Copy.pdf 2847K

47-103-03487 - Copy.pdf 2481K

47-103-03489 - Copy.pdf 1994K

47-103-03488 - Copy.pdf 2823K

47-103-03490 - Copy.pdf

03/11/2022



47-103-03491 - Copy.pdf 2794K

IR-8 Blank.pdf