

west virginia department of environmental protection

Office of Oil and Gas 601 57th Street, S.E. Charleston, WV 25304 (304) 926-0450 fax: (304) 926-0452

Harold D. Ward, Cabinet Secretary www.dep.wv.gov

Thursday, October 20, 2022 PERMIT MODIFICATION APPROVAL Horizontal 6A / New Drill

TUG HILL OPERATING, LLC 380 SOUTHPOINTE BOULEVARD, PLAZA II SUITE 200 CANONSBURG, PA 15317

Re: Permit Modification Approval for ELMER N-17HU

47-103-03505-00-00

Extend Lateral, Horizontal Leg Length to 10477.58', Total Measured Depth to 23000' Updated Lease Chain

TUG HILL OPERATING, LLC

The Office of Oil and Gas has reviewed the attached permit modification for the above referenced permit. The attached modification has been approved and well work may begin. Please be reminded that the oil and gas inspector is to be notified twenty-four (24) hours before permitted well work is commenced.

If there are any questions, please feel free to contact me at (304) 926-0450.

Operator's Well Number: ELMER N-17HU

Farm Name: ELNORA TUTTLE

James A

U.S. WELL NUMBER: 47-103-03505-00-00

Horizontal 6A New Drill Date Modification Issued: 10/20/2022

Promoting a healthy environment.



west virainia department of environmental protection

Oil and Gas Conservation Commission 601 57th Street SE, Charleston, WV 25304 304-414-1239

Randall M. Albert, Chairman dep.wv.gov

October 12, 2022

Department of Environmental Protection Office of Oil and Gas Charleston, WV 25304

RE: Application for Deep Well Permit – API #47-103-03505

COMPANY: Tug Hill Operating, LLC

FARM: Elnora Tuttle Elmer N-17HU Modification

COUNTY: Wetzel DISTRICT: Proctor QUAD: Wileyville

The deep well review of the application for the above company is <u>Approved to drill to Trenton for Point Pleasant completion</u>. Pooling Docket 308-312

The applicant has complied with the provision of Chapter 22C-9, of the Code of West Virginia, nineteen hundred and thirty-one (1931), as amended, Oil and Gas Conservation Commission as follows:

- 1. Comments to Notice of Deviation filed? Yes, but withdrawn.
- 2. Provided a certified copy of duly acknowledged and recorded consent and easement form from all surface owners? Yes
- 3. Provided a tabulation of all deep wells within one mile of the proposed location, including the API number of all deep wells: **yes
- 4. Provided a plat showing that the productive interval of the well meets the requirements of the Rules of the Commission W. Va. C.S.R. § 39-1-4.2.

Sincerely,

Susan Rose Administrator

^{**}Elmer N-18HU 47-103-03467; Elmer N-15HU 47-103-03503; Elmer N-16HU 47-103-03504; Elmer N-14HU 47-103-03502; Burch Ridge S-6HU 47-051-02193; Burch Ridge S-7HU 47-051-02194; McMasters S-16HU 47-051-02337; McMasters S-17HU 47-051-02338; McMasters S-18HU 47-051-02339; McMasters S-19HU 47-051-02340; Hillrock S-12HU 47-051-02272; Hillrock S-13HU 47-051-02273; Hillrock S-14HU 47-051-02262; Hillrock S-15HU 47-051-02263; Simms U-5H 47-051-0731

MODIFICATION

| API NO. 47-103 | _ 03505 |
|----------------|-----------------------|
| OPERATOR W | /ELL NO. Elmer N-17HU |
| Well Pad Nar | me: Elmer |

STATE OF WEST VIRGINIA DEPARTMENT OF ENVIRONMENTAL PROTECTION, OFFICE OF OIL AND GAS WELL WORK PERMIT APPLICATION

| 1) Well Operator: Tug Hill Operator | erating, LLC | 494510851 | Wetzel | Proctor | Wileyville 7.5' |
|--|----------------------|--|--------------------|------------------|---------------------------|
| | | Operator ID | County | District | Quadrangle |
| 2) Operator's Well Number: Eln | ner N-17HU | Well F | ad Name: Elm | ner | |
| 3) Farm Name/Surface Owner: | Elnora Tuttle | Public R | oad Access: P | roctor Creek | Road |
| 4) Elevation, current ground: | 1,310' | Elevation, propose | d post-constru | ction: 1,276 | .50' |
| 5) Well Type (a) Gas X Other | Oil _ | Ur | derground Sto | rage | |
| (b)If Gas Sha | llow | Deep | X | | (h# |
| Hor | izontal X | | | | \$25000 |
| 6) Existing Pad: Yes or No No | | | | | 42300 |
| 7) Proposed Target Formation(s) | | or if not it is a first or it is the relation than it is | | | |
| Point Pleasant is the target formation | on at a depth of 11, | ,697' - 11,816', thickne | ess of 119' and an | ticipated pressu | re of approx. 7,500 psi. |
| 8) Proposed Total Vertical Depth | n: 11,966' | | | | |
| 9) Formation at Total Vertical D | epth: Trenton | 17 | | | ECEIVED of Oil and Gas |
| 10) Proposed Total Measured De | epth: 23,000' | | | | 1 9 2022 |
| 11) Proposed Horizontal Leg Le | ngth: 10,447. | 58' | | WVF | enartment of |
| 12) Approximate Fresh Water St | rata Depths: | 70; 1,009' | | Environn | nental Protection |
| 13) Method to Determine Fresh | Water Depths: | Based on the depth | of Pittsburgh Coa | al seam, per W | VGES mapping contours |
| 14) Approximate Saltwater Dept | hs: 1,645' | | | | |
| 15) Approximate Coal Seam Dep | pths: Sewickle | ey Coal - 909' and | l Pittsburgh C | oal - 1,003' | |
| 16) Approximate Depth to Possi | ble Void (coal 1 | mine, karst, other) | None anticip | oated | |
| 17) Does Proposed well location directly overlying or adjacent to | | | 1 | No X | |
| (a) If Yes, provide Mine Info: | Name: | | | | |
| W. C. | Depth: | | | | |
| | Seam: | | | | |
| | Owner: | | | | |

| PIN | 0.47- | 103 | _ 03505 |
|-----|-------|-----|---------|
| | | | |

OPERATOR WELL NO. Elmer N-17HU

Well Pad Name: Elmer

18)

CASING AND TUBING PROGRAM

| TYPE | Size (in) | New or Used | Grade | Weight per ft. (lb/ft) | FOOTAGE: For Drilling (ft) | INTERVALS: Left in Well (ft) | CEMENT: Fill-up (Cu. Ft.)/CTS |
|------------------|--------------|-------------------|--------|------------------------|-------------------------------|------------------------------------|-------------------------------------|
| Conductor | 30" | NEW | BW | BW | 120' | 120' | 259ft^3(CTS) |
| Fresh Water/Coal | 20" | NEW | J55 | 106.5# | 1,125' | 1,125' | 1,802ft^3(CTS) |
| Intermediate 1 | 13 3/8" | NEW | J55 | 54.5# | 2,950' | 2,950' | 2,079ft^3(CTS) |
| Intermediate 2 | 9 5/8" | NEW | HPP110 | 47# | 10,863' | 10,863' | 3,548ft^3(CTS) |
| Production | 5 1/2" | NEW | P110 | 23# | 23,000' | 23,000' | 5,453ft^3(CTS) |
| Tubing | 2 7/8" | NEW | P110 | 6.5# | | 11,419' | |
| Liners | | | | | | | |

Hummed L Shaymolch 7-28-22

| ТУРЕ | Size (in) | Wellbore Diameter (in) | Wall Thickness (in) | Burst Pressure (psi) | Anticipated Max. Internal Pressure (psi) | Cement Type | Cement Yield (cu. ft./k) |
|--------------|-----------|---------------------------|---------------------------|----------------------|--|----------------|--------------------------|
| Conductor | 30" | 36" | 1.0 | 2,333 | 1,866 | CLASS A | 1.2 |
| Fresh Water | 20" | 26" | .5 | 2,410 | 1,928 | SEE #24 | 1.2 |
| Coal | 13 3/8" | 17 1/2" | .38 | 2,740 | 2,192 | SEE #24 | 1.2 |
| Intermediate | 9 5/8" | 12 1/4" | .472 | 10,730 | 6,968 | SEE #24 | 1.33 |
| Production | 5 1/2" | 8 1/2" | .415 | 16,510 | 13,208 | SEE #24 | 1.17/1.19 |
| Tubing | 2 7/8" | | | 14,530 | 11,624 | | |
| Liners | | | | | | | |

| | | <u>PACKERS</u> | RECEIVED GOS |
|-------------|-----|----------------|------------------------|
| Kind: | N/A | | AUG 1 Statement of the |
| Sizes: | N/A | | Ewkouwern |
| Depths Set: | N/A | | |

| WW-6B | |
|---------|--|
| (10/14) | |

API NO. 47-_103 - 03505

OPERATOR WELL NO. Elmer N-17HU

Well Pad Name: Elmer

| 19 | Describe | proposed | well | work. | inclu | ıding | the | drilling | and | plugging | back | of any | pilot ho | ole: |
|-----|----------|----------|---|---|-------|-------|------|----------|-----|-------------|------|--------|----------|------|
| エノリ | DOSCITOC | proposed | * * • • • • • • • • • • • • • • • • • • | * | **** | | CLIC | ~~ | , | P********** | | 0 | F | |

Drill through the Point Pleasant and TD Pilot Hole 150' into the Trenton. Log vertical section and run a solid cement plug back to proposed KOP(10,919'). Drill curve and lateral per proposed well plan, run and cement production casing. Perform CBL from 60 deg to surface, make cleanout run, and stimulate.

20) Describe fracturing/stimulating methods in detail, including anticipated max pressure and max rate:

Well to be completed with approximately 26,200,000 lb. proppant and 470,000 bbl of water. Max rate = 80bpm; max psi = 9,000#.

- 21) Total Area to be disturbed, including roads, stockpile area, pits, etc., (acres): 26.11 acres
- 22) Area to be disturbed for well pad only, less access road (acres): 7.63 acres
- 23) Describe centralizer placement for each casing string:

Will run 3 centralizers on surface casing at equal distance. Intermediate strings will have 1 centralizer every other joint. Production casing will have one centralizer every other joint in lateral, one centralizer every joint through curve, one centralizer every other joint to surface.

24) Describe all cement additives associated with each cement type:

Sfc - Premium NE-1 + 2% CaCl; Int1 - Premium NE-1 + 1.5% CaCL + Flake; Int2 - Lead: Premium NE-1 + 5% BA-90 + .85% R-3 + 3% KCl + .75 gals/100sk FP-13L + 1% MPA-170 Tail: Premium NE-1 + .1% R-3 + 5% KCl + 1% CD-32 + .4% FL-52 + .2% ASA-301 + .6% Sodium Metasilicate; Kick Plug - Class H Cement + 1% CD-32 + .7% Sodium Metasilicate + .1% R-3 + .75 gal/100sk FP-13L; Prod - Lead: 50:50 (Poz:Class H) + .3% R-3 + .3% MPA-250 + .75 gal/100sk FP-13L Tail: 25:75 (Poz:Class H) + .3% R-3 + .3% MPA-250 + .375 gal/100sk FP-13L

25) Proposed borehole conditioning procedures:

Will circulate a minimum of 3 hours at TD, short trip to curve, circulate bottoms up, check for flow, POOH

*Note: Attach additional sheets as needed.



30" Csg @ 120' TVD

20° Csg @ 1,125° MD /

> 13 3/8" Csg @ 2,950' MD / 2,950' TVD

1,125' TVD

9 5/8" Csg @ 10,863' MD / 10,547' TVD

KOP ⊕ 10,919' ft MD

WELL NAME: Elmer N-17HU STATE: COUNTY: Wetzel DISTRICT: Proctor 1,277' DF Elev: GL Elev: 1,277 23,000 39.69387189 TH Latitude: TH Longitude: -80.73754862 39.71887 BH Latitude: BH Longitude: -80.749933

| Formation | Depth TVD |
|---------------------|-----------|
| Deepest Fresh Water | 1,009 |
| Sewickley Coal | 909' |
| Pittsburgh Coal | 1,003 |
| Big Lime | 2,190' |
| Berea | 2,832 |
| Tully | 6,744 |
| Marcellus | 6,825 |
| Onondaga | 6,875' |
| Salina | 7,459' |
| Lockport | 8,611' |
| Utica | 11,453' |
| Point Pleasant | 11,697' |
| Landing Depth | 11,747' |
| Trenton | 11,816 |
| Pilot Hole TD | 11,966 |

| CASING SUMMARY | | | | | | | | | | |
|----------------|----------------|---------------|------------|-------------|----------------|--------|---------------|--|--|--|
| Туре | Hole Size (in) | Csg Size (in) | Depth (MD) | Depth (TVD) | Weight (lb/ft) | Grade | Top of Cement | | | |
| Conductor | 36 | 30 | 120' | 120' | BW | BW | Surface | | | |
| Surface | 26 | 20 | 1,125" | 1,125' | 106,5 | J55 | Surface | | | |
| Intermediate 1 | 17 1/2 | 13 3/8 | 2,950" | 2,950' | 54.5 | 155 | Surface | | | |
| Intermediate 2 | 12 1/4 | 9 5/8 | 10,863' | 10,547' | 47 | HPP110 | Surface | | | |
| Production | 8 1/2 | 5 1/2 | 23,000' | 11,565' | 23 | HCP110 | Surface | | | |

| | CEMENT SUMN | MARY | | DRILLING DETAILS | | |
|----------------|-------------|-------|---------------|------------------|---|--|
| Туре | Sacks | Class | Density (ppg) | Fluid Type | Centralizer Notes | |
| Conductor | 338 | А | 15.6 | Air | None | |
| Surface | 1,943 | А | 15.6 | Air | 3 Centralizers at equal distance | |
| Intermediate 1 | 2,253 | А | 15.6 | Air | 1 Centralizer every other joint | |
| Intermediate 2 | 3,226 | A | 14.5 | Air | 1 Centralizer every other joint | |
| Production | 5,569 | A | 16.5 | Air / SOBM | 1 every other joint in lateral; 1 per joint in curve; 1 every other join to surface | |

Pilot Hole

PH TD @ 11,966' Landing Point @ 12,554' MD / 11,747' TVD

Lateral TD @

23,000' ft MD 11,565 ft TVD

PH TVD = 150' below Trenton Top



Tug Hill Operating, LLC Casing and Cement Program

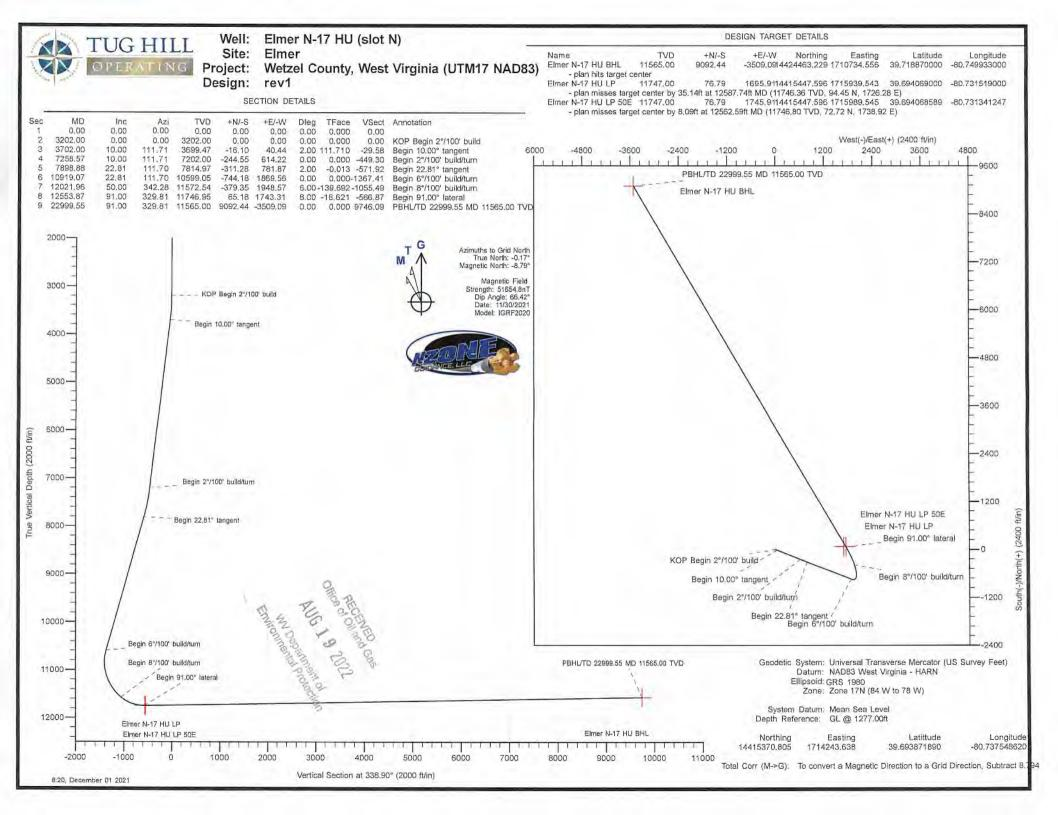
Elmer N-17HU

Casing

| | String | Grade | Bit Size | Depth (Measured) | Cement Fill Up |
|----------------|---------|--------|----------|------------------|----------------|
| Conductor | 30" | BW | 36" | 120' | CTS |
| Surface | 20" | J55 | 26" | 1,125' | CTS |
| Intermediate 1 | 13 3/8" | J55 | 17 1/2" | 2,950' | CTS |
| Intermediate 2 | 9 5/8" | HPP110 | 12 1/4" | 10,863' | CTS |
| Production | 5 1/2" | HCP110 | 8 1/2" | 23,000' | CTS |

Cement

| Conductor: | Premium NE-1 + 2% bwoc CaC12 + 46.5% Fresh Water – Conductor Cement mixed at 15.6 ppg, Y=1.2 |
|-----------------|---|
| Surface: | Premium NE-1 + 2% bwoc CaC12 + 46.5% Fresh Water – Surface Cement mixed at 15.6 ppg, Y=1.2 |
| Intermediate 1: | Premium NE-1 + 1% bwoc CaC12 + 46.5% Fresh Water – Intermediate Cement mixed at 15.6 ppg, Y=1.2 |
| Intermediate 2: | Premium NE-1 + 1% bwoc CaC12 + 46.5% Fresh Water – Intermediate Cement mixed at 14.5 ppg, Y=1.35 |
| Kick Off Plug: | Class H Cement + 1% CD-32 + .7% Sodium Metasilicate + .1% R-3 + .75 gal/100sk FP-13L - KOP Plug |
| Production: | 50:50 Poz: Premium NE-1 + .1% bwoc ASA-301 + 60lb/sk ASCA-1 + .35% bwoc BA-10A + .25% bwoc MPA-170, 44 lb sack + .5% bwoc R-3 + .75 gals/100sk FP-13L — Production Cement mixed at 16.5 ppg, Y = 1.03 |





Database:

DB_Dec2220_v16

Company: Project:

Tug Hill Operating LLC Wetzel County, West Virginia (UTM17 NAD83)

Site:

rev1

Well:

Elmer N-17 HU (slot N)

Wellbore:

Design:

Original Hole

Local Co-ordinate Reference:

TVD Reference: MD Reference:

North Reference:

Survey Calculation Method:

Well Elmer N-17 HU (slot N)

GL @ 1277.00ft GL @ 1277.00ft

Grid

Minimum Curvature

Project

Wetzel County, West Virginia (UTM17 NAD83)

Map System: Geo Datum:

Universal Transverse Mercator (US Survey Feet)

NAD83 West Virginia - HARN

Map Zone:

Zone 17N (84 W to 78 W)

System Datum:

Mean Sea Level

Site Elmer

Site Position:

Well Position

Wellbore

From:

Well

Lat/Long

Northing: Easting:

14,415,313,835 usft 1,714,207.744 usft

Latitude:

Longitude:

39.693715720

Position Uncertainty:

0.00 ft

Slot Radius:

Northing:

Easting:

Wellhead Elevation:

11/30/2021

13-3/16 "

-80.737676810

Elmer N-17 HU (slot N)

14,415,370.805 usft

1,714,243.637 usft

-8.626

Latitude:

Ground Level:

Longitude:

39.693871890 -80.737548620

1,277.00 ft

51,654.83050072

Position Uncertainty Grid Convergence:

Original Hole

+N/-S

+E/-W

rev1

Magnetics

Model Name Sample Date

IGRF2020

0.00 ft

0.00 ft

0.00 ft

Declination (°)

Dip Angle

ft

Field Strength (°) (nT)

66.424

Design

Audit Notes:

Version:

Phase:

PLAN

Tie On Depth:

0.00

Vertical Section:

Depth From (TVD) (ft)

2.00

+N/-S (ft) 0.00

+E/-W (ft) 0.00

Direction (°) 338.90

Plan Survey Tool Program

Date

Depth From (ft)

0.00

Depth To (ft)

Survey (Wellbore)

22,999.55 rev1 (Original Hole)

Tool Name

Remarks

12/1/2021 8:22:21AM

Page 1

COMPASO \$200 1/220292



Database:

Company:

DB_Dec2220_v16
Tug Hill Operating LLC

Project:

Wetzel County, West Virginia (UTM17 NAD83)

Site:

Well:

Elmer N-17 HU (slot N)

Original Hole Wellbore:

Design: rev1 Local Co-ordinate Reference:

TVD Reference:

MD Reference: North Reference:

Survey Calculation Method:

Well Elmer N-17 HU (slot N)

GL @ 1277.00ft

GL @ 1277.00ft

Grid

| Measured Depth (ft) | Inclination (°) | Azimuth | Vertical Depth (ft) | +N/-S (ft) | +E/-W (ft) | Dogleg Rate (°/100ft) | Build Rate (°/100ft) | Turn Rate (°/100ft) | TFO (°) | Target |
|---------------------|--------------------|---------|---------------------------|---------------|---------------|-----------------------------|----------------------------|---------------------------|------------|------------------|
| 0.00 | 0.00 | 0.00 | 0.00 | 0.00 | 0.00 | 0.00 | 0.00 | 0.00 | 0.000 | |
| 3,202.00 | 0.00 | 0.00 | 3,202.00 | 0.00 | 0.00 | 0.00 | 0.00 | 0.00 | 0.000 | |
| 3,702.00 | 10.00 | 111.71 | 3,699.47 | -16.10 | 40.44 | 2.00 | 2.00 | 0.00 | 111.710 | |
| 7,258.57 | 10.00 | 111.71 | 7,202.00 | -244.55 | 614.22 | 0.00 | 0.00 | 0.00 | 0.000 | |
| 7,898.88 | 22.81 | 111.70 | 7,814.97 | -311.28 | 781.87 | 2.00 | 2.00 | 0.00 | -0.013 | |
| 10,919.08 | 22.81 | 111.70 | 10,599.05 | -744.18 | 1,869.56 | 0.00 | 0.00 | 0.00 | 0.000 | |
| 12,021.96 | 50.00 | 342.28 | 11,572.54 | -379.35 | 1,948.57 | 6.00 | 2.47 | -11.73 | -139.692 | |
| 12,553.87 | 91.00 | 329.81 | 11,746.95 | 65.18 | 1,743.31 | 8.00 | 7.71 | -2.34 | -18.621 | |
| 22,999,55 | 91.00 | 329.81 | 11,565,00 | 9,092.44 | -3,509.09 | 0.00 | 0.00 | 0.00 | 0.000 | Elmer N-17 HU BH |



Database:

DB_Dec2220_v16

Company: Project: Tug Hill Operating LLC Wetzel County, West Virginia (UTM17 NAD83)

Site:

Elme

Well:

Elmer N-17 HU (slot N)

Wellbore:

Original Hole

Design:

rev1

O

Local Co-ordinate Reference:

TVD Reference:

North Reference:

Survey Calculation Method:

Well Elmer N-17 HU (slot N)

GL @ 1277.00ft GL @ 1277.00ft

Grid

| Measured Depth (ft) | Inclination (°) | Azimuth | Vertical Depth (ft) | +N/-S (ft) | +E/-W (ft) | Map Northing (usft) | Map Easting (usft) | Latitude | Longitude |
|---------------------------|-----------------|---------|---------------------------|---------------|---------------|----------------------------------|--------------------------|------------------------------|--|
| 7.7 | | | | W.C. | | 7-20 | | 177772110 | A STATE OF THE PARTY OF THE PAR |
| 0.00 | 0.00 | 0,00 | 0.00 | 0.00 | 0.00 | 14,415,370.805 | 1,714,243.637 | 39.693871890 | -80,737548 -80,737548 |
| 100.00 | 0.00 | 0.00 | 100.00 | 0.00 | 0.00 | 14,415,370.805 | 1,714,243.637 | 39.693871890 | -80,737548 |
| 200.00 | 0.00 | 0.00 | 200.00 | 0.00 | 0.00 | 14,415,370.805 | 1,714,243.637 | 39.693871890 39.693871890 | -80.737548 |
| 300.00 | 0.00 | 0.00 | 300.00 | | 0.00 | 14,415,370.805 | 1,714,243.637 | 39.693871890 | -80.737548 |
| 400.00 | 0,00 | 0,00 | 400,00 | 0.00 | 0.00 | 14,415,370,805 | 1,714,243.637 | 39,693871890 | -80.737548 |
| 500.00 | 0.00 | 0.00 | 500,00 | 0.00 | 0,00 | 14,415,370.805 | 1,714,243.637 | 39.693871890 | -80.737548 |
| 600.00 | 0.00 | 0.00 | 600.00 | 0.00 | 0.00 | 14,415,370.805 14,415,370.805 | 1,714,243.637 | 39.693871890 | -80.737548 |
| 700.00 | 0.00 | 0.00 | 700.00 | 0.00 | 0.00 | | 1,714,243.637 | | -80.737548 |
| 800,008 | 0.00 | 0.00 | 800.00 | 0.00 | 0.00 | 14,415,370.805 | 1,714,243,637 | 39.693871890 | -80.737548 |
| 900.00 | 0,00 | 0.00 | 900,00 | 0.00 | 0.00 | 14,415,370.805 | 1,714,243.637 | 39.693871890 | -80.737548 |
| 1,000.00 | 0.00 | 0,00 | 1,000.00 | 0.00 | 0.00 | 14,415,370.805 | 1,714,243.637 | 39.693871890 | |
| 1,100.00 | 0.00 | 0.00 | 1,100.00 | 0.00 | 0.00 | 14,415,370.805 | 1,714,243.637 | 39.693871890 | -80.737548 |
| 1,200.00 | 0.00 | 0.00 | 1,200.00 | 0.00 | 0.00 | 14,415,370.805 | 1,714,243.637 | 39.693871890 | -80.737548 |
| 1,300.00 | 0.00 | 0.00 | 1,300.00 | 0.00 | 0.00 | 14,415,370,805 | 1,714,243.637 | 39,693871890 | -80.737548 |
| 1,400.00 | 0.00 | 0,00 | 1,400.00 | 0.00 | 0.00 | 14,415,370.805 | 1,714,243.637 | 39.693871890 | -80.737548 |
| 1,500.00 | 0.00 | 0.00 | 1,500.00 | 0.00 | 0.00 | 14,415,370.805 | 1,714,243.637 | 39,693871890 | -80.737548 |
| 1,600.00 | 0.00 | 0.00 | 1,600,00 | 0.00 | 0.00 | 14,415,370,805 | 1,714,243,637 | 39.693871890 | -80.737548 |
| 1,700.00 | 0.00 | 0.00 | 1,700.00 | 0,00 | 0,00 | 14,415,370.805 | 1,714,243.637 | 39.693871890 | -80.737548 |
| 1,800.00 | 0.00 | 0.00 | 1,800.00 | 0.00 | 0.00 | 14,415,370.805 | 1,714,243.637 | 39.693871890 | -80.737548 |
| 1,900.00 | 0.00 | 0.00 | 1,900.00 | 0.00 | 0.00 | 14,415,370.805 | 1,714,243.637 | 39.693871890 | -80.737548 |
| 2,000.00 | 0,00 | 0.00 | 2,000.00 | 0.00 | 0.00 | 14,415,370,805 | 1,714,243.637 | 39.693871890 | -80.737548 |
| 2,100.00 | 0.00 | 0.00 | 2,100.00 | 0.00 | 0.00 | 14,415,370.805 | 1,714,243.637 | 39,693871890 | -80.737548 |
| 2,200.00 | 0.00 | 0.00 | 2,200.00 | 0,00 | 0.00 | 14,415,370,805 | 1,714,243.637 | 39.693871890 | -80.737548 |
| 2,300.00 | 0.00 | 0.00 | 2,300.00 | 0.00 | 0,00 | 14,415,370,805 | 1,714,243.637 | 39,693871890 | -80.737548 |
| 2,400.00 | 0.00 | 0.00 | 2,400.00 | 0.00 | 0.00 | 14,415,370,805 | 1,714,243.637 | 39.693871890 | -80,737548 |
| 2,500.00 | 0.00 | 0.00 | 2,500.00 | 0.00 | 0.00 | 14,415,370.805 | 1,714,243,637 | 39.693871890 | -80,737548 |
| 2,600.00 | 0.00 | 0.00 | 2,600.00 | 0.00 | 0.00 | 14,415,370.805 | 1,714,243.637 | 39,693871890 | -80.737548 |
| 2,700.00 | 0.00 | 0.00 | 2,700.00 | 0.00 | 0.00 | 14,415,370.805 | 1,714,243.637 | 39.693871890 | -80.737548 |
| 2,800.00 | 0.00 | 0,00 | 2,800.00 | 0.00 | 0.00 | 14,415,370.805 | 1,714,243.637 | 39,693871890 | -80,737548 |
| 2,900.00 | 0.00 | 0.00 | 2,900.00 | 0.00 | 0.00 | 14,415,370.805 | 1,714,243.637 | 39.693871890 | -80.737548 |
| 3,000.00 | 0.00 | 0.00 | 3,000.00 | 0.00 | 0.00 | 14,415,370.805 | 1,714,243,637 | 39.693871890 | -80.737548 |
| 3,100.00 | 0.00 | 0.00 | 3,100.00 | 0.00 | 0.00 | 14,415,370.805 | 1,714,243.637 | 39,693871890 | -80,737548 |
| 3,202,00 | 0.00 | 0,00 | 3,202.00 | 0.00 | 0.00 | 14,415,370,805 | 1,714,243.637 | 39.693871890 | -80,737548 |
| | jin 2°/100' bui | ld | | | | | | | |
| 3,300.00 | 1.96 | 111.71 | 3,299.98 | -0.62 | 1.56 | 14,415,370.185 | 1,714,245.194 | 39,693870174 | -80,737543 |
| 3,400.00 | 3.96 | 111.71 | 3,399.84 | -2.53 | 6.35 | 14,415,368,275 | 1,714,249.992 | 39.693864890 | -80,737526 |
| 3,500.00 | 5.96 | 111.71 | 3,499.46 | -5.73 | 14.39 | 14,415,365,077 | 1,714,258.024 | 39.693856043 | -80,737497 |
| 3,600.00 | 7.96 | 111.71 | 3,598.72 | -10,21 | 25.64 | 14,415,360.595 | 1,714,269.282 | 39.693843643 | -80.737457 |
| 3,702.00 | 10.00 | 111.71 | 3,699.47 | -16,10 | 40.44 | 14,415,354.706 | 1,714,284.073 | 39,693827351 | -80.737405 |
| Begin 10 | .00° tangent | | | | | | | | |
| 3,800,00 | 10.00 | 111.71 | 3,795.98 | -22.39 | 56,25 | 14,415,348.411 | 1,714,299.883 | 39,693809936 | -80.737348 |
| 3,900.00 | 10.00 | 111.71 | 3,894.46 | -28.82 | 72.38 | 14,415,341.987 | 1,714,316.016 | 39.693792166 | -80.737291 |
| 4,000.00 | 10.00 | 111.71 | 3,992.94 | -35,24 | 88.51 | 14,415,335.564 | 1,714,332,149 | 39.693774395 | -80.737234 |
| 4,100.00 | 10,00 | 111.71 | 4,091.42 | -41.66 | 104.65 | 14,415,329.141 | 1,714,348.282 | 39.693756625 | -80.737177 |
| 4,200.00 | 10,00 | 111.71 | 4,189.90 | -48.09 | 120,78 | 14,415,322.717 | 1,714,364.415 | 39.693738854 | -80.737119 |
| 4,300.00 | 10.00 | 111.71 | 4,288,38 | -54,51 | 136,91 | 14,415,316.294 | 1,714,380,548 | 39.693721084 | -80,737062 |
| 4,400.00 | 10,00 | 111,71 | 4,386.86 | -60,93 | 153.04 | 14,415,309,870 | 1,714,396.681 | 39.693703313 | -80.737005 |
| 4,500.00 | 10.00 | 111,71 | 4,485.34 | -67.36 | 169.18 | 14,415,303.447 | 1,714,412.814 | 39.693685543 | -80.736947 |
| 4,600.00 | 10.00 | 111.71 | 4,583.82 | -73.78 | 185.31 | 14,415,297.024 | 1,714,428.948 | 39.693667772 | -80.736890 |
| 4,700.00 | 10,00 | 111,71 | 4,682.30 | -80.20 | 201.44 | 14,415,290.600 | 1,714,445.081 | 39.693650002 | -80.736833 |
| 4,800,00 | 10.00 | 111.71 | 4,780.78 | -86.63 | 217.58 | 14,415,284.177 | 1,714,461.214 | 39.693632231 | -80.736776 |
| 4,900,00 | 10.00 | 111.71 | 4,879.27 | -93.05 | 233.71 | 14,415,277.754 | 1,714,477.347 | 39.693614460 | -80.736718 |
| 5,000,00 | 10.00 | 111.71 | 4,977.75 | -99.48 | 249.84 | 14,415,271.330 | 1,714,493.480 | 39,693596690 | -80,736661 |
| 5,100.00 | 10.00 | 111.71 | 5,076.23 | -105.90 | 265.98 | 14,415,264.907 | 1,714,509.613 | 39.693578919 | -80.736604 |



Database:

DB_Dec2220_v16

Company:

Tug Hill Operating LLC

Project:

Wetzel County, West Virginia (UTM17 NAD83)

Site:

Well:

Elmer N-17 HU (slot N)

Wellbore:

Original Hole

rev1 Design:

Local Co-ordinate Reference:

TVD Reference: MD Reference:

North Reference: Survey Calculation Method: Well Elmer N-17 HU (slot N)

GL @ 1277.00ft GL @ 1277.00ft

Grid

| leasured Depth (ft) | Inclination (°) | Azimuth | Vertical Depth (ft) | +N/-S (ft) | +E/-W (ft) | Map Northing (usft) | Map Easting (usft) | Latitude | Longitude |
|---------------------------|--------------------------|------------------|--|--------------------|------------------|---------------------------|--------------------------|------------------------------|-------------|
| 5,200.00 | 10.00 | 111.71 | 5,174.71 | -112.32 | 282,11 | 14,415,258.483 | 1,714,525.746 | 39.693561148 | -80,7365469 |
| 5,300.00 | 10.00 | 111.71 | 5,273.19 | -118.75 | 298.24 | 14,415,252.060 | 1,714,541.879 | 39.693543378 | -80.7364896 |
| 5,400,00 | 10.00 | 111.71 | 5,371.67 | -125.17 | 314.38 | 14,415,245.637 | 1,714,558.012 | 39.693525607 | -80,736432 |
| 5,500.00 | 10.00 | 111.71 | 5,470.15 | -131.59 | 330.51 | 14,415,239.213 | 1,714,574.145 | 39.693507836 | -80,736375 |
| 5,600.00 | 10.00 | 111.71 | 5,568.63 | -138.02 | 346,64 | 14,415,232,790 | 1,714,590.278 | 39,693490065 | -80,736317 |
| 5,700.00 | 10.00 | 111.71 | 5,667.11 | -144.44 | 362.77 | 14,415,226.366 | 1,714,606.411 | 39.693472294 | -80,736260 |
| 5,800.00 | 10.00 | 111.71 | 5,765.59 | -150.86 | 378.91 | 14,415,219.943 | 1,714,622.544 | 39.693454524 | -80.736203 |
| 5,900.00 | 10.00 | 111.71 | 5,864.07 | -157.29 | 395.04 | 14,415,213.520 | 1,714,638.677 | 39.693436753 | -80.736145 |
| 6,000,00 | 10.00 | 111.71 | 5,962.55 | -163.71 | 411.17 | 14,415,207.096 | 1,714,654,810 | 39.693418982 | -80.736088 |
| 6,100.00 | 10.00 | 111.71 | 6,061.03 | -170.13 | 427.31 | 14,415,200.673 | 1,714,670,944 | 39.693401211 | -80,736031 |
| 6,200.00 | 10.00 | 111.71 | 6,159.52 | -176.56 | 443.44 | 14,415,194.249 | 1,714,687.077 | 39.693383440 | -80,735974 |
| 6,300.00 | 10.00 | 111.71 | 6,258.00 | -182.98 | 459.57 | 14,415,187.826 | 1,714,703.210 | 39.693365669 | -80.735916 |
| 6,400.00 | 10.00 | 111.71 | 6,356.48 | -189.40 | 475.71 | 14,415,181,403 | 1,714,719.343 | 39,693347898 | -80,735859 |
| 6,500.00 | 10.00 | 111.71 | 6,454.96 | -195.83 | 491.84 | 14,415,174.979 | 1,714,735,476 | 39.693330127 | -80,735802 |
| 6,600.00 | 10.00 | 111.71 | 6,553.44 | -202.25 | 507.97 | 14,415,168.556 | 1,714,751.609 | 39.693312355 | -80.735744 |
| 6,700.00 | 10.00 | 111.71 | 6,651.92 | -208.67 | 524.11 | 14,415,162.133 | 1,714,767.742 | 39.693294584 | -80.735687 |
| 6,800.00 | 10.00 | 111.71 | 6,750.40 | -215,10 | 540.24 | 14,415,155,709 | 1,714,783.875 | 39,693276813 | -80.735630 |
| 6,900.00 | 10.00 | 111.71 | 6,848,88 | -221.52 | 556,37 | 14,415,149,286 | 1,714,800,008 | 39.693259042 | -80.735573 |
| 7,000,00 | 10.00 | 111.71 | 6,947.36 | -227.94 | 572.50 | 14,415,142.862 | 1,714,816.141 | 39,693241271 | -80,735515 |
| 7,100.00 | 10.00 | 111.71 | 7,045.84 | -234.37 | 588.64 | 14,415,136,439 | 1,714,832.274 | 39.693223499 | -80.735458 |
| 7,200.00 | 10.00 | 111.71 | 7,144.32 | -240.79 | 604.77 | 14,415,130.016 | 1,714,848.407 | 39,693205728 | -80,735401 |
| 7,258.57 | 10.00 | 111.71 | 7,202.00 | -244.55 | 614.22 | 14,415,126,254 | 1,714,857.856 | 39.693195320 | -80.735367 |
| | | | 1,202,00 | 244,00 | 019.22 | 14,410,120,204 | 1,7 14,007,000 | 00.000100020 | |
| | /100' build/tur 10.83 | n 111.71 | 7 0 40 75 | -247.32 | 621.18 | 11 145 100 100 | 4 744 004 044 | 39.693187655 | -80,735342 |
| 7,300.00 | | | 7,242.75 | -247.32 | 640,22 | 14,415,123.483 | 1,714,864.814 | | -80,735275 |
| 7,400.00 | 12.83 | 111.71 | 7,340.62 | | | 14,415,115,902 | 1,714,883,858 | 39.693166680 | -80.735196 |
| 7,500.00 | 14.83 16.83 | | 7,437.72 | -263.74 -273.83 | 662.43 687.77 | 14,415,107.062 | 1,714,906.064 | 39,693142223 39.693114316 | -80.735196 |
| 7,600.00 | | 111.70 111.70 | 7,533.92 7,629.11 | -275.65 | | 14,415,096.975 | 1,714,931.405 | | -80.735005 |
| 7,700.00 | 18.83 | | 7,723.18 | -205.15 | 716,21 | 14,415,085.653 | 1,714,959.850 | 39,693082992 39,693048288 | -80,734893 |
| 7,800.00 | 20.83 | 111.70 111.70 | 11 4 1 3 1 1 1 1 1 1 1 1 1 1 1 1 1 1 1 1 | | 747.73 | 14,415,073.110 | 1,714,991.365 | | -80,734772 |
| 7,898.88 | 22.81 | 1111.70 | 7,814.97 | -311,28 | 781.87 | 14,415,059.522 | 1,715,025.505 | 39,693010694 | -00,734772 |
| - | .81° tangent | 444 70 | 701001 | **** | | | | | 00.704770 |
| 7,900.00 | 22.81 | 111.70 | 7,816.01 | -311.45 | 782.27 | 14,415,059.361 | 1,715,025.910 | 39,693010248 | -80.734770 |
| 8,000.00 | 22.81 | 111.70 | 7,908.19 | -325,78 | 818,29 | 14,415,045.027 | 1,715,061.924 | 39,692970592 | -80.734643 |
| 8,100,00 | 22.81 | 111.70 | 8,000.37 | -340.11 | 854.30 | 14,415,030,694 | 1,715,097.938 | 39.692930935 | -80,734515 |
| 8,200.00 | 22.81 | 111.70 | 8,092.55 | -354.45 | 890.32 | 14,415,016.361 | 1,715,133.952 | 39,692891279 | -80.734387 |
| 8,300.00 | 22.81 | 111.70 | 8,184,73 | -368.78 | 926.33 | 14,415,002.027 | 1,715,169.966 | 39.692851622 | -80.734259 |
| 8,400.00 | 22.81 | 111.70 | 8,276.92 | -383.11 | 962.34 | 14,414,987.694 | 1,715,205.980 | 39.692811965 | -80.734131 |
| 8,500.00 | 22,81 | 111,70 | 8,369.10 | -397.45 | 998.36 | 14,414,973.360 | 1,715,241.993 | 39.692772308 | -80.734003 |
| 8,600.00 | 22.81 | 111,70 | 8,461.28 | -411.78 | 1,034.37 | 14,414,959.027 | 1,715,278.007 | 39.692732651 | -80.733875 |
| 8,700.00 | 22.81 | 111,70 | 8,553.46 | -426.11 | 1,070.39 | 14,414,944.694 | 1,715,314.021 | 39.692692993 | -80.733747 |
| 8,800.00 | 22,81 | 111.70 | 8,645.65 | -440.45 | 1,106.40 | 14,414,930,360 | 1,715,350.035 | 39,692653336 | -80.733620 |
| 8,900.00 | 22.81 | 111.70 | 8,737.83 | -454.78 | 1,142,41 | 14,414,916.027 | 1,715,386,049 | 39.692613678 | -80.733492 |
| 9,000.00 | 22.81 | 111.70 | 8,830.01 | -469.11 | 1,178.43 | 14,414,901.693 | 1,715,422.063 | 39.692574020 | -80.733364 |
| 9,100.00 | 22,81 | 111.70 | 8,922.19 | -483.45 | 1,214.44 | 14,414,887.360 | 1,715,458,077 | 39.692534362 | -80,733236 |
| 9,200.00 | 22.81 | 111.70 | 9,014.37 | -497.78 | 1,250.46 | 14,414,873.027 | 1,715,494.091 | 39.692494704 | -80.733108 |
| 9,300,00 | 22.81 | 111.70 | 9,106.56 | -512,11 | 1,286.47 | 14,414,858.693 | 1,715,530.105 | 39,692455046 | -80.732980 |
| 9,400.00 | 22.81 | 111.70 | 9,198.74 | -526.45 | 1,322.48 | 14,414,844.360 | 1,715,566,118 | 39,692415388 | -80.732852 |
| 9,500.00 | 22.81 | 111.70 | 9,290.92 | -540.78 | 1,358.50 | 14,414,830.027 | 1,715,602,132 | 39.692375729 | -80.732725 |
| 9,600,00 | 22,81 | 111.70 | 9,383.10 | -555,11 | 1,394.51 | 14,414,815.693 | 1,715,638.146 | 39.692336071 | -80.732597 |
| 9,700.00 | 22.81 | 111.70 | 9,475.28 | -569,45 | 1,430,53 | 14,414,801.360 | 1,715,674.160 | 39.692296412 | -80.732469 |
| 9,800.00 | 22.61 | 111.70 | 9,567.47 | -583.78 | 1,466.54 | 14,414,787.026 | 1,715,710.174 | 39.692256753 | -80.732341 |
| 9,900.00 | 22.81 | 111.70 | 9,659.65 | -598.11 | 1,502.55 | 14,414,772.693 | 1,715,746.188 | 39.692217094 | -80.732213 |
| 10,000.00 | 22.81 | 111.70 | 9,751.83 | -612.45 | 1,538.57 | 14,414,758,360 | 1,715,782,202 | 39.692177435 | -80,732085 |
| 10,100.00 | 22.81 | 111.70 | 9,844.01 | -626.78 | 1,574.58 | 14,414,744.026 | 1,715,818.216 | 39,692137775 | -80.731957 |





Database: Company: DB_Dec2220_v16
Tug Hill Operating LLC

Project: Wetzel County, West Virginia (UTM17 NAD83)

Site:

Well: Elmer N-17 HU (slot N)

Wellbore: Original Hole
Design: rev1

Local Co-ordinate Reference:

TVD Reference: MD Reference; North Reference;

Survey Calculation Method:

Well Elmer N-17 HU (slot N)

GL @ 1277.00ft GL @ 1277.00ft

Grid

| ned Survey | • | | | | | | | | |
|---------------------------|-----------------|---------|---------------------------|---------------|---------------|---------------------------|--------------------------|--------------|------------|
| Measured Depth (ft) | Inclination (°) | Azimuth | Vertical Depth (ft) | +N/-S (ft) | +E/-W (ft) | Map Northing (usft) | Map Easting (usft) | Latitude | Longitude |
| 10,200,00 | 22.81 | 111.70 | 9,936.20 | -641.11 | 1,610.60 | 14,414,729,693 | 1,715,854.230 | 39.692098116 | -80,731829 |
| 10,300.00 | 22.81 | 111.70 | 10.028.38 | -655.45 | 1,646.61 | 14,414,715.360 | 1,715,890.244 | 39,692058456 | -80.731702 |
| 10,400.00 | 22.81 | 111.70 | 10,120.56 | -669.78 | 1,682.62 | 14,414,701.026 | 1,715,926.258 | 39.692018796 | -80.73157 |
| 10,500.00 | 22.81 | 111.70 | 10,212.74 | -684.11 | 1,718.64 | 14,414,686.693 | 1,715,962.272 | 39.691979136 | -80.73144 |
| 10,600.00 | 22.81 | 111.70 | 10,304.92 | -698,45 | 1,754.65 | 14,414,672,359 | 1,715,998.286 | 39,691939476 | -80,73131 |
| 10,700.00 | 22.81 | 111.70 | 10,397.11 | -712.78 | 1,790.67 | 14,414,658.026 | 1,716,034,300 | 39,691899816 | -80.73119 |
| 10,800.00 | 22.81 | 111.70 | 10,489.29 | -727.11 | 1,826.68 | 14,414,643,693 | 1,716,070.314 | 39.691860156 | -80.73106 |
| 10,900.00 | 22.81 | 111.70 | 10,581.47 | -741.45 | 1,862.69 | 14,414,629,359 | 1,716,106.328 | 39.691820495 | -80.73093 |
| 10,919.08 | 22.81 | 111.70 | 10.599.05 | -744,18 | 1,869.56 | 14,414,626.625 | 1,716,113.197 | 39,691812930 | -80,73091 |
| Begin 6° | /100' build/tur | 'n | | | | | | | |
| 10,950.00 | 21.42 | 108.41 | 10,627.70 | -748.18 | 1,880,49 | 14,414,622,624 | 1,716,124.125 | 39,691801853 | -80.73087 |
| 11,000.00 | 19.35 | 102.19 | 10,674.58 | -752.82 | 1,897.25 | 14,414,617.990 | 1,716,140,888 | 39.691788988 | -80,73081 |
| 11,050.00 | 17.53 | 94.63 | 10,722.01 | -755.17 | 1,912.86 | 14,414,615,633 | 1,716,156.492 | 39.691782386 | -80.73075 |
| 11,100.00 | 16.06 | 85.57 | 10,769.89 | -755.25 | 1,927.26 | 14,414,615,560 | 1,716,170.893 | 39.691782066 | -80.73070 |
| 11,150.00 | 15.03 | 75.02 | 10,818.07 | -753.04 | 1,940.42 | 14,414,617.771 | 1,716,184.053 | 39.691788029 | -80.73065 |
| 11,200.00 | 14.55 | 63,40 | 10,866.42 | -748.55 | 1,952.30 | 14,414,622.259 | 1,716,195.935 | 39.691800257 | -80.73061 |
| 11,250.00 | 14.67 | 51.50 | 10,914.82 | -741.79 | 1,962.87 | 14,414,629,013 | 1,716,206.507 | 39,691818718 | -80.73057 |
| 11,300,00 | 15.37 | 40.22 | 10,963.12 | -732.79 | 1,972.11 | 14,414,638.014 | 1,716,215.740 | 39.691843361 | -80.73054 |
| 11,350.00 | 16.57 | 30.22 | 11,011.20 | -721.57 | 1,979,97 | 14,414,649.237 | 1,716,223.609 | 39.691874119 | -80.73051 |
| 11,400.00 | 18.19 | 21.75 | 11,058.92 | -708,15 | 1,986.46 | 14,414,662.652 | 1,716,230.091 | 39,691910906 | -80.73049 |
| 11,450.00 | 20.12 | 14.73 | 11,106.16 | -692.59 | 1,991.54 | 14,414,678.221 | 1,716,235.170 | 39,691953623 | -80,73047 |
| 11,500.00 | 22.28 | 8.95 | 11,152,78 | -674.90 | 1,995.20 | 14,414,695,903 | 1,716,238,831 | 39.692002152 | -80.73046 |
| 11,550.00 | 24.60 | 4.18 | 11,198.65 | -655.16 | 1,997.43 | 14,414,715.648 | 1,716,241.064 | 39.692056360 | -80.73045 |
| 11,600.00 | 27.05 | 0.20 | 11,243.66 | -633,40 | 1,998.23 | 14,414,737.403 | 1,716,241.863 | 39.692116099 | -80.73045 |
| 11,650.00 | 29.60 | 356.86 | 11,287.67 | -609.70 | 1,997.59 | 14,414,761.108 | 1,716,241.227 | 39.692181205 | -80.73045 |
| 11,700.00 | 32.22 | 354.00 | 11,330,57 | -584,11 | 1,995.52 | 14,414,786,697 | 1,716,239.155 | 39.692251499 | -80.73046 |
| 11,750.00 | 34.89 | 351.53 | 11,372.24 | -556.70 | 1,992.02 | 14,414,814.102 | 1,716,235.656 | 39.692326789 | -80.73047 |
| 11,800.00 | 37.60 | 349.38 | 11,412.56 | -527.56 | 1,987.10 | 14,414,843.246 | 1,716,230.737 | 39,692406868 | -80.73049 |
| 11,850.00 | 40.36 | 347.47 | 11,451.43 | -496.76 | 1,980.78 | 14,414,874.050 | 1,716,224.413 | 39,692491517 | -80.73051 |
| 11,900.00 | 43.13 | 345.78 | 11,488.73 | -464.38 | 1,973.07 | 14,414,906.429 | 1,716,216.700 | 39,692580504 | -80.73053 |
| 11,950.00 | 45.94 | 344.25 | 11,524.37 | -430.51 | 1,963.99 | 14,414,940,295 | 1,716,207.620 | 39.692673585 | -80.73057 |
| 12,000.00 | 48.76 | 342.85 | 11,558.24 | -395.25 | 1,953.56 | 14,414,975.554 | 1,716,197.198 | 39.692770505 | -80.73060 |
| 12,021.96 | 50.00 | 342.28 | 11,572.54 | -379.35 | 1,948.57 | 14,414,991.456 | 1,716,192,204 | 39.692814217 | -80.73062 |
| Begin 8° | /100' build/tur | n | | | | | | | |
| 12,050.00 | 52.13 | 341.37 | 11,590.16 | -358.63 | 1,941.77 | 14,415,012.177 | 1,716,185.399 | 39.692871179 | -80.73064 |
| 12,100.00 | 55.94 | 339.88 | 11,619.52 | -320.46 | 1,928.33 | 14,415,050.341 | 1,716,171.965 | 39.692976101 | -80.73069 |
| 12,150.00 | 59.77 | 338,51 | 11,646.12 | -280.90 | 1,913.29 | 14,415,089,904 | 1,716,156,921 | 39,693084876 | -80.73075 |
| 12,200.00 | 63,61 | 337.25 | 11,669.83 | -240.13 | 1,896.71 | 14,415,130,673 | 1,716,140,341 | 39.693196976 | -80.73080 |
| 12,250.00 | 67.47 | 336.07 | 11,690.52 | -198.36 | 1,878.67 | 14,415,172.448 | 1,716,122,305 | 39.693311855 | -80.73087 |
| 12,300.00 | 71,33 | 334.95 | 11,708.12 | -155.78 | 1,859.27 | 14,415,215.028 | 1,716,102,902 | 39.693428951 | -80,73094 |
| 12,350.00 | 75.19 | 333,88 | 11,722,51 | -112.60 | 1,838,59 | 14,415,258.204 | 1,716,082,226 | 39,693547696 | -80.731013 |
| 12,400,00 | 79,07 | 332.85 | 11,733.65 | -69.04 | 1,816.74 | 14,415,301,766 | 1,716,060,377 | 39.693667510 | -80.73109 |
| 12,450.00 | 82.94 | 331,85 | 11,741.47 | -25.30 | 1,793.83 | 14,415,345.501 | 1,716,037,462 | 39,693787809 | -80.73117 |
| 12,500.00 | 86.82 | 330,86 | 11,745.93 | 18.39 | 1,769.96 | 14,415,389,197 | 1,716,013.593 | 39,693908009 | -80.73125 |
| 12,553,87 | 91,00 | 329,81 | 11,746,95 | 65.18 | 1,743.31 | 14,415,435.985 | 1,715,986.943 | 39.694036722 | -80,731350 |
| | .00° lateral | | | | | | | | |
| 12,600.00 | 91.00 | 329.81 | 11,746.15 | 105.05 | 1,720.11 | 14,415,475.853 | 1,715,963.747 | 39.694146402 | -80.731432 |
| 12,700.00 | 91.00 | 329.81 | 11,744.41 | 191.47 | 1,669.83 | 14,415,562.274 | 1,715,913.464 | 39.694384153 | -80.73161 |
| 12,800,00 | 91.00 | 329.81 | 11,742.66 | 277.89 | 1,619.55 | 14,415,648,694 | 1,715,863.180 | 39,694621905 | -80,73178 |
| 12,900,00 | 91,00 | 329,81 | 11,740,92 | 364.31 | 1,569.26 | 14,415,735.115 | 1,715,812.897 | 39.694859656 | -80.731966 |
| 13,000.00 | 91.00 | 329.81 | 11,739,18 | 450.73 | 1,518.98 | 14,415,821.536 | 1,715,762.614 | 39.695097406 | -80.732144 |
| 13,100.00 | 91.00 | 329.81 | 11,737.44 | 537.15 | 1,468.70 | 14,415,907.957 | 1,715,712.331 | 39.695335157 | -80.73232 |
| 13,200.00 | 91.00 | 329.81 | 11,735,70 | 623,57 | 1,418.41 | 14,415,994,378 | 1,715,662.048 | 39,695572907 | -80.732499 |
| 13,300.00 | 91.00 | 329,81 | 11,733,95 | 710.00 | 1,368.13 | 14,416,080,799 | 1,715,611.766 | 39.695810657 | -80.732677 |



Database:

DB_Dec2220_v16

Tug Hill Operating LLC Company:

Wetzel County, West Virginia (UTM17 NAD83) Project:

Site:

Elmer N-17 HU (slot N) Well:

Original Hole Wellbore:

Design: rev1 Local Co-ordinate Reference:

TVD Reference:

MD Reference: North Reference:

Survey Calculation Method:

Well Elmer N-17 HU (slot N)

GL @ 1277.00ft GL @ 1277.00ft

Grid

| | | | Carlina Ser | | | 2000 | Vince. | | |
|---------------------------|-----------------|---------|---------------------------|---------------|------------------------|--|--|--|--------------------------|
| Measured Depth (ft) | Inclination (") | Azimuth | Vertical Depth (ft) | +N/-S (ft) | +E/-W (ft) | Map Northing (usft) | Map Easting (usft) | Latitude | Longitude |
| 13,400.00 | 91.00 | 329.81 | 11,732.21 | 796.42 | 1,317.85 | 14,416,167.219 | 1,715,561,483 | 39,696048406 | -80.732855 |
| 13,500,00 | 91.00 | 329.81 | 11,730.47 | 882.84 | 1,267.57 | 14,416,253.640 | 1,715,511.200 | 39.696286156 | -80,733033 |
| 13,600.00 | 91,00 | 329,81 | 11,728.73 | 969.26 | 1,217.28 | 14,416,340.061 | 1,715,460.917 | 39.696523905 | -80.733211 |
| 13,700.00 | 91.00 | 329,81 | 11,726,99 | 1,055.68 | 1,167.00 | 14,416,426.482 | 1,715,410.634 | 39.696761653 | -80.733388 |
| 13,800.00 | 91.00 | 329,81 | 11,725.25 | 1,142.10 | 1,116.72 | 14,416,512.903 | 1,715,360,351 | 39,696999402 | -80.733566 |
| 13,900.00 | 91.00 | 329,81 | 11,723.50 | 1,228.52 | 1,066.43 | 14,416,599.324 | 1,715,310.068 | 39,697237150 | -80.733744 |
| 14,000.00 | 91.00 | 329.81 | 11,721.76 | 1,314.94 | 1,016.15 | 14,416,685.744 | 1,715,259,786 | 39.697474898 | -80,733922 |
| 14,100.00 | 91.00 | 329.81 | 11,720.02 | 1,401.36 | 965.87 | 14,416,772.165 | 1,715,209.503 | 39.697712646 | -80.734100 |
| 14,200.00 | 91.00 | 329,81 | 11,718.28 | 1,487.78 | 915.58 | 14,416,858,586 | 1,715,159.220 | 39.697950393 | -8D,734278 |
| 14,300.00 | 91.00 | 329.81 | 11,716.54 | 1,574.21 | 865.30 | 14,416,945.007 | 1,715,108.937 | 39,698188140 | -80.734455 |
| 14,400.00 | 91.00 | 329.81 | 11,714.79 | 1,660.63 | 815.02 | 14,417,031.428 | 1,715,058.654 | 39.698425887 | -80.734633 |
| 14,500.00 | 91.00 | 329,81 | 11,713,05 | 1,747.05 | 764.74 | 14,417,117.849 | 1,715,008.371 | 39.698663634 | -80.734811 |
| 14,600.00 | 91.00 | 329,81 | 11,711,31 | 1,833,47 | 714.45 | 14,417,204.269 | 1,714,958,089 | 39,698901380 | -80.734989 |
| 14,700.00 | 91.00 | 329,81 | 11,709.57 | 1,919.89 | 664.17 | 14,417,290.690 | 1,714,907.806 | 39.699139126 | -80.735167 |
| 14,800.00 | 91.00 | 329.81 | 11,707,83 | 2,006.31 | 613.89 | 14,417,377.111 | 1,714,857.523 | 39.699376872 | -80.735345 |
| 14,900.00 | 91.00 | 329.81 | 11,706.08 | 2,092.73 | 563,60 | 14,417,463.532 | 1,714,807.240 | 39.699614617 | -80.735523 |
| 15,000.00 | 91.00 | 329.81 | 11,704.34 | 2,179.15 | 513.32 | 14,417,549,953 | 1,714,756.957 | 39,699852362 | -80.735700 |
| 15,100.00 | 91.00 | 329,81 | 11,702,60 | 2,265.57 | 463.04 | 14,417,636.373 | 1,714,706,674 | 39.700090107 | -80.735878 |
| 15,200.00 | 91.00 | 329.81 | 11,700.86 | 2,351.99 | 412.75 | 14,417,722.794 | 1,714,656,391 | 39.700327852 | -80.736056 |
| 15,300.00 | 91.00 | 329.81 | 11,699.12 | 2,438.42 | 362.47 | 14,417,809.215 | 1,714,606.109 | 39.700565596 | -80.736234 |
| 15,400.00 | 91,00 | 329,81 | 11,697.38 | 2,524.84 | 312.19 | 14,417,895,636 | 1,714,555,826 | 39.700803340 | -80.736412 |
| 15,500,00 | 91.00 | 329.81 | 11,695.63 | 2,611,26 | 261,91 | 14,417,982.057 | 1,714,505,543 | 39.701041084 | -80.736590 |
| 15,600.00 | 91.00 | 329.81 | 11,693.89 | 2,697.68 | 211.62 | 14,418,068,478 | 1,714,455,260 | 39.701278827 | -80.736768 |
| 15,700.00 | 91,00 | 329,81 | 11,692.15 | 2,784.10 | 161.34 | 14,418,154.898 | 1,714,404.977 | 39.701516570 | -80.736946 |
| 15,800,00 | 91,00 | 329,81 | 11,690.41 | 2,870,52 | 111,06 | 14,418,241.319 | 1,714,354,694 | 39,701754313 | -80.737123 |
| 15,900.00 | 91.00 | 329,81 | 11,688,67 | 2,956.94 | 60.77 | 14,418,327,740 | 1,714,304.411 | 39.701992056 | -80.737301 |
| 16,000.00 | 91.00 | 329.81 | 11,686.92 | 3,043.36 | 10.49 | 14,418,414.161 | 1,714,254.129 | 39.702229798 | -80.737479 |
| 16,100.00 | 91.00 | 329.81 | 11,685.18 | 3,129.78 | -39.79 | 14,418,500.582 | 1,714,203.846 | 39.702467540 | -80.737657 |
| 16,200,00 | 91.00 | 329.81 | 11,683.44 | 3,216.20 | -90.07 | 14,418,587.003 | 1,714,153.563 | 39.702705282 | -80,737835 |
| 16,300.00 | 91,00 | 329,81 | 11,681.70 | 3,302.63 | -140.36 | 14,418,673,423 | 1,714,103,280 | 39.702943024 | -80.738013 |
| 16,400.00 | 91,00 | 329.81 | 11,679.96 | 3,389.05 | -190.64 | 14,418,759.844 | 1,714,052.997 | 39.703180765 | -80,73819 |
| 16,500.00 | 91.00 | 329.81 | 11,678.21 | 3,475.47 | -240.92 | 14,418,846,265 | 1,714,002.714 | 39.703418506 | -80.738369 |
| 16,600,00 | 91.00 | 329.81 | 11,676.47 | 3,561.89 | -291.21 | 14,418,932.686 | 1,713,952.431 | 39.703656247 | -80.738546 |
| 16,700,00 | 91.00 | 329.81 | 11,674.73 | 3,648.31 | -341.49 | 14,419,019.107 | 1,713,902,149 | 39.703893987 | -80.738724 |
| 16,800.00 | 91.00 | 329.81 | 11,672.99 | 3,734.73 | -391.77 | 14,419,105.528 | 1,713,851.866 | 39.704131727 | -80.738902 |
| 16,900.00 | 91.00 | 329.81 | 11,671.25 | 3,821.15 | -442.06 | 14,419,191.948 | 1.713,801.583 | 39.704369467 | -80.739080 |
| 17,000.00 | 91.00 | 329.81 | 11,669.51 | 3,907.57 | -492.34 | 14,419,278,369 | 1,713,751.300 | 39.704607207 | -80,739258 |
| 17,100.00 | 91.00 | 329.81 | 11,667.76 | 3,993.99 | -542.62 | 14,419,364.790 | 1,713,701.017 | 39.704844946 | -80,739436 |
| 17,200.00 | 91.00 | 329.81 | 11,666.02 | 4,080.41 | -592.90 | 14,419,451,211 | 1,713,650.734 | 39.705082685 | -80.739614 |
| 17,300.00 | 91.00 | 329.81 | 11,664.28 | 4.166.84 | -643.19 | 14,419,537,632 | 1,713,600.451 | 39.705320424 | -80.739792 |
| 17,400.00 | 91.00 | 329.81 | 11,662.54 | 4,253.26 | -693,47 | 14,419,624.053 | 1,713,550,169 | 39.705558162 | -80.739970 |
| 17,500.00 | 91.00 | 329.81 | 11,660.80 | 4,339,68 | -743.75 | 14,419,710,473 | 1,713,499,886 | 39.705795901 | -80.740147 |
| 17,600.00 | 91.00 | 329.81 | 11,659.05 | 4,426.10 | -794.04 | 14,419,796.894 | 1,713,449.603 | 39,706033638 | -80.740325 |
| 17,700.00 | 91.00 | 329.81 | 11,657.31 | 4,512.52 | -844.32 | 14.419,883.315 | 1,713,399,320 | 39,706271376 | -80,740503 |
| 17,800.00 | 91.00 | 329,81 | 11,655.57 | 4,598.94 | -894.60 | 14,419,969.736 | 1,713,349.037 | 39,706509113 | -80.740681 |
| 17,900.00 | 91.00 | 329.81 | 11,653.83 | 4,685,36 | -944.88 | 14,420,056.157 | 1,713,298,754 | 39.706746851 | -80.740859 |
| 18,000.00 | 91.00 | 329.81 | 11,652.09 | 4,771.78 | -995.17 | 14,420,142.578 | 1,713,248.471 | 39.706984587 | -80.741037 |
| 18,100.00 | 91.00 | 329,81 | 11,650.34 | 4,858.20 | -1,045.45 | 14,420,228,998 | 1,713,198,189 | 39,707222324 | -80.741037 |
| 18,200.00 | 91.00 | 329,81 | 11,648,60 | 4,944.62 | -1,045.43 | 14,420,315,419 | 1,713,147,906 | 39.707460060 | -80.741393 |
| 18,300.00 | 91.00 | 329.81 | 11,646,86 | 5,031.05 | -1,146.02 | 14,420,401.840 | A COUNTY OF THE PARTY OF THE PA | West and the property of the control | SECTION AND ADDRESS |
| 18,400.00 | 91.00 | 329.81 | 11,645.12 | 5,117.47 | -1,146.02 | The first of the second of the | 1,713,097,623 | 39.707697796 39.707935532 | -80.741571 -80.741748 |
| 18,500.00 | 91.00 | 329.81 | 11,643.38 | 5,203.89 | -1,196,50 | 14,420,488.261 | 1,713,047.340 | | -80.741748 -80.741926 |
| 18,600.00 | 91.00 | 329.81 | 11,641.64 | 5,290.31 | -1,246.56 | 14,420,574.682 14,420,661.102 | 1,712,997.057 | 39.708173267 39.708411002 | |
| 18,700.00 | 91.00 | 329.81 | 11,639.89 | 5,376.73 | | | 1,712,946,774 | | -80,742104 |
| 18,800.00 | 91.00 | 329.81 | 11,638.15 | 5,463.15 | -1,347.15 -1,397.43 | 14,420,747.523 14,420,833,944 | 1,712,896,491 1,712,846,209 | 39.708648737 39.708886472 | -80.742282 -80.742460 |



Database: Company: DB_Dec2220_v16
Tug Hill Operating LLC

Wetzel County, West Virginia (UTM17 NAD83) Project:

Elmer Site:

Elmer N-17 HU (slot N) Well:

Original Hole Wellbore: Design: rev1

Local Co-ordinate Reference: TVD Reference: MD Reference: North Reference: Survey Calculation Method:

Well Elmer N-17 HU (slot N)

GL@ 1277,00ft GL @ 1277.00ft Grid

Minimum Curvature

| anned Survey | | | | | | | | | |
|---------------------------|-----------------|---------|---------------------------|---------------|---------------|---------------------------|--------------------------|--------------|-------------|
| Measured Depth (ft) | Inclination (°) | Azimuth | Vertical Depth (ft) | +N/-S (ft) | +E/-W (ft) | Map Northing (usft) | Map Easting (usft) | Latitude | Longitude |
| 18,900,00 | 91.00 | 329.81 | 11,636.41 | 5,549.57 | -1,447.71 | 14,420,920.365 | 1,712,795.926 | 39,709124206 | -80,7426385 |
| 19,000.00 | 91.00 | 329.81 | 11,634.67 | 5,635.99 | -1,498.00 | 14,421,006.786 | 1,712,745.643 | 39.709361940 | -80.7428164 |
| 19,100.00 | 91.00 | 329.81 | 11,632.93 | 5,722.41 | -1,548.28 | 14,421,093.207 | 1,712,695.360 | 39.709599674 | -80.7429943 |
| 19,200.00 | 91.00 | 329.81 | 11,631.18 | 5,808.83 | -1,598.56 | 14,421,179,627 | 1,712,645.077 | 39.709837407 | -80.7431722 |
| 19,300.00 | 91.00 | 329.81 | 11,629.44 | 5,895.26 | -1,648.85 | 14,421,266,048 | 1,712,594.794 | 39.710075140 | -80.7433501 |
| 19,400.00 | 91.00 | 329.81 | 11,627,70 | 5,981.68 | -1,699.13 | 14,421,352.469 | 1,712,544.511 | 39,710312873 | -80.7435280 |
| 19,500.00 | 91.00 | 329.81 | 11,625.96 | 6,068.10 | -1,749.41 | 14,421,438.890 | 1,712,494.229 | 39.710550606 | -80.7437059 |
| 19,600.00 | 91.00 | 329.81 | 11,624.22 | 6,154.52 | -1,799.70 | 14,421,525.311 | 1,712,443.946 | 39.710788338 | -80.7438839 |
| 19,700.00 | 91.00 | 329.81 | 11,622.47 | 6,240.94 | -1,849.98 | 14,421,611.732 | 1,712,393,663 | 39.711026070 | -80,7440618 |
| 19,800.00 | 91.00 | 329.81 | 11,620.73 | 6,327.36 | -1,900.26 | 14,421,698.152 | 1,712,343.380 | 39,711263802 | -80.7442397 |
| 19,900.00 | 91.00 | 329.81 | 11,618.99 | 6,413.78 | -1,950.54 | 14,421,784,573 | 1,712,293.097 | 39.711501534 | -80.7444176 |
| 20,000.00 | 91.00 | 329.81 | 11,617.25 | 6,500.20 | -2,000.83 | 14,421,870.994 | 1,712,242.814 | 39.711739265 | -80.7445955 |
| 20,100.00 | 91.00 | 329,81 | 11,615,51 | 6,586.62 | -2,051.11 | 14,421,957.415 | 1,712,192,532 | 39,711976996 | -80.744773 |
| 20,200.00 | 91.00 | 329.81 | 11,613.76 | 6,673.04 | -2,101.39 | 14,422,043.836 | 1,712,142.249 | 39.712214727 | -80,7449514 |
| 20,300.00 | 91.00 | 329.81 | 11,612.02 | 6,759.47 | -2,151.68 | 14,422,130,257 | 1,712,091.966 | 39.712452457 | -80.745129 |
| 20,400.00 | 91.00 | 329.81 | 11,610.28 | 6,845.89 | -2,201.96 | 14,422,216.677 | 1,712,041.683 | 39,712690187 | -80,7453072 |
| 20,500.00 | 91.00 | 329.81 | 11,608.54 | 6,932.31 | -2,252,24 | 14,422,303.098 | 1,711,991.400 | 39.712927917 | -80,745485 |
| 20,600.00 | 91.00 | 329.81 | 11,606.80 | 7,018.73 | -2,302.52 | 14,422,389.519 | 1,711,941.117 | 39.713165646 | -80.745663 |
| 20,700.00 | 91.00 | 329.81 | 11,605.06 | 7,105.15 | -2,352.81 | 14,422,475.940 | 1,711,890.834 | 39.713403376 | -80.7458410 |
| 20,800.00 | 91.00 | 329.81 | 11,603.31 | 7,191.57 | -2,403.09 | 14,422,562.361 | 1,711,840,552 | 39.713641105 | -80.7460190 |
| 20,900.00 | 91.00 | 329.81 | 11,601.57 | 7,277.99 | -2,453,37 | 14,422,648.782 | 1,711,790.269 | 39,713878834 | -80.7461969 |
| 21,000,00 | 91.00 | 329.81 | 11,599.83 | 7,364.41 | -2,503.66 | 14,422,735,202 | 1,711,739.986 | 39.714116562 | -80.7463748 |
| 21,100.00 | 91.00 | 329.81 | 11,598.09 | 7,450,83 | -2,553.94 | 14,422,821.623 | 1,711,689,703 | 39.714354290 | -80.7465528 |
| 21,200.00 | 91.00 | 329.81 | 11,596.35 | 7,537.25 | -2,604.22 | 14,422,908.044 | 1.711,639.420 | 39.714592018 | -80.746730 |
| 21,300.00 | 91.00 | 329.81 | 11,594,60 | 7,623,68 | -2,654.51 | 14,422,994.465 | 1,711,589.137 | 39.714829746 | -80.7469086 |
| 21,400.00 | 91.00 | 329.81 | 11,592.86 | 7,710.10 | -2,704.79 | 14,423,080.886 | 1,711,538.854 | 39,715067473 | -80.7470866 |
| 21,500.00 | 91.00 | 329.81 | 11,591.12 | 7,796.52 | -2,755.07 | 14,423,167.306 | 1,711,488.572 | 39.715305200 | -80.747264 |
| 21,600.00 | 91.00 | 329.81 | 11,589.38 | 7,882.94 | -2,805.35 | 14,423,253.727 | 1,711,438.289 | 39.715542927 | -80.7474424 |
| 21,700.00 | 91.00 | 329.81 | 11,587.64 | 7,969.36 | -2,855.64 | 14,423,340,148 | 1,711,388,006 | 39.715780653 | -80.7476204 |
| 21,800.00 | 91,00 | 329.81 | 11,585.89 | 8,055,78 | -2,905.92 | 14,423,426.569 | 1,711,337.723 | 39.716018380 | -80,747798 |
| 21,900.00 | 91.00 | 329.81 | 11,584.15 | 8,142.20 | -2,956.20 | 14,423,512,990 | 1,711,287.440 | 39.716256105 | -80.747976 |
| 22,000.00 | 91.00 | 329.81 | 11,582.41 | 8,228.62 | -3,006.49 | 14,423,599,411 | 1,711,237.157 | 39.716493831 | -80.7481542 |
| 22,100.00 | 91.00 | 329.81 | 11,580.67 | 8,315.04 | -3,056.77 | 14,423,685,831 | 1,711,186,874 | 39.716731557 | -80.7483322 |
| 22,200,00 | 91.00 | 329.81 | 11,578.93 | 8,401.46 | -3,107,05 | 14,423,772.252 | 1,711,136.592 | 39,716969282 | -80.748510 |
| 22,300.00 | 91.00 | 329.81 | 11,577.19 | 8,487.89 | -3,157.34 | 14,423,858,673 | 1,711,086.309 | 39,717207006 | -80.748688 |
| 22,400.00 | 91.00 | 329.81 | 11,575.44 | 8,574.31 | -3,207.62 | 14,423,945.094 | 1,711,036.026 | 39.717444731 | -80.7488660 |
| 22,500.00 | 91.00 | 329.81 | 11,573.70 | 8,660.73 | -3,257.90 | 14,424,031.515 | 1,710,985.743 | 39,717682455 | -80.7490440 |
| 22,600.00 | 91.00 | 329.81 | 11,571.96 | 8,747.15 | -3,308.18 | 14,424,117.936 | 1,710,935.460 | 39,717920179 | -80.749221 |
| 22,700.00 | 91.00 | 329.81 | 11,570.22 | 8,833.57 | -3,358.47 | 14,424,204.356 | 1,710,885.177 | 39,718157903 | -80.7493999 |
| 22,800.00 | 91.00 | 329.81 | 11,568.48 | 8,919.99 | -3,408.75 | 14,424,290.777 | 1,710,834.894 | 39.718395626 | -80.7495778 |
| 22,900.00 | 91.00 | 329,81 | 11,566.73 | 9,006,41 | -3,459,03 | 14,424,377,198 | 1,710,784.612 | 39.718633350 | -80.7497558 |
| 22,999.55 | 91.00 | 329,81 | 11,565,00 | 9,092.44 | -3,509.09 | 14,424,463,229 | 1.710,734,555 | 39.718870000 | -80.7499330 |

PBHL/TD 22999.55 MD 11565.00 TVD



Database:

DB_Dec2220_v16

Company:

Tug Hill Operating LLC

Project: Site:

Wetzel County, West Virginia (UTM17 NAD83)

Well:

Elmer N-17 HU (slot N)

Wellbore:

Original Hole

rev1 Design:

Local Co-ordinate Reference:

TVD Reference: MD Reference:

North Reference:

Survey Calculation Method:

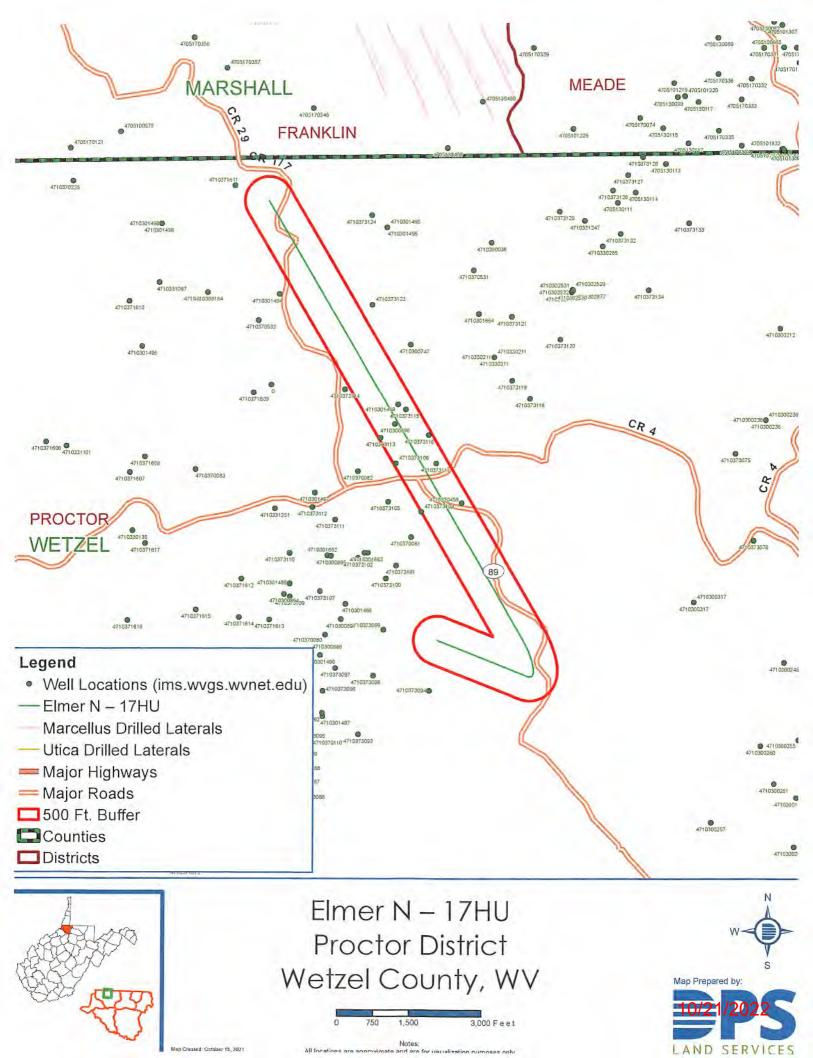
Well Elmer N-17 HU (slot N)

GL @ 1277.00ft GL @ 1277.00ft

Grid

| Design Targets | | | | | | | | | |
|---|------------------------|---------------------|----------------------------|------------------------|---------------------------|---------------------------|----------------|--------------|---------------|
| Target Name - hit/miss target - Shape | Dip Angle | Dip Dir. | TVD (ft) | +N/-S (ft) | +E/-W (ft) | Northing (usft) | Easting (usft) | Latitude | Longitude |
| Elmer N-17 HU BHL - plan hits target cer - Point | 0.00 nter | 0.00 | 11,565.00 | 9,092.44 | -3,509.09 | 14,424,463.229 | 1,710,734,555 | 39.718870000 | -80.749933000 |
| Elmer N-17 HU LP 50E - plan misses target - Point | 0.00 center by 8.09 | | 11,747.00 59ft MD (117 | 76.79 46.80 TVD, 72 | 1,745.91 2.72 N, 1738. | 14,415,447.596 92 E) | 1,715,989.546 | 39.694068589 | -80.731341247 |
| Elmer N-17 HU LP - plan misses target - Point | 0.00 center by 35.1 | 0.00 4ft at 1258 | 11,747.00 7.74ft MD (11 | 76.79 746.36 TVD, 9 | 1,695.91 94.45 N, 172 | 14,415,447.596 6.28 E) | 1,715,939.544 | 39.694069000 | -80.731519000 |

| Measured | Vertical | Local Coor | dinates | | |
|---------------|---------------|---------------|---------------|----------------------------------|--|
| Depth (ft) | Depth (ft) | +N/-S (ft) | +E/-W (ft) | Comment | |
| 3,202.00 | 3,202.00 | 0.00 | 0.00 | KOP Begin 2°/100' build | |
| 3,702.00 | 3,699.47 | -16.10 | 40.44 | Begin 10.00° tangent | |
| 7,258.57 | 7,202.00 | -244.55 | 614.22 | Begin 2°/100' build/turn | |
| 7,898.88 | 7,814.97 | -311.28 | 781.87 | Begin 22.81° tangent | |
| 10,919.08 | 10,599.05 | -744.18 | 1,869.56 | Begin 6°/100' build/turn | |
| 12,021.96 | 11,572.54 | -379.35 | 1,948.57 | Begin 8°/100' build/turn | |
| 12,553.87 | 11,746.95 | 65.18 | 1,743.31 | Begin 91.00° lateral | |
| 22,999.55 | 11.565.00 | 9.092.44 | -3.509.09 | PBHL/TD 22999.55 MD 11565.00 TVD | |



Area of Review

Sources of information to Support 35CSR8 - 5.11: 9.3 et seq.

Description of process to identify potential pathways for well communication during hydraulic fracturing activities.

Data Sources Reviewed:

- 1. Enverus and RS Energy Group Well Data service: Public nationwide data service that pulls directly from State agency Oil and Gas databases
- 2. Farm Maps
- 3. Topo Maps: Recent and older (contact WVGES)
- 4. Check with DPS

Contacted Adam Picard 724-485-9331, apicard@dpslandservices.com, DPS GIS (10/15/2021) to have him make maps of the wellbores with his information. DPS utilizes WVGES maps for their mapping seems it is the best publicly available. See attached map he provided.

Request maps for:

- 1. Wellbore with Enverus All Wells Layer
- 2. Map with Farm lines overlain and any well spots identified on Farm Maps
- 3. More recent (1970s vintage) topos and older topos

Discussion with Phil Dinterman WVGES GIS Department (7/15/2016)

- WVGES has plotted every well spot they have access to and are aware of with that contains a
 coordinate. 30000, 70000, and 90000 series wells are available via the WVGES online map. Some
 locations aren't great due to vintage and manipulation of maps through time
- 30000 series any well drilled prior to 1929 APIs were not assigned to original wells
- 70000 series Well spots pulled from old Farm line maps that the WVGES has access to
- 90000 series Any sources that the WVGES has access that shows a well spot but has no additional supporting information. DEP does not have 90000 series on their maps.
- There can be duplication between wells in the 3 series
- Phil indicated that other Operators are providing a screenshot of the WVGES map with their planned well and using that for permits

Wells within 500' Buffer

Note: Well spots depicted on Area of Review map are derived from State held coordinates. The spots may differ from those depicted on the Well Plat because

the Plat locations represent actual field surveyed locations. Please refer to the Plat for surveyed well spots.

| API Number | Operator Name | Total Depth | Perforated Fms | Producing zones not perforated | Is this well "known or reasonably expected to penetrate a depth that could be within the range of Fracture propagation"? 1000' is max limit I would assign to wells that might be within in range of fracture propagation | Comments |
|------------|---|-------------|-------------------|--------------------------------------|---|-------------------------------|
| 4710330458 | South Penn Oil (S. Penn Nat. Gas) | 3194' TVD | Gordon | unknown | No, the well is not deep enough to be within the expected fracture propagation from a Point Pleasant stimulation. Well is plugged. | Well was plugged 11/27/1943. |
| 4710373104 | unknown | unknown | unknown | unknown | Unknown but unlikely. The well likely represents an old shallow well that is too shallow to be affected by fracturing in the planned Point Pleasant well. | State records are incomplete. |
| 4710301489 | Perkins Oil and Gas, Inc. | unknown | unknown | unknown | Unknown but unlikely. The well likely represents an old shallow well that is too shallow to be affected by fracturing in the planned Point Pleasant well. | State records are incomplete. |
| 4710373106 | unknown | unknown | unknown | unknown | Unknown but unlikely. The well likely represents an old shallow well that is too shallow to be affected by fracturing in the planned Point Pleasant well. | State records are incomplete. |

| API Number | Operator Name | Total Depth | Perforated Fms | Producing zones not perforated | Is this well "known or reasonably expected to penetrate a depth that could be within the range of Fracture propagation"? 1000' is max limit I would assign to wells that might be within in range of fracture propagation | Comments |
|------------|------------------------------|-------------|-------------------|--------------------------------------|---|-------------------------------|
| 4710373113 | unknown | unknown | unknown | unknown | Unknown but unlikely. The well likely represents an old shallow well that is too shallow to be affected by fracturing in the planned Point Pleasant well. | State records are incomplete. |
| 4710373115 | unknown | unknown | unknown | unknown | Unknown but unlikely. The well likely represents an old shallow well that is too shallow to be affected by fracturing in the planned Point Pleasant well. | State records are incomplete. |
| 4710373116 | unknown | unknown | unknown | unknown | Unknown but unlikely. The well likely represents an old shallow well that is too shallow to be affected by fracturing in the planned Point Pleasant well. | State records are incomplete. |
| 4710373117 | unknown | unknown | unknown | unknown | Unknown but unlikely. The well likely represents an old shallow well that is too shallow to be affected by fracturing in the planned Point Pleasant well. | State records are incomplete. |
| 4710300896 | Perkins Oil and Gas, Inc. | unknown | unknown | unknown | Unknown but unlikely. The well likely represents an old shallow well that is too shallow to be affected by fracturing in the planned Point Pleasant well. | State records are incomplete. |

WV Geological & Economic Survey

Well: County = 103 Permit = 30458

Report Time: Tuesday, October 19, 2021 1:51:48 PM

Well Reassignment Information: Reassigned From

OLD_COUNTY OLD_PERMIT NEW_COUNTY NEW_PERMIT 103 70530 103 30458

Location Information: View Map

API COUNTY PERMIT TAX DISTRICT QUAD_75 QUAD_15 LAT_DD LON_DD UTME UTMN 4710330458 Wetzel 30458 Proctor Wileyville Littleton 39.701646 -80.735748 522654.4 4394677

There is no Bottom Hole Location data for this well

Owner Information:

API CMP_DT SUFFIX STATUS SURFACE_OWNER WELL_NUM CO_NUM LEASE LEASE_NUM MINERAL_OWN OPERATOR_AT_COMPLETION PROP_VD PROP_TRGT_FM TFM_EST_PR 4710330458 6/2/1900 Original Loc Completed H R Thompson 1 37822 unknown South Penn Oil (S. Penn Nat. Gas)

Completion Information:

API CMP_DT SPUD_DT ELEV DATUM FIELD DEEPEST_FM DEEPEST_FMT INITIAL_CLASS FINAL_CLASS TYPE RIG CMP_MTHD TVD TMD NEW_FTG KOD G_BEF G_AFT (
4710330458 6/2/1900 -l-l- 1437 Ground Level Cameron-Garner UDev undf.Ber/LoHURN Gordon Development Well unclassified Oil Cable Tool Nat/Open H 3194 3194 0 0

Pay/Show/Water Information:

APÍ CMP_DT ACTIVITY PRODUCT SECTION DEPTH_TOP FM_TOP DEPTH_BOT FM_BOT G_BEF G_AFT O_BEF O_AFT WATER_QNTY 4710330458 6/2/1900 Pay Oil Vertical 3176 Gordon 0 0

There is no Production Gas data for this well

There is no Production Oil data for this well ** some operators may have reported NGL under Oil

There is no Production NGL data for this well ** some operators may have reported NGL under Oil

There is no Production Water data for this well

Stratigraphy Information:

| API | SUFFIX | | | DEPTH_TOP | DEPTH_QUALITY | THICKNESS | THICKNESS QUALITY | ELEV | DATUM |
|------------|--------------|--------------------|-------------|-----------|---------------|-----------|-------------------|------|--------------|
| 4710330458 | Original Loc | Washington coal | Well Record | 726 | Reasonable | 4 | Reasonable | 1435 | Ground Level |
| 4710330458 | Original Loc | Sewickley coal | Well Record | 1060 | Reasonable | 7 | Reasonable | 1435 | Ground Level |
| 4710330458 | Original Loc | Pittsburgh coal | Well Record | 1155 | Reasonable | 6 | Reasonable | 1435 | Ground Level |
| 4710330458 | Original Loc | Big Lime | Well Record | 2232 | Reasonable | 38 | Reasonable | 1435 | Ground Level |
| 4710330458 | Original Loc | Big Injun (undiff) | Well Record | 2270 | Reasonable | 315 | Reasonable | 1435 | Ground Level |
| 4710330458 | Original Loc | Gordon Stray | Well Record | 3130 | Reasonable | 12 | Reasonable | 1435 | Ground Level |
| 4710330458 | Original Loc | Gordon | Well Record | 3173 | Reasonable | 7 | Reasonable | 1435 | Ground Level |

There is no Wireline (E-Log) data for this well

Plugging Information:

API PLG_DT DEPTH_PBT 4710330458 11/27/1943 0 WV Geological & Economic Survey

Well: County = 103 Permit = 73104

Report Time: Tuesday, October 19, 2021 1:52:14 PM

Location Information: View Map

API COUNTY PERMIT TAX_DISTRICT QUAD_75 QUAD_15 LAT_DD LON_DD UTME UTMN 4710373104 Wetzel 73104 Proctor Wileyville Littleton 39.701155 -80.738738 522398.2 4394621.8

There is no Bottom Hole Location data for this well

Owner Information:

API CMP_DT SUFFIX STATUS SURFACE_OWNER WELL_NUM CO_NUM LEASE LEASE_NUM MINERAL_OWN OPERATOR_AT_COMPLETION PROP_VD PROP_TRGT_FM TFM_EST_PR
4710373104 4/-/- unknown Prpty Map Nancy J Garner 25

Completion Information:

API CMP_DT SPUD_DT ELEV DATUM FIELD DEEPEST_FM DEEPEST_FMT INITIAL_CLASS FINAL_CLASS TYPE RIG CMP_MTHD TVD TMD NEW_FTG KOD G_BEF G_AFT O_BEF O_AFT NGL 4710373104 -/-/- -/-/- -/-/- -/-/- -/-/- -/-/- -/-/- -/-/- -/-/- -/-/-

WV Geological & Economic Survey:

Well: County = 103 Permit = 01489

Report Time: Tuesday, October 19, 2021 1:52:27 PM

Location Information: View Map

API COUNTY PERMIT TAX_DISTRICT QUAD_75 QUAD_15 LAT_DD LON_DD UTME UTMN 4710301489 Wetzel 1489 Proctor Wileyville Littleton 39.707252 -80.740437 522250.6 4395298

There is no Bottom Hole Location data for this well

Owner Information:

API CMP_DT SUFFIX STATUS SURFACE_OWNER WELL_NUM CO_NUM LEASE LEASE_NUM MINERAL_OWN OPERATOR_AT_COMPLETION PROP_VD PROP_TRGT_FM TFM_EST_PR 4710301489 -/-- Original Loc Completed Rachel Coffield 1 Perkins Oil and Gas, Inc.

Completion Information:

WV Geological & Economic Survey:

Well: County = 103 Permit = 73106

Report Time: Tuesday, October 19, 2021 1:52:46 PM

Location Information: View Map

API COUNTY PERMIT TAX_DISTRICT QUAD_75 QUAD_15 LAT_DD LON_DD UTME UTMN 4710373106 Wetzel 73106 Proctor Wileyville Littleton 39.703913 -80.740615 522236.4 4394927.4

There is no Bottom Hole Location data for this well

Owner Information:

Completion Information:

API CMP_DT SPUD_DT ELEV DATUM FIELD DEEPEST_FM DEEPEST_FMT INITIAL_CLASS FINAL_CLASS TYPE RIG CMP_MTHD TVD TMD NEW_FTG KOD G_BEF G_AFT O_BEF O_AFT NGL_4710373106 -I-I- -I-I-

WV Geological & Economic Survey:

Well: County = 103 Permit = 73113

Report Time: Tuesday, October 19, 2021 1:52:59 PM

Location Information: View Map

API COUNTY PERMIT TAX_DISTRICT QUAD_75 QUAD_15 LAT_DD LON_DD UTME UTMN 4710373113 Wetzel 73113 Proctor Wileyville Littleton 39.705364 -80.741741 522139.4 4395088.2

There is no Bottom Hole Location data for this well

Owner Information:

API CMP_DT SUFFIX STATUS SURFACE_OWNER WELL_NUM CO_NUM LEASE LEASE_NUM MINERAL_OWN OPERATOR_AT_COMPLETION PROP_VD PROP_TRGT_FM TFM_EST_PR 4710373113 -l-l- unknown Prpty Map W Garner 2

Completion Information:

API CMP_DT SPUD_DT ELEV DATUM FIELD DEEPEST_FM DEEPEST_FMT INITIAL_CLASS FINAL_CLASS TYPE RIG CMP_MTHD TVD TMD NEW_FTG KOD G_BEF G_AFT O_BEF O_AFT NGL_4710373113 -1-1- -1-1- unclassified unclassified

WV Geological & Economic Survey:

Well: County = 103 Permit = 73115

Report Time: Tuesday, October 19, 2021 1:53:12 PM

Location Information: View Map

API COUNTY PERMIT TAX_DISTRICT QUAD_75 QUAD_15 LAT_DD LON_DD UTME UTMN
4710373115 Wetzel 73115 Proctor Wileyville Littleton 39.70696 -80.739864 522299.8 4395265.8

There is no Bottom Hole Location data for this well

Owner Information:

API CMP_DT SUFFIX STATUS SURFACE_OWNER WELL_NUM CO_NUM LEASE LEASE_NUM MINERAL_OWN OPERATOR_AT_COMPLETION PROP_VD PROP_TRGT_FM TFM_EST_PR 4710373115 -/-- unknown Prpty Map Rachel Coffield 4 ------- unknown

Completion Information:

API CMP_DT SPUD_DT ELEV DATUM FIELD DEEPEST_FM DEEPEST_FMT INITIAL_CLASS FINAL_CLASS TYPE RIG CMP_MTHD TVD TMD NEW_FTG KOD G_BEF G_AFT O_BEF O_AFT NGL_4710373115 -1-1- -1-1- unclassified unclassified

WV Geological & Economic Survey:

Well: County = 103 Permit = 73116

Report Time: Tuesday, October 19, 2021 1:53:25 PM

Location Information: View Map

API COUNTY PERMIT TAX_DISTRICT QUAD_75 QUAD_15 LAT_DD LON_DD UTME UTMN 4710373116 Wetzel 73116 Proctor Wileyville Littleton 39.705509 -80.738175 522445.1 4395105.2

There is no Bottom Hole Location data for this well

Owner Information:

API CMP_DT SUFFIX STATUS SURFACE_OWNER WELL_NUM CO_NUM LEASE LEASE_NUM MINERAL_OWN OPERATOR_AT_COMPLETION PROP_VD PROP_TRGT_FM TFM_EST_PR 4710373116 -/-/- unknown Prpty Map Rachel Coffield 3 -------- unknown ---------

Completion Information:

API CMP_DT SPUD_DT ELEV DATUM FIELD DEEPEST_FM DEEPEST_FMT INITIAL_CLASS FINAL_CLASS TYPE RIG CMP_MTHD TVD TMD NEW_FTG KOD G_BEF G_AFT O_BEF O_AFT NGL_4710373116 -1-1- -1-1- unclassified unclassified

WV Geological & Economic Survey:

Well: County = 103 Permit = 73117

Report Time: Tuesday, October 19, 2021 1:53:40 PM

Location Information: View Map

API COUNTY PERMIT TAX_DISTRICT QUAD_75 QUAD_15 LAT_DD LON_DD UTME UTMN 4710373117 Welzel 73117 Proctor Wileyville Littleton 39.703912 -80.737611 522493.9 4394928.1

There is no Bottom Hole Location data for this well

Owner Information:

API CMP_DT SUFFIX STATUS SURFACE_OWNER WELL_NUM CO_NUM LEASE LEASE_NUM MINERAL_OWN OPERATOR_AT_COMPLETION PROP_VD PROP_TRGT_FM TFM_EST_PR
4710373117 -/-- unknown Prpty Map Coffield 31 ------- unknown --------

Completion Information:

WV Geological & Economic Survey.

Well: County = 103 Permit = 00896

Report Time: Tuesday, October 19, 2021 1:53:53 PM

Location Information: View Map

API COUNTY PERMIT TAX_DISTRICT QUAD_75 QUAD_15 LAT_DD LON_DD UTME UTMN 4710300896 Welzel 896 unknown urknown urknown unknown

There is no Bottom Hole Location data for this well

Owner Information:

API CMP_DT SUFFIX STATUS SURFACE OWNER WELL_NUM CO_NUM LEASE LEASE_NUM MINERAL_OWN OPERATOR_AT_COMPLETION PROP_VD PROP_TRGT_FM. TFM_EST_PR 4710300896 44- Original Loc Stat Book Rachael Coffield 1 Perkins Oil and Gas, Inc.

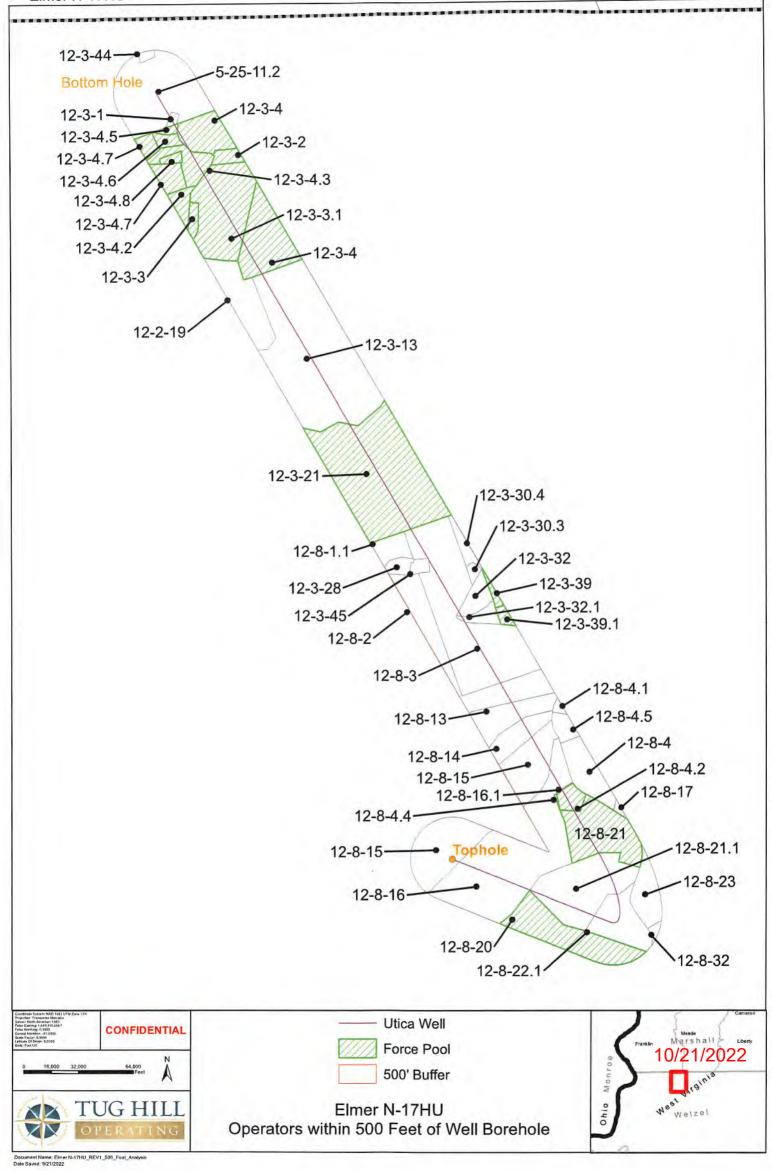
Completion Information:

API CMP_DT SPUD_DT ELEV DATUM FIELD
4710300896 -4-4- -4-4- Unname: DEEPEST_FM DEEPEST_FMT INITIAL_CLASS FINAL_CLASS TYPE unclassified unclassified not av not available unknown unkn

There is no Pay data for this well

| API | PRODUCING_OPERATOR | PRD_YEAR | ANN GAS | JAN | FEB | MAR | APR | MAY | JUN | JUL | AUG | SEP | OCT | NOV | DCM |
|------------|---------------------------|----------|---------|-----|-------|-----|-----|-----|-----|-----|-------|-------|-----|-----|-----|
| 4710300896 | Perkins Oil and Gas. Inc. | 1989 | 0 | 0 | 0 | 0 | 0 | .0 | 0 | 0 | 0 | 0 | 0 | 0 | 0 |
| 4710300896 | Perkins Oil and Gas, Inc. | 1990 | 0 | 0 | 0 | 0 | 0 | . 0 | 0 | 0 | 0 | . 0 | 0 | 0 | - 0 |
| 4710300896 | Perkins Oil and Gas. Inc. | 1991 | | | | | | | | | | | | | |
| 4710300896 | Perkins Oil and Gas. Inc. | 1992 | D | 0 | 0 | 0 | 0 | - 0 | .0 | 0 | - 0 | 0 | 0 | 0 | - 0 |
| 4710300896 | Perkins Oil and Gas, Inc. | 1993 | 0 | 0 | 0 | 0 | 0 | - 0 | 0 | 0 | 0 | 0 | 0 | 0 | 0 |
| 4710300896 | Perkins Oil and Gas, Inc. | 1994 | | | | | | | | | | | | | |
| 4710300896 | Perkins Oil and Gas, Inc. | 1995 | | | | | | | | | | | | | |
| 4710300896 | Perkins Oil and Gas, Inc. | 1996 | 186 | 0 | 0 | 0 | 0 | . 0 | 0 | 0 | 0 | 0 | 0 | 0 | 186 |
| 4710300896 | Perkins Oil and Gas, Inc. | 1997 | 978 | 178 | 259 | 0 | 0 | 251 | 50 | 0 | 0 | | 59 | 181 | . 0 |
| 4710300896 | Perkins Oil and Gas, Inc. | 1998 | 1.436 | 0 | 0 | 0 | 0 | 27 | 205 | 112 | 220 | 222 | 220 | 204 | 226 |
| 4710300896 | Perkins Oil and Gas, Inc. | 1999 | 2,382 | 319 | 188 | 280 | 200 | 187 | 47 | 123 | 215 | 219 | 186 | 220 | 198 |
| 4710300896 | Perkins Oil and Gas, Inc. | 2001 | 2.200 | 189 | 160 | 199 | 178 | 194 | 153 | 203 | 204 | 182 | 169 | 226 | 143 |
| 710300896 | Perkins Oil and Gas, Inc. | 2002 | 1.619 | 155 | 119 | 201 | 159 | 143 | 158 | 184 | 162 | 132 | 159 | 84 | 163 |
| 4710300896 | Perkins Oil and Gas, Inc. | 2003 | 1.651 | 122 | 109 | 163 | 162 | 159 | 155 | 175 | 166 | 177 | 159 | 2 | 102 |
| 4710300896 | Perkins Oil and Gas, Inc. | 2004 | 1.827 | 149 | 142 | 169 | 170 | 142 | 154 | 171 | 131 | 150 | 154 | 156 | 139 |
| 1710300896 | Perkins Oil and Gas, Inc. | 2005 | 1.589 | 141 | 118 | 107 | 137 | 140 | 139 | 83 | 147 | 143 | 135 | 159 | 140 |
| 710300896 | Perkins Oil and Gas, Inc. | 2006 | 1.538 | 123 | 90 | 141 | 113 | 136 | 133 | 141 | 143 | 135 | 138 | 125 | 120 |
| 4710300896 | Perkins Oil and Gas, Inc. | 2007 | 1.535 | 128 | 58 | 122 | 126 | 137 | 133 | 117 | 140 | 136 | 143 | 132 | 123 |
| 710300896 | Perkins Oil and Gas, Inc. | 2008 | 1,441 | 124 | 111 | 113 | 87 | 95 | 135 | 140 | 140 | 105 | 139 | 129 | 123 |
| | Perkins Oil and Gas, Inc. | 2009 | 1.366 | 107 | 107 | 117 | 107 | 127 | 129 | 128 | 136 | 4 | 133 | 146 | 125 |
| 1710300896 | Perkins Oil and Gas, Inc. | 2010 | 10.084 | 727 | 928 | 953 | 876 | 959 | 503 | 893 | 923 | 433 | 879 | 811 | 799 |
| | Perkins Oil and Gas, Inc. | 2011 | 10,396 | 511 | 818 | 887 | 929 | 999 | 631 | 988 | 976 | 1,095 | 845 | 724 | 793 |
| 710300896 | Perkins Oil and Gas, Inc. | 2012 | 9,289 | 900 | 764 | 829 | 595 | 776 | 685 | 649 | 881 | 793 | 872 | 780 | 765 |
| 1710300896 | Perkins Oil and Gas, Inc. | 2013 | 9.039 | 971 | 620 | 848 | 746 | 796 | 718 | 732 | 753 | 745 | 745 | 685 | 630 |
| 4710300896 | Perkins Oil and Gas, Inc. | 2014 | 9 640 | 714 | 698 | 729 | 846 | 826 | 813 | 269 | 737 | 786 | 824 | 998 | 801 |
| 1710300896 | Perkins Oil and Gas, Inc. | 2015 | 9,511 | 915 | 1,012 | 828 | 589 | 662 | 626 | 897 | 1,264 | 660 | 742 | 785 | 631 |
| 710300896 | Perkins Oil and Gas. Inc. | 2016 | 6.517 | 577 | 703 | 615 | 600 | 706 | 841 | 814 | 736 | 113 | 262 | 245 | 301 |
| 710300896 | Perkins Oil and Gas, Inc. | 2017 | 8,159 | 595 | 326 | 594 | 847 | 794 | 825 | 939 | 904 | 719 | 567 | 232 | 817 |
| 710300896 | Perkins Oil and Gas, Inc. | 2018 | 5.070 | 476 | 508 | 236 | 561 | 561 | 509 | 588 | 614 | 475 | 332 | 154 | 56 |
| 710300896 | Perkins Oil and Gas, Inc. | 2019 | 6.919 | 0 | 0 | . 0 | 495 | 930 | 658 | 942 | 518 | 745 | 682 | 941 | 908 |
| 4710300896 | Perkins Oil and Gas, Inc. | 2020 | 1,295 | 95 | 92 | 113 | 108 | 111 | 114 | 119 | 122 | 112 | 112 | 95 | 99 |

| API | PRODUCING_OPERATOR | | | JAN | FEB | MAR | APR | MAY | JUN | JUL | AUG | SEP | OCT | NOV | DCM |
|------------|---------------------------|------|-----|-----|-----|-----|-----|-----|-----|-----|-----|-----|-----|-----|-----|
| 4710300896 | Perkins Oil and Gas, Inc. | 1989 | 0 | 0 | 0 | 0 | 0 | Û | 0 | 0 | 0 | 0 | 0 | 0 | 0 |
| 4710300896 | Perkins Oil and Gas, Inc. | 1990 | 0 | 0 | 0 | 0 | 0 | 0 | 0 | 0 | 0 | 0 | 0 | 0 | 0 |
| 4710300896 | Perkins Oil and Gas, Inc. | 1991 | | | | | | | | | | | | | |
| 1710300896 | Perkins Oil and Gas, Inc. | 1992 | 0 | 0 | .0 | .0 | 0 | 0 | 0 | 0 | 0 | 0 | .0 | 0 | 0 |
| 710300896 | Perkins Oil and Gas, Inc. | 1993 | 0 | 0 | 0 | . 0 | 0 | 0 | 0 | 0 | 0 | - 0 | 0 | 0 | 0 |
| 710300896 | Perkins Oil and Gas, Inc. | 1994 | | | | | | | | | | | | | |
| 710300896 | Perkins Oil and Gas, Inc. | 1995 | 23 | | | | | | | | | | | | 20 |
| 710300896 | Perkins Oil and Gas, Inc. | 1996 | 25 | 0 | - 0 | 0 | 0. | 0 | 0 | 0 | 0 | G | 0 | 0 | 25 |
| 710300896 | Perkins Oil and Gas, Inc. | 1997 | 102 | 6 | 85 | 5 | O. | 0 | 0 | . 0 | 0 | 0 | 0 | 6 | - 0 |
| 710300896 | Perkins Oil and Gas, Inc. | 1998 | 83 | 0 | .0 | 5 | 6 | 0 | 0 | 0 | 77 | 0 | 0 | 0 | 6 |
| 710300896 | Perkins Oil and Gas, Inc. | 1999 | 268 | 6 | 84 | - 5 | 0 | 81 | 5 | 0 | | 0 | 0 | 80 | 7 |
| 710300896 | Perkins Oil and Gas, Inc. | 2001 | 19 | 7 | 0 | | 0 | 7 | 0 | 0 | 0 | 0 | 5 | 0 | 0 |
| 710300896 | Perkins Oil and Gas, Inc. | 2002 | 264 | 85 | - 0 | 6 | | 83 | 0 | 600 | 0 | 73 | 0 | 0 | 6 |
| 710300896 | Perkins Oil and Gas, Inc. | 2003 | 181 | 0 | 6 | 82 | 6 | 0 | 5 0 | - 0 | 6 | 81 | 0 | 0 | 0 |
| 710300896 | Perkins Oil and Gas, Inc. | 2004 | 183 | 5 | 0 | 5 | 82 | 0 | 5 | 0 | 0 | 5 | 81 | 0 | 0 |
| 710300896 | Perkins Oil and Gas, Inc. | 2005 | 178 | 0 | - 5 | 0 | 81 | 5 | 0 | 0 | 0 | 0 | 82 | 0 | 5 |
| 1710300896 | Perkins Oil and Gas, Inc. | 2006 | 171 | | 79 | 5 | 0 | 0 | | 0 | 82 | 0 | 0 | 5 | 0 |
| 710300896 | Perkins Oil and Gas, Inc. | 2007 | 167 | | 0 | 81 | 0 | 0 | | 0 | 79 | 0. | 0 | 0 | 0 |
| 710300896 | Perkins Oil and Gas, Inc. | 2008 | | -84 | 0 | 4 | 0 | 0 | 0 | 77 | 0 | 0 | 4 | 0 | 0 |
| 710300896 | Perkins Oll and Gas, Inc. | 2009 | 170 | 4 | 0 | 81 | 4 | 0 | 0 | 0 | 81 | 0 | 0 | 0 | 0 |
| 710300896 | Perkins Oil and Gas, Inc. | 2010 | | | 0 | 83 | .0 | 0 | 0 | 4 | | 75 | 0 | 0 | 0 |
| 710300896 | Perkins Oil and Gas, Inc. | 2011 | 153 | .0 | 3 | 0 | 0 | 4 | 64 | | | 0 | 78 | 4 | 0 |
| | Perkins Oil and Gas, Inc. | 2012 | | .0 | - 5 | | 0 | 0 | .0 | 0 | | 0 | 0 | 0 | 0 |
| 710300896 | Perkins Oil and Gas, Inc. | 2013 | 148 | 79 | 0 | 0 | 0 | 0 | 69 | 0 | 0 | 0 | 0 | 0 | 0 |
| | Perkins Oil and Gas, Inc. | 2014 | 237 | 72 | 0 | 0 | 0 | 84 | 0 | 0 | 0 | .0 | 0 | 0 | 81 |
| 710300396 | Perkins Oil and Gas, Inc. | 2015 | 84 | 0 | 0 | 0 | -4 | 0 | 0 | 30 | 0 | 0 | 0 | 0 | 0 |
| 710300896 | Perkins Oil and Gas, Inc. | 2016 | 158 | | 75 | 4 | | | | 79 | | | | | |
| | Perkins Oil and Gas, Inc. | 2017 | | | | | 80 | | | | | | 79 | | |
| | Perkins Oil and Gas, Inc. | 2018 | | Û | 0 | 0 | 0 | 81 | 0 | 0 | 0 | 0 | 0 | 0 | 0 |
| | Perkins Oil and Gas, Inc. | 2019 | | | 0 | 0 | 0 | 0 | 79 | 0 | 0 | 0 | 0 | 0 | 0 |
| 710300896 | Perkins Oil and Gas. Inc. | 2020 | 138 | - 0 | - 0 | 58 | 0 | . 0 | 0 | 0 | 0 | - 0 | 70 | 0 | 0 |



| COUNTY | DISTRICT | TMP | MINERAL OWNER OR LESSEE | ADDRESS |
|-----------------------|-------------|-------------|--|--------------------------------|
| | | | | 1320 S. University Blvd |
| | | | | Suite 500 |
| WETZEL | PROCTOR | 12-2-19 | TH EXPLORATION, LLC | Fort Worth, TX 76107 |
| WEIZEE | 111001011 | | | 1320 S. University Blvd |
| | | | | Suite 500 |
| WETZEL | PROCTOR | 12-3-1 | TH EXPLORATION, LLC | Fort Worth, TX 76107 |
| VVLIZEE | ritocrok | 1231 | III LA LOUMING LEG | 1320 S. University Blvd |
| | | | | Suite 500 |
| WETZEL | PROCTOR | 12-3-2 | TH EXPLORATION, LLC | Fort Worth, TX 76107 |
| WLIZEL | TROCTOR | 1232 | 111 231 2010 (11011) 220 | 1320 S. University Blvd |
| | | | | Suite 500 |
| WETZEL | PROCTOR | 12-3-3 | TH EXPLORATION, LLC | Fort Worth, TX 76107 |
| VVLIZEE | TROCTOR | 1200 | 111 221 2011 11013, 220 | 1320 S. University Blvd |
| | | | | Suite 500 |
| WETZEL | PROCTOR | 12-3-3.1 | TH EXPLORATION, LLC | Fort Worth, TX 76107 |
| VVETZEL | PROCTOR | 12-3-3.1 | THE EXILONATION, ELE | 1320 S. University Blvd |
| | | | | Suite 500 |
| WETZEL | PROCTOR | 12-3-4 | TH EXPLORATION, LLC | Fort Worth, TX 76107 |
| VVCIZEL | PROCIOR | 12-3-4 | TH LAF LORATION, LLC | 1320 S. University Blvd |
| | | | | Suite 500 |
| \A/F#7F1 | DROCTOR | 12242 | TH EVELOPATION II C | Fort Worth, TX 76107 |
| WETZEL | PROCTOR | 12-3-4.2 | TH EXPLORATION, LLC | 1320 S. University Blvd |
| | | | | Suite 500 |
| | PROCTOR | 12242 | THEY DIODATION HIS | Fort Worth, TX 76107 |
| WETZEL | PROCTOR | 12-3-4.3 | TH EXPLORATION, LLC | |
| | | | | 1320 S. University Blvd |
| | | | | Suite 500 |
| WETZEL | PROCTOR | 12-3-4.5 | TH EXPLORATION, LLC | Fort Worth, TX 76107 |
| | | | | 1320 S. University Blvd |
| | | | | Suite 500 |
| WETZEL | PROCTOR | 12-3-4.6 | TH EXPLORATION, LLC | Fort Worth, TX 76107 |
| | | | | 1320 S. University Blvd |
| | | | | Suite 500 |
| WETZEL | PROCTOR | 12-3-4.7 | TH EXPLORATION, LLC | Fort Worth, TX 76107 |
| | | | | 1320 S. University Blvd |
| | | | | Suite 500 |
| WETZEL | PROCTOR | 12-3-4.8 | TH EXPLORATION, LLC | Fort Worth, TX 76107 |
| | | | | 1320 S. University Blvd |
| | | | | Suite 500 |
| WETZEL | PROCTOR | 12-3-13 | TH EXPLORATION, LLC | Fort Worth, TX 76107 |
| | | | | 1320 S. University Blvd |
| | | | | Suite 500 |
| WETZEL | PROCTOR | 12-3-21 | TH EXPLORATION, LLC | Fort Worth, TX 76107 |
| | | | COLUMBIA GAS | 1700 MacCorkle Ave SE |
| WETZEL | PROCTOR | 12-3-21 | TRANSMISSION LLC | Charleston, WV 25314 |
| - | | | | 1320 S. University Blvd |
| | | | | Suite 500 |
| WETZEL | PROCTOR | 12-3-28 | TH EXPLORATION, LLC | Fort Worth, TX 76107 |
| | | | | 1320 S. University Blvd |
| | | 1 | | Suite 500 |
| WETZEL | PROCTOR | 12-3-30.3 | TH EXPLORATION, LLC | Fort Worth, TX 76107 |
| | | | , | 1320 S. University Blvd |
| | | | | Suite 500 |
| WETZEL | PROCTOR | 12-3-30.4 | TH EXPLORATION, LLC | Fort Worth, TX 76107 |
| ., | | | | 1320 S. University Blyd /21/20 |
| | | 1 | | Suite 500 |
| WETZEL | PROCTOR | 12-3-32 | TH EXPLORATION, LLC | Fort Worth, TX 76107 |
| · · · · · · · · · · · | | 12.552 | THE LOWING LEG | 1320 S. University Blvd |
| | | | | Suite 500 |
| WETZEL | PROCTOR | 12-3-32.1 | TH EXPLORATION, LLC | Fort Worth, TX 76107 |
| | 1 . 1.00101 | 1 22 3 32.1 | THE PARTIES AND THE PARTIES AN | 1. 510 Wording 17, 70107 |

| | T | | | 1320 S. University Blvd |
|-------------------|----------|---------|----------------------------|---------------------------------|
| | | | | Suite 500 |
| \4/CT7F1 | DROCTOR | 12 2 20 | TH EXPLORATION, LLC | Fort Worth, TX 76107 |
| WETZEL | PROCTOR | 12-3-39 | TH EXPLORATION, ELC | Port Worth, 1X 70107 |
| | | | CONKLIN CENTER FOR THE | 405 White Street |
| \A/ET7E1 | DDOCTOR | 12 2 20 | MULTI-HANDICAPPED BLIND | Daytona Beach, FL 32114 |
| WETZEL | PROCTOR | 12-3-39 | MOETI-HANDICAFFED BLIND | 106 Concord Drive |
| \.(CT75) | PROCTOR | 12 2 20 | JAMI PAZUCHANICS | Canonsburg, PA 15317 |
| WETZEL | PROCTOR | 12-3-39 | DWG OIL AND GAS | 356 Nicholson Loop Road |
| | PROCTOR | 12 2 20 | | Morgantown, WV 26508 |
| WETZEL | PROCTOR | 12-3-39 | ACQUISITIONS LLC | Worgantown, WV 20300 |
| | Ì | | UNKNOWN OR MISSING HEIRS | |
| | простор | 42.2.20 | | Unknown |
| WETZEL | PROCTOR | 12-3-39 | OF ELIZABETH M GENTRY | 3502 Plaudit Place |
| | | 40.00 | LIEBAAAN EUGENE GOEELELD | |
| WETZEL | PROCTOR | 12-3-39 | HERMAN EUGENE COFFIELD | Owensboro, KY 42303 |
| | | | HUMANE SOCIETY | 257 Bardy Avenue South |
| | | | ENVIRONMENTAL DEFENSE | 257 Park Avenue South |
| WETZEL | PROCTOR | 12-3-39 | FUND | New York, NY 10010 |
| | | | l | 2538 Tam O Shanter Dr NW |
| WETZEL | PROCTOR | 12-3-39 | MARY JANE BARTOLO | Cleveland, TN 37312 |
| | | | | 911 Chestnut Road |
| WETZEL | PROCTOR | 12-3-39 | JANICE BOGESS WESTERMAN | Charleston, WV 25314 |
| | | ļ | | 874 Gary Barnard Road |
| WETZEL | PROCTOR | 12-3-39 | LINDA L. ARCHER | Cobbtown, GA 30420 |
| | | | | 1563 Harold Sikes Road |
| WETZEL | PROCTOR | 12-3-39 | GARY ARCHER | Claxton, GA 30417 |
| | | | JODIE MULLENS AKA GRETA JO | |
| WETZEL | PROCTOR | 12-3-39 | MULLENS | Missing & Unlocatable |
| | | | | 3889 County Road |
| | | | | APT 26 |
| WETZEL | PROCTOR | 12-3-39 | JOHN J COFFIELD | Wadley, AL 36276 |
| | | | | 29 West Main Street |
| WETZEL | PROCTOR | 12-3-39 | JOSEPHINE E REYNOLDS | Fordsville, KY 42343 |
| | | | JOYCE ANN DOUGHERTY AND | 4277 Livorn Loop |
| WETZEL | PROCTOR | 12-3-39 | ROBERT L DOUGHERTY | Myrtle Beach, SC 29579 |
| | | | | P.O. Box 326 |
| | | | | 60 Mansel Drive |
| WETZEL | PROCTOR | 12-3-39 | JULIE GARBER | Landing, NJ 07850 |
| | | | KAREN SUE GRAY AND JAMES | 174 Idabelle Avenue |
| WETZEL | PROCTOR | 12-3-39 | EDWARD GRAY JR | Wheeling WV 26003-5063 |
| | | | | 4996 Sable Pine Cir |
| | | | | Apt A1 |
| WETZEL | PROCTOR | 12-3-39 | KATHI DAVIDSON | West Palm Beach, FL 33417 |
| | | | | 17 Ironwood Road |
| WETZEL | PROCTOR | 12-3-39 | KATHRYN MCKINNON | Morristown, NJ 07960 |
| | 1 | | | , |
| | | | | 76 Thomas Lane |
| WETZEL | PROCTOR | 12-3-39 | LAWRENCE P LEMON | New Martinsville, WV 26155 |
| - V to 1 to to to | | 12 3 33 | | |
| | | | | 767 4th Street |
| WETZEL | PROCTOR | 12-3-39 | LEE ANN HORN | New Martinsville, WV 26155 |
| VVLIZEL | FROCION | 12-3-39 | LEE AIM HORIA | 2122 Union Hill |
| WETZEL | PROCTOR | 12-3-39 | SANDY L BEHREMS | Triadelphia, WV 26059 |
| VV LIZEL | I ROCTOR | 12-3-33 | SAMOLE DEHICINIS | Thadelpina, WV 20033 |
| | | | | 2546 National Board Ant 200 |
| WETZEL | PROCTOR | 12 2 20 | DAVID E HINEBAAAN | 2546 National Road, Apt 3092022 |
| VVCIZEL | PROCIUR | 12-3-39 | DAVID E HINERMAN | Wheeling, WV 26003 |
| | | | MEMORIAL CEMETERY | 353 Duam Street |
| \ <i>\\E</i> T7E1 | PROCEED | 12 2 20 | ASSOCIATION (WILLIAMS | 253 Duerr Street |
| WETZEL | PROCTOR | 12-3-39 | CEMETERY) | New Martinsville, WV 26155 |
| \A/CT7C! | DECCTOR | 12.2.22 | NELLIE I HANAGONIO | 3607 Sunset Drive |
| WETZEL | PROCTOR | 12-3-39 | NELLIE L HAWKINS | Homestead, PA 15120 |

| | | | | 186 General Cleburn Drive |
|---|--------------------|------------------------|----------------------------|---|
| | DDCCTC5 | 12.2.22 | DICHARD M COEFIELD | Richmond, KY 40475 |
| WETZEL | PROCTOR | 12-3-39 | RICHARD M COFFIELD | 2001 Cook Mill Road |
| | | | | |
| WETZEL | PROCTOR | 12-3-39 | ROBERT JOHN WEISHAUPT | Dandridge, TN 37725 302 Richmond Street |
| | | | | |
| WETZEL | PROCTOR | 12-3-39 | ROBERT T COFFIELD | Lancaster, KY 40444 |
| | | | | 573 Whippoorwill Trl |
| WETZEL | PROCTOR | 12-3-39 | RONALD LOUIS HAWKINS | West Palm Beach, FL 33411 |
| | | | | 4000 M/Su do au Du |
| | | | RUSTY HAWKINS AKA RUSS LEE | |
| WETZEL | PROCTOR | 12-3-39 | HAWKINS | North Palm Beach, FL 33408 |
| | | | | 8104 Sprocket Lane |
| WETZEL | PROCTOR | 12-3-39 | SUSAN C CLARK | Charleston, SC 29406 |
| | | | | 4854 Highlands Place Dr |
| | | | | Lakeland, FL 33813 |
| | | | | PO Box 6924 |
| WETZEL | PROCTOR | 12-3-39 | TERRY R CORN | Lakeland, FL 33807 |
| | | | | |
| | | | THE FIRST CHURCH OF CHRIST | 250 Massachusetts AVE |
| WETZEL | PROCTOR | 12-3-39 | SCIENTIST, MASSACHUSETTS | Boston, MA 02115 |
| | | | | |
| | | | HARLIE IKE CORN UNKNOWN | |
| WETZEL | PROCTOR | 12-3-39 | HEIRS AND ASSIGNS | Unknown |
| | | | | 1515 Victoria Woods |
| WETZEL | PROCTOR | 12-3-39 | RAMONA MILTON | Hiawassee, GA 30546 |
| | | | | PO Box 293236 |
| WETZEL | PROCTOR | 12-3-39 | HAROLD COFFIELD, JR. | Phelan, CA 92329 |
| | | | | 94 Country Lane |
| WETZEL | PROCTOR | 12-3-39 | ROXANNA MILLER | Sedona, AZ 86336 |
| | | | | 6835 Oak Lane |
| WETZEL | PROCTOR | 12-3-39 | JAMES J. COFFIELD | Placerville, CA 95667 |
| | | | | 39627 Bouquet Canyon Rd |
| WETZEL | PROCTOR | 12-3-39 | REBECCA HAUGEN | Leona Valley, CA 93351 |
| *************************************** | 1 11001011 | | | 4546 Winkler Avenue |
| | | | | Unit 104 |
| WETZEL | PROCTOR | 12-3-39 | THEODORE HAWKINS | Fort Myers, FL 33966 |
| WEIZEL | PROCION | 12-3-39 | THOMAS ROOS POTTS AND | 911 Chestnut RD |
| \A/CT7C | DDOCTOR | 12 2 20 | SUSAN POTTS | Charleston, WV 25314 |
| WETZEL | PROCTOR | 12-3-39 | SUSAN PUTTS | 1320 S. University Blvd |
| | | | | 1 |
| | | 400004 | | Suite 500 |
| WETZEL | PROCTOR | 12-3-39.1 | TH EXPLORATION, LLC | Fort Worth, TX 76107 |
| | | | CONVINCENTED FOR THE | AOE White ST |
| | DD 0 000 | 40000 | CONKLIN CENTER FOR THE | 405 White ST |
| WETZEL | PROCTOR | 12-3-39.1 | MULTI-HANDICAPPED BLIND | Daytona Beach, FL 32114 |
| | | | | 116 Dinsmore St., Belle |
| WETZEL | PROCTOR | 12-3-39.1 | JAMI PAZUCHANICS | Vernon, PA 15012-2602 |
| | | | DWG OIL AND GAS | 356 Nicholson Loop Road |
| WETZEL | PROCTOR | 12-3-39.1 | ACQUISITIONS LLC | Morgantown, WV 26508 |
| | | | | |
| | | | UNKNOWN OR MISSING HEIRS | |
| WETZEL | PROCTOR | 12-3-39.1 | OF ELIZABETH M GENTRY | Unknown |
| | | | | 3502 Plaudit Place |
| \A/ET7E1 | PROCTOR | 12-3-39.1 | HERMAN EUGENE COFFIELD | Owensboro, KY 42303 |
| WETZEL | | | HUMANE SOCIETY | |
| VVEIZEL | 1 | | ENVIRONMENTAL DEFENSE | 257 Park Avenue South |
| WEIZEL | | | | |
| WETZEL | PROCTOR | 12-3-39.1 | FUND | New York, NY 10010 10/2 1/202 |
| | PROCTOR | 12-3-39.1 | | New York, NY 10010 10/2 1/202 2538 Tam O Shanter Dr NW |
| | PROCTOR PROCTOR | 12-3-39.1 12-3-39.1 | | New York, NY 10010 |
| WETZEL | | | FUND | 2538 Tam O Shanter Dr NW |

| | | | | 874 Gary Barnard Road |
|----------------------|--------------------|---------------------------------------|---|--|
| \./ET-76. | DROCTOR | 12 2 20 1 | LINDA L. ARCHER | Cobbtown, GA 30420 |
| WETZEL | PROCTOR | 12-3-39.1 | LINDA L. ARCHER | 1563 Harold Sikes Road |
| | | 42.2.20.4 | CARY ARCHER | Claxton, GA 30417 |
| WETZEL | PROCTOR | 12-3-39.1 | GARY ARCHER JODIE MULLENS AKA GRETA JO | 1849 Cottage Grove Road |
| | | 42 2 20 4 | | Tallahassee, FL 32303 |
| WETZEL | PROCTOR | 12-3-39.1 | MULLENS | 3889 County Road |
| | | | | APT 26 |
| | | 40000 | LOUIN L COFFIELD | |
| WETZEL | PROCTOR | 12-3-39.1 | JOHN J COFFIELD | Wadley, AL 36276 29 West Main Street |
| | | 400004 | LOCEDIUNE E DEVALOURS | |
| WETZEL | PROCTOR | 12-3-39.1 | JOSEPHINE E REYNOLDS | Fordsville, KY 42343 |
| | | | JOYCE ANN DOUGHERTY AND | 4277 Livorn Loop |
| WETZEL | PROCTOR | 12-3-39.1 | ROBERT L DOUGHERTY | Myrtle Beach, SC 29579 |
| | | | | P.O. Box 326 |
| | | | | 60 Mansel Drive |
| WETZEL | PROCTOR | 12-3-39.1 | JULIE GARBER | Landing, NJ 07850 |
| | | | KAREN SUE GRAY AND JAMES | 174 Idabelle Avenue |
| WETZEL | PROCTOR | 12-3-39.1 | EDWARD GRAY JR | Wheeling WV 26003-5063 |
| | | | | 4996 Sable Pine Cir |
| | | | | Apt A1 |
| WETZEL | PROCTOR | 12-3-39.1 | KATHI DAVIDSON | West Palm Beach, FL 33417 |
| | | | | 17 Ironwood Road |
| WETZEL | PROCTOR | 12-3-39.1 | KATHRYN MCKINNON | Morristown, NJ 07960 |
| | | | | |
| | | | | 76 Thomas Lane |
| WETZEL | PROCTOR | 12-3-39.1 | LAWRENCE P LEMON | New Martinsville, WV 26155 |
| | | | | |
| | | | | 767 4th Street |
| WETZEL | PROCTOR | 12-3-39.1 | LEE ANN HORN | New Martinsville, WV 26155 |
| | | | | 2122 Union Hill |
| WETZEL | PROCTOR | 12-3-39.1 | SANDY L BEHREMS | Triadelphia, WV 26059 |
| | | | | |
| | | | | 2546 National Road, Apt 309 |
| WETZEL | PROCTOR | 12-3-39.1 | DAVID E HINERMAN | Wheeling, WV 26003 |
| | | | MEMORIAL CEMETERY | |
| | | | ASSOCIATION (WILLIAMS | 253 Duerr Street |
| WETZEL | PROCTOR | 12-3-39.1 | CEMETERY) | New Martinsville, WV 26155 |
| | | | | 3607 Sunset Drive |
| WETZEL | PROCTOR | 12-3-39.1 | NELLIE L HAWKINS | Homestead, PA 15120 |
| | | | | 186 General Cleburn Drive |
| WETZEL | PROCTOR | 12-3-39.1 | RICHARD M COFFIELD | Richmond, KY 40475 |
| | | | | 2001 Cook Mill Road |
| WETZEL | PROCTOR | 12-3-39.1 | ROBERT JOHN WEISHAUPT | Dandridge, TN 37725 |
| | | | | 302 Richmond Street |
| | | | • | |
| WFT7FI I | PROCTOR | 12-3-39 1 | ROBERT T COFFIELD | |
| WETZEL | PROCTOR | 12-3-39.1 | ROBERT T COFFIELD | Lancaster, KY 40444 |
| | | · · · · · · · · · · · · · · · · · · · | | Lancaster, KY 40444 573 Whippoorwill Trl |
| WETZEL | PROCTOR PROCTOR | 12-3-39.1 12-3-39.1 | ROBERT T COFFIELD RONALD LOUIS HAWKINS | Lancaster, KY 40444 |
| | | · · · · · · · · · · · · · · · · · · · | RONALD LOUIS HAWKINS | Lancaster, KY 40444 573 Whippoorwill Trl West Palm Beach, FL 33411 |
| WETZEL | PROCTOR | 12-3-39.1 | RONALD LOUIS HAWKINS RUSTY HAWKINS AKA RUSS LEE | Lancaster, KY 40444 573 Whippoorwill Trl West Palm Beach, FL 33411 1838 Windsor Dr |
| | | · · · · · · · · · · · · · · · · · · · | RONALD LOUIS HAWKINS | Lancaster, KY 40444 573 Whippoorwill Trl West Palm Beach, FL 33411 1838 Windsor Dr North Palm Beach, FL 33408 |
| WETZEL | PROCTOR PROCTOR | 12-3-39.1 | RONALD LOUIS HAWKINS RUSTY HAWKINS AKA RUSS LEE HAWKINS | Lancaster, KY 40444 573 Whippoorwill Trl West Palm Beach, FL 33411 1838 Windsor Dr North Palm Beach, FL 33408 8104 Sprocket Lane |
| WETZEL | PROCTOR | 12-3-39.1 | RONALD LOUIS HAWKINS RUSTY HAWKINS AKA RUSS LEE | Lancaster, KY 40444 573 Whippoorwill Trl West Palm Beach, FL 33411 1838 Windsor Dr North Palm Beach, FL 33408 8104 Sprocket Lane Charleston, SC 29406 |
| WETZEL | PROCTOR PROCTOR | 12-3-39.1 | RONALD LOUIS HAWKINS RUSTY HAWKINS AKA RUSS LEE HAWKINS | Lancaster, KY 40444 573 Whippoorwill Trl West Palm Beach, FL 33411 1838 Windsor Dr North Palm Beach, FL 33408 8104 Sprocket Lane Charleston, SC 29406 4854 Highlands Place Dr |
| WETZEL | PROCTOR PROCTOR | 12-3-39.1 | RONALD LOUIS HAWKINS RUSTY HAWKINS AKA RUSS LEE HAWKINS | Lancaster, KY 40444 573 Whippoorwill Trl West Palm Beach, FL 33411 1838 Windsor Dr North Palm Beach, FL 33408 8104 Sprocket Lane Charleston, SC 29406 4854 Highlands Place Dr Lakeland, FL 33813 |
| WETZEL WETZEL WETZEL | PROCTOR PROCTOR | 12-3-39.1 12-3-39.1 12-3-39.1 | RONALD LOUIS HAWKINS RUSTY HAWKINS AKA RUSS LEE HAWKINS SUSAN C CLARK | Lancaster, KY 40444 573 Whippoorwill Trl West Palm Beach, FL 33411 1838 Windsor Dr North Palm Beach, FL 33408 8104 Sprocket Lane Charleston, SC 29406 4854 Highlands Place Dr Lakeland, FL 33813 PO Box 6924 |
| WETZEL | PROCTOR PROCTOR | 12-3-39.1 | RONALD LOUIS HAWKINS RUSTY HAWKINS AKA RUSS LEE HAWKINS | Lancaster, KY 40444 573 Whippoorwill Trl West Palm Beach, FL 33411 1838 Windsor Dr North Palm Beach, FL 33408 8104 Sprocket Lane Charleston, SC 29406 4854 Highlands Place Dr Lakeland, FL 33813 |
| WETZEL WETZEL WETZEL | PROCTOR PROCTOR | 12-3-39.1 12-3-39.1 12-3-39.1 | RONALD LOUIS HAWKINS RUSTY HAWKINS AKA RUSS LEE HAWKINS SUSAN C CLARK TERRY R CORN | Lancaster, KY 40444 573 Whippoorwill Trl West Palm Beach, FL 33411 1838 Windsor Dr North Palm Beach, FL 33408 8104 Sprocket Lane Charleston, SC 29406 4854 Highlands Place Dr Lakeland, FL 33813 PO Box 6924 Lakeland, FL 33807 |
| WETZEL WETZEL WETZEL | PROCTOR PROCTOR | 12-3-39.1 12-3-39.1 12-3-39.1 | RONALD LOUIS HAWKINS RUSTY HAWKINS AKA RUSS LEE HAWKINS SUSAN C CLARK | Lancaster, KY 40444 573 Whippoorwill Trl West Palm Beach, FL 33411 1838 Windsor Dr North Palm Beach, FL 33408 8104 Sprocket Lane Charleston, SC 29406 4854 Highlands Place Dr Lakeland, FL 33813 PO Box 6924 |

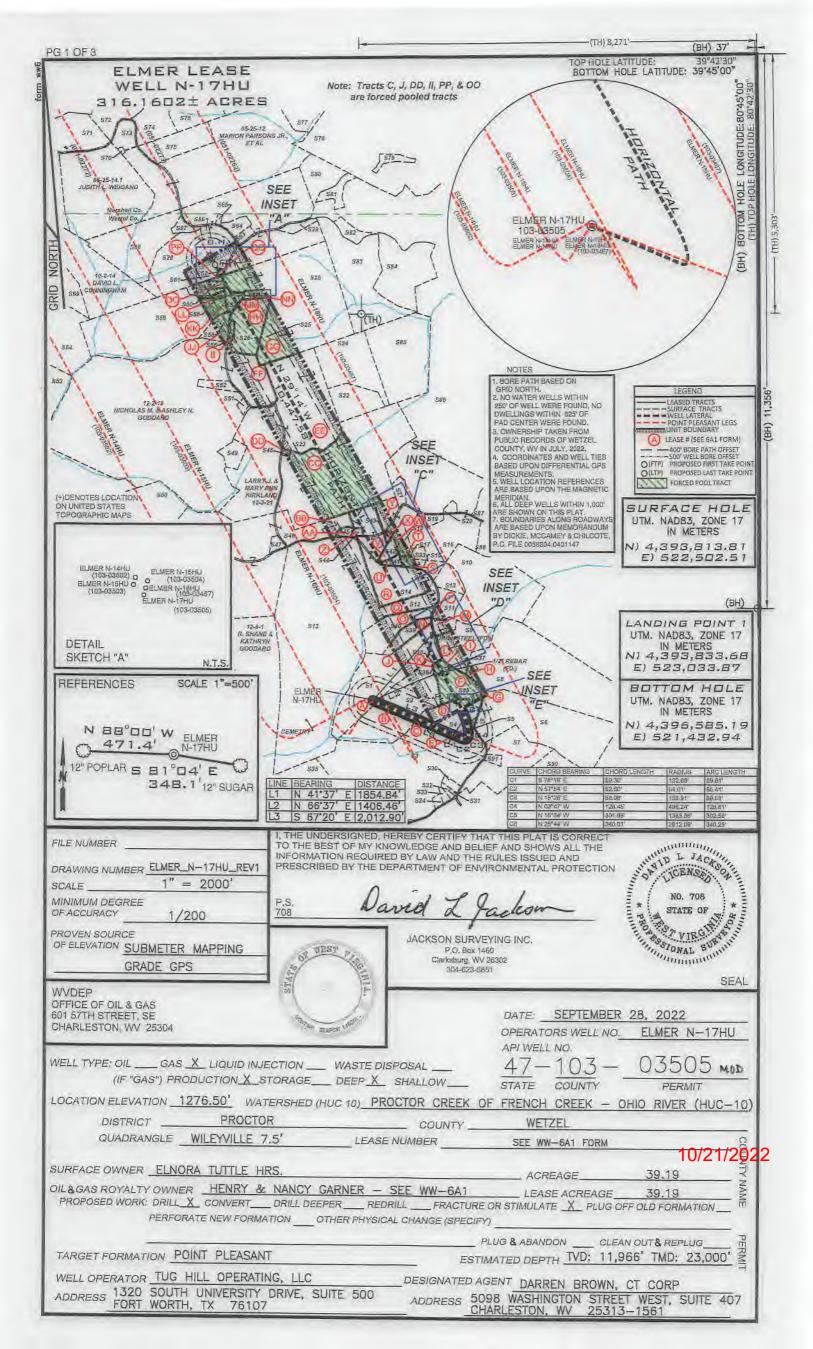
| | | | | |
|----------|-----------|-----------|-------------------------|---|
| | | | HARLIE IKE CORN UNKNOWN | |
| WETZEL | PROCTOR | 12-3-39.1 | HEIRS AND ASSIGNS | Missing |
| VVEIZEL | PROCION | 12-3-39.1 | TERS AND ASSIGNS | 1515 Victoria Woods |
| WETZEL | PROCTOR | 12-3-39.1 | RAMONA MILTON | Hiawassee, GA 30546 |
| VVLIZEE | TROCTOR | 12 3 33.1 | TWW. | PO Box 293236 |
| WETZEL | PROCTOR | 12-3-39.1 | HAROLD COFFIELD, JR. | Phelan, CA 92329 |
| VVLIZEE | TROOTOR | 12 0 00.1 | | 94 Country Lane |
| WETZEL | PROCTOR | 12-3-39.1 | ROXANNA MILLER | Sedona, AZ 86336 |
| *** | 111001011 | | | 3889 County Road, Apt. 26 |
| WETZEL | PROCTOR | 12-3-39.1 | JAMES J. COFFIELD | Wadley, AL 36276 |
| | | | | 39627 Bouquet Canyon Rd |
| WETZEL | PROCTOR | 12-3-39.1 | REBECCA HAUGEN | Leona Valley, CA 93351 |
| | | | | 4546 Winkler Avenue |
| | | | | Unit 104 |
| WETZEL | PROCTOR | 12-3-39.1 | THEODORE HAWKINS | Fort Myers, FL 33966 |
| <u> </u> | | | | |
| | | | THOMAS ROOS POTTS AND | 134 Pine Street |
| WETZEL | PROCTOR | 12-3-39.1 | SUSAN POTTS | Great Barrington, MA 01230 |
| | | | | 1320 S. University Blvd |
| | | | | Suite 500 |
| WETZEL | PROCTOR | 12-3-44 | TH EXPLORATION, LLC | Fort Worth, TX 76107 |
| | | | | 1320 S. University Blvd |
| | | | | Suite 500 |
| WETZEL | PROCTOR | 12-3-45 | TH EXPLORATION, LLC | Fort Worth, TX 76107 |
| | | | | 1320 S. University Blvd |
| | | | | Suite 500 |
| WETZEL | PROCTOR | 12-8-1.1 | TH EXPLORATION, LLC | Fort Worth, TX 76107 |
| | | | | 1320 S. University Blvd |
| | | | | Suite 500 |
| WETZEL | PROCTOR | 12-8-2 | TH EXPLORATION, LLC | Fort Worth, TX 76107 |
| | | | | 1320 S. University Blvd |
| 14/57751 | PROCTOR | 12.02 | TH EVELORATION III C | Suite 500 |
| WETZEL | PROCTOR | 12-8-3 | TH EXPLORATION, LLC | Fort Worth, TX 76107 |
| \A/ET7E1 | DROCTOR | 12-8-4 | SWN PRODUCTION COMPANY, | 10000 Energy Drive Spring, TX 77389 |
| WETZEL | PROCTOR | 12-0-4 | | 6300 Bridge Point Pkwy |
| | | | EQUINOR USA ONSHORE | Building 2, Suite 100 |
| WETZEL | PROCTOR | 12-8-4 | PROPERTIES INC | Austin, TX 78730 |
| VVCIZEE | PROCION | 12-8-4 | SWN PRODUCTION COMPANY, | 10000 Energy Drive |
| WETZEL | PROCTOR | 12-8-4.1 | LLC | Spring, TX 77389 |
| ***! | - NOCION | 12-0-4.1 | | 6300 Bridge Point Pkwy |
| | | | EQUINOR USA ONSHORE | Building 2, Suite 100 |
| WETZEL | PROCTOR | 12-8-4.1 | PROPERTIES INC | Austin, TX 78730 |
| | 155.51. | | SWN PRODUCTION COMPANY, | 10000 Energy Drive |
| WETZEL | PROCTOR | 12-8-4.2 | LLC | Spring, TX 77389 |
| | | | | 6300 Bridge Point Pkwy |
| | | | EQUINOR USA ONSHORE | Building 2, Suite 100 |
| WETZEL | PROCTOR | 12-8-4.2 | PROPERTIES INC | Austin, TX 78730 |
| | | | | 1320 S. University Blvd |
| | | | | Suite 500 |
| WETZEL | PROCTOR | 12-8-4.4 | TH EXPLORATION, LLC | Fort Worth, TX 76107 |
| | | | | 1320 S. University Blvd |
| | | | | Suite 500 |
| WETZEL | PROCTOR | 12-8-4.5 | TH EXPLORATION, LLC | Fort Worth, TX 76107 _{0/21/20} |
| | | | | 6300 Bridge Point Pkwy |
| | | | EQUINOR USA ONSHORE | Building 2, Suite 100 |
| WETZEL | PROCTOR | 12-8-4.5 | PROPERTIES INC | Austin, TX 78730 |
| | | | | 1320 S. University Blvd |
| | | | | Suite 500 |
| WETZEL | PROCTOR | 12-8-13 | TH EXPLORATION, LLC | Fort Worth, TX 76107 |

| | | | | 1320 S. University Blvd |
|----------|----------|-----------|-------------------------|-------------------------|
| | | | | Suite 500 |
| \A/ET7E1 | DDOCTOD | 12 0 14 | TH EVELOPATION HIS | Fort Worth, TX 76107 |
| WETZEL | PROCTOR | 12-8-14 | TH EXPLORATION, LLC | 1320 S. University Blvd |
| | | | | Suite 500 |
| | DD COTOD | 42.045 | THE EVEL OBATION HIS | |
| WETZEL | PROCTOR | 12-8-15 | TH EXPLORATION, LLC | Fort Worth, TX 76107 |
| | | | | 1320 S. University Blvd |
| | | 10.010 | | Suite 500 |
| WETZEL | PROCTOR | 12-8-16 | TH EXPLORATION, LLC | Fort Worth, TX 76107 |
| | | | | 1320 S. University Blvd |
| | | | | Suite 500 |
| WETZEL | PROCTOR | 12-8-16.1 | TH EXPLORATION, LLC | Fort Worth, TX 76107 |
| | | | SWN PRODUCTION COMPANY, | 10000 Energy Drive |
| WETZEL | PROCTOR | 12-8-17 | LLC | Spring, TX 77389 |
| | | | | 6300 Bridge Point Pkwy |
| | | | EQUINOR USA ONSHORE | Building 2, Suite 100 |
| WETZEL | PROCTOR | 12-8-17 | PROPERTIES INC | Austin, TX 78730 |
| | | | SWN PRODUCTION COMPANY, | 10000 Energy Drive |
| WETZEL | PROCTOR | 12-8-20 | LLC | Spring, TX 77389 |
| | | | | 6300 Bridge Point Pkwy |
| | | | EQUINOR USA ONSHORE | Building 2, Suite 100 |
| WETZEL | PROCTOR | 12-8-20 | PROPERTIES INC | Austin, TX 78730 |
| | | | | 1320 S. University Blvd |
| | | | | Suite 500 |
| WETZEL | PROCTOR | 12-8-21 | TH EXPLORATION, LLC | Fort Worth, TX 76107 |
| | | | | 1320 S. University Blvd |
| | | | | Suite 500 |
| WETZEL | PROCTOR | 12-8-21.1 | TH EXPLORATION, LLC | Fort Worth, TX 76107 |
| | | | | 1320 S. University Blvd |
| | | | | Suite 500 |
| WETZEL | PROCTOR | 12-8-22.1 | TH EXPLORATION, LLC | Fort Worth, TX 76107 |
| | | | | 1320 S. University Blvd |
| | | | | Suite 500 |
| WETZEL | PROCTOR | 12-8-23 | TH EXPLORATION, LLC | Fort Worth, TX 76107 |
| | | | | 1320 S. University Blvd |
| | | | | Suite 500 |
| WETZEL | PROCTOR | 12-8-32 | TH EXPLORATION, LLC | Fort Worth, TX 76107 |
| | | | | 1320 S. University Blvd |
| | | | | Suite 500 |
| WETZEL | PROCTOR | 5-25-11.2 | TH EXPLORATION II, LLC | Fort Worth, TX 76107 |
| | | | | 1320 S. University Blvd |
| 1 | | | | Suite 500 |
| WETZEL | PROCTOR | 5-25-11.2 | TH EXPLORATION, LLC | Fort Worth, TX 76107 |
| | | | | |

^{*} TH Exploration II, LLC is a wholly owned subsidiary of THQ Appalachia I, LLC. Tug Hill Operating, LLC provides oil and gas operations services to THQ Appalachia I, LLC under that certain Operating Services Agreement dated July 23, 2014. For further information please see the recorded affidavit submitted as part of the permit pack.

10/21/2022

[&]quot;For those parties identified as Missing or Address Unknown, the following actions were performed in pursuit of locating these individuals: A reasonable review of the records of the clerk of the county commission, the sheriff, the assessor, and the clerk of the circuit court in the county in which the interest is located, and includes unknown heirs, successors and assigns known to be alive; A reasonable inquiry in the vicinity of the owner's last known place of residence; A diligent inquiry into known interest owners in the same tract; and A reasonable review of available Internet



ELMER LEASE WELL N-17HU

316.1602± ACRES

| Tage | Number | Tex Map -Parcel | Surface Owner | Acres |
|-------|--------|-----------------|--|--------|
| A | 51 | 12-8-15 | EINORA TUTTLE HRS. | 39.19 |
| B | 52 | 12-8-16 | CHARLES & BETTY HUGGINS | 39.13 |
| E | SB | 12-6-30 | NANCY D. TRUEX | 95.35 |
| D | S4 | 12-8-21.1 | LINDA M. STOUT | 15.26 |
| E | S5 | 12-8-22.1 | BARRY C. KIRKLAND | 7.401 |
| G | S6 | 12-8-23 | JACOB WOODROW & MARY JOSEPHINE NICE | 59 |
| | 57 | 12-8-32 | DAVID TODD & CINDY L BATES & | 27.287 |
| | 100 | | CHARLES M. THOMAS | |
| 11 | SB | 12-8-17 | JACOB WOODROW & MARY JOSEPHINE NICE | 85.69 |
| L | 59 | 12-8-4 | JACOB WOODROW & MARY JOSEPHINE NICE | 20.893 |
| M | 510 | 12-8-4.5 | JACOB WOODROW & MARY JOSEPHINE NICE | 51.107 |
| b | S11 | 12-8-4.1 | JACOB WOODROW & MARY JOSEPHINE NICE | 6,171 |
| Q | S12 | 12-8-2 | R, SHANE & KATHRYN GODDARD | 178 |
| | S13 | 12-8-4.3 | BRADY G. & SHARON L. HOWELL | 5,59 |
| g | S14 | 12-8-B | R. SHANE & KATHRYN GODDARD | 31.13 |
| S | S15 | 12-3-31 | DOUGLAS & SUZANNE ESTEP | 3.25 |
| y | S15 | 12-3-30.4 | FRIEND V. ESTEP, MICHAEL & JOAN ESTEP & DOUGLAS & SUZANNE ESTEP (RAYMOND ESTEP- L/E) | 81,82 |
| 1 | S17 | 15-4-30 1 | WILLIAM NICE | 1.31 |
| W | S18 | 12-1-01 | FRIEND V. ESTEP, MICHAEL & JOAN ESTEP & DOUGLAS & SUZANNE ESTEP (RAYMOND ESTEP-L/E) | 4.69 |
| | S19 | 12-3-30.2 | APRIL ROSE & DO NALD ALLEN POSTLETHWAIT | 1.67 |
| | SZD | 12-8-30 | MARY ROSE YOHO - L/E; APRIL ROSE POSTLETHWAIT | 0.48 |
| | 521 | 12-3-29 | FRIEND V. ESTEP (RAYMOND F. ESTEP- L/E) | 2.5 |
| | S22 | 12-3-14.1 | MATTHEW D. HALL | 13 |
| EE | S23 | 12-3-13 | LARRY J. & MARY ANN KIRKLAND | 95 |
| | S24 | 12-3-14 | ROBERT W. BAXTER, FREDERICK J. BAXTER & ANN C. LINGER | 27 |
| 66 | S25 | 12-3-4 | MARY HOHMAN ET AL | 85 |
| 1000 | S25 | 12-3-3-1 | DIANA & ROBERT L SMITH | 15.78 |
| NIV | \$27 | 1219-02 | ROBERT LEE & DIANA G. SMITH | 2.48 |
| RR | S28 | 5-25-11.2 | JAMES W. KLUG | |
| 100 | \$29 | 12-3-42 | A STATE OF THE PARTY OF THE PAR | 2.617 |
| | S30 | 12-8-20.1 | I. M. KLUG PAUL J. BLAKE | |
| - | 531 | 12-8-20.3 | PAULI BLAKE | 0.25 |
| | 532 | 12-8-20.9 | JOSHUA M. & COUNTINEY R. NEFF | 0.4 |
| - | S33 | 12-8-20.8 | JOSHUA M. & COURTNEY R. NEFF | 0.99 |
| | S34 | 12-8-20.6 | JOHN G. & DEBRA D. THROCKMORTON | 1.046 |
| | S35 | 12-8-20,5 | JOE B. MILLER & GERALD & SUE YEATER | 44.85 |
| L | 536 | 12-8-4 | CHARLES & BETTY MUGGINS | 0.69 |
| 1 | 587 | 12 8-6 3 | BRENT A. & KIMBERLY J. EDDY | 1.861 |
| 10 | 538 | 12-8-15,1 | BRENT A. & KIMBERLY J. EDDY | 0.06 |
| N. | S39 | 12-8-14 | EDWARD C. & SANDRA K. MURRINER | 5.33 |
| (2) | S4'0 | 12-8-13 | EDWARD C. & SANDRA K. MURRINER | 15 |
| U | S41 | 12-3-32.1 | TIMOTHY L. & LEA ANN SUMMERS | 1.78 |
| V | 542 | 12-3-32 | TIMOTHY L. SUMMERS | 2.32 |
| X | 543 | 12-3-30.3 | TIMOTHY L. SUMMERS | 0.61 |
| Z | 544 | 12-3-45 | ANTIO CH CHURCH | 0,774 |
| AA | 545 | 12-3-28 | ANTIO CH CHURCH | 1 |
| 80 | 546 | 12-8-1,1 | R. SHANE & KATHRYN GODDARD | 92.69 |
| | S47 | 12-8-1,2 | JOSH GODDARD | 1.31 |
| 00 | S48 | 159-11 | LARRY J & MARY ANN KIRKLAND | 0.47 |
| | \$49 | 12-3-13.1 | ZACHARY J. KIRKLAND | 5 |
| | S50 | 12-2-22.1 | DAVID A. NICE | 54.66 |
| | 551 | 12-3-48 | RONALD W. & JULIANA NICE | 1 |
| | S52 | 12-3-12 | RODNEY DEAN JACKSON | 3.625 |
| | 553 | 12-2-12 | BERYL E. MASON | 59.9 |
| | S54 | 12-2-13 | JAY S. BOOTH; DANIEL T. BOOTH & DIANE BETH OVERDORFF | 100 |
| -11 | S55 | 25440 | ANTA LARELL SLOUGH | 1.12 |
| 11 | 556 | 12300 | DEREK L BAKER | 5.21 |
| MM | S57 | 12-3-4. | JOSEPH P. & BARBARA A. CAIN | 3.619 |
| M | S58 | 22.3 | ERIN HUBBS | 0.621 |
| KK | S59 | 17-5-4-5 | JOSEPH P. & BARBARA A. CAIN | 67.3 |
| 00 | S50 | 1530,5 | STEVEN P. WAYMAN | 1.009 |
| PP | S61 | I7-3-4.5 | HAZEL M. BLAIR | 0,451 |
| 00 | S62 | 12-3-1 | JAMES W, KLUG | 0.375 |
| | S63 | 12-3-43 | ADAM W. FERRELL & BRITTANY M. LOY | 1.97 |
| 1-1-7 | 564 | 12-3-49 | LOGAN & AMY TAYLOR | 3.814 |

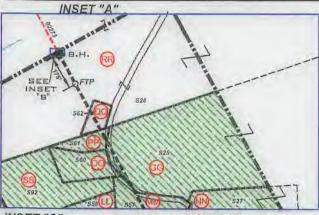


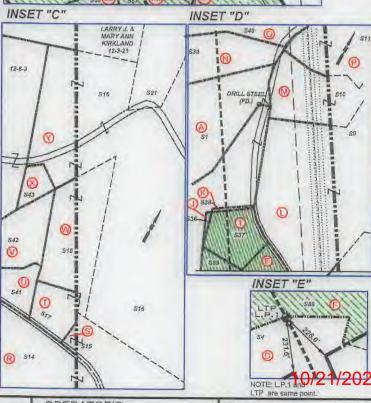


P.S. David L Jackson

* FORCED POOLED TRACTS ARE HIGHLIGHTED

| Tags | Number | Tax Map -Parcel | Surface Owner | Atres |
|------|--------|--------------------|---|---------|
| | 565 | 12-3-47 | WETZEL CO. EMERGENCY AMBULANCE | 0.5 |
| | 566 | 12-3-44 | JAMES A. & JO C, ESTEP | 1,1 |
| | 567 | 05-25-11.1 | EDWARD W. & DIANNA KLUG | 2.343 |
| | 568 | 05-25-11.4 | EDWARD W. KLUG, ET UX | 32.787 |
| | 569 | 12-2-14.2 | JOHN G. JR. & GERALDINE W. ROGERS | 22,0007 |
| | 570 | 05-25-13.4 | PARSONS CEMETERY | 0.382 |
| | 571 | 05-25-14 | ROY F. YOHO | 23 |
| | 572 | 05-25-1 | MICHAEL L MASON | 35.43 |
| | \$73 | 05-25-13.2 | DAVID A. KLUG | 5.89 |
| | 574 | 05-25-13 | WILLIAM M. FERDA, JR. & STEPHANIE L. PALICKA | 16.014 |
| | 575 | 05-25-12.1 | KENT & BETTY MASON | 15 |
| | 576 | 05-25-1.5 | RYAN I, BRATTON | 21.35 |
| | 577 | 05-25-2 | JAMES W. KLUG | 122.3 |
| | 578 | 05-25-3 | S.D. FERTITTA, ET UX | 181.548 |
| | 579 | 05-25-3.1 | S.D. FERTITTA, ET UX | 3.022 |
| | 580 | 05-25-10 | TERRY L. & TAMMY J. KIRKLAND, AS TRUSTEES OF THE TERRY & TAMMY KIRKLAND LIVING TRUST | 18.75 |
| | 581 | 05-25-10.1 | TERRY L. & TAMMY J. KIRKLAND, AS TRUSTEES OF THE TERRY & TAMMY KIRKLAND LIVING TRUST | 5.25 |
| | 582 | 12-3-41 | TERRY L. & TAMMY J. KIRKLAND, AS TRUSTEES OF THE TERRY & TAMMY KIRKLAND LIVING TRUST | 4.102 |
| | 583 | 12-3-41,1 | TERRY L. & TAMMY J. KIRKLAND, AS TRUSTEES OF THE TERRY & TAMMY KIRKLAND LIVING TRUST | 74.138 |
| | 584 | 12-3-4.1 | TERRY L. & TAMMY J. KIRKLAND, AS TRUSTEES OF THE TERRY & TAMMY KIRKLAND LIVING TRUST | 10.5 |
| | 585 | 12-3-15 | ROBERT W. BAXTER, FREDERICK J. BAXTER & ANN C. LINGER | 38 |
| | 586 | 12-3-22 | FRIEND V. ESTEP, MICHAEL & JOAN ESTEP & DOUGLAS & JOAN ESTEP (RAYMOND ESTEP - L/E) | 22.5 |
| | 587 | 12-3-30.1 | JOAN & MICHAELJ, ESTEP | 1.75 |
| | 588 | 12-3-33 | FRIEND V. ESTEP, MICHAEL & JOAN ESTEP & DOUGLAS & JOAN ESTEP (RAYMOND ESTEP - L/E) | 58.32 |
| F | 589 | 12-4-21 | EDUARDO C. & SONYA R. DEGUZMAN | 11,51 |
| | 590 | 12-8-32,8 | DAVID TODD & CINDY L BATES | 36,425 |
| | 591 | 12-8-32.6 | CHARLES W. THOMAS, JR. | 1,309 |
| 55 | 592 | p/012347843 | JOSHUA D. LEMASTERS & ERIN LEMASTERS | 3.602 |
| | 593 | p/o 12-3-39 & 30 A | DOUGLAS & SUZANNE ESTEP | 0.145 |







OPERATOR'S

WELL#: ELMER N-17HU

DISTRICT: Proctor

COUNTY: Wetzel

STATE: WW Mod

API#:_

47-103-03505

WELL PLAT

PAGE 2 OF 3

DATE: 07/28/2022


REVISED: 09/28/2022

ELMER LEASE WELL N-17HU 316.1602± ACRES

| Lease ID | TMP | Tag | Granor, Lessor, Etc. | Deed Bo | ok/Page |
|--------------|---------------------|----------|---|---------|------------|
| 10*31435 | 12-8-15 | Α | HENRY AND NANCY GARNER | 55 | 394 |
| 10*31435 | 12-8-16 | В | HENRY AND NANCY GARNER | 55 | 394 |
| **FORCE | 1.00 | | | | |
| POOL** | 12-8-20 | C | BRC MINERALS LP, ET AL | 102A | 501 |
| 10*31435 | 12-8-21.1 | D | HENRY AND NANCY GARNER | 55 | 394 |
| 10*31435 | 12-8-22.1 | E | HENRY AND NANCY GARNER | 55 | 394 |
| 10*31435 | 12-8-21 | F | HENRY AND NANCY GARNER | 55 | 394 |
| 10*31435 | 12-8-23 | G | HENRY AND NANCY GARNER | 55 | 394 |
| | 12152 | 1960 | ROY J GODDARD AND DOROTHY GODDARD, ROY O | 122 | 400 |
| 10*40155 | 12-8-17 | Н | GODDARD | 47A | 197 |
| 10*40155 | 12-8-4.2 | T. | ROY J GODDARD AND DOROTHY GODDARD, ROY O GODDARD | 47A | 197 |
| | | | ROY J GODDARD AND DOROTHY GODDARD, ROY O | 1304 | |
| 10*40155 | 12-8-4.4 | - 1 | GODDARD | 47A | 197 |
| 10*31435 | 12-8-16.1 | K | HENRY AND NANCY GARNER | 55 | 394 |
| | 1 Jan 1 | | ROY J GODDARD AND DOROTHY GODDARD, ROY O | 1.50 | 3 |
| 10*40155 | 12-8-4 | L | GODDARD | 47A | 197 |
| | 0.750.00 | 100 | ROY J GODDARD AND DOROTHY GODDARD, ROY O | 13000 | 100 |
| 10*40155 | 12-8-4.5 | M | GODDARD | 47A | 197 |
| 10*31435 | 12-8-14 | N | HENRY AND NANCY GARNER | 55 | 394 |
| 10*31435 | 12-8-13 | 0 | HENRY AND NANCY GARNER | 55 | 394 |
| | 12-8-4.1 | P | ROY J GODDARD AND DOROTHY GODDARD, ROY O GODDARD | 47A | 197 |
| 10*31435 | 12-8-2 | Q | HENRY AND NANCY GARNER | 55 | 394 |
| 10*31435 | 12-8-3 | R | HENRY AND NANCY GARNER | 55 | 394 |
| 10*31435 | 12-3-31 | S | HENRY AND NANCY GARNER | 55 | 394 |
| 10*24010 | 12-3-39.1 | T | JOHN ROBINSON DAVIS, ET AL | 215A | 419 |
| 10*24010 | 12-3-32.1 | U | JOHN ROBINSON DAVIS, ET AL | 215A | 419 |
| 10*24010 | 12-3-32 | V | JOHN ROBINSON DAVIS, ET AL | 215A | 419 |
| 10*24010 | 12-3-39 | W | JOHN ROBINSON DAVIS, ET AL | 215A | 419 |
| 10*31435 | 12-3-30.3 | X | HENRY AND NANCY GARNER | 55 | 394 |
| 10*31435 | 12-3-30.4 | Y | HENRY AND NANCY GARNER | 55 | 394 |
| 10*31435 | 12-3-45 | Z | HENRY AND NANCY GARNER | 55 | 394 394 |
| 10*31435 | 12-3-28 12-8-1.1 | AA BB | HENRY AND NANCY GARNER, ET AL HENRY AND NANCY GARNER | 55 | 394 |
| **FORCE | 12-0-1.1 | DD | HEINET AND NANCT GARNER | 33 | 394 |
| POOL** | 12-3-21 | сс | RACHEL AND JACOB COFFIELD, ET AL | 55 | 329 |
| 10*39463 | 12-3-4 | GG | J P COOPER ET AL | 56 | 245 |
| 77 - 27 - 27 | | нн | J P COOPER ET AL | 56 | 245 |
| 10*39463 | 12-3-3.1 | | | | |
| 10*39463 | 12-3-3 | Ш | J P COOPER ET AL | 56 | 245 |
| 10*39463 | 12-3-4.2 | .JJ | J P COOPER ET AL | 56 | 245 |
| 10*39463 | 12-3-4.7 | KK | J P COOPER ET AL | 56 | 245 |
| 10*39463 | 12-3-4.8 | LL | J P COOPER ET AL | 56 | 245 |
| 10*39463 | 12-3-4.3 | MM | J P COOPER ET AL | 56 | 245 |
| 10*39463 | 12-3-2 | NN | J P COOPER ET AL | 56 | 245 |
| 10*39463 | 12-3-4.6 | 00 | J P COOPER ET AL | 56 | 245 |
| 10*39463 | 12-3-4.5 | PP | J P COOPER ET AL | 56 | 245 - |
| | | | JAMES W KLUG | | 7 |
| 10*22496 | 12-3-1 | QQ | T 230-2 2 0 0 0 0 0 0 0 0 0 0 0 0 0 0 0 0 0 | 923 | 543 |
| 10*22496 | 5-25-11.2 | RR | JAMES W KLUG | 923 | 543 . |

DEEP WELLS WITHIN 2400' OF PROPOSED WELL'S SURFACE LOCATION AND/OR WITHIN 500' OF WELL LATERAL

| DOM NOT FOOM HOL WAR | ON WHITIMY GOO OF WELL ENTERNE |
|----------------------|--------------------------------|
| API | OPERATOR |
| 47-051-02273 | Tug Hill Operating, LLC |
| 47-103-03467 | Tug Hill Operating, LLC |
| 47-103-03502 | Tug Hill Operating, LLC |
| 47-103-03503 | Tug Hill Operating, LLC |
| 47-103-03504 | Tug Hill Operating LLC |



10/21/2022



OPERATOR'S WELL PLAT ELMER N-17HU WELL#: DISTRICT: COUNTY:

STATE:

API #:_

W MOD 47-103-03505

PAGE 3 OF 3 DATE: 07/28/2022

REVISED: 09/28/2022

INFORMATION SUPPLIED UNDER WEST VIRGINIA CODE Chapter 22, Article 6A, Section 5(a)(5) IN LIEU OF FILING LEASE(S) AND OTHER CONTINUING CONTRACT(S)

Under the oath required to make the verification on page 1 of this Notice and Application, I depose and say that I am the person who signed the Notice and Application for the Applicant, and that —

- (1) the tract of land is the same tract described in this Application, partly or wholly depicted in the accompanying plat, and described in the Construction and Reclamation Plan;
- (2) the parties and recordation data (if recorded) for lease(s) or other continuing contract(s) by which the Applicant claims the right to extract, produce or market the oil or gas are as follows:

| ease Name or | Apple of the season for the season f | The second has been added to the second | 40.00 | |
|--------------|--|---|---------|-----------|
| Number | Grantor, Lessor, etc. | Grantee, Lessee, etc. | Royalty | Book/Page |

*See attached pages



Acknowledgement of Possible Permitting/Approval In Addition to the Office of Oil and Gas

The permit applicant for the proposed well work addressed in this application hereby acknowledges the possibility of the need for permits and/or approvals from local, state, or federal entities in addition to the DEP, Office of Oil and Gas, including but not limited to the following:

- WV Division of Water and Waste Management
- WV Division of Natural Resources WV Division of Highways
- U.S. Army Corps of Engineers
- U.S. Fish and Wildlife Service
- County Floodplain Coordinator

The applicant further acknowledges that any Office of Oil and Gas permit in no way overrides, replaces, or nullifies the need for other permits/approvals that may be necessary and further affirms that all needed permits/approvals should be acquired from the appropriate authority before the affected activity is initiated.

Well Operator: Tug Hill Operating, LLC

By: Amy L. Morris Wy LOVO

Its: Permitting Specialist - Appalachia Region

WW-6A1 Supplement

WELL BORE PARCELS

Operator's Well No. Elmer N - 17HU

Office of Oil and Gas

8 2028 **A UG I 9**

| Lease | <u>п</u> | TMP | Tag | Granor, Lessor, Etc. | Grantee, Lessee, Etc. | Ryalty | Deed Bo | ook/Page | Assignment | Assignment | Assignment | Assignment | Assignment | Assignment | Assignment | Assignment | Assignment | Assignment |
|-------|----------|-----------|----------|--|--|--------|---------|----------|--|---|---|---|--|--|--|--|---|--|
| 10*31 | | 12-8-15 | - | HENRY AND NANCY GARNER | J A PHILLIPS | 1/8+ | 55 | 394 | J A Phillips to South Penn Oil Company: 56/284 | South Penn Oil Company to South Penn Natural Gas Company: 33A/455 | South Penn Natural Gas Company to Dallis Snyder & Sam Beren dba Snyder & Beren: 39A/33 | Dallis Snyder & Muriel C Snyder, Sam Beren & Sarah Beren, dba Snyder and Beren to John H Robinson & George F Eagon: 39A/38 | John H Robinson, Blanche Eagon, Est of George F Eagon, decd, Mildred M Lartigue, Carl L Eagon, Elva Robinson, Est of John H Robinson, Est of John H Robinson, decd, & Mary Ellen Davis to Elva Robinson & Mary Ellen Davis: 432/440 | Elva Robinson & Mary Ellen Davis to Andrew L Henry, Charles E Reed & Harry R Cronir: 44A/92 | Katherine A & Harry R Cronin Jr to Charles E & Kathryn C Reed: 51A/241 | Kathryn C Reed to Carl Perkins: 55A/54 | | Perkins Oil & Gas Inc to TH Exploration LLC: 2514/463 |
| 10*31 | | 12-8-16 | | HENRY AND NANCY GARNER | J A PHILLIPS | 1/8+ | 55 | 394 | J A Phillips to South Penn Oil Company: 56/284 | South Penn Oil Company to South Penn Natural Gas Company: 33A/455 | South Penn Natural Gas Company to Dallis Snyder & Sam Beren dba Snyder & Beren: 39A/33 | Dallis Snyder & Muriel C Snyder, Sam Beren & Sarah Beren, dba Snyder and Beren to John H Robinson & George F Eagon: 39A/38 | John H Robinson, Blanche Eagon, Est of George F Eagon, decd, Mildred M Lartigue, Carl L Eagon, Elva Robinson, Est of John H Robinson, decd, & Mary Ellen Davis to Elva Robinson & Mary Ellen Davis: 43A/440 | Elva Robinson & Mary Ellen Davis to Andrew L Henry, Charles E Red & Harry R Cronin: 44A/92 | Katherine A & Harry R Cronin Jr to Charles E & Kathryn C Reed: 51A/241 | Kathryn C Reed to Carl Perkins: 55A/54 | Carl & Dorothy Louise Perkins to Perkins Oil and Gas Inc: 84A/9 | Perkins Oil & Gas Inc to TH Exploration LLC: 2514/463 |
| 10*31 | | 12-8-21.1 | D | HENRY AND NANCY GARNER | J A PHILLIPS | 1/8+ | 55 | 394 | J A Phillips to South Penn Oil Company: 56/284 | South Penn Oil Company to South Penn Natural Gas Company: 33A/455 | South Penn Natural Gas Company to Dallis Snyder & Sam Beren dba Snyder & Beren: 39A/33 | Dallis Snyder & Muriel C Snyder, Sam Beren & Sarah Beren, dba Snyder and Beren to John H Robinson & George F Eagon: 39A/38 | John H Robinson, Blanche Eagon, Est of George F Eagon, decd, Mildred M Lartigue, Carl L Eagon, Elva Robinson, Est of John H Robinson, Est of John H Robinson, decd, & Mary Ellen Davis to Elva Robinson & Mary Ellen Davis: 43A/440 | Elva Robinson & Mary Ellen Davis to Andrew L Henry, Charles E Reed & Harry R Cronin: 44A/92 | Katherine A & Harry R Cronin Jr to Charles E & Kathryn C Reed: 51A/241 | Kathryn C Reed to Carl Perkins: 55A/54 | Carl & Dorothy Louise Perkins to Perkins Oil and Gas Inc: 84A/9 | Perkins Oil & Gas Inc to TH Exploration LLC: 2511/463 |
| | | | E | HENRY AND NANCY GARNER | J A PHILLIPS | 1/8+ | 55 | 394 | J A Phillips to South Penn Oil Company: 56/284 | South Penn Oil Company to South Penn Natural Gas Company: 33A/455 | South Penn Natural Gas Company to Dallis Snyder & Sam Beren dba Snyder & Beren: 39A/33 | Dallis Snyder & Muriel C Snyder, Sam Beren & Sarah Beren, dba Snyder and Beren to John H Robinson & George F Eagon: 39A/38 | John H Robinson, Blanche Eagon, Est of George F Eagon, decd, Mildred M Lartigue, Carl L Eagon, Elva Robinson, Est of John H Robinson, Est of John H Robinson, Gecd, & Mary Ellen Davis to Elva Robinson & Mary Ellen Davis: 434/440 | Elva Robinson & Mary Ellen Davis to Andrew L Henry, Charles E Reed & Harry R Cronin: 44A/92 | Katherine A & Harry R Cronin Jr to Charles E & Kathryn C Reed: 51A/241 | Kathryn C Reed to Carl Perkins: 55A/54 | Carl & Dorothy Louise Perkins to Perkins Oil and | Perkins Oil & Gas Inc to TH Exploration LLC: 251A/463 |
| | | | | HENRY AND NANCY GARNER | J A PHILLIPS | 1/8+ | 55 | 394 | J A Phillips to South Penn Oil Company: 56/284 | South Penn Oil Company to South Penn Natural Gas Company: 33A/455 | South Penn Natural Gas | Dallis Snyder & Muriel C Snyder, Sam Beren & Sarah Beren, dba Snyder and Beren to John H Robinson & George F Eagon: 39A/38 | John H Robinson, Blanche Eagon, Est of George F Eagon, decd, Mildred M Lartigue, Carl L Eagon, Elva Robinson, Est of John H Robinson, Est of John H Robinson, Ged, & Mary Ellen Davis to Elva Robinson & Mary Ellen Davis: 43 | Elva Robinson & Mary Ellen Davis to Andrew L Henry, Charles E Reed & Harry R Cronin: 44A/92 | | Kathryn C Reed to Carl Perkins: 55A/54 | Carl & Dorothy Louise Perkins to Perkins Oil and | Perkins Oil & Gas Inc to TH Exploration LLC: 251A/463 |
| | 1435 | 12-8-21 | <u> </u> | ROY J GODDARD AND DOROTHY GODDARD, ROY O | THE MANUFACTURERS LIGHT & HEAT COMPANY | 1/8+ | 47A | | The Manufacturers Light & Heat Company to Columia Gas Transmission Company: 263/164 | Columbia Gas Transmissior Corp to Columbia Natural Resources LLC: 84A/129 | Columbia Natural Resources LLC to | Columbia Gas Transmission LLC to Chesapeake Appalachia LLC: 90A/242 | Chesapeake Appalachia LLC to Statoilhydro USA Onshore Properties Inc: 97A/578 | Chesapeake Appalachia LLC to SWN Production Company LLC: 157A/540 | Statoil USA Onshore | Merger - SWN Exchange Titleholder LLC with and into SWN Production | Equinor USA Onshore Properties Inc to TH Exploration LLC: 219A/31 | SWN Producion Company LLC to TH Exploration LLC: 291A/39 |
| | | 12-8-16.1 | К | HENRY AND NANCY GARNER | J A PHILLIPS | 1/8+ | 55 | 394 | J A Phillips to South Penn Oil Company: 56/284 | South Penn Oil Company to South Penn Natural Gas Company: 33A/455 | South Penn Natural Gas Company to Dallis Snyder & Sam Beren dba Snyder & Beren: 39A/33 | Dallis Snyder & Muriel C Snyder, Sam Beren & Sarah Beren, dba Snyder and Beren to John H Robinson & George F Eagon: 39A/38 | John H Robinson, Blanche Eagon, Est of George F Eagon, decd, Mildred M Lartigue, Carl L Eagon, Elva Robinson, Est of John H Robinson, decd, & Mary Ellen Davis to Elva Robinson & Mary Ellen Davis: 43A/440 | Elva Robinson & Mary Ellen Davis to Andrew L Henry, Charles E Reed & Harry R Cronin: 44A/92 | Katherine A & Harry R Cronin Jr to Charles E & Kathryn C Reed: 51A/241 | Kathryn C Reed to Carl Perkins: 55A/54 | Carl & Dorothy Louise Perkins to Perkins Oil and Gas Inc: 84A/9 | |

| | | | | | | | | | | | | T | | Γ | | | |
|----------------------|--------------------|----|--|--------------------|------|------|-----|---|---|---|---|--|--|--|---|---|--|
| | | | | LA DANILING | 1/8+ | 55 | 394 | J A Phillips to South Penn Oil Company: 56/284 | South Penn Oil Company to South Penn Natural Gas Company: 33A/455 | South Penn Natural Gas Company to Dallis Snyder & Sam Beren dba Snyder & Beren: 39A/33 | Dallis Snyder & Muriel C Snyder, Sam Beren & Sarah Beren, dba Snyder and Beren to John H Robinson & George F Eagon: 39A/38 | John H Robinson, Blanche Eagon, Est of George F Eagon, decd, Mildred M Lartigue, Carl L Eagon, Elva Robinson, Est of John H Robinson, Est of John H Robinson, decd, & Mary Ellen Davis to Elva Robinson & Mary Ellen Davis: 43A/440 | Elva Robinson & Mary Ellen Davis to Andrew L Henry, Charles E Reed & Harry R Cronin: 44A/92 | Katherine A & Harry R Cronin Jr to Charles E & Kathryn C Reed: 51A/241 | Kathryn C Reed to Carl Perkins: S5A/S4 | Carl & Dorothy Louise Perkins to Perkins Oil and Gas Inc: 84A/9 | Perkins Oil & Gas Inc to TH Exploration LLC: 251A/463 |
| 10*31435 | 12-8-14 | N | HENRY AND NANCY GARNER | J A PHILLIPS | 1/8+ | - 55 | 394 | Oil Company: 56/284 | Company: 33A/455 | α peren: 39A/33 | Eagon: 39A/38 | | Cronin: 44A/9Z | Naunryn C need: SIA/241 | Perkins: 55A/54 | Gas Inc: 84A/9 | exploration LLC: 251A/463 |
| 10*31435 | 12-8-13 | o | HENRY AND NANCY GARNER | JA PHILLIPS | 1/8+ | 55 | 394 | J A Phillips to South Penn Oil Company: 56/284 | South Penn Oil Company to South Penn Natural Gas Company: 33A/455 | South Penn Natural Gas Company to Dallis Snyder & Sam Beren dba Snyder & Beren: 39A/33 | Dallis Snyder & Muriel C Snyder, Sam Beren & Sarah Beren, dba Snyder and Beren to John H Robinson & George F Eagon: 39A/38 | John H Robinson, Blanche Eagon, Est of George F Eagon, decd, Mildred M Lartigue, Carl L Eagon, Elva Robinson, Est of John H Robinson, decd, & Mary Ellen Davis to Elva Robinson & Mary Ellen Davis: 43A/440 | Elva Robinson & Mary Ellen Davis to Andrew L Henry, Charles E Reed & Harry R Cronin: 44A/92 | Katherine A & Harry R Cronin Jr to Charles E & Kathryn C Reed: 51A/241 | Kathryn C Reed to Carl Perkins: S5A/S4 | | Perkins Oil & Gas Inc to TH Exploration LLC: 251A/463 |
| 10*31435 | 12-8-2 | Q | HENRY AND NANCY GARNER | J A PHILLIPS | 1/8+ | 55 | 394 | J A Phillips to South Penn Oil Company: 56/284 | South Penn Oil Company to South Penn Natural Gas Company: 33A/455 | South Penn Natural Gas Company to Dallis Snyder & Sam Beren dba Snyder & Beren: 39A/33 | Dallis Snyder & Muriel C Snyder, Sam Beren & Sarah Beren, dba Snyder and Beren to John H Robinson & George F Eagon: 39A/38 | John H Robinson, Blanche Eagon, Est of George F Eagon, decd, Mildred M Lartigue, Carl L Eagon, Elva Robinson, Est of John H Robinson, decd, & Mary Ellen Davis to Elva Robinson & Mary Ellen Davis: 43A/440 | Elva Robinson & Mary Ellen Davis to Andrew L Henry, Charles E Reed & Harry R Cronin: 44A/92 | Katherine A & Harry R Cronin Jr to Charles E & Kathryn C Reed: 51A/241 | Kathryn C Reed to Carl Perkins: 55A/54 | Carl & Dorothy Louise Perkins to Perkins Oil and Gas Inc: 84A/9 | Perkins Oil & Gas Inc to TH Exploration LLC: 251A/463 |
| 10*31435 | 12-8-3 | R | HENRY AND NANCY GARNER | J A PHILLIPS | 1/8+ | 55 | 394 | J A Phillips to South Penn Oil Company: 56/284 | South Penn Oil Company to South Penn Natural Gas Company: 33A/455 | & Sam Beren dba Snyder & Beren: 39A/33 | Dallis Snyder & Muriel C Snyder, Sam Beren & Sarah Beren, dba Snyder and Beren to John H Robinson & George F Eagon: 39A/38 | John H Robinson, Blanche Eagon, Est of George F Eagon, decd, Mildred M Lartigue, Carl L Eagon, Elva Robinson, Est of John H Robinson, decd, & Mary Ellen Davis to Elva Robinson & Mary Ellen Davis: 43A/440 | Elva Robinson & Mary Ellen Davis to Andrew L Henry, Charles E Reed & Harry R Cronin: 44A/92 | Katherine A & Harry R Cronin Jr to Charles E & Kathryn C Reed: 51A/241 | Kathryn C Reed to Carl Perkins: 55A/54 | Carl & Dorothy Louise Perkins to Perkins Oil and Gas Inc: 84A/9 | Perkins Oil & Gas Inc to TH Exploration LLC: 251A/463 |
| 10*24010 | 12-3-32.1 | Ü | JOHN ROBINSON DAVIS | TH EXPLORATION LLC | 1/8+ | | 419 | N/A | N/A | N/A | N/A | N/A | N/A | N/A | N/A | N/A | N/A |
| 10*24220 | 12-3-32.1 | U | RICHARD C DAVIS JR | TH EXPLORATION LLC | 1/8+ | | 390 | N/A | N/A | N/A | N/A | N/A | N/A | N/A | N/A | N/A | N/A |
| 10*24010 | 12-3-32 | ٧ | JOHN ROBINSON DAVIS | TH EXPLORATION LLC | 1/8+ | | 419 | N/A | N/A | N/A | N/A | N/A | N/A | N/A | N/A | N/A | N/A |
| 10*24220 | 12-3-32 | V | RICHARD C DAVIS JR | TH EXPLORATION LLC | 1/8+ | 216A | 390 | N/A | N/A | N/A | N/A | N/A | N/A | N/A | N/A | N/A | N/A |
| 10*31435 | 12-3-45 | Z | HENRY AND NANCY GARNER | J A PHILLIPS | 1/8+ | 55 | 394 | J A Phillips to South Penn Oil Company: 56/284 | South Penn Oil Company to South Penn Natural Gas Company: 33A/455 | South Penn Natural Gas Company to Dallis Snyder & Sam Beren dba Snyder & Beren: 39A/33 | Dallis Snyder & Muriel C Snyder, Sam Beren & Sarah Beren, dba Snyder and Beren to John H Robinson & George F Eagon: 39A/38 | John H Robinson, Blanche Eagon, Est of George F Eagon, decd, Mildred M Lartigue, Carl L Eagon, Elva Robinson, Est of John H Robinson, decd, & Mary Ellen Davis to Elva Robinson & Mary Ellen Davis: 43A/440 | Elva Robinson & Mary Ellen Davis to Andrew L Henry, Charles E Reed & Harry R Cronin: 44A/92 | Katherine A & Harry R Cronin Jr to Charles E & Kathryn C Reed: 51A/241 | Kathryn C Reed to Carl Perkins: 55A/54 | | Perkins Oil & Gas Inc to TH Exploration LLC: 251A/463 |
| **FORCE | 12-3-21 | cc | RACHEL AND JACOB COFFIELD | J A PHILLIPS | 1/8+ | 55 | 329 | J A Phillips to South Penn Oil Company: 56/284 | South Penn Oil Company to Tri State Gas Company: 73/348 & 73/353 | Tri-State Gas Company to The Manufacturers Light & Heat Company: 9A/141 | The Manufacturers Light & Heat Company to Columbia Gas Transmission Corp: 263/164 | Name Change - Columbia Gas Transmission Corporation changed its name to Columbia Gas Transmission LLC - 1/30/2009 | **FORCE POOL** | | | | |
| 10*21681 | 12-3-21 | | DOROTHY J HAAS | TH EXPLORATION LLC | 1/8+ | 214A | | N/A | N/A | N/A | N/A | N/A | N/A | N/A | N/A | N/A | N/A |
| 10*22229 | 12-3-21 | CC | MURIEL A MILLER | TH EXPLORATION LLC | 1/8+ | | 150 | | N/A | N/A | N/A | N/A | N/A | N/A | N/A | N/A | N/A |
| 10*22230 | 12-3-21 | | JOHN P SNYDER | TH EXPLORATION LLC | 1/8+ | 204A | 146 | N/A | N/A | N/A | N/A | N/A | N/A | N/A | N/A | N/A | N/A |
| | 12.2.21 | СС | HAMMETT LAND & MINERALS LLC SAMUEL C HAMMETT MANAGING MEMBER | TH EXPLORATION LLC | 1/8+ | 209a | 283 | N/A | N/A | N/A | N/A | N/A | N/A | N/A | N/A | N/A | N/A |
| 10*22694 10*23007 | 12-3-21 12-3-21 | | JOHN M PARSONS & ANTOINETTE L COSTANTINO | TH EXPLORATION LLC | 1/8+ | | 287 | N/A | N/A | N/A | N/A | N/A | N/A | N/A | N/A | N/A | N/A |
| 10*23007 | 12-3-21 | | VIVIAN A PARSONS | TH EXPLORATION LLC | 1/8+ | | 59 | N/A | N/A | N/A | N/A | N/A | N/A | N/A | N/A | N/A | N/A |
| 10*23512 | 12-3-21 | | RICHARD ALLEN FONNER AND LINDA M FONNER | TH EXPLORATION LLC | 1/8+ | 212A | 521 | N/A | N/A | N/A | N/A | N/A | N/A | N/A | N/A | N/A | N/A |
| 10*23719 | 12-3-21 | cc | BRENDA S FONNER | TH EXPLORATION LLC | | 213A | | N/A | N/A | N/A | N/A | N/A | N/A | N/A | N/A | N/A | N/A |
| 10*23797 | 12-3-21 | CC | FREDERICK R FONNER AND PENELOPE G FONNER | TH EXPLORATION LLC | 1/8+ | 213A | 703 | N/A | N/A | N/A | N/A | N/A | N/A | N/A | N/A | N/A | N/A |
| | | | | | | | | | | | | | | | | | |

| | | | r | THEFTONIA | 1/0. | 215A | 262 | N/A | NI/A | NI/A |
|---|---|--|--|---|--|--|--|--|--|--|--|--|--|--|--|--|--|
| | 12-3-21 | | JAMES H PARSONS JR JOHN E FONNER AND MICHELE D FONNER | TH EXPLORATION LLC TH EXPLORATION LLC | 1/8+ | 215A | | N/A | N/A N/A | N/A N/A |
| 10*24004 | 12-3-21 | CC | ROY C PARSONS | TH EXPLORATION LLC | 1/8+ | | | N/A |
| | 12-3-21 | | THOMAS L FONNER | TH EXPLORATION LLC | 1/8+ | 214A | | N/A |
| 10*24175 10*24602 | 12-3-21 12-3-21 | | HERBERT L MILLER AND BRENDA S MILLER | TH EXPLORATION LLC | 1/8+ | 215A | | N/A |
| 10*25009 | 12-3-21 | CC | FRANCES E ALLOWAY | TH EXPLORATION LLC | 1/8+ | 220A | | N/A |
| | 12-3-21 | CC | CHRISTOPHER TILLMAN AND KELLY L TILLMAN | TH EXPLORATION LLC | 1/8+ | 225A | | N/A |
| | 12-3-21 | CC | ROBERT FRANKLIN II FONNER AND KARYN FONNER | TH EXPLORATION LLC | 1/8+ | 226A | | N/A |
| | 12-3-21 | CC | JOHN IHNATOLYA AND CHARLOTTE IHNATOLYA | TH EXPLORATION LLC | 1/8+ | 229A | | N/A |
| | 12-3-21 | CC | BECKY LANE LLC | TH EXPLORATION LLC | 1/8+ | | 716 | N/A |
| | 12-3-21 | cc | BETTY JANE RICHARDSON FONNER | TH EXPLORATION LLC | 1/8+ | 232A | | N/A |
| 10*27963 | 12-3-21 | | STONE HILL MINERALS HOLDINGS LLC | TH EXPLORATION LLC | 1/8+ | 232A | | N/A |
| 10*28038 | 12-3-21 | CC | CHRISTINE C CONNOR AND WHILIAM KYLE CONNOR. | TH EXPLORATION LLC | 1/8+ | 234A | | N/A |
| 10 28030 | 12-5-21 | | To from the counce source the first section of the | COLOR | | | | | | | | total tip time black | | | | | |
| 1 1 | | | partment of | \$3 ΛM E\$ | | 1 | | | 1 | İ | | John H Robinson, Blanche | | | | | i 1 |
| | | | 10 1221 | 1 | | | | | | | | Eagon, Est of George F | | | | l . | 1 |
| 1 | - 1 | | | | l | | | | | | 1 | Eagon, decd, Mildred M | | | | | 1 1 |
| | 1 | | 7707 6 1 | IDUA | ĺ | | | | | | Dallis Snyder & Muriel C | Lartigue, Carl L Eagon, Elva | | | | | 1 |
| | | | ZZ0Z 6 I | 1 211 4 | | | | | | | Snyder, Sam Beren & | Robinson, Est of John H | | | | 1 | 1 |
| 1 1 | ļ | | | 1 | i | | i | | | South Penn Natural Gas | Sarah Beren, dba Snyder | Robinson, decd, & Mary | Elva Robinson & Mary Ellen | | | 1 | 1 |
| | 1 | | | lo aguio | | 1 | 1 | | South Penn Oil Company to | Company to Dallis Snyder | and Beren to John H | Ellen Davis to Elva | Davis to Andrew L Henry, | Katherine A & Harry R | [| Carl & Dorothy Louise | 1 |
| 1 | l | | OIJ 3UQ GS2 EINED SANAD VONAN DNA YRNAH | J | | 1 | 1 | J A Phillips to South Penn | South Penn Natural Gas | & Sam Beren dba Snyder | Robinson & George F | Robinson & Mary Ellen | Charles E Reed & Harry R | Cronin Jr to Charles E & | Kathryn C Reed to Carl | Perkins to Perkins Oil and | Perkins Oil & Gas Inc to TH |
| | 42.2.4 | - | HENRY AND NANCY GARNER 03/13 | DJH | 1/8+ | 55 | 394 | Oil Company: 56/284 | Company: 33A/455 | & Beren: 39A/33 | Eagon: 39A/38 | Davis: 43A/440 | Cronin: 44A/92 | Kathryn C Reed: 51A/241 | | Gas Inc: 84A/9 | Exploration LLC: 251A/463 |
| 10*31435 | 12-3-21 | cc | HENRY AND NANCY GARNER CONTRACT | DAT THERE'S | 1,01 | 1 ,,, | 1 354 | J., Company, Jojzo4 | Janipany, Jary 100 | 3.50.0 55.455 | 1 25,5 55.,756 | | | | . CINIIIS. SSAYS4 | Gas IIIC. GANS | Exploration ELC. 231A/463 |
| 1 1 | | | 1 | 1 | l | 1 | 1 | | l | | | John H Robinson, Blanche | | | | 1 | |
| 1 1 | Į. | | 1 | 1 | ļ | ł | 1 | 1 | l | | 1 | Eagon, Est of George F | l | | | 1 | 1 |
| | | | | | 1 | ı | | | | | 1 | Eagon, decd, Mildred M | | | | 1 | l i |
| | - 1 | | i | | 1 | | | 1 | l . | | Dallis Snyder & Muriel C | Lartigue, Carl L Eagon, Elva | | | | 1 | 1 |
| | | | | | | 1 | | | l | • | Snyder, Sam Beren & | Robinson, Est of John H | | | | 1 | 1 |
| 1 | 1 | | | | | 1 | | 1 | 1 | South Penn Natural Gas | Sarah Beren, dba Snyder | Robinson, decd, & Mary | Elva Robinson & Mary Ellen | | | 1 | |
| 1 1 | į | | | | | 1 | 1 | | South Penn Oil Company to | | and Beren to John H | Ellen Davis to Elva | Davis to Andrew L Henry, | Katherine A & Harry R | | Carl & Dorothy Louise | |
| 1 | | | | | | 1 | | LA BUILL AS COURT BOOK | | & Sam Beren dba Snyder | | Robinson & Mary Ellen | | 1 | V-MCDday-Cd | | المراجعة المراجعة المراجعة |
| 1 1 | | | | | 1 | | | J A Phillips to South Penn | | | Robinson & George F | | Charles E Reed & Harry R | Cronin Jr to Charles E & | Kathryn C Reed to Carl | Perkins to Perkins Oil and | |
| 10*31440 | 12-3-21 | CC_ | RACHEL AND JACOB COFFIELD | J A PHILLIPS | 1/8+ | 55 | 329 | Oil Company: 56/284 | Company: 33A/455 | & Beren: 39A/33 | Eagon: 39A/38 | Davis: 43A/440 | Cronin: 44A/92 | Kathryn C Reed: 51A/241 | | Gas Inc: 84A/9 | Exploration LLC: 251A/463 |
| 10*22229 | 12-3-13 | EE | MURIEL A MILLER | TH EXPLORATION LLC | 1/8+ | | | N/A |
| 10*22230 | 12-3-13 | EE | JOHN P SNYDER | TH EXPLORATION LLC | 1/8+ | 204A | 146 | N/A | N/A | N/A | l N/A | N/A | l N/A | N/A | l N/A | | l N/A I |
| A0 EEE30 | 12-3-13 | | | | | | | | | | | | | | | N/A | |
| 10*23007 | 12-3-13 | EE | JOHN M PARSONS & ANTOINETTE L COSTANTINO | TH EXPLORATION LLC | 1/8+ | 209A | | N/A |
| | | | JOHN M PARSONS & ANTOINETTE L COSTANTINO VIVIAN A PARSONS | TH EXPLORATION LLC TH EXPLORATION LLC | 1/8+ 1/8+ | 209A 212A | 59 | N/A N/A |
| 10*23007 | 12-3-13 | EE | JOHN M PARSONS & ANTOINETTE L COSTANTINO | TH EXPLORATION LLC TH EXPLORATION LLC TH EXPLORATION LLC | 1/8+ 1/8+ 1/8+ | 209A 212A 212A | 59 521 | N/A N/A N/A |
| 10*23007 10*23512 | 12-3-13 12-3-13 | EE EE | JOHN M PARSONS & ANTOINETTE L COSTANTINO VIVIAN A PARSONS RICHARD ALLEN FONNER AND LINDA M FONNER BRENDA S FONNER | TH EXPLORATION LLC TH EXPLORATION LLC TH EXPLORATION LLC TH EXPLORATION LLC | 1/8+ 1/8+ 1/8+ 1/8+ | 209A 212A 212A 213A | 59 521 410 | N/A N/A N/A N/A |
| 10*23007 10*23512 10*23697 | 12-3-13 12-3-13 12-3-13 | EE EE | JOHN M PARSONS & ANTOINETTE L COSTANTINO VIVIAN A PARSONS RICHARD ALLEN FONNER AND LINDA M FONNER | TH EXPLORATION LLC | 1/8+ 1/8+ 1/8+ 1/8+ 1/8+ | 209A 212A 212A 213A 213A | 59 521 410 703 | N/A N/A N/A N/A N/A |
| 10*23007 10*23512 10*23697 10*23719 | 12-3-13 12-3-13 12-3-13 12-3-13 | EE EE EE | JOHN M PARSONS & ANTOINETTE L COSTANTINO VIVIAN A PARSONS RICHARD ALLEN FONNER AND LINDA M FONNER BRENDA S FONNER | TH EXPLORATION LLC | 1/8+ 1/8+ 1/8+ 1/8+ 1/8+ 1/8+ | 209A 212A 212A 213A 213A 213A | 59 521 410 703 262 | N/A N/A N/A N/A N/A N/A |
| 10*23007 10*23512 10*23697 10*23719 10*23797 | 12-3-13 12-3-13 12-3-13 12-3-13 12-3-13 | EE EE EE EE | JOHN M PARSONS & ANTOINETTE L COSTANTINO VIVIAN A PARSONS RICHARD ALLEN FONNER AND LINDA M FONNER BRENDA S FONNER FREDERICK R FONNER AND PENELOPE G FONNER | TH EXPLORATION LLC | 1/8+ 1/8+ 1/8+ 1/8+ 1/8+ 1/8+ 1/8+ | 209A 212A 212A 213A 213A 215A 215A | 59 521 410 703 262 437 | N/A N/A N/A N/A N/A N/A N/A | N/A N/A N/A N/A N/A N/A N/A | N/A N/A N/A N/A N/A N/A | N/A N/A N/A N/A N/A N/A N/A | N/A N/A N/A N/A N/A N/A N/A | N/A N/A N/A N/A N/A N/A | N/A N/A N/A N/A N/A N/A | N/A N/A N/A N/A N/A N/A N/A | N/A N/A N/A N/A N/A N/A N/A | N/A N/A N/A N/A N/A N/A |
| 10*23007 10*23512 10*23697 10*23719 10*23797 10*23824 | 12-3-13 12-3-13 12-3-13 12-3-13 12-3-13 12-3-13 | EE EE EE EE | JOHN M PARSONS & ANTOINETTE L COSTANTINO VIVIAN A PARSONS RICHARD ALLEN FONNER AND LINDA M FONNER BRENDA S FONNER FREDERICK R FONNER AND PENELOPE G FONNER JAMES H PARSONS JR | TH EXPLORATION LLC | 1/8+ 1/8+ 1/8+ 1/8+ 1/8+ 1/8+ 1/8+ 1/8+ | 209A 212A 212A 213A 213A 215A 215A 215A | 59 521 410 703 262 437 517 | N/A N/A N/A N/A N/A N/A N/A | N/A N/A N/A N/A N/A N/A N/A N/A | N/A N/A N/A N/A N/A N/A N/A | N/A N/A N/A N/A N/A N/A N/A N/A |
| 10*23007 10*23512 10*23697 10*23719 10*23797 10*23824 10*24004 | 12-3-13 12-3-13 12-3-13 12-3-13 12-3-13 12-3-13 12-3-13 | EE EE EE EE EE | JOHIN M PARSONS & ANTOINETTE L COSTANTINO VIVIAN A PARSONS RICHARD ALLEN FONNER AND LINDA M FONNER BRENDA S FONNER FREDERICK R FONNER AND PENELOPE G FONNER JAMES I PARSONS JR JOHN E FONNER AND MICHELE D FONNER ROY C PARSONS THOMAS J FONNER | TH EXPLORATION LLC TH TEXPLORATION LLC TH EXPLORATION LLC | 1/8+ 1/8+ 1/8+ 1/8+ 1/8+ 1/8+ 1/8+ 1/8+ | 209A 212A 212A 213A 213A 215A 215A 215A 212A 214A | 59 521 410 703 262 437 517 | N/A N/A N/A N/A N/A N/A N/A N/A | N/A N/A N/A N/A N/A N/A N/A N/A | N/A N/A N/A N/A N/A N/A N/A N/A | N/A N/A N/A N/A N/A N/A N/A N/A | N/A N/A N/A N/A N/A N/A N/A N/A | N/A N/A N/A N/A N/A N/A N/A N/A N/A | N/A N/A N/A N/A N/A N/A N/A N/A | N/A N/A N/A N/A N/A N/A N/A N/A | N/A N/A N/A N/A N/A N/A N/A N/A | N/A N/A N/A N/A N/A N/A N/A N/A N/A |
| 10*23007 10*23512 10*23697 10*23719 10*23797 10*23824 10*24004 10*24148 | 12-3-13 12-3-13 12-3-13 12-3-13 12-3-13 12-3-13 12-3-13 12-3-13 | EE EE EE EE EE EE | JOHN M PARSONS & ANTOINETTE L COSTANTINO VIVIAN A PARSONS RICHARD ALLEN FONNER AND LINDA M FONNER BRENDA S FONNER FREDERICK R FONNER AND PENELOPE G FONNER JAMES H PARSONS IR JOHN E FONNER AND MICHELE D FONNER ROY C PARSONS | TH EXPLORATION LLC | 1/8+ 1/8+ 1/8+ 1/8+ 1/8+ 1/8+ 1/8+ 1/8+ | 209A 212A 212A 213A 213A 215A 215A 215A 212A 214A 215A | 59 521 410 703 262 437 517 71 402 | N/A N/A N/A N/A N/A N/A N/A N/A N/A | N/A N/A N/A N/A N/A N/A N/A N/A | N/A N/A N/A N/A N/A N/A N/A N/A N/A | N/A N/A N/A N/A N/A N/A N/A N/A N/A | N/A N/A N/A N/A N/A N/A N/A N/A N/A | N/A N/A N/A N/A N/A N/A N/A N/A N/A N/A | N/A N/A N/A N/A N/A N/A N/A N/A N/A N/A | N/A N/A N/A N/A N/A N/A N/A N/A N/A | N/A N/A N/A N/A N/A N/A N/A N/A N/A | N/A |
| 10*23007 10*23512 10*23697 10*23719 10*23797 10*23824 10*24004 10*24148 10*24175 | 12-3-13 12-3-13 12-3-13 12-3-13 12-3-13 12-3-13 12-3-13 12-3-13 12-3-13 | EE EE EE EE EE EE EE | JOHN M PARSONS & ANTOINETTE L COSTANTINO VIVIAN A PARSONS RICHARD ALLEN FONNER AND LINDA M FONNER BRENDA S FONNER FREDERICK R FONNER AND PENELOPE G FONNER JAMES H PARSONS IR JOHN E FONNER AND MICHELE D FONNER ROY C PARSONS THOMAS L FONNER HERBERT L MILLER AND BRENDA S MILLER FRANCES E ALLOWAY | TH EXPLORATION LLC TH TEXPLORATION LLC TH EXPLORATION LLC TH EXPLORATION LLC | 1/8+ 1/8+ 1/8+ 1/8+ 1/8+ 1/8+ 1/8+ 1/8+ | 209A 212A 212A 213A 213A 215A 215A 212A 214A 215A 220A | 59 521 410 703 262 437 517 71 402 887 | N/A N/A N/A N/A N/A N/A N/A N/A N/A | N/A N/A N/A N/A N/A N/A N/A N/A N/A | N/A N/A N/A N/A N/A N/A N/A N/A N/A N/A | N/A | N/A N/A N/A N/A N/A N/A N/A N/A N/A N/A | N/A N/A N/A N/A N/A N/A N/A N/A N/A N/A | N/A N/A N/A N/A N/A N/A N/A N/A N/A N/A | N/A | N/A N/A N/A N/A N/A N/A N/A N/A N/A N/A | N/A N/A N/A N/A N/A N/A N/A N/A N/A N/A |
| 10*23007 10*23512 10*23527 10*23719 10*23719 10*23797 10*23824 10*24004 10*24148 10*24175 10*24602 | 12-3-13 12-3-13 12-3-13 12-3-13 12-3-13 12-3-13 12-3-13 12-3-13 12-3-13 12-3-13 | EE EE EE EE EE EE EE EE | JOHN M PARSONS & ANTOINETTE L COSTANTINO VIVIAN A PARSONS RICHARD ALLEN FONNER AND LINDA M FONNER BRENDA S FONNER FREDERICK R FONNER AND PENELOPE G FONNER JAMES H PARSONS IR JOHN E FONNER AND MICHELE D FONNER ROY C PARSONS THOMAS L FONNER HERBERT L MILLER AND BRENDA S MILLER | TH EXPLORATION LLC | 1/8+ 1/8+ 1/8+ 1/8+ 1/8+ 1/8+ 1/8+ 1/8+ | 209A 212A 212A 213A 213A 215A 215A 212A 214A 215A 220A 225A | 59 521 410 703 262 437 517 71 402 887 771 | N/A N/A N/A N/A N/A N/A N/A N/A N/A N/A | N/A N/A N/A N/A N/A N/A N/A N/A N/A N/A | N/A | N/A N/A N/A N/A N/A N/A N/A N/A N/A N/A | N/A | N/A N/A N/A N/A N/A N/A N/A N/A N/A N/A | N/A N/A N/A N/A N/A N/A N/A N/A N/A N/A | N/A N/A N/A N/A N/A N/A N/A N/A N/A N/A | N/A N/A N/A N/A N/A N/A N/A N/A N/A N/A | N/A |
| 10*23007 10*23512 10*23597 10*23719 10*23797 10*23824 10*24004 10*24148 10*24175 10*24602 10*25009 | 12-3-13 12-3-13 12-3-13 12-3-13 12-3-13 12-3-13 12-3-13 12-3-13 12-3-13 12-3-13 12-3-13 | EE | JOHN M PARSONS & ANTOINETTE L COSTANTINO VIVIAN A PARSONS RICHARD ALLEN FONNER AND LINDA M FONNER BRENDA S FONNER FREDERICK R FONNER AND PENELOPE G FONNER JAMES H PARSONS IR JOHN E FONNER AND MICHELE D FONNER ROY C PARSONS THOMAS L FONNER HERBERT L MILLER AND BRENDA S MILLER FRANCES E ALLOWAY | TH EXPLORATION LLC | 1/8+ 1/8+ 1/8+ 1/8+ 1/8+ 1/8+ 1/8+ 1/8+ 1/8+ 1/8+ 1/8+ 1/8+ 1/8+ | 209A 212A 212A 213A 213A 215A 215A 212A 212A 215A 220A 225A 220A | 59 521 410 703 262 437 517 71 402 887 771 407 | N/A N/A N/A N/A N/A N/A N/A N/A N/A N/A | N/A N/A N/A N/A N/A N/A N/A N/A N/A N/A | N/A N/A N/A N/A N/A N/A N/A N/A N/A N/A | N/A | N/A | N/A | N/A | N/A | N/A N/A N/A N/A N/A N/A N/A N/A N/A N/A | N/A |
| 10*23007 10*23512 10*23697 10*23719 10*23719 10*23797 10*23824 10*24004 10*24148 10*24175 10*24602 10*25009 10*26986 | 12-3-13 12-3-13 12-3-13 12-3-13 12-3-13 12-3-13 12-3-13 12-3-13 12-3-13 12-3-13 12-3-13 12-3-13 12-3-13 12-3-13 12-3-13 | EE | JOHIN M PARSONS & ANTOINETTE L COSTANTINO VIVIAN A PARSONS RICHARD ALLEN FONNER AND LINDA M FONNER BRENDA S FONNER FREDERICK R FONNER AND PENELOPE G FONNER JAMES I PARSONS JR JOHN E FONNER AND MICHELE D FONNER ROY C PARSONS THOMAS L FONNER HERBERT L MILLER AND BRENDA S MILLER FRANCES E ALLOWAY CHRISTOPHER TILLMAN AND KELLY L TILLMAN | TH EXPLORATION LLC | 1/8+ 1/8+ 1/8+ 1/8+ 1/8+ 1/8+ 1/8+ 1/8+ 1/8+ 1/8+ 1/8+ 1/8+ 1/8+ 1/8+ 1/8+ 1/8+ | 209A 212A 212A 213A 213A 215A 215A 212A 214A 220A 225A 226A 229A | 59 521 410 703 262 437 517 71 402 887 771 407 590 | N/A N/A N/A N/A N/A N/A N/A N/A N/A N/A | N/A | N/A | N/A | N/A | N/A N/A N/A N/A N/A N/A N/A N/A N/A N/A | N/A N/A N/A N/A N/A N/A N/A N/A N/A N/A | N/A | N/A N/A N/A N/A N/A N/A N/A N/A N/A N/A | N/A |
| 10*23007 10*23512 10*23697 10*23739 10*23797 10*23797 10*24104 10*24104 10*24105 10*24602 10*25009 10*26923 10*26986 10*27309 | 12-3-13 12-3-13 12-3-13 12-3-13 12-3-13 12-3-13 12-3-13 12-3-13 12-3-13 12-3-13 12-3-13 12-3-13 12-3-13 12-3-13 12-3-13 | EE | JOHN M PARSONS & ANTOINETTE L COSTANTINO VIVIAN A PARSONS R RICHARD ALLEN FONNER AND LINDA M FONNER BRENDA S FONNER FREDERICK R FONNER AND PENELOPE G FONNER JIAMES H PARSONS IR JOHN E FONNER AND MICHELE D FONNER ROY C PARSONS THOMAS L FONNER HERBERT L MILLER AND BRENDA S MILLER FRANCES E ALLOWAY CHRISTOPHER TILLMAN AND KELLY L TILLMAN ROBERT FRANKLIN II FONNER AND KARYN FONNER | TH EXPLORATION LLC | 1/8+ 1/8+ 1/8+ 1/8+ 1/8+ 1/8+ 1/8+ 1/8+ | 209A 212A 212A 213A 213A 215A 215A 215A 215A 212A 220A 220A 225A 226A 229A | 59 521 410 703 262 437 517 71 402 887 771 407 590 716 | N/A | N/A | N/A | N/A | N/A | N/A | N/A | N/A | N/A | N/A |
| 10*23007 10*23512 10*23597 10*23799 10*23797 10*23824 10*24004 10*24148 10*24175 10*26986 10*26986 10*27309 | 12-3-13 12-3-13 12-3-13 12-3-13 12-3-13 12-3-13 12-3-13 12-3-13 12-3-13 12-3-13 12-3-13 12-3-13 12-3-13 12-3-13 12-3-13 12-3-13 | EE | JOHN M PARSONS & ANTOINETTE L COSTANTINO VIVIAN A PARSONS RESERVED FOR THE PROPERTY OF THE PRO | TH EXPLORATION LLC | 1/8+ 1/8+ 1/8+ 1/8+ 1/8+ 1/8+ 1/8+ 1/8+ 1/8+ 1/8+ 1/8+ 1/8+ 1/8+ 1/8+ 1/8+ 1/8+ | 209A 212A 212A 213A 213A 215A 215A 215A 215A 220A 225A 226A 229A 232A | 59 521 410 703 262 437 517 71 402 887 771 407 590 716 | N/A | N/A | N/A | N/A | N/A | N/A | N/A | N/A | N/A | N/A |
| 10*23007 10*23512 10*23697 10*23719 10*23719 10*23797 10*23824 10*24004 10*24175 10*24602 10*25009 10*26923 10*27598 10*27309 10*27549 | 12-3-13 12-3-13 12-3-13 12-3-13 12-3-13 12-3-13 12-3-13 12-3-13 12-3-13 12-3-13 12-3-13 12-3-13 12-3-13 12-3-13 12-3-13 | EE | IOHIM M PARSONS & ANTOINETTE L COSTANTINO VIVIAN A PARSONS RICHARD ALLEN FONNER AND LINDA M FONNER BRENDA S FONNER FREDERICK R FONNER AND PENELOPE G FONNER JAMES H FARSONS JR JOHN E FONNER AND MICHELE D FONNER ROY C PARSONS THOMAS L FONNER HERBERT L MILLER AND BRENDA S MILLER FRANCES E ALLOWAY CHRISTOPHER TILLMAN AND KELLY L TILLMAN ROBERT FRANKLIN II FONNER AND KARYN FONNER JOHN HINATOLYA AND CHARLOTTE HINATOLYA | TH EXPLORATION LLC | 1/8+ 1/8+ 1/8+ 1/8+ 1/8+ 1/8+ 1/8+ 1/8+ | 209A 212A 212A 213A 215A 215A 215A 212A 214A 220A 225A 226A 229A 232A 232A | 59 521 410 703 262 437 517 71 402 887 771 407 590 716 720 339 | N/A | N/A | N/A | N/A | N/A | N/A | N/A | N/A | N/A | N/A |
| 10*23007 10*23512 10*23697 10*23797 10*23797 10*23824 10*24004 10*24175 10*24602 10*25099 10*2593 10*26986 10*27548 10*27549 | 12-3-13 12-3-13 12-3-13 12-3-13 12-3-13 12-3-13 12-3-13 12-3-13 12-3-13 12-3-13 12-3-13 12-3-13 12-3-13 12-3-13 12-3-13 12-3-13 12-3-13 12-3-13 12-3-13 | EE | IONIN M PARSONS & ANTOINETTE L COSTANTINO VIVIAN A PARSONS RICHARD ALLEN FONNER AND LINDA M FONNER BRENDA S FONNER FREDERICK R FONNER AND PENELOPE G FONNER JAMES H PARSONS JR JOHN E FONNER AND MICHELE D FONNER ROY C PARSONS THOMAS L FONNER HERBERT L MILLER AND BRENDA S MILLER FRANCES E ALLOWAY CHRISTOPHER TILLMAN AND KELLY L TILLMAN ROBERT FRANKLIN II FONNER AND KARYN FONNER JOHN INNATOLYA AND CHARLOTTE IHNATOLYA BECKY LANE LLC BETTY JAME RICHARDSON FONNER | TH EXPLORATION LLC | 1/8+ 1/8+ 1/8+ 1/8+ 1/8+ 1/8+ 1/8+ 1/8+ | 209A 212A 212A 213A 215A 215A 215A 212A 214A 220A 225A 226A 229A 232A 232A | 59 521 410 703 262 437 517 71 402 887 771 407 590 716 | N/A | N/A | N/A | N/A | N/A | N/A | N/A | N/A | N/A | N/A |
| 10*23007 10*23512 10*23697 10*23719 10*23719 10*23797 10*23824 10*24004 10*24175 10*24602 10*25009 10*26923 10*27598 10*27309 10*27549 | 12-3-13 12-3-13 12-3-13 12-3-13 12-3-13 12-3-13 12-3-13 12-3-13 12-3-13 12-3-13 12-3-13 12-3-13 12-3-13 12-3-13 12-3-13 | EE | IONIN M PARSONS & ANTOINETTE L COSTANTINO VIVIAN A PARSONS RICHARD ALLEN FONNER AND LINDA M FONNER BRENDA S FONNER FREDERICK R FONNER AND PENELOPE G FONNER JAMES H PARSONS JR JOHN E FONNER AND MICHELE D FONNER ROY C PARSONS THOMAS L FONNER HERBERT L MILLER AND BRENDA S MILLER FRANCES E ALLOWAY CHRISTOPHER TILLMAN AND KELLY L TILLMAN ROBERT FRANKLIN I FONNER AND KARYN FONNER JOHN HINATOLYA AND CHARLOTTE HINATOLYA BECKY LANE LLC BETTY JANE RICHARDSON FONNER STONE HILL MINERALS HOLDINGS LLC | TH EXPLORATION LLC | 1/8+ 1/8+ 1/8+ 1/8+ 1/8+ 1/8+ 1/8+ 1/8+ | 209A 212A 212A 213A 215A 215A 215A 212A 214A 220A 225A 226A 229A 232A 232A | 59 521 410 703 262 437 517 71 402 887 771 407 590 716 720 339 | N/A | N/A | N/A | N/A | N/A | N/A | N/A | N/A | N/A | N/A |
| 10*23007 10*23512 10*23697 10*23799 10*23797 10*23824 10*24004 10*24175 10*24602 10*25009 10*26923 10*26923 10*27548 10*27548 | 12-3-13 12-3-13 12-3-13 12-3-13 12-3-13 12-3-13 12-3-13 12-3-13 12-3-13 12-3-13 12-3-13 12-3-13 12-3-13 12-3-13 12-3-13 12-3-13 12-3-13 12-3-13 12-3-13 | EE | IONIN M PARSONS & ANTOINETTE L COSTANTINO VIVIAN A PARSONS RICHARD ALLEN FONNER AND LINDA M FONNER BRENDA S FONNER FREDERICK R FONNER AND PENELOPE G FONNER JAMES H PARSONS JR JOHN E FONNER AND MICHELE D FONNER ROY C PARSONS THOMAS L FONNER HERBERT L MILLER AND BRENDA S MILLER FRANCES E ALLOWAY CHRISTOPHER TILLMAN AND KELLY L TILLMAN ROBERT FRANKLIN I FONNER AND KARYN FONNER JOHN HINATOLYA AND CHARLOTTE HINATOLYA BECKY LANE LLC BETTY JANE RICHARDSON FONNER STONE HILL MINERALS HOLDINGS LLC | TH EXPLORATION LLC | 1/8+ 1/8+ 1/8+ 1/8+ 1/8+ 1/8+ 1/8+ 1/8+ | 209A 212A 212A 213A 213A 215A 215A 215A 215A 226A 229A 226A 229A 232A 232A 232A | 59 521 410 703 262 437 517 71 402 887 771 407 796 796 796 797 798 698 798 798 798 798 798 798 798 7 | N/A | N/A | N/A | N/A | N/A | N/A | N/A | N/A | N/A | N/A |
| 10*23007 10*23512 10*23597 10*23597 10*23739 10*23739 10*23824 10*24004 10*24145 10*24105 10*25009 10*26986 10*27549 10*27548 10*27549 10*27548 | 12-3-13 12-3-13 12-3-13 12-3-13 12-3-13 12-3-13 12-3-13 12-3-13 12-3-13 12-3-13 12-3-13 12-3-13 12-3-13 12-3-13 12-3-13 12-3-13 12-3-13 12-3-13 | EE | JOHN M PARSONS & ANTOINETTE L COSTANTINO VIVIAN A PARSONS RICHARD ALLEN FONNER AND LINDA M FONNER BRENDA S FONNER FREDERICK R FONNER AND PENELOPE G FONNER JAMES H FARSONS JR JOHN E FONNER AND MICHELE D FONNER ROY C PARSONS THOMAS L FONNER HERBERT L MILLER AND BRENDA S MILLER FRANCES E ALLOWAY CHRISTOPHER TILLMAN AND KELLY L TILLMAN ROBERT FRANKLIN I FONNER AND KARYN FONNER JOHN HINATOLYA AND CHARLOTTE HINATOLYA BECKY LANE LLC BETTY JANE RICHARDSON FONNER STONE HILL MINERALS HOLDINGS LLC CHRISTINE C CONNOR AND WILLIAM KYLE CONNOR | TH EXPLORATION LLC | 1/8+ 1/8+ 1/8+ 1/8+ 1/8+ 1/8+ 1/8+ 1/8+ | 209A 212A 212A 213A 213A 215A 215A 215A 215A 225A 226A 226A 227A 232A 232A 232A | 59 521 410 703 262 437 517 71 402 887 771 407 590 716 720 339 | N/A | N/A | N/A | N/A | N/A | N/A | N/A | N/A | N/A | N/A |
| 10*23007 10*23512 10*23697 10*23697 10*23719 10*23797 10*23824 10*24004 10*24105 10*24602 10*25009 10*26923 10*26926 10*27548 10*27548 10*27549 | 12-3-13 12-3-13 12-3-13 12-3-13 12-3-13 12-3-13 12-3-13 12-3-13 12-3-13 12-3-13 12-3-13 12-3-13 12-3-13 12-3-13 12-3-13 12-3-13 12-3-13 12-3-13 12-3-13 | EE | IONIN M PARSONS & ANTOINETTE L COSTANTINO VIVIAN A PARSONS RICHARD ALLEN FONNER AND LINDA M FONNER BRENDA S FONNER FREDERICK R FONNER AND PENELOPE G FONNER JAMES H PARSONS JR JOHN E FONNER AND MICHELE D FONNER ROY C PARSONS THOMAS L FONNER HERBERT L MILLER AND BRENDA S MILLER FRANCES E ALLOWAY CHRISTOPHER TILLMAN AND KELLY L TILLMAN ROBERT FRANKLIN I FONNER AND KARYN FONNER JOHN HINATOLYA AND CHARLOTTE HINATOLYA BECKY LANE LLC BETTY JANE RICHARDSON FONNER STONE HILL MINERALS HOLDINGS LLC | TH EXPLORATION LLC | 1/8+ 1/8+ 1/8+ 1/8+ 1/8+ 1/8+ 1/8+ 1/8+ | 209A 212A 212A 213A 213A 215A 215A 215A 215A 226A 229A 226A 229A 232A 232A 232A | 59 521 410 703 262 437 517 71 402 887 771 407 796 796 796 797 798 698 798 798 798 798 798 798 798 7 | N/A | N/A | N/A | N/A | N/A | N/A | N/A | N/A | N/A | N/A |
| 10*23007 10*23512 10*23597 10*23597 10*23739 10*23739 10*23824 10*24004 10*24145 10*24105 10*25009 10*26986 10*27549 10*27548 10*27549 10*27548 | 12-3-13 12-3-13 12-3-13 12-3-13 12-3-13 12-3-13 12-3-13 12-3-13 12-3-13 12-3-13 12-3-13 12-3-13 12-3-13 12-3-13 12-3-13 12-3-13 12-3-13 12-3-13 | EE | JOHN M PARSONS & ANTOINETTE L COSTANTINO VIVIAN A PARSONS RICHARD ALLEN FONNER AND LINDA M FONNER BRENDA S FONNER FREDERICK R FONNER AND PENELOPE G FONNER JAMES H FARSONS JR JOHN E FONNER AND MICHELE D FONNER ROY C PARSONS THOMAS L FONNER HERBERT L MILLER AND BRENDA S MILLER FRANCES E ALLOWAY CHRISTOPHER TILLMAN AND KELLY L TILLMAN ROBERT FRANKLIN I FONNER AND KARYN FONNER JOHN HINATOLYA AND CHARLOTTE HINATOLYA BECKY LANE LLC BETTY JANE RICHARDSON FONNER STONE HILL MINERALS HOLDINGS LLC CHRISTINE C CONNOR AND WILLIAM KYLE CONNOR | TH EXPLORATION LLC | 1/8+ 1/8+ 1/8+ 1/8+ 1/8+ 1/8+ 1/8+ 1/8+ | 209A 212A 212A 213A 213A 215A 215A 215A 215A 226A 229A 226A 229A 232A 232A 232A | 59 521 410 703 262 437 517 71 402 887 771 407 796 796 796 797 798 698 798 798 798 798 798 798 798 7 | N/A | N/A | N/A | N/A | N/A | N/A | N/A | N/A | N/A | N/A |
| 10*23007 10*23512 10*23597 10*23597 10*23739 10*23739 10*23824 10*24004 10*24145 10*24105 10*25009 10*26986 10*27549 10*27548 10*27549 10*27548 | 12-3-13 12-3-13 12-3-13 12-3-13 12-3-13 12-3-13 12-3-13 12-3-13 12-3-13 12-3-13 12-3-13 12-3-13 12-3-13 12-3-13 12-3-13 12-3-13 12-3-13 12-3-13 | EE | JOHN M PARSONS & ANTOINETTE L COSTANTINO VIVIAN A PARSONS RICHARD ALLEN FONNER AND LINDA M FONNER BRENDA S FONNER FREDERICK R FONNER AND PENELOPE G FONNER JAMES H FARSONS JR JOHN E FONNER AND MICHELE D FONNER ROY C PARSONS THOMAS L FONNER HERBERT L MILLER AND BRENDA S MILLER FRANCES E ALLOWAY CHRISTOPHER TILLMAN AND KELLY L TILLMAN ROBERT FRANKLIN I FONNER AND KARYN FONNER JOHN HINATOLYA AND CHARLOTTE HINATOLYA BECKY LANE LLC BETTY JANE RICHARDSON FONNER STONE HILL MINERALS HOLDINGS LLC CHRISTINE C CONNOR AND WILLIAM KYLE CONNOR | TH EXPLORATION LLC | 1/8+ 1/8+ 1/8+ 1/8+ 1/8+ 1/8+ 1/8+ 1/8+ | 209A 212A 212A 213A 213A 215A 215A 215A 215A 226A 229A 226A 229A 232A 232A 232A | 59 521 410 703 262 437 517 71 402 887 771 407 796 796 796 797 798 698 798 798 798 798 798 798 798 7 | N/A | N/A | N/A | N/A | N/A | N/A | N/A | N/A | N/A | N/A |
| 10*23007 10*23512 10*23597 10*23597 10*23739 10*23739 10*23824 10*24004 10*24145 10*24105 10*25009 10*26986 10*27549 10*27548 10*27549 10*27548 | 12-3-13 12-3-13 12-3-13 12-3-13 12-3-13 12-3-13 12-3-13 12-3-13 12-3-13 12-3-13 12-3-13 12-3-13 12-3-13 12-3-13 12-3-13 12-3-13 12-3-13 12-3-13 | EE | JOHN M PARSONS & ANTOINETTE L COSTANTINO VIVIAN A PARSONS RICHARD ALLEN FONNER AND LINDA M FONNER BRENDA S FONNER FREDERICK R FONNER AND PENELOPE G FONNER JAMES H FARSONS JR JOHN E FONNER AND MICHELE D FONNER ROY C PARSONS THOMAS L FONNER HERBERT L MILLER AND BRENDA S MILLER FRANCES E ALLOWAY CHRISTOPHER TILLMAN AND KELLY L TILLMAN ROBERT FRANKLIN I FONNER AND KARYN FONNER JOHN HINATOLYA AND CHARLOTTE HINATOLYA BECKY LANE LLC BETTY JANE RICHARDSON FONNER STONE HILL MINERALS HOLDINGS LLC CHRISTINE C CONNOR AND WILLIAM KYLE CONNOR | TH EXPLORATION LLC | 1/8+ 1/8+ 1/8+ 1/8+ 1/8+ 1/8+ 1/8+ 1/8+ | 209A 212A 212A 213A 213A 215A 215A 215A 215A 226A 229A 226A 229A 232A 232A 232A | 59 521 410 703 262 437 517 71 402 887 771 407 796 796 796 797 798 698 798 798 798 798 798 798 798 7 | N/A | N/A | N/A | N/A | N/A | N/A | N/A | N/A | N/A | N/A |
| 10*23007 10*23512 10*23597 10*23597 10*23739 10*23739 10*23824 10*24004 10*24145 10*24105 10*25009 10*26986 10*27549 10*27548 10*27549 10*27548 | 12-3-13 12-3-13 12-3-13 12-3-13 12-3-13 12-3-13 12-3-13 12-3-13 12-3-13 12-3-13 12-3-13 12-3-13 12-3-13 12-3-13 12-3-13 12-3-13 12-3-13 12-3-13 | EE | JOHN M PARSONS & ANTOINETTE L COSTANTINO VIVIAN A PARSONS RICHARD ALLEN FONNER AND LINDA M FONNER BRENDA S FONNER FREDERICK R FONNER AND PENELOPE G FONNER JAMES H FARSONS JR JOHN E FONNER AND MICHELE D FONNER ROY C PARSONS THOMAS L FONNER HERBERT L MILLER AND BRENDA S MILLER FRANCES E ALLOWAY CHRISTOPHER TILLMAN AND KELLY L TILLMAN ROBERT FRANKLIN I FONNER AND KARYN FONNER JOHN HINATOLYA AND CHARLOTTE HINATOLYA BECKY LANE LLC BETTY JANE RICHARDSON FONNER STONE HILL MINERALS HOLDINGS LLC CHRISTINE C CONNOR AND WILLIAM KYLE CONNOR | TH EXPLORATION LLC | 1/8+ 1/8+ 1/8+ 1/8+ 1/8+ 1/8+ 1/8+ 1/8+ | 209A 212A 212A 213A 213A 215A 215A 215A 215A 225A 226A 229A 229A 232A 232A 232A | 59 521 410 703 262 437 517 71 402 887 771 407 796 796 796 797 798 698 798 798 798 798 798 798 798 7 | N/A | N/A | N/A | N/A | N/A | N/A | N/A | N/A | N/A | N/A |
| 10*23007 10*23512 10*23697 10*23739 10*23739 10*23739 10*23824 10*24148 10*24175 10*24602 10*25009 10*26986 10*27548 10*27548 10*27549 10*27548 | 12-3-13 12-3-13 12-3-13 12-3-13 12-3-13 12-3-13 12-3-13 12-3-13 12-3-13 12-3-13 12-3-13 12-3-13 12-3-13 12-3-13 12-3-13 12-3-13 12-3-13 12-3-13 | EE | JOHN M PARSONS & ANTOINETTE L COSTANTINO VIVIAN A PARSONS RICHARD ALLEN FONNER AND LINDA M FONNER BRENDA S FONNER FREDERICK R FONNER AND PENELOPE G FONNER JAMES H FARSONS JR JOHN E FONNER AND MICHELE D FONNER ROY C PARSONS THOMAS L FONNER HERBERT L MILLER AND BRENDA S MILLER FRANCES E ALLOWAY CHRISTOPHER TILLMAN AND KELLY L TILLMAN ROBERT FRANKLIN I FONNER AND KARYN FONNER JOHN HINATOLYA AND CHARLOTTE HINATOLYA BECKY LANE LLC BETTY JANE RICHARDSON FONNER STONE HILL MINERALS HOLDINGS LLC CHRISTINE C CONNOR AND WILLIAM KYLE CONNOR | TH EXPLORATION LLC | 1/8+ 1/8+ 1/8+ 1/8+ 1/8+ 1/8+ 1/8+ 1/8+ | 209A 212A 212A 213A 213A 215A 215A 215A 215A 225A 226A 229A 229A 232A 232A 232A | 59 521 410 703 262 437 517 71 402 887 771 407 796 796 796 797 798 698 798 798 798 798 798 798 798 7 | N/A | N/A | N/A | N/A | N/A | N/A | N/A | N/A | N/A | N/A |
| 10*23007 10*23512 10*23697 10*23739 10*23739 10*23739 10*23824 10*24148 10*24175 10*24602 10*25009 10*26986 10*27548 10*27548 10*27549 10*27548 | 12-3-13 12-3-13 12-3-13 12-3-13 12-3-13 12-3-13 12-3-13 12-3-13 12-3-13 12-3-13 12-3-13 12-3-13 12-3-13 12-3-13 12-3-13 12-3-13 12-3-13 12-3-13 | EE | JOHN M PARSONS & ANTOINETTE L COSTANTINO VIVIAN A PARSONS RICHARD ALLEN FONNER AND LINDA M FONNER BRENDA S FONNER FREDERICK R FONNER AND PENELOPE G FONNER JAMES H FARSONS JR JOHN E FONNER AND MICHELE D FONNER ROY C PARSONS THOMAS L FONNER HERBERT L MILLER AND BRENDA S MILLER FRANCES E ALLOWAY CHRISTOPHER TILLMAN AND KELLY L TILLMAN ROBERT FRANKLIN I FONNER AND KARYN FONNER JOHN HINATOLYA AND CHARLOTTE HINATOLYA BECKY LANE LLC BETTY JANE RICHARDSON FONNER STONE HILL MINERALS HOLDINGS LLC CHRISTINE C CONNOR AND WILLIAM KYLE CONNOR | TH EXPLORATION LLC | 1/8+ 1/8+ 1/8+ 1/8+ 1/8+ 1/8+ 1/8+ 1/8+ | 209A 212A 212A 213A 213A 215A 215A 215A 215A 225A 226A 229A 229A 232A 232A 232A | 59 521 410 703 262 437 517 71 402 887 771 407 796 796 796 797 798 698 798 798 798 798 798 798 798 7 | N/A | N/A | N/A | N/A | N/A | N/A | N/A | N/A | N/A | N/A |
| 10*23007 10*23512 10*23697 10*23797 10*23797 10*23824 10*24004 10*24175 10*24602 10*25009 10*26986 10*27549 10*27549 10*27549 10*27549 10*27549 | 12-3-13 12-3-13 12-3-13 12-3-13 12-3-13 12-3-13 12-3-13 12-3-13 12-3-13 12-3-13 12-3-13 12-3-13 12-3-13 12-3-13 12-3-13 12-3-13 12-3-13 12-3-13 | EE | JOHN M PARSONS & ANTOINETTE L COSTANTINO VIVIAN A PARSONS RICHARD ALLEN FONNER AND LINDA M FONNER BRENDA S FONNER FREDERICK R FONNER AND PENELOPE G FONNER JAMES H FARSONS JR JOHN E FONNER AND MICHELE D FONNER ROY C PARSONS THOMAS L FONNER HERBERT L MILLER AND BRENDA S MILLER FRANCES E ALLOWAY CHRISTOPHER TILLMAN AND KELLY L TILLMAN ROBERT FRANKLIN I FONNER AND KARYN FONNER JOHN HINATOLYA AND CHARLOTTE HINATOLYA BECKY LANE LLC BETTY JANE RICHARDSON FONNER STONE HILL MINERALS HOLDINGS LLC CHRISTINE C CONNOR AND WILLIAM KYLE CONNOR | TH EXPLORATION LLC | 1/8+ 1/8+ 1/8+ 1/8+ 1/8+ 1/8+ 1/8+ 1/8+ | 209A 212A 212A 213A 213A 215A 215A 215A 215A 225A 226A 229A 229A 232A 232A 232A | 59 521 410 703 262 437 517 71 402 887 771 407 796 796 796 797 798 698 798 798 798 798 798 798 798 7 | N/A | N/A | N/A | N/A | N/A | N/A | N/A | N/A | N/A | N/A |
| 10*23007 10*23512 10*23697 10*23797 10*23797 10*23824 10*24004 10*24175 10*24602 10*25009 10*26986 10*27549 10*27549 10*27549 10*27549 10*27549 | 12-3-13 12-3-13 12-3-13 12-3-13 12-3-13 12-3-13 12-3-13 12-3-13 12-3-13 12-3-13 12-3-13 12-3-13 12-3-13 12-3-13 12-3-13 12-3-13 12-3-13 12-3-13 | EE | JOHN M PARSONS & ANTOINETTE L COSTANTINO VIVIAN A PARSONS RICHARD ALLEN FONNER AND LINDA M FONNER BRENDA S FONNER FREDERICK R FONNER AND PENELOPE G FONNER JAMES H FARSONS JR JOHN E FONNER AND MICHELE D FONNER ROY C PARSONS THOMAS L FONNER HERBERT L MILLER AND BRENDA S MILLER FRANCES E ALLOWAY CHRISTOPHER TILLMAN AND KELLY L TILLMAN ROBERT FRANKLIN I FONNER AND KARYN FONNER JOHN HINATOLYA AND CHARLOTTE HINATOLYA BECKY LANE LLC BETTY JANE RICHARDSON FONNER STONE HILL MINERALS HOLDINGS LLC CHRISTINE C CONNOR AND WILLIAM KYLE CONNOR | TH EXPLORATION LLC | 1/8+ 1/8+ 1/8+ 1/8+ 1/8+ 1/8+ 1/8+ 1/8+ | 209A 212A 212A 213A 213A 215A 215A 215A 215A 225A 226A 229A 229A 232A 232A 232A | 59 521 410 703 262 437 517 71 402 887 771 407 796 796 796 797 798 698 798 798 798 798 798 798 798 7 | N/A | N/A | N/A | N/A | N/A | N/A | N/A | N/A | N/A | N/A |
| 10*23007 10*23507 10*23512 10*23519 10*23719 10*23739 10*23824 10*24004 10*24108 10*24108 10*245009 10*26923 10*26923 10*27549 10*27549 10*27549 10*27963 10*27963 | 12-3-13 12-3-13 12-3-13 12-3-13 12-3-13 12-3-13 12-3-13 12-3-13 12-3-13 12-3-13 12-3-13 12-3-13 12-3-13 12-3-13 12-3-13 12-3-13 12-3-13 12-3-13 12-3-13 | EE | JOHN M PARSONS & ANTOINETTE L COSTANTINO VIVIAN A PARSONS RICHARD ALLEN FONNER AND LINDA M FONNER BRENDA S FONNER FREDERICK R FONNER AND PENELOPE G FONNER JAMES H PARSONS IR JOHN E FONNER AND MICHELE D FONNER ROY C PARSONS THOMAS L FONNER HERBERT L MILLER AND BRENDA S MILLER FRANCES E ALLOWAY CHRISTOPHER TILLMAN AND KELLY L TILLMAN ROBERT FRANKLIN II FONNER AND KARYN FONNER JOHN HINATOLYA AND CHARLOTTE HNATOLYA BECKY LANE LIC BETTY JANE LIC BETTY JANE LIC CHRISTINE C CONNOR AND WILLIAM KYLE CONNOR DOROTHY J HAAS | TH EXPLORATION LLC | 1/8+ 1/8+ 1/8+ 1/8+ 1/8+ 1/8+ 1/8+ 1/8+ | 209A 2112A 2112A 2113A 2115A 2115A 2115A 2112A 2216A 2226A 2226A 2232A 232A 232A 232A 232A | 59 521 410 703 262 437 517 71 402 887 771 407 590 716 720 339 623 | N/A | N/A | N/A | N/A | N/A | N/A | N/A | N/A | N/A | N/A |
| 10*23007 10*23512 10*23597 10*23797 10*23797 10*23824 10*24004 10*24175 10*24602 10*25009 10*26986 10*27549 10*27549 10*27549 10*27549 | 12-3-13 12-3-13 12-3-13 12-3-13 12-3-13 12-3-13 12-3-13 12-3-13 12-3-13 12-3-13 12-3-13 12-3-13 12-3-13 12-3-13 12-3-13 12-3-13 12-3-13 12-3-13 | EE | IONIN M PARSONS & ANTOINETTE L COSTANTINO VIVIAN A PARSONS RICHARD ALLEN FONNER AND LINDA M FONNER BRENDA S FONNER FREDERICK R FONNER AND PENELOPE G FONNER JAMES H PARSONS JR JOHN E FONNER AND MICHELE D FONNER ROY C PARSONS THOMAS L FONNER HERBERT L MILLER AND BRENDA S MILLER FRANCES E ALLOWAY CHRISTOPHER TILLMAN AND KELLY L TILLMAN ROBERT FRANKLIN I FONNER AND KARYN FONNER JOHN HINATOLYA AND CHARLOTTE HINATOLYA BECKY LANE LLC BETTY JANE RICHARDSON FONNER STONE HILL MINERALS HOLDINGS LLC CHRISTINE C CONNOR AND WILLIAM KYLE CONNOR DOROTHY J HAAS | TH EXPLORATION LLC | 1/8+ 1/8+ 1/8+ 1/8+ 1/8+ 1/8+ 1/8+ 1/8+ | 209A 2112A 2112A 2113A 2115A 2115A 2115A 2112A 2216A 2226A 2226A 2232A 232A 232A 232A 232A | 59 521 410 703 262 437 517 71 402 887 771 407 796 796 796 797 798 698 798 798 798 798 798 798 798 7 | N/A | N/A | N/A | N/A | N/A | N/A | N/A | N/A | N/A | N/A |
| 10*23007 10*23512 10*23597 10*23719 10*23719 10*23797 10*23824 10*24004 10*24108 10*24108 10*245009 10*26923 10*26923 10*27549 10*27549 10*27549 10*27963 10*27963 | 12-3-13 12-3-13 12-3-13 12-3-13 12-3-13 12-3-13 12-3-13 12-3-13 12-3-13 12-3-13 12-3-13 12-3-13 12-3-13 12-3-13 12-3-13 12-3-13 12-3-13 12-3-13 12-3-13 | EE | JOHN M PARSONS & ANTOINETTE L COSTANTINO VIVIAN A PARSONS RICHARD ALLEN FONNER AND LINDA M FONNER BRENDA S FONNER FREDERICK R FONNER AND PENELOPE G FONNER JAMES H PARSONS IR JOHN E FONNER AND MICHELE D FONNER ROY C PARSONS THOMAS L FONNER HERBERT L MILLER AND BRENDA S MILLER FRANCES E ALLOWAY CHRISTOPHER TILLMAN AND KELLY L TILLMAN ROBERT FRANKLIN II FONNER AND KARYN FONNER JOHN HINATOLYA AND CHARLOTTE HNATOLYA BECKY LANE LIC BETTY JANE LIC BETTY JANE LIC CHRISTINE C CONNOR AND WILLIAM KYLE CONNOR DOROTHY J HAAS | TH EXPLORATION LLC | 1/8+ 1/8+ 1/8+ 1/8+ 1/8+ 1/8+ 1/8+ 1/8+ | 209A 2112A 2112A 2113A 2115A 2115A 2115A 2124A 2124A 220A 225A 225A 226A 229A 232A 232A 232A 232A 234A | 59 521 410 703 262 437 517 71 402 887 771 407 590 716 720 339 623 | N/A | N/A | N/A | N/A | N/A | N/A | N/A | N/A | N/A | N/A |

| _ | | | | | | | | | | | | | | <u>,</u> | | | | |
|---|----------|-----------|----|------------------|-----------------------------|------|-----|-----|-----|--|---|---|---|------------------------|--|------------------------|--|---|
| | 10*39463 | 12-3-4 | GG | J P COOPER ET AL | SOUTH PENN OIL COMPANY | 1/8+ | 56 | 245 | N/A | | Hope Natural Gas Company to Consolidated Gas Supply Corp: 233/387 | Consolidated Gas Supply Corp to Consolidated Gas Transmission Corp: 66A/69 | Consolidated Gas Transmission Corp to CNG Development Company: 67A/452 | Producing Company Eff. | Name Change - CNG Producing Company changed name into Dominion Exploration & Producing Inc 5/10/2000 | Consol Gas Company: CB | Merger - Consol Gas Company merged with and into CNX Gas Company LLC: MB 96/307 | CNX Gas Company LLC to TH Exploration LLC: 270A/479 |
| | 10*39463 | 12-3-3.1 | нн | J P COOPER ET AL | SOUTH PENN OIL COMPANY | 1/8+ | 56 | 245 | N/A | South Penn Oll Company to Hope Natural Gas Company: 9A/227 | Hope Natural Gas Company to Consolidated Gas Supply Corp: 233/387 | Consolidated Gas Supply Corp to Consolidated Gas Transmission Corp: 66A/69 | Consolidated Gas Transmission Corp to CNG Development Company: 67A/452 | Producing Company Eff. | Name Change - CNG Producing Company changed name into Dominion Exploration & Producing Inc 5/10/2000 | Consol Gas Company: CB | Merger - Consol Gas Company merged with and into CNX Gas Company LLC: MB 96/307 | CNX Gas Company LLC to TH Exploration LLC: 270A/479 |
| | 10*39463 | 12-3-4.3 | мм | J P COOPER ET AL | SOUTH PENN OIL COMPANY | 1/8+ | 56 | 245 | N/A | South Penn Oil Company to Hope Natural Gas Company: 9A/227 | Hope Natural Gas Company to Consolidated Gas Supply Corp: 233/387 | Consolidated Gas Supply Corp to Consolidated Gas Transmission Corp: 66A/69 | Consolidated Gas Transmission Corp to CNG Development Company: 67A/452 | Producing Company Eff. | Name Change - CNG Producing Company changed name into Dominion Exploration & Producing Inc 5/10/2000 | Consol Gas Company: CB | | CNX Gas Company LLC to TH Exploration LLC: 270A/479 |
| | 10*39463 | 12-3-4.5 | PP | J P COOPER ET AL | SOUTH PENN OIL COMPANY | 1/8+ | 56 | 245 | N/A | South Penn Oil Company to Hope Natural Gas Company: 9A/227 | Hope Natural Gas Company to Consolidated Gas Supply Corp: 233/387 | Consolidated Gas Supply Corp to Consolidated Gas Transmission Corp: 66A/69 | Consolidated Gas Transmission Corp to CNG Development Company: 67A/452 | Producing Company Eff. | Name Change - CNG Producing Company changed name into Dominion Exploration & Producing Inc 5/10/2000 | Consol Gas Company: CB | Merger - Consol Gas Company merged with and into CNX Gas Company LLC: MB 96/307 | CNX Gas Company LLC to TH Exploration LLC: 270A/479 |
| / | 10*22496 | 12-3-1 | QQ | JAMES W KLUG | AMERICAN PETROLEUM PARTNERS | 1/8+ | 923 | 543 | N/A | N/A | N/A | N/A | N/A | N/A | N/A | N/A | N/A | American Petroleum Partners LLC to TH Exploration LLC: 207A/706 |
| | 10*22496 | 5-25-11.2 | RR | JAMES W KLUG | AMERICAN PETROLEUM PARTNERS | 1/8+ | 923 | 543 | N/A | N/A | N/A | N/A | N/A | N/A | N/A | N/A | N/A | American Petroleum Partners LLC to TH Exploration LLC: 207A/706 |



MEMORANDUM OF PARTIAL ASSIGNMENT OF OIL AND GAS LEASES

STATE OF WEST VIRGINIA \$ \$ COUNTY OF WETZEL \$

This MEMORANDUM OF PARTIAL ASSIGNMENT OF OIL AND GAS LEASES (hereinafter, the "Memorandum") has been executed by and between PERKINS OIL & GAS, INC., a West Virginia corporation, whose address is 2966 Northwest Turnpike, Pennsboro, West Virginia 26415 (hereinafter the "Assignor"), and TH EXPLORATION, LLC, a Texas limited liability company (hereinafter the "Assignee") whose address is 1320 South University Drive, Suite 500, Fort Worth, Texas 76107. Assignor and Assignee are sometimes referred to herein, collectively, as the "Parties" and, individually, as a "Party." This Memorandum is being executed for the purpose of providing notice to third parties of the execution of a certain Partial Assignment of Oil and Gas Leases (hereinafter, the "Assignment"), by and between the Parties.

WHEREAS, Assignor is the current owner and lessee of certain oil and gas leases located in Wetzel County, West Virginia, covering specific parcels and being more particularly described on Exhibit "A" attached hereto and made a part hereof (collectively, the "Oil and Gas Leases").

In the Assignment dated effective as of the 15th day of October, 2020 (hereinafter, the "Effective Date") and this Memorandum, Assignor does hereby GRANT, BARGAIN, SELL, CONVEY, TRANSFER and ASSIGN unto Assignee, all right, title and interest in and to the Oil and Gas Leases INSOFAR AND ONLY INSOFAR as each lease and parcel covers those formations lying between two hundred (200) feet above and two hundred (200) feet below the formations commonly known to as the Utica/Point Pleasant Shale formations, or the stratigraphic equivalent thereof (such depths and formations being referred to as the "Assigned Formations"). The Assigned Formations are included with and part of the Assigned Rights as defined in the Assignment.

EXCLUDING THEREFROM AND EXCEPTING AND RESERVING UNTO THE ASSIGNOR, ITS SUCCESSORS AND ASSIGNS, THE OVERRIDING ROYALTY INTEREST, as defined in the Assignment.

The Assignment contains various other terms, provisions and conditions, all of which are incorporated herein by reference, and made a part hereof in all respects as though the same were fully set forth herein. To the extent that there are any inconsistencies between this Memorandum and the Assignment, the terms and provisions of the Assignment shall prevail.

Assignor does hereby bind itself and its successors and assigns to warrant and forever defend all and singular title to the Assigned Formations unto Assignee and Assignee's successors and assigns, against every person whomsoever lawfully claiming or to claim the same or any part thereof, by through, or under Assignor, but not otherwise.

This Memorandum is made expressly subject to the terms and conditions of the Purchase and Sale Agreement dated June, 24, 2020, by and between the Parties, all of which are fully incorporated herein by reference (the "Purchase Agreement").

This Memorandum may be executed in multiple counterparts, each of which shall be deemed an original instrument, but all such counterparts together shall constitute but one agreement.

[TWO SIGNATURE PAGES TO FOLLOW]

Alis y 9 2022

CYMONZBINKE 64 TE2TS 600 2 BYKKA CONKL BILLE2TO VAEKICYN BELKOTENN BYKLNEKE



STATE OF WEST VIRGIUIA

COUNTY OF WETZEL

THIS ASSIGNMENT AND CONVEYANCE (the "Assignment") is made and entered into this 18th day of May, 2018, and made effective December 12, 2017 (the "Effective Date"), by and between AMERICAN PETROLEUM PARTNERS OPERATING, LLC, (hereinafter "Assignor and the Assignor of that certain Acreage Trade Agreement between the Assignor and the Assignor and the Assignor and the Assignor and terms used but not defined herein and defined in the Acreage Trade Agreement shall have the meanings given to such terms in the Acreage Trade Agreement shall have

VESIGNMENT AND CONVEYANCE

MITNESSETH:

WHEREAS, Assignor desires to assign, set over, and transfer to Assignee all of Assignor's right, title, and interest in and to those certain Oil and Gas Leases situated in Wetzel County, West Virginia, as described in Exhibit "A", attached hereto and made a part hereof (hereinafter the "Leases"); and

WHEREAS, Assignor desires to assign, set over, and transfer to Assignee all of Assignor's right, title, and interest in and to the Leases as described below.

NOW, THEREFORE, for good and valuable consideration, the receipt and sufficiency of which are hereby acknowledged, and subject to the limited warranties, restrictions and conditions hereinafter mentioned, the parties hereto, intending to be legally bound, do covenant and agree as follows:

Assignment. Assignor does hereby grant, bargain, sell, convey, deliver, as of the Effective Date, to Assignee, its respective successors and assigns, forever, all of Assignor's right, title and interest in and to the Leases, and the same assigns, forever, all of Assignor's right, title and interest in and to the Leases, and the lands covered thereby, together with all rights incident thereto and appurtenances thereon.

TO HAVE AND TO HOLD such right, title and interest in and to the Leases unto Assignee or its designee, and their respective successors and assigns, forever, in accordance with the provisions of this Assignment.

2. <u>Special Warranty.</u> Assignor represents and warrants that Assignor has not conveyed or otherwise encumbered (other than Permitted Encumbrances) its interest in the

VASSIGNMENT OF OIL AND GAS LEASES

This ASSIGNMENT OF OIL AND GAS LEASES (hereinafter, "Assignment"), made the 7th day of October, 2021 (hereinafter, "Effective Date"), is by and between CNX GAS COMPANY LLC, a Viginia limited liability company, whose address is 1000 CONSOL Energy Drive, Suite 400, Canonsburg, Penrsylvania 15317 (hereinafter "Assignment to "Party" shall be deemed at all times to mean Assigner or Assignee and to "Parties" shall be deemed to mean both Assignor and Assignee. Capitalized terms used or Assignee and to "Parties" shall be deemed to mean both Assignor and Assignee. Optically the company of Assignee and to "Parties" shall be deemed to mean both Assignor and Assignee. Defined berein shall have the meaning given such terms in the Acreage Trade Agreement, by and but not defined herein shall have the meaning given such terms in the Acreage Trade Agreement, by and between Assignor and Assignee dated May 26, 2021 (the "Trade Agreement,").

WHEREAS, Assignor desires to assign all of Assignor's right, title and interest in and to the Assigned Rights (as defined below), as more particularly described in this Assignment.

NOW, THEREFORE, for and in consideration of TEN AND NO/100 DOLLARS (\$10.00) and other valuable consideration, the receipt and sufficiency of which are hereby acknowledged, Assignor does hereby GRANT, BARCAIN, ASSIGN, TRANSFER, AND CONVEY unto Assignee the following "Assigned Rights" expressly excluding the Retained Rights (as defined below):

- All of Assignor's right, title, and interest in and to the oil and gas leases described on Exhibit A attached hereto and made a part hereof located in Wetzel County, West Virginia ("Leases") TO THE EXTENT AND ONLY TO THE EXTENT of the Utica/Point Pleasant Formation (as defined below) (the Leases limited to the Utica/Point Pleasant Formation are the "Leasehold Rights");
- all rights expressly granted under the Leases including rights related to, or necessary in connection with, the ownership, exploration, drilling, development, or operation of the Leasehold Rights, including, without limitation, any pooling or unitization, any ability to shut-in a well(s), and the non-exclusive access rights to conduct seismic, geophysical, and other investigations, install pipelines, roadways, surface locations, water and/or power lines, impoundments, structures, tanks, gas gathering and/or metering facilities, and all other related facilities; and
- (c) to the extent the formations shallower than the Utica/Point Pleasant Formation are owned or controlled by Assignor, the non-exclusive right to penetrate and drill through, but not stimulate, perforate or produce, the formations shallower than the Utica/Point Pleasant Formation.

 Formation in order to drill and produce from the Utica/Point Pleasant Formation.

TO HAVE AND TO HOLD the Assigned Rights unto Assignee, its respective successors and assigns, subject to the terms of this Assignment.

"Retained Rights" means: (i) any and all existing oil and/or gas wells currently in, on, or pertaining to the Leases ("Retained Wells"), (ii) all depths and formations for each Lease described on Exhibit A other than the Utica/Point Pleasant Formation ("Retained Formations"), (iii) all rights relating to, or necessary in connection with, the ownership, exploration, drilling, development, or operation of the Retained Wells and Retained Formations, including, without limitation, any pooling or unitization, any ability to shut-in any Retained Wells, and the non-exclusive access rights to conduct seismic, geophysical, and other investigations, install pipelines, roadways, surface locations, water and/or power lines, and other investigations, install pipelines, roadways, surface locations, water and/or power lines,

Charles of the Control of the Contro

(q)

DPS LAND SERVICES-AMANDA 6000 TOWN CENTER DLVD STE 145 CANGHISHURG PA 15317-5841

MEMORANDUM OF SURFACE USE AGREEMENT

This Memorandum of Surface Use Agreement ("Memorandum") made this Z day of _ 2021 by and between Charles Lee & Betty Jean Huggins, husband and wife, whose address is 5352 Palmer Ridge Road, Proctor, WV 26055, (hereinafter collectively called "Surface Owner"), and TH EXPLORATION, LLC, a Texas limited liability company, with an address of 1320 S. University Drive, Suite 500, Fort Worth, TX 76107, (hereinafter called "Company").

WITNESSETH

For and in consideration of the sum of Ten Dollars (\$10.00) and other good and valuable consideration, the receipt and sufficiency of which is hereby acknowledged, and intending to be legally bound, Surface Owner did make and execute in favor of Company a Surface Use Agreement (the "Agreement") dated (cy)5 , 2021 and made effective 10 , 2021 which provides for a five (5) year term ("Agreement Term") covering Surface Owner's interest in the following described lands (the "Lands"):

The Lands are located, all or part, in Proctor District, Wetzel County, State of West Virginia, and including lands identified as: 12-8-16, and described for the purposes of this Memorandum as containing 39.19 acres, and Lands located, all or part, in Proctor District, Wetzel County, State of West Virginia, and including all contiguous or appurtenant lands owned by Surface Owner, as described in that certain deed dated July 1, 1987 and recorded in the office of the County Clark of the aforeseid County in Deed Book, 322-120.

The Company desires to use the portion of Land labeled as "Limit of Disturbance - Pad" and "Limit of Disturbance - Access Road" on the attached Exhibit A for the construction and installation of access roads, drilling pads, tanks, fences, pits and any other facilities or equipment necessary or convenient for the drilling, completion, production, operation, and maintenance of the Company's operations on or off the Land as well as to lay, maintain, excavate, construct, survey, re-construct, operate, tie into, inspect, enlarge, repair, replace, alter, clear trees and other obstructions, and remove, one or more above and/or below ground pipelines, whether permanent or temporary, with fittings and appliances, for the transportation of potable and non-potable fresh water, produced water, completion backflow water, oil, gas and other liquid or gaseous products/substances to and from wells drilled, or to be drilled, on or off the Lands and the Surface Owner is agreeable to the same on the terms and conditions set out in the Agreement.

The Agreement also grants unto Company, Surface Owner's consent to and an easement for the drilling, production, and operation of shallow and deep horizontal or vertical oil and gas wells at any legal location(s) upon the surface of the Lands pursuant to W. Va. Code §§ 22-6A and 22C-9-7(b)(4) and applicable regulations.

The Agreement, with all of its terms, covenants and other provisions, is referred to and incorporated into this Memorandum for all purposes. This Memorandum is placed of record for the purpose of giving notice of the Agreement. Nothing contained in this Memorandum will alter or amend any of the terms and provisions of the Agreement. In the event of any conflict between this Memorandum and the Agreement, the terms and conditions of the Agreement shall control.

IN WITNESS WHEREOF this Memorandum of Surface Use Agreement is executed as of the date first above written.

Surface Owner. Charles Lee Huggins

Company: TH EXPLORATION, LLC

Name: Benjamin J. Irwin Title: Attorney-in-Fact

APR 28 COX

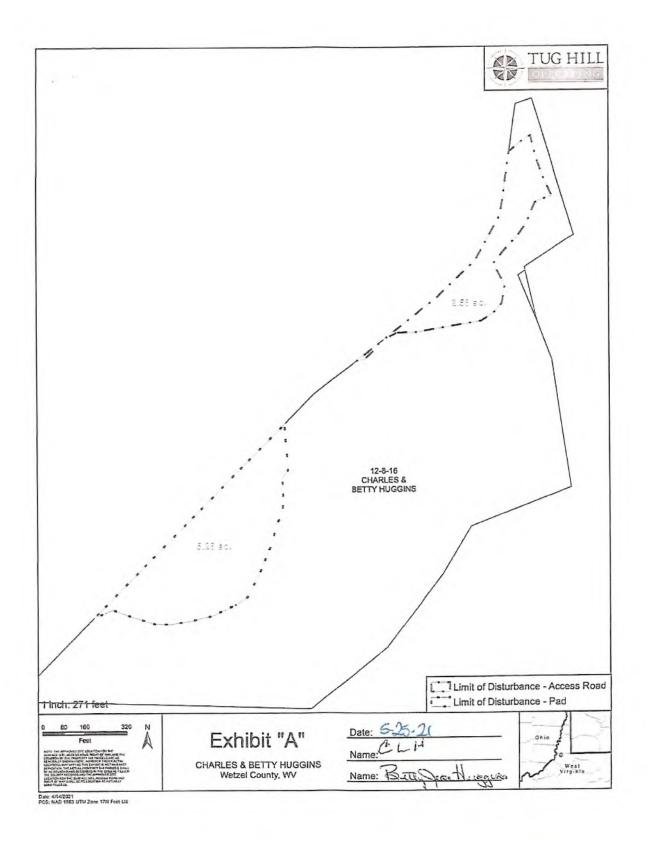
ACKNOWLEDGEMENT

| STATE OF WEST VIRGINIA | 100 |
|--|--|
| COUNTY OF WETZEL |) SS:) |
| undersigned authority, personally appeared Charl | 021, before me, a notary public, the es Lee Huggins, known to me (or |
| satisfactorily proven) to be the person whose name is and acknowledged that he/she executed the same for IN WITNESS WHEREOF, I hereunto set | or the purposes therein contained. |
| My Commission Expires: Agraft 204 Signature: Not | ary Public |
| Name/Notary Public (print): 19. Col Feathe- | OFFICIAL SEAL |
| ACKNOWLEDGEM | NOTARY PUBLIC |
| STATE OF WEST VIRGINIA | ELLAMORE, WV 26267 My commission expires August 8, 5021 |
| COUNTY OF WETZEL |) |
| On this the <u>JS</u> day of <u>Mou</u> , 20 undersigned authority, personally appeared Betty satisfactorily proven) to be the person whose name and acknowledged that he/she executed the same from the transfer of the | is subscribed to the within instrument, or the purposes therein contained. |
| My Commission Expires Signature: No | Par Public |
| Name/Notary Public (print): Mesh Fauther ACKNOWLEDGEM | OFFICIAL SEAL NOTARY PUBLIC STATE OF WEST VINGUINA MICAH FFATHER MC71 EDX 132 E ELLAMORE, WY 20057 My commission a cpire. August 8, 2021 |
| COMMONWEALTH OF PENNSYLVANIA |) SS: |
| COUNTY OF WASHINGTON |) |
| On this, the day of | TON, LLC, a Texas limited liability g authorized to do so, executed the ned by signing the name of the |
| IN WITNESS WHEREOF, I hereunto set | my hand and official seal. |
| My Commission Expires: 2/6/24 Signature | Notary Public |
| Name/Notary Public (print): DANG G. DELA | washington Section 16, 2024 |
| Prepared by and please return to: TH Exploration, LLC | |
| 1320 S. University Drive, Suite 500 | Member, Pennsylvania Association of Notaries |

APR 2 8 2022

APR 2 8 7022

APR 2 8 7022



APR 2 8 2022



HAWA WORKO PS LAND SERVICES 1000 THAN CENTER MLUS STE 145 CANSIGOUS PA 15517-3841

MEMORANDUM OF SURFACE USE AGREEMENT

This Memorandum of Surface Use Agreement ("Memorandum") made this day of 2021 by and between Elnora Tuttle, by her Power-of-Attorney whose address is 6768 Proctor Creek Road, Proctor, WV 26055, (hereinafter collectively called "Surface Owner"), and TH EXPLORATION, LLC, a Texas limited liability company, with an address of 1320 S. University Drive, Suite 500, Fort Worth, TX 76107, (hereinafter called "Company").

WITNESSETH

For and in consideration of the sum of Ten Dollars (\$10.00) and other good and valuable consideration, the receipt and sufficiency of which is hereby acknowledged, and intending to be legally bound, Surface Owner did make and execute in favor of Company a Surface Use Agreement (the "Agreement") dated [14], 2021 and made effective [14], 2021 which provides for a ten (10) year term ("Agreement Term") covering Surface Owner's interest in the following described lands (the "Lands"):

The Lands are located, all or part, in Proctor District, Wetzel County, State of West Virginia, and including lands identified as: 12-8-15, and described for the purposes of this Memorandum as containing 39.2 acres, and Lands located, all or part, in Proctor District, Wetzel County, State of West Virginia, and including all contiguous or appurtenant lands owned by Surface Owner, as described in that certain deed dated July 25, 1985 and recorded in the office of the County Clerk of the aforesaid County in Deed Book, 315-62.

The Company desires to use the portion of Land labeled as "Limit of Disturbance — Pad" and "Limit of Disturbance — Access Road" on the attached Exhibit A for the construction and installation of access roads, drilling pads, tanks, fences, pits and any other facilities or equipment necessary or convenient for the drilling, completion, production, operation, and maintenance of the Company's operations on or off the Land as well as to lay, maintain, excavate, construct, survey, re-construct, operate, tie into, inspect, enlarge, repair, replace, alter, clear trees and other obstructions, and remove, one or more above and/or below ground pipelines, whether permanent or temporary, with fittings and appliances, for the transportation of potable and non-potable fresh water, produced water, completion backflow water, oil, gas and other liquid or gaseous products/substances to and from wells drilled, or to be drilled, on or off the Lands and the Surface Owner is agreeable to the same on the terms and conditions set out in the Agreement.

The Agreement also grants unto Company, Surface Owner's consent to and an easement for the drilling, production, and operation of shallow and deep horizontal or vertical oil and gas wells at any legal location(s) upon the surface of the Lands pursuant to W. Va. Code §§ 22-6A and 22C-9-7(b)(4) and applicable regulations.

The Agreement, with all of its terms, covenants and other provisions, is referred to and incorporated into this Memorandum for all purposes. This Memorandum is placed of record for the purpose of giving notice of the Agreement. Nothing contained in this Memorandum will alter or amend any of the terms and provisions of the Agreement. In the event of any conflict between this Memorandum and the Agreement, the terms and conditions of the Agreement shall control.

IN WITNESS WHEREOF this Memorandum of Surface Use Agreement is executed as of the date first above written.

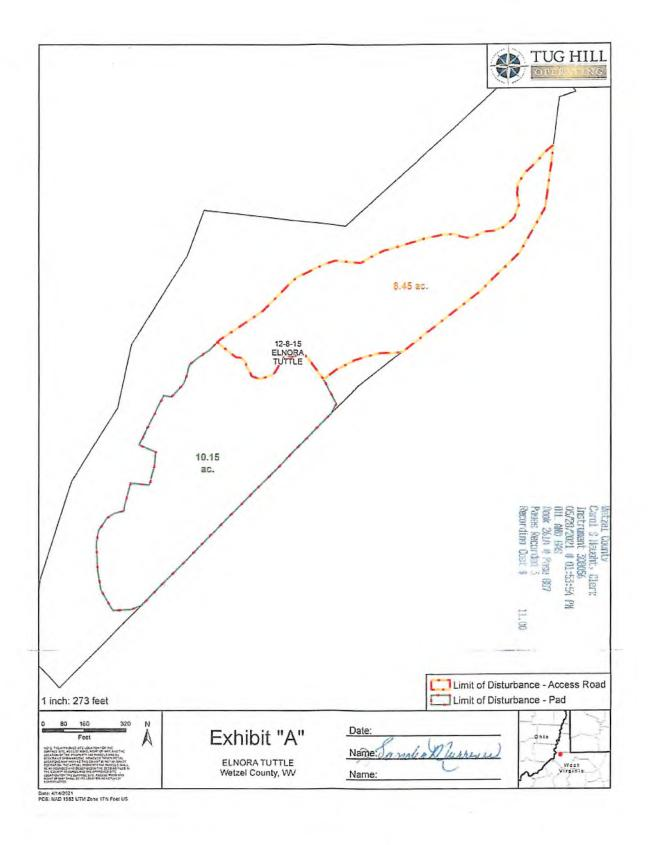
Surface Owner

Sandra Murriner
Power-of-Attorney

Company: TH EXPLORATION, LLC

Name: Benjamin J. Irwin Title: Attorney-in-Fact

APR 2 8 707



RECEIVED Office of Oil and G and APR 2 8 2022

WW Department or Environmental Protection





P O Box 12359 Spring, Texas 77391-2359 www.swn.com

July 6, 2022

SENT VIA EMAIL

Oil and Gas Conservation Commission Attn: Ms. Susan Rose 601 57th Street SE Charleston, WV 25304

Re: Objection to Intentional Deviation of New Deep Well

Tug Hill Operating, LLC – Elmer N-14HU Tug Hill Operating, LLC – Elmer N-15HU Tug Hill Operating, LLC – Elmer N-16HU Tug Hill Operating, LLC – Elmer N-17HU

Dear Ms. Rose:

SWN Production Company, LLC ("SWN") hereby withdraws the May 11, 2022 objections to the above referenced applications filed on behalf of Tug Hill Operating, LLC.

If you have any questions or concerns, please contact the undersigned at (832) 796-6162 or via email at brandi williams@swn.com.

Respectfully Submitted:

SWN Production Company, LLC

Brandi Williams, CPL

Brandi Williams

Staff Landman

R2 NV+





P O Box 12359 Spring, Texas 77391-2359 www.swn.com

May 11, 2022

SENT VIA EMAIL

Oil and Gas Conservation Commission Attn: Ms. Susan Rose 601 57th Street SE Charleston, WV 25304

Re: Objection to Intentional Deviation of New Deep Well

Tug Hill Operating, LLC – Elmer N-14HU Tug Hill Operating, LLC – Elmer N-15HU Tug Hill Operating, LLC – Elmer N-16HU

Tug Hill Operating, LLC - Elmer N-17HU

Dear Ms. Rose:

SWN Production Company, LLC ("SWN") hereby objects to the reference applications filed on behalf of Tug Hill Operating, LLC and requests the Commission to schedule a hearing regarding the same. SWN respectfully requests a full and complete copy of the referenced application(s).

If you have any questions or concerns, please contact the undersigned at (832) 796-6162 or via email at brandi williams@swn.com.

Respectfully Submitted:

SWN Production Company, LLC

Branch Williams

Brandi Williams, CPL

Staff Landman

R2 NV+



Oil and Gas Conservation Commission 601 57th Street SE, Charleston, WV 25304 304-414-1239

Randall M. Albert, Chairman dep.wv.gov

May 2, 2022

Equinor USA Onshore Properties, Inc. 6300 Bridge Point Pkwy Bldg 2 Ste 100 Austin TX 78730

9489 0090 0027 6402 6048 73

RE: Intentional Deviation of New Deep Well

Tug Hill Operating, LLC - Elmer N-17HU

Dear Sir or Ma'am:

Please be advised that Tug Hill Operating, LLC, has applied to the Oil and Gas Conservation Commission for approval to intentionally deviate a new deep well. The Code of State Regulations Title 39 Section 1.4.10 requires that the Commission notify the offset operators of the applicants' intent to deviate the proposed well. You are receiving this notice because you are listed as an offset operator (unleased mineral owner is also an "offset operator") to the proposed well. Any offset operator has ten days to object to the Commissions' granting approval to the proposed deviation. If you file an objection, the Commission will schedule a hearing and you will be notified of the date and time to attend.

A copy of the location plat is enclosed for your review. If no objection(s) are received within ten 10 days from the date of delivery, the application will be processed in the normal manner.

If you have any questions please call me at (304) 414-1239.

Sincerely,

Susan Rose

Administrator



Dear Susan Rose:

The following is in response to your request for proof of delivery on your item with the tracking number: 9489 0090 0027 6402 6048 73.

Item Details

Status:

Delivered, Left with Individual

Status Date / Time:

May 18, 2022, 9:29 am

Location:

HOUSTON, TX 77042

Postal Product: Extra Services: First-Class Mail®

Certified Mail™

Return Receipt Electronic

Shipment Details

Weight:

8lb, 14.0oz

Recipient Signature

Signature of Recipient:

CO 4219.1

Address of Recipient:

2107 GHYWEST

Note: Scanned image may reflect a different destination address due to Intended Recipient's delivery instructions on file.

Thank you for selecting the United States Postal Service® for your mailing needs. If you require additional assistance, please contact your local Post Office™ or a Postal representative at 1-800-222-1811.



Oil and Gas Conservation Commission 601 57th Street SE, Charleston, WV 25304 304-414-1239

Randall M. Albert, Chairman dep.wv.gov

May 2, 2022

TH Exploration, LLC 1320 S. University Dr Ste 500 Ft Worth TX 76107

4489 0090 0027 6402 6048 59

RE:

Intentional Deviation of New Deep Well

Tug Hill Operating, LLC - Elmer N-17HU

Dear Sir or Ma'am:

Please be advised that Tug Hill Operating, LLC, has applied to the Oil and Gas Conservation Commission for approval to intentionally deviate a new deep well. The Code of State Regulations Title 39 Section 1.4.10 requires that the Commission notify the offset operators of the applicants' intent to deviate the proposed well. You are receiving this notice because you are listed as an offset operator (unleased mineral owner is also an "offset operator") to the proposed well. Any offset operator has ten days to object to the Commissions' granting approval to the proposed deviation. If you file an objection, the Commission will schedule a hearing and you will be notified of the date and time to attend.

A copy of the location plat is enclosed for your review. If no objection(s) are received within ten 10 days from the date of delivery, the application will be processed in the normal manner.

If you have any questions please call me at (304) 414-1239.

Sincerely,

Susan Rose

Administrator



Dear Susan Rose:

The following is in response to your request for proof of delivery on your item with the tracking number: 9489 0090 0027 6402 6048 59.

Item Details

Status: Delivered, Front Desk/Reception/Mail Room

Status Date / Time: May 6, 2022, 2:51 pm

Location: FORT WORTH, TX 76107

Postal Product: First-Class Mail®
Extra Services: Certified Mail™

Return Receipt Electronic

Shipment Details

Weight: 8lb, 15.5oz

Recipient Signature

Signature of Recipient:

13205 Univerent

Address of Recipient:

76151 F 500

Note: Scanned image may reflect a different destination address due to Intended Recipient's delivery instructions on file.

Thank you for selecting the United States Postal Service® for your mailing needs. If you require additional assistance, please contact your local Post Office™ or a Postal representative at 1-800-222-1811.



Oil and Gas Conservation Commission 601 57th Street SE, Charleston, WV 25304 304-414-1239

Randall M. Albert, Chairman dep.wv.gov

May 2, 2022

Columbia Gas Transmission LLC 1700 MacCorkle Ave SE Charleston WV 25314 9489 0090 0027 6402 6049 27

RE: Intentional Deviation of New Deep Well

Tug Hill Operating, LLC - Elmer N-17HU

Dear Sir or Ma'am:

Please be advised that Tug Hill Operating, LLC, has applied to the Oil and Gas Conservation Commission for approval to intentionally deviate a new deep well. The Code of State Regulations Title 39 Section 1.4.10 requires that the Commission notify the offset operators of the applicants' intent to deviate the proposed well. You are receiving this notice because you are listed as an offset operator (unleased mineral owner is also an "offset operator") to the proposed well. Any offset operator has ten days to object to the Commissions' granting approval to the proposed deviation. If you file an objection, the Commission will schedule a hearing and you will be notified of the date and time to attend.

A copy of the location plat is enclosed for your review. If no objection(s) are received within ten 10 days from the date of delivery, the application will be processed in the normal manner.

If you have any questions please call me at (304) 414-1239.

Sincerely,

Susan Rose Administrator



Dear Susan Rose:

The following is in response to your request for proof of delivery on your item with the tracking number: 9489 0090 0027 6402 6049 27.

Item Details

Status: Delivered, Individual Picked Up at Postal Facility

Status Date / Time: May 6, 2022, 10:32 am
Location: CHARLESTON, WV 25301

Postal Product: First-Class Mail®
Extra Services: Certified Mail™

Return Receipt Electronic

Shipment Details

Weight: 6lb, 12.6oz

Recipient Signature

Signature of Recipient:

Address of Recipient:

X Jan 3 de 3 de Tours When My Me My

Note: Scanned image may reflect a different destination address due to Intended Recipient's delivery instructions on file.

Thank you for selecting the United States Postal Service[®] for your mailing needs. If you require additional assistance, please contact your local Post Office[™] or a Postal representative at 1-800-222-1811.



Oil and Gas Conservation Commission 601 57th Street SE, Charleston, WV 25304 304-414-1239

Randall M. Albert, Chairman dep.wv.gov

May 2, 2022

Conklin Center For The Multi-Hanicapped Blind 405 White St Daytona Beach FL 32114

9489 0090 0027 6402 6049 34

RE:

Intentional Deviation of New Deep Well Tug Hill Operating, LLC – Elmer N-17HU

Dear Sir or Ma'am:

Please be advised that Tug Hill Operating, LLC, has applied to the Oil and Gas Conservation Commission for approval to intentionally deviate a new deep well. The Code of State Regulations Title 39 Section 1.4.10 requires that the Commission notify the offset operators of the applicants' intent to deviate the proposed well. You are receiving this notice because you are listed as an offset operator (unleased mineral owner is also an "offset operator") to the proposed well. Any offset operator has ten days to object to the Commissions' granting approval to the proposed deviation. If you file an objection, the Commission will schedule a hearing and you will be notified of the date and time to attend.

A copy of the location plat is enclosed for your review. If no objection(s) are received within ten 10 days from the date of delivery, the application will be processed in the normal manner.

If you have any questions please call me at (304) 414-1239.

Sincerely,

Susan Rose Administrator



Dear Susan Rose:

The following is in response to your request for proof of delivery on your item with the tracking number: 9489 0090 0027 6402 6049 34.

Item Details

Status: Delivered to Agent for Final Delivery

Status Date / Time: May 6, 2022, 2:48 pm

Location: DAYTONA BEACH, FL 32114

Postal Product: First-Class Mail®
Extra Services: Certified Mail™

Return Receipt Electronic

Shipment Details

Weight: 5lb, 0.5oz

Recipient Signature

Signature of Recipient: (Authorized Agent)

Address of Recipient:

405 mhite

C.V.1-19

Note: Scanned image may reflect a different destination address due to Intended Recipient's delivery instructions on file.

Thank you for selecting the United States Postal Service® for your mailing needs. If you require additional assistance, please contact your local Post Office™ or a Postal representative at 1-800-222-1811.



Oil and Gas Conservation Commission 601 57th Street SE, Charleston, WV 25304 304-414-1239

Randall M. Albert, Chairman dep.wv.gov

May 2, 2022

Jami Pazuchanics 116 Dinsmore St Belle Vernon PA 15012-2602 9489 0090 0027 6402 6049 41

RE:

Intentional Deviation of New Deep Well

Tug Hill Operating, LLC - Elmer N-17HU

Dear Sir or Ma'am:

Please be advised that Tug Hill Operating, LLC, has applied to the Oil and Gas Conservation Commission for approval to intentionally deviate a new deep well. The Code of State Regulations Title 39 Section 1.4.10 requires that the Commission notify the offset operators of the applicants' intent to deviate the proposed well. You are receiving this notice because you are listed as an offset operator (unleased mineral owner is also an "offset operator") to the proposed well. Any offset operator has ten days to object to the Commissions' granting approval to the proposed deviation. If you file an objection, the Commission will schedule a hearing and you will be notified of the date and time to attend.

A copy of the location plat is enclosed for your review. If no objection(s) are received within ten 10 days from the date of delivery, the application will be processed in the normal manner.

If you have any questions please call me at (304) 414-1239.

Sincerely,

Susan Rose Administrator



Dear Susan Rose:

The following is in response to your request for proof of delivery on your item with the tracking number: 9489 0090 0027 6402 6049 41.

Item Details

Status: Delivered, Left with Individual

Status Date / Time: May 5, 2022, 2:35 pm

Location: BELLE VERNON, PA 15012

Postal Product: First-Class Mail®
Extra Services: Certified Mail™

Return Receipt Electronic

Shipment Details

Weight: 5lb, 0.2oz

Recipient Signature

Signature of Recipient:

Address of Recipient:

Note: Scanned image may reflect a different destination address due to Intended Recipient's delivery instructions on file.

Thank you for selecting the United States Postal Service® for your mailing needs. If you require additional assistance, please contact your local Post Office™ or a Postal representative at 1-800-222-1811.



Oil and Gas Conservation Commission 601 57th Street SE, Charleston, WV 25304 304-414-1239

Randall M. Albert, Chairman dep.wv.gov

May 2, 2022

DWG Oil and Gas Acquisitions LLC 356 Nicholson Loop Rd Morgantown WV 26508

9489 0090 0027 6402 6049 58

RE: Intentional Deviation of New Deep Well

Tug Hill Operating, LLC - Elmer N-17HU

Dear Sir or Ma'am:

Please be advised that Tug Hill Operating, LLC, has applied to the Oil and Gas Conservation Commission for approval to intentionally deviate a new deep well. The Code of State Regulations Title 39 Section 1.4.10 requires that the Commission notify the offset operators of the applicants' intent to deviate the proposed well. You are receiving this notice because you are listed as an offset operator (unleased mineral owner is also an "offset operator") to the proposed well. Any offset operator has ten days to object to the Commissions' granting approval to the proposed deviation. If you file an objection, the Commission will schedule a hearing and you will be notified of the date and time to attend.

A copy of the location plat is enclosed for your review. If no objection(s) are received within ten 10 days from the date of delivery, the application will be processed in the normal manner.

If you have any questions please call me at (304) 414-1239.

Sincerely,

Susan Rose Administrator



Dear Susan Rose:

The following is in response to your request for proof of delivery on your item with the tracking number: 9489 0090 0027 6402 6049 58.

| Item Details | | | | | | | |
|-------------------------|---------------------------------|--|--|--|--|--|--|
| Status: | Delivered, Left with Individual | | | | | | |
| Status Date / Time: | May 4, 2022, 12:25 pm | | | | | | |
| Location: | MORGANTOWN, WV 26508 | | | | | | |
| Postal Product: | First-Class Mail® | | | | | | |
| Extra Services: | Certified Mail™ | | | | | | |
| | Return Receipt Electronic | | | | | | |
| Shipment Details | | | | | | | |
| Weight: | 5lb, 1.0oz | | | | | | |
| Recipient Signature | | | | | | | |
| Signature of Recipient: | | | | | | | |
| Address of Recipient: | | | | | | | |

Note: Scanned image may reflect a different destination address due to Intended Recipient's delivery instructions on file.

Thank you for selecting the United States Postal Service® for your mailing needs. If you require additional assistance, please contact your local Post Office™ or a Postal representative at 1-800-222-1811.



Oil and Gas Conservation Commission 601 57th Street SE, Charleston, WV 25304 304-414-1239

Randall M. Albert, Chairman dep.wv.gov

May 2, 2022

Herman Eugene Coffield 3502 Plaudit Place Owensboro KY 42303

9489 0090 0027 6402 6049 65

RE: Intentional Deviation of New Deep Well

Tug Hill Operating, LLC - Elmer N-17HU

Dear Sir or Ma'am:

Please be advised that Tug Hill Operating, LLC, has applied to the Oil and Gas Conservation Commission for approval to intentionally deviate a new deep well. The Code of State Regulations Title 39 Section 1.4.10 requires that the Commission notify the offset operators of the applicants' intent to deviate the proposed well. You are receiving this notice because you are listed as an offset operator (unleased mineral owner is also an "offset operator") to the proposed well. Any offset operator has ten days to object to the Commissions' granting approval to the proposed deviation. If you file an objection, the Commission will schedule a hearing and you will be notified of the date and time to attend.

A copy of the location plat is enclosed for your review. If no objection(s) are received within ten 10 days from the date of delivery, the application will be processed in the normal manner.

If you have any questions please call me at (304) 414-1239.

Sincerely,

Susan Rose

Administrator



Dear Susan Rose:

The following is in response to your request for proof of delivery on your item with the tracking number: 9489 0090 0027 6402 6049 65.

Item Details

Status: Delivered, Individual Picked Up at Post Office

Status Date / Time: May 9, 2022, 12:04 pm
Location: OWENSBORO, KY 42301

Postal Product: First-Class Mail®
Extra Services: Certified Mail™

Return Receipt Electronic

Shipment Details

Weight: 5lb, 0.2oz

Recipient Signature

Signature of Recipient:

3502 PLAUDIT PL

Address of Recipient:

Note: Scanned image may reflect a different destination address due to Intended Recipient's delivery instructions on file.

Thank you for selecting the United States Postal Service® for your mailing needs. If you require additional assistance, please contact your local Post Office™ or a Postal representative at 1-800-222-1811.



Oil and Gas Conservation Commission 601 57th Street SE, Charleston, WV 25304 304-414-1239

Randall M. Albert, Chairman dep.wv.gov

May 2, 2022

Humane Society Environmental Defense Fund

257 Park Ave S

RE:

9489 0090 0027 6402 6049 72

New York NY 10010

Intentional Deviation of New Deep Well

Tug Hill Operating, LLC - Elmer N-17HU

Dear Sir or Ma'am:

Please be advised that Tug Hill Operating, LLC, has applied to the Oil and Gas Conservation Commission for approval to intentionally deviate a new deep well. The Code of State Regulations Title 39 Section 1.4.10 requires that the Commission notify the offset operators of the applicants' intent to deviate the proposed well. You are receiving this notice because you are listed as an offset operator (unleased mineral owner is also an "offset operator") to the proposed well. Any offset operator has ten days to object to the Commissions' granting approval to the proposed deviation. If you file an objection, the Commission will schedule a hearing and you will be notified of the date and time to attend.

A copy of the location plat is enclosed for your review. If no objection(s) are received within ten 10 days from the date of delivery, the application will be processed in the normal manner.

If you have any questions please call me at (304) 414-1239.

Sincerely,

Susan Rose

Administrator



Dear Susan Rose:

The following is in response to your request for proof of delivery on your item with the tracking number: 9489 0090 0027 6402 6049 72.

Item Details

Status: Delivered, Individual Picked Up at Post Office

Status Date / Time: May 6, 2022, 10:28 am

Location: NEW YORK, NY 10010

Postal Product: First-Class Mail®
Extra Services: Certified Mail™

Return Receipt Electronic

Shipment Details

Weight: 4lb, 15.2oz

Recipient Signature

Signature of Recipient:

Address of Recipient:



Note: Scanned image may reflect a different destination address due to Intended Recipient's delivery instructions on file.

Thank you for selecting the United States Postal Service® for your mailing needs. If you require additional assistance, please contact your local Post Office™ or a Postal representative at 1-800-222-1811.



Oil and Gas Conservation Commission 601 57th Street SE, Charleston, WV 25304 304-414-1239

Randall M. Albert, Chairman dep.wv.gov

May 2, 2022

Mary Jane Bartolo 2538 Tam O Shanter Dr NW Cleveland TN 37312

9489 0090 0027 6402 6049 89

RE: Intentional Deviation of New Deep Well
Tug Hill Operating, LLC – Elmer N-17HU

Dear Sir or Ma'am:

Please be advised that Tug Hill Operating, LLC, has applied to the Oil and Gas Conservation Commission for approval to intentionally deviate a new deep well. The Code of State Regulations Title 39 Section 1.4.10 requires that the Commission notify the offset operators of the applicants' intent to deviate the proposed well. You are receiving this notice because you are listed as an offset operator (unleased mineral owner is also an "offset operator") to the proposed well. Any offset operator has ten days to object to the Commissions' granting approval to the proposed deviation. If you file an objection, the Commission will schedule a hearing and you will be notified of the date and time to attend.

A copy of the location plat is enclosed for your review. If no objection(s) are received within ten 10 days from the date of delivery, the application will be processed in the normal manner.

If you have any questions please call me at (304) 414-1239.

Sincerely,

Susan Rose Administrator



Dear Susan Rose:

The following is in response to your request for proof of delivery on your item with the tracking number: 9489 0090 0027 6402 6049 89.

Item Details

Status: Delivered, Left with Individual

Status Date / Time: May 7, 2022, 1:43 pm

Location: CLEVELAND, TN 37312

Postal Product: First-Class Mail®
Extra Services: Certified Mail™

Return Receipt Electronic

Shipment Details

Weight: 5lb, 0.2oz

Recipient Signature

Signature of Recipient:

Address of Recipient:

Note: Scanned image may reflect a different destination address due to Intended Recipient's delivery instructions on file.

Thank you for selecting the United States Postal Service® for your mailing needs. If you require additional assistance, please contact your local Post Office™ or a Postal representative at 1-800-222-1811.



Oil and Gas Conservation Commission 601 57th Street SE, Charleston, WV 25304 304-414-1239

Randall M. Albert, Chairman dep.wv.gov

May 2, 2022

Janice Bogess Westerman 911 Chestnut Rd Charleston WV 25314

9489 0090 0027 6402 6049 96

RE: Intentional Deviation of New Deep Well

Tug Hill Operating, LLC - Elmer N-17HU

Dear Sir or Ma'am:

Please be advised that Tug Hill Operating, LLC, has applied to the Oil and Gas Conservation Commission for approval to intentionally deviate a new deep well. The Code of State Regulations Title 39 Section 1.4.10 requires that the Commission notify the offset operators of the applicants' intent to deviate the proposed well. You are receiving this notice because you are listed as an offset operator (unleased mineral owner is also an "offset operator") to the proposed well. Any offset operator has ten days to object to the Commissions' granting approval to the proposed deviation. If you file an objection, the Commission will schedule a hearing and you will be notified of the date and time to attend.

A copy of the location plat is enclosed for your review. If no objection(s) are received within ten 10 days from the date of delivery, the application will be processed in the normal manner.

If you have any questions please call me at (304) 414-1239.

Sincerely,

Susan Rose

Administrator



Oil and Gas Conservation Commission 601 57th Street SE, Charleston, WV 25304 304-414-1239

Randall M. Albert, Chairman dep.wv.gov

May 2, 2022

Linda L. Archer 874 Gary Barnard Rd Cobbtown GA 30420

9489 0090 0027 6402 6050 09

RE: Intentional Deviation of New Deep Well

Tug Hill Operating, LLC - Elmer N-17HU

Dear Sir or Ma'am:

Please be advised that Tug Hill Operating, LLC, has applied to the Oil and Gas Conservation Commission for approval to intentionally deviate a new deep well. The Code of State Regulations Title 39 Section 1.4.10 requires that the Commission notify the offset operators of the applicants' intent to deviate the proposed well. You are receiving this notice because you are listed as an offset operator (unleased mineral owner is also an "offset operator") to the proposed well. Any offset operator has ten days to object to the Commissions' granting approval to the proposed deviation. If you file an objection, the Commission will schedule a hearing and you will be notified of the date and time to attend.

A copy of the location plat is enclosed for your review. If no objection(s) are received within ten 10 days from the date of delivery, the application will be processed in the normal manner.

If you have any questions please call me at (304) 414-1239.

Sincerely,

Susan Rose Administrator



Dear Susan Rose:

The following is in response to your request for proof of delivery on your item with the tracking number: 9489 0090 0027 6402 6050 09.

Item Details

Status: Delivered, Left with Individual

Status Date / Time: May 6, 2022, 10:29 am

Location: COBBTOWN, GA 30420

Postal Product: First-Class Mail®
Extra Services: Certified Mail™

Return Receipt Electronic

Shipment Details

Weight: 5lb, 0.6oz

Recipient Signature

Signature of Recipient:

C. ARCON

L.Ar.

Address of Recipient:

274 Garmy

Note: Scanned image may reflect a different destination address due to Intended Recipient's delivery instructions on file.

Thank you for selecting the United States Postal Service® for your mailing needs. If you require additional assistance, please contact your local Post Office™ or a Postal representative at 1-800-222-1811.



Oil and Gas Conservation Commission 601 57th Street SE, Charleston, WV 25304 304-414-1239

Randall M. Albert, Chairman dep.wv.gov

May 2, 2022

Gary Archer 1563 Harold Sikes Rd Claxton GA 30417

9489 0090 0027 6402 6050 16

RE:

Intentional Deviation of New Deep Well

Tug Hill Operating, LLC - Elmer N-17HU

Dear Sir or Ma'am:

Please be advised that Tug Hill Operating, LLC, has applied to the Oil and Gas Conservation Commission for approval to intentionally deviate a new deep well. The Code of State Regulations Title 39 Section 1.4.10 requires that the Commission notify the offset operators of the applicants' intent to deviate the proposed well. You are receiving this notice because you are listed as an offset operator (unleased mineral owner is also an "offset operator") to the proposed well. Any offset operator has ten days to object to the Commissions' granting approval to the proposed deviation. If you file an objection, the Commission will schedule a hearing and you will be notified of the date and time to attend.

A copy of the location plat is enclosed for your review. If no objection(s) are received within ten 10 days from the date of delivery, the application will be processed in the normal manner.

If you have any questions please call me at (304) 414-1239.

Sincerely,

Susan Rose

Administrator



Dear Susan Rose:

The following is in response to your request for proof of delivery on your item with the tracking number: 9489 0090 0027 6402 6050 16.

Item Details

Status: Delivered, Individual Picked Up at Post Office

Status Date / Time: May 9, 2022, 10:16 am Location: CLAXTON, GA 30417

Postal Product: First-Class Mail®
Extra Services: Certified Mail™

Return Receipt Electronic

Shipment Details

Weight: 5lb, 0.1oz

Recipient Signature

Signature of Recipient:

Kelly D. Archer

Kelly D. Breker

GLAXTON, GA 30417-5167

Address of Recipient:

Note: Scanned image may reflect a different destination address due to Intended Recipient's delivery instructions on file.

Thank you for selecting the United States Postal Service® for your mailing needs. If you require additional assistance, please contact your local Post Office™ or a Postal representative at 1-800-222-1811.



Oil and Gas Conservation Commission 601 57th Street SE, Charleston, WV 25304 304-414-1239

Randall M. Albert, Chairman dep.wv.gov

May 2, 2022

Jodie Mullens aka Greta Jo Mullens 1849 Cottage Grove Rd Tallahasse FL 32303

9489 0090 0027 6402 6050 23

RE: Intentional Deviation of New Deep Well

Tug Hill Operating, LLC - Elmer N-17HU

Dear Sir or Ma'am:

Please be advised that Tug Hill Operating, LLC, has applied to the Oil and Gas Conservation Commission for approval to intentionally deviate a new deep well. The Code of State Regulations Title 39 Section 1.4.10 requires that the Commission notify the offset operators of the applicants' intent to deviate the proposed well. You are receiving this notice because you are listed as an offset operator (unleased mineral owner is also an "offset operator") to the proposed well. Any offset operator has ten days to object to the Commissions' granting approval to the proposed deviation. If you file an objection, the Commission will schedule a hearing and you will be notified of the date and time to attend.

A copy of the location plat is enclosed for your review. If no objection(s) are received within ten 10 days from the date of delivery, the application will be processed in the normal manner.

If you have any questions please call me at (304) 414-1239.

Sincerely,

Susan Rose Administrator



Dear Susan Rose:

The following is in response to your request for proof of delivery on your item with the tracking number: 9489 0090 0027 6402 6050 23.

Item Details

Status: Delivered to Agent for Final Delivery

Status Date / Time: May 6, 2022, 3:02 pm

Location: TALLAHASSEE, FL 32303

Postal Product: First-Class Mail®
Extra Services: Certified Mail™

Return Receipt Electronic

Shipment Details

Weight: 5lb, 0.8oz

Recipient Signature

Signature of Recipient:

(Authorized Agent)

1849

Address of Recipient:

Coffage crangent

Note: Scanned image may reflect a different destination address due to Intended Recipient's delivery instructions on file.

Thank you for selecting the United States Postal Service® for your mailing needs. If you require additional assistance, please contact your local Post Office™ or a Postal representative at 1-800-222-1811.



Oil and Gas Conservation Commission 601 57th Street SE, Charleston, WV 25304 304-414-1239

Randall M. Albert, Chairman dep.wv.gov

May 2, 2022

John J. Coffield 3889 County Rd Apt 26 Wadley AL 36276

9489 0090 0027 6362 2640 56

RE:

Intentional Deviation of New Deep Well

Tug Hill Operating, LLC - Elmer N-17HU

Dear Sir or Ma'am:

Please be advised that Tug Hill Operating, LLC, has applied to the Oil and Gas Conservation Commission for approval to intentionally deviate a new deep well. The Code of State Regulations Title 39 Section 1.4.10 requires that the Commission notify the offset operators of the applicants' intent to deviate the proposed well. You are receiving this notice because you are listed as an offset operator (unleased mineral owner is also an "offset operator") to the proposed well. Any offset operator has ten days to object to the Commissions' granting approval to the proposed deviation. If you file an objection, the Commission will schedule a hearing and you will be notified of the date and time to attend.

A copy of the location plat is enclosed for your review. If no objection(s) are received within ten 10 days from the date of delivery, the application will be processed in the normal manner.

If you have any questions please call me at (304) 414-1239.

Sincerely,

Susan Rose

Administrator



Dear Susan Rose:

The following is in response to your request for proof of delivery on your item with the tracking number: 9489 0090 0027 6362 2640 56.

Item Details

Status: Delivered, Left with Individual

Status Date / Time: May 6, 2022, 11:54 am

Location: WADLEY, AL 36276

Postal Product: First-Class Mail®

Postal Product: First-Class Mail
Extra Services: Certified Mail™

Return Receipt Electronic

Shipment Details

Weight: 4lb, 15.4oz

Recipient Signature

Signature of Recipient:

Address of Recipient:

30290

Note: Scanned image may reflect a different destination address due to Intended Recipient's delivery instructions on file.

Thank you for selecting the United States Postal Service® for your mailing needs. If you require additional assistance, please contact your local Post Office™ or a Postal representative at 1-800-222-1811.



Oil and Gas Conservation Commission 601 57th Street SE, Charleston, WV 25304 304-414-1239

Randall M. Albert, Chairman dep.wv.gov

May 2, 2022

Josephine E. Reynolds 29 West Main St Fordsville KY 42343

9489 0090 0027 6362 2640 63

RE: Intentional Deviation of New Deep Well

Tug Hill Operating, LLC - Elmer N-17HU

Dear Sir or Ma'am:

Please be advised that Tug Hill Operating, LLC, has applied to the Oil and Gas Conservation Commission for approval to intentionally deviate a new deep well. The Code of State Regulations Title 39 Section 1.4.10 requires that the Commission notify the offset operators of the applicants' intent to deviate the proposed well. You are receiving this notice because you are listed as an offset operator (unleased mineral owner is also an "offset operator") to the proposed well. Any offset operator has ten days to object to the Commissions' granting approval to the proposed deviation. If you file an objection, the Commission will schedule a hearing and you will be notified of the date and time to attend.

A copy of the location plat is enclosed for your review. If no objection(s) are received within ten 10 days from the date of delivery, the application will be processed in the normal manner.

If you have any questions please call me at (304) 414-1239.

Sincerely,

Susan Rose Administrator



September 27, 2022

Dear Susan Rose:

The following is in response to your request for proof of delivery on your item with the tracking number: 9489 0090 0027 6362 2640 63.

Item Details

Status: Delivered to Agent for Final Delivery

Status Date / Time: July 6, 2022, 8:58 am
Location: FORDSVILLE, KY 42343

Postal Product: First-Class Mail®
Extra Services: Certified Mail™

Return Receipt Electronic

Shipment Details

Weight: 4lb, 13.7oz

Recipient Signature

Signature of Recipient: (Authorized Agent)

983 EASTON RD FORDSVILLE,

KY 42343

Address of Recipient:

Note: Scanned image may reflect a different destination address due to Intended Recipient's delivery instructions on file.

Thank you for selecting the United States Postal Service® for your mailing needs. If you require additional assistance, please contact your local Post Office™ or a Postal representative at 1-800-222-1811.



Oil and Gas Conservation Commission 601 57th Street SE, Charleston, WV 25304 304-414-1239

Randall M. Albert, Chairman dep.wv.gov

May 2, 2022

Joyce Ann Dougherty Robert L. Dougherty 4277 Livorn Loop Myrtle Beach SC 29579

9489 0090 0027 6362 2640 70

RE:

Intentional Deviation of New Deep Well

Tug Hill Operating, LLC - Elmer N-17HU

Dear Sir or Ma'am:

Please be advised that Tug Hill Operating, LLC, has applied to the Oil and Gas Conservation Commission for approval to intentionally deviate a new deep well. The Code of State Regulations Title 39 Section 1.4.10 requires that the Commission notify the offset operators of the applicants' intent to deviate the proposed well. You are receiving this notice because you are listed as an offset operator (unleased mineral owner is also an "offset operator") to the proposed well. Any offset operator has ten days to object to the Commissions' granting approval to the proposed deviation. If you file an objection, the Commission will schedule a hearing and you will be notified of the date and time to attend.

A copy of the location plat is enclosed for your review. If no objection(s) are received within ten 10 days from the date of delivery, the application will be processed in the normal manner.

If you have any questions please call me at (304) 414-1239.

Sincerely,

Susan Rose

Administrator



Dear Susan Rose:

The following is in response to your request for proof of delivery on your item with the tracking number: 9489 0090 0027 6362 2640 70.

Item Details

Status: Delivered, Left with Individual

Status Date / Time: May 5, 2022, 1:45 pm

Location: MYRTLE BEACH, SC 29579

Postal Product: First-Class Mail®
Extra Services: Certified Mail™

Return Receipt Electronic

Shipment Details

Weight: 5lb. 2.6oz

Recipient Signature

Signature of Recipient:

Address of Recipient:

Note: Scanned image may reflect a different destination address due to Intended Recipient's delivery instructions on file.

Thank you for selecting the United States Postal Service® for your mailing needs. If you require additional assistance, please contact your local Post Office™ or a Postal representative at 1-800-222-1811.



Oil and Gas Conservation Commission 601 57th Street SE, Charleston, WV 25304 304-414-1239

Randall M. Albert, Chairman dep.wv.gov

May 2, 2022

Julie Garber PO Box 326 60 Mansel Dr Landing NJ 07850

9489 0090 0027 6362 2640 87

RE: Intentional Deviation of New Deep Well

Tug Hill Operating, LLC - Elmer N-17HU

Dear Sir or Ma'am:

Please be advised that Tug Hill Operating, LLC, has applied to the Oil and Gas Conservation Commission for approval to intentionally deviate a new deep well. The Code of State Regulations Title 39 Section 1.4.10 requires that the Commission notify the offset operators of the applicants' intent to deviate the proposed well. You are receiving this notice because you are listed as an offset operator (unleased mineral owner is also an "offset operator") to the proposed well. Any offset operator has ten days to object to the Commissions' granting approval to the proposed deviation. If you file an objection, the Commission will schedule a hearing and you will be notified of the date and time to attend.

A copy of the location plat is enclosed for your review. If no objection(s) are received within ten 10 days from the date of delivery, the application will be processed in the normal manner.

If you have any questions please call me at (304) 414-1239.

Sincerely,

Susan Rose

Administrator



Dear Susan Rose:

The following is in response to your request for proof of delivery on your item with the tracking number: 9489 0090 0027 6362 2640 87.

Item Details

Status: Delivered, Individual Picked Up at Post Office

Status Date / Time: May 12, 2022, 4:07 pm
Location: LANDING, NJ 07850
Postal Product: First-Class Mail®

Certified Mail™ Return Receipt Electronic

Shipment Details

Extra Services:

Weight: 5lb, 1.3oz

Recipient Signature

Signature of Recipient:

60 MANSEL DR

Julie Salu

Address of Recipient:

LANDING, NJ 07850-1824

Note: Scanned image may reflect a different destination address due to Intended Recipient's delivery instructions on file.

Thank you for selecting the United States Postal Service® for your mailing needs. If you require additional assistance, please contact your local Post Office™ or a Postal representative at 1-800-222-1811.



Oil and Gas Conservation Commission 601 57th Street SE, Charleston, WV 25304 304-414-1239

Randall M. Albert, Chairman dep.wv.gov

May 2, 2022

Karen Sue Gray James Edward Gray Jr. 174 Idabelle Ave Wheeling WV 26003

9489 0090 0027 6362 2640 94

RE:

Intentional Deviation of New Deep Well

Tug Hill Operating, LLC - Elmer N-17HU

Dear Sir or Ma'am:

Please be advised that Tug Hill Operating, LLC, has applied to the Oil and Gas Conservation Commission for approval to intentionally deviate a new deep well. The Code of State Regulations Title 39 Section 1.4.10 requires that the Commission notify the offset operators of the applicants' intent to deviate the proposed well. You are receiving this notice because you are listed as an offset operator (unleased mineral owner is also an "offset operator") to the proposed well. Any offset operator has ten days to object to the Commissions' granting approval to the proposed deviation. If you file an objection, the Commission will schedule a hearing and you will be notified of the date and time to attend.

A copy of the location plat is enclosed for your review. If no objection(s) are received within ten 10 days from the date of delivery, the application will be processed in the normal manner.

If you have any questions please call me at (304) 414-1239.

Sincerely,

Susan Rose

Administrator



Dear Susan Rose:

The following is in response to your request for proof of delivery on your item with the tracking number: 9489 0090 0027 6362 2640 94.

Item Details

Status: Delivered, Left with Individual

Status Date / Time: May 5, 2022, 10:25 am Location: WHEELING, WV 26003

Postal Product: First-Class Mail®
Extra Services: Certified Mail™

Return Receipt Electronic

Shipment Details

Weight: 4lb, 16.0oz

Recipient Signature

Signature of Recipient:

James Bry

Address of Recipient:

174 + DABELLE

Note: Scanned image may reflect a different destination address due to Intended Recipient's delivery instructions on file.

Thank you for selecting the United States Postal Service® for your mailing needs. If you require additional assistance, please contact your local Post Office™ or a Postal representative at 1-800-222-1811.



Oil and Gas Conservation Commission 601 57th Street SE, Charleston, WV 25304 304-414-1239

Randall M. Albert, Chairman dep.wv.gov

May 2, 2022

Kathi Davidson 4996 Sable Pine Cir Apt A1 West Palm Beach FL 33417

9489 0090 0027 6362 2641 00

RE:

Intentional Deviation of New Deep Well Tug Hill Operating, LLC – Elmer N-17HU

Dear Sir or Ma'am:

Please be advised that Tug Hill Operating, LLC, has applied to the Oil and Gas Conservation Commission for approval to intentionally deviate a new deep well. The Code of State Regulations Title 39 Section 1.4.10 requires that the Commission notify the offset operators of the applicants' intent to deviate the proposed well. You are receiving this notice because you are listed as an offset operator (unleased mineral owner is also an "offset operator") to the proposed well. Any offset operator has ten days to object to the Commissions' granting approval to the proposed deviation. If you file an objection, the Commission will schedule a hearing and you will be notified of the date and time to attend.

A copy of the location plat is enclosed for your review. If no objection(s) are received within ten 10 days from the date of delivery, the application will be processed in the normal manner.

If you have any questions please call me at (304) 414-1239.

Sincerely,

Susan Rose Administrator



Oil and Gas Conservation Commission 601 57th Street SE, Charleston, WV 25304 304-414-1239

Randall M. Albert, Chairman dep.wv.gov

May 2, 2022

Kathryn McKinnon 17 Ironwood Rd Morristown NJ 07960

9489 0090 0027 6362 2641 17

RE:

Intentional Deviation of New Deep Well

Tug Hill Operating, LLC - Elmer N-17HU

Dear Sir or Ma'am:

Please be advised that Tug Hill Operating, LLC, has applied to the Oil and Gas Conservation Commission for approval to intentionally deviate a new deep well. The Code of State Regulations Title 39 Section 1.4.10 requires that the Commission notify the offset operators of the applicants' intent to deviate the proposed well. You are receiving this notice because you are listed as an offset operator (unleased mineral owner is also an "offset operator") to the proposed well. Any offset operator has ten days to object to the Commissions' granting approval to the proposed deviation. If you file an objection, the Commission will schedule a hearing and you will be notified of the date and time to attend.

A copy of the location plat is enclosed for your review. If no objection(s) are received within ten 10 days from the date of delivery, the application will be processed in the normal manner.

If you have any questions please call me at (304) 414-1239.

Sincerely,

Susan Rose

Administrator



Dear Susan Rose:

The following is in response to your request for proof of delivery on your item with the tracking number: 9489 0090 0027 6362 2641 17.

Item Details

Status: Delivered, Individual Picked Up at Post Office

Status Date / Time: May 13, 2022, 11:52 am Location: MORRISTOWN, NJ 07960

Postal Product: First-Class Mail®
Extra Services: Certified Mail™

Return Receipt Electronic

Shipment Details

Weight: 4lb, 14.4oz

Recipient Signature

Signature of Recipient:

17 IRONWOOD R

Address of Recipient:

Note: Scanned image may reflect a different destination address due to Intended Recipient's delivery instructions on file.

Thank you for selecting the United States Postal Service® for your mailing needs. If you require additional assistance, please contact your local Post Office™ or a Postal representative at 1-800-222-1811.



Oil and Gas Conservation Commission 601 57th Street SE, Charleston, WV 25304 304-414-1239

Randall M. Albert, Chairman dep.wv.gov

May 2, 2022

Lawrence P. Lemon 76 Thomas Lane New Martinsville WV 26155

9489 0090 0027 6362 2641 24

RE:

Intentional Deviation of New Deep Well

Tug Hill Operating, LLC - Elmer N-17HU

Dear Sir or Ma'am:

Please be advised that Tug Hill Operating, LLC, has applied to the Oil and Gas Conservation Commission for approval to intentionally deviate a new deep well. The Code of State Regulations Title 39 Section 1.4.10 requires that the Commission notify the offset operators of the applicants' intent to deviate the proposed well. You are receiving this notice because you are listed as an offset operator (unleased mineral owner is also an "offset operator") to the proposed well. Any offset operator has ten days to object to the Commissions' granting approval to the proposed deviation. If you file an objection, the Commission will schedule a hearing and you will be notified of the date and time to attend.

A copy of the location plat is enclosed for your review. If no objection(s) are received within ten 10 days from the date of delivery, the application will be processed in the normal manner.

If you have any questions please call me at (304) 414-1239.

Sincerely,

Susan Rose

Administrator



Dear Susan Rose:

The following is in response to your request for proof of delivery on your item with the tracking number: 9489 0090 0027 6362 2641 24.

Item Details

Status: Delivered, Left with Individual

Status Date / Time: May 5, 2022, 12:10 pm

Location: NEW MARTINSVILLE, WV 26155

Postal Product: First-Class Mail®
Extra Services: Certified Mail™

Return Receipt Electronic

Shipment Details

Weight: 4lb, 15.8oz

Recipient Signature

Signature of Recipient:

lary Comon

Address of Recipient:

Note: Scanned image may reflect a different destination address due to Intended Recipient's delivery instructions on file.

Thank you for selecting the United States Postal Service[®] for your mailing needs. If you require additional assistance, please contact your local Post Office™ or a Postal representative at 1-800-222-1811.



Oil and Gas Conservation Commission 601 57th Street SE, Charleston, WV 25304 304-414-1239

Randall M. Albert, Chairman dep.wv.gov

May 2, 2022

Lee Ann Horn 767 4th Street

9489 0090 0027 6362 2641 31

New Martinsville WV 26155

RE:

Intentional Deviation of New Deep Well

Tug Hill Operating, LLC - Elmer N-17HU

Dear Sir or Ma'am:

Please be advised that Tug Hill Operating, LLC, has applied to the Oil and Gas Conservation Commission for approval to intentionally deviate a new deep well. The Code of State Regulations Title 39 Section 1.4.10 requires that the Commission notify the offset operators of the applicants' intent to deviate the proposed well. You are receiving this notice because you are listed as an offset operator (unleased mineral owner is also an "offset operator") to the proposed well. Any offset operator has ten days to object to the Commissions' granting approval to the proposed deviation. If you file an objection, the Commission will schedule a hearing and you will be notified of the date and time to attend.

A copy of the location plat is enclosed for your review. If no objection(s) are received within ten 10 days from the date of delivery, the application will be processed in the normal manner.

If you have any questions please call me at (304) 414-1239.

Sincerely,

Susan Rose

Administrator



Dear Susan Rose:

The following is in response to your request for proof of delivery on your item with the tracking number: 9489 0090 0027 6362 2641 31.

Item Details

Status: Delivered, Left with Individual

Status Date / Time: May 7, 2022, 10:28 am

Location: NEW MARTINSVILLE, WV 26155

Postal Product: First-Class Mail®
Extra Services: Certified Mail™

Return Receipt Electronic

Shipment Details

Weight: 4lb, 15.2oz

Recipient Signature

Signature of Recipient:

Address of Recipient:

Naumartinsville, W

Note: Scanned image may reflect a different destination address due to Intended Recipient's delivery instructions on file.

Thank you for selecting the United States Postal Service® for your mailing needs. If you require additional assistance, please contact your local Post Office™ or a Postal representative at 1-800-222-1811.



Oil and Gas Conservation Commission 601 57th Street SE, Charleston, WV 25304 304-414-1239

Randall M. Albert, Chairman dep.wv.gov

May 2, 2022

Sandy L. Behrems 2122 Union Hill Triadelphia WV 26059

9489 0090 0027 6362 2641 48

RE:

Intentional Deviation of New Deep Well

Tug Hill Operating, LLC - Elmer N-17HU

Dear Sir or Ma'am:

Please be advised that Tug Hill Operating, LLC, has applied to the Oil and Gas Conservation Commission for approval to intentionally deviate a new deep well. The Code of State Regulations Title 39 Section 1.4.10 requires that the Commission notify the offset operators of the applicants' intent to deviate the proposed well. You are receiving this notice because you are listed as an offset operator (unleased mineral owner is also an "offset operator") to the proposed well. Any offset operator has ten days to object to the Commissions' granting approval to the proposed deviation. If you file an objection, the Commission will schedule a hearing and you will be notified of the date and time to attend.

A copy of the location plat is enclosed for your review. If no objection(s) are received within ten 10 days from the date of delivery, the application will be processed in the normal manner.

If you have any questions please call me at (304) 414-1239.

Sincerely,

Susan Rose

Administrator



Dear Susan Rose:

The following is in response to your request for proof of delivery on your item with the tracking number: 9489 0090 0027 6362 2641 48.

Item Details

Status: Delivered, Left with Individual

Status Date / Time: May 5, 2022, 11:24 am

Location: TRIADELPHIA, WV 26059

Postal Product: First-Class Mail[®]
Extra Services: Certified Mail[™]

Return Receipt Electronic

Shipment Details

Weight: 4lb, 14.9oz

Recipient Signature

(1910) M

Signature of Recipient: 5000 on to

Address of Recipient: 2/22/10/5 Fm

Note: Scanned image may reflect a different destination address due to Intended Recipient's delivery instructions on file.

Thank you for selecting the United States Postal Service[®] for your mailing needs. If you require additional assistance, please contact your local Post Office[™] or a Postal representative at 1-800-222-1811.



Oil and Gas Conservation Commission 601 57th Street SE, Charleston, WV 25304 304-414-1239

Randall M. Albert, Chairman dep.wv.gov

May 2, 2022

David E. Hinerman 2546 National Rd Apt 309 Wheeling WV 26003

9489 0090 0027 6362 2641 55

RE:

Intentional Deviation of New Deep Well

Tug Hill Operating, LLC - Elmer N-17HU

Dear Sir or Ma'am:

Please be advised that Tug Hill Operating, LLC, has applied to the Oil and Gas Conservation Commission for approval to intentionally deviate a new deep well. The Code of State Regulations Title 39 Section 1.4.10 requires that the Commission notify the offset operators of the applicants' intent to deviate the proposed well. You are receiving this notice because you are listed as an offset operator (unleased mineral owner is also an "offset operator") to the proposed well. Any offset operator has ten days to object to the Commissions' granting approval to the proposed deviation. If you file an objection, the Commission will schedule a hearing and you will be notified of the date and time to attend.

A copy of the location plat is enclosed for your review. If no objection(s) are received within ten 10 days from the date of delivery, the application will be processed in the normal manner.

If you have any questions please call me at (304) 414-1239.

Sincerely,

Susan Rose

Administrator



Dear Susan Rose:

The following is in response to your request for proof of delivery on your item with the tracking number: 9489 0090 0027 6362 2641 55.

Item Details

Status: Delivered, Left with Individual

Status Date / Time: May 5, 2022, 2:15 pm
Location: WHEELING, WV 26003

Postal Product: First-Class Mail®
Extra Services: Certified Mail™

Return Receipt Electronic

Shipment Details

Weight: 4lb, 15.8oz

Recipient Signature

Signature of Recipient:

Drivo Fillman

Address of Recipient:

2546 Not Rd #309

Note: Scanned image may reflect a different destination address due to Intended Recipient's delivery instructions on file.

Thank you for selecting the United States Postal Service® for your mailing needs. If you require additional assistance, please contact your local Post Office™ or a Postal representative at 1-800-222-1811.



Oil and Gas Conservation Commission 601 57th Street SE, Charleston, WV 25304 304-414-1239

Randall M. Albert, Chairman dep.wv.gov

May 2, 2022

Memorial Cemetery Association 253 Duerr St New Martinsville WV 26155

9489 0090 0027 6362 2641 62

RE.

Intentional Deviation of New Deep Well

Tug Hill Operating, LLC - Elmer N-17HU

Dear Sir or Ma'am:

Please be advised that Tug Hill Operating, LLC, has applied to the Oil and Gas Conservation Commission for approval to intentionally deviate a new deep well. The Code of State Regulations Title 39 Section 1.4.10 requires that the Commission notify the offset operators of the applicants' intent to deviate the proposed well. You are receiving this notice because you are listed as an offset operator (unleased mineral owner is also an "offset operator") to the proposed well. Any offset operator has ten days to object to the Commissions' granting approval to the proposed deviation. If you file an objection, the Commission will schedule a hearing and you will be notified of the date and time to attend.

A copy of the location plat is enclosed for your review. If no objection(s) are received within ten 10 days from the date of delivery, the application will be processed in the normal manner.

If you have any questions please call me at (304) 414-1239.

Sincerely,

Susan Rose

Administrator



Dear Susan Rose:

The following is in response to your request for proof of delivery on your item with the tracking number: 9489 0090 0027 6362 2641 62.

Item Details

Status: Delivered, Individual Picked Up at Post Office

Status Date / Time: May 6, 2022, 2:35 pm

Location: NEW MARTINSVILLE, WV 26155

Postal Product: First-Class Mail®
Extra Services: Certified Mail™

Return Receipt Electronic

Shipment Details

Weight: 4lb, 15.8oz

Recipient Signature

Signature of Recipient:

Meredith the McCharles

Address of Recipient:

Note: Scanned image may reflect a different destination address due to Intended Recipient's delivery instructions on file.

Thank you for selecting the United States Postal Service® for your mailing needs. If you require additional assistance, please contact your local Post Office™ or a Postal representative at 1-800-222-1811.



Oil and Gas Conservation Commission 601 57th Street SE, Charleston, WV 25304 304-414-1239

Randall M. Albert, Chairman dep.wv.gov

May 2, 2022

Nellie L. Hawkins 3607 Sunset Dr Homestead PA 15120

9489 0090 0027 6362 2641 79

RE:

Intentional Deviation of New Deep Well

Tug Hill Operating, LLC - Elmer N-17HU

Dear Sir or Ma'am:

Please be advised that Tug Hill Operating, LLC, has applied to the Oil and Gas Conservation Commission for approval to intentionally deviate a new deep well. The Code of State Regulations Title 39 Section 1.4.10 requires that the Commission notify the offset operators of the applicants' intent to deviate the proposed well. You are receiving this notice because you are listed as an offset operator (unleased mineral owner is also an "offset operator") to the proposed well. Any offset operator has ten days to object to the Commissions' granting approval to the proposed deviation. If you file an objection, the Commission will schedule a hearing and you will be notified of the date and time to attend.

A copy of the location plat is enclosed for your review. If no objection(s) are received within ten 10 days from the date of delivery, the application will be processed in the normal manner.

If you have any questions please call me at (304) 414-1239.

Sincerely,

Susan Rose Administrator

USPS Tracking®

May 5, 2022, 8:14 pm

Departed USPS Regional Facility

PITTSBURGH PA DISTRIBUTION CENTER

Track Another Package +

| Tracking Number: 9489009000276362264179 | Remove X |
|--|------------------|
| Your package will arrive later than expected, but is still on its way. It is currently in transext facility. | nsit to the |
| USPS Tracking Plus [®] Available ✓ | |
| In Transit, Arriving Late May 9, 2022 | |
| Get Updates ✓ | |
| Text & Email Updates | ~ |
| Return Receipt Electronic | ~ |
| Tracking History | ^ |
| May 9, 2022 In Transit, Arriving Late Your package will arrive later than expected, but is still on its way. It is currently in transit to the | e next facility. |

May 3, 2022

Pre-Shipment Info Sent to USPS, USPS Awaiting Item

| USPS Tracking Plus® | ~ |
|---------------------|---|
| Product Information | ~ |

See Less ∧

Can't find what you're looking for?

Go to our FAQs section to find answers to your tracking questions.

FAQs

Feedbac



Oil and Gas Conservation Commission 601 57th Street SE, Charleston, WV 25304 304-414-1239

Randall M. Albert, Chairman dep.wv.gov

May 2, 2022

Richard M. Coffield 186 General Cleburn Dr Richmond KY 40475

9489 0090 0027 6362 2641 86

RE:

Intentional Deviation of New Deep Well

Tug Hill Operating, LLC - Elmer N-17HU

Dear Sir or Ma'am:

Please be advised that Tug Hill Operating, LLC, has applied to the Oil and Gas Conservation Commission for approval to intentionally deviate a new deep well. The Code of State Regulations Title 39 Section 1.4.10 requires that the Commission notify the offset operators of the applicants' intent to deviate the proposed well. You are receiving this notice because you are listed as an offset operator (unleased mineral owner is also an "offset operator") to the proposed well. Any offset operator has ten days to object to the Commissions' granting approval to the proposed deviation. If you file an objection, the Commission will schedule a hearing and you will be notified of the date and time to attend.

A copy of the location plat is enclosed for your review. If no objection(s) are received within ten 10 days from the date of delivery, the application will be processed in the normal manner.

If you have any questions please call me at (304) 414-1239.

Sincerely,

Susan Rose

Administrator



Dear Susan Rose:

The following is in response to your request for proof of delivery on your item with the tracking number: 9489 0090 0027 6362 2641 86.

Item Details

Status: Delivered, Left with Individual

Status Date / Time: May 6, 2022, 1:29 pm Location: RICHMOND, KY 40475

Postal Product: First-Class Mail®
Extra Services: Certified Mail™

Return Receipt Electronic

Shipment Details

Weight: 4lb, 16.0oz

Recipient Signature

Signature of Recipient:

Address of Recipient:

Note: Scanned image may reflect a different destination address due to Intended Recipient's delivery instructions on file.

Thank you for selecting the United States Postal Service® for your mailing needs. If you require additional assistance, please contact your local Post Office™ or a Postal representative at 1-800-222-1811.



Oil and Gas Conservation Commission 601 57th Street SE, Charleston, WV 25304 304-414-1239

Randall M. Albert, Chairman dep.wv.gov

May 2, 2022

Robert John Weishaupt 2001 Cook Mill Rd Dandridge TN 37725

9489 0090 0027 6402 6050 30

RE:

Intentional Deviation of New Deep Well Tug Hill Operating, LLC – Elmer N-17HU

Dear Sir or Ma'am:

Please be advised that Tug Hill Operating, LLC, has applied to the Oil and Gas Conservation Commission for approval to intentionally deviate a new deep well. The Code of State Regulations Title 39 Section 1.4.10 requires that the Commission notify the offset operators of the applicants' intent to deviate the proposed well. You are receiving this notice because you are listed as an offset operator (unleased mineral owner is also an "offset operator") to the proposed well. Any offset operator has ten days to object to the Commissions' granting approval to the proposed deviation. If you file an objection, the Commission will schedule a hearing and you will be notified of the date and time to attend.

A copy of the location plat is enclosed for your review. If no objection(s) are received within ten 10 days from the date of delivery, the application will be processed in the normal manner.

If you have any questions please call me at (304) 414-1239.

Sincerely,

Susan Rose Administrator



Dear Susan Rose:

The following is in response to your request for proof of delivery on your item with the tracking number: 9489 0090 0027 6402 6050 30.

Item Details

Status: Delivered, Left with Individual

Status Date / Time: May 6, 2022, 3:01 pm
Location: DANDRIDGE, TN 37725

Postal Product: First-Class Mail®
Extra Services: Certified Mail™

Return Receipt Electronic

Shipment Details

Weight: 4lb, 15.7oz

Recipient Signature

Signature of Recipient:

Address of Recipient:

Note: Scanned image may reflect a different destination address due to Intended Recipient's delivery instructions on file.

Thank you for selecting the United States Postal Service[®] for your mailing needs. If you require additional assistance, please contact your local Post Office[™] or a Postal representative at 1-800-222-1811.



Oil and Gas Conservation Commission 601 57th Street SE, Charleston, WV 25304 304-414-1239

Randall M. Albert, Chairman dep.wv.gov

May 2, 2022

Robert T. Coffield 302 Richmond St Lancaster KY 40444

9489 0090 0027 6402 6050 47

RE:

Intentional Deviation of New Deep Well

Tug Hill Operating, LLC - Elmer N-17HU

Dear Sir or Ma'am:

Please be advised that Tug Hill Operating, LLC, has applied to the Oil and Gas Conservation Commission for approval to intentionally deviate a new deep well. The Code of State Regulations Title 39 Section 1.4.10 requires that the Commission notify the offset operators of the applicants' intent to deviate the proposed well. You are receiving this notice because you are listed as an offset operator (unleased mineral owner is also an "offset operator") to the proposed well. Any offset operator has ten days to object to the Commissions' granting approval to the proposed deviation. If you file an objection, the Commission will schedule a hearing and you will be notified of the date and time to attend.

A copy of the location plat is enclosed for your review. If no objection(s) are received within ten 10 days from the date of delivery, the application will be processed in the normal manner.

If you have any questions please call me at (304) 414-1239.

Sincerely,

Susan Rose

Administrator



Dear Susan Rose:

The following is in response to your request for proof of delivery on your item with the tracking number: 9489 0090 0027 6402 6050 47.

Item Details

Status: Delivered, Individual Picked Up at Post Office

Status Date / Time: May 10, 2022, 11:05 am Location: LANCASTER, KY 40444

Postal Product: First-Class Mail®
Extra Services: Certified Mail™

Return Receipt Electronic

Shipment Details

Weight: 4lb, 15.7oz

Recipient Signature

Signature of Recipient:

ROBERT (SELIEU)

Address of Recipient:

252 RICHMOND ST

Note: Scanned image may reflect a different destination address due to Intended Recipient's delivery instructions on file.

Thank you for selecting the United States Postal Service® for your mailing needs. If you require additional assistance, please contact your local Post Office™ or a Postal representative at 1-800-222-1811.



Oil and Gas Conservation Commission 601 57th Street SE, Charleston, WV 25304 304-414-1239

Randall M. Albert, Chairman dep.wv.gov

May 2, 2022

Ronald Louis Hawkins 573 Whippoorwill Trl West Palm Beach FL 33411

9489 0090 0027 6402 6050 54

RE:

Intentional Deviation of New Deep Well

Tug Hill Operating, LLC - Elmer N-17HU

Dear Sir or Ma'am:

Please be advised that Tug Hill Operating, LLC, has applied to the Oil and Gas Conservation Commission for approval to intentionally deviate a new deep well. The Code of State Regulations Title 39 Section 1.4.10 requires that the Commission notify the offset operators of the applicants' intent to deviate the proposed well. You are receiving this notice because you are listed as an offset operator (unleased mineral owner is also an "offset operator") to the proposed well. Any offset operator has ten days to object to the Commissions' granting approval to the proposed deviation. If you file an objection, the Commission will schedule a hearing and you will be notified of the date and time to attend.

A copy of the location plat is enclosed for your review. If no objection(s) are received within ten 10 days from the date of delivery, the application will be processed in the normal manner.

If you have any questions please call me at (304) 414-1239.

Sincerely,

Susan Rose

Administrator



Dear Susan Rose:

The following is in response to your request for proof of delivery on your item with the tracking number: 9489 0090 0027 6402 6050 54.

Item Details

Status: Delivered, Individual Picked Up at Post Office

Status Date / Time: May 9, 2022, 4:32 pm

Location: WEST PALM BEACH, FL 33411

Postal Product: First-Class Mail®
Extra Services: Certified Mail™

Return Receipt Electronic

Shipment Details

Weight: 4lb, 14.3oz

Recipient Signature

Signature of Recipient:

WHIPPOORWILL TR

Address of Recipient:

Note: Scanned image may reflect a different destination address due to Intended Recipient's delivery instructions on file.

Thank you for selecting the United States Postal Service® for your mailing needs. If you require additional assistance, please contact your local Post Office™ or a Postal representative at 1-800-222-1811.



Oil and Gas Conservation Commission 601 57th Street SE, Charleston, WV 25304 304-414-1239

Randall M. Albert, Chairman dep.wv.gov

May 2, 2022

Rusty Hawkins aka Russ Lee Hawkins 1838 Windsor Dr North Palm Beach FL 33408

9489 0090 0027 6402 6050 61

RE: Intentional Deviation of New Deep Well
Tug Hill Operating, LLC – Elmer N-17HU

Dear Sir or Ma'am:

Please be advised that Tug Hill Operating, LLC, has applied to the Oil and Gas Conservation Commission for approval to intentionally deviate a new deep well. The Code of State Regulations Title 39 Section 1.4.10 requires that the Commission notify the offset operators of the applicants' intent to deviate the proposed well. You are receiving this notice because you are listed as an offset operator (unleased mineral owner is also an "offset operator") to the proposed well. Any offset operator has ten days to object to the Commissions' granting approval to the proposed deviation. If you file an objection, the Commission will schedule a hearing and you will be notified of the date and time to attend.

A copy of the location plat is enclosed for your review. If no objection(s) are received within ten 10 days from the date of delivery, the application will be processed in the normal manner.

If you have any questions please call me at (304) 414-1239.

Sincerely,

Susan Rose Administrator

USPS Tracking®

May 3, 2022, 8:43 pm

Arrived at USPS Regional Origin Facility CHARLESTON WV PROCESSING CENTER

Track Another Package +

| Tracking Number: 9489009000276402605061 | nemove A |
|--|--------------------------------|
| Your package will arrive later than expected, but is still on its way. It is culnext facility. | rently in transit to the |
| USPS Tracking Plus [®] Available ✓ | |
| In Transit, Arriving Late | |
| May 7, 2022 | |
| Get Updates ✓ | |
| Text & Email Updates | ~ |
| Return Receipt Electronic | ~ |
| Tracking History | ^ |
| May 7, 2022 | |
| In Transit, Arriving Late Your package will arrive later than expected, but is still on its way. It is currently in | n transit to the next facility |

May 3, 2022, 7:28 pm Accepted at USPS Origin Facility CHARLESTON, WV 25305

May 3, 2022

Pre-Shipment Info Sent to USPS, USPS Awaiting Item

| USPS Tracking Plus® | ~ |
|---------------------|---|
| Product Information | ~ |

See Less ∧

Can't find what you're looking for?

Go to our FAQs section to find answers to your tracking questions.

FAQs



Oil and Gas Conservation Commission 601 57th Street SE, Charleston, WV 25304 304-414-1239

Randall M. Albert, Chairman dep.wv.gov

May 2, 2022

Susan C. Clark 8104 Sprocket Lane Charleston SC 29406 9489 0090 0027 6402 6050 78

RE: Intentional Deviation of New Deep Well

Tug Hill Operating, LLC - Elmer N-17HU

Dear Sir or Ma'am:

Please be advised that Tug Hill Operating, LLC, has applied to the Oil and Gas Conservation Commission for approval to intentionally deviate a new deep well. The Code of State Regulations Title 39 Section 1.4.10 requires that the Commission notify the offset operators of the applicants' intent to deviate the proposed well. You are receiving this notice because you are listed as an offset operator (unleased mineral owner is also an "offset operator") to the proposed well. Any offset operator has ten days to object to the Commissions' granting approval to the proposed deviation. If you file an objection, the Commission will schedule a hearing and you will be notified of the date and time to attend.

A copy of the location plat is enclosed for your review. If no objection(s) are received within ten 10 days from the date of delivery, the application will be processed in the normal manner.

If you have any questions please call me at (304) 414-1239.

Sincerely,

Susan Rose Administrator



Dear Susan Rose:

The following is in response to your request for proof of delivery on your item with the tracking number: 9489 0090 0027 6402 6050 78.

Item Details

Status: Delivered

Status Date / Time: May 9, 2022, 12:24 pm

Location: CHARLESTON, SC 29406

Postal Product: First-Class Mail®
Extra Services: Certified Mail™

Return Receipt Electronic


Shipment Details

Weight: 4lb, 15.8oz

Recipient Signature

Signature of Recipient:

Address of Recipient:



Note: Scanned image may reflect a different destination address due to Intended Recipient's delivery instructions on file.

Thank you for selecting the United States Postal Service® for your mailing needs. If you require additional assistance, please contact your local Post Office™ or a Postal representative at 1-800-222-1811.



Oil and Gas Conservation Commission 601 57th Street SE, Charleston, WV 25304 304-414-1239

Randall M. Albert, Chairman dep.wv.gov

May 2, 2022

Terry R. Corn PO Box 6924 Lakeland FL 33807

9489 0090 0027 6402 6050 85

RE:

Intentional Deviation of New Deep Well Tug Hill Operating, LLC – Elmer N-17HU

Dear Sir or Ma'am:

Please be advised that Tug Hill Operating, LLC, has applied to the Oil and Gas Conservation Commission for approval to intentionally deviate a new deep well. The Code of State Regulations Title 39 Section 1.4.10 requires that the Commission notify the offset operators of the applicants' intent to deviate the proposed well. You are receiving this notice because you are listed as an offset operator (unleased mineral owner is also an "offset operator") to the proposed well. Any offset operator has ten days to object to the Commissions' granting approval to the proposed deviation. If you file an objection, the Commission will schedule a hearing and you will be notified of the date and time to attend.

A copy of the location plat is enclosed for your review. If no objection(s) are received within ten 10 days from the date of delivery, the application will be processed in the normal manner.

If you have any questions please call me at (304) 414-1239.

Sincerely,

Susan Rose Administrator



Dear Susan Rose:

The following is in response to your request for proof of delivery on your item with the tracking number: 9489 0090 0027 6402 6050 85.

Item Details

Status: Delivered, Individual Picked Up at Post Office

Status Date / Time: May 10, 2022, 9:01 am Location: LAKELAND, FL 33813

Postal Product: First-Class Mail®
Extra Services: Certified Mail™

Return Receipt Electronic

Shipment Details

Weight: 4lb, 15.0oz

Recipient Signature

Signature of Recipient:

ISNA (OAL

Ma

PO BOX 6924

Address of Recipient:

LAKELAND, FL 33807-8924

Note: Scanned image may reflect a different destination address due to Intended Recipient's delivery instructions on file.

Thank you for selecting the United States Postal Service® for your mailing needs. If you require additional assistance, please contact your local Post Office™ or a Postal representative at 1-800-222-1811.



Oil and Gas Conservation Commission 601 57th Street SE, Charleston, WV 25304 304-414-1239

Randall M. Albert, Chairman dep.wv.gov

May 2, 2022

First Church of Christ Scientist, Massachusetts 250 Massachusetts Ave Boston MA 02115

9489 0090 0027 6402 6050 92

RE: Intentional Deviation of New Deep Well

Tug Hill Operating, LLC - Elmer N-17HU

Dear Sir or Ma'am:

Please be advised that Tug Hill Operating, LLC, has applied to the Oil and Gas Conservation Commission for approval to intentionally deviate a new deep well. The Code of State Regulations Title 39 Section 1.4.10 requires that the Commission notify the offset operators of the applicants' intent to deviate the proposed well. You are receiving this notice because you are listed as an offset operator (unleased mineral owner is also an "offset operator") to the proposed well. Any offset operator has ten days to object to the Commissions' granting approval to the proposed deviation. If you file an objection, the Commission will schedule a hearing and you will be notified of the date and time to attend.

A copy of the location plat is enclosed for your review. If no objection(s) are received within ten 10 days from the date of delivery, the application will be processed in the normal manner.

If you have any questions please call me at (304) 414-1239.

Sincerely,

Susan Rose

Administrator

USPS Tracking®

Track Another Package +

| Tracking Number: 9489009000276402605092 | Remove A |
|--|------------|
| Your package will arrive later than expected, but is still on its way. It is currently in transext facility. | sit to the |
| USPS Tracking Plus [®] Available ✓ | |
| In Transit, Arriving Late May 12, 2022 | |
| Get Updates ✓ | |
| Text & Email Updates | ~ |
| Return Receipt Electronic | ~ |
| Tracking History | ^ |
| May 12, 2022 | |

Your package will arrive later than expected, but is still on its way. It is currently in transit to the next facility.

May 8, 2022, 2:08 am

In Transit, Arriving Late

Departed USPS Regional Destination Facility BOSTON MA DISTRIBUTION CENTER

May 6, 2022, 11:54 am

Arrived at USPS Regional Destination Facility
BOSTON MA DISTRIBUTION CENTER

May 3, 2022, 8:35 pm
Arrived at USPS Regional Origin Facility
CHARLESTON WV PROCESSING CENTER

May 3, 2022, 7:20 pm Accepted at USPS Origin Facility CHARLESTON, WV 25305

May 3, 2022

Pre-Shipment Info Sent to USPS, USPS Awaiting Item

| USPS Tracking Plus® | Yeed |
|---------------------|------|
| Product Information | ✓ × |

See Less ^

Can't find what you're looking for?

Go to our FAQs section to find answers to your tracking questions.

FAQs



Oil and Gas Conservation Commission 601 57th Street SE, Charleston, WV 25304 304-414-1239

Randall M. Albert, Chairman dep.wv.gov

May 2, 2022

Ramona Milton 1515 Victoria Woods Hiawassee GA 30546

9489 0090 0027 6402 6051 08

RE:

Intentional Deviation of New Deep Well Tug Hill Operating, LLC – Elmer N-17HU

Dear Sir or Ma'am:

Please be advised that Tug Hill Operating, LLC, has applied to the Oil and Gas Conservation Commission for approval to intentionally deviate a new deep well. The Code of State Regulations Title 39 Section 1.4.10 requires that the Commission notify the offset operators of the applicants' intent to deviate the proposed well. You are receiving this notice because you are listed as an offset operator (unleased mineral owner is also an "offset operator") to the proposed well. Any offset operator has ten days to object to the Commissions' granting approval to the proposed deviation. If you file an objection, the Commission will schedule a hearing and you will be notified of the date and time to attend.

A copy of the location plat is enclosed for your review. If no objection(s) are received within ten 10 days from the date of delivery, the application will be processed in the normal manner.

If you have any questions please call me at (304) 414-1239.

Sincerely,

Susan Rose Administrator



Dear Susan Rose:

The following is in response to your request for proof of delivery on your item with the tracking number: 9489 0090 0027 6402 6051 08.

Item Details

Status: Delivered, Individual Picked Up at Post Office

Status Date / Time: May 7, 2022, 10:29 am Location: HIAWASSEE, GA 30546

Postal Product: First-Class Mail®
Extra Services: Certified Mail™

Return Receipt Electronic

Shipment Details

Weight: 4lb, 15.7oz

Recipient Signature

Signature of Recipient:

RT. MILTON

Acmid

1515 VICTORIA WOODS

Address of Recipient:

Note: Scanned image may reflect a different destination address due to Intended Recipient's delivery instructions on file.

Thank you for selecting the United States Postal Service® for your mailing needs. If you require additional assistance, please contact your local Post Office™ or a Postal representative at 1-800-222-1811.



Oil and Gas Conservation Commission 601 57th Street SE, Charleston, WV 25304 304-414-1239

Randall M. Albert, Chairman dep.wv.gov

May 2, 2022

Harold Coffield Jr. PO Box 293236 Phelan CA 92329

9489 0090 0027 6402 6051 15

RE:

Intentional Deviation of New Deep Well

Tug Hill Operating, LLC - Elmer N-17HU

Dear Sir or Ma'am:

Please be advised that Tug Hill Operating, LLC, has applied to the Oil and Gas Conservation Commission for approval to intentionally deviate a new deep well. The Code of State Regulations Title 39 Section 1.4.10 requires that the Commission notify the offset operators of the applicants' intent to deviate the proposed well. You are receiving this notice because you are listed as an offset operator (unleased mineral owner is also an "offset operator") to the proposed well. Any offset operator has ten days to object to the Commissions' granting approval to the proposed deviation. If you file an objection, the Commission will schedule a hearing and you will be notified of the date and time to attend.

A copy of the location plat is enclosed for your review. If no objection(s) are received within ten 10 days from the date of delivery, the application will be processed in the normal manner.

If you have any questions please call me at (304) 414-1239.

Sincerely,

Susan Rose

Administrator

USPS Tracking®

Track Another Package +

Tracking Number: 9489009000276402605115

Your package is moving within the USPS network and is on track to be delivered to its final destination. It is currently in transit to the next facility.

USPS Tracking Plus® Available ✓

In Transit to Next Facility

May 19, 2022

Get Updates ✓

Text & Email Updates

Return Receipt Electronic

Tracking History

Your package is moving within the USPS network and is on track to be delivered to its final destination. It is

May 15, 2022, 4:11 pm

In Transit to Next Facility

May 19, 2022

Departed USPS Regional Facility
BAKERSFIELD CA DISTRIBUTION CENTER

currently in transit to the next facility.

Feedback

May 15, 2022, 12:05 pm
Arrived at USPS Regional Facility
BAKERSFIELD CA DISTRIBUTION CENTER

May 10, 2022, 4:31 am Arrived at USPS Facility PASADENA, CA 91109

May 9, 2022, 9:02 am Forwarded PHELAN, CA

May 9, 2022, 8:52 am Available for Pickup PHELAN, CA 92329

May 3, 2022, 11:34 pm
Departed USPS Regional Origin Facility
CHARLESTON WV PROCESSING CENTER

May 3, 2022, 8:35 pm
Arrived at USPS Regional Origin Facility
CHARLESTON WV PROCESSING CENTER

May 3, 2022, 7:20 pm Accepted at USPS Origin Facility CHARLESTON, WV 25305

May 3, 2022
Pre-Shipment Info Sent to USPS, USPS Awaiting Item

USPS Tracking Plus®

Product Information



Oil and Gas Conservation Commission 601 57th Street SE, Charleston, WV 25304 304-414-1239

Randall M. Albert, Chairman dep.wv.gov

May 2, 2022

Roxanna Miller 94 Country Lane Sedona AZ 86336

9489 0090 0027 6402 6051 22

RE:

Intentional Deviation of New Deep Well

Tug Hill Operating, LLC - Elmer N-17HU

Dear Sir or Ma'am:

Please be advised that Tug Hill Operating, LLC, has applied to the Oil and Gas Conservation Commission for approval to intentionally deviate a new deep well. The Code of State Regulations Title 39 Section 1.4.10 requires that the Commission notify the offset operators of the applicants' intent to deviate the proposed well. You are receiving this notice because you are listed as an offset operator (unleased mineral owner is also an "offset operator") to the proposed well. Any offset operator has ten days to object to the Commissions' granting approval to the proposed deviation. If you file an objection, the Commission will schedule a hearing and you will be notified of the date and time to attend.

A copy of the location plat is enclosed for your review. If no objection(s) are received within ten 10 days from the date of delivery, the application will be processed in the normal manner.

If you have any questions please call me at (304) 414-1239.

Sincerely,

Susan Rose Administrator



Dear Susan Rose:

The following is in response to your request for proof of delivery on your item with the tracking number: 9489 0090 0027 6402 6051 22.

Item Details

Status: Delivered, Left with Individual

Status Date / Time:May 6, 2022, 2:33 pmLocation:SEDONA, AZ 86336Postal Product:First-Class Mail®Extra Services:Certified Mail™

Return Receipt Electronic

Shipment Details

Weight: 5lb, 0.1oz

Recipient Signature

Signature of Recipient:

Address of Recipient:

Note: Scanned image may reflect a different destination address due to Intended Recipient's delivery instructions on file.

Thank you for selecting the United States Postal Service® for your mailing needs. If you require additional assistance, please contact your local Post Office™ or a Postal representative at 1-800-222-1811.



Oil and Gas Conservation Commission 601 57th Street SE, Charleston, WV 25304 304-414-1239

Randall M. Albert, Chairman dep.wv.gov

May 2, 2022

James J. Coffield 6835 Oak Lane Placerville CA 95667

9489 0090 0027 6402 6051 39

RE: Intentional Deviation of New Deep Well

Tug Hill Operating, LLC - Elmer N-17HU

Dear Sir or Ma'am:

Please be advised that Tug Hill Operating, LLC, has applied to the Oil and Gas Conservation Commission for approval to intentionally deviate a new deep well. The Code of State Regulations Title 39 Section 1.4.10 requires that the Commission notify the offset operators of the applicants' intent to deviate the proposed well. You are receiving this notice because you are listed as an offset operator (unleased mineral owner is also an "offset operator") to the proposed well. Any offset operator has ten days to object to the Commissions' granting approval to the proposed deviation. If you file an objection, the Commission will schedule a hearing and you will be notified of the date and time to attend.

A copy of the location plat is enclosed for your review. If no objection(s) are received within ten 10 days from the date of delivery, the application will be processed in the normal manner.

If you have any questions please call me at (304) 414-1239.

Sincerely,

Susan Rose

Administrator



Dear Susan Rose:

The following is in response to your request for proof of delivery on your item with the tracking number: 9489 0090 0027 6402 6051 39.

Item Details

Status: Delivered, Left with Individual

Status Date / Time: May 7, 2022, 3:47 pm

Location: PLACERVILLE, CA 95667

Postal Product: First-Class Mail[®]
Extra Services: Certified Mail[™]

Return Receipt Electronic

Shipment Details

Weight: 4lb, 13.8oz

Recipient Signature

Signature of Recipient:

Address of Recipient:

Note: Scanned image may reflect a different destination address due to Intended Recipient's delivery instructions on file.

Thank you for selecting the United States Postal Service® for your mailing needs. If you require additional assistance, please contact your local Post Office™ or a Postal representative at 1-800-222-1811.

ymann Ymarm & &= ez (



Oil and Gas Conservation Commission 601 57th Street SE, Charleston, WV 25304 304-414-1239

Randall M. Albert, Chairman dep.wv.gov

May 2, 2022

Rebecca Haugen 39627 Bouquet Canyon Rd Leona Valley CA 93351

9489 0090 0027 6402 6051 46

RE:

Intentional Deviation of New Deep Well Tug Hill Operating, LLC – Elmer N-17HU

Dear Sir or Ma'am:

Please be advised that Tug Hill Operating, LLC, has applied to the Oil and Gas Conservation Commission for approval to intentionally deviate a new deep well. The Code of State Regulations Title 39 Section 1.4.10 requires that the Commission notify the offset operators of the applicants' intent to deviate the proposed well. You are receiving this notice because you are listed as an offset operator (unleased mineral owner is also an "offset operator") to the proposed well. Any offset operator has ten days to object to the Commissions' granting approval to the proposed deviation. If you file an objection, the Commission will schedule a hearing and you will be notified of the date and time to attend.

A copy of the location plat is enclosed for your review. If no objection(s) are received within ten 10 days from the date of delivery, the application will be processed in the normal manner.

If you have any questions please call me at (304) 414-1239.

Sincerely,

Susan Rose Administrator



Dear Susan Rose:

The following is in response to your request for proof of delivery on your item with the tracking number: 9489 0090 0027 6402 6051 46.

Item Details

Status: Delivered, Left with Individual

Status Date / Time: May 7, 2022, 11:40 am
Location: PALMDALE, CA 93551

Postal Product: First-Class Mail®
Extra Services: Certified Mail™

Return Receipt Electronic

Shipment Details

Weight: 4lb, 15.7oz

Recipient Signature

Signature of Recipient:

Address of Recipient:

Note: Scanned image may reflect a different destination address due to Intended Recipient's delivery instructions on file.

Thank you for selecting the United States Postal Service® for your mailing needs. If you require additional assistance, please contact your local Post Office™ or a Postal representative at 1-800-222-1811.



Oil and Gas Conservation Commission 601 57th Street SE, Charleston, WV 25304 304-414-1239

Randall M. Albert, Chairman dep.wv.gov

May 2, 2022

Theodore Hawkins 4546 Winkler Ave Unit 104 Fort Myers FL 33966

Dear Sir or Ma'am:

9489 0090 0027 6402 6051 53

RE:

Intentional Deviation of New Deep Well Tug Hill Operating, LLC – Elmer N-17HU

you will be notified of the date and time to attend.

Please be advised that Tug Hill Operating, LLC, has applied to the Oil and Gas Conservation Commission for approval to intentionally deviate a new deep well. The Code of State Regulations Title 39 Section 1.4.10 requires that the Commission notify the offset operators of the applicants' intent to deviate the proposed well. You are receiving this notice because you are listed as an offset operator (unleased mineral owner is also an "offset operator") to the proposed well. Any offset operator has ten days to object to the Commissions' granting approval to the proposed deviation. If you file an objection, the Commission will schedule a hearing and

A copy of the location plat is enclosed for your review. If no objection(s) are received within ten 10 days from the date of delivery, the application will be processed in the normal manner.

If you have any questions please call me at (304) 414-1239.

Sincerely,

Susan Rose

Administrator

USPS Tracking[®]

Track Another Package +

Tracking Number: 9489009000276402605153

Remove X

Your item could not be delivered on May 25, 2022 at 9:57 am in FORT MYERS, FL 33907. It was held for the required number of days and is being returned to the sender.

USPS Tracking Plus® Available \checkmark

Unclaimed/Being Returned to Sender

May 25, 2022 at 9:57 am

FORT MYERS, FL 33907

Get Updates ✓

Text & Email Updates

Return Receipt Electronic

Tracking History

May 25, 2022, 9:57 am

Unclaimed/Being Returned to Sender

FORT MYERS, FL 33907

Your item could not be delivered on May 25, 2022 at 9:57 am in FORT MYERS, FL 33907. It was held for the required number of days and is being returned to the sender.

May 10, 2022, 2:16 pm Notice Left (No Authorized Recipient Available) FORT MYERS, FL 33966 May 9, 2022 In Transit to Next Facility May 7, 2022, 10:32 pm **Departed USPS Regional Destination Facility** FORT MYERS FL DISTRIBUTION CENTER May 7, 2022, 1:01 pm Arrived at USPS Regional Destination Facility FORT MYERS FL DISTRIBUTION CENTER May 3, 2022 Pre-Shipment Info Sent to USPS, USPS Awaiting Item **USPS Tracking Plus® Product Information**

See Less ^

Can't find what you're looking for?

Go to our FAQs section to find answers to your tracking questions.

FAQs



Oil and Gas Conservation Commission 601 57th Street SE, Charleston, WV 25304 304-414-1239

Randall M. Albert, Chairman dep.wv.gov

May 2, 2022

Thomas Roos Potts Susan Potts 911 Chestnut Rd Charleston WV 25314

9489 0090 0027 6402 6051 60

RE: Intentional Deviation of New Deep Well

Tug Hill Operating, LLC - Elmer N-17HU

Dear Sir or Ma'am:

Please be advised that Tug Hill Operating, LLC, has applied to the Oil and Gas Conservation Commission for approval to intentionally deviate a new deep well. The Code of State Regulations Title 39 Section 1.4.10 requires that the Commission notify the offset operators of the applicants' intent to deviate the proposed well. You are receiving this notice because you are listed as an offset operator (unleased mineral owner is also an "offset operator") to the proposed well. Any offset operator has ten days to object to the Commissions' granting approval to the proposed deviation. If you file an objection, the Commission will schedule a hearing and you will be notified of the date and time to attend.

A copy of the location plat is enclosed for your review. If no objection(s) are received within ten 10 days from the date of delivery, the application will be processed in the normal manner.

If you have any questions please call me at (304) 414-1239.

Sincerely,

Susan Rose Administrator



Oil and Gas Conservation Commission 601 57th Street SE, Charleston, WV 25304 304-414-1239

Randall M. Albert, Chairman dep.wv.gov

May 2, 2022

SWN Production Company, LLC 10000 Energy Dr Spring TX 77389 9489 0090 0027 6402 6048 66

RE:

Intentional Deviation of New Deep Well

Tug Hill Operating, LLC - Elmer N-17HU

Dear Sir or Ma'am:

Please be advised that Tug Hill Operating, LLC, has applied to the Oil and Gas Conservation Commission for approval to intentionally deviate a new deep well. The Code of State Regulations Title 39 Section 1.4.10 requires that the Commission notify the offset operators of the applicants' intent to deviate the proposed well. You are receiving this notice because you are listed as an offset operator (unleased mineral owner is also an "offset operator") to the proposed well. Any offset operator has ten days to object to the Commissions' granting approval to the proposed deviation. If you file an objection, the Commission will schedule a hearing and you will be notified of the date and time to attend.

A copy of the location plat is enclosed for your review. If no objection(s) are received within ten 10 days from the date of delivery, the application will be processed in the normal manner.

If you have any questions please call me at (304) 414-1239.

Sincerely,

Susan Rose

Administrator



Dear Susan Rose:

The following is in response to your request for proof of delivery on your item with the tracking number: 9489 0090 0027 6402 6048 66.

Item Details

Status: Delivered, Front Desk/Reception/Mail Room

Status Date / Time: May 4, 2022, 11:19 am

Location: MORGANTOWN, WV 26508

Postal Product: First-Class Mail®
Extra Services: Certified Mail™

Return Receipt Electronic

Shipment Details

Weight: 8lb, 15.6oz

Recipient Signature

Signature of Recipient:

1300 FN+

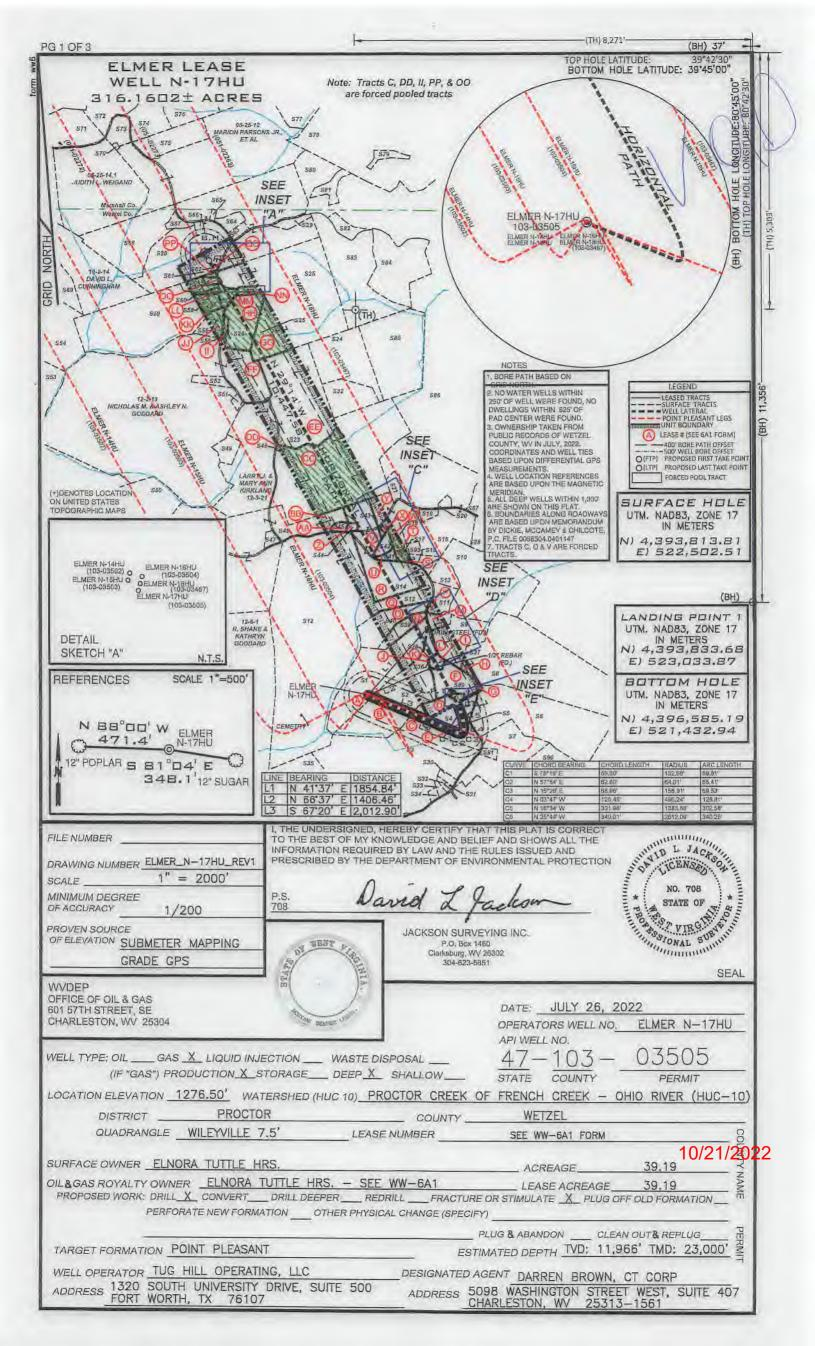
Address of Recipient:

Pleapour \$ 201

Tammy

Note: Scanned image may reflect a different destination address due to Intended Recipient's delivery instructions on file.


Thank you for selecting the United States Postal Service® for your mailing needs. If you require additional assistance, please contact your local Post Office™ or a Postal representative at 1-800-222-1811.



ELMER LEASE WELL N-17HU

316.1602± ACRES

| Tags | Number | Tax Map -Parcel | Surface Owner | Acres |
|-------|--------|-----------------|--|---------|
| ٨ | 51 | 12-8-15 | ELNORA TUTTLE HRS. | 39.19 |
| B | S2 | 12-8-16 | CHARLES & BETTY HUGGINS | 39.13 |
| E | 53 | 54 6 20 | NANCY D. TRUEX | 95.35 |
| D | 54 | 12-8-21.1 | LINDA M. STOUT | 15.26 |
| E | 55 | 12-8-22.1 | BARRY C. KIRKLAND | 7,401 |
| 5 | 56 | 12-8-23 | JACOB WOODROW & MARY JOSEPHINE NICE | 59 |
| | \$7 | 12-8-32 | DAVID TODD & CINDY L. BATES & CHARLES M. THOMAS | 27.287 |
| H | SS | 12-8-17 | JACOB WOODROW & MARY JOSEPHINE NICE | 85.69 |
| L | 59 | 12-8-4 | JACOB WOODROW & MARY JOSEPHINE NICE | 20.893 |
| M | \$10 | 12-8-4.5 | JACOB WOODROW & MARY JOSEPHINE NICE | 51.107 |
| P. | 511 | 12-8-4.1 | JACOB WOODROW & MARY JOSEPHINE NICE | 6.171 |
| Q | 512 | 12-8-2 | R. SHANE & KATHRYN GODDARD | 178 |
| | 513 | 12-8-4.3 | BRADY G. & SHARON L HOWELL | 5.59 |
| R | 514 | 12-8-3 | R. SHANE & KATHRYN GODDARD | 31.13 |
| 5 | \$15 | 12-3-31 | DOUGLAS & SUZANNE ESTEP | 3.25 |
| Y | 516 | 12-3-30.4 | FRIEND V. ESTEP, MICHAEL & JOAN ESTEP & DOUGLAS & SUZANNE ESTEP (RAYMOND ESTEP- L/E) | 81,82 |
| T | S17 | 64 17/1 | WILLIAM NICE | 1.31 |
| W | \$18 | 12-3-39 | FRIEND V. ESTEP, MICHAEL & JOAN ESTEP & DOUGLAS & SUZANNE ESTEP (RAYMOND ESTEP- L/E) | 4.69 |
| | S19 | 12-3-30.2 | APRIL ROSE & DONALD ALLEN POSTLETHWAIT | 1.67 |
| | 520 | 12-3-30 | MARY ROSE YOHO - L/E; APRIL ROSE POSTLETHWAIT | 0.48 |
| | 521 | 12-3-29 | FRIEND V. ESTEP (RAYMOND F. ESTEP- L/E) | 2.9 |
| | 522 | 12-3-14.1 | MATTHEW D. HALL | 13 |
| EE | 523 | 12-3-13 | LARRY J. & MARY ANN KIRKLAND | 95 |
| | S24 | 12-3-14 | ROBERT W. BAXTER, FREDERICK J. BAXTER & ANN C. LINGER | 27 |
| 66 | 525 | 32.04 | MARY HOHMAN ET AL | 85 |
| HH | S26 | 12.0 14 | DIANA & ROBERT L. SMITH | 15.78 |
| NN | 527 | 12 3 02 | ROBERT LEE & DIANA G. SMITH | 2.48 |
| RR | 528 | 5-25-11.2 | JAMES W. KLUG | 110.491 |
| | 529 | 12-3-42 | 1. M. KLUG | 2,617 |
| | 530 | 12-8-20.1 | PAUL J. BLAKE | 1.5 |
| | 531 | 12-8-20.3 | PAUL I. BLAKE | 0.25 |
| | 532 | 12-8-20.9 | JOSHUA M. & COUNRTNEY R. NEFF | 0.4 |
| | 533 | 12-8-20.8 | JOSHUA M. & COURTNEY R. NEFF | 0.99 |
| | 534 | 12-8-20.6 | JOHN G. & DEBRA D. THROCKMORTON | 1.046 |
| | 535 | 12-8-20.5 | JOE B. MILLER & GERALD & SUE YEATER | 44.85 |
| 1 | \$36 | 12-8-4.4 | CHARLES & BETTY HUGGINS | 0.69 |
| A. | S37 | 12-8-4.2 | BRENT A. & KIMBERLY I, EDDY | 1.861 |
| 16 | S38 | 12-8-15.1 | BRENT A. & KIMBERLY J. EDDY | 0.06 |
| N | 539 | 12-8-14 | EDWARD C. & SANDRA K. MURRINER | 5.33 |
| 0 | 540 | 12-8-13 | EDWARD C. & SANDRA K, MURRINER | 15 |
| 13. | 541 | 12-3-32.1 | TIMOTHY L. & LEA ANN SUMMERS | 1.78 |
| V | 542 | 12-3-32 | TIMOTHY L. SUMMERS | 2.32 |
| X | 543 | 12-3-30.3 | TIMOTHY L. SUMMERS | 0.61 |
| 2 | S44 | 12-3-45 | ANTIOCH CHURCH | 0.774 |
| W | \$45 | 12-3-28 | ANTIOCH CHURCH | 1 |
| BB | \$46 | 12-8-1.1 | R. SHANE & KATHRYN GODDARD | 92.69 |
| | \$47 | 12-8-1.2 | JOSH GODDARD | 1.81 |
| DD | \$48 | 19.3 51.1 | LARRY J & MARY ANN KIRKLAND | 0.47 |
| | \$49 | 12-3-13.1 | ZACHARY J. KIRKLAND | 5 |
| | \$50 | 12-2-22,1 | DAVID A. NICE | 54.66 |
| | 551 | 12-3-48 | RONALD W. & JULIANA NICE | 1 |
| | S52 | 12-3-12 | RODNEY DEAN JACKSON | 3.625 |
| | S53 | 12-2-12 | BERYL E MASON | 59.9 |
| | \$54 | 12-2-13 | IAY S. BOOTH; DANIEL T, BOOTH & DIANE BETH OVERDORFF | 100 |
| .0 | \$55 | 12/4/3 | ANITA LARELL SLOUGH | 1.12 |
| 31 | \$56 | 11841 | DEREK L. BAKER | 5.21 |
| IVINE | 557 | 72 5-74 | JOSEPH P. & BARBARA A. CAIN | 3.619 |
| H. | \$58 | 12 3-12 | ERIN HUBBS | 0.621 |
| KK | S59 | 12-3-1.7 | JOSEPH P. & BARBARA A. CAIN | 67.3 |
| 0.0 | \$60 | 12 5-16 | STEVEN P. WAYMAN | 1.009 |
| PP | S61 | 12-3-17 | HAZEL M. BLAIR | 0.451 |
| QQ | 562 | 12-3-1 | JAMES W. KLUG | 0.375 |
| | \$63 | 12-3-43 | ADAM W. FERRELL & BRITTANY M. LOY | 1.97 |
| | 564 | 12-3-49 | LOGAN & AMY TAYLOR | 3.814 |

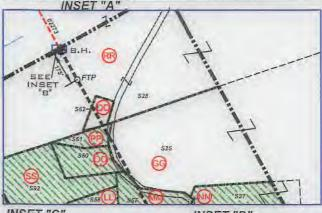


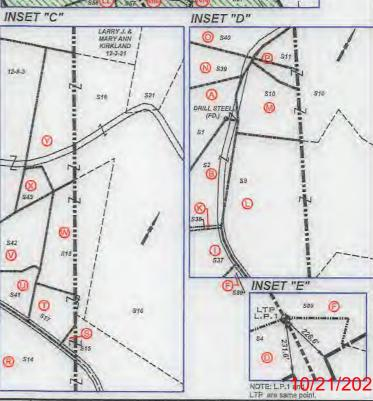


P.S. David L Jackson

*FORCED POOLED TRACTS ARE HIGHLIGHTED

| Tags | Number | Tax Map -Parcel | Surface Owner | Acres | | | | | | |
|------|----------------|---|---|---------|--|--|--|--|--|--|
| | 565 | 12-3-47 | WETZEL CO. EMERGENCY AMBULANCE | 0.5 | | | | | | |
| | \$66 | 12-3-44 | JAMES A. & JO C. ESTEP | 1.1 | | | | | | |
| | 567 | 05-25-11.1 | EDWARD W. & DIANNA KLUG | 2.343 | | | | | | |
| | 568 | 05-25-11.4 | EDWARD W. KLUG, ET UX | 32.787 | | | | | | |
| | 569 | 12-2-14.2 | JOHN G. JR. & GERALDINE W. ROGERS | 22.0007 | | | | | | |
| | 570 | 05-25-13.4 | PARSONS CEMETERY | 0.382 | | | | | | |
| | 571 | 05-25-14 | ROY F, YOHO | 23 | | | | | | |
| | 572 | 05-25-1 | MICHAEL L. MASON | 35.43 | | | | | | |
| | 573 | 05-25-13.2 | DAVID A. KLUG | 5.89 | | | | | | |
| | 574 | 05-25-13 | WILLIAM M. FERDA, JR. & STEPHANIE L. PALICKA | 16.014 | | | | | | |
| | 575 | 05-25-12.1 | KENT & BETTY MASON | 15 | | | | | | |
| | 576 | 05-25-1.5 | RYAN J. BRATTON | 21.35 | | | | | | |
| | 577 | 05-25-2 | JAMES W. KLUG | 122.3 | | | | | | |
| | 578 | 05-25-3 | S.D. FERTITTA, ET UX | 181.548 | | | | | | |
| | 579 | 05-25-3.1 | S.D. FERTITTA, ET UX | 3,022 | | | | | | |
| | 580 05-25-10 | | TERRY L. & TAMMY J. KIRKLAND, AS TRUSTEES OF THE TERRY & TAMMY KIRKLAND LIVING TRUST | 18.75 | | | | | | |
| | S81 05-25-10.1 | TERRY L. & TAMMY J. KIRKLAND, AS TRUSTEES OF THE TERRY & TAMMY KIRKLAND LIVING TRUST | 5.25 | | | | | | | |
| | 582 | 12-3-41 | TERRY L, & TAMMY J, KIRKLAND, AS TRUSTEES OF THE TERRY & TAMMY KIRKLAND LIVING TRUST | | | | | | | |
| | 583 | 12-3-41.1 | TERRY L. & TAMMY J. KIRKLAND, AS TRUSTEES OF THE TERRY & TAMMY KIRKLAND LIVING TRUST | 74.138 | | | | | | |
| | S84 | 12-3-4.1 | TERRY L. & TAMMY J. KIRKLAND, AS TRUSTEES OF THE TERRY & TAMMY KIRKLAND LIVING TRUST | 10.5 | | | | | | |
| | 585 | 12-3-15 | ROBERT W. BAXTER, FREDERICK J. BAXTER & ANN C. UNGER | 38 | | | | | | |
| | 586 | 12-3-22 | FRIEND V. ESTEP, MICHAEL & JOAN ESTEP & DOUGLAS & JOAN ESTEP (RAYMOND ESTEP - L/E) | 22.5 | | | | | | |
| | 587 | 12-3-30.1 | JOAN & MICHAELJ, ESTEP | 1.75 | | | | | | |
| | 588 | 12-3-33 | 12-3-33 FRIEND V. ESTEP, MICHAEL & JOAN ESTEP & DOUGLAS & JOAN ESTEP (RAYMOND ESTEP - UE) | | | | | | | |
| F | 589 | 12-8-21 | EDUARDO C. & SONYA R. DEGUZMAN | 11.51 | | | | | | |
| | 590 | 12-8-32.8 | DAVID TODD & CINDY L BATES | 36,425 | | | | | | |
| Т | 591 | 12-8-32.6 | CHARLES W. THOMAS, JR. | 1.309 | | | | | | |
| 55 | 592 | 0/0135478:3 | JOSHUA D. LEMASTERS & ERIN LEMASTERS | 3,602 | | | | | | |
| | 593 | p/o 12-3-39 & 30.4 | DOUGLAS & SUZANNE ESTEP | 0.145 | | | | | | |







 OPERATOR'S

 WELL #:
 ELMER N-17HU

 DISTRICT:
 Proctor

 COUNTY:
 Wetzel

 STATE:
 WV

 API #:
 47-103-03505

WELL PLAT

PAGE 2 OF 3

DATE: 07/26/2022

ELMER LEASE WELL N-17HU 316.1602± ACRES



| Lease ID | TMP | Tag | Granor, Lessor, Etc. | Deed Bo | ok/Pag |
|----------|-----------|------|--|----------|--------|
| 10*31435 | 12-8-15 | Α | HENRY AND NANCY GARNER | 55 | 394 |
| 10*31435 | 12-8-16 | В | HENRY AND NANCY GARNER | 55 | 394 |
| **FORCE | 1 | | | 11 | |
| POOL** | 12-8-20 | C | BRC MINERALS LP, ET AL | 102A | 501 |
| 10*31435 | 12-8-21.1 | D | HENRY AND NANCY GARNER | 55 | 394 |
| 10*31435 | 12-8-22.1 | E | HENRY AND NANCY GARNER | 55 | 394 |
| 10*31435 | 12-8-21 | F | HENRY AND NANCY GARNER | 55 | 394 |
| 10*31435 | 12-8-23 | G | HENRY AND NANCY GARNER | 55 | 394 |
| | - | | ROY J GODDARD AND DOROTHY GODDARD, ROY O | | |
| | 12-8-17 | н | GODDARD | 47A | 197 |
| | | | ROY J GODDARD AND DOROTHY GODDARD, ROY O | | |
| | 12-8-4.2 | 1 | GODDARD | 47A | 197 |
| | | | ROY J GODDARD AND DOROTHY GODDARD, ROY O | | 45.6 |
| | 12-8-4.4 | - 1 | GODDARD | 47A | 197 |
| 10*31435 | 12-8-16.1 | K | HENRY AND NANCY GARNER | 55 | 394 |
| 10 31433 | 12.0.10.2 | - 15 | ROY J GODDARD AND DOROTHY GODDARD, ROY O | | 094 |
| | 12-8-4 | 1 | GODDARD | 47A | 197 |
| | 12.04 | | ROY J GODDARD AND DOROTHY GODDARD, ROY O | 77.1 | 201 |
| | 12-8-4.5 | м | GODDARD | 47A | 197 |
| 10*31435 | 12-8-14 | N | HENRY AND NANCY GARNER | 55 | 394 |
| 10*31435 | 12-8-14 | 0 | HENRY AND NANCY GARNER | 55 | 394 |
| 10.21422 | 12-0-13 | -0 | | 22 | 394 |
| | 42.014 | | ROY J GODDARD AND DOROTHY GODDARD, ROY O | 474 | 400 |
| | 12-8-4.1 | Р | GODDARD | 47A | 197 |
| 10*31435 | 12-8-2 | Q | HENRY AND NANCY GARNER | 55 | 394 |
| 10*31435 | 12-8-3 | R | HENRY AND NANCY GARNER | 55 | 394 |
| 10*31435 | 12-3-31 | 5 | HENRY AND NANCY GARNER | 55 | 394 |
| 10*24010 | 12-3-39.1 | T | JOHN ROBINSON DAVIS, ET AL | 215A | 419 |
| 10*24010 | 12-3-32.1 | U | JOHN ROBINSON DAVIS, ET AL. | 215A | 419 |
| 10*24010 | 12-3-32 | V | JOHN ROBINSON DAVIS | 215A | 419 |
| 10*24220 | 12-3-32 | ٧ | RICHARD C DAVIS JR | 216A | 390 |
| 10*24010 | 12-3-39 | W | JOHN ROBINSON DAVIS, ET AL | 215A | 419 |
| 10*31435 | 12-3-30.3 | X | HENRY AND NANCY GARNER | 55 | 394 |
| 10*31435 | 12-3-30.4 | Y | HENRY AND NANCY GARNER | 55 | 394 |
| 10*31435 | 12-3-45 | Z | HENRY AND NANCY GARNER | 55 | 394 |
| 10*31435 | 12-3-28 | AA | HENRY AND NANCY GARNER, ET AL | 55 | 394 |
| 10*31435 | 12-8-1.1 | BB | HENRY AND NANCY GARNER | 55 | 394 |
| **FORCE | 1 | | | 11111111 | |
| POOL** | 12-3-21 | CC | RACHEL AND JACOB COFFIELD, ET AL | 55 | 329 |
| **FORCE | | | The state of the s | | |
| POOL** | 12-3-21.1 | DD | RACHEL AND JACOB COFFIELD, ET AL | 55 | 329 |
| 10*22229 | 12-3-13 | EE | MURIEL A MILLER, ET AL | 204A | 150 |
| | 1 | | 2011 WILLIAM F ROWLAND & CONNIE J ROWLAND | 19-1 | |
| 10*24775 | 12-2-19 | FF | IRREV TR OTD OCT 28, 2011, ET AL | 220A | 289 |
| 10*39463 | 12-3-4 | GG | J P COOPER ET AL | 56 | 245 |
| 10*39463 | 12-3-3.1 | HH | J P COOPER ET AL | 56 | 245 |
| 10*39463 | 12-3-3 | _11 | J P COOPER ET AL | 56 | 245 |
| 10*39463 | 12-3-4.2 | JJ. | J P COOPER ET AL | 56 | 245 |
| 10*39463 | 12-3-4.7 | KK | J P COOPER ET AL | 56 | 245 |
| 10*39463 | 12-3-4.8 | Ш | J P COOPER ET AL | 56 | 245 |
| 10*39463 | 12-3-4.3 | MM | J P COOPER ET AL | 56 | 245 |
| 10*39463 | 12-3-2 | NN. | J P COOPER ET AL | 56 | 245 |
| 10*39463 | 12-3-4.6 | 00 | J P COOPER ET AL | 56 | 245 |
| 10*39463 | 12-3-4.5 | PP | J P COOPER ET AL | 56 | 245 |
| 10*22496 | 12-3-1 | QQ | JAMES W KLUG | 923 | 543 |
| 10*22496 | 5-25-11.2 | RR | JAMES W KLUG | 923 | 543 |

DEEP WELLS WITHIN 2400' OF PROPOSED WELL'S SURFACE LOCATION AND/OR WITHIN 500' OF WELL LATERAL

| API | OPERATOR |
|--------------|-------------------------|
| 47-051-02273 | Tug Hill Operating, LLC |
| 47-103-03467 | Tug Hill Operating, LLC |
| 47-103-03502 | Tug Hill Operating, LLC |
| 47-103-03503 | Tug Hill Operating, LLC |
| 47-103-03504 | Tug Hill Operating, LLC |



P.S. David L Jackson

10/21/2022



OPERATOR'S

WELL #: ELMER N-17HU

DISTRICT: Proctor

COUNTY: Wetzel

STATE: WV

API#:

47-103-03505

WELL PLAT

PAGE 3 OF 3

DATE: 07/26/2022

| ease ID | TMP | Tag | Granor, Lessor, Etc. | Grantee, Lessee, Etc. | | Deed Bo | | Assignment | Assignment | Assignment | Assignment | Assignment | Assignment | Assignment | Assignment | Assignment | Assignment |
|-----------------|----------|-----|---|--|------|---------|------|--|---|---|---|--|---|---|--|---|--|
| *40570 | 12-8-20 | C | HUBERT D MORRIS | TH EXPLORATION LLC | 1/8+ | PEN | DING | N/A | N/A | N/A | N/A | N/A Merger - SWN Exchange | N/A | N/A | N/A Merger - Antero | N/A | N/A |
| FORCE | | | | BRČ WORKING INTEREST COMPANY | 1/8+ | 102A | 501 | BRC Working Interest Company LLC to Chesapeake Appalachia LLG: 103A/470 | Chesapeake Appalachia LLC to Statoll Onshore Properties Inc: 120A/109 | LLC to SWN Production | Stateil Onshore Properties Inc to SWN Exchange Titleholder LLC: 158A/80. | Titleholder LLC merged s with and into SWN Production Company LLC: L CB 13/296 | SWN Production Company LLC to Antero Exchange Properties LLC: 177A/533 | Statoll USA Onshore Properties Inc to Antero Exchange Properties LLC: 177A/738 | Exchange Properties ILC with and into Antero Resources Corp. CB 13/311 | | |
| FORCE | 12-8-20 | E. | BRC MINERALS LP | | | | | LUC. 1057/470 | Froperces no. 120Ay 105 | Company CEC. 1334/340 | тисноментес, даждая. | | | 1////30 | 13/311 | | - |
| OOL** | 12-8-20 | C | LINDA WILSON | ANTERO RESOURCES CORPORATION | 1/8+ | 180A | 433 | | | | | **FORC | E POOL** | | | | |
| 00144 | 12-8-20 | Ċ | HAROLD P RICHMOND AND DONNA S RICHMOND | ANTERO RESOURCES CORPORATION | 1/8+ | 186A | 350 | | | | | **FORC | E POOL** | | | | |
| *FORCE OOL** | 12-8-20 | c | NANCY D TRUEX | ANTERO RESOURCES CORPORATION | 1/8+ | 186A | 353 | | | | | **FORC | E POOL** | | | | |
| *FORCE OOL+* | 12-8-20 | c | RICKY A YEATER AND CAROL A YEATER | ANTERO RESOURCES CORPORATION | 1/81 | 185A | 640 | | | | | **FORC | E POOL** | | | | |
| *FORCE | 12-8-20 | - | SHARON L YEATER | ANTERO RESOURCES CORPORATION | 1/8+ | 186A | 643 | | | | | **FORC | E POOL** | | | | |
| *FORCE | | | | | | 18bA | 646 | | | | | | | | | | |
| *LORCE DOF** | 12-8-20 | C | MARY JANE BUNGARD | ANTERO RESOURCES CORPORATION | | - | | | | | | | E POOL** | | | | |
| *FORCE | 12-8-20 | Č | HESTER LORETTA DUGAN | ANTERO RESOURCES CORPORATION | 1/8+ | 186A | 652 | | | | | **FORC | E POOL** | | | | |
| GOL** | 12-8-20 | C | JANET M HILPERT | ANTERO RESOURCES CORPORATION | 1/8+ | 186A | 655 | | | | | **FORC | E POOL** | | | | |
| *FORCE | 12-8-20 | C | TERRY W YEATER | ANTERO RESOURCES CORPORATION | 1/81 | 186A | 661 | | | | | **FORC | E POOL** | | | | |
| | | | | J A PHILLIPS | 1/8+ | 55 | 394 | J A Phillips to South Penn Oil Company: 56/284 | South Penn Oil Company to South Penn Natural Gaz Companys 333/455 | South Penn Natural Gas Company to Dallis Snyder & Sam Beren dba Snyder & Beren: 59A/33 | Dallis Snyder & Muriel C Snyder, Sam Beren & Sarah Beren, dba Snyder and Beren to John H Robinson & George F Eagon: 39A/38 | John H Robinson, Blanche Eagon, Est of George F Eagon, decd, Mildred M Lartigue, Carl L Eagon, Elva Robinson, Est of John H Robinson, decd, & Mary Ellen Davis to Flva Robinson & Mary Ellen Davis: 43A/44II | Elva Robinson & Mary Ellen Davis to Andrew I. Henry, Charles E Reed & Harry R Crenie: 44A/92 | Katherine A & Harry R Cronin Ir to Charles E & Kathryn C Reed: 51A/241 | Kathryn C Reed to Carl Perkins: 55A/54 | Carl & Dorothy Louise Perkins to Perkins Oil and Gas Inc: B4A/9 | Perkins Oil & Gas Inc to |
| 10*31435 | 12-8-23 | G | HENRY AND NANCY GARNER | J A PHILUPS | 1/8+ | 55 | 394 | | Cumpany: 33A/435 | | | | Cromn: 44A/92 | | | Gas Inc: 84A/9 | Exploration LLC: 251A/4 |
| 10*40155 | 12-8-17 | Ĥ | ROY J GODDARD AND DOROTHY GODDARD, ROY O | THE MANUFACTURERS LIGHT & HEAT COMPANY | 1/8+ | 47Á | 197 | The Manufacturers Light & Heat Company to Columia Gas Transmission Company: 263/164 | Columbia Gas Transmission Corp to Columbia Natural Resources LLC: 84A/129 | Columbia Natural Resources LLC to Chesapeake Appelachia LLC: 402/446 | Columbia Gas Transmission LLC to Chesapeake Appalachia LLC: 90A/Z4Z | Chesapeake Appalachia LLC to Statoilhydro USA Onshore Properties Inc: 97A/578 | Chesapeake Appalachia LLC to SWN Production Company LLC: 157A/540 | Statoil USA Onshore Properties Inc to SWN Exchange Titleholder LLC: 158A/801 | Merger - SWN Exchange Titleholder LLC with and into SWN Production Company LLC: CB 13/296 | Equinor USA Onshare Properties Inc to TH Exploration LLC: 219A/31 | 5WN Producion Compan LLC to TH Exploration LLI 291A/39 |
| 10*40155 | 12-8-4.4 | j | ROY I GODDARD AND DOROTHY GODDARD, ROY O | THE MANUFACTURERS LIGHT & HEAT COMPANY | 1/8+ | 47A | 197 | The Manufacturers Light & Heat Company to Columia Gas Transmission Company: 263/164 | Columbia Gas Transmission Corp to Columbia Natural Resources LLC: 84A/129 | Columbia Natural Resources LLC to Chesapeake Appalachia LLC: 402/446 | Columbia Gas Transmission LLC to Chesapeake Appalachia LLC: 90A/242 | Chesapeake Appalachia LLC to Statoilhydro USA Onshore Properties Inc: 97A/578 | Chesapeake Appalachia LLC to SWN Production Company LLC: 157A/540 | Statoil USA Onshore Properties Inc to SWN Exchange Titleholder LLC: 158A/801 | Merger - SWN Exchange Titleholder LLC with and into SWN Production Company LLC: CB 13/296 | Equinor USA Onshore Properties Inc to TH Exploration LLC: 219A/31 | SWN Producion Compan LLC to TH Exploration LLI 291A/39 |
| 10*40155 | 12-8-4 | ι | ROY I GODDARD AND DOROTHY GODDARD, ROY O | THE MANUFACTURERS LIGHT & HEAT COMPANY | 1/8+ | 47A | 197 | The Manufacturers Light & Heat Company to Columia Gas Transmission Company: 263/164 | Columbia Gas Transmission Corp to Columbia Natural Resources LLC: 84A/129 | Columbia Natural Resources LLC to Chesapeake Appalachia LLC: 402/446 | Columbia Gas Transmission LLC to Chesapeake Appalachia LLC: 90A/242 | Chesapeake Appalachia LLC to Statoilhydro USA Onshore Properties Inc: 97A/578 | Chesapeake Appalachia LLC to SWN Production Company LLC: 157A/540 | Statoil USA Onshore Properties Inc to SWN Exchange Titleholder LLC: 158A/801 | Merger - SWN Exchange Titleholder ILC with and into SWN Production Company ILC: CB 13/296 | Equinor USA Onshare Properties Inc to TH Exploration LLC: 219A/31 | SWN Producion Compan LLC to TH Exploration LLC 291A/39 |
| 10*40155 | 12-8-4,5 | M | ROY I GODDARD AND DOROTHY GODDARD, ROY O | THE MANUFACTURERS LIGHT & HEAT COMPANY | 1/8+ | 47A | 197 | The Manufacturers Light & Heat Company to Columia Gas Transmission Company: 263/164 | Columbia Gas Transmission Corp to Columbia Natural Resources LLC: 84A/129 | Columbia Natural Resources LLC to Chesapeake Appalachia LLC: 402/446 | Columbia Gas Transmission LLC to Chesapeake Appalachia LLC: 90A/242 | Chesapeake Appalachia LLC to Statoilhydra USA Onshore Properties Inc: 97A/578 | Chesapeake Appalachia LLC to SWN Production Company LLC: 157A/540 | Statoil USA Onshore Properties Inc to SWN Exchange Titleholder ILC: 158A/801 | Merger - SWN Exchange Titleholder LLC with and into SWN Production Company LLC: CB 13/296 | Equinor USA Onshore Properties Inc to TH Exploration LLC; 219A/31 | SWN Producion Compan LLC to TH Exploration LLC 291A/39 |
| | 12-8-4.1 | P | ROY I GODDARD AND DOROTHY GODDARD, ROY O. | THE MANUFACTURERS LIGHT & HEAT COMPANY | 1/8+ | 47A | 197 | The Manufacturers Light & Heat Company to Columia Gas Transmission Company: 263/164 | Columbia Gas Transmission Corp to Columbia Natural Resources LLC: 84A/129 | Columbia Natural Resources LLC to Chesapeake Appalachia LLC: 402/446 | Columbia Gas Transmission LLC to Chesapeake Appalachia LLC: 90A/242 | Chesapeake Appalachia LLC to Statoilhydro USA Onshore Properties Inc: 97A/578 | Chesapeake Appalachia LLC to SWN Production Company LLC: 157A/540 | Statoil USA Onshore Properties Inc to SWN Exchange Titleholder LLC: 158A/801 | Merger - SWN Exchange Titleholder LLC with and into SWN Production Company LLC: CB 13/296 | Statoll USA Onshore Properties Inc to TH Exploration LLC: | SWN Production Compar LLC to TH Exploration LLC |
| | | | | | | | | J A Phillips to South Penn | South Penn Oil Company to South Penn Natural Gas | & 5am Beren dba Snyder | Dallis Snyder & Muriel C Snyder, Sam Beren & Sarah Beren, dba Snyder and Beren to John H Robinson & Geurge F | John H Robinson, Blanche Eagon, Est of George F Eagon, decd, Mildred M Lartigue, Carl L Eagon, Elva Robinson, Est of John H Robinson, decd, & Mary Ellen Davis to Elva Robinson & Mary Ellen | Elva Robinson & Mary Ellen Davis to Andrew I. Henry, Charles E Reed & Harry R | Katherine A & Harry H Cronin Ir to Charles E & | Kathryn C Reed to Carl | Carl & Dorothy Louise Perkins to Perkins Oil and | |
| | | | HENRY AND NANCY GARNER | J A PHILLIPS | 1/8+ | 55 | 394 | Oil Company: 56/284 | Company: 33A/455 | & Beren: 39A/33 | Eagon: 39A/38 | Davis: 43A/440 | Cronin: 44A/92 | Kathryn C Reed: 51A/241 | Perkins: 55A/54 | Gas Inc: 84A/9 | Exploration LLC: 251A/46 |

| [| | DICHARD C DAVIC ID | TH EXPLORATION LLC | 1/8+ | 2164 | 390 | N/A |
|--------------------|-------------|---|---------------------------------------|--------|--------------|------------|------------|------------|------------|------------|------------|------------|------------|------------|------------|------------|
| 10*24220 12-3-39.1 | | RICHARD C DAVIS JR JANYCE WINTER WESTERMAN | TH EXPLORATION LLC | 1/8+ | | 152 | N/A | N/A N/A |
| 10*25327 12-3-39.1 | ! | EDWARD M BARTRUG JR AKA EDWIN M BARTRUG AND | TH EXPLORATION LLC | 1/0. | | | - 146 | | .,,, | .,,,, | | 1970 | 19/4 | N/A | N/A | H N/A |
| | _ | LARRIE O BARTRUG | TH EXPLORATION LLC | 1/8+ | 222A | 155 | N/A |
| 10*25328 12-3-39.1 | | | TH EXPLORATION LLC | 1/8+ | 222A | 456 | N/A |
| 10*25364 12-3-39.1 | | SHANNON NICHOLE WESTERMAN | TH EXPLORATION LLC | 1/8+ | 222A | 453 | N/A | |
| 10*25366 12-3-39.1 | <u> </u> | SHANNON M WESTERMAN | TH EXPLORATION LLC | 1/8+ | 222A | 450 | N/A |
| 10*25368 12-3-39.1 | <u>T</u> | SYDNA WESTERMAN JULIAN | TH EXPLORATION LLC | 1/8+ | 222A | 447 | N/A |
| 10*25369 12-3-39.1 | | TOMMY WINTER AND WHITNEY SUZANNE WINTER | TH EXPLORATION LLC | 1/8+ | 222A | 444 | N/A | | N/A N/A |
| 10*25496 12-3-39.1 | <u>T</u> | CHARLITA S KLINGER | TH EXPLORATION LLC | 1/8+ | 222A | 441 | N/A | N/A N/A | |
| 10*25554 12-3-39.1 | | DAX MAREK WESTERMAN AND CAROLYN COLLEEN | TH EXPLORATION LLC | 1/01 | 2220 | 177 | | | | | | | 175 | N/A | N/A | N/A |
| 1 | _ | | TH EXPLORATION LLC | 1/8+ | 223A | 263 | N/A | 1 |
| 10*25662 12-3-39.1 | <u> </u> | WESTERMAN | TH EXPLORATION LLC | 1/8+ | 223A | | N/A |
| 10*25673 12-3-39.1 | ! | CHARLES W CRAIG JR AND LINDA M CRAIG | | 1/8+ | 224A | 171 | N/A | | N/A |
| 10*26492 12-3-39.1 | | JOSEPH E CORN | TH EXPLORATION LLC | 1/8+ | 224A | 514 | N/A |
| 10*26571 12-3-39.1 | <u> </u> | WILMA G PIERSON | TH EXPLORATION LLC TH EXPLORATION LLC | 1/8+ | 224A | 511 | N/A | N/A N/A |
| 10*26572 12-3-39.1 | T | EVERETT COFFMAN AND LEA ANNE COFFMAN | TH EXPLORATION LLC | 1/8+ | 224A | 508 | N/A | 1977 |
| 10*26573 12-3-39.1 | T | DANNY TABB AND DARLENE WILLCOX TABB | | 1/8+ | | 510 | N/A |
| 10*26701 12-3-39.1 | | THE NEW MARTINSVILLE LIBRARY FOUNDATION | TH EXPLORATION LLC TH EXPLORATION LLC | 1/8+ | 239A | 345 | N/A | N/A N/A | N/A N/A |
| 10*26885 12-3-39.1 | T | ROGER W COFFIELD | TH EXPLORATION LLC | 1/8+ | 225A | 757 | N/A | N/A N/A | 1971 |
| 10*26887 12-3-39.1 | T | LILLIAN G FLIPPO | TH EXPLORATION LLC | 1/8+ | 225A | 760 | N/A | | N/A |
| 10*26888 12-3-39.1 | Ţ | DALE A FLIPPO AND SUE ANNE FLIPPO | | 1/8+ | | 763 | N/A | N/A | N/A | N/A | N/A | N/A | N/A N/A | N/A N/A | N/A N/A | N/A |
| 10*26889 12-3-39.1 | <u>T</u> | SHANNON LEE WESTERMAN | TH EXPLORATION LLC | 1/8+ | | 766 | N/A | N/A | N/A | N/A | N/A N/A | N/A | N/A N/A | N/A N/A | | N/A |
| 10*26890 12-3-39.1 | <u> </u> | INSTITUTE OF RANGE AND THE AMERICAN MUSTANG | TH EXPLORATION LLC | 1/8+ | | 714 | N/A N/A | N/A | N/A N/A | N/A | N/A N/A | N/A N/A | N/A N/A | | N/A | N/A |
| 10*26928 12-3-39.1 | <u> </u> | SHELLEY PECK | TH EXPLORATION LLC | | | | N/A N/A | N/A N/A | N/A N/A | N/A N/A | N/A N/A | N/A N/A | | N/A | N/A | N/A |
| 10*26984 12-3-39.1 | <u>T</u> | VIVIAN ELLIOTT AND GLENN ELLIOTT | TH EXPLORATION LLC | 1/8+ | 229A | 797 | | N/A N/A | N/A N/A | N/A N/A | | | N/A | N/A | N/A | N/A |
| 10*27062 12-3-39.1 | <u>T</u> | GLENDA DARLENE GENTRY BARNES | TH EXPLORATION LLC | | 227A | 77 | N/A | N/A N/A | N/A N/A | N/A N/A | N/A | N/A | N/A | N/A | N/A | N/A |
| 10*27142 12-3-39.1 | T | GERALD P GENTRY | TH EXPLORATION LLC | | 228A | 205 | N/A N/A | N/A N/A | N/A N/A | N/A N/A | N/A N/A | N/A N/A | N/A | N/A | N/A | N/A |
| 10*27388 12-3-39.1 | T | DAVID F WOEBER | TH EXPLORATION LLC | 1/8+ | 229A 230A | 794 666 | N/A N/A | N/A N/A | N/A N/A | N/A | N/A N/A | N/A | N/A N/A | N/A | N/A | N/A |
| 10*27517 12-3-39.1 | T | STEVEN LANG AND SARA LANG | TH EXPLORATION LLC | 1/8+ | | 663 | | N/A | N/A | N/A | N/A | | | N/A | N/A | N/A |
| 10*27753 12-3-39.1 | T | WILLIAM P HOCKADAY JR AND BEVERLY HOCKADAY | TH EXPLORATION LLC | 1 2/3: | 231A 235a | | N/A | N/A | N/A | N/A | N/A N/A | N/A | N/A | N/A | N/A | N/A |
| 10*28219 12-3-39.1 | T | SALVATION ARMY | TH EXPLORATION LLC | 1/8+ | | 546 | N/A N/A | N/A N/A | N/A N/A | | | N/A | N/A | N/A | N/A | N/A |
| 10*28222 12-3-39.1 | т | DIANA DENEICE FRAKES AND ALAN R FRAKES | TH EXPLORATION LLC | 1/8+ | | 544 | N/A | N/A | N/A | N/A N/A | N/A N/A | N/A | N/A | N/A | N/A | N/A |
| 10*28513 12-3-39.1 | т_ | GEORJEANA COFFIELD | TH EXPLORATION LLC | 1/8+ | | 658 | | | | | | N/A | N/A | N/A | N/A | N/A |
| 10*29555 12-3-39.1 | T | JENNIFER ANNE HAWKINS HYDUKE | TH EXPLORATION LLC | 1/8+ | 250A | 445 | N/A |
| 10*29558 12-3-39.1 | T | ROBERT S HAWKINS AND PAMELA H HAWKINS | TH EXPLORATION LLC | 1/8+ | | 448 | N/A | N/A | N/A | N/A | N/A | N/A | N/A_ | N/A | N/A | N/A |
| 10*29561 12-3-39.1 | ТТ | CATHERINE MAE MARIE AND JOYCE HARRAWOOD | TH EXPLORATION LLC | 1/8+ | 250A 255A | 452 523 | N/A N/A | N/A | N/A |
| 10*30055 12-3-39.1 | T | HARRIS SCOTT HAWKINS AND KAREN E HAWKINS | TH EXPLORATION LLC | 1/8+ | | | N/A N/A | N/A N/A | N/A N/A | N/A N/A | N/A N/A | N/A N/A | | | N/A | N/A |
| 10*30059 12-3-39.1 | T | CHERYL H WHITEHEAD | TH EXPLORATION LLC | 1/8+ | 255A | 513 | | N/A | N/A | N/A | N/A | N/A | N/A N/A | N/A | N/A | N/A |
| 10*30083 12-3-39.1 | T | VERN E HAWKINS AND KAREN L HAWKINS | TH EXPLORATION LLC | 1/8+ | 260A | 468 | N/A N/A | N/A | N/A | N/A | N/A | N/A N/A | N/A N/A | N/A | N/A | N/A |
| 10*39391 12-3-39.1 | T | JEFFREY H LANG AND DAWNIELLE C LANG | TH EXPLORATION LLC | 1/8+ | | 714 | N/A N/A | N/A | N/A N/A | N/A | N/A N/A | N/A N/A | | N/A | N/A_ | N/A |
| 10*24010 12-3-39 | w | JOHN ROBINSON DAVIS | TH EXPLORATION LLC | 1/8+ | | 419 | | N/A | N/A N/A | N/A N/A | N/A N/A | N/A N/A | N/A | N/A | N/A | N/A |
| 10*24220 12-3-39 | w | RICHARD C DAVIS JR | TH EXPLORATION LLC | 1/8+ | | 390 | N/A | N/A N/A | N/A N/A | N/A N/A | | N/A N/A | N/A | N/A | N/A | N/A |
| 10*25327 12-3-39 | W | JANYCE WINTER WESTERMAN | TH EXPLORATION LLC | 1/8+ | 222A | 152 | N/A |
| 1 1 | | EDWARD M BARTRUG JR AKA EDWIN M BARTRUG AND | l | 1 | l | | | 11/4 | N/A | | | | **** | | | 1 |
| 10*25328 12-3-39 | w_ | LARRIE O BARTRUG | TH EXPLORATION LLC | 1/8+ | 222A | 155 | N/A | N/A | | N/A |
| 10*25364 12-3-39 | w | SHANNON NICHOLE WESTERMAN | TH EXPLORATION LLC | 1/8+ | | 456 | N/A |
| 10*25366 12-3-39 | w | SHANNON M WESTERMAN | TH EXPLORATION LLC | 1/8+ | | 453 | N/A |
| 10*25368 12-3-39 | w | SYDNA WESTERMAN JULIAN | TH EXPLORATION LLC | 1/8+ | 222A | 450 | N/A |
| 10*25369 12-3-39 | w | TOMMY WINTER AND WHITNEY SUZANNE WINTER | TH EXPLORATION LLC | 1/8+ | 222A | 447 | N/A |
| 10*25496 12-3-39 | W | CHARLITA S KLINGER | TH EXPLORATION LLC | 1/8+ | 222A | 444 | N/A |
| 10*25554 12-3-39 | w | AMY L URAM | TH EXPLORATION LLC | 1/8+ | 222A | 441 | N/A |
| | | DAX MAREK WESTERMAN AND CAROLYN COLLEEN | THE EVEN OR ATTOWN OF | 410. | 1 222 | 1 ,-, 1 | N/A | N/* | (I |
| 10*25662 12-3-39 | w | WESTERMAN | TH EXPLORATION LLC | 1/8+ | 223A | 263 | | | | | | | | | N/A | N/A |
| 10*25673 12-3-39 | w | CHARLES W CRAIG JR AND LINDA M CRAIG | TH EXPLORATION LLC | 1/8+ | | 254 | N/A N/A | N/A N/A | N/A N/A | N/A N/A | N/A N/A | N/A N/A | N/A | N/A N/A | N/A | N/A |
| 10*26492 12-3-39 | w | JOSEPH E CORN | TH EXPLORATION LLC | 1/8+ | | 171 | | | N/A N/A | N/A N/A | N/A N/A | | N/A | | N/A | N/A |
| 10*26571 12-3-39 | w | WILMA G PIERSON | TH EXPLORATION LLC | 1/8+ | | 514 | N/A N/A | N/A | N/A N/A | N/A N/A | N/A N/A | N/A N/A | N/A | N/A | N/A | N/A |
| 10*26572 12-3-39 | w | EVERETT COFFMAN AND LEA ANNE COFFMAN | TH EXPLORATION LLC | 1/8+ | 224A | 511 | | N/A | | | | | N/A | N/A | N/A | N/A |
| 10*26573 12-3-39 | w | DANNY TABB AND DARLENE WILLCOX TABB | TH EXPLORATION LLC | 1/8+ | | 508 | N/A |
| 10*26701 12-3-39 | w | THE NEW MARTINSVILLE LIBRARY FOUNDATION | TH EXPLORATION LLC | | 225A | 510 | N/A |
| 10*26885 12-3-39 | w | ROGER W COFFIELD | TH EXPLORATION LLC | 1/8+ | 239A | 345 | N/A |
| 10*26887 12-3-39 | W | LILLIAN G FLIPPO | TH EXPLORATION LLC | 1/8+ | 225A | 757 | N/A |
| 10*26888 12-3-39 | W | DALE A FLIPPO AND SUE ANNE FLIPPO | TH EXPLORATION LLC | 1/8+ | 225A | 760 | N/A |
| 10*26889 12-3-39 | W | SHANNON LEE WESTERMAN | TH EXPLORATION LLC | 1/8+ | | 763 | N/A |
| 10*26890 12-3-39 | W | INSTITUTE OF RANGE AND THE AMERICAN MUSTANG | TH EXPLORATION LLC | | 225A | 766 | N/A |
| 10*26928 12-3-39 | W | SHELLEY PECK | TH EXPLORATION LLC | | 232A | 714 | N/A |
| 10*26984 12-3-39 | W | VIVIAN ELLIOTT AND GLENN ELLIOTT | TH EXPLORATION LLC | | 229A | 797 | N/A |
| 10*27062 12-3-39 | w | GLENDA DARLENE GENTRY BARNES | TH EXPLORATION LLC | | 227A | 77 | N/A |
| 10*27142 12-3-39 | W | GERALD P GENTRY | TH EXPLORATION LLC | | 228A | 205 | N/A |
| 10*27388 12-3-39 | W | DAVID F WOEBER | TH EXPLORATION LLC | 1/8+ | | 794 | N/A |
| 10*27517 12-3-39 | W | STEVEN LANG AND SARA LANG | TH EXPLORATION LLC | 1/8+ | | 666 | N/A | N/A_ | N/A |
| 10*27753 12-3-39 | W | WILLIAM P HOCKADAY JR AND BEVERLY HOCKADAY | TH EXPLORATION LLC | 1/8+ | 231A | 663 | N/A |
| | | | | | | | | | | | | | | | | |

| 10*28219 | 12-3-39 | w | SALVATION ARMY | TH EXPLORATION LLC | 1/8+ | 235a | 546 | N/A | N/A | N/A | N/A | N/A | N/A | N/A | N/A | N/A | N/A |
|----------|-----------|----|--|--------------------|------|------|-----|---|---|---|---|--|---|--|---|---|--|
| 10*28219 | 12-3-39 | W | DIANA DENEICE FRAKES AND ALAN R FRAKES | TH EXPLORATION LLC | 1/8+ | 235A | | N/A | N/A | N/A | N/A | N/A | N/A | N/A | N/A | N/A | N/A |
| 10*28513 | 12-3-39 | w | GEORJEANA COFFIELD | TH EXPLORATION LLC | | 237A | | N/A | N/A | N/A | N/A | N/A | N/A | N/A | N/A | N/A | N/A |
| 10*29555 | 12-3-39 | w | JENNIFER ANNE HAWKINS HYDUKE | TH EXPLORATION LLC | | 250A | | N/A | N/A | N/A | N/A | N/A | N/A | N/A | N/A | N/A | N/A |
| 10*29558 | 12-3-39 | w | ROBERT S HAWKINS AND PAMELA H HAWKINS | TH EXPLORATION LLC | | 250A | | N/A | N/A | N/A | N/A | N/A | N/A | N/A | N/A | N/A | N/A |
| 10*29561 | 12-3-39 | | CATHERINE MAE MARIE AND JOYCE HARRAWOOD | TH EXPLORATION LLC | 1/8+ | 250A | | N/A | N/A | N/A | N/A | N/A | N/A | N/A | N/A | N/A | N/A |
| 10*30055 | 12-3-39 | | HARRIS SCOTT HAWKINS AND KAREN E HAWKINS | TH EXPLORATION LLC | | 255A | 523 | N/A | N/A | N/A | N/A | N/A | N/A | N/A | N/A | N/A | N/A |
| 10*30059 | 12-3-39 | W | CHERYL H WHITEHEAD | TH EXPLORATION LLC | | 255A | 513 | N/A | N/A | N/A | N/A | N/A | N/A | N/A | N/A | N/A | N/A |
| 10*30083 | 12-3-39 | | VERN E HAWKINS AND KAREN L HAWKINS | TH EXPLORATION LLC | 1/8+ | | 468 | N/A | N/A N/A | N/A N/A | N/A N/A | N/A N/A | N/A | N/A | N/A | N/A | N/A |
| 10*39391 | 12-3-39 | w | JEFFREY H LANG AND DAWNIELLE C LANG | TH EXPLORATION LLC | 1/8+ | 264A | 714 | N/A | N/A | IN/A | N/A | | N/A | N/A | N/A | N/A | N/A |
| 10*31435 | 12-3-30.3 | X | HENRY AND NANCY GARNER | J A PHILLIPS | 1/8+ | 55 | 394 | J A Phillips to South Penn Oil Company: 56/284 | South Penn Oil Company to South Penn Natural Gas Company: 33A/455 | South Penn Natural Gas Company to Dallis Snyder & Sam Beren dba Snyder & Beren: 39A/33 | Dallis Snyder & Muriel C Snyder, Sam Beren & Sarah Beren, dba Snyder and Beren to John H Robinson & George F Eagon: 39A/38 | John H Robinson, Blanche Eagon, Est of George F Eagon, decd, Mildred M Lartigue, Carl L Eagon, Elva Robinson, Est of John H Robinson, decd, & Mary Ellen Davis to Elva Robinson & Mary Ellen Davis: 43A/440 | Elva Robinson & Mary Ellen Davis to Andrew L Henry, Charles E Reed & Harry R Cronin: 44A/92 | Katherine A & Harry R Cronin Jr to Charles E & Kathryn C Reed: 51A/241 | Kathryn C Reed to Carl Perkins: 55A/54 | | Perkins Oil & Gas Inc to TH Exploration LLC: 251A/463 |
| 10*31435 | | | HENRY AND NANCY GARNER | J A PHILLIPS | 1/8+ | 55 | 394 | J A Phillips to South Penn Oil Company: 56/284 | South Penn Oil Company to South Penn Natural Gas Company: 33A/455 | South Penn Natural Gas Company to Dallis Snyder & Sam Beren: 39A/33 | Dallis Snyder & Muriel C Snyder, Sam Beren & Sarah Beren, dba Snyder and Beren to John H Robinson & George F Eagon: 39A/38 | John H Robinson, Blanche Eagon, Est of George F Eagon, decd, Mildred M Lartigue, Carl L Eagon, Elva Robinson, Est of John H Robinson, Est of John H Robinson, decd, & Mary Ellen Davis to Elva Robinson & Mary Ellen Davis: 438/440 | Elva Robinson & Mary Ellen Davis to Andrew I. Henry, Charles E Reed & Harry R Cronin: 44A/92 | Katherine A & Harry R Cronin Jr to Charles E & Kathryn C Reed: 51A/241 | Kathryn C Reed to Carl | Carl & Dorothy Louise Perkins to Perkins Oil and | Perkins Oil & Gas Inc to TH Exploration LLC: 251A/463 |
| 10*31435 | 12-3-28 | AA | HENRY AND NANCY GARNER | J A PHILLIPS | 1/8+ | 55 | 394 | J A Phillips to South Penn Oil Company: 56/284 | South Penn Oil Company to South Penn Natural Gas Company: 33A/455 | South Penn Natural Gas Company to Dallis Snyder & Sam Beren dba Snyder & Beren: 39A/33 | Dallis Snyder & Muriel C Snyder, Sam Beren & Sarah Beren, dba Snyder and Beren to John H Robinson & George F Eagon: 39A/38 | John H Robinson, Blanche Eagon, Est of George F Eagon, decd, Mildred M Lartigue, Carl L Eagon, Elva Robinson, Est of John H Robinson, decd, & Mary Ellen Davis to Elva Robinson & Mary Ellen Davis: 43A/440 | Elva Robinson & Mary Ellen Davis to Andrew L Henry, Charles E Reed & Harry R Cronin: 44A/92 | Katherine A & Harry R Cronin Jr to Charles E & Kathryn C Reed: 51A/241 | Kathryn C Reed to Carl Perkins: 55A/54 | Carl & Dorothy Louise Perkins to Perkins Oil and Gas Inc: 84A/9 | Perkins Oil & Gas Inc to TH Exploration LLC: 251A/463 |
| | 12-3-28 | AA | ANTIOCH CHRISTIAN CHURCH | TH EXPLORATION LLC | 1/8+ | 258A | 208 | N/A | N/A | N/A | N/A | N/A | N/A | N/A | N/A | N/A | N/A |
| 10*31435 | | ВВ | HENRY AND NANCY GARNER | J A PHILLIPS | 1/8+ | 55 | 394 | J A Phillips to South Penn Oil Company: 56/284 | South Penn Oil Company to South Penn Natural Gas Company: 33A/455 | South Penn Natural Gas Company to Dallis Snyder & Sam Beren dba Snyder & Beren: 39A/33 | Dallis Snyder & Muriel C Snyder, Sam Beren & Sarah Beren, dba Snyder and Beren to John H Robinson & George F Eagon: 39A/38 | John H Robinson, Blanche Eagon, Est of George F Eagon, decd, Mildred M Lartigue, Carl L Eagon, Elva Robinson, Est of John H Robinson, decd, & Mary Ellen Davis to Elva Robinson & Mary Ellen Davis: 43A/440 | Elva Robinson & Mary Ellen Davis to Andrew L Henry, Charles E Reed & Harry R Cronin: 44A/92 | Katherine A & Harry R Cronin Jr to Charles E & Kathryn C Reed: 51A/241 | Kathryn C Reed to Carl Perkins: 55A/54 | Carl & Dorothy Louise | Perkins Oil & Gas Inc to TH Exploration LLC: 251A/463 |
| **FORCE | 12-3-21.1 | DD | RACHEL AND JACOB COFFIELD | J A PHILLIPS | 1/8+ | 55 | 329 | J A Phillips to South Penn Oil Company: 56/284 | South Penn Oil Company to Tri State Gas Company: 73/348 & 73/353 | The Manufacturers Light & Heat Company: 9A/141 | 263/164 | Name Change - Columbia Gas Transmission Corporation changed its name to Columbia Gas Transmission LLC - 1/30/2009 | **FORCE POOL** | | | | |
| 10*21681 | 12-3-21.1 | | DOROTHY J HAAS | TH EXPLORATION LLC | 1/8+ | 214A | | N/A | N/A | N/A | N/A | N/A | N/A | N/A | N/A | N/A | N/A |
| 10*22229 | 12-3-21.1 | | MURIEL A MILLER | TH EXPLORATION LLC | 1/8+ | | 150 | N/A | N/A | N/A | N/A | N/A | N/A | N/A | N/A | N/A | N/A |
| 10*22230 | 12-3-21.1 | DD | JOHN P SNYDER | TH EXPLORATION LLC | 1/8+ | | | N/A | N/A | N/A | N/A | N/A | N/A | N/A | N/A | N/A | N/A |
| 10*23007 | 12-3-21.1 | DD | JOHN M PARSONS & ANTOINETTE L COSTANTINO | TH EXPLORATION LLC | 1/8+ | | | N/A | N/A | N/A | N/A | N/A | N/A | N/A | N/A | N/A | N/A |
| 10*23512 | 12-3-21.1 | DD | VIVIAN A PARSONS | TH EXPLORATION LLC | 1/8+ | | | N/A | N/A | N/A | N/A | N/A | N/A | N/A | N/A | N/A | N/A |
| 10*23697 | 12-3-21.1 | | RICHARD ALLEN FONNER AND LINDA M FONNER | TH EXPLORATION LLC | 1/8+ | 212A | | N/A | N/A | N/A | N/A | N/A | N/A | N/A | N/A | N/A | N/A |
| 10*23719 | 12-3-21.1 | | BRENDA S FONNER | TH EXPLORATION LLC | 1/8+ | 213A | | N/A_ | N/A | N/A | N/A | N/A | N/A | N/A | N/A | N/A | N/A |
| 10*23797 | 12-3-21.1 | | FREDERICK R FONNER AND PENELOPE G FONNER | TH EXPLORATION LLC | 1/8+ | 213A | | N/A | N/A | N/A | N/A | N/A | N/A | N/A | N/A | N/A | N/A |
| 10*23824 | 12-3-21.1 | DD | JAMES H PARSONS JR | TH EXPLORATION LLC | 1/8+ | | | N/A | N/A | N/A | N/A | N/A | N/A | N/A | N/A | N/A | N/A |
| 10*24004 | 12-3-21.1 | | JOHN E FONNER AND MICHELE D FONNER | TH EXPLORATION LLC | 1/8+ | 215A | | N/A | N/A | N/A | N/A | N/A | N/A | N/A | N/A | N/A | N/A |
| 10*24148 | 12-3-21.1 | | ROY C PARSONS | TH EXPLORATION LLC | 1/8+ | 212A | | N/A | N/A | N/A | N/A | N/A | N/A | N/A | N/A | N/A | N/A |
| 10*24175 | 12-3-21.1 | | THOMAS L FONNER | TH EXPLORATION LLC | 1/8+ | 214A | | N/A | N/A | N/A | N/A | N/A | N/A | N/A | N/A | N/A | N/A |
| 10*24602 | 12-3-21.1 | DD | HERBERT L MILLER AND BRENDA S MILLER | TH EXPLORATION LLC | 1/8+ | 215A | 402 | N/A | N/A | N/A | N/A | N/A | N/A | N/A | N/A | N/A | N/A |
| | | | | | | | | | | | | | | | | | |

| 10*25009 | 12-3-21.1 | DD | FRANCES E ALLOWAY | TH EXPLORATION LLC | 1/8+ | 220A | 887 | N/A | N/A | N/A | N/A | N/A | l N/A | N/A | N/A | N/A | N/A |
|----------|-----------|----|--|------------------------|------|------|-----|---|---|---|---|---|--|--|---|--|---|
| | 12-3-21.1 | DD | CHRISTOPHER TILLMAN AND KELLY L TILLMAN | TH EXPLORATION LLC | | 225A | 771 | N/A | N/A | N/A | N/A | N/A | N/A | N/A | N/A | N/A | N/A |
| 10*26986 | 12-3-21.1 | DD | ROBERT FRANKLIN II FONNER AND KARYN FONNER | TH EXPLORATION LLC | 1/8+ | 226A | 407 | N/A | N/A | N/A | N/A | N/A | N/A | N/A | N/A | N/A | N/A |
| | 12-3-21.1 | DD | JOHN IHNATOLYA AND CHARLOTTE IHNATOLYA | TH EXPLORATION LLC | 1/8+ | | 590 | N/A | N/A | N/A | N/A | N/A | N/A | N/A | N/A | N/A | N/A |
| 10*27548 | 12-3-21.1 | DD | BECKY LANE LLC | TH EXPLORATION LLC | 1/8+ | 232A | 716 | N/A | N/A | N/A | N/A | N/A | N/A | N/A | N/A | N/A | N/A |
| 10*27549 | 12-3-21.1 | DD | BETTY JANE RICHARDSON FONNER | TH EXPLORATION LLC | 1/8+ | | 720 | N/A | N/A | N/A | N/A | N/A | N/A | N/A | N/A | N/A | N/A |
| 10*27963 | 12-3-21.1 | DD | STONE HILL MINERALS HOLDINGS LLC | TH EXPLORATION LLC | | 232A | 339 | N/A | N/A | N/A | N/A | N/A | N/A | N/A | N/A | N/A | N/A |
| 10*28038 | 12-3-21.1 | DD | CHRISTINE C CONNOR AND WILLIAM KYLE CONNOR | TH EXPLORATION LLC | 1/8+ | 234A | 623 | N/A | N/A | N/A | N/A | N/A | N/A | N/A | N/A | N/A | N/A |
| 10*31440 | 12-3-21.1 | DD | RACHEL AND JACOB COFFIELD | n/a | 1/8+ | 55 | 329 | J A Phillips to South Penn Oil Company: 56/284 | South Penn Oil Company to South Penn Natural Gas Company: 33A/455 | South Penn Natural Gas Company to Dallis Snyder & Sam Beren dba Snyder & Beren: 39A/33 | Dallis Snyder & Muriel C Snyder, Sam Beren & Sarah Beren, dba Snyder and Beren to John H Robinson & George F Eagon: 39A/38 | John H Robinson, Blanche Eagon, Est of George F Eagon, decd, Mildred M Lartigue, Carl L Eagon, Elva Robinson, Est of John H Robinson, decd, & Mary Ellen Davis to Elva Robinson & Mary Ellen Davis: 43A/440 | Elva Robinson & Mary Ellen Davis to Andrew L Henry, Charles E Reed & Harry R Cronin: 44A/92 | Katherine A & Harry R Cronin Jr to Charles E & Kathryn C Reed: 51A/241 | Kathryn C Reed to Carl Perkins: 55A/54 | Carl & Dorothy Louise Perkins to Perkins Oil and Gas Inc: 84A/9 | Perkins Oil & Gas Inc to TH Exploration LLC: 251A/463 |
| | | | 2011 WILLIAM F ROWLAND & CONNIE J ROWLAND IRREV TR | | | | | | | | | | | | | | |
| 10*24775 | 12-2-19 | FF | DTD OCT 28, 2011 | TH EXPLORATION LLC | 1/8+ | 220A | 289 | N/A J A Phillips to South Penn | N/A South Penn Oil Company to South Penn Natural Gas | & Sam Beren dba Snyder | N/A Dallis Snyder & Muriel C Snyder, Sam Beren & Sarah Beren, dba Snyder and Beren to John H Robinson & George F | N/A John H Robinson, Blanche Eagon, Est of George F Eagon, decd, Mildred M Lartigue, Carl L Eagon, Elva Robinson, Est of John H Robinson, decd, & Mary Ellen Davis to Elva Robinson & Mary Ellen | Elva Robinson & Mary Ellen Davis to Andrew L Henry, Charles E Reed & Harry R | N/A Katherine A & Harry R Cronin Jr to Charles E & | N/A Kathryn C Reed to Carl | | N/A Perkins Oil & Gas Inc to TH |
| 10*31435 | 12-2-19 | FF | HENRY AND NANCY GARNER | J A PHILLIPS | 1/8+ | 55 | 394 | Oil Company: 56/284 | Company: 33A/455 | & Beren: 39A/33 | Eagon: 39A/38 | Davis: 43A/440 | Cronin: 44A/92 | Kathryn C Reed: 51A/241 | Perkins: 55A/54 | Gas Inc: 84A/9 | Exploration LLC: 251A/463 |
| 10*39464 | 12-2-19 | FF | ROBERT AND SARAH J COFFIELD | J A PHILLIPS | 1/8+ | 55 | 216 | J A Phillips to South Penn Oil Company: 55/235 | South Penn Oil Company to Hope Natural Gas Company: 9A/227 | Hope Natural Gas Company to Consolidated Gas Supply Corp: 233/387 | Consolidated Gas Supply Corp to Consolidated Gas Transmission Corp: 66A/69 | Consolidated Gas Transmission Corp to CNG Development Company: 67A/452 | Merger - CNG Development Company merged with and into CNG Producing Company Eff. 1/1/1991 | Name Change - CNG Producing Company changed name into Dominion Exploration & Producing Inc 5/10/2000 | Merger - Dominion Exploration & Production Inc merger with and into Consol Gas Company: CB 13/108 | Merger - Consol Gas Company merged with and into CNX Gas Company LLC: MB 96/307 | CNX Gas Company LLC to TH Exploration LLC: 270A/479 |
| 10*39465 | 12-2-19 | FF | ROBERT AND SARAH J COFFIELD | J A PHILLIPS | 1/8+ | 55 | 212 | J A Phillips to South Penn Oil Company: 55/235 | South Penn Oil Company to Hope Natural Gas Company: 9A/227 | Hope Natural Gas Company to Consolidated Gas Supply Corp: 233/387 | Consolidated Gas Supply Corp to Consolidated Gas Transmission Corp: 66A/69 | Consolidated Gas Transmission Corp to CNG Development Company: 67A/452 | Merger - CNG Development Company merged with and into CNG Producing Company Eff. 1/1/1991 | Name Change - CNG Producing Company changed name into Dominion Exploration & Producing Inc 5/10/2000 | Merger - Dominion Exploration & Production Inc merger with and into Consol Gas Company: CB 13/108 | Merger - Consol Gas Company merged with and into CNX Gas Company LLC: MB 96/307 | CNX Gas Company LLC to TH Exploration LLC: 270A/479 |
| 10*39463 | 12-3-3 | П | J P COOPER ET AL | SOUTH PENN OIL COMPANY | 1/8+ | 56 | 245 | N/A | South Penn Oil Company to Hope Natural Gas Company: 9A/227 | Hope Natural Gas Company to Consolidated Gas Supply Corp: 233/387 | Consolidated Gas Supply Corp to Consolidated Gas Transmission Corp: 66A/69 | Consolidated Gas Transmission Corp to CNG Development Company: 67A/452 | Merger - CNG Development Company merged with and into CNG Producing Company Eff. 1/1/1991 | Name Change - CNG Producing Company changed name into Dominion Exploration & Producing Inc 5/10/2000 | Merger - Dominion Exploration & Production Inc merger with and into Consol Gas Company: CB 13/108 | Merger - Consol Gas Company merged with and into CNX Gas Company LLC: M8 96/307 | CNX Gas Company LLC to TH Exploration LLC: 270A/479 |
| 10*39463 | 12-3-4.2 | ш | J P COOPER ET AL | SOUTH PENN OIL COMPANY | 1/8+ | 56 | 245 | N/A | South Penn Oil Company to Hope Natural Gas Company: 9A/227 | Hope Natural Gas Company to Consolidated Gas Supply Corp: 233/387 | Consolidated Gas Supply Corp to Consolidated Gas Transmission Corp: 66A/69 | Consolidated Gas Transmission Corp to CNG Development Company: 67A/452 | Merger - CNG Development Company merged with and into CNG Producing Company Eff. 1/1/1991 | Name Change - CNG Producing Company changed name into Dominion Exploration & Producing Inc 5/10/2000 | Merger - Dominion Exploration & Production Inc merger with and into Consol Gas Company: CB 13/108 | | CNX Gas Company LLC to TH Exploration LLC: 270A/479 |
| 10*39463 | 12-3-4.7 | KK | J P COOPER ET AL | SOUTH PENN OIL COMPANY | 1/8+ | 56 | 245 | N/A | South Penn Oil Company to Hope Natural Gas Company: 9A/227 | Hope Natural Gas Company to Consolidated Gas Supply Corp: 233/387 | Consolidated Gas Supply Corp to Consolidated Gas Transmission Corp: 66A/69 | Consolidated Gas Transmission Corp to CNG Development Company: 67A/452 | Merger - CNG Development Company merged with and into CNG Producing Company Eff. 1/1/1991 | Name Change - CNG Producing Company changed name into Dominion Exploration & Producing Inc 5/10/2000 | Merger - Dominion Exploration & Production Inc merger with and into Consol Gas Company: CB 13/108 | Merger - Consol Gas Company merged with and into CNX Gas Company LLC: MB 96/307 | CNX Gas Company LLC to TH Exploration LLC: 270A/479 |
| 10*39463 | 12-3-4.8 | ц | J P COOPER ET AL | SOUTH PENN OIL COMPANY | 1/8+ | 56 | 245 | N/A | South Penn Oil Company to Hope Natural Gas Company: 9A/227 | Hope Natural Gas Company to Consolidated Gas Supply Corp: 233/387 | Consolidated Gas Supply Corp to Consolidated Gas Transmission Corp: 66A/69 | Consolidated Gas Transmission Corp to CNG Development Company: 67A/452 | Merger - CNG Development Company merged with and into CNG Producing Company Eff. 1/1/1991 | Name Change - CNG Producing Company changed name into Dominion Exploration & Producing Inc 5/10/2000 | Merger - Dominion Exploration & Production Inc merger with and into Consol Gas Company: CB 13/108 | Merger - Consol Gas Company merged with and into CNX Gas Company LLC: MB 96/307 | CNX Gas Company LLC to TH Exploration LLC: 270A/479 |

| 10*39463 | 12-3-2 | NN | J P COOPER ET AL | SOUTH PENN OIL COMPANY | 1/8+ | 56 | 245 | N/A | | Consolidated Gas Supply Corp to Consolidated Gas Transmission Corp: 66A/69 | | changed name into | Consol Gas Company: CB | Company merged with and | CNX Gas Company LLC to TH Exploration LLC: 270A/479 |
|----------|----------|----|------------------|------------------------|------|----|-----|-----|---|---|-----------|-------------------|------------------------|-------------------------|---|
| 10*39463 | 12-3-4.6 | | | SOUTH PENN OIL COMPANY | 1/8+ | 56 | 245 | N/A | South Penn Oil Company to Hope Natural Gas | Transmission Corp: | ' ' ' ' ' | | Consol Gas Company: CB | Company merged with and | CNX Gas Company LLC to TH Exploration LLC: 270A/479 |



Stansberry, Wade A <wade.a.stansberry@wv.gov>

Deep Modification Horizontal H6A Well Work Permit API: (47-103-03504 & 47-103-03505)

1 message

Stansberry, Wade A <wade.a.stansberry@wv.gov>

Thu, Oct 20, 2022 at 3:11 PM

To: Amy Morris <amorris@tug-hillop.com>, Scott Lemley <slemley@wvassessor.com>, "Greynolds, Kenneth L" <kenneth.l.greynolds@wv.gov>

I have attached a copy of the newly issued well permit numbers:

47-103-03504 - ELMER N-16HU 47-103-03505 - ELMER N-17HU

These will serve as your copy.

Thank you,

Wade A. Stansberry

Environmental Resource Specialist 3

West Virginia Department of Environmental Protection

Office of Oil & Gas

601 57th St. SE

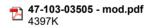
Charleston, WV 25304

(304) 926-0499 ext. 41115

(304) 926-0452 fax

Wade.A.Stansberry@wv.gov

2 attachments



47-103-03504 - mod.pdf 3976K