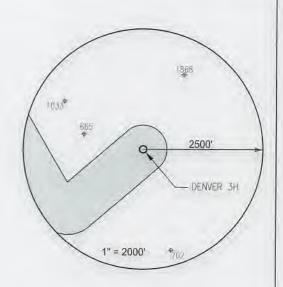


EQT	Denve Denv Production	/er	pany					
Tract ID.	Tax Map No.	Parcel No.	County	District	Surface Tract Owne	Tract Owner		
1	16	38.0	Wetzel	Center	John Edward LaVelle		117.39	
2	15	41.0	Wetzel	Center	Margo Coman		39.00	
3	15	49.0	Wetzel	Center	Margo Coman		0.42	
4	15	40.0	Wetzel	Center	Donald D. & Desiree J. Shreve		31.25	
5	15	39.0	Wetzel	Center	Brian K. Titus		5.50	
6	15	39.4	Wetzel	Center	Randy C. & Windy A. Huggins		48.77	
7	15	25.5	Wetzel	Center	Kevin Pyles		5.28	
8	15	25.2	Wetzel	Center	Kevin Pyles		24.37	
9	15	35.0	Wetzel	Center	George E,Richard E Firmstone & Emerson Zelmore		5.30	
10	15	24.0	Wetzel	Center	Robert Blake & Marcella		36.50	
11	15	4.4	Wetzel	Center	Thomas E. Sole & Eugene C. Sole		13.79	
12	15	6.0	Wetzel	Center	Billy L. White		53.39	
13	15	4.2	Wetzel	Center	Fona L. Sapp		14.50	
14	15	4.3	Wetzel	Center	Barry L. & Rita A. Clark		1.30	
15	15	4.6	Wetzel	Center	Barry L. & Rita A. Clark		5.19	
16	11.	36,0	Wetzel	Center	Arnold Elmus Hartley		67.50	
17	11.	32.0	Wetzel	Center	Edith Miller EST		20.00	
18	11	20.0	Wetzel	Center	Green Dot Farm Inc		108.00	
19	11	16.0	Wetzel	Center	Green Dot Farm Inc		158.00	
20	11	2.0	Wetzel	Center	EQT Production Company		82.00	
Lease			Owner		Acre			
124506			Bounty Minerals LLC stal			128		
122168			Regiolop Royallies 110			40		
106860			Sione ⊢ II Minerals Holdings LLC			1 694 69		
112366				Ridgetop Royaltes LLC et al		59.66		
119074				Bounty Minerals LLC et al			71	
129496 107690			Thoras Suncy et a Beulah Calons Ballard et al				40	
10556				"homas E Sote et al		-	13 /98	
168113			_	Whan F Wood etal			53	
105048			Sto	Slone H I Minerals Holdings CLC let a			73C	
125400 166875 140111				*imothy J Ashcraft et a* Shiben Estates Inc		398	98	
						20		
				TH Exploration II LLC et al.			233	



DENVER 3H Top Hole coordinates are

NAD 27 N: 415,401,908 E: 1,701,471,735

NAD 27 Lat: 39,635683 Long: -80,560000

NAD 83 UTM N: 4,387,424,611 E: 537,773,513

DENVER 3H Landing Point coordinates are NAD 27 N: 414,543,909 E: 1,699,414,398 NAD 27 Lat: 39,633261 Long: -80,567269 NAD 83 UTM N: 4,387,152,727 E: 537,151,065

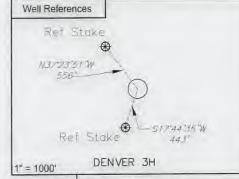
DENVER 3H Bottom Hole coordinates are

NAD 27 N: 426,738.534 E: 1,692,331.917 NAD 27 Lat: 39.666505 Long: -80.592940 NAD 83 UTM N: 4,390,831,870 E: 534,931,383

West Virginia Coordinates system of 1927 (North Zone) based upon Differential GPS Measurements Plat orientation, Corner and well ties are based upon the grid north meridian

Well location references are based upon the grid north

UTM coordinates are NAD83, Zone 17, Meters.

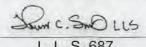



DENVER PAD

DENVER 1H DENVER 3H
DENVER 5H
DENVER 7H 47-103-03365
DENVER 9H



I, the undersigned, hereby certify that this plat is correct to the best of my knowledge and belief and shows all the information required by law and the regulations issued and prescribed by the Department of Environmental Protection.





	L. L. O. 001	SEAL			
FILE NO:	OF WEST L	DATE:	JUNE 28	20 22	
SCALE: 1" = 1000'	STATE OF WEST VIRGINIA	API WELL NO		0 16	
MINIMUM DEGREE OF ACCURACY: 1:2500	DEPARTMENT OF ENVIRONMENTAL PROTECTION OIL AND GAS DIVISION				
PROVEN SOURCE OF ELEVATION: NGS CORS Station	ENTANI SEMPER LIBER	STATI	- 103 E COUNTY		
WELL TYPE: ☐ OIL ☐ GAS (IF GAS) PRODUCTION	☐ LIQUID INJECTION ☐ WASTE DISPOSAL ☐ STORAGE ☐ DEEP ☒ SHALLOW				
LOCATION ELEVATION: 1,352'	WATERSHED: LOWER WEST VIRGINIA FORK FISH CREEK QUADRA	ANGLE:	LITTLE	ETON	
DISTRICT: Center	COUNTY: Wetzel				
SURFACE OWNER: Audrey L. Lav	relle		ACREAGE: 1	17.39 ±	

ROYALTY OWNER: **Bounty Minerals LLC** LEASE NO: 124506 ACREAGE: 128 ± PROPOSED WORK: ☑ DRILL ☐ CONVERT ☐ DRILL DEEPER ☑ FRACTURE OR STIMULATE ☐ PLUG OFF OLD FORMATION

☐ OTHER PHYSICAL CHANGE IN WELL (SPECIFY)

☐ PERFORATE NEW FORMATION ESTIMATED DEPTH: 7,478' □ PLUG AND ABANDON ☐ CLEAN OUT AND REPLUG TARGET FORMATION: Marcellus

Joseph C Mallow WELL OPERATOR: **EQT Production Company** DESIGNATED AGENT: 115 Professional Place PO Box 280 ADDRESS: 400 Woodcliff Drive ADDRESS:

> Canonsburg, PA 15317 Bridgeport, WV 26330