

west virginia department of environmental protection

Office of Oil and Gas 601 57th Street, S.E. Charleston, WV 25304 (304) 926-0450 fax: (304) 926-0452

Harold D. Ward, Cabinet Secretary www.dep.wv.gov

Monday, August 1, 2022 WELL WORK PERMIT Horizontal 6A / New Drill

EQT PRODUCTION COMPANY 625 LIBERTY AVE., SUITE 1700 PITTSBURGH, PA 15222

Re: Permit approval for DENVER 5H 47-103-03515-00-00

This well work permit is evidence of permission granted to perform the specified well work at the location described on the attached pages and located on the attached plat, subject to the provisions of Chapter 22 of the West Virginia Code of 1931, as amended, and all rules and regulations promulgated thereunder, and to any additional specific conditions and provisions outlined in the pages attached hereto. Notification shall be given by the operator to the Oil and Gas Inspector at least 24 hours prior to the construction of roads, locations, and/or pits for any permitted work. In addition, the well operator shall notify the same inspector 24 hours before any actual well work is commenced and prior to running and cementing casing. Spills or emergency discharges must be promptly reported by the operator to 1-800-642-3074 and to the Oil and Gas Inspector.

Please be advised that form WR-35, Well Operators Report of Well Work is to be submitted to this office within 90 days of completion of permitted well work, as should form WR-34 Discharge Monitoring Report within 30 days of discharge of pits, if applicable. Failure to abide by all statutory and regulatory provisions governing all duties and operations hereunder may result in suspension or revocation of this permit and, in addition, may result in civil and/or criminal penalties being imposed upon the operators.

Per 35 CSR 4-5.2.g this permit will expire in two (2) years from the issue date unless permitted well work is commenced. If there are any questions, please feel free to contact me at (304) 926-0450.

James A. Martin Chief

Operator's Well Number: DENVER 5H Farm Name: AUDREY L LAVELLE U.S. WELL NUMBER: 47-103-03515-00-00 Horizontal 6A New Drill Date Issued: 8/1/2022

Promoting a healthy environment.

PERMIT CONDITIONS

West Virginia Code § 22-6A-8(d) allows the Office of Oil and Gas to place specific conditions upon this permit. Permit conditions have the same effect as law. Failure to adhere to the specified permit conditions may result in enforcement action.

CONDITIONS

- This proposed activity may require permit coverage from the United States Army Corps of Engineers (USACE). Through this permit, you are hereby being advised to consult with USACE regarding this proposed activity.
- 2. If the operator encounters an unanticipated void, or an anticipated void at an unanticipated depth, the operator shall notify the inspector within 24 hours. Modifications to the casing program may be necessary to comply with W. Va. Code § 22-6A-5a (12), which requires drilling to a minimum depth of thirty feet below the bottom of the void, and installing a minimum of twenty (20) feet of casing. Under no circumstance should the operator drill more than one hundred (100) feet below the bottom of the void or install less than twenty (20) feet of casing below the bottom of the void.
- 3. When compacting fills, each lift before compaction shall not be more than 12 inches in height, and the moisture content of the fill material shall be within limits as determined by the Standard Proctor Density test of the actual soils used in specific engineered fill, ASTM D698, Standard Test Method for Laboratory Compaction Characteristics of Soil Using Standard Effort, to achieve 95 % compaction of the optimum density. Each lift shall be tested for compaction, with a minimum of two tests per lift per acre of fill. All test results shall be maintained on site and available for review.
- 4. Operator shall install signage per § 22-6A-8g (6) (B) at all source water locations included in their approved water management plan within 24 hours of water management plan activation.
- 5. Oil and gas water supply wells will be registered with the Office of Oil and Gas and all such wells will be constructed and plugged in accordance with the standards of the Bureau for Public Health set forth in its Legislative rule entitled *Water Well Regulations*, 64 C.S.R. 19. Operator is to contact the Bureau of Public Health regarding permit requirements. In lieu of plugging, the operator may transfer the well to the surface owner upon agreement of the parties. All drinking water wells within fifteen hundred feet of the water supply well shall be flow tested by the operator upon request of the drinking well owner prior to operating the water
- 6. Pursuant to the requirements pertaining to the sampling of domestic water supply wells/springs the operator shall, no later than thirty (30) days after receipt of analytical data provide a written copy to the Chief and any of the users who may have requested such analyses.
- 7. 24 hours prior to the initiation of the completion process the operator shall notify the Chief or his designee.
- 8. During the completion process the operator shall monitor annular pressures and report any anomaly noticed to the chief or his designee immediately.
- 9. If any explosion or other accident causing loss of life or serious personal injury occurs in or about a well or well work on a well, the well operator or its contractor shall give notice, stating the particulars of the explosion or accident, to the oil and gas inspector and the Chief, within 24 hours of said accident.
- 10. During the casing and cementing process, in the event cement does not return to the surface, the oil and gas inspector shall be notified within 24 hours.

API Number:

è

PERMIT CONDITIONS

11. The operator shall provide to the Office of Oil and Gas the dates of each of the following within 30 days of their occurrence: completion of construction of the well pad, commencement of drilling, cessation of drilling, completion of any other permitted well work, and completion of the well. Such notice shall be provided by sending an email to DEPOOGNotify@wv.gov.

••

.

WW-6B (04/15)

STATE OF WEST VIRGINIA DEPARTMENT OF ENVIRONMENTAL PROTECTION, OFFICE OF OIL AND GAS WELL WORK PERMIT APPLICATION

1) Well Operator: EQT Produc	tion Company	306686	Wetzel 🛹	Center Littleton
		Operator ID	County	District Quadrangle
2) Operator's Well Number: 5H		Well I	Pad Name: Denv	rer
3) Farm Name/Surface Owner: <u>/</u>	Audrey L Lavell	e 🗡 Public R	oad Access: CR	7/11
4) Elevation, current ground:	1,352' 🦯 El	levation, propose	ed post-construct	ion: 1,352'
5) Well Type (a) Gas X Other	Oil	U1	nderground Stora	ge
(b)If Gas Shal	llow X	Deep		
	izontal X			
6) Existing Pad: Yes or No Yes			<u> -</u>	
7) Proposed Target Formation(s). Marcellus, 7,478', 50', 2,620 psi		ipated Thicknes	s and Expected P	ressure(s):
8) Proposed Total Vertical Depth	n: 7,478'			
9) Formation at Total Vertical De		5 1		
10) Proposed Total Measured De	epth: 18,540'	*		
11) Proposed Horizontal Leg Ler	ngth: 10,522'	1		
12) Approximate Fresh Water Sta	rata Depths:	17', 236'		
13) Method to Determine Fresh V	Water Depths:	Offset Wells - 4	7-103-01750 &	47-103-02399
14) Approximate Saltwater Dept		'5'		
15) Approximate Coal Seam Dep	oths: 780'-783',	1,020'-1,023',	1,123'-1,128'	
16) Approximate Depth to Possib			0.0.0	
17) Does Proposed well location directly overlying or adjacent to a		ms Yes	No	, <u>X</u>
(a) If Yes, provide Mine Info:	Name: See a	attached list		RECEIVED Office of Oil and Gas
**	Depth:			JUL 0 1 2022
	Seam:			
	Owner:			Environmental Protection

APINO. 4 110-303515

OPERATOR WELL NO. 5H

Well Pad Name: Denver

18)

WW-6B

(04/15)

CASING AND TUBING PROGRAM

TYPE	Size (in)	<u>New</u> <u>or</u> Used	Grade	Weight per ft. (lb/ft)	FOOTAGE: For Drilling (ft)	INTERVALS: Left in Well (ft)	<u>CEMENT:</u> <u>Fill-up</u> (Cu. Ft.)/CTS
Conductor	26	New	A252 GR 3 Bare	85.6	40	40 -	49 ft^3 / CTS
Fresh Water	13 3/8	New	J-55	54.5	1178	1178 🖌	1085 ft^3 / CTS
Coal		1					1.2.2.
Intermediate	9 5/8	New	J-55	36	2605	2605 🧹	1010 ft^3 / CTS
Production	6	New	P-110	24	18540	18540 🗸	500' above intermediate casing
Tubing							17-21-21
Liners							

Capitally signed by Kenneth Greynolds Several Severation (C) = Kenneth Greynolds enal = Kenneth C Greynoldsgwy gov (C) = AD 0 = WVDEP (U) = (G) and Gas Date 2022 05 27 10 29 50 -9400

ТҮРЕ	Size (in)Wellbore Diameter (in)Wall Thickness (in)Burst Pressur (psi)		Burst Pressure (psi)	<u>Anticipated</u> <u>Max. Internal</u> <u>Pressure (psi)</u>	<u>Cement</u> <u>Type</u>	<u>Cement</u> <u>Yield</u> (cu. ft./k)	
Conductor	26	30	0.312	1000	18	Class A	1.18
Fresh Water	13 3/8	17 1/2	0.380	2730	2184	Class A / Type 1	1.13 - 1.19
Coal							
Intermediate	9 5/8	12 3/8	0.352	3520	2816	Class A / Type 1	1.13 - 1.19
Production	6	8 1/2	0.400	14580	11664	Class A/H	1.04 - 2.10
Tubing		· · · · · · · · · · · · · · · · · · ·					
Liners						12000	

RECEIVED Office of Oil and Gas

JUL 01 2022

WV Department of

PACKERS

Kind:	
Sizes:	
Depths Set:	

Well Pad Name: Denver

19) Describe proposed well work, including the drilling and plugging back of any pilot hole:

Drill and complete a new horizontal well in the Marcellus Formation. Drill the vertical, kick off and drill curve. Drill the lateral in the Marcellus. Cement casing.

20) Describe fracturing/stimulating methods in detail, including anticipated max pressure and max rate:

Hydraulic fracturing is completed in accordance with state regulations using water recycled from previously fractured wells and obtained from freshwater sources. This water is mixed with sand and a small percentage (less than 0.1%) of chemicals (including 15% Hydrochloric acid, friction reducer, biocide, and scale inhibitor), referred to in the industry as a "slickwater" completion. Maximum anticipated internal casing pressure is expected to be approximately 10,000 psi, maximum anticipated treating rates are expected to average approximately 100 bpm. Stage lengths vary from 150 to 300 feet. Average approximately 350,000 gallons of water per stage. Sand sizes vary from 100 mesh to 20/40 mesh. Average approximately 200,000-600,000 pounds of proppant per stage.

21)	Total Area to be disturbe	d including roads.	stockpile area.	pits. etc	(acres):	N/A - Site Built
21)	Total med to be distance	a, moraamg roaas	, Droon-p o,	F ,	(

22) Area to be disturbed for well pad only, less access road (acres): N/A - Site Built

23) Describe centralizer placement for each casing string:

• Surface: Bow spring centralizers – One centralizer at the shoe and one spaced every 500'.

- Intermediate: Bow spring centralizers- One centralizer at the shoe and one spaced every 500'.
- Production: One solid body centralizer spaced every joint from production casing shoe to KOP.
 RECEIVED

Office of Oil and Gas

JUL 01 2022

24) Describe all cement additives associated with each cement type:

WV Department of Environmental Protection

Conductor: Class A no additives Surface: Calcium Chloride. Used to speed the setting of cement slurries Intermediate: Calcium Chloride. Used to speed the setting of cement slurries. Production: Calcium Carbonate, Fluid Loss, Extender, Dispersent, Viscosifier, Defoamer, POZ, Bonding Agent, Retarder, Anti-Settling/Suspension Agent

25) Proposed borehole conditioning procedures:

Surface: Circulate hole clean while rotating & reciprocating the drill string until cuttings diminish at surface.

Intermediate: Circulate hole clean while rotating & reciprocating the drill string until cuttings diminish at surface.

Production: Perform a cleanup cycle by pumping 3-8 bottoms up or until the shakers are clean. Check volume of cuttings coming across the shakers every 15 minutes.



west virginia department of environmental protection

Office of Oil and Gas 601 57th Street, SE Charleston, WV 25304 (304) 926-0450 (304) 926-0452 fax Earl Ray Tomblin, Governor Randy C. Huffman, Cabinet Secretary dep.wv.gov

March 18, 2014

Nabors Completion & Production Services Company 1380 Route 286 Hwy E #121 Indiana PA 15701

Re: Cement Variance Request

Dear Sir or Madam,

This agency is approving a variance request for the cement blend listed below to be used on surface and coal protection strings for the drilling of oil and gas wells in the state of West Virginia. The variance cannot be used without requesting its use on a permit application and approval by this agency:

Type 1 (2% Calcium Chloride-Accelerator, 0.25% Super Flake-Lost Circulation, 5.2% Water, 94% Type "1" Cement)

If you have any questions regarding this matter feel free to contact me at 304-926-0499, ext. 1653.

Sincerely 1 114

James Peterson Environmental Resources Specialist / Permitting RECEIVED Office of Oil and Gas

JUL 01 1022

WV Department of Environmental Protection

1

Promoting a healthy environment.



west virginia department of environmental protection

Office of Oil and Gas 601 57th Street, SE Charleston, WV 25304 (304) 926-0450 (304) 926-0452 fax Earl Ray Tomblin, Governor Randy C. Huffman, Cabinet Secretary dep.wv.gov

BEFORE THE OFFICE OF OIL AND GAS DEPARTMENT OF ENVIRONMENTAL PROTECTION STATE OF WEST VIRGINIA

1

)

)

)

١

IN THE MATTER OF A VARIANCE FROM REGULATION 35 CSR § 4-11.4/11.5/14.1 AND 35 CSR § 8-9.2.h. 4/5/6/8 OF THE THE OPERATIONAL REGULATIONS OF CEMENTING OIL AND GAS WELLS ORDER NO. 2014 - 17

REPORT OF THE OFFICE

Nabors Completion & Production Services Co. requests approval of a different cement blend for use in cementing surface and coal protection casing of oil and gas wells.

FINDINGS OF FACT

1.) Nabors Completion & Production Services Co. proposes the following cement blend:

- 2% Calcium Chloride (Accelerator)
- 0.25 % Super Flake (Lost Circulation)
- 94% Type "1" Cement
- 5.20 % Water

Laboratory testing results indicate that the blend listed in Fact No.1 will achieve a 500
psi compressive strength within 6 hours and a 2,435 psi compressive strength within 24
hours.

RECEIVED Office of Oil and Gas

JUL 01 2022

WV Department of Environmental Protection

Promoting a healthy environment.

CONCLUSIONS OF LAW

Pursuant to Articles 6 and 6A, Chapter 22 of the Code of West Virginia, the Office of Oil and Gas has jurisdiction over the subject matter embraced in said notice, and the persons interested therein, and jurisdiction to promulgate the hereinafter prescribed Order.

Pursuant to 35 CSR § 4-11.5 and 35 CSR § 8-9.2.h.8 the Chief of the Office of Oil and Gas may approve different cement blends upon the well operator providing satisfactory proof that different cement types are adequate.

ORDER

It is ordered that Nabors Completion & Production Services Co. may use the cement blend listed in Findings of Fact No.1 for the cementing of surface and coal protection casing of oil and gas wells in the State as may be requested by oil and gas operators. The waiting time on the cement blend shall be 8 hours. The cement blend shall be mixed in strict accordance with the specifications for each blend and weight measurements made on-site to assure the cement slurries meet the minimum weight specifications. A sample shall be collected and, if after 8 hours the cement is not set up, additional time will be required. Nabors Completion & Production Services Co. shall keep a record of cement blend jobs in which the cement blend approved under this order is to be used and made available to the Office of Oil and Gas upon request.

Dated this, the 18th day of March, 2014.

IN THE NAME OF THE STATE OF WEST VIRGINIA

OFFICE OF OIL AND GAS DEPARTMENT OF ENVIRONMENTAL PROTECTION OF THE STATE OF WEST VIRGINIA

James Martin, Chief Office of Oil and Gas



EQT PRODUCTION COMPANY 400 Woodcliff Drive | Canonsburg, PA 15317

June 25, 2022

Mr. Taylor Brewer West Virginia Department of Environmental Protection Office of Oil and Gas 601 57th Street SE Charleston, WV 25304

Re: Casing on Denver 5H

Dear Mr. Brewer,

The 13-3/8" surface casing will be set at 1,178' KB, 50' below the deepest workable coal seam and 942' below the deepest fresh water. The 9-5/8" intermediate string will be set at 2,605' KB, 50' below the base of the Big Injun formation.

If you have any questions, please do not hesitate to contact me at 724-746-9073.

Sincerely,

John Zavatchan Project Specialist - Permitting

Enc.

RECEIVED Office of Oil and Gas

JUL 01 2022

WV Department of Environmental Protection

WEST VIRGINIA GEOLOGICAL PROGNOSIS Honzontał Well Pad Name DENVER

Drilling Objectives: Quad: County: Elevation: Recommended Azimuth



-No Pilot Hole Needed

Recommended total wellbore length:

1350 GL

Proposed Logging Suite:

Coal requirements:

Run a directional survey from the surface through the deepest coal seam

ESTIMATED FORMATION TOPS	4710302537	4710302580			
Formation	Top (TVD)	Base (TVD)	Labology	Comments	
Fresh Water Zone	1	236		FW from offsets /a/ 236,17,	
Waynesburg Coal	780	783 Co			
Sewickley Coal	1020	1023 Cc	lin		
Pittsburgh Coal	1123	1128 Co	nal	SW a 1842.1975.	
Big Injun	2431	2555 Sa	ndstone	Hydrocarbon prod/show in offset @1998,2227,2391,3106,3393	
Int csg pt	2605			50 fi below Big Injun	
Berea	2674	3023 Sa	ndstone		
Gantz	3023	3202 St	ty sand		
Fifty foot	3202	3246 Si	ty sand	Outside of Storage Boundary	
Thirty foot	3269	3296 Si	ty sand		
Bayard	3348	3476 Sa	ndstone		
Upper Speechley	3850	3840 Si	iv sand		
Speechley	3860	3937 Si	ty sand		
Balitown	3937	4264 Si	ty sand		
Bradford	4264	4394 Si	is sand		
Benson	5403	5813 Si	iv sand		
Alexander	5813	6265 Si	ty sand		
Elk	6265	7019 Si	ty sand		1
Sonvea	7014	7176 G	ay shale		1
Middlesex	7176	7217 Bl	ack Shale		
Genesee	7217	7296 Gr	ay shale interbedde	đ	
Geneseo	7296	7324 Bl	ack Shale		Top RR Base RR
Tully	7324	7347 Li	mestone		RED ROCK SHOWS
Hamilton	7347	7453 G	ay shale with some		NOT LISTED IN OFFSET
Marcellus	7453	7503 BI	ack Shale		
-Purcell	7473	7475 La	mestone		
-Cherry Valley	7486	7488 La	mestone		
-Lateral Zone	74	78			
Onondaga	7503	L	nesione		1

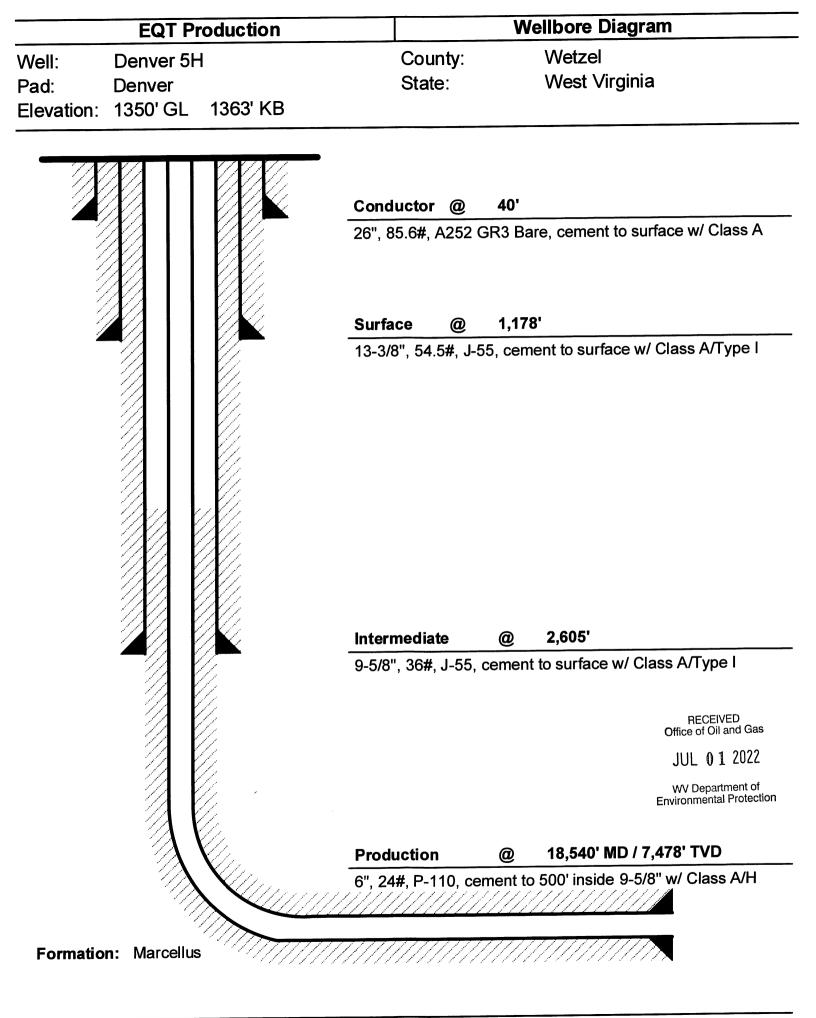
Comments: Note that this is a TVD prog for a horizontal well (azimuth of 315 degrees, target formation = Marcellus). All measurements taken from estimated KB elevation. Water and coal information estimated from surrounding well data.

RECOMMENDED CASING POINTS				Planned Depth
Conductor:	CSG OD	24"	CSG DEPTH	40
Freshwater / Coal:	CSG OD	13.3/8"	CSG DEPTH	1178
Intermediate 1:	CSG OD	9 5/8"	CSG DEPTH	2605
Production:	CSG OD	5 1/2"	CSG DEPTH	a TD

RECEIVED Office of Oil and Gas

JUL 01 2022

WV Department of Environmental Protection



W	W-9
(4	(16)

API Number 47 -

Operator's Well No. Denver 5H

STATE OF WEST VIRGINIA DEPARTMENT OF ENVIRONMENTAL PROTECTION OFFICE OF OIL AND GAS

FLUIDS/ CUTTINGS DISPOSAL & RECLAMATION PLAN

Operator Name EQT Production Company OP Code 306686	
Watershed (HUC 10) Lower West Virginia Fork Fish Creek Quadrangle Littleton	
Do you anticipate using more than 5,000 bbls of water to complete the proposed well work? Yes Ves Vill a pit be used? Yes No Ve	No
If so, please describe anticipated pit waste: <u>N/A</u> Will a synthetic liner be used in the pit? Yes <u>No</u> If so, what ml.? <u>N/A</u>	
Proposed Disposal Method For Treated Pit Wastes:	
 Land Application Underground Injection (UIC Permit Number_0014, 8462, 4037 Reuse (at API Number_Various Off Site Disposal (Supply form WW-9 for disposal location) Other (Explain	
Will closed loop system be used? If so, describe: Yes, The closed loop system will remove drill cuttings from the drilling fluid. Then prepared for transportation to an off-site disposal facility.	he drill cuttings are
Drilling medium anticipated for this well (vertical and horizontal)? Air, freshwater, oil based, etc. See Attach	ed
-If oil based, what type? Synthetic, petroleum, etc. Synthetic Mud	
Additives to be used in drilling medium? See Attached	
Drill cuttings disposal method? Leave in pit, landfill, removed offsite, etc. Landfill	
-If left in pit and plan to solidify what medium will be used? (cement, lime, sawdust) N/A	
-Landfill or offsite name/permit number? See Attached List	
Permittee shall provide written notice to the Office of Oil and Gas of any load of drill cuttings or associated we West Virginia solid waste facility. The notice shall be provided within 24 hours of rejection and the permittee where it was properly disposed.	aste rejected at any shall also disclose
I certify that I understand and agree to the terms and conditions of the GENERAL WATER POLLU on August 1, 2005, by the Office of Oil and Gas of the West Virginia Department of Environmental Protection provisions of the permit are enforceable by law. Violations of any term or condition of the general permit a law or regulation can lead to enforcement action. I certify under penalty of law that I have personally examined and am familiar with the informa application form and all attachments thereto and that, based on my inquiry of those individuals immec obtaining the information, I believe that the information is true, accurate, and complete. I am aware tha penalties for submitting false information, including the possibility of find or imprisonment.	 I understand that the and/or other applicable tion submitted on this tiately responsible for
Company Official Signature	RECEIVED Office of Oil and Gas
Company Official (Typed Name) John Zavatchan	JUL 01 2622
Company Official Title Project Specialist - Permitting	
	WV Department of Environmental Protection
Subscribed and sworn before me this 29^{m} day of 100^{m} 20 22	

2023

25.

CHOBER

My commission expires

Notary Public

Commonwealth of Pennsylvania - Notary Seal Olivia Pishioneri, Notary Public Allegheny County My commission expires October 25, 2023 Commission number 1359968 Member, Pennsylvania Association of Notaries

WW-9 Attachment

Drilling medium anticipated for this well (vertical and horizontal)? Air, freshwater, oil based, etc.

• Air is used to drill the top-hole sections of the wellbore (surface, intermediate, and pilot). Water based mud may be necessary depending on hole conditions to stabilize and drill the intermediate section. The pilot hole, curve, and lateral sections will be drilled with either air, water based mud, or synthetic mud.

Additives to be used in drilling medium?

- Air biodegradable oil lubricant, detergent, defoaming, water.
- Water based mud Barite, viscosifer, alkalinity control, lime, filtration control, deflocculates, biodegradable oil lubricant, defoaming, walnut shell, salt, x-cide, carbonates.
- Synthetic mud synthetic base oil, emulsifier, salt, lime, viscosifer, alkalinity control, filtration control, deflocculates, biodegradable oil lubricant, defoaming, carbonates.

RECEIVED Office of Oil and Gas

'JUL 01 2022

And the second

WV Department of Environmental Protection

		EQT	Production Water Plan						
		Offsite Dispo	osals for Unconvention	al Wells					
Facility Name	Address	Address 2	City	State	Zip	Phone	County	State	Permit Number
CWS Trucking Inc.	P.O. Box 391		Williamstown	WV	26187	740-516-3586	Noble	ОН	3390
Broad Street Energy LLC	37 West Broad Street	Suite 1100	Columbus	OH	43215	740-516-5381	Washingotn	ОН	8462
LAD Liquid Assets Disposal Inc.	226 Rankin Road		Washington	PA	15301	724-350-2760	Ohio	wv	USEPA WV 0014
Triad Energy	PO Box 430		Reno	он	45773	740-516-6021	Noble	он	4037
						740-374-2940			
									70.4000
Tri County Waste Water Management, Inc.	1487 Toms Run Road		Holbrook	PA	15341	724-627-7178	Greene	PA	TC-1009
						724-499-5647			
King Evenyating Co. Advance Wester Convince	101 Diver Deriv Drive		Now Costle	-	10101			PA	PAR000029132
King Excavating Co. Advance Waste Services	101 River Park Drive		New Castle	PA	16101		Lawrence		PAR000029132
Waste Management - Meadowfill Landfill	Rt. 2, Box 68 Dawson Drive		Bridgeport	wv	16330	304-326-6027	Harrison	wv	SWF-1032-98
Waste Management - Weadowini Landini	Rt. 2, Box 08 Dawson Drive		bridgeport		10330	304-320-0027			Approval #100785WV
							· · · - · - · - · - · - · - · - · - · -		
Waste Management - Northwestern Landfill	512 E. Dry Road		Parkersburg	wv	26104	304-428-0602	Wood	wv	SWF-1025 WV-0109400
APEX Landfill	11 County Road 78	PO Box 57	Amsterdam	ОН	43903	740-543-4389	Jefferson	он	06-08438
Advanced Disposal - Chestnut Valley Landfill	1184 McClellandtown Road		McClellandtown	PA	15458	724-437-7336	Fayette	PA	100419
Westmoreland Sanitary Landfill	901 Tyrol Boulevard		Belle Vernon	PA	15012	724-929-7694	Westmoreland	PA	100277
Austin Master Services	801 North 1st Street		Martins Ferry	ОН	43935	740-609-3800	Belmont	ОН	2014-541
Belmont Solids Control	77505 Cadiz-New Athers Road		Cadiz	он	43907	740-942-1739	Harrison	он	2015-511
Diversified Resources	3111 Braun Rd.		Belpre	ОН	45714	740-401-0413	Washington	он	
							<u> </u>		34-031-27177
			C h		43812	740-610-1512		он	34-031-27178
Buckeye Brine	23986 Airport Road		Coshocton	он	43612	724-591-4393	Coshocton		34-031-27241
					+		Coshocton		54-051-27241
Central Environmental Services	28333 West Belpre Pike		Coolville	он	45723	304-488-0701	Athens	он	
					45/25	1004 400 0701			
Nuverra - Nichols	10555 Veto Road		Belpre	ОН	45714	330-232-5041	Washington	он	34-119-2-8776
							,		
Nuverra - Goff	9350 East Pike Road		Norwich	ОН	43767	330-232-5041	Muskingum	он	34-167-2-3862
					1	1			
Nuverra - Wolf	5480 State Route 5		Newton Falls	ОН	44444	330-232-5041	Trumbull	ОН	34-155-2-1893
Nuverra - Pander	5310 State Route 5		Newton Falls	OH	44444	330-232-5041	Trumbull	он	34-155-2-3795
Nuverra - AnnaRock D-1	3549 Warner Road		Fowler	ОН	44418	330-232-5041	Trumbull	ОН	34-155-2-2403

				46770	740-374-2940		он	
FQ Helen	199 Bowersock Road	Reno	он	45773	412-443-4397 740-236-2135	Washington	ОП	34-167-2-9577
					740-374-2940			
		Dexter City	он	45727	412-443-4397		он	34-121-24037
FQ Dexter	38505 Marietta Rd.		_		740-236-2135	Noble		34-121-24086
					740-374-2940			
		Ellenboro	wv	26346	412-443-4397		wv	
FQ Ritchie	122 Lonesome Pine Rd				740-236-2135	Ritchie		47-085-09721
					740-374-2940			34-105-2-3619
		Portland	он	45770	412-443-4397		он	34-105-2-3652
				1	740-236-2135			34-105-2-3637
FQ Mills	53610 TS Rd 706	+				Meigs	-	34-105-2-3651
		Cambridge	он	43725	614-477-1368		он	
Petta Enterprises - OH	745 North 3rd Street	Cambridge		43723	014-4/7-1308	Guernsey		Ohio Chiefs Order 25-019
Petta Enterprises - WV	38 Technology Dr.	Tridelphia	wv	26059	740-255-5727	Ohio	-lwv	
retta Enterprises - WV		Theepina			140-233-3727			
Deep Rock Disposal	2341 OH-821	Marietta	ОН	45750	304-629-0176	Washington	он	34-167-2-9766

EQT Production Company

Lime 3	Tons/acre or to corre	ct to pH	
Fertilizer type Gra	anular 10-20-20		
Fertilizer amount	1/3	lbs/acre	
Mulch 2		Tons/acre	
Т	emporary	<u>Seed Mixtures</u> Perma	nent
Seed Type	lbs/acre	Seed Type	Ibs/acre 15
KY-31	40	Orchard Grass	
Alsike Clover	5	Alsike Clover	5
Annual Rye	15		

Attach:

Maps(s) of road, location, pit and proposed area for land application (unless engineered plans including this info have been provided). If water from the pit will be land applied, include dimensions (L x W x D) of the pit, and dimensions (L x W), and area in acreage, of the land application area

Photocopied section of involved 7.5' topographic sheet.

Plan Approved by: Kenneth Greynold	Digitally signed by: Kenneth Greynolds DY: CN = Kenneth Greynolds email = Kenneth, L Greynolds@wv.gov C = AD O = WVDEP CU = Ol and Gas					
	turbed areas as soon as reasona	bly possible,				
per regulation. Upgrade E&S as necessary per WV DEP E&S Manual.						
		RECEIVED				
		Office of Oil and Gas				
	1.1	JUL 01 2022				
Title: Oil & Gas Inspector	Date: 5/27/2022	WV Department of Environmental Protection				

Field Reviewed? (____) Yes (____) No

EQT Production Hydraulic Fracturing Monitoring Plan Pad ID: Denver (LIT67) County: Wetzel

May 23, 2022

Page 1 of 2

Purpose

The purpose of this pad-specific Hydraulic Fracturing Monitoring Plan is to identify and notify conventional well operators near EQT hydraulic fracturing in Wetzel County, WV prior to hydraulic fracturing at the following EQT wells on the Denver (LIT67) pad: 1H, 3H, 5H, 7H and 9H.

Due to the requirements under 35CSR8 5.11, the permittee is required to review the area surrounding the proposed well pad so as to identify and evaluate potential conduits for unintended fracture propagation.

A report is required to be submitted along with a well work permit application.

The plan is being implemented as an additional safety measure to be utilized in conjunction with existing best management practices and emergency action plans for the site. These additional measures include coordination with well operators of the timing and location of the hydraulic fracturing, establishment of measures well operators should implement, and assurance that the OOG is notified of the timeline, as well as any issues that may arise during fracturing.

1. Communications with Well Operators

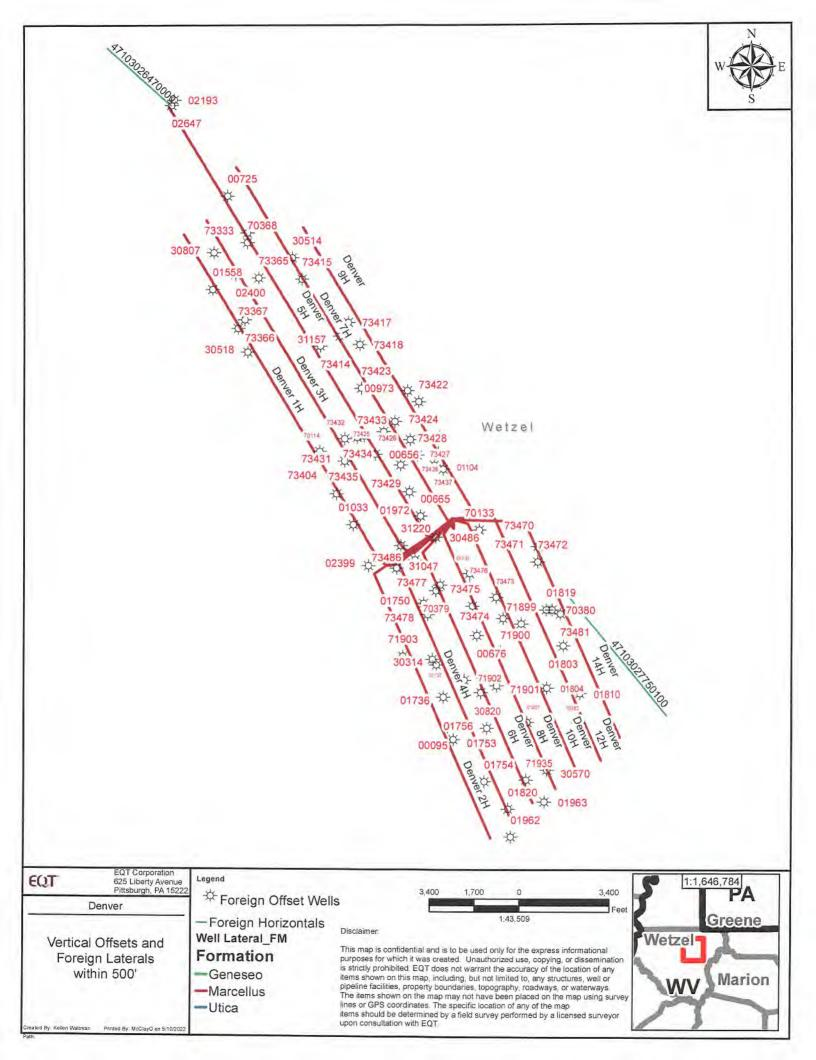
EQT, using available data (WV Geological Survey, WVDEP website, and IHS data service), has identified all known wells and well operators within 500 feet of this pad and the lateral sections that are known or could reasonably be expected to be within range of the fracture propagation. A map showing these wells along with a list of the wells and operators is included in **Attachment A**.

EQT will notify these operators of the hydraulic fracturing schedule for these wells, and coordinate with them throughout the fracturing process.


EQT will recommend to these operators at a minimum to:

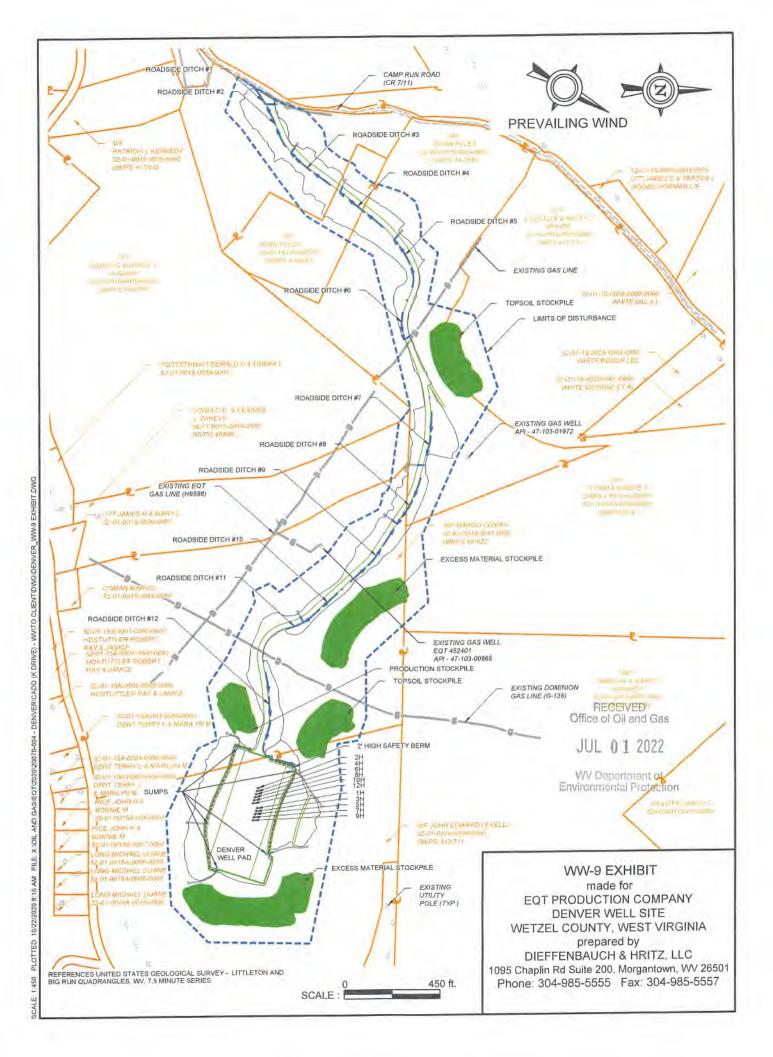
- 1. Inspect their surface equipment prior to fracturing to establish integrity and establish prefrac well conditions
- 2. Observe wells closely during and after fracturing and monitor for abnormal increases in water, gas or pressure
- 3. Inspect or install master valves or other necessary equipment for wellhead integrity capable of a pressure recommended by EQT
- 4. Notify the OOG and EQT if any changes in water, gas production, pressure, or other anomalies are identified
- 2. Reporting


EQT will provide information relating to the hydraulic fracturing schedule, communication with other operators, and ongoing monitoring of the work upon request of OOG or immediately in the event of any noted abnormalities.

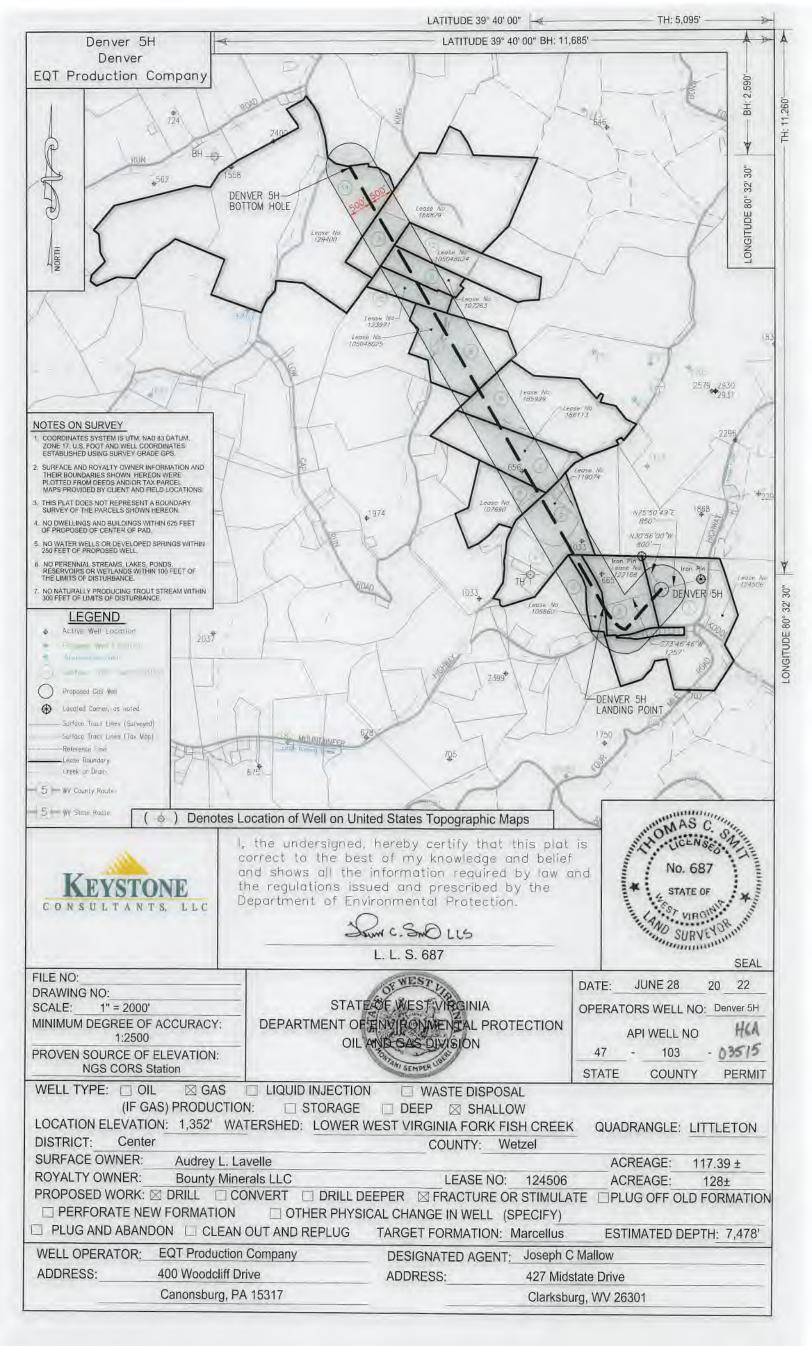


siz20 siz20 73451 73451 73451 73451 73451 73456 73456 73456 73456 73457 73456 73457 73456 73457 73456 73457 73456 73457 73456 73457 73456 73457 73456 73457 73456 73457 73456 73457 73456 73457 73456 73457 734567 73456 73456 73456 73456 73456 73456 73456 73456 73456 73456	UMI 73433 73435 73455 73455 73455 73456 73456 73456 73456 73456 73457 73457 73457 73457 73457 73457 73457
WHCS CANNAN WHCS CANNAN WHCS CANNAN WHCS CANNAN WHCS CANNAN CANNA CANNAN CANNA CANNAN CANNA CANNAN CANNAN CANNA CANNAN CANNAN CANNA CANNAN CANNA CANNAN CANNA CANNA CANNAN CANNA CANN	ACT_STATUS Completed Wells Completed Wells
CONSCIDINETED RAS SUPPLY CORP NUMEROWN PRODUCTION LC CED PRODUCTION LC ED	SAS SAS SAS SAS SAS SAS
UNICLASSIFIED UN	FNL_CAAS UNCLASSIFIED UNCLASSIFIED UNCLASSIFIED UNCLASSIFIED UNCLASSIFIED UNCLASSIFIED UNCLASSIFIED UNCLASSIFIED UNCLASSIFIED UNCLASSIFIED UNCLASSIFIED
UNCLASSIED UNCLASSIED	NRT_CAASS UNCAASSIRED UNCAASSIRED UNCAASSIRED UNCAASSIRED UNCAASSIRED UNCAASSIRED UNCAASSIRED UNCAASSIRED UNCAASSIRED UNCAASSIRED UNCAASSIRED UNCAASSIRED UNCAASSIRED UNCAASSIRED
 3) 6.41353000 3) 6.61353000 3) 6.61353000 3) 6.6135300 3) 6.6135300 3) 6.6135300 3) 6.6135300 3) 6.6135300 3) 6.6137500 3) 6.6127500 3) 6.6127100 3) 6.6127000 3) 6.6127000 3)	LATITUDE L 39.64402500 39.65592600 39.65592600 39.6627300 39.6627300 39.6627300 39.6524600 39.65524600 39.65524600 39.65524600 39.66402500 39.64402500
43.5.2712000 UNKNOWM 40.5.2712000 UNKNOWM 40.5.5212000 UNKNOWM 40.5.521200 UNKNOWM 40.521200 UNKNOWM 40.5.521200 UNKNOWM 40.5.521200 UNKNOWM 40.5.52120	
NAD227 NAD27 NA	DATUM NAD27 NAD27 NAD27 NAD27 NAD27 NAD27 NAD27 NAD27 NAD27 NAD27 NAD27 NAD27 NAD27
0.000 0.000 0.000 <td></td>	
7	588888888888888888888888888888888888888









	Denve											
FOT	Den Producti		mpgg									
	Producti		-		Surface Transf Co.	ar la-			/		1	
Tract ID. 1	Tax Map No. 1 16	Parcel No. 38.0	County Wetzel	District Center	Surface Tract Own John Edward LaVe			/			1	/
2	15	41.0	Wetzel	Center	Margo Coman	39.0		\wedge		12	168 T	/
3.	15 15	40.0	Wetzel	Center	Donald D. & Desiree J. Kevin Pyles	Shreve 31. 24.		10.55	1			
5	15	25.0	Wetzel	Center	Donald E. & Misty D.	Moore 26.	1	6.033	/			1
6 7	15 15	24.0 6.0	Wetzel Wetzel	Center Center	Robert Blake & Mar Billy L. White	cella 36. 53.			# 665	\bigcap	2500'	
8	15	7.0	Wetzel	Center	Steven P. Barbe & Jame				/		2300	*
9 10	11	37.0 35.0	Wetzel Wetzel	Center Center	Ray S. Sapp Ray S. Sapp	57.				X		1
11	11	34.0	Wetzel	Center	Timmy Ray Sapp Sr. & St					/ ~	- DENVE	R 5H
12	11	33.0	Wetzel	Center	Sapp Ray S Sapp	22.			1			/
13	11	32.0	Wetzel	Center	Edith Miller ES			/				/
14	11	20.0	Wetzel	Center	Green Dot Farm I	1	00		1	" = 2000' ÷/()	2/	
	Lease 124506		-	Bou	Owner Inty Minerals, LLC, et al.	Acres 128			-	-		
	122168			R	idgetop Royalties, LLC	40	2					
	105860				Hill Minerals Holdings, LLC Inty Minerals, LLC, et al.	1.694.69	-	-				
	107690				lah Dekoris Ballard, etal.	40	-			Notes		
	186113 185999		-		Allfam H. Wood, et al. Allfam H. Wood, et al.	53 99	_			NVER 5H Top Hole co		
	185999		-		Ray S. Sapp. et al	57.5	-		NAC	27 Lat: 39.635671 L UTM N: 4,387,423.23	ong: -80.5	59950
	123971				Ray S Sapp et al.	17.75	_			IVER 5H Landing Point		
	107263 105048024	-			Ray S. Sapp, et al. Ray S. Sapp, et al.	21.75	-	-	NAD	27 N: 415,046.092	E: 1,700	0,279.097
	166879			-	Shiben Estates. Inc.	20	-			0 27 Lat: 39.634668 L UTM N: 4,387,310.12		
	129400			Ţ	mothy J. Ashcraft et al.	398	-			NVER 5H Bottom Hole		
									NAD	27 N: 424,145.215 27 Lat: 39.659474 L	ong: -80.5	83372
										UTM N: 4,390,055.35		
										inia Coordinates syster ed upon Differential GF		
										ntation, Corner and wel the grid north m	I ties are ba	
									Well locat	ion references are bas meridian	ed upon the	e grid north
									UTM	coordinates are NAD8		Meters.
										and the second se		
								Well F	Reference	ces		
								Well	Referenc	ces		
									Reference Ref S			
DENV	R PAD 1											
DENVE	ER PAD								Ref 5	Stake		
DENVE	ER PAD	DENVER	1H	_					Ref S	Stake		
DENVE	R PAD		R 3H	0 711 10	103 07705				Ref 5 V38'14'5 568*	stake		
DENVE	ER PAD	DENVE	R 3H	R 7H 47-	-103-03365				Ref 5 V38'14'5 568*	Stake	519'46'3	36 W
DENVE	R PAD	DENVE	R 3H	R 7H 47-	-103-03365				Ref S 38'14'5 568' Ref	stake	519'46'3 423'	36 W
DENVE	ER PAD	DENVE	R 3H	R 7H 47-	-103-03365				Ref S 38'14'5 568' Ref	Stake		56 W
DENV	R PAD	DENVE	R 3H	R 7H 47-				1" = 100	Ref S <i>V38'14'5 568</i> - Ref 00'	Stake		96 W
DENVI	R PAD	DENVE	R 3H	R 7H 47-	the undersigne	d, hereby	certify that	1" = 100	Ref S <i>x38*14*5 568*</i> Ref 00'	Stake		16 W
DENVE	ER PAD	DENVE	R 3H	R 7H 47-	the undersigne	est of my	knowledge a	1" = 100 this plat	Ref S <i>568</i> Ref 00'	Stake	AS C.	se w
DENVI	ER PAD	DENVE	R 3H	R 7H 47- IVER 9H	the undersigne prrect to the b nd shows all th ne regulations i	est of my e informo ssued and	knowledge of tion required prescribed b	this plat and belief by law a by the	Ref S <i>568</i> Ref 00'	Stoke	AS C. EENSE	16 W
ł	LEYS	TON		R 7H 47- IVER 9H	the undersigne	est of my e informo ssued and	knowledge of tion required prescribed b	this plat and belief by law a by the	Ref S <i>568</i> Ref 00'	Stoke	AS C.	Se w
ł	ER PAD	TON		R 7H 47- IVER 9H	the undersigne prrect to the b nd shows all th ne regulations i	est of my e informa ssued and nvironmen	knowledge d tion required prescribed t tal Protection	this plat and belief by law a by the	Ref S <i>568</i> Ref 00'	Stoke	AS C. EENSE	So w
ł	LEYS	TON		R 7H 47- IVER 9H	the undersigne prrect to the b nd shows all th ne regulations i	est of my e informa ssued and nvironmen	knowledge of tion required prescribed t tal Protection	this plat and belief by law a by the	Ref S <i>568</i> Ref 00'	Stoke	AS C. EENSE	6 W
ł	LEYS	TON		R 7H 47- IVER 9H	the undersigne prrect to the b nd shows all th ne regulations i	est of my e informa ssued and nvironmen	knowledge of tion required prescribed t tal Protection	this plat and belief by law a by the	Ref S <i>568</i> Ref 00'	Stoke	AS C. EENSE	S. B. B.
CON	KEYS SULTA	TON		R 7H 47- IVER 9H	the undersigne prrect to the b nd shows all th ne regulations i	est of my e informa ssued and nvironmen Que C.S L. L. S.	knowledge of tion required prescribed t tal Protection OLLS 687	this plat and belief by law a by the	Ref 5 568- Ref 00	Stake	AS C. SENSE 687 ATE OF VIRGINI	OR SEAL
FILE NC	EYS SULTA SULTA	TON N T S,		R 7H 47- IVER 9H	the undersigne prrect to the b nd shows all th ne regulations i epartment of E	est of my e informa ssued and nvironmen Que C.S L. L. S.	 knowledge of tion required prescribed to tal Protection CLUS 687 	this plat and belief by law a by the h.	Ref S <i>v38'14'5 568'</i> Ref 00' is and DATE:	Stake	AS C DENSE 687 ATE OF VIRGINI URVE	OR HINN
FILE NC DRAWIN SCALE:	SULTA SULTA NG NO: 1" = 1	TON N T S,		, VER 9H 	the undersigne prrect to the b nd shows all th ne regulations i epartment of E	est of my e informa ssued and nvironmen Que C.S L. L. S.	knowledge of tion required prescribed to tal Protection CLUS 687	this plat and belief by law a by the h.	Ref S <i>v38'14'5 568'</i> Ref 00' is and DATE:	Stake	AS C DENSE 687 ATE OF VIRGINI URVE	OR HINN OR SEAL 0 22 enver 5H
FILE NC DRAWIN SCALE:	SULTA SULTA NG NO: 1" = 1 M DEGREE	TON N T S, 000' E OF AC		, VER 9H 	the undersigne prrect to the b nd shows all th regulations i epartment of E	est of my e informa ssued and nvironmen Que C.S L. L. S. L. L. S. TE OF WE OF FILVIERO	 knowledge of tion required prescribed to tal Protection CLUS 687 STURGINIA MENTAL PRO 	this plat and belief by law a by the h.	Ref S <i>v38'14'5 568'</i> Ref 00' is and DATE:	Stake	AS C. SENSE 687 ATE OF VIRGINA URVEY 20 De	OR HUNNING
FILE NO DRAWIN SCALE: MINIMU	SULTA SULTA NG NO: 1" = 1 M DEGREE	TON N T S, 0000' E OF AC		R 7H 47- IVER 9H	the undersigne prrect to the b nd shows all th regulations i epartment of E	est of my e informa ssued and nvironmen Que C.S L. L. S.	 knowledge of tion required prescribed to tal Protection CLUS 687 STURGINIA MENTAL PRO 	this plat and belief by law a by the h.	Ref S <i>v38'14'5 568'</i> Ref 00' is and DATE:	Stoke	AS C. SENSE 687 ATE OF VIRGINI URVEY 20 De	OR HILL SEAL 22 enver 5H
FILE NO DRAWIN SCALE: MINIMU	SULTA SULTA SULTA SULTA SULTA MEREI 1:2	TON N T S, 0000' E OF AC 500 E OF ELE		R 7H 47- IVER 9H	the undersigne prrect to the b nd shows all th regulations i epartment of E	est of my e informa ssued and nvironmen Que C.S L. L. S. L. L. S. TE OF WE OF FILVIERO	Knowledge of tion required prescribed to tal Protection CLLS 687 57 57 57 57 57 57 57 57 57 57 57 57 57	this plat and belief by law a by the h.	Ref S V38'14'5 568' Ref 00' 15 ond DATE: OPERA	Stoke Stoke DENVER 5H NO ST ST ST ST ST ST ST ST ST ST	AS C. SENSE 0. 687 ATE OF URVEY 20 De De	SEAL 0 22 enver 5H H6A 03515
FILE NC DRAWIN SCALE: MINIMU PROVE	SULTA SULTA NG NO: 1" = 1 M DEGREE 1:2 N SOURCE NGS CO	TON N T S, 0000' E OF AC 500 E OF ELE		R 7H 47- IVER 9H	the undersigne prrect to the b nd shows all th regulations i epartment of E	est of my e informa ssued and nvironmen C.S L. L. S. L. L. S.	Knowledge of tion required prescribed to tal Protection CLLS 687 57 57 57 57 57 57 57 57 57 57 57 57 57	this plat and belief by law a by the h.	Ref S <i>x38'14'5</i> <i>568</i> Ref 00' is and DATE: OPERA 47	Stoke Stoke DENVER 5H NO ST ST ST ST ST ST ST ST ST ST	AS C. SENSE 0. 687 ATE OF URVEY 20 De De	SEAL 0 22 enver 5H H6A
FILE NC DRAWIN SCALE: MINIMU PROVE	SULTA SULTA SULTA NG NO: 1" = 1 M DEGREI 1:2 N SOURCE NGS COI TYPE:	TON N T S, 000' E OF AC 500 C OF ELE RS Statio		R 7H 47- IVER 9H	the undersigne arrect to the b nd shows all th regulations is eportment of E	est of my e informa ssued and nvironmen L. L. S. L. L. S. TE OF WE DF FILVIERO IL AND COM	A knowledge of tion required prescribed to tal Protection C LLS 687 ST VIRGINIA NMENTAL PRO DIVISION WASTE DISPOSA	this plat and belief by law a by the n. TECTION	Ref S <i>x38'14'5</i> <i>568</i> Ref 00' is and DATE: OPERA 47	Stoke Stoke DENVER 5H NO ST ST ST ST ST ST ST ST ST ST	AS C. SENSE 0. 687 ATE OF URVEY 20 De De	SEAL 0 22 enver 5H H6A 03515
FILE NC DRAWIN SCALE: MINIMU PROVED	SULTA SULTA SULTA NG NO: 1" = 1 M DEGREI 1:2 N SOURCE NGS COI TYPE:	DENVE DENVE DEN DEN DEN DEN DEN DEN DENVE		R 7H 47- IVER 9H	the undersigne orrect to the b not shows all th regulations i epartment of E STA DEPARTMENT (O	est of my e informa ssued and nvironmen L. L. S. L. L. S. TE OF WE OF ENVIRO	Knowledge of tion required prescribed I tal Protection CLUS 687 ST VIRGINIA NMENTAL PRO DIVISION WASTE DISPOSA P SHALLO	this plat and belief by law a by the n. TECTION	Ref S (38-14'5 568- Ref 00' is ond DATE: OPERA 47 STAT	Stake	AS C. SENSE 0. 687 ATE OF URVEY 20 De De	SEAL 0 22 enver 5H H6A 03515 PERMIT
FILE NC DRAWIN SCALE: MINIMU PROVEL WELL T LOCATIC DISTRIC	SULTA SULTA SULTA NG NO: 1" = 1 M DEGREE NGS CO YPE: (I ON ELEVATIO CT: CE	DENVE DENVE DENVE DENVE DENVE DENVE N T S, DOI DOI DOI DOI DOI DOI DOI DOI DOI DOI		R 7H 47- IVER 9H	the undersigne prrect to the b nd shows all th ne regulations in epartment of E STA DEPARTMENT (O LIQUID INJECTIO STORAGE WATERSHED: LOWER	est of my e informa ssued and nvironmen L. L. S. L. L. S. TE OF WE OF ENVIRO	Knowledge of tion required prescribed h tal Protection CLUS 687 ST VIRGINIA NMENTAL PRO DIVISION WASTE DISPOSA WASTE DISPOSA FORK FISH CREE	this plat and belief by law a by the n. TECTION	Ref S (38-14'5 568- Ref 00' is ond DATE: OPERA 47 STAT	Stake	AS C. ELNSE 0. 687 ATE OF VIRGINA URVEN 20 De 0 TY	SEAL 0 22 enver 5H HeA 03515 PERMIT
FILE NO DRAWIN SCALE: MINIMU PROVEI WELL T LOCATIO DISTRIC SURFAC	SULTA SULTA SULTA NGNO: 1" = 1 M DEGREI 1:2 N SOURCE NGS COI TYPE: (I ON ELEVATIO CT: CE OWNER	DENVE DENVE DEN DEN DEN DEN DENT DENT DENT DENT DE		R 7H 47- iver 9H	the undersigne prect to the b nd shows all th regulations i epartment of E STA DEPARTMENT (O LIQUID INJECTIO STORAGE WATERSHED: LOWER Ile	est of my e informa ssued and nvironmen L. L. S. L. L. S. TE OF WE OF ENVIRO	Knowledge of tion required prescribed h tal Protection CLUS 687 ST VIRGINIA NMENTAL PRO DIVISION WASTE DISPOSA WASTE DISPOSA FORK FISH CREE	this plat and belief by law a py the h. TECTION	Ref S (38-14'5 568- Ref 00' is ond DATE: OPERA' 47 STAT	Stoke Stoke DENVER 5H DENVER 5H No ST ST ST ST ST ST ST ST ST ST	AS C. ELNSE 0. 687 ATE OF VIRGINA URVEN 20 De 0 TY	08 08 08 08 08 08 08 08 08 08 08 08 08 0
FILE NC DRAWIN SCALE: MINIMU PROVEL WELL T LOCATIC DISTRIC SURFAC ROYAL	SULTA SULTA SULTA SULTA SULTA MEGREF 1:2 NSOURCE NGS CO TYPE: [(I) ON ELEVATIO CT: CE CE OWNER TY OWNER	DENVE DENVE DENVE DENVE DENVE TOP NT S, OOOO' E OF AC 2500 E OF 2500 E O	CURAC	R 7H 47- IVER 9H	the undersigne prrect to the b nd shows all th ne regulations i epartment of E STA DEPARTMENT (O LIQUID INJECTIO STORAGE WATERSHED: LOWER Ile LLC	est of my e informa ssued and nvironmen L. L. S. L. L. S. L. L. S. N DF ENVIRON	knowledge of tion required prescribed h tal Protection CLUS 687 ST VIRCINIA NMENTAL PRO DIVISION WASTE DISPOSA P SHALLO A FORK FISH CREE COUNTY: W LEASE NO:	this plat and belief by law a by the n. TECTION L W K_QUADRAN /etzel 124506	Ref 5 (38-14-5 568- Ref 00' is and DATE: OPERA' 47 STAT NGLE: S	Stoke	AS C. SENSE 687 ATE OF VIRGINI URVEN 20 De De CO TY	SEAL 0 22 enver 5H H6A 03515 PERMIT
FILE NC DRAWIN SCALE: MINIMU PROVEL WELL T LOCATIC DISTRIC SURFAC ROYAL PROPC	EYS SULTA SULTA SULTA SULTA SULTA NGNO: 1"=1 MDEGREI 1:2 NSOURCE NGS CO I'YPE: (I ON ELEVATIO CT: CE OWNER I'Y OWNER I'Y OWNER	DENVE DENVE DENVE DENVE DENVE N T S, DOI N T S, N T S, OOO' E OF AC SOO E OF A	CURAC	R 7H 47- IVER 9H	the undersigne prrect to the b nd shows all th ne regulations is epartment of E STA DEPARTMENT (O LIQUID INJECTIO STORAGE WATERSHED: LOWER ILC NVERT DRILL	est of my e informa ssued and nvironmen L. L. S. L. L. S. L. L. S. DF ENVIRON IL AND CAS N DEF WEST VIRGIN	Knowledge of tion required prescribed h tal Protection CLLS 687 57 VIRGINIA NMENTAL PRO DIVISION WASTE DISPOSA WASTE DISPOSA FORK FISH CREE COUNTY: W LEASE NO: S FRACTURE O	this plat and belief by law a by the h. TECTION L WW K_QUADRAN /etzel 124506 R STIMULAT	Ref 5 (38-14-5 568- Ref 00' is and DATE: OPERA' 47 STAT NGLE: S	Stake DENVER 5H	AS C. ENSE 687 ATE OF VIRON 20 20 0 0 10 117.39 128 ±	SEAL 0 22 enver 5H H6A 03515 PERMIT
FILE NC DRAWIN SCALE: MINIMU PROVEI UDISTRIC SURFAC ROYAL PROPC	SULTA SULTA SULTA SULTA NGNO: 1"=1 M DEGREE 1:2 N SOURCE NGS CO 'YPE: (I ON ELEVATIO CT: CE OWNER CE OWNER RFORATE	DENVE DENVE DENVE DENVE DENVE N T S, DOIL F GAS) F DN: E OF ALC Station F GAS) F DN: E DOIL F GAS F F DN: E DOIL F CAS F F DN: E DOIL F CAS F F DN: E DOIL F CAS F F DN: E DOIL F CAS F F CAS F F CAS F F CAS F F CAS F F CAS F F CAS F F CAS F F CAS F F CAS F CAS	CURAC	R 7H 47- IVER 9H	the undersigne prect to the b ne regulations i epartment of E STA DEPARTMENT (O LIQUID INJECTIO STORAGE WATERSHED: LOWER ILC NVERT DRILL OTHER PHY	est of my e informa ssued and nvironmen L. L. S. L. L. S. L. L. S. TE OF WEST DF ENVIRON IL AND GAS DF ENVIRON IL AND GAS DEEPER SICAL CHAN	Knowledge of tion required prescribed h tal Protection CLUS 687 ST VIRCINIA NMENTAL PRO DIVISION WASTE DISPOSA P SHALLO A FORK FISH CREE COUNTY: M LEASE NO: S FRACTURE O GE IN WELL (S	this plat and belief by law a by the n. TECTION L WW K QUADRAI Vetzel 124506 R STIMULAT PECIFY)	Ref S (38-14'5 568- Ref 00' is ond DATE: OPERA 47 STAT NGLE: S FE	Stake Stake DENVER 5H No ST ST ST ST ST ST ST ST ST ST	AS C LNSC 0.687 ATE OF VIRG VIR	SEAL 0 22 enver 5H H4A 03515 PERMIT 1± ERMATION
FILE NC DRAWIN SCALE: MINIMU PROVEL WELL 1 LOCATIC DISTRIC SURFAC ROYAL PROPC DISTRIC SURFAC ROYAL PROPC	EYS SULTA SULTA SULTA SULTA SULTA SULTA I"=1 M DEGREFI 1:2 N SOURCE NGS CO I'' = 1 M DEGREFI 1:2 N SOURCE NGS CO I'' = 1 M DEGREFI (I DN ELEVATIO CT:G CE OWNER I'' OWNER SED WOR RFORATE G AND AB	DENVE DENVE DENVE DENVE DENVE N T S, DOIL F GAS) F DN: E OF ELE RS Static COF ELE RS Static F GAS) F DN: E OF ELE RS Static COF ELE RS STATIC STATIC RS STATIC STATIC RS STATIC STATIC RS STATIC RS STAT	CURAC	R 7H 47- IVER 9H I, co an th Dr th Dr th CY: N: SAS CTION: CTION: CTION: CTION CLEAN C	the undersigne prrect to the b nd shows all th ne regulations i epartment of E STA DEPARTMENT (O U LIQUID INJECTIO STORAGE WATERSHED: LOWER ILC NVERT DRILL OTHER PHY DUT AND REPLUG	est of my e informa ssued and nvironmen L. L. S. L. L. S. L. L. S. TE OF WEST DF ENVIRON IL AND GAS DF ENVIRON IL AND GAS DEEPER SICAL CHAN	Knowledge of tion required prescribed h tal Protection CLLS 687 57 VIRGINIA NMENTAL PRO DIVISION WASTE DISPOSA WASTE DISPOSA FORK FISH CREE COUNTY: W LEASE NO: S FRACTURE O	this plat and belief by law a by the h. TECTION L WW K_QUADRAN /etzel 124506 R STIMULAT	Ref S (38-14'5 568- Ref 00' is ond DATE: OPERA 47 STAT NGLE: S FE	Stoke Stoke DENVER 5H No Stoke DENVER 5H No Stoke Stoke DENVER 5H No Stoke Stoke Stoke No Stoke Stoke Stoke No Stoke	AS C LNSC 0.687 ATE OF VIRG VIR	SEAL 0 22 enver 5H H4A 03515 PERMIT 1± ERMATION
FILE NC DRAWIN SCALE: MINIMU PROVEI WELL T LOCATIC DISTRIC SURFAC ROYAL PROPC U PEU WELL C	SULTA SULTA SULTA SULTA SULTA MEGREF 1:2 NSOURCE NGS COU TYPE: [(I) NELEVATIO CT: CE CE OWNER CE OWNER FORATE G AND AB OPERATOI	DENVE DENVE DENVE DENVE DENVE DENVE TOP EDENT EOFAC 2500 EOFAC 250	E L L C CURAC	R 7H 47- IVER 9H	the undersigne prect to the b he regulations i epartment of E STA DEPARTMENT (O LIQUID INJECTIO STORAGE WATERSHED: LOWER ILC NVERT DRILL OTHER PHY DUT AND REPLUG Company	est of my e informo ssued and nvironmen L. L. S. L. L. S. L. L. S. TE OF WE DF ENVIRON IL AND CAS DF ENVIRON IL AND CAS DF ENVIRON IL AND CAS DEEPER SICAL CHAN TARGE	Knowledge of tion required prescribed h tal Protection CLUS 687 ST VIRCINIA NMENTAL PRO DIVISION WASTE DISPOSA P SHALLO A FORK FISH CREE COUNTY: M LEASE NO: S FRACTURE O GE IN WELL (S	this plat and belief by law a py the n. TECTION L W K QUADRAN Vetzel 124506 R STIMULAT PECIFY) Marcellus	Ref S (38'14'5'568' Ref 00' Is is Is ond Date: OPERA' 47 STAT STAT NGLE: S FE S S S	Stoke Stoke DENVER 5H DENVER 5H No ST ST ST ST ST ST ST ST ST ST	AS C LNSC 0.687 ATE OF VIRG VIR	SEAL 0 22 enver 5H H4A 03515 PERMIT 1± ERMATION
FILE NC DRAWIN SCALE: MINIMU PROVEL WELL 1 LOCATIC DISTRIC SURFAC ROYAL PROPC DISTRIC SURFAC ROYAL PROPC	SULTA SULTA SULTA SULTA SULTA MEGREF 1:2 NSOURCE NGS COU TYPE: [(I) NELEVATIO CT: CE CE OWNER CE OWNER FORATE G AND AB OPERATOI	DENVE DENVE DENVE DENVE DENVE DENVE TOP EDENT EOFAC 2500 EOFAC 250	E L L C CURAC	R 7H 47- IVER 9H I, co an th Dr th Dr th CY: N: SAS CTION: CTION: CTION: CTION CLEAN C	the undersigne prect to the b he regulations i epartment of E STA DEPARTMENT (O LIQUID INJECTIO STORAGE WATERSHED: LOWER ILC NVERT DRILL OTHER PHY DUT AND REPLUG Company	est of my e informo ssued and nvironmen L. L. S. L. L. S. L. L. S. TE OF WE DF ENVIRON IL AND CAS DF ENVIRON IL AND CAS DF ENVIRON IL AND CAS DEEPER SICAL CHAN TARGE	knowledge of tion required prescribed h tal Protection	this plat and belief by law a py the n. TECTION L W K QUADRAN Vetzel 124506 R STIMULAT PECIFY) Marcellus	Ref S (38-14'5 568- Ref 00' is ond DATE: OPERA 47 STAT NGLE: S FE [] S C Mallo	Stake DENVER 5H DENVER 5H No ST ST ST ST ST ST ST ST ST ST	AS C LNSC 0.687 ATE OF VIRG VIR	SEAL 0 22 enver 5H H4A 03515 PERMIT 1± ERMATION

WW-6A1 (5/13) Operator's Well No. Denver 5H

INFORMATION SUPPLIED UNDER WEST VIRGINIA CODE Chapter 22, Article 6A, Section 5(a)(5) IN LIEU OF FILING LEASE(S) AND OTHER CONTINUING CONTRACT(S)

Under the oath required to make the verification on page 1 of this Notice and Application, 1 depose and say that I am the person who signed the Notice and Application for the Applicant, and that –

- (1) the tract of land is the same tract described in this Application, partly or wholly depicted in the accompanying plat, and described in the Construction and Reclamation Plan;
- (2) the parties and recordation data (if recorded) for lease(s) or other continuing contract(s) by which the Applicant claims the right to extract, produce or market the oil or gas are as follows:

Number	Grantor, Lessor, etc.	Grantee, Lessee, etc.	Royalty	Book/Page
Lease Name or	the state of the state	State of the second second		

See Attached

Acknowledgement of Possible Permitting/Approval In Addition to the Office of Oil and Gas

The permit applicant for the proposed well work addressed in this application hereby acknowledges the possibility of the need for permits and/or approvals from local, state, or federal entities in addition to the DEP, Office of Oil and Gas, including but not limited to the following:

- WV Division of Water and Waste Management
- WV Division of Natural Resources WV Division of Highways
- U.S. Army Corps of Engineers
- U.S. Fish and Wildlife Service
- County Floodplain Coordinator

The applicant further acknowledges that any Office of Oil and Gas permit in no way overrides, replaces, or nullifies the need for other permits/approvals that may be necessary and further affirms that all needed permits/approvals should be acquired from the appropriate authority before the affected activity is initiated.

Well Operator:	EQT Production Company
By:	John Zavatchan
Its:	Project Specialist - Permitting

Page 1 of 4

WW-6A1 attachment			Operator's Well No.	Denver 5H		
Lease No.	Grantor, Lessor, etc.	Acres	Grantee, Lessee, etc.	Royalty	Book/Page	
	Bounty Minerals, LLC, et al.			"at least 1/8th per WV Code 22-6-8"		
× <u>124506</u>	John Lavelle and Sarah Lavelle, his wife R. L. Hoskinson Hope Natural Gas Company Consolidated Gas Supply Corporation Consolidated Gas Transmission Corporation CNG Transmission Corporation Eastern States Oil & Gas, Inc. Blazer Energy Corp. Eastern States Oil & Gas, Inc. Equitable Production-Eastern States, Inc. Equitable Production-Eastern States, Inc. Equitable Production Company Appalachian Natural Gas Trust	128 ac	R.L. Hoskinson Hope Natural Gas Company Consolidated Gas Supply Corporation Consolidated Gas Transmission Corporation CNG Transmission Corporation Eastern States Oil & Gas, Inc. Blazer Energy Corp. Eastern States Oil & Gas, Inc. Equitable Production-Eastern States, Inc. Appalachian Natural Gas Trust Equitable Production Company EQT Production Company EQT Production Company		OG 7A/70 OG 8A/91 DB 233/387 OG 66A/69 Corp. Book 13/15 OG 76A/232 Corp. Book 12/25 Corp. Book 12/25 WV SOS OG 79A/244 WV SOS Corp. Book 13/14 Misc. Book 96/50	
	Ridgetop Royalties, LLC			"at least 1/8th per WV Code 22-6-8"		
✓ <u>122168</u>	Nathan Cross and Elizabeth Cross, his wife South Penn Oil Company Hope Natural Gas Company Consolidated Gas Supply Corporation Consolidated Gas Transmission Corporation CNG Transmission Corporation Eastern States Oil & Gas, Inc. Blazer Energy Corp. Eastern States Oil & Gas, Inc. Equitable Production-Eastern States, Inc. Equitable Production-Eastern States, Inc. Equitable Production Company Appalachian Natural Gas Trust	40 ac	South Penn Oil Company Hope Natural Gas Company Consolidated Gas Supply Corporation Consolidated Gas Transmission Corporation CNG Transmission Corporation Eastern States Oil & Gas, Inc. Blazer Energy Corp. Eastern States Oil & Gas, Inc. Equitable Production-Eastern States, Inc. Appalachian Natural Gas Trust Equitable Production Company EQT Production Company EQT Production Company		DB 46/318 OG 9A/230 DB 233/387 OG 66A/69 Corp. Book 13/15 OG 76A/232 Corp. Book 12/25 Corp. Book 12/25 WV SOS OG 79A/244 WV SOS Corp. Book 13/14 Misc. Book 96/50	
105860 ⁽	Stone Hill Minerals Holdings, LLC Chesapeake Appalachia, L.L.C. SWN Production Company, LLC Antero Exchange Properties LLC Antero Resources Corporation	1,694.69 ac	SWN Production Company, LLC Antero Exchange Properties LLC Antero Resources Corporation EQT Production Company	"at least 1/8th per WV Code 22-6-8"	OG 166A/931 OG 177A/533 Corp. Book 13/31 OG 231A/59	

119074 Violet M. Payne

Bounty Minerals, LLC, et al.

Drilling Appalachain Corporation Grenadier Energy Partners, LLC Drilling Appalachian Corporation Statoil USA Onshore Properties Inc., et al

Beulah Deloris Ballard, et al.

/107690

Jane Blake South Penn Oil Company Hope Natural Gas Company Consolidated Gas Supply Corporation Consolidated Gas Transmission Corporation CNG Transmission Corporation Eastern States Oil & Gas, Inc. Blazer Energy Corp. Eastern States Oil & Gas, Inc. Equitable Production-Eastern States, Inc. Equitable Production-Eastern States, Inc. Equitable Production Company Appalachian Natural Gas Trust

William H. Wood, et al.

William H. Wood, a married man dealing in his sole and **186113** separate property 53 ac

William H. Wood, et al. William H. Wood, a married man dealing in his sole and

separate property

Angle State Angle Market Angle

/ 185999

123971

Statoil USA Onshore Properties Inc., et al

Ray S. Sapp, et al. Ray S. Sapp, a single man Statoil USA Onshore Properties Inc., et al 71 ac

40 ac

Drilling Appalachain Corporation Grenadier Energy Partners, LLC Statoil USA Onshore Properties Inc. Statoil USA Onshore Properties Inc. EQT Production Company

South Penn Oil Company Hope Natural Gas Company Consolidated Gas Supply Corporation Consolidated Gas Transmission Corporation CNG Transmission Corporation Eastern States Oil & Gas, Inc. Blazer Energy Corp. Eastern States Oil & Gas, Inc. Equitable Production-Eastern States, Inc. Appalachian Natural Gas Trust Equitable Production Company EQT Production Company EQT Production Company

"at least 1/8th per WV Code 22-6-8"

OG 81A/403 OG 124A/9 & 136A/538 OG 138A/1 OG 138A/54 OG 175A/707

"at least 1/8th per WV Code 22-6-8"

> DB 46/352 OG 9A/230 DB 233/387 OG 66A/69 Corp. Book 13/151 OG 76A/232 Corp. Book 12/253 Corp. Book 12/259 WV SOS OG 79A/244 WV SOS Corp. Book 13/14 Misc. Book 96/505

"at least 1/8th per WV Code 22-6-8"

OG 277A/302

"at least 1/8th per WV Code 22-6-8"

OG 270A/279

"at least 1/8th per WV Code 22-6-8"

> OG 171A/637 OG 185A/916

"at least 1/8th per WV Code 22-6-8"

> OG 171A/628 OG 185A/916

17.75 ac

99 ac

57.5 ac

Statoil USA Onshore Properties Inc. EQT Production Company

Statoil USA Onshore Properties Inc.

EQT Production Company

EQT Production Company

EQT Production Company

<u>∕107263</u>	<u>Ray S. Sapp, et al.</u> Ray S. Sapp, a single male TH Exploration, LLC	21.75 ac	TH Exploration, LLC EQT Production Company	"at least 1/8th per WV Code 22-6-8"	OG 192A/417 OG 258A/333
<u>/105048024</u>	<u>Ray S. Sapp, et al.</u> Ray S. Sapp, a single man Statoil USA Onshore Properties Inc., et al	22.125 ac	Statoil USA Onshore Properties Inc. EQT Production Company	"at least 1/8th per WV Code 22-6-8"	OG 171A/631 OG 185A/916
× <u>166879</u>	Shiben Estates, Inc. Shiben Estates, Inc.	20 ac / 523.298750 ac lease total	EQT Production Company	"at least 1/8th per WV Code 22-6-8"	OG 264A/693
/ <u>129400</u>	Timothy J. Ashcraft, et al. Timothy J. Ashcraft, a married man dealing in his sole and separate property	398 ac	EQT Production Company	"at least 1/8th per WV Code 22-6-8"	OG 252A/706



EQT PRODUCTION COMPANY 400 Woodcliff Drive | Canonsburg, PA 15317

June 25, 2022

Mr. Taylor Brewer West Virginia Department of Environmental Protection Office of Oil and Gas 601 57th Street SE Charleston, WV 25304

Re: Denver 5H Gas Well Center District, Wetzel County, WV

Dear Mr. Brewer,

EQT Production Company is applying for a new well work permit for the well referenced above. Upon information and belief, the Operator's lease and/ or other real property rights permit it to conduct drilling operations for the subject well in the location shown on the plat, including under any public roads that the well lateral crosses.

Sincerely,

John Zavatchan Project Specialist - Permitting

STATE OF WEST VIRGINIA DEPARTMENT OF ENVIRONMENTAL PROTECTION, OFFICE OF OIL AND GAS NOTICE CERTIFICATION

Date of Notice Certification:

Notice has been given:

API No. 47-	-
Operator's Well N	No. 5H
Well Pad Name:	Denver

Pursuant to the provisions in West Virginia Code § 22-6A, the Operator has provided the required parties with the Notice Forms listed below for the tract of land as follows:

State:	West Virginia	UTM NAD 83	lasting:	537777.873	
County:	Wetzel	UTMINAD 83 N	lorthing:	4387423.239	
District:	Center	Public Road Acces	s:	CR 7/11	
Quadrangle:	Littleton	Generally used farr	n name:	Denver	
Watershed:	Lower West Virginia Fork Fish Creek				

Pursuant to West Virginia Code § 22-6A-7(b), every permit application filed under this section shall be on a form as may be prescribed by the secretary, shall be verified and shall contain the following information: (14) A certification from the operator that (i) it has provided the owners of the surface described in subdivisions (1), (2) and (4), subsection (b), section ten of this article, the information required by subsections (b) and (c), section sixteen of this article; (ii) that the requirement was deemed satisfied as a result of giving the surface owner notice of entry to survey pursuant to subsection (a), section ten of this article six-a; or (iii) the notice requirements of subsection (b), section sixteen of this article were waived in writing by the surface owner; and Pursuant to West Virginia Code § 22-6A-11(b), the applicant shall tender proof of and certify to the secretary that the notice requirements of successful tender tender.

Pursuant to West Virginia Code § 22-6A, the Operator has attached proof to this Notice Certification that the Operator has properly served the required parties with the following: *PLEASE CHECK ALL THAT APPLY	OOG OFFICE USE ONLY
□ 1. NOTICE OF SEISMIC ACTIVITY or INOTICE NOT REQUIRED BECAUSE NO SEISMIC ACTIVITY WAS CONDUCTED	RECEIVED/ NOT REQUIRED
□ 2. NOTICE OF ENTRY FOR PLAT SURVEY or ■ NO PLAT SURVEY WAS CONDUCTED	□ RECEIVED
3. NOTICE OF INTENT TO DRILL or DINOTICE NOT REQUIRED BECAUSE NOTICE OF ENTRY FOR PLAT SURVEY WAS CONDUCTED or	RECEIVED/ NOT REQUIRED
WRITTEN WAIVER BY SURFACE OWNER (PLEASE ATTACH)	
4. NOTICE OF PLANNED OPERATION	RECEIVED
5. PUBLIC NOTICE	□ RECEIVED
■ 6. NOTICE OF APPLICATION	RECEIVED

Required Attachments:

The Operator shall attach to this Notice Certification Form all Notice Forms and Certifications of Notice that have been provided to the required parties and/or any associated written waivers. For the Public Notice, the operator shall attach a copy of the Class II Legal Advertisement with publication date verification or the associated Affidavit of Publication. The attached Notice Forms and Certifications of Notice shall serve as proof that the required parties have been noticed as required under West Virginia Code § 22-6A. Pursuant to West Virginia Code § 22-6A-11(b), the Certification of Notice to the person may be made by affidavit of personal service, the return receipt card or other postal receipt for certified mailing.

Certification of Notice is hereby given:

THEREFORE, I John Zavatchan ______, have read and understand the notice requirements within West Virginia Code § 22-6A. I certify that as required under West Virginia Code § 22-6A, I have served the attached copies of the Notice Forms, identified above, to the required parties through personal service, by registered mail or by any method of delivery that requires a receipt or signature confirmation. I certify under penalty of law that I have personally examined and am familiar with the information submitted in this Notice Certification and all attachments, and that based on my inquiry of those individuals immediately responsible for obtaining the information, I believe that the information is true, accurate and complete. I am aware that there are significant penalties for submitting false information, including the possibility of fine and imprisonment.

Well Operator:	EQT Production Company	50	Address:	400 Woodcliff Drive
By:	John Zavatchan	//		Canonsburg, PA 15317
ts:	Project Specialist - Permitting	-	Facsimile:	412-395-2974
Telephone:	724-746-9073		Email:	jzavatchan@eqt.com
Oliv My comr	NOTARY SEAL vealth of Pennsylvania - Notary Seal /ia Pishioneri, Notary Public Allegheny County nission expires October 25, 2023 mmission number 1359968		ribed and swo	prin before me this 29 ^M day of <u>JUNE</u> , 2022. Notary Public prires 0(Hoby 25, 2023
Jember, I	Pennsylvania Association of Notaries			· · · · · · · · · · · · · · · · · · ·

Oil and Gas Privacy Notice:

The Office of Oil and Gas processes your personal information, such as name, address and telephone number, as part of our regulatory duties. Your personal information may be disclosed to other State agencies or third parties in the normal course of business or as needed to comply with statutory or regulatory requirements, including Freedom of Information Act requests. Our office will appropriately secure your personal information. If you have any questions about our use or your personal information, please contact DEP's Chief Privacy Officer at depprivacyofficer@wv.gov.

By Office of Oild Ga

API NO. 47- -OPERATOR WELL NO. 5H Well Pad Name: Deriver

STATE OF WEST VIRGINIA DEPARTMENT OF ENVIRONMENTAL PROTECTION, OFFICE OF OIL AND GAS <u>NOTICE OF APPLICATION</u>

Notice Time Requirement: notice shall be provided no later than the filing date of permit application.

Date of Notice	129122	Date Permit Applicatio	n Filed: 🛛	0129122
Notice of:				1-1-

\checkmark	PERMIT FOR ANY	CERTIFICATE OF APPROVAL FOR THE
	WELL WORK	CONSTRUCTION OF AN IMPOUNDMENT OR PIT

Delivery method pursuant to West Virginia Code § 22-6A-10(b)

 PERSONAL
 REGISTERED
 Image: Mathematical method of delivery that requires a receipt or signature confirmation

 SERVICE
 MAIL
 RECEIPT OR SIGNATURE CONFIRMATION

Pursuant to W. Va. Code § 22-6A-10(b) no later than the filing date of the application, the applicant for a permit for any well work or for a certificate of approval for the construction of an impoundment or pit as required by this article shall deliver, by personal service or by registered mail or by any method of delivery that requires a receipt or signature confirmation, copies of the application, the erosion and sediment control plan required by section seven of this article, and the well plat to each of the following persons: (1) The owners of record of the surface of the tract on which the well is or is proposed to be located; (2) The owners of record of the surface tract or tracts overlying the oil and gas leasehold being developed by the proposed well work, if the surface tract is to be used for roads or other land disturbance as described in the erosion and sediment control plan submitted pursuant to subsection (c), section seven of this article; (3) The coal owner, operator or lessee, in the event the tract of land on which the well proposed to be drilled is located [sic] is known to be underlain by one or more coal seams; (4) The owners of record of the surface tract or tracts overlying the oil and gas leasehold being developed by the proposed well work, if the surface tract is to be used for the placement, construction, enlargement, alteration, repair, removal or abandonment of any impoundment or pit as described in section nine of this article; (5) Any surface owner or water purveyor who is known to the applicant to have a water well, spring or water supply source located within one thousand five hundred feet of the center of the well pad which is used to provide water for consumption by humans or domestic animals; and (6) The operator of any natural gas storage field within which the proposed well work activity is to take place. (c)(1) If more than three tenants in common or other co-owners of interests described in subsection (b) of this section hold interests in the lands, the applicant may serve the documents required upon the person described in the records of the sheriff required to be maintained pursuant to section eight, article one, chapter eleven-a of this code. (2) Notwithstanding any provision of this article to the contrary, notice to a lien holder is not notice to a landowner, unless the lien holder is the landowner. W. Va. Code R. § 35-8-5.7.a requires, in part, that the operator shall also provide the Well Site Safety Plan ("WSSP") to the surface owner and any water purveyor or surface owner subject to notice and water testing as provided in section 15 of this rule.

Application Notice WSSP Notice E&S Plan Notice Well Plat Notice is hereby provided to:

SURFACE OWNER(s) Name: See Atlached List	COAL OWNER OR LESSEE
Address:	Address:
Name:	COAL OPERATOR
Address:	Name:
	Address:
SURFACE OWNER(s) (Road and/or Other Disturbance)	
Name: See Attached List	SURFACE OWNER OF WATER WELL
Address:	AND/OR WATER PURVEYOR(s)
	Name: See Attached List
Name:	Address:
Address:	Contrast
	OPERATOR OF ANY NATURAL GAS STORAGE FIELD
□ SURFACE OWNER(s) (Impoundments or Pits)	Name:
Name:	Address:
Address:	DE CEIVER
÷.	*Please attach additional forms if necessary
	JUL 01

WW-6A (9-13) WW-6A (8-13)

4710303515

API NO. 47-OPERATOR WELL NO. 5H Well Pad Name: Denver

Notice is hereby given:

Pursuant to West Virginia Code § 22-6A-10(b), notice is hereby given that the undersigned well operator has applied for a permit for well work or for a certificate of approval for the construction of an impoundment or pit.

This Notice Shall Include:

Pursuant to W. Va. Code § 22-6A-10(b), this notice shall include: (1) copies of the application; (2) the crosion and sediment control plan required by section seven of this article; and (3) the well plat.

Pursuant to W. Va. Code § 22-6A-10(f), this notice shall include: (1) a statement of the time limits for filing written comments; (2) who may file written comments; (3) the name and address of the secretary for the purpose of filing the comments and obtaining additional information; and (4) a statement that the persons may request, at the time of submitting written comments, notice of the permit decision and a list of persons qualified to test water.

Pursuant to W. Va. Code R. § 35-8-5.7.a, the operator shall provide the Well Site Safety Plan to the surface owner and any water purveyor or surface owner subject to notice and water testing as provided in section 15 of this rule.

Pursuant to W. Va. Code R. § 35-8-15.2.c, this notice shall: (1) contain a statement of the surface owner's and water purveyor's right to request sampling and analysis; (2) advise the surface owner and water purveyor of the rebuttable presumption for contamination or deprivation of a fresh water source or supply; advise the surface owner and water purveyor that refusal to allow the operator to conduct a pre-drilling water well test constitutes a method to rebut the presumption of liability; (3) advise the surface owner and water purveyor of his or her independent right to sample and analyze any water supply at his or her own expense; advise the surface owner and water purveyor whether or not the operator will utilize an independent laboratory to analyze any sample; and (4) advise the surface owner and or water purveyor that he or she can obtain from the Chief a list of water testing laboratories in the subject area capable of and qualified to test water supplies in accordance with standard acceptable methods.

Additional information related to horizontal drilling may be obtained from the Secretary, at the WV Department of Environmental Protection headquarters, located at 601 57th Street, SE, Charleston, WV 25304 (304-926-0450) or by visiting <u>www.dep.wv.gov/oil-and-gas/pages/default.aspx</u>.

Well Location Restrictions

Pursuant to W. Va. Code § 22-6A-12, Wells may not be drilled within two hundred fifty feet measured horizontally from any existing water well or developed spring used for human or domestic animal consumption. The center of well pads may not be located within six hundred twenty-five feet of an occupied dwelling structure, or a building two thousand five hundred square feet or larger used to house or shelter dairy cattle or poultry husbandry. This limitation is applicable to those wells, developed springs, dwellings or agricultural buildings that existed on the date a notice to the surface owner of planned entry for surveying or staking as provided in section ten of this article or a notice of intent to drill a horizontal well as provided in subsection (b), section sixteen of this article was provided, whichever occurs first, and to any dwelling under construction prior to that date. This limitation may be waived by written consent of the surface owner transmitted to the department and recorded in the real property records maintained by the clerk of the county commission for the county in which such property is located. Furthermore, the well operator may be granted a variance by the secretary from these distance restrictions upon submission of a plan which identifies the sufficient measures, facilities or practices to be employed during well site construction, drilling and operations. The variance, if granted, shall include terms and conditions the department requires to ensure the safety and protection of affected persons and property. The terms and conditions may include insurance, bonding and indemnification, as well as technical requirements. (b) No well pad may be prepared or well drilled within one hundred feet measured horizontally from any perennial stream, natural or artificial lake, pond or reservoir, or a wetland, or within three hundred feet of a naturally reproducing trout stream. No well pad may be located within one thousand feet of a surface or ground water intake of a public water supply. The distance from the public water supply as identified by the department shall be measured as follows: (1) For a surface water intake on a lake or reservoir, the distance shall be measured from the boundary of the lake or reservoir. (2) For a surface water intake on a flowing stream, the distance shall be measured from a semicircular radius extending upstream of the surface water intake. (3) For a groundwater source, the distance shall be measured from the wellhead or spring. The department may, in its discretion, waive these distance restrictions upon submission of a plan identifying sufficient measures, facilities or practices to be employed during well site construction, drilling and operations to protect the waters of the state. A waiver, if granted, shall impose any permit conditions as the secretary considers necessary. (c) Notwithstanding the foregoing provisions of this section, nothing contained in this section prevents an operator from conducting the activities permitted or authorized by a Clean Water Act Section 404 permit or other approval from the United States Army Corps of Engineers within any waters of the state or within the restricted areas referenced in this section. (d) The well location restrictions set forth in this section shall not apply to any well on a multiple well pad if at least one of the wells was permitted prior to the effective date of this article. (e) The secretary shall, by December 31, 2012, report to the Legislature on the noise, light, dust and volatile organic compounds generated by the drilling of horizontal wells as they relate to the well location restrictions regarding occupied dwelling structures pursuant to this section. Upon a finding, if any, by the secretary that the well location restrictions regarding occupied dwelling structures are inadequate or otherwise require alteration to address the items

WW-6A (8-13)

4710303515

name en anname

76470 - 1.456474.44

protecture es

والاستهدار والمحار والمحار

1800 S.T.

الدورود فالتحاك

API NO. 47-____-OPERATOR WELL NO. 5H Well Pad Name: Denver

examined in the study required by this subsection, the secretary shall have the authority to propose for promulgation legislative rules establishing guidelines and procedures regarding reasonable levels of noise, light, dust and volatile organic compounds relating to drilling horizontal wells, including reasonable means of mitigating such factors, if necessary.

Water Well Testing:

Pursuant to West Virginia Code § 22-6A-10(d), notification shall be made, with respect to surface landowners identified in subsection (b) or water purveyors identified in subdivision (5), subsection (b) of this section, of the opportunity for testing their water well. The operator shall provide an analysis to such surface landowner or water purveyor at their request.

Water Testing Laboratories:

Pursuant to West Virginia Code § 22-6A-10(i), persons entitled to notice pursuant to subsection (b) of this section may contact the department to ascertain the names and locations of water testing laboratories in the subject area capable and qualified to test water supplies in accordance with standard accepted methods. In compiling that list of names the department shall consult with the state Bureau for Public Health and local health departments. A surface owner and water purveyor has an independent right to sample and analyze any water supply at his or her own expense. The laboratory utilized by the operator shall be approved by the agency as being certified and capable of performing sample analyses in accordance with this section.

Rebuttable Presumption for Contamination or Deprivation of a Fresh Water Source or Supply:

W. Va. Code § 22-6A-18 requires that (b) unless rebutted by one of the defenses established in subsection (c) of this section, in any action for contamination or deprivation of a fresh water source or supply within one thousand five hundred feet of the center of the well pad for horizontal well, there is a rebuttable presumption that the drilling and the oil or gas well or either was the proximate cause of the contamination or deprivation of the fresh water source or supply. (c) In order to rebut the presumption of liability established in subsection (b) of this section, the operator must prove by a preponderance of the evidence one of the following defenses: (1) The pollution existed prior to the drilling or alteration activity as determined by a predrilling or prealteration water well test. (2) The landowner or water purveyor refused to allow the operator access to the property to conduct a predrilling or prealteration water well test. (3) The water supply is not within one thousand five hundred feet of the well. (4) The pollution occurred more than six months after completion of drilling or alteration activities. (5) The pollution occurred as the result of some cause other than the drilling or alteration activity. (d) Any operator electing to preserve its defenses under subdivision (1), subsection (c) of this section shall retain the services of an independent certified laboratory to conduct the predrilling or prealteration water well test. A copy of the results of the test shall be submitted to the department and the surface owner or water purveyor in a manner prescribed by the secretary. (e) Any operator shall replace the water supply of an owner of interest in real property who obtains all or part of that owner's supply of water for domestic, agricultural, industrial or other legitimate use from an underground or surface source with a comparable water supply where the secretary determines that the water supply has been affected by contamination, diminution or interruption proximately caused by the oil or gas operation, unless waived in writing by that owner. (f) The secretary may order the operator conducting the oil or gas operation to: (1) Provide an emergency drinking water supply within twenty-four hours; (2) Provide temporary water supply within seventy-two hours; (3) Within thirty days begin activities to establish a permanent water supply or submit a proposal to the secretary outlining the measures and timetables to be used in establishing a permanent supply. The total time in providing a permanent water supply may not exceed two years. If the operator demonstrates that providing a permanent replacement water supply cannot be completed within two years, the secretary may extend the time frame on case-by-case basis; and (4) Pay all reasonable costs incurred by the real property owner in securing a water supply. (g) A person as described in subsection (b) of this section aggrieved under the provisions of subsections (b), (e) or (f) of this section may seek relief in court... (i) Notwithstanding the denial of the operator of responsibility for the damage to the real property owner's water supply or the status of any appeal on determination of liability for the damage to the real property owner's water supply, the operator may not discontinue providing the required water service until authorized to do so by the secretary or a court of competent jurisdiction.

Written Comment:

211 <u>2003 200</u>2

Pursuant to West Virginia Code § 22-6A-11(a), all persons described in subsection (b), section ten of this article may file written comments with the secretary as to the location or construction of the applicant's proposed well work within thirty days after the application is filed with the secretary. All persons described in West Virginia Code § 22-6A-10(b) may file written comments as to the location or construction of the applicant's proposed well work to the Secretary at:

Chief, Office of Oil and Gas Department of Environmental Protection 601 57th St. SE Charleston, WV 25304 (304) 926-0450

Such persons may request, at the time of submitting written comments, notice of the permit decision and a list of persons qualified to test water. NOTE: YOU ARE NOT REQUIRED TO FILE ANY COMMENT.

WW-6A (8-13)

Time Limits and Methods for Filing Comments.

4710303515

API NO, 47-OPERATOR WELL NO. 5H Well Pad Name: Denver

The law requires these materials to be served on or before the date the operator files its Application. You have **THIRTY (30) DAYS** after the filing date to file your comments. Comments must be filed in person or received in the mail by the Chief's office by the time stated above. You may call the Chief's office to be sure of the date. Check with your postmaster to ensure adequate delivery time or to arrange special expedited handling. If you have been contacted by the well operator and you have signed a "voluntary statement of no objection" to the planned work described in these materials, then the permit may be issued at any time.

Pursuant to West Virginia Code § 22-6A-11(c)(2), Any objections of the affected coal operators and coal seam owners and lessees shall be addressed through the processes and procedures that exist under sections fifteen, seventeen and forty, article six of this chapter, as applicable and as incorporated into this article by section five of this article. The written comments filed by the parties entitled to notice under subdivisions (1), (2), (4), (5) and (6), subsection (b), section ten of this article shall be considered by the secretary in the permit issuance process, but the parties are not entitled to participate in the processes and proceedings that exist under sections fifteen, seventeen or forty, article six of this chapter, as applicable and as incorporated into this article by section five of this article.

Comment Requirements

Your comments must be in writing and include your name, address and telephone number, the well operator's name and well number and the approximate location of the proposed well site including district and county from the application. You may add other documents, such as sketches, maps or photographs to support your comments.

Disclaimer: All comments received will be placed on our web site http://www.dep.wv.gov/oil-and-gas/Horizontal-

<u>Permits/Pages/default.aspx</u> and the applicant will automatically be forwarded an email notice that such comments have been submitted. The applicant will be expected to provide a response to comments submitted by any surface owner, water purveyor or natural gas storage operator noticed within the application.

Permit Denial or Condition

The Chief has the power to deny or condition a well work permit. Pursuant to West Virginia Code § 22-6A-8(d), the permit may not be issued or be conditioned, including conditions with respect to the location of the well and access roads prior to issuance if the director determines that:

- (1) The proposed well work will constitute a hazard to the safety of persons;
- (2) The plan for soil erosion and sediment control is not adequate or effective;
- (3) Damage would occur to publicly owned lands or resources; or
- (4) The proposed well work fails to protect fresh water sources or supplies.

A permit may also be denied under West Virginia Code § 22-6A-7(k), the secretary shall deny the issuance of a permit if the secretary determines that the applicant has committed a substantial violation of a previously issued permit for a horizontal well, including the applicable erosion and sediment control plan associated with the previously issued permit, or a substantial violation of one or more of the rules promulgated under this article, and in each instance has failed to abate or seek review of the violation within the time prescribed by the secretary pursuant to the provisions of subdivisions (1) and (2), subsection (a), section five of this article and the rules promulgated hereunder, which time may not be unreasonable.

Pursuant to West Virginia Code § 22-6A-10(g), any person entitled to submit written comments to the secretary pursuant to subsection (a), section eleven of this article, shall also be entitled to receive from the secretary a copy of the permit as issued or a copy of the order modifying or denying the permit if the person requests receipt of them as a part of the written comments submitted concerning the permit application. Such persons may request, at the time of submitting written comments, notice of the permit decision and a list of persons qualified to test water.

OPERATOR WELL NO. 5H Well Pad Name: Denver
Well Pad Name: Denver
Drive
PA 15317
74
5


Oil and Gas Privacy Notice:

The Office of Oil and Gas processes your personal information, such as name, address and telephone number, as part of our regulatory duties. Your personal information may be disclosed to other State agencies or third parties in the normal course of business or as needed to comply with statutory or regulatory requirements, including Freedom of Information Act requests. Our office will appropriately secure your personal information. If you have any questions about our use or your personal information, please contact DEP's Chief Privacy Officer at depprivacyofficer@wv.gov.

Commonwealth of Pennsylvania - Notary Seal Olivia Pishioneri, Notary Public Allegheny County My commission expires October 25, 2023 Commission number 1359968 iember, Pennsylvania Association of Notaries

Subscribed and sworn before me this 2	gth day of June, 2022.
	Notary Public
My Commission Expires_OCEDEC	25,2023

4710303515



4710303515

Denver Well Site - WW-6a Attachment

Surface Owners (All Disturbance):

Audrey Lavelle 22820 Mountaineer HWY. Littleton, WV 26581 01-16-38

Margo Coman 13886 Convey Rd. Buchanan, MI 49107 01-15-41

Donald D. and Desiree J. Shreve 22385 Mountaineer HWY. Littleton, WV 26581 01-15-40

Donald E. and Misty D. Moore ~530 Camp Run Rd. Littleton, WV 26581 01-15-25

Kevin Pyles 390 Bear Run Rd. Littleton, WV 26581 01-15-25.2 / 01-15-25.5

Patricia L. Kennedy 390 Bear Run Rd. Littleton, WV 26581 01-15-38

Thomas Moore and Cora Lynn Childers 73 Moore Lane Colliers, WV 26035 01-15-26

Coal Owners

New Gauley Coal Corp 5260 Irwin Road Huntington, WV 25705

Water Supply Owners Within 1,500'

Ray & Janice Hostuttler 22518 Mountaineer HWY Littleton, WV 26581

Terry L & Marilyn M Dent 22632 Mountaineer HWY Littleton, WV 26581

Keith B III & Charlyn P Woodruff HC 61 Box 70 Littleton, WV 26581

Robert Ray & Janice Hostuttler 22518 Mountaineer HWY Littleton, WV 26581 Audrey Lavelle 22820 Mountaineer HWY Littleton, WV 26581

Harry Lee & Marilyn J Kennedy
 23023 Mountaineer HWY
 Littleton, WV 26581

Michael Duane Long 22710 Mountaineer HWY Wileyville, WV 26186

John H & Bonnie M Rice 22652 Mountaineer HWY Littleton, WV 26581

STATE OF WEST VIRGINIA 4710303515 DEPARTMENT OF ENVIRONMENTAL PROTECTION, OFFICE OF OIL AND GAS NOTICE OF INTENT TO DRILL

Pursuant to W. Va. Code § 22-6A-16(b), the Notice of Intent to Drill is only required if the notice requirements of W. Va. Code § 22-6A-10(a) have NOT been met or if the Notice of Intent to Drill requirement has NOT been waived in writing by the surface owner.

 Notice Time Requirement: Notice shall be provided at least TEN (10) days prior to filing a permit application.

 Date of Notice:
 05/23/2022

 Date Permit Application Filed:
 06/29/2022

Delivery method pursuant to West Virginia Code § 22-6A-16(b)

HAND	CERTIFIED MAIL
DELIVERY	RETURN RECEIPT REQUESTED

Pursuant to W. Va. Code § 22-6A-16(b), at least ten days prior to filing a permit application, an operator shall, by certified mail return receipt requested or hand delivery, give the surface owner notice of its intent to enter upon the surface owner's land for the purpose of drilling a horizontal well: *Provided*, That notice given pursuant to subsection (a), section ten of this article satisfies the requirements of this subsection as of the date the notice was provided to the surface owner: *Provided*, *however*, That the notice requirements of this subsection may be waived in writing by the surface owner. The notice, if required, shall include the name, address, telephone number, and if available, facsimile number and electronic mail address of the operator and the operator's authorized representative.

Notice is hereby provided to the SURFACE OWNER(s):

Name: See Attached	Name:
Address:	Address:

Notice is hereby given:

Pursuant to West Virginia Code § 22-6A-16(b), notice is hereby given that the undersigned well operator has an intent to enter upon the surface owner's land for the purpose of drilling a horizontal well on the tract of land as follows:

State:	West Virginia		UTM NAD 83	Easting:	537777.873
County:	Wetzel	/	UTMINAD 65	Northing:	4387423.239
District:	Center	1	Public Road Ac	cess:	CR 7/11
Quadrangle:	Littleton	1	Generally used	farm name:	Denver
Watershed:	Lower West	/irginia Fork Fish Creek			

This Notice Shall Include:

Pursuant to West Virginia Code § 22-6A-16(b), this notice shall include the name, address, telephone number, and if available, facsimile number and electronic mail address of the operator and the operator's authorized representative. Additional information related to horizontal drilling may be obtained from the Secretary, at the WV Department of Environmental Protection headquarters, located at 601 57th Street, SE, Charleston, WV 25304 (304-926-0450) or by visiting <u>www.dep.wv.gov/oil-and-gas/pages/default.aspx</u>.

Notice is hereby given by:

Well Operator:	EQT Production Company	Authorized Representative:	John Zavatchan
Address:	400 Woodcliff Drive	Address:	400 Woodcliff Drive
Canonsburg, PA 15	5317		Canonsburg, PA 15317
Telephone:	724-746-9073	Telephone:	724-746-9073
Email:	jzavatchan@eqt.com	Email:	jzavatchan@eqt.com
Facsimile:	412-395-2974	Facsimile:	412-395-2974

Oil and Gas Privacy Notice:

The Office of Oil and Gas processes your personal information, such as name, address and telephone number, as part of our regulatory duties. Your personal information may be disclosed to other State agencies or third parties in the normal course of business or as needed to comply with statutory or regulatory requirements, including Freedom of Information Act requests. Our office will appropriately secure your personal information. If you have any questions about our use or your personal information, please contact DEP's Chief Privacy Officer at <u>depprivacyofficer@wv.gov</u>.

4710303515

Denver

Surface Owners:

- Audrey Lavelle
 22820 Mountaineer HWY.
 Littleton, WV 26581
 01-16-38
- Margo Coman 13886 Convey Rd. Buchanan, MI 49107 01-15-41
- Donald D. and Desiree J. Shreve 22385 Mountaineer HWY. Littleton, WV 26581 01-15-40

Donald E. and Misty D. Moore
 530 Camp Run Rd.
 Littleton, WV 26581
 01-15-25

- Kevin Pyles
 390 Bear Run Rd.
 Littleton, WV 26581
 01-15-25.2 / 01-15-25.5
- Patricia L. Kennedy
 390 Bear Run Rd.
 Littleton, WV 26581
 01-15-38
- Thomas Moore and Cora Lynn Childers 73 Moore Lane Colliers, WV 26035 01-15-26

Operator Well No. Denver 5H STATE OF WEST VIRGINIA 47 10 3 0 3 5 1 5

DEPARTMENT OF ENVIRONMENTAL PROTECTION, OFFICE OF OIL AND GAS NOTICE OF PLANNED OPERATION

Notice Time Requirement: notice shall be provided no later than the filing date of permit application. Date of Notice: 06/29/2022 Date Permit Application Filed: 06/29/2022

Delivery method pursuant to West Virginia Code § 22-6A-16(c)

CERTIFIED MAIL	HAND
RETURN RECEIPT REQUESTED	DELIVERY

Pursuant to W. Va. Code § 22-6A-16(c), no later than the date for filing the permit application, an operator shall, by certified mail return receipt requested or hand delivery, give the surface owner whose land will be used for the drilling of a horizontal well notice of the planned operation. The notice required by this subsection shall include: (1) A copy of this code section; (2) The information required to be provided by subsection (b), section ten of this article to a surface owner whose land will be used in conjunction with the drilling of a horizontal well; and (3) A proposed surface use and compensation agreement containing an offer of compensation for damages to the surface affected by oil and gas operations to the extent the damages are compensable under article six-b of this chapter. (d) The notices required by this section shall be given to the surface owner at the address listed in the records of the sheriff at the time of notice.

Notice is hereby provided to the SURFACE OWNER(s)

(at the address listed in the records of the sheriff at the time of notice):

Name: See Attached List	Name:
Address:	Address:

Notice is hereby given:

Pursuant to West Virginia Code § 22-6A-16(c), notice is hereby given that the undersigned well operator has developed a planned operation on the surface owner's land for the purpose of drilling a horizontal well on the tract of land as follows:

State:	West Virginia	
County:	Wetzel	
District:	Center /	_
Quadrangle:	Littleton	
Watershed:	Lower West Virginia Fork Fish Creek	

LITEN A NUMERO OR	Easting:	537777.873	1
JTM NAD 83 Northing:		4387423.239	(W
Public Road Access:		CR 7/11	
Generally used farm name:		Denver	

This Notice Shall Include:

Pursuant to West Virginia Code § 22-6A-16(c), this notice shall include: (1)A copy of this code section; (2) The information required to be provided by W. Va. Code § 22-6A-10(b) to a surface owner whose land will be used in conjunction with the drilling of a horizontal well; and (3) A proposed surface use and compensation agreement containing an offer of compensation for damages to the surface affected by oil and gas operations to the extent the damages are compensable under article six-b of this chapter. Additional information related to horizontal drilling may be obtained from the Secretary, at the WV Department of Environmental Protection headquarters, located at 601 57th Street, SE, Charleston, WV 25304 (304-926-0450) or by visiting www.dep.wv.gov/oil-and-gas/pages/default.aspx.

Well Operator:	EQT Production Company	Address:	400 Woodcliff Drive	
Telephone:	724-746-9073		Canonsburg, PA 15317	
Email:	jzavatchan@eqt.com	Facsimile;	412-395-2974	

Oil and Gas Privacy Notice:

The Office of Oil and Gas processes your personal information, such as name, address and telephone number, as part of our regulatory duties. Your personal information may be disclosed to other State agencies or third parties in the normal course of business or as needed to comply with statutory or regulatory requirements, including Freedom of Information Act requests. Our office will appropriately secure your personal information. If you have any questions about our use or your personal information, please contact DEP's Chief Privacy Officer at depprivacyofficer@wv.gov.

Surface Owners (All Disturbance):

Audrey Lavelle /22820 Mountaineer HWY. Littleton, WV 26581 01-16-38

Margo Coman 13886 Convey Rd. Buchanan, MI 49107 01-15-41

Donald D. and Desiree J. Shreve 22385 Mountaineer HWY. Littleton, WV 26581 01-15-40

Donald E. and Misty D. Moore 530 Camp Run Rd. Littleton, WV 26581 01-15-25

 Kevin Pyles
 390 Bear Run Rd. Littleton, WV 26581 01-15-25.2 / 01-15-25.5

Patricia L. Kennedy 390 Bear Run Rd. / Littleton, WV 26581 01-15-38

Thomas Moore and Cora Lynn Childers 73 Moore Lane Colliers, WV 26035 01-15-26

4710303515



WEST VIRGINIA DEPARTMENT OF TRANSPORTATION Division of Highways

1900 Kanawha Boulevard East • Building Five • Room 110 Charleston, West Virginia 25305-0430 • (304) 558-3505

D. Alan Reed, P.E. State Highway Engineer

Jimmy Wriston, P. E. Secretary of Transportation Commissioner of Highways

May 12, 2022

James A. Martin, Chief Office of Oil and Gas Department of Environmental Protection 601 57th Street, SE Charleston, WV 25304

Subject: DOH Permit for the Denver Pad, Wetzel County Denver 5H Well Site

Dear Mr. Martin,

This well site will be accessed from a DOH permit #06-2020-0318 which has been issued to EQT Production Company for access to the State Road for a well site located off Wetzel County Route 7/11 SLS MP 0.13.

This operator is in compliance with §22-6A-20 of the WV Code. Operator has signed a STATEWIDE OIL AND GAS ROAD MAINTENANCE BONDING AGREEMENT and provided the required Bond. This operator is currently in compliance with the DOH OIL AND GAS POLICY dated October 1, 2018. This letter is valid for permitting purposes for one year from the date of this letter.

Very Truly Yours,

Teres K. Clayton

Gary K. Clayton, P.E. Regional Maintenance Engineer Central Office O&G Coordinator

Cc: Becky Shrum EQT Production Company CH, OM, D-6 File

.

Anticipated Frac Additives

Chemical Names and CAS Numbers

<u>Material</u>	Ingredient	CAS Number
Sand (Proppant)	Silica Substrate	14808-60-7
Water	Water	7732-18-5
Hydrochloric Acid (HCl)	Hydrogen Chloride	7647-01-0
Friction Reducer	Copolymer of 2-propenamide	Proprietary
	Petroleum Distillate	64742-47-8
	Oleic Acid Diethanolamide	93-83-4
	Alcohols, C12-16, ethoxylated	68551-12-2
	Ammonium chloride ((NH4)Cl)	12125-02-9
Biocide	Glutaraldehyde	111-30-8
	Alkyl dimethyl benzyl ammonium chloride	68391-01-5
	Didecyl dimethyl ammonium chloride	7173-51-5
、	Non-hazardous substances	Proprietary
Scale Control	Bis(HexaMethylene Triamine Penta(Methylene Phosphonic Acid)(BHMT)	34690-00-1
	Non-hazardous substances	Proprietary
Acid Chelating Agent	Cítric Acid	77-92-9
Corrosion Inhibitor	Methanol	67-56-1
	pyridinium, 1-(phenylmethyl)-, ethyl methyl derivs., chlorides	68909-18-2
	Nonoxynol-9	127087-87-0
	2-ethyl-1-hexanoi	104-76-7
	4-nonylphenyl, ethoxylated	26027-38-3

