

#### west virginia department of environmental protection

Office of Oil and Gas 601 57th Street, S.E. Charleston, WV 25304 (304) 926-0450 fax: (304) 926-0452

Harold D. Ward, Cabinet Secretary www.dep.wv.gov

Tuesday, May 11, 2021 WELL WORK PLUGGING PERMIT Vertical Plugging

CM ENERGY HOLDINGS, LP 200 GEORGE ST. SUITE 4

BECKLEY, WV 25801

Re: Permit approval for 147 47-109-00451-00-00

This well work permit is evidence of permission granted to perform the specified well work at the location described on the attached pages and located on the attached plat, subject to the provisions of Chapter 22 of the West Virginia Code of 1931, as amended, and all rules and regulations promulgated thereunder, and to any additional specific conditions and provisions outlined in the pages attached hereto. Notification shall be given by the operator to the Oil and Gas Inspector at least 24 hours prior to the construction of roads, locations, and/or pits for any permitted work. In addition, the well operator shall notify the same inspector 24 hours before any actual well work is commenced and prior to running and cementing casing. Spills or emergency discharges must be promptly reported by the operator to 1-800-642-3074 and to the Oil and Gas Inspector.

Upon completion of the plugging well work, the above named operator will reclaim the site according to the provisions of WV Code 22-6-30. Please be advised that form WR-38, Affidavit of Plugging and Filling Well, is to be submitted to this office within 90 days of completion of permitted well work, as should form WR-34 Discharge Monitoring Report within 30 days of discharge of pits, if applicable. Failure to abide by all statutory and regulatory provisions governing all duties and operations hereunder may result in suspension or revocation of this permit and, in addition, may result in civil and/or criminal penalties being imposed upon the operators.

Per 35 CSR 4-5.2.g this permit will expire in two (2) years from the issue date unless permitted well work is commenced. If there are any questions, please feel free to contact me at (304) 926-0450.

James A. Martin Chief

Operator's Well Number: 147

Farm Name: RITTER, W. M. LMBR. CO.

U.S. WELL NUMBER: 47-109-00451-00-00

Vertical Plugging
Date Issued: 5/11/2021



#### **PERMIT CONDITIONS**

West Virginia Code §22-6-11 allows the Office of Oil and Gas to place specific conditions upon this permit. Permit conditions have the same effect as law. <u>Failure to adhere to the specified permit conditions may result in enforcement action.</u>

#### **CONDITIONS**

- 1. All pits must be lined with a minimum of 20 mil thickness synthetic liner.
- 2. In the event of an accident or explosion causing loss of life or serious personal injury in or about the well or while working on the well, the well operator or its contractor shall give notice, stating the particulars of the accident or explosion, to the oil and gas inspector and the Chief within twenty-four (24) hours.
- 3. Well work activities shall not constitute a hazard to the safety of persons.

## 47109004516

1) Date February 1	, 2021
2)Operator's	
Well No. Ritter Lumbe	er Co. 147
3) API Well No. 47	- 109 - 00451

# STATE OF WEST VIRGINIA DEPARTMENT OF ENVIRONMENTAL PROTECTION OFFICE OF OIL AND GAS

5)	Location: Elevation 1971.78 ft	Watershed Big Cul	Creek	
	District Clear Fork	144	Quadrangle Oceana	
()	Well Operator CM Energy Holdings, LP		No. 10-st.	
,	Address 200 George Street, Suite 4	7) Designated Age		
	Beckley, WV 25801	Addre	Beckley, WV 25801	
)	Oil and Gas Inspector to be notified Name Gary Kennedy		well Service, Inc	
	Address 66 Old Church Lane	Address P	0.0.40	
		Address P.O. Box40 Huevsville KY 41640		
	Pipestem, WV 25979  Work Order: The work order for the man	Н	ueysville, KY 41640	
5	Work Order: The work order for the man	Н	ueysville, KY 41640	
1)	Work Order: The work order for the man	Н	ueysville, KY 41640	
1)	Work Order: The work order for the man	Н	ueysville, KY 41640	
3)	Work Order: The work order for the man	Н	ueysville, KY 41640	
(5)	Work Order: The work order for the man	Н	ueysville, KY 41640	
( )	Work Order: The work order for the man	Н	ueysville, KY 41640	

Well # WYO-451 API 42-109-00451 Elevation- 1961.38' Coal- 98' Water- 180'

Gas- 1319' 3180' 3388'

Oil Show- none listed TD- 4068'

Casing Schedule-

16" @ 23' 13 3/8" @ 134' 10 ¾" @ 610' 8 5/8" @ 2567' 7" @ 3201'

- Notify inspector, Gary Kennedy, at least 48 hrs prior to commencing plugging operations.
- 2) Move in rig up. Check TD. TIH with tubing to 4050'. Pump 6% gel to kill well, 20bbl minimum. Set 135' cement plug 4050' 3915' (Berea). TOOH with tubing to 3388', WOC, tag TOC, add cement as needed.
- Pump 20bbl of 6% gel. Set 287' cement plug from 3388' 3101 (gas show / 7" casing seat). WOC. Tag TOC, add cement as needed. TOOH with tubing.
- 4) Free point 7" casing. Cut @ free point, TOOH. TIH with tubing to casing cut, set 100' cement plug, 50' in / 50' out of casing cut.
- 5) TOOH with tubing to 2617', pump 30bbl 6% gel. Set 100' cement plug 2617' 2517' (8 5/8" casing seat). WOC, tag TOC, add cement as needed. TOOH with tubing.
- 6) Free point 8 5/8" casing, cut @ free point, TOOH. TIH with tubing to casing cut, set 100' cement plug, 50' in / 50' out across casing cut.
- 7) TIH with tubing to 1961'. Pump 50bbl 6% gel. Set 100' cement plug 1961' 1861' (elevation). WOC, tag TOC, add cement as needed.
- 8) TOOH with tubing to 1319' pump 35bbl 6%. Set 100' cement plug 1319' 1219' (gas show 1319'). WOC, tag TOC, add cement as needed.
- 9) TOOH with tubing to 680', circulate hole with 6% gel. Pump 100' cement plug from 660' 560' (10 ¾" casing seat). TOOH with tubing, WOC, tag TOC, add cement as needed.
- 10) Free point 10 3/2" casing. Cut @ free point, TOOH. Perforate 13 3/8" casing @ 100' / 75'.
- 11) TIH with tubing to casing cut. Pump 100' cement plug, 50' in / 50' out across of casing cut. WOC, tag TOC, add cement as needed.
- 12) TOOH with tubing to 230'. Set cement plug from 230' to surface (water @ 180' / coal @ 98'). TOOH with tubing. Top off with cement as needed. Install monument to WV DEP specs.

det

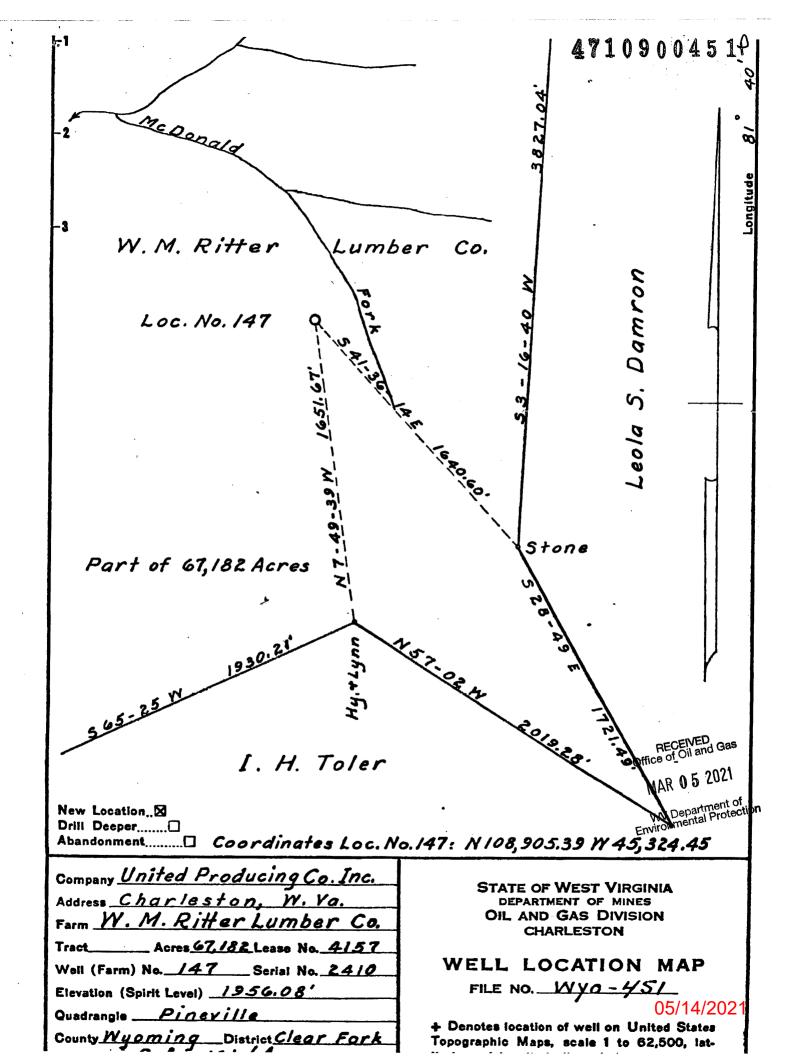
### WELL RECORD

47109004510

Permit No. W10-1151			Oil or G	as Well Gas
Company UNITED PRODUCING COMPANY, INC.  Address Box 1913, Charleston 27, W. Va.	Casing and Tubing	Used in Drilling	Left in Well	Packers
Farm W. M. Ritter Lumber Company Acres 67, 182  Location (waters) McDonald Fork of Big Cub Creek  Well No. 117 (2110) Elev 1961.38 DE  District. Clear Fork County Wyoming	Size 7 16." 13.3/8"	231	23 ! 13 !!	Kind of Packer Bottom
District Clear Fork County Wyoming  The surface of tract is owned in fee by W. M. Ritter Lumber  Co., 115 East Rich St. Address Columbus 15, Ohio	10 <u>3/4"</u> 85/8"	610° 2567°	6101 25671	Size of 10 3/4"
Mineral rights are owned by Same Address	6% 7" OD 5 8/16	3201'	3201'	Depth set 610:
Drilling commenced October 5, 1955  Drilling completed January 25, 1956  Date Shot 1/26/56 From 4019' To 4059'	8 2 Liners Used			Perf. bottom Perf. top
With 200 qts. nitroglycerine  Open Flow 31 /10ths Water in 2 Inch	Intel® Obet			Perf. bottom
/10ths Mere. in Inch Volume 235,000 Cu. Ft. Rock Pressure 765 the 96 har		nted 8 5/8		No. Ft. 10-7-55 Date 12-6-55
Rock Pressure 765 lbs. 96 hrs.  Oil bbls., 1st 24 hrs.  Fresh water 160 feet feet		ncountered		FEET 48 INCHES
Salt water feet feet		•		FEET INCHES
Formation Color Hard or Soft Top	Bottom	Oil, Gas or Water	Depth Found	Remarks

Formation	Color	Hard or Soft	Тор	Bottom	Oil, Gas or Water	Depth Found	Remarks
Slate		,	0	94			
Coal	·		94	98			
Slate			98	180	Water	1601	1 bbl. per hr
Sand			180	202			•
Slate			202	290			
Sand		Ì	290	360		•	
late			360	604	1		
en d			604	624		ļ	
Slate			624	785			Į.
and			785	837	1	İ	
late			837	935		1	
and			935	1050			
late		·	1050	1070		Ì	
and	•		1070	1153			
late		İ	1153	1187			
and			1187	1485	Oas	13191	
late			1485	1490		1	
and	·		1490	1923			ECEIVED Gas
late		İ	1923	1930	}	F	er Oil and Gas
and		•	1930	2028		Office	AR 0 5 2021
late			2028	2038		\ \ \ \ \ \ \ \ \ \ \ \ \ \ \ \ \ \ \	LR 05 LUCI
and			2038	2076,		. W	V Department of onmental Protection
late		•	2076	2110		\A	V Department Protection
and			2110	2165		Envi	onmenta
late			2165	2190	<b> </b>		
and			2190	2278			
late		,	2278	2339		171314152	
and			2339	2375		(ICIO) ON ON	
ed Rock			2375	2101			.m\ 2 <b>X</b>
and .			2401	2503			•
ed Rock			2503	2520		ا پيسم مسرو و و اياد در در سه	,
late			2520	2545		J	
ime	•		2545	2590	i.		)5/14/2021 (
ed Rock	I		2590	2596		5 (5), \$1 (a)	C
i.me			2596	2640			Ĺ
1		r J	ا منتم ا	a/1 m	1 '1	l	~ <i>&gt;</i>

Sand Slate & Shell Little Lime Slate Big Lime Injun Sand Lime Lime Slate & Shell Shale Berea Sand Slate TOTAL DEPTH		Gritty	2923 2960 3016 3080 3100 3150 3510 3620 3651 1000 1019	2960 3016 3080 3100 3150 3540 3654 4000 4059 4068	Gas Gas	47109 31801 33881	show show
						ı	
·					•		
						1	-
	*		,		1 1 1	. ^	ENED Gas Oil and Gas O 5 2021 Department of mental Protection
• 1 1 1 1 1 1 1 1 1 1 1 1 1 1 1 1 1 1 1							05/14/2021



Proposed Revegetation Trea	atment: Acres Disturbed 1 +/-	Preveg etation p	ьн
Lime 3	Tons/acre or to correct to pH	6.5	
Fertilizer type 10-	-20-20 or equivalent		
Fertilizer amount	650lb	s/acre	
Mulch 2	Tons/a	cre	
		Mixtures	
	emporary	Perma	nent
Seed Type	lbs/acre	Seed Type	lbs/acre
Red Fescue	40	Red Fescue	15
Alsike	5	Alsike	5
Annual Rye	. 15		
N	Any Kungl		
Plan Approved by:	they know		
Comments:		-	
itle: Inspector		Date: 4/9/2(	

00451

WW-4A Revised 6-07

1) Date:	February 1, 2021	
2) Operator	's Well Number	
Ritter Lumber Co.	147	

109

STATE OF WEST VIRGINIA
DEPARTMENT OF ENVIRONMENTAL PROTECTION, OFFICE OF OIL AND GAS
NOTICE OF APPLICATION TO PLUG AND ABANDON A WELL

3) API Well No.: 47 -

(a) Name Address		5) (a) Coal Operato Name	
Address	Lyme Mountaineer Timberlands I, LLC 23 South Main Street	Name Address	CM Energy Operations, LP 200 George Street, Suite 4
	Hanover, NH 03755	Address	Beckley, WV 25801
(b) Name	Tianover, Ni i 60730	(b) Coal Ox	wner(s) with Declaration
Address	-	Name	WPP, LLC
Address		Address	5260 Irwin Road
	-		Huntington, WV 25705
(c) Name		Name	Training of , 777 20700
Address	-	Address	•
Tituress	·		
Inspector	Gary Kennedy	(c) Coal Le	ssee with Declaration
Address	66 Old Church Lane	Name	CM Energy Operations, LP
	Pipestem, WV 25979	Address	200 George Street, Suite 4
Telephone	304-382-8402		Beckley, WV 25801
	ou are not required to take any action at all.		
Take notice accompanyi Protection, the Applica	e that under Chapter 22-6 of the West Virgin ing documents for a permit to plug and aban with respect to the well at the location descr	nia Code, the undersigned well don a well with the Chief of the ribed on the attached Applicat sistered or certified mail or de	he Office of Oil and Gas, West Virginia Department of Environmental ion and depicted on the attached Form WW-6. Copies of this Notice,
Take notice accompanyi Protection, the Applica	e that under Chapter 22-6 of the West Virgin ing documents for a permit to plug and aban with respect to the well at the location descr ation, and the plat have been mailed by reg	nia Code, the undersigned well idon a well with the Chief of the ribed on the attached Applicat sistered or certified mail or de r delivery to the Chief.	operator proposes to file or has filed this Notice and Application and he Office of Oil and Gas, West Virginia Department of Environmental ion and depicted on the attached Form WW-6. Copies of this Notice, slivered by hand to the person(s) named above (or by publication in
Take notice accompany Protection, the Applica certain circu	e that under Chapter 22-6 of the West Virgining documents for a permit to plug and aban with respect to the well at the location descration, and the plat have been mailed by regumstances) on or before the day of mailing of Well Oper By:	nia Code, the undersigned well idon a well with the Chief of the ribed on the attached Applicat sistered or certified mail or de r delivery to the Chief.	operator proposes to file or has filed this Notice and Application and he Office of Oil and Gas, West Virginia Department of Environmental ion and depicted on the attached Form WW-6. Copies of this Notice, slivered by hand to the person(s) named above (or by publication in
Take notice accompany Protection, the Applica certain circu	e that under Chapter 22-6 of the West Virgining documents for a permit to plug and aban with respect to the well at the location descrition, and the plat have been mailed by regumstances) on or before the day of mailing of Well Open  Well Open  By:  HARLES COX  Lts:	nia Code, the undersigned well idon a well with the Chief of the ribed on the attached Applicate istered or certified mail or dear or delivery to the Chief.	operator proposes to file or has filed this Notice and Application and he Office of Oil and Gas. West Virginia Department of Environmental ion and depicted on the attached Form WW-6. Copies of this Notice, slivered by hand to the person(s) named above (or by publication in
Take notice accompany Protection, the Applica certain circu	e that under Chapter 22-6 of the West Virgining documents for a permit to plug and aban with respect to the well at the location descrition, and the plat have been mailed by regumstances) on or before the day of mailing of Well Oper By:  HARLES COX Public Official Seal and West Virginia  Address	nia Code, the undersigned well idon a well with the Chief of the ribed on the attached Applicat gistered or certified mail or de r delivery to the Chief.  CM Energy Holdings, Jim Higgins	operator proposes to file or has filed this Notice and Application and he Office of Oil and Gas, West Virginia Department of Environmental ion and depicted on the attached Form WW-6. Copies of this Notice, elivered by hand to the person(s) named above (or by publication in
Take notice accompany Protection, the Applica certain circu	e that under Chapter 22-6 of the West Virgining documents for a permit to plug and aban with respect to the well at the location description, and the plat have been mailed by regumstances) on or before the day of mailing of Well Oper By:  HARLES COX Public Official Seal of West Virginia Expires Dec 14, 2022.	nia Code, the undersigned well idon a well with the Chief of the initial on the attached Applicat gistered or certified mail or de r delivery to the Chief.  CM Energy Holdings,  Jim Higgins  Designated Agent 200 George Street, S  Beckley, WV 25801	operator proposes to file or has filed this Notice and Application and he Office of Oil and Gas, West Virginia Department of Environmental ion and depicted on the attached Form WW-6. Copies of this Notice, elivered by hand to the person(s) named above (or by publication in
Take notice accompany Protection, the Applica certain circu	e that under Chapter 22-6 of the West Virgining documents for a permit to plug and aban with respect to the well at the location description, and the plat have been mailed by regumstances) on or before the day of mailing of Well Oper By:  HARLES COX Public Official Seal of West Virginia Expires Dec 14, 2022  Address	nia Code, the undersigned well idon a well with the Chief of the initial on the attached Applicat gistered or certified mail or de r delivery to the Chief.  CM Energy Holdings,  Jim Higgins  Designated Agent 200 George Street, S  Beckley, WV 25801	operator proposes to file or has filed this Notice and Application and he Office of Oil and Gas, West Virginia Department of Environmental ion and depicted on the attached Form WW-6. Copies of this Notice, elivered by hand to the person(s) named above (or by publication in
Take notice accompany Protection, the Applica certain circu	e that under Chapter 22-6 of the West Virgining documents for a permit to plug and aban with respect to the well at the location description, and the plat have been mailed by regumstances) on or before the day of mailing of Well Oper By:  HARLES COX Public Official Seal of West Virginia Expires Dec 14, 2022.	nia Code, the undersigned well idon a well with the Chief of the initial on the attached Applicat gistered or certified mail or de r delivery to the Chief.  CM Energy Holdings,  Jim Higgins  Designated Agent 200 George Street, S  Beckley, WV 25801	operator proposes to file or has filed this Notice and Application and he Office of Oil and Gas, West Virginia Department of Environmental ion and depicted on the attached Form WW-6. Copies of this Notice, elivered by hand to the person(s) named above (or by publication in
Take notice accompany Protection, the Applica certain circulary State My Comm. 502 Sullivan	with respect to the well at the location description, and the plat have been mailed by regumstances) on or before the day of mailing of Well Oper By:  ARLES COX Public Official Seal at the Oper By: Address Expires Dec 14, 2022 Rd Beaver WV 25813  Telephone	nia Code, the undersigned well don a well with the Chief of the ribed on the attached Applicat gistered or certified mail or de r delivery to the Chief.  CM Energy Holdings,  Jim Higgins  Designated Agent  200 George Street, S  Beckley, WV 25801  681-207-7393 ext 4	operator proposes to file or has filed this Notice and Application and he Office of Oil and Gas, West Virginia Department of Environmental ion and depicted on the attached Form WW-6. Copies of this Notice, slivered by hand to the person(s) named above (or by publication in LP  LP  ARECEIVED  RECEIVED  Grice of Oil and Ga
Take notice accompany Protection, the Applica certain circu	with respect to the well at the location description, and the plat have been mailed by regumstances) on or before the day of mailing of Well Oper By:  HARLES COX Public Official Seal of West Virginia Expires Dec 14, 2022 Rd Beaver WV 25313  Telephone	nia Code, the undersigned well idon a well with the Chief of the initial on the attached Applicat gistered or certified mail or de r delivery to the Chief.  CM Energy Holdings,  Jim Higgins  Designated Agent 200 George Street, S  Beckley, WV 25801	operator proposes to file or has filed this Notice and Application and he Office of Oil and Gas, West Virginia Department of Environmental ion and depicted on the attached Form WW-6. Copies of this Notice, slivered by hand to the person(s) named above (or by publication in LP
Take notice accompany Protection, the Applica certain circu	with respect to the well at the location description, and the plat have been mailed by regumstances) on or before the day of mailing of the West Virginia and the plat have been mailed by regumstances) on or before the day of mailing of the Well Oper By:    Well Oper By:	nia Code, the undersigned well don a well with the Chief of the ribed on the attached Applicat gistered or certified mail or de r delivery to the Chief.  CM Energy Holdings,  Jim Higgins  Designated Agent  200 George Street, S  Beckley, WV 25801  681-207-7393 ext 4	operator proposes to file or has filed this Notice and Application and the Office of Oil and Gas, West Virginia Department of Environmental ion and depicted on the attached Form WW-6. Copies of this Notice, clivered by hand to the person(s) named above (or by publication in LP  LP  Authorized The Authorized Confice of Oil and Games and Company and Comp

The Office of Oil and Gas processes your personal information, such as name, address and phone number, as a part of our regulatory duties. Your personal information may be disclosed to other State agencies or third parties in the normal course of business or as needed to comply with statutory or regulatory requirements, including Freedom of Information Act requests. Our office will appropriately secure your personal information. If you have any questions about our use of your personal information, please contact DEP's Chief Privacy Officer at <a href="deepprivacyoffier@wv.gov">depprivacyoffier@wv.gov</a>.

U.S. Postal Service™ CERTIFIED MAIL® RECEIPT 2960 \$3.60 0306 12 2140 0000 Certified Mail Restricted Delivery \$0.00 Here Adult Signature Required 8
Adult Signature Restricted Delivery 8 \$0.00 \$2.20 03/01/2021 #8.65 2016 Huntington, wv 25705

U.S. Postal Service <sup>™</sup> CERTIFIED MAIL® REC	CEIPT
For delivery information, visit our websit	le at www.usps.com .
Hanover NIL 08755	USE
Certified Mail Fee \$3.50	0306 12
Return Receipt (hardcopy) 8 \$0.101     Return Receipt (electronic) 8 \$0.101     Certified Mail Restricted Delivery 9 \$0.00     Adult Signature Required     Adult Signature Restricted Delivery 9 \$0.00	Postmarit Here
Postage \$2.20 Total Postage and Feee \$ \$8.65	03/01/2021
In Sent TO LYME MT LLC Sheet and AD, NO. or PO BOX NO.  23 South Main St City, Space, 219-18	- Street de le
PS Form 3800, April 2015 PS. 7590-7, 090-704"	3755 See Reverse for Instructions

Office of Oil and Gas

MAR 0 5 2021

WV Department of Environmental Protection

## 47109004510

#### SURFACE OWNER WAIVER

Operator's Well Number API NO. 47-109-00451

Ritter Lumber Co. 147

#### INSTRUCTIONS TO SURFACE OWNERS NAMED ON PAGE WW4-A

The well operator named on page WW-4A is applying for a permit from the State to plug and abandon a well. (Note: If the surface tract is owned by more than three persons, then these materials were served on you because your name appeared on the Sheriff's tax ticket on the land or because you actually occupy the surface tract. In either case, you may be the only owner who will actually receive these materials.) See Chapter 22 of the West Virginia Code. Well work permits are valid for 24 months. If you do not own any interest in the surface tract, please forward these materials to the true owner immediately if you know who it is. Also, please notify the well operator and the Office of Oil and Gas.

## NOTE: YOU ARE NOT REQUIRED TO FILE ANY COMMENT. WHERE TO FILE COMMENTS AND OBTAIN ADDITIONAL INFORMATION:

Chief, Office of Oil and Gas Department of Environmental Protection 601 57th St. SE Charleston, WV 25304 (304) 926-0450

Time Limits and methods for filing comments. The law requires these materials to be served on or before the date the operator files his Application. You have FIVE (5) DAYS after the filing date to file your comments. Comments must be filed in person or received in the mail by the Chief's office by the time stated above. You may call the Chief's office to be sure of the date. Check with your postmaster to ensure adequate delivery time or to arrange special expedited handling. If you have been contacted by the well operator and you have signed a "voluntary statement of no objection" to the planned work described in these materials, then the permit may be issued at any time.

Comments must be in writing. Your comments must include your name, address and telephone number, the well operator's name and well number and the approximate location of the proposed well site including district and county from the application. You may add other documents, such as sketches, maps or photographs to support your comments.

The Chief has the power to deny or condition a well work permit based on comments on the following grounds:

- 1) The proposed well work will constitute a hazard to the safety of persons.
- 2) The soil erosion and sediment control plan is not adequate or effective;
- 3) Damage would occur to publicly owned lands or resources;
- 4) The proposed well work fails to protect fresh water sources or supplies;
- 5) The applicant has committed a substantial violation of a previous permit or a substantial violation of one or more of the rules promulgated under Chapter 22, and has failed to abate or seek review of the violation...".

If you want a copy of the permit as it is issued or a copy of the order denying the permit pour should request a copy from the Chief.

should request a copy from the Chief.	Office of Oil 2
VOLUNTARY STATEMEN	T OF NO OBJECTION MAR 0 5 2021
I hereby state that I have read the instructions to su	rface owners and that I have received copies of a Noticent of
and Application For A Permit To Plug And Abandon on Form	rface owners and that I have received copies of a Noticent of as WW-4A and WW-4B, and a survey plat. WN Departmental Protection
	ned work described in these materials, and I have no
FOR EXECUTION BY A NATURAL PERSON ETC.	FOR EXECUTION BY A CORPORATION,

EIC.		Date	Name	Lvme Mountainee	Timberlands I, LLC
	Signature	Date	By Its		Date
			105	Signature	05/14/2021

47-109-00451	
Ritter Lumber Co. 147	

#### INSTRUCTIONS TO COAL OPERATORS OWNERS AND LESSEE

The well operator named on the obverse side of WW-4 (B) is about to abandon the well described in the enclosed materials and will commence the work of plugging and abandoning said well on the date the inspector is notified. Which date shall not be less then five days after the day on which this notice and application so mailed is received, or in due course should be received by the Department of Environmental Protection Office of Oil & Gas.

This notice and application is given to you in order that your respective representatives may be present at the plugging and filling of said well. You are further notified that whether you are represented or not the operator will proceed to plug and fill said well in the manner required by Section 24, Article 6, Chapter 22 of the Code and given in detail on obverse side of this application.

NOTE: If you wish this well to be plugged according to 22-6-24(d) then as per Regulation 35CSR4-13.9 you must complete and return to this office on form OB-16 "Request by Coal Operator, Owner, or Lessee for plugging" prior to the issuance of this plugging permit.

# The undersigned coal operator X / owner / lessee X / of the coal under this well location has examined this proposed plugging work order. The undersigned has no objection to the work proposed to be done at this location, provided, the well operator has complied with all applicable requirements of the West Virginia Code and the governing regulations. Date: 2/8/2/ By: Jim Higgins Its Chief Engineer TECENED Gas Office of Oil and G

WW-4B

API No.	<i>47</i> -109-00451 <i>₹</i>	P	
Farm Name			
Well No.	Ritter Lumber Co. 147		

#### INSTRUCTIONS TO COAL OPERATORS OWNERS AND LESSEE

The well operator named on the obverse side of WW-4 (B) is about to abandon the well described in the enclosed materials and will commence the work of plugging and abandoning said well on the date the inspector is notified. Which date shall not be less then five days after the day on which this notice and application so mailed is received, or in due course should be received by the Department of Environmental Protection Office of Oil & Gas.

This notice and application is given to you in order that your respective representatives may be present at the plugging and filling of said well. You are further notified that whether you are represented or not the operator will proceed to plug and fill said well in the manner required by Section 24, Article 6, Chapter 22 of the Code and given in detail on obverse side of this application.

NOTE: If you wish this well to be plugged according to 22-6-24(d) then as per Regulation 35CSR4-13.9 you must complete and return to this office on form OB-16 "Request by Coal Operator, Owner, or Lessee for plugging" prior to the issuance of this plugging permit.

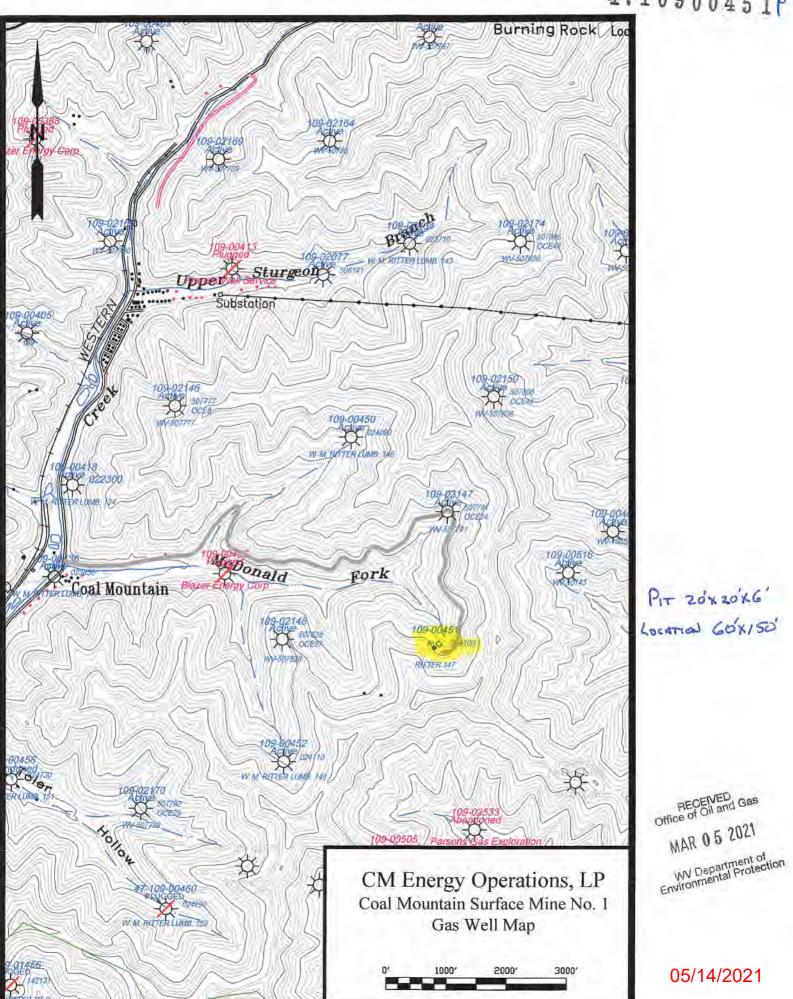
WAIVER				
has examined this proposed pl	perator/ owner X/ lessee/ of the coal under this well location gging work order. The undersigned has no objection to the work proposed to be the well operator has complied with all applicable requirements of the West g regulations.			
Date:	WPP, LLC			
	By:			
	Its			
	Environnie			

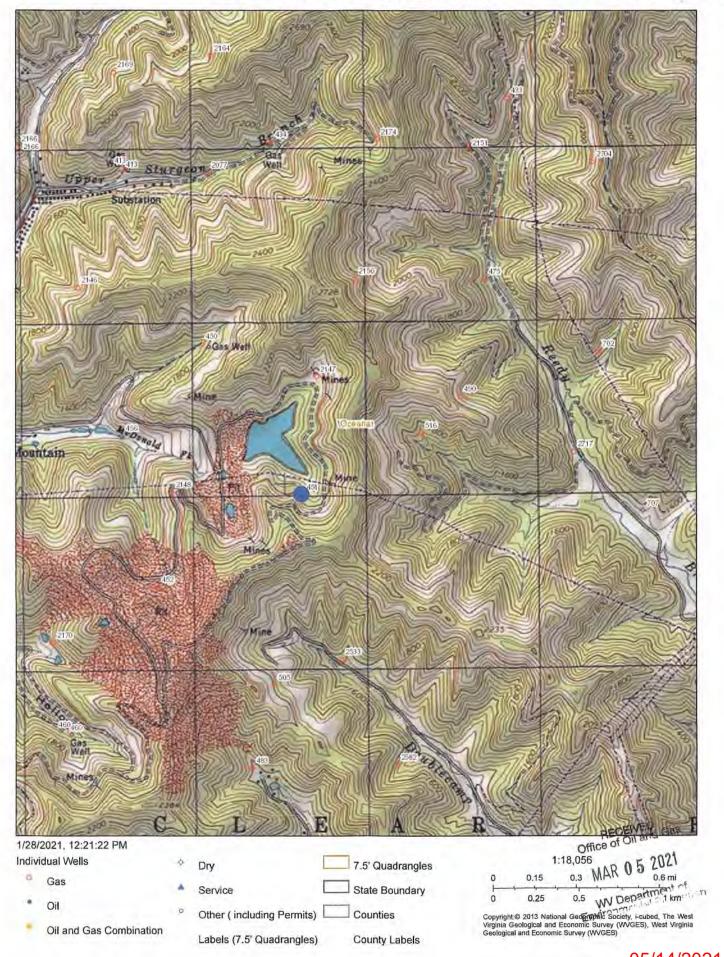
API Number 47 - 109 \_\_00451 Operator's Well No. Bitter 147

# STATE OF WEST VIRGINIA DEPARTMENT OF ENVIRONMENTAL PROTECTION OFFICE OF OIL AND GAS

FLUIDS/ CUTTINGS DISPOSAL & RECLAMATION PLAN

Operator Name_CM Energy Holdings LP OP Code	
Watershed (HUC 10) Buffalo Creek-Guyandotte River Quadrangle Oceana	
Do you anticipate using more than 5,000 bbls of water to complete the proposed well work? Yes No 🗸	1
Will a pit be used? Yes V No No	
If so, please describe anticipated pit waste: fresh water	
Will a synthetic liner be used in the pit? Yes ✓ No ☐ If so, what ml.? 20	
Proposed Disposal Method For Treated Pit Wastes:	
Land Application (if selected provide a completed form WW-9-CPP) Underground Injection (UIC Permit Number	
Reuse (at API NumberOff Site Disposal (Supply form WW-9 for disposal location)	)
Other (Explain Any fluid recovered will be hauled to a core tank battery and disposed of properly)	Jake
Will closed loop systembe used? If so, describe: no	
Drilling medium anticipated for this well (vertical and horizontal)? Air, freshwater, oil based, etc. freshwater	
-If oil based, what type? Synthetic, petroleum, etc.	
Additives to be used in drilling medium? n/a	
Drill cuttings disposalmethod? Leave in pit, landfill, removed offsite, etc. n/a	
-If left in pit and plan to solidify what medium will be used? (cement, lime, sawdust)	
-Landfill or offsite name/permit number?	-
Permittee shall provide written notice to the Office of Oil and Cas of any load of drill cuttings or associated waste rejection and the permittee shall also where it was properly disposed.	cted at any o disclose
I certify that I understand and agree to the terms and conditions of the GENERAL WATER POLLUTION PLON April 1, 2016, by the Office of Oil and Cas of the West Virginia Department of Environmental Protection. I under provisions of the permit are enforceable by law. Violations of any term or condition of the general permit and/or other or regulation can lead to enforcement action.  I certify under penalty of law that I have personally examined and am familiar with the information subapplication form and all attachments thereto and that, based on my inquiry of those individuals immediately responsible the information. I believe that the information is true, accurate, and complete. I am aware that there are significant submitting false information, including the possibility of fine or imprisonment.  Company Official Signature  Company Official Signature	erstand that the applicable law omitted on this le for o btaining
Company Official (Typed Name) James C Higgins, II	
Company Official Title Designated Agent	
Subscribed and swom before me this 86h day of February . 20 21	
My commission expires Dec 14, 2022	CHARLES COX Notan, Public Office Sea State of West Virginia y Domini Exposes Dec 14, 2027 Survivan Po Basilian WV 25813







# West Virginia Department of Environmental Protection Office of Oil and Gas

WELLL	OCATION FURNI: GPS	
API: 47-109-00451-00	WELL NO.: 1153	3398
FARM NAME: W.M. Ritte	er Lumber Company	
RESPONSIBLE PARTY NAME	CM Energy Holdings, L	_P
	DISTRICT: Clear F	
QUADRANGLE: Oceana		
SURFACE OWNER: CM Er	nergy Holdings, LP	
ROYALTY OWNER: CM E	nergy Holdings, LP	
UTM GPS NORTHING: 4,168	3,973.09	1971)
UTM GPS EASTING: 437,64	GPS ELEVATION:	
preparing a new well location plat above well. The Office of Oil and the following requirements:	d:	umber on the at do not meet
	-Time Differential X	TATIVED, COS
Mapping Grade GPS: Po	ost Processed Differential	Office of Oil and Gas
Re	eal-Time Differential	MAR 0 5 2021
I the undersigned, hereby certify the belief and shows all the information prescribed by the Office of Oil and		vledge and Environments sued and
Jun Higgins Signature	Chief Engineer Title	2/8/2021 Date