

west virginia department of environmental protection

Office of Oil and Gas 601 57<sup>th</sup> Street, S.E. Charleston, WV 25304 (304) 926-0450 fax: (304) 926-0452

Harold D. Ward, Cabinet Secretary www.dep.wv.gov

Monday, February 1, 2021 WELL WORK PLUGGING PERMIT Vertical Plugging

WOLF RUN MINING LLC 100 TYGART DR GRAFTON, WV 26354

Re: Permit approval for 1-1574-U 47-001-01337-00-00

This well work permit is evidence of permission granted to perform the specified well work at the location described on the attached pages and located on the attached plat, subject to the provisions of Chapter 22 of the West Virginia Code of 1931, as amended, and all rules and regulations promulgated thereunder, and to any additional specific conditions and provisions outlined in the pages attached hereto. Notification shall be given by the operator to the Oil and Gas Inspector at least 24 hours prior to the construction of roads, locations, and/or pits for any permitted work. In addition, the well operator shall notify the same inspector 24 hours before any actual well work is commenced and prior to running and cementing casing. Spills or emergency discharges must be promptly reported by the operator to 1-800-642-3074 and to the Oil and Gas Inspector.

Upon completion of the plugging well work, the above named operator will reclaim the site according to the provisions of WV Code 22-6-30. Please be advised that form WR-38, Affidavit of Plugging and Filling Well, is to be submitted to this office within 90 days of completion of permitted well work, as should form WR-34 Discharge Monitoring Report within 30 days of discharge of pits, if applicable. Failure to abide by all statutory and regulatory provisions governing all duties and operations hereunder may result in suspension or revocation of this permit and, in addition, may result in civil and/or criminal penalties being imposed upon the operators.

Per 35 CSR 4-5.2.g this permit will expire in two (2) years from the issue date unless permitted well work is commenced. If there are any questions, please feel free to contact me at (304) 926-0450.

James A. Martin Chief

Operator's Well Number: 1-1574-U Farm Name: MARKS, O. T. - HEIRS U.S. WELL NUMBER: 47-001-01337-00-00 Vertical Plugging Date Issued: 2/1/2021

Promoting a healthy environment.

# **PERMIT CONDITIONS**

West Virginia Code § 22-6-11 allows the Office of Oil and Gas to place specific conditions upon this permit. Permit conditions have the same effect as law. <u>Failure to adhere to the specified</u> permit conditions may result in enforcement action.

# CONDITIONS

- 1. All pits must be lined with a minimum of 20 mil thickness synthetic liner.
- 2. In the event of an accident or explosion causing loss of life or serious personal injury in or about the well or while working on the well, the well operator or its contractor shall give notice, stating the particulars of the accident or explosion, to the oil and gas inspector and the Chief within twenty-four (24) hours.
- 3. Well work activities shall not constitute a hazard to the safety of persons.

VW-4	1B	1) Date January 5	, 2021
lev.	. 2/01	2) Operator's	
		Well No. 1574	
		3) API Well No. <u>47-00</u>	101337
	DEPARTMENT OF ENV	WEST VIRGINIA IRONMENTAL PROTECTION 'OIL AND GAS	
	APPLICATION FOR A PE	RMIT TO PLUG AND ABANDON	
)	Well Type: Oil/ Gas/ Liqu:	id injection/ Waste disposal	/
	(If "Gas, Production or U	nderground storage) Deep	/ Shallow)
5)	Location: Elevation 1432'	Watershed Simpson Creek	
2	District Pleasant	County Barbour Quadrangle Phi	lippi (545)
)	Well Operator Wolf Run Mining LLC	7)Designated Agent Charles E. Duc	kworth
	Address 100 Tygart Drive	Address 100 Tygart Driv	
	Grafton, WV 26354	Grafton, WV 26	5
3)	Oil and Gas Inspector to be notified	9) Plugging Contractor	
	Name Sam Ward	Name Coastal Drilling East, LLC	>
	Address P.O. Box 2327	Address 130 Meadows Ridge F	Road
	Buckhannon, WV 26201	Mt Morris PA 15349	

10) Work Order: The work order for the manner of plugging this well is as follows: See Exhibit Nos. 1 and 2 and MSHA101-C Exemption

Wolf Run Mining LLC (47-001-00288) Sentinel Mine (MSHA ID# 46-04168) MSHA 101-C Docket No. M-2012-002-C

RECEIVED Office of Oil and Gas

47-001-01337P

JAN 22

WV Department of Environmental Protection

Appropriate coal seam top = LK Seam = 839.57'

Approximate coal seam bottom = LK Seam = 844.76'

Notification must be given to the district oil and gas inspector 24 hours before permitted work can commence.

Work order approved by inspector

Wenter Date 1/21/2021

WELL TRANSFER 1/26/2021 **EXHIBIT NO. 1** 

From the experience and technology developed since 1970 in plugging oil and gas wells for mining through, Wolf Run Mining LLC will utilize the following method to plug all future wells.

### SOLID PLUG METHOD

- \* a) If active well: clean out to total depth and plug back according to state regulations to a minimum of 200 feet below lowest minable coal seam.
  - b) If abandoned well: clean out to first plug 200 feet below lowest minable coal seam.
  - c) Circulate through tubing or drill steel an expanding cement plug from a minimum of 200 feet below minable coal seam to a point 100 feet above minable coal.

OF 7 4300'

Circulate through tubing or drill steel from 100 feet above coal seam to surface.

A monument will be installed with API No. and stating "solid plug".



- FROM CEMENT BOUD LOG.
- · CUT & REMOVE FARE 41/2" CASING.
- . CENENT FAON CASING OUT TO 200' BELOW LOWEST MINEADLE COAL. (PROBABLY UP IN 85/8" CASING)

RECEIVED Office of Oil and Gas

QNM

JAN 22

5DW 1/21/2021

47-001-01337P



EXHIBIT No. 2

Coastal Drilling East LLC . 130 Meadow Ridge Road, Mt. Morris, PA 15349

Phone 304-296-1120 Fax 304-413-0061

"A Shaft Drillers International Company"

05/26/2016

Mr. Chuck Duckworth Gas Well & Property Manager Arch Coal, Inc. – Leer Mine Complex 100 Tygart Drive Grafton, WV 26354

Mr. Duckworth,

Below is the proposed plugging plan we discussed that can be used on wells similar to the wells we have been plugging for the last few years.

RECEIVED Office of Oil and Gas

JAN 22

### Plugging Plan

- Move to site, rig up, mix mud, drill rathole
- Attempt to clean out well to original total depth (TD).
- Run cement bond log on 4 ½" casing to determine top of cement.
- Set bottom hole cement plug as required by the WV DEP from TD to top of cement determined by the bond log.
- Tag top of bottom hole plug to insure plug is at correct depth. Re-cement if necessary.
- Cut and pull 4 1/2" casing from the free point determined by the bond log.
- Clean out wellbore to top of remaining 4 <sup>1</sup>/<sub>2</sub>" casing
- Run suite of logs to determine casing size, bottom of casing, depth of coal seams, deviation of wellbore and cement bond to casing.
- Cement hole from top of bottom hole plug to a depth within 25' of the bottom of the 8 5/8" casing.
- If necessary cut and pull any free casing.
- Perforate, cut, rip or mill any remaining casing at depths determined by MSHA's 101C Petition.

- Cement hole from top of intermediate plug to surface using cement required by MSHA's 101C Petition.
- Rig down and set monument as required by WV DEP.

5

RECEIVED Office of Oil and Gas

JAN 22



47-001-01337P

### U.S. Department of Labor

SEP 3 0 2013 In the matter of: Wolf Run Mining Company Sentinel Mine I. D. No. 46-04168 Mine Safety and Health Administration 1100 Wilson Boulevard - Arlington, Virginia 22209-3939



RECEIVED Office of Oil and

WV Department of vironmental Protection

Petition for Modification

### Docket No. M-2012-002-C

#### PROPOSED DECISION AND ORDER

On January 1, 2012, a petition was filed seeking a modification of the application of 30 CFR 75.1700 to Petitioner's Sentinel Mine located near Buckhannon in Upshur County, West Virginia. The petitioner alleges that the alternative method outlined in the petition will at all times guarantee no less than the same measure of protection afforded by the standard.

On July 3, 2012, MSHA conducted an investigation of the petition and filed a report of their findings and recommendations with the Administrator for Coal Mine Safety and Health. After a careful review of the entire record, including the petition and MSHA's investigative reports and recommendations, this Proposed Decision and Order (PDO) is issued.

#### ' Finding of Fact and Conclusion of Law

The alternative method proposed by the Petitioner (as amended by the recommendations of MSHA) will at all times guarantee no less than the same measure of protection afforded the miners under 30 CFR 75.1700:

The Sentinel Mine operates in the Clarion coal seam and the mining height averages approximately 84 inches. The mine has three working sections utilizing continuous miners and produces approximately 8,000 tons of raw coal per day. Oil and gas production in this area includes older wells completed in the salt sands and newer wells that are targeting the Marcellus shale.

On the basis of the petition and the findings of MSFIA's investigation, Wolf Run Mining Company, is granted a modification of the application of 30 CFR 75.1700 to its Sentinel Mine.

new file your MSHA forms online at www.MSHA:gov. It's easy; it's fast; and it saves you money!

# ORDER

Under the authority delegated by the Secretary of Labor to the Administrator for Coal Mine Safety and Health, and under § 101(c) of the Federal Mine Safety and Health Act of 1977, 30 U.S.C. § 811(c), and 30 C.F.R. Part 44, a modification of the application of 30 C.F.R. § 75.1700 at the Sentinel Mine is hereby:

GRANTED, subject to the following terms and conditions:

a

#### DISTRICT MANAGHR APPROVAL REOUIRED

A safety barrier of 300 feet in diameter (150 feet between any mined area and a well) shall be maintained around all oil and gas wells (defined herein to include all active, inactive, abandoned, shut-in, and previously plugged wells, and including water injection wells) until approval to proceed with mining has been obtained from the district manager.

Prior to mining within the safety barrier around any well, the mine operator shall provide to the district manager a sworn affidavit or declaration executed by a company official stating that all mandatory procedures for cleaning out, preparing, and plugging each gas or oil well have been completed as described by the terms and conditions of this order. The affidavit or declaration must be accompanied by all logs described in subparagraphs 2(a)(2) and 2(a)(3) below and any other records described in those subparagraphs which the district manager may request. The district manager will review the affidavit or declaration, the logs and any other records that have been . requested, and may inspect the well itself, and will then determine if the operator has complied with the procedures for cleaning out," preparing and plugging each well as described by the terms and conditions of this Order. If the district manager determines that the procedures have been complied with he will provide his approval, and the mine operator may then mine within the safety barrier of the well, subject to the terms of this Order.

The terms and conditions of this Order apply to all types of coal mining.

MANDATORY PROCEDURES FOR CLEANING OUT. PREPARING, PLUGGING AND REPLUGGING OIL OR GAS WELLS

RECEIVED . Office of Oil and Gas

JAN 22

### 47-001-013311

# MANDATORY PROCEDURES FOR CLEANING OUT AND PREPARING AND GAS WELLS PRIOR TO PLUGGING OR REPLUGGING

If the total depth of the well is less than 4,000 feet, the operator shall (1)completely clean out the well from the surface to at least 200 ft. below the base of the lowest mineable coal seam, unless the district manager requires cleaning to a greater depth based on his judgment as to what is required due to the geological strata, or due to the pressure within the well (the operator shall provide the district manager with all information it possesses concerning the geological nature of the strata and the pressure of the well). If the total depth of the well is 4,000 feet, or greater, the operator shall completely clean out the well from the surface to at least 400 feet below the base of the lowest mineable coal seam. The operator shall remove all material from the entire diameter of the well, wall to wall.

The operator shall prepare down-hole logs for each well. They shall consist of a caliper survey and log(s) suitable for determining the top, bottom, and thickness of all coal seams and potential hydrocarbon producing strata and the location for a bridge plug. The district manager may approve the use of a down-hole camera survey in lieu of down-hole logs. In addition, a journal shall be maintained describing the depth of each material encountered, the nature of each material encountered; bit size and type used to drill each portion of the hole; length and type of each material used to plug the well; length of casing(s) removed, perforated or ripped or left in place, any sections where casing was cut or milled; and other pertinent information concerning cleaning and sealing the well. Invoices, work-orders, and other records relating to all work on the well shall be maintained as part of this journal and provided to MSHA upon request.

When cleaning out the well as provided for in subparagraph (a)(1), the operator shall make a diligent effort to remove all of the casing in the well. If it is not possible to remove all of the casing, then the 回回 operator must take appropriate steps to ensure that the annulus between the casing and between the casings and the well walls are filled with expanding (minimum 0.5% expansion upon setting) cement and contain no voids. If the casing cannot be removed, it must be cut or milled at all mineable coal seam levels. Any casing which remains shall be perforated or ripped. Perforations or rips are required at least every 50 feet from 200 feet (400 feet if the total well depth is 4,000 feet or greater) below the base of the lowest mineable

WV Department of Environmental Protect

G

69

NAL

e.of

coal seam up to 100 feet above the uppermost mineable coal seam. If the operator, using a casing bond log, can demonstrate to the satisfaction of the district manager that all annuli in the well are already adequately sealed with cement, then the operator will not be required to perforate or rip the casing for that particular well. When multiple casing and tubing strings are present in the coal horizon(s), any casing which remains shall be ripped or perforated and filled with expanding cement as indicated above. An acceptable casing bond log for each casing and tubing string is needed if used in lieu of ripping or perforating multiple strings.

(4) If the district manager concludes that the completely cleaned-out well is emitting excessive amounts of gas (potential to cut uncured cement), the operator must place a mechanical bridge plug in the well. It must be placed in a competent stratum at least 200 feet (400 feet if the total well depth is 4,000 feet or greater) below the base of the lowest mineable coal seam, but above the top of the uppermost hydrocarbon producing stratum, unless the district manager requires a greater distance based on his judgment that it is required due to the geological strata, or due to the pressure within the well (the operator shall provide the district manager with all information it possesses concerning the geological nature of the strata and the pressure of the well). If it is not possible to set a mechanical bridge plug, an appropriately sized packer may be used.

If the upper-most hydrocarbon-producing stratum is within 300 feet of the base of the lowest minable coal seam, the operator shall properly place mechanical bridge plugs as described in subparagraph. (a)(4) to isolate the hydrocarbon producing stratum from the expanding cement plug. Nevertheless, the operator shall place a: minimum of 200 feet (400 feet if the total well depth is 4,000 feet or greater) of expanding cement below the lowest mineable coal seam, unless the district manager requires a greater distance based on his judgment that it is required due to the geological strata, or due to the pressure within the well.

# MANDATORY PROCEDURES FOR PLUGGING OR REPLUGGING OIL OR GAS WELLS TO THE SURFACE.

After completely cleaning out the well as specified in paragraph 2(a) RECEIVED above, the following procedures shall be used to plug or replug gas or foll and Gas : wells to the surface:

(1) The operator shall pump expanding cement slurry down the well to form a plug which runs from at least 200 feet (400 feet if the total well depth is 4,000 feet or greater) below the base of the lowest mineable coal seam (or lower if required by the district manager based on his judgment that a lower depth is required due to the geological strata, or due to the pressure within the well) to the surface. The expanding cement will be placed in the well under a pressure of at least 200 pounds per square inch. Portland cement or a lightweight cement mixture may be used to fill the area from 100 feet above the top of the uppermost mineable coal seam (or higher if required by the district manager based on his judgment that a higher distance is required due to the geological strata, or due to the geological strata or due to the pressure within the well) to the surface.

(2) The operator shall embed steel turnings or other small magnetic particles in the top of the cement near the surface to serve as a permanent magnetic monument of the well. In the alternative, a 41/2 inch or larger casing, set in cement, shall extend at least 36 inches above the ground level with the API well number engraved or welded on the casing. When the hole cannot not be marked with a physical monument (i.e. prime farmland), high-resolution GPS coordinates (one-half meter resolution) are required.

# MANDATORY PROCEDURES FOR PLUGGING OR REPLUGGING OIL AND GAS WELLS FOR USE AS DEGASIFICATION BOREHOLES.

After completely cleaning out the well as specified in paragraph 2(a) above, the following procedures shall be utilized when plugging or replugging oil or gas wells that are used as degasification boreholes:

The operator shall set a cement plug in the well by pumping an (1)expanding cement slurry down the tubing to provide at least 200 feet (400 feet if the total well depth is 4,000 feet or greater) of expanding cement below the lowest mineable coal seam, unless the district manager requires a greater depth based on his judgment that a greater depth is required due to the geological strata, or due to the pressure within the well. The expanding cement will be placed in the well under a pressure of at least 200 pounds per square inch. The top of the expanding cement shall extend at least 50 feet above the top of the coal seam being mined, unless the district manager requires a greater distance based on his judgment that a greater distance is RECEIVED required due to the geological strata, or due to the pressure within Office of Oil and Gas the well.

a da anti-

The operator shall securely grout into the bedrock of the upper portion of the degasification well, a suitable casing in order to protect it. The remainder of this well may be cased or uncased.

(3)The operator shall fit the top of the degasification casing with a wellhead equipped as required by the district manager in the approved ventilation plan. Such equipment may include check valves, shut-in valves, sampling ports, flame arrestor equipment, and security fencing.

(4)Operation of the degasification well shall be addressed in the approved ventilation plan. This may include periodic tests of methane levels and limits on the minimum methane concentrations that may be extracted.

After the area of the coal mine that is degassed by a well is sealed or the coal mine is abandoned, the operator must seal degas holes using the following procedures:

(i) The operator shall insert a tube to the bottom of the drill hole or, if not possible, to at least 100 feet above the coal seam being mined. Any blockage must be removed to ensure that the tube can be inserted to this depth.

(ii) The operator shall set a cement plug in the well by pumping Portland cement or a lightweight cement mixture down the tubing until the well is filled to the surface.

(iii) . The operator shall embed steel turnings or other small magnetic particles in the top of the cement near the surface to serve as a permanent magnetic monument of the well. In the alternative, a 4/2 inch or larger casing, set in cement, shall : extend at least 36 inches above the ground level with the API well number engraved or welded on the casing,

### MANDATORY ALTERNATIVE PROCEDURES FOR PREPARING AND OR REPLUGGING OIL OR GAS WELLS.

RECEIVED Office of Oil and Gas

WV Department of Environmental Protection

(2)

The following provisions apply to all wells which the operator determines, and the MSHA district manager agrees, cannot be completely cleaned out due to damage to the well caused by subsidence, caving or other factors.

(1) The operator shall drill a hole adjacent and parallel to the well, to a depth of at least 200 feet (400 feet if the total well depth is 4,000 feet or greater) below the lowest mineable coal seam, unless the district manager requires a greater depth based on his judgment that a greater depth is required due to the geological strata, or due to the pressure within the well.

(2) The operator shall use a geophysical sensing device to locate any casing which may remain in the well.

(3) If the well contains casing(s), the operator shall drill into the well from the parallel hole. From 10 feet below the coal seam to 10 feet above the coal seam, the operator shall perforate or rip all casings at intervals of at least 5 feet. Beyond this distance, the operator shall perforate or rip at least every 50 feet from at least 200 feet (400 feet if the total well depth is 4,000 feet or greater) below the base of the lowest mineable coal seam up to 100 feet above the seam being mined, unless the district manager requires a greater distance based on his judgment that a greater distance is required due to the geological strata, or due to the pressure within the well. The operator shall fill the annulus between the casings and between the casings and the well wall with expanding (minimum 0.5% expansion upon setting) cement, and shall ensure that these areas contain no voids. If the operator, using a casing bond log, can demonstrate to the satisfaction of the district manager that the annulus of the well is adequately sealed with cement, then the operator will not be required to perforate or rip the casing for that particular well, or fill these areas with cement. When multiple casing and tubing strings are present in the coal horizon(s), any casing which remains shall be ripped or perforated and filled with expanding cement as indicated above. An acceptable casing bond log for each casing and tubing string is needed if used in lieu of ripping or perforating multiple strings.

(4): Where the operator determines, and the district manager agrees, that there is insufficient casing in the well to allow the method outlined in subparagraph (d)(3) to be used, then the operator shall use a horizontal hydraulic fracturing technique to intercept the original well. From at least 200 feet (400 feet if the total well depth is 4,000 feet or greater) below the base of the lowest mineable coal seam to a point at least 50 feet above the seam being mined, the operator shall fracture in at least six places (12 places if the total well depth is 4,000 feet or greater) at intervals to be RECEIVED agreed upon by the operator and the district manager after considering the Oil and Gas

JAN 22

geological strata and the pressure within the well. The operator shall then pump expanding cement into the fractured well in sufficient quantities and in a manner which fills all intercepted voids.

(5) The operator shall prepare down-hole logs for each well. They shall consist of a caliper survey and log(s) suitable for determining the top, bottom, and thickness of all coal seams and potential hydrocarbon producing strata and the location for the bridge plug. The operator may obtain the logs from the adjacent hole rather than the well if the condition of the well makes it impractical to insert the equipment necessary to obtain the log. The district manager may approve the use of a down-hole camera survey in lieu of down-hole logs if in his judgment such logs would not be suitable for obtaining the above-listed data or are impractical to obtain due to the condition of the drill hole. A journal shall be maintained describing the depth of each material encountered, the nature of each material encountered; bit size and type used to drill each portion of the hole; length and type of each material used to plug the well; length of casing(s) removed, perforated or ripped or left in place; and other pertinent information concerning sealing the well. Invoices, work-orders, and other records relating to all work on the well shall be maintained as part of this journal and provided to MSHA upon request.

(6) After the operator has plugged the well as described in subparagraphs (d)(3) and/or (d)(4), the operator shall plug the adjacent hole, from the bottom to the surface, with Portland cement or a lightweight cement mixture. The operator shall embed steel turnings or other small magnetic particles in the top of the cement near the surface to serve as a permanent magnetic monument of the well. In the alternative, a 4 1/2 inch or larger casing, set in cement, shall extend at least 36 inches above the ground level

A combination of the methods outlined in subparagraphs (d)(3) and (d)(4) may have to be used in a single well, depending upon the conditions of the hole and the presence of casings. The operator and the district manager should discuss the nature of each hole. The district manager may require that more than one method be utilized.

MANDATORY PROCEDURES AFTER APPROVAL HAS BEEN GRANTED BY THE DISTRICT MANAGER TO MINE WITHIN THE SAFETY BARRIER, OR TO MINE THROUGH A PLUGGED OR REPLUGGED WELL

RECEIVED Office of:Qil and Gas

JAN 22

# 47-001-013370

A representative of the operator, a representative of the miners, the appropriate State agency, or the MSHA district manager may request that a conference be conducted prior to mining through any plugged or replugged well. Upon receipt of any such request, the district manager shall schedule such a conference. The party requesting the conference shall notify all other parties listed above within a reasonable time prior to the conference to provide opportunity for participation. The purpose of the conference shall be to review, evaluate, and accommodate any abnormal or unusual circumstance(s) related to the condition of the well or surrounding strata when such conditions are encountered.

a.

d.

The operator shall mine through a well on a shift approved by the district manager. The operator shall notify the district manager and the miners' representative in sufficient time prior to mining-through a well in order to provide an opportunity to have representatives present.

When using continuous mining methods, the operator shall install drivage sights at the last open crosscut near the place to be mined to ensure intersection of the well. The drivage sites shall not be more than 50 feet from the well. When using longwall-mining methods, drivage sights shall be installed on 10-foot centers for a distance of 50 feet in advance of the well. The drivage sights shall be installed in the headgate.

The operator shall ensure that fire-fighting equipment including fire extinguishers, rock dust, and sufficient fire hose to reach the working face area of the mine through (when either the conventional or continuous mining method is used) is available and operable during all well mine throughs. The fire hose shall be located in the last open crosscut of the entry or room. The operator shall maintain the water line to the belt conveyor tailpiece along with a sufficient amount of fire hose to reach the farthest point of penetration on the section. When the longwall mining method is used, a hose to the longwall water supply is sufficient.

The operator shall ensure that sufficient supplies of roof support and ventilation materials shall be available and located at the last open crosscut. In addition, emergency plugs and suitable sealing materials, shall be available in the immediate area of the well intersection.

On the shift prior to mining through the well, the operator shall service all equipment and check it for permissibility. Water sprays, water pressures and water flow rates used for dust and spark suppression shall be examined and any deficiencies corrected.

RECEIVED Office of Oil and Gas The operator shall calibrate the methane monitor(s) on the longwall, continuous mining machine, or cutting machine and loading machine on the shift prior to mining through the well.

g.

h.

i.

i.

k.

m.

When mining is in progress, the operator shall perform tests for methane with a handheld methane detector at least every 10 minutes from the time that mining with the continuous mining machine or longwall face is within 30 feet of the well until the well is intersected and immediately prior to mining through it. During the actual cutting process, no individual shall be allowed on the return side until the mine through has been completed and the area has been examined and declared safe. All workplace examinations will be conducted on the return side of the shearer while the shearer is idle.

When using continuous or conventional mining methods, the working place shall be free from accumulations of coal dust and coal spillages, and rock dust shall be placed on the roof, rib, and floor to within 20 feet of the face when mining through the well. On longwall sections, rock dusting shall be conducted and placed on the roof, rib, and floor up to both the headgate and tailgate gob.

When the well is intersected, the operator shall de-energize all equipment, and thoroughly examine and determine the area is safe before mining is resumed.

After a well has been intersected and the working place determined safe, mining shall continue inby the well a sufficient distance to permit adequate ventilation around the area of the well.

If the casing is cut or milled at the coal seam level, the use of torches should not be necessary. However, in rare instances, torches may be used for inadequately or inaccurately cut or milled casings. No open flame shall be permitted in the area until adequate ventilation has been established around the well bore and methane levels of less 1.0% are present in all areas that will be exposed to flames and sparks from the torch. The operator shall apply a thick layer of rock dust to the roof, face, floor, tibs and any exposed coal within 20 feet of the casing prior to any use of torches.

Non-sparking (brass) tools will be located on the working section and will be used to expose and examine cased wells.

Office of Oil and Gas

JAN 22.

No person shall be permitted in the area of the mine through operation except those actually engaged in the operation, including company personnel, representatives of the miners, personnel from MSHA, and personnel from the appropriate State agency.

11,

0.

p.

q.

The operator shall alert all personnel in the mine to the planned intersection of the well prior to their going underground if the planned intersection is to occur during their shift. This warning shall be repeated for all shifts until the well has been mined through.

The mine through operation shall be under the direct supervision of a certified individual. Instructions concerning the mine through operation shall be issued only by the certified individual in charge.

The provisions of this Order do not impair the authority of representatives of MSHA to interrupt or halt the mine through operation, and to issue a withdrawal order, when they deem it necessary for the safety of the miners. MSHA may order an interruption or cessation of the mine through operation and/or a withdrawal of personnel by issuing either a verbal or written order to that effect to a representative of the operator, which order shall include the basis for the order. Operations in the affected area of the mine may not resume until a representative of MSHA permits resumption of mine through operations. The mine operator and miners shall comply with verbal or written MSHA orders immediately. All verbal orders shall be committed to writing within a reasonable time as conditions permit.

A copy of this Order shall be maintained at the mine and be available to the miners.

Within 30 days after this Order becomes final, the operator shall submit proposed revisions for its approved 30 C.F.R. Part 48 training plan to the district manager. These proposed revisions shall include initial and refresher training regarding compliance with the terms and conditions stated in the Order. The operator shall provide all miners involved in the mine through of a well with training regarding the requirements of this Order prior to mining within 150 feet of the next well intended to be mined through.

The responsible person required under 30 C.F.R. § 75.1501 is responsible for well intersection emergencies. The well intersection procedures should be reviewed by the responsible person prior to any planned intersection.

> RECEIVED Office of Oil and Gas

> > JAN 22

Within 30 days after this Order becomes final, the operator shall submit proposed revisions for its approved mine emergency evacuation and firefighting plan required by 30 CF.R § 75.1501 The operator will revise the plans to include the hazards and evacuation procedures to be used for well intersections. All underground miners will be trained in this revised plan within 30 days of the submittal of the revised evacuation plan.

Any party to this action desiring a hearing on this matter must file in accordance with 30 CFR 44.14, within 30 days. The request for hearing must be files with the Administrator for Coal Mine Safety and Health, 1100 Wilson Boulevard, Arlington, Virginia 22209-3939.

11.

If a hearing is requested, the request shall contain a concise summary of position on the issues of fact or law desired to be raised by the party requesting the hearing, including specific objections to the proposed decision. A party other than Petitioner who has requested a hearing shall also comment upon all issues of fact or law presented in the petition, and any party to this action requesting a hearing may indicate a desired hearing sire. If no request for a hearing is filed within 30 days after service thereof, the Decision and Order will become final and must be posted by the operator on the mine.

Charles J. Thomas Deputy Administrator for Coal Mine Safety and Health

Office of Oil and Gas

.:: ÷

::

RECEIVED. Office of Oil and Gas

WV Department of Environmental Protection

JAN 22

•:•

### Certificate of Service

I hereby certify that a copy of this Proposed Decision and Order was served personally or mailed, postage prepaid, this <u>30</u> day of <u>September</u>, 2013, to:

Mr. Nathan Sypolt Project Engineer Wolf Run Mining Company 99 Edmiston Way Buckhannon, WV 26201

SeDonia Little Secretary

cc: Mr. C.A. Phillips, Acting Director Office of Miners' Health Safety & Training, Dept of Energy, Division of Mines & Minerals 1615 Washington Street Charleston, WV 25311

.**::** •

.\*: \* . . .

: ?

••••

# 972-100-100-74

(Nell log on reverse side)

•aə́ər Macer'strata depth: Fresh 1.045. Caple Tools 🕐 ງອ່ອງ Depth Geological Target Formation: 4509~ Benson VN , WOL Snot Address: p. 0 how 345 Robert Stewart . :Smon . Permit Issued on - April 28, 1980, OIL & Gas Inspector for This Work: Preforate new formation other physical change in wall (specify) Fracture or stimulate X . Plug off old formation / Drill deeper ... Redrill • : Buckfannon, WV 26203 10292 Buckhannon, WV. ssaappy. Vqqress — P.O.I.DEDWOL 40 P.O. DEGWEE /40 • • Destgrated Agent UNION DRILLING, INC. Well Operator ' BNICN DRILLING, INC. Taarrrya District: Pleasant Councy: Baxbour Quadrangle: Location: Elevation: .1432 Matershed ... Simpson Creek Well Type: 011 (Gas", Production / Was Deep / O Shallow / Masce Disposal · . . MEIT RECORD -. DEPT. DE MINES Dil and Cas Division . . . . . State of West Virginia It staon , sarks , T .0 086L % 43S . Nell Nell No. 47-001-1337 Well No. 1-1574 (basival) Date: Andunt 21, 1980 01-00

Nalltburton - Water Fracture - June 24, 1980 • • • • Well Treatment details: **SIGUIT** . . . . Suidul 320 aka. 1295.85 1295.85<sup>1</sup> X #59T 1.2/1.6 Production 280 sks. 1193: A4 1793. AA X 4<u></u>ĘZ Incernediacd 8, 5/8" • TECO :~0 **...** ۱ Fresh Mater 105 TE 31.101 X "4/E T Conductor . 22. 1.1. (cubic feet) New Used For drilling Left. in well SqyT Znidul 349738 Stze Grade n-1233 2radoj TO BUILSED Footage Intervals . reactions Spec migor anidul bac gaised ينو 1 A. and completed June 1. 1980 Work was connenced Hay 27, 1980 • • • • Coal 5 2 4epths: 73,80. Is coal being mined. in the area?

Office of Off and Gas. 2nd Rildy ---- A79 Bbls. Water ---- A5,000# Sand ---- Depth 4201/04 HECEIVED -- Add Bbls. Water ---- As,000# Sand ---- Depth 2577/80' ---bris. 472

Dit (surface measurement) after 168 hours shut in. Static Rock Pressure, 1828 - 'woll nodo lenit P/TQT P/J~W Finil open flow, 250 OIL: INTERS OPEN FLOW FUNCTION OF A CUON Gas: Initial open fleu, Show P/JCH WV Department of · · · · · · 22 NYT

# 47-001-01337P

Formation Color Hard or Soft	Top Feet -	Bottom Fçet	Oil, Gas or Water . Renwirks
-11.4	1		
Surface			· · · · · · · · · · · · · · · · · · ·
Sand	• .0 • •	: 15	
Sand & Shale	15	49	1" Water Q 49"
Sand « Share (	49	73	
Sand	73	80 -	Coal () 73-80'
Shale & Red Rock	80 109	109 211	
Sand & Shale	211	232	
Red Rock	232	336	<b>e</b>
Sand & Shale	336 •	690	
Sand'& Shale	690	1662	
.Big Line	1662	1778	
Sand Shale	1798	1790	
Big.Injun	1790	1851	
Sand Shale	1851	2536	<u>с</u> . =
• 5th sand	. 2536	2621	
Bayard	2621	· 2660 -	• · · · · · · · · · · · · · · · · · · ·
Sand & Shale	2660	4110	
2nd Riley	4110	4260	
Sand & Shale	4260	4522	
Benson	4522 •	4548	and the state of the
Sand CShale	4548	4700 TD	
• • • • • • • • • • • • • • • • • • • •			
• • • • • • • • • • • • • • • • • • • •			
· · · · · · · · · · · · · · · · · · ·			
		· · ·	•
		· · ·	
		÷.	المجمع ومعاجم والمعاد المراجع والمعاد المعاد
	· · · · ·		
			· · · · · · · · · · · · · · · · · · ·
		1 1 1 1 1 1 1 1 1 1 1 1 1 1 1 1 1 1 1	$a^{*}$
· · · · ·			
			• • • • • • • • • • • • • • • • • • •
		· · ·	RECEIVED
	l l		Office of Oil and Gas
			1 A NI @ 64-
			JAN 22
	- m <sup>2</sup>	: • • N	<
	• • •		WV Department of Environmental Protection
	•		
	<u></u>	·	
		. Date	August 21
	A	TROVED	INION DRILLING THE OWNER.
•			Local a Dal Same
	•	By Jos	oph C. Pittoy, Production Marager

1) Date:	January 5, 2021
2) Operat	or's Well Number
1574	

3) API Well No.: 47 -

01337

47-001-01337P

001

#### STATE OF WEST VIRGINIA DEPARTMENT OF ENVIRONMENTAL PROTECTION, OFFICE OF OIL AND GAS NOTICE OF APPLICATION TO PLUG AND ABANDON A WELL

<ol><li>Surface Ow</li></ol>	ner(s) to be served:	5) (a) Coal Operator	
(a) Name	Wolf Run Mining LLC	Name	CoalQuest Development, LLC
Address	100 Tygart Drive	Address	100 Tygart Drive
	Grafton, West Virginia 26354		Grafton, West Virginia 26354
(b) Name		(b) Coal Own	ner(s) with Declaration
Address		Name	
		Address	
(c) Name		Name	
Address		Address	
6) Inspector	Sam Ward	(a) Cool Loos	see with Declaration
Address	P.O. Box 2327	Name	see with Declaration
Auuress	Buckhannon, WV 26201	Address	
Telephone	(304) 389-7583		

TO THE PERSONS NAMED ABOVE: You should have received this Form and the following documents:

- (1) The application to Plug and Abandon a Well on Form WW-4B, which sets out the parties involved in the work and describes the well its and the plugging work order; and
- (2) The plat (surveyor's map) showing the well location on Form WW-6.

The reason you received these documents is that you have rights regarding the application which are summarized in the instructions on the reverses side. However, you are not required to take any action at all.

Take notice that under Chapter 22-6 of the West Virginia Code, the undersigned well operator proposes to file or has filed this Notice and Application and accompanying documents for a permit to plug and abandon a well with the Chief of the Office of Oil and Gas, West Virginia Department of Environmental Protection, with respect to the well at the location described on the attached Application and depicted on the attached Form WW-6. Copies of this Notice, the Application, and the plat have been mailed by registered or certified mail or delivered by hand to the person(s) named above (or by publication in certain circumstances) on or before the day of mailing or delivery to the Chief.

Well Operator	r Wolf Run Mining LLC
By:	Charles E. Duckworth
Its:	Designated Agent
Address	100 Tygart Drive
	Grafton, West Virginia 26354
Telephone	(304) 265-9704
Subscribed and swork before me this d My Commission Expires December 22, 2024	lay of January 2021 OFFICAL SEAL RECEIVED NOTABY PUBLIC, STATE OF WEST VIRGINATICE of OIL and Gas Notaby State of West Virgination 329 Webster Avenue LAN 22
	Morgantown, WV 26501

WV Departal Protection

The Office of Oil and Gas processes your personal information, such as name, address and phone number, as a part of our regulatory duties. Your personal information may be disclosed to other State agencies or third parties in the normal course of business or as needed to comply with statutory or regulatory requirements, including Freedom of Information Act requests. Our office will appropriately secure your personal information. If you have any questions about our use of your personal information, please contact DEP's Chief Privacy Officer at <u>depprivacyoffier@wv.gov</u>.

WW-4A Revised 6-07

#### SURFACE OWNER WAIVER

Operator's Well Number

1574

#### **INSTRUCTIONS TO SURFACE OWNERS NAMED ON PAGE WW4-A**

The well operator named on page WW-4A is applying for a permit from the State to plug and abandon a well. (Note: If the surface tract is owned by more than three persons, then these materials were served on you because your name appeared on the Sheriff's tax ticket on the land or because you actually occupy the surface tract. In either case, you may be the only owner who will actually receive these materials.) See Chapter 22 of the West Virginia Code. Well work permits are valid for 24 months. If you do not own any interest in the surface tract, please forward these materials to the true owner immediately if you know who it is. Also, please notify the well operator and the Office of Oil and Gas.

### NOTE: YOU ARE NOT REQUIRED TO FILE ANY COMMENT. RECEIVED WHERE TO FILE COMMENTS AND OBTAIN ADDITIONAL INFORMATION: fice of Oil and Gas

Chief, Office of Oil and Gas Department of Environmental Protection 601 57<sup>th</sup> St. SE Charleston, WV 25304 (304) 926-0450

WV Department of Environmental Protection

IAN 22

Time Limits and methods for filing comments. The law requires these materials to be served on or before the date the operator files his Application. You have FIVE (5) DAYS after the filing date to file your comments. Comments must be filed in person or received in the mail by the Chief's office by the time stated above. You may call the Chief's office to be sure of the date. Check with your postmaster to ensure adequate delivery time or to arrange special expedited handling. If you have been contacted by the well operator and you have signed a "voluntary statement of no objection" to the planned work described in these materials, then the permit may be issued at any time.

<u>Comments must be in writing.</u> Your comments must include your name, address and telephone number, the well operator's name and well number and the approximate location of the proposed well site including district and county from the application. You may add other documents, such as sketches, maps or photographs to support your comments.

The Chief has the power to deny or condition a well work permit based on comments on the following grounds:

- 1) The proposed well work will constitute a hazard to the safety of persons.
- 2) The soil erosion and sediment control plan is not adequate or effective;
- 3) Damage would occur to publicly owned lands or resources;
- 4) The proposed well work fails to protect fresh water sources or supplies;
- 5) The applicant has committed a substantial violation of a previous permit or a substantial violation of one or more of the rules promulgated under Chapter 22, and has failed to abate or seek review of the violation...".

If you want a copy of the permit as it is issued or a copy of the order denying the permit, you should request a copy from the Chief.

#### VOLUNTARY STATEMENT OF NO OBJECTION

I hereby state that I have read the instructions to surface owners and that I have received copies of a Notice and Application For A Permit To Plug And Abandon on Forms WW-4A and WW-4B, and a survey plat.

I further state that I have no objection to the planned work described in these materials, and I have no objection to a permit being issued on those materials. FOR EXECUTION BY A NATURAL PERSON FOR EXECUTION BY A CORPORATION, ETC.

Name

Signature

Date

Wolf Run Mining LLC

By	Greg Nair	
Its	Pouve up Attreening of	Date 1 2021
	Signature Sug -	Date

# 47-001-01337A

47-001-01337
O.T. Marks, Hrs.
1574

### INSTRUCTIONS TO COAL OPERATORS OWNERS AND LESSEE

The well operator named on the obverse side of WW-4 (B) is about to abandon the well described in the enclosed materials and will commence the work of plugging and abandoning said well on the date the inspector is notified. Which date shall not be less then five days after the day on which this notice and application so mailed is received, or in due course should be received by the Department of Environmental Protection Office of Oil & Gas.

This notice and application is given to you in order that your respective representatives may be present at the plugging and filling of said well. You are further notified that whether you are represented or not the operator will proceed to plug and fill said well in the manner required by Section 24, Article 6, Chapter 22 of the Code and given in detail on obverse side of this application.

NOTE: If you wish this well to be plugged according to 22-6-24(d) then as per Regulation 35CSR4-13.9 you must complete and return to this office on form OB-16 "Request by Coal Operator, Owner, or Lessee for plugging" prior to the issuance of this plugging permit.

#### WAIVER

The undersigned coal operator X / owner / lessee / of the coal under this well locationhas examined this proposed plugging work order. The undersigned has no objection to the work proposed to bedone at this location, provided, the well operator has complied with all applicable requirements of the WestVirginia Code and the governing regulations.

Date: 1 7 2021

CoalQuest Development, LL	c
By: Greg Nair	-
Its _ Power of Attorney	

RECEIVED Office of Oil and Gas JAN 22 WV Department of Environmental Protection

WW-4B

#### POWER OF ATTORNEY

### COALQUEST DEVELOPMENT LLC TO GREG NAIR

# Dated: January 1, 2021 Expires: December 31, 2021

KNOW ALL MEN BY THESE PRESENTS: That CoalQuest Development LLC, a limited liability company formed under the laws of the State of Delaware (the "Company"), acting by and through Rosemary L. Klein, its duly authorized Vice President, has and does hereby appoint Greg Nair its true and lawful Attorney-in-Fact with power and authority, for and on behalf, and in the name of the Company, during the period herein specified, and subject to the restrictions and limitations set forth in this Power, to execute, acknowledge and deliver in the ordinary and regular course of the Company's business, applications for mining, environmental, safety, and health permits, permit transfers, or permit bond releases or bond adjustments, amendments, supplements or modifications to such permits, certificates, gas well plugging applications, shallow well drilling permit applications, or other instruments directly related to such amendments, supplements or modifications, monthly production reports, air quality, water quality or other environmental reports, quarterly discharge monitoring reports and any other like or similar reports required to be filed with any local, state or federal governmental agency.

The Attorney herein appointed shall be authorized to act pursuant to this Power from the date hereof only so long as such Attorney shall remain an employee of Arch Resources, Inc. or any subsidiary thereof, or until December 31, 2021, or until such earlier time as this instrument has been revoked, annulled, rescinded or set aside by an instrument of revocation filed with the Secretary of the Company, whichever first occurs.

IN WITNESS WHEREOF, the Company has caused this Power of Attorney to be executed on its behalf, and its seal to be hereunto affixed as of the day and year first above written, by the undersigned, Rosemary L. Klein, duly authorized Vice President of the Company.

#### COALQUEST DEVELOPMENT LLC

By: Rosemary L. Klein

Kosemary L. Klein Vice President

RECEIVED Office of Oil and Gas JAN 22 WV Department of VVV Veren Internetion Environmental Protection

STATE OF MISSOURI ) ) ss COUNTY OF ST. LOUIS )

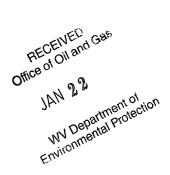
On this 2L day of December, 2020, before me, the undersigned notary public, personally appeared Rosemary L. Klein, known to me to be the person whose name is subscribed to the within instrument and acknowledged that he executed the same for the purposes therein contained.

IN WITNESS WHEREOF, I hereunto set my hand and official seal.

Qual Notary Public

11/8/2024 My Commission Expires:





# 47-001-01337P

W W-9	A DI Number 47 091 _01337
(5/16)	
	Operator's Well No. 1574
STATE	OF WEST VIRGINIA
	INVIRONMENTAL PROTECTION
	E OF OIL AND GAS
FLUIDS/ CUTTINGS D	DISPOSAL & RECLAMATION PLAN
Operator Name Wolf Run Mining LLC	OP Code
Watershed (HUC 10) Simpson Creek	Quadrangle Philippi (545)
Do you anticipate using more than 5,000 bbls of water to co	omplete the proposed well work? Yes No
Will a pit be used? Yes No 🗸	
If so, please describe anticipated pit waste: N/A	
Will a synthetic liner be used in the pit? Yes	No 🖌 If so, what ml.?
Proposed Disposal Method For Treated Pit Wastes	
	ovide a completed form WW-9-GPP)
Underground Injection (UIC Pe Reuse (at API Number	mil Number/4/202/
Off Site Disposal (Supply form	WW-9 for disposal location)
Other (Explain Tanks - See attac	hed letter
Will closed loop systembe used? If so, describe: Yes, Gel	circulated from tank thru well bore ad returned to tank.
Drilling medium anticipated for this well (vertical and horiz	zontal)? Air, freshwater, oil based etc. freshwater
-If oil based, what type? Synthetic, petroleum, etc	
Additives to be used in drilling medium? Bentonite, Bicarbon	ate or Soda
Drill cuttings disposal method? Leave in pit, landfill, remov	/ed offsite, etcremoved offisite
-If left in pit and plan to solidify what medium will	be used? (cement, lime, sawdust)
-Landfill or offsite name/permit number? Wolf Run	Mining LLC - Permit No. O-113-83

Permittee shall provide written notice to the Office of Oil and Cas of any load of drill cuttings or associated waste rejected at any West Virginia solid waste facility. The notice shall be provided within 24 hours of rejection and the permittee shall also disclose where it was properly disposed.

I certify that I understand and agree to the terms and conditions of the GENERAL WATER POLLUTION PERMIT issued on April 1, 2016, by the Office of Oil and Gas of the West Virginia Department of Environmental Protection. I understand that the provisions of the permit are enforceable by law. Violations of any term or condition of the general permit and/or other applicable law or regulation can lead to enforcement action.

I certify under penalty of law that I have personally examined and am familiar with the information submitted on this application form and all attachments thereto and that, based on my inquiry of those individuals immediately responsible for o btaining the information, I believe that the information is true, accurate, and complete. I am aware that there are significant penalties for submitting false information, including the possibility of the or imprisonment.

Company Official Signature Company Official (Typed Name) Charles E. Duckworth	6 July	
Company Official TitleDesignated Agent		BEOENE 185
Subscribed and sworn before me this 7 day	OF Jagoary OFFICIAL SEA NOTARY PUBLIC, STATE OF WEST VIRGINIA Thomas Notary Aliab lic	JAN 2.3
My commission expires 12/22/2024	329 Webster Avenue Morgantown, WV 26501 Ma Complexe Evolution Downshie 22, 2024	WV Department of wvv Department of intection

Thomas Natary Biblic 329 Webster Avenue Morgantown, WV 26509 My Commission Evolves Documber 22, 2024 Environmental Protection

My commission ex	xpires 12/22/2024	1
------------------	-------------------	---

# 47-001-01337P

Form	W	W	-9

#### Operator's Well No. 1574

Lime 3	Tons/acre or to correct	to pH 6.5	
Fertilizer type 10-2	0-20 or equivalent		
Fertilizer amount 500 Mulch Hay Bales 1		lbs/acre _Tons/acre	
		Seed Mixtures	
Теп	nporary	<u>Seed Mixtures</u> Perma	nent
Ten Seed Type	nporary lbs/acre		nent Ibs/acre
		Perma	
Seed Type	lbs/acre	Perma Seed Type	lbs/acre

Attach:

Maps(s) of road, location, pit and proposed area for land application (unless engineered plans including this info have been provided). If water from the pit will be land applied, provide water volume, include dimensions (L, W, D) of the pit, and dimensions (L, W), and area in acres, of the land application area.

Photocopied section of involved 7.5' topographic sheet.

Approved by:	-10	Vonta		
nments:				
			1/21/202	Office of Or and Gas
	1	Date	121/202	RECEIVISING Cum
l Reviewed?	()Yes	()No		Office N 22
				JAN 2 2 WV Department Environmental Prote
				WV Departal Pro-

47-001-01337 P



# WOLF RUN MINING LLC

January 6, 2021

WV Department of Environmental Protection Office of Oil and Gas  $601 - 57^{th}$  Street, S.E. Charleston, West Virginia 25304

To Whom It May Concern:

As per the WV Department of Environmental Protection, Office of Oil and Gas request, Wolf Run Mining LLC, submits the following procedures utilizing pit waste.

Upon submitting a well work application (without a general permit for Oil and Gas Pit Waste Discharge Application), Wolf Run Mining LLC, will construct no pits, but instead will use mud tanks to contain all drilling muds.

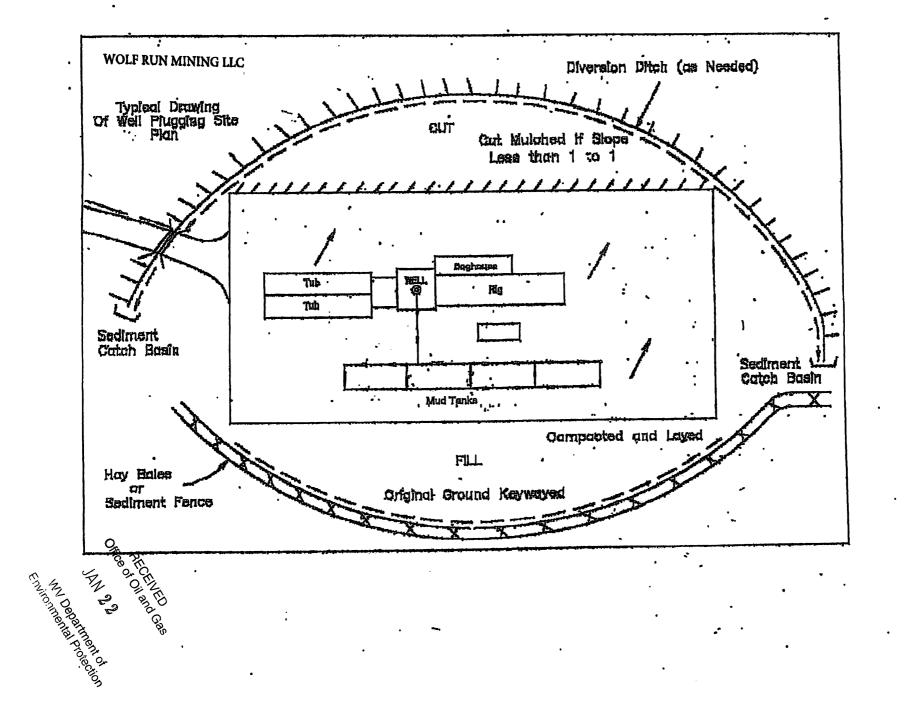
Once the well is completed, that material (minus the cave material) will be trucked to the next well to be plugged or to DEP impoundment facilities O-113-83 or to an approved facility that can handle the material.

Sincerely.

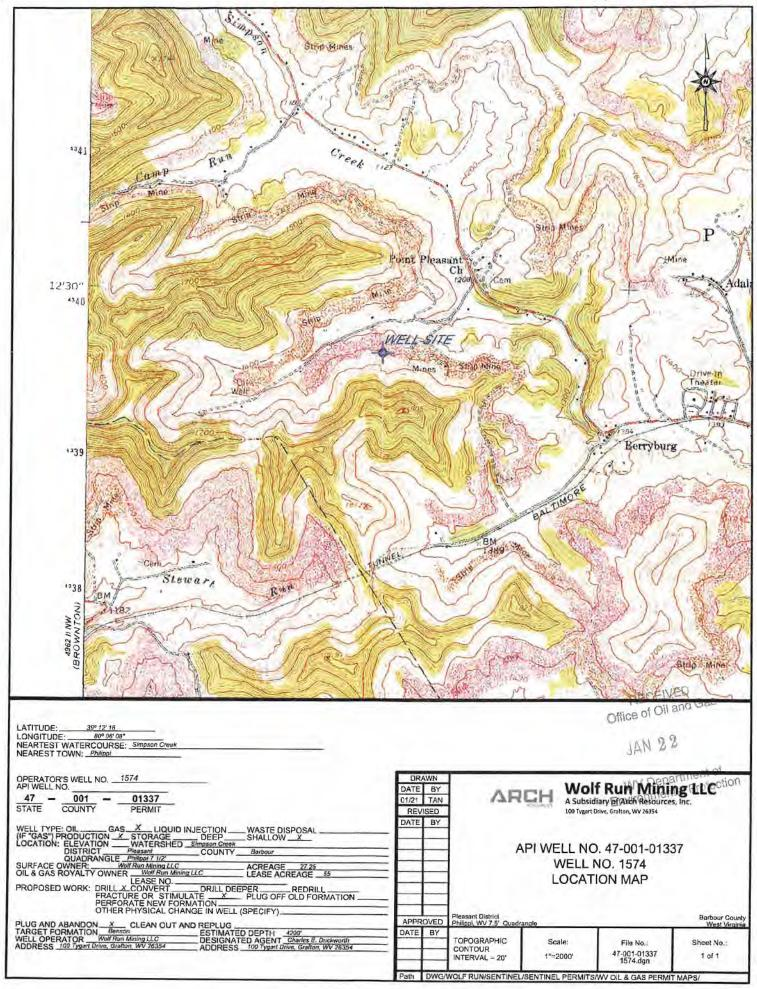
Charles E. Duckworth Designated Agent

RECEIVED Office of Oil and Gas SS MAL WV Department of WV Department of Environmental Protection

100 Tygart Drive - Grafton, West Virginia 26354 Phone: (304) 265-9778 \* Fax: (304) 265-5544



# 47-001-01337P



#### **POWER OF ATTORNEY**

### WOLF RUN MINING LLC TO GREG NAIR

# Dated: January 1, 2021 Expires: December 31, 2021

KNOW ALL MEN BY THESE PRESENTS: That Wolf Run Mining LLC, a limited liability company formed under the laws of the State of West Virginia (the "Company"), acting by and through Rosemary L. Klein, its duly authorized Vice President, has and does hereby appoint Greg Nair its true and lawful Attorney-in-Fact with power and authority, for and on behalf, and in the name of the Company, during the period herein specified, and subject to the restrictions and limitations set forth in this Power, to execute, acknowledge and deliver in the ordinary and regular course of the Company's business, applications for mining, environmental, safety, and health permits, permit transfers, or permit bond releases or bond adjustments, amendments, supplements or modifications to such permits, certificates or other instruments directly related to such amendments, supplements or modifications, monthly production reports, air quality, water quality or other environmental reports, quarterly discharge monitoring reports and any other like or similar reports required to be filed with any local, state or federal governmental agency.

The Attorney herein appointed shall be authorized to act pursuant to this Power from the date hereof only so long as such Attorney shall remain an employee of Arch Resources, Inc. or any subsidiary thereof, or until December 31, 2021, or until such earlier time as this instrument has been revoked, annulled, rescinded or set aside by an instrument of revocation filed with the Secretary of the Company, whichever first occurs.

IN WITNESS WHEREOF, the Company has caused this Power of Attorney to be executed on its behalf, and its seal to be hereunto affixed as of the day and year first above written, by the undersigned, Rosemary L. Klein, duly authorized Vice President of the Company.

WOLF RUN MINING LLC

By:\_ RK

Rosemary L. Klein Vice President

RECEIVED Office of Oil and Gas

STATE OF MISSOURI ) ) ss COUNTY OF ST. LOUIS )

ý

۵

On this  $\mathcal{A}_{L}$  day of December, 2020, before me, the undersigned notary public, personally appeared Rosemary L. Klein, known to me to be the person whose name is subscribed to the within instrument and acknowledged that he executed the same for the purposes therein contained.

IN WITNESS WHEREOF, I hereunto set my hand and official seal.

Notary Public My Commission Expires: SARAH TRIBOUT Notary Public, Notary Seal State of Missouri

Franklin County Commission # 03385705 My Commission Expires 11-08-2024

> RECEIVED Office of Oil and Gas

> > JAN 22

WW-7
8-30-06



West Virginia Department of Environmental Protection Office of Oil and Gas WELL LOCATION FORM: GPS

API: 47-001-01337	WELL NO.: 1574
FARM NAME:O. T. Marks, Hrs.	
RESPONSIBLE PARTY NAME:	Wolf Run Mining LLC
	DISTRICT: Pleasant
QUADRANGLE: Philippi	
SURFACE OWNER: Wolf Run Mi	ining LLC
ROYALTY OWNER:Wolf Run M	/ining LLC
UTM GPS NORTHING: 4339859.	
UTM GPS EASTING: 577527.263	

The Responsible Party named above has chosen to submit GPS coordinates in lieu of preparing a new well location plat for a plugging permit or assigned API number on the above well. The Office of Oil and Gas will not accept GPS coordinates that do not meet the following requirements:

- 1. Datum: NAD 1983, Zone: 17 North, Coordinate Units: meters, Altitude: height above mean sea level (MSL) meters.
- 2. Accuracy to Datum 3.05 meters
- 3. Data Collection Method:

Survey grade GPS <u>×</u>: Post Processed Differential \_\_\_\_

Real-Time Differential \_\_\_\_\_X

Mapping Grade GPS \_\_\_\_: Post Processed Differential \_\_\_\_\_

Real-Time Differential

4.	Letter size copy of the topography map showing the well location.
I the und	ersigned, hereby certify this data is correct to the best of my knowledge and
belief an	d shows all the information required by law and the regulations issued and
prescribe	ed by the Office of Oil and Gas.

Signature

Power of Attorney

Title

January 6, 2021

Oil and Gas

WV Department of Environmental Protection

Date