

west virginia department of environmental protection

Office of Oil and Gas 601 57th Street, S.E. Charleston, WV 25304 (304) 926-0450 fax: (304) 926-0452 Jim Justice , Governor Austin Caperton , Cabinet Secretary www.dep.wv.gov

Wednesday, November 15, 2017 WELL WORK PERMIT Horizontal 6A / New Drill

ARSENAL RESOURCES LLC 6031 WALLACE ROAD EXTENSION SUITE 300

WEXFORD, PA 15090

Re: Permit approval for PRITT SOUTH 215

47-033-05907-00-00

This well work permit is evidence of permission granted to perform the specified well work at the location described on the attached pages and located on the attached plat, subject to the provisions of Chapter 22 of the West Virginia Code of 1931, as amended, and all rules and regulations promulgated thereunder, and to any additional specific conditions and provisions outlined in the pages attached hereto. Notification shall be given by the operator to the Oil and Gas Inspector at least 24 hours prior to the construction of roads, locations, and/or pits for any permitted work. In addition, the well operator shall notify the same inspector 24 hours before any actual well work is commenced and prior to running and cementing casing. Spills or emergency discharges must be promptly reported by the operator to 1-800-642-3074 and to the Oil and Gas Inspector.

Please be advised that form WR-35, Well Operators Report of Well Work is to be submitted to this office within 90 days of completion of permitted well work, as should form WR-34 Discharge Monitoring Report within 30 days of discharge of pits, if applicable. Failure to abide by all statutory and regulatory provisions governing all duties and operations hereunder may result in suspension or revocation of this permit and, in addition, may result in civil and/or criminal penalties being imposed upon the operators.

Per 35 CSR 4-5.2.g this permit will expire in two (2) years from the issue date unless permitted well work is commenced. If there are any questions, please feel free to contact me at (304) 926-0450.

James A. Martin Chief

Operator's Well Number: PRITT SOUTH 215 Farm Name: IRA & LAURA PRITT

U.S. WELL NUMBER: 47-033-05907-00-00

Horizontal 6A / New Drill

Date Issued: 11/15/2017

Promoting a healthy environment.

API Number: <u>33-05907</u>

PERMIT CONDITIONS

West Virginia Code § 22-6A-8(d) allows the Office of Oil and Gas to place specific conditions upon this permit. Permit conditions have the same effect as law. Failure to adhere to the specified permit conditions may result in enforcement action.

CONDITIONS

- This proposed activity may require permit coverage from the United States Army Corps of Engineers (USACE). Through this permit, you are hereby being advised to consult with USACE regarding this proposed activity.
- 2. If the operator encounters an unanticipated void, or an anticipated void at an unanticipated depth, the operator shall notify the inspector within 24 hours. Modifications to the casing program may be necessary to comply with W. Va. Code § 22-6A-5a (12), which requires drilling to a minimum depth of thirty feet below the bottom of the void, and installing a minimum of twenty (20) feet of casing. Under no circumstance should the operator drill more than one hundred (100) feet below the bottom of the void or install less than twenty (20) feet of casing below the bottom of the void.
- 3. When compacting fills, each lift before compaction shall not be more than 12 inches in height, and the moisture content of the fill material shall be within limits as determined by the Standard Proctor Density test of the actual soils used in specific engineered fill, ASTM D698, Standard Test Method for Laboratory Compaction Characteristics of Soil Using Standard Effort, to achieve 95 % compaction of the optimum density. Each lift shall be tested for compaction, with a minimum of two tests per lift per acre of fill. All test results shall be maintained on site and available for review.
- 4. Operator shall install signage per § 22-6A-8g (6) (B) at all source water locations included in their approved water management plan within 24 hours of water management plan activation.
- 5. Oil and gas water supply wells will be registered with the Office of Oil and Gas and all such wells will be constructed and plugged in accordance with the standards of the Bureau for Public Health set forth in its Legislative rule entitled Water Well Regulations, 64 C.S.R. 19. Operator is to contact the Bureau of Public Health regarding permit requirements. In lieu of plugging, the operator may transfer the well to the surface owner upon agreement of the parties. All drinking water wells within fifteen hundred feet of the water supply well shall be flow tested by the operator upon request of the drinking well owner prior to operating the water supply well.
- 6. Pursuant to the requirements pertaining to the sampling of domestic water supply wells/springs the operator shall, no later than thirty (30) days after receipt of analytical data provide a written copy to the Chief and any of the users who may have requested such analyses.
- 7. 24 hours prior to the initiation of the completion process the operator shall notify the Chief or his designee.
- 8. During the completion process the operator shall monitor annular pressures and report any anomaly noticed to the chief or his designee immediately.
- 9. If any explosion or other accident causing loss of life or serious personal injury occurs in or about a well or well work on a well, the well operator or its contractor shall give notice, stating the particulars of the explosion or accident, to the oil and gas inspector and the Chief, within 24 hours of said accident.
- 10. During the casing and cementing process, in the event cement does not return to the surface, the oil and gas inspector shall be notified within 24 hours.

API Number: <u>33-05907</u>

PERMIT CONDITIONS

11. The operator shall provide to the Office of Oil and Gas the dates of each of the following within 30 days of their occurrence: completion of construction of the well pad, commencement of drilling, cessation of drilling, completion of any other permitted well work, and completion of the well. Such notice shall be provided by sending an email to DEPOOGNotify@wv.gov.

WW-6B (04/15)

API NO. 47-033 -	
OPERATOR WELL	NO, Pritt South 215
Well Pad Name:	Pritt South

STATE OF WEST VIRGINIA DEPARTMENT OF ENVIRONMENTAL PROTECTION, OFFICE OF OIL AND GAS WELL WORK PERMIT APPLICATION

	tor: Arsena	l Resource:	S	494519412	Harrison	Simpson	Brownton
				Operator ID	County	District	Quadrangle
2) Operator's	Well Number	Pritt South	215	Well P	ad Name: Pritt	South	
3) Farm Name	/Surface Ow	ner: Ira and	Laura P	ritt Public Ro	oad Access: Co	ounty Route	17
4) Elevation, o	current ground	d: 1,351.8	80' E	levation, propose	i post-construc	tion: 1,354.	80'
5) Well Type	(a) Gas Other	Х	_ Oil	Un	derground Stor	age	
	(b)If Gas	Shallow	х	Deep			
		Horizontal	X				
6) Existing Pac	d: Yes or No	No			_		
 Proposed Ta Marcellus Shale 	arget Formati	on(s), Depth Heel) – 7799.0 1 1 ((s), Antic TVD Toe), 1	ipated Thickness 00ft, 0.5 psi/ft Base o	and Expected I	Pressure(s): 899.0ft (TVD Hee	el) - 7899.0ft (TVD Toe)
3) Proposed To							
) Formation a			Marcellus	shale			
			4,732 ft				
0) Proposed T	otal Measure	a Depth:	.,				
		_	6,291.11	ft			
 Proposed T Proposed F Approxima 	Horizontal Le	g Length:	6,291.11	ft 400 ft			
Proposed F Approxima	Iorizontal Le ate Fresh Wat	g Length:	6,291.11 oths:	400 ft	depths (033-00660, 033-	00850, 033-00 96 0, 03	3-00976, 033-00980, 033-0326
	Horizontal Le ate Fresh Wat Determine Fr	g Length: er Strata Dep	6,291.11 oths: epths: °	400 ft	depths (033-00660, 033-	00950, 033-00960, 03	3-00976, 033-00980, 033-0326;
1) Proposed F 2) Approxima 3) Method to 4) Approxima	Horizontal Le ate Fresh Wat Determine Fr ate Saltwater	g Length: er Strata Depresh Water D Depths: 140	6,291.11 oths: epths: °	400 ft ffsetting wells reported water			
1) Proposed F 2) Approxima 3) Method to 4) Approxima 5) Approxima	Horizontal Legate Fresh Wat Determine Frate Saltwater Inte Coal Seam	g Length: er Strata Depresh Water D Depths: 140	6,291.11 oths: epths: ° 00'	400 ft ffsetting wells reported water	S', Lower Freeport 703', Uppe		
1) Proposed F 2) Approxima 3) Method to 4) Approxima 5) Approxima	Horizontal Legate Fresh Wat Determine Frate Saltwater Inte Coal Seam the Depth to Posed well located	g Length: er Strata Depresh Water Depths: 140 1 Depths: cossible Void	6,291.11 oths: epths: 00' enstown 483', Brust (coal min	400 ft ffsetting wells reported water th Craek 582', Upper Freeport 64 ne, karst, other):	S', Lower Freeport 703', Uppe	r Killanning 778°, Middle	
1) Proposed F 2) Approxima 3) Method to 4) Approxima 5) Approxima 6) Approxima 7) Does Proporiectly overlyi	Horizontal Legate Fresh Wat Determine Frate Saltwater I ate Coal Seam the Depth to Posed well locating or adjacen	g Length: er Strata Depresh Water Depths: 140 Depths: Sossible Void	6,291.11 oths: epths: 00' enstown 483', Brust (coal min	400 ft ifsetting wells reported water th Creek 582', Upper Freeport 64 ne, karst, other):	S', Lower Freeport 703', Uppe None	r Killanning 778°, Middle	
1) Proposed F 2) Approxima 3) Method to 4) Approxima 5) Approxima 6) Approxima 7) Does Propo	Horizontal Legate Fresh Wat Determine Frate Saltwater I ate Coal Seam the Depth to Posed well locating or adjacen	g Length: er Strata Depresh Water Depths: 140 Depths: Sossible Void	6,291.11 oths: epths: 00' enstown 483', Brust (coal min	400 ft ifsetting wells reported water th Creek 582', Upper Freeport 64 ne, karst, other):	S', Lower Freeport 703', Uppe None	r Killanning 778°, Middle	3-00976, 033-00980, 033-03262 Kittanning B38', Lower Kittanning B5
1) Proposed F 2) Approxima 3) Method to 4) Approxima 5) Approxima 6) Approxima 7) Does Proporiectly overlyi	Horizontal Legate Fresh Wat Determine Frate Saltwater I ate Coal Seam the Depth to Posed well locating or adjacen	g Length: er Strata Depresh Water D Depths: 140 Depths: Bake cossible Void attion contain at to an active	6,291.11 oths: epths: 00' enstown 483', Brust (coal min	400 ft ifsetting wells reported water th Creek 582', Upper Freeport 64 ne, karst, other):	S', Lower Freeport 703', Uppe None	r Killanning 778°, Middle	

047-033-05907

API NO. 47-_033

OPERATOR WELL NO. Pritt South 215

Well Pad Name: Pritt South

18)

CASING AND TUBING PROGRAM

TYPE	Size (in)	New or Used	Grade	Weight per ft. (lb/ft)	FOOTAGE: For Drilling (ft)	INTERVALS: Left in Well (ft)	CEMENT: Fill-up (Cu. Ft.)/CTS
Conductor	24"	New	H-40	94#	80'	80'	CTS
Fresh Water	13.375"	New	J-55	54.5#	450'	450'	CTS
Coal							
Intermediate	9.625"	New	J-55	40#	1500'	1500'	CTS
Production	5.5"	New	P-110	20#	14,732'	14,732'	TOC @ 1,350'MD
Tubing							
Liners							

5DW 8/24/2017

ТҮРЕ	Size (in)	Wellbore Diameter (in)	Wall Thickness (in)	Burst Pressure (psi)	Anticipated Max. Internal Pressure (psi)	Cement Type	Cement Yield (cu. ft./k)
Conductor	24"	36"			0	Type 1. 3% Calcium	1.20
Fresh Water	13.375"	17.5"	0.38"	2730	900	Class A, 3% CaCl2	1.20
Coal					0		
Intermediate	9.625"	12.25"	0.395"	3950psi	1500	Class A, 2% CaCl2	1.29
Production	5.5"	8.5-8.75	0.361"	12,640psi	9500	Type 1	1.64/1.32
Tubing					5000		
Liners					N/A		

PACKERS

Kind:			
Sizes:			
Depths Set:	+		

RECEIVED Office of Oil and Gas RECEIVED
Office of Oil and Gas

WW-6B (10/14)

AUG 2 9 2017

WV Department of **Environmental Protection** API NO. 47- 033

OPERATOR WELL NO. Pritt South 215

Well Pad Name: Pritt South

19) Describe proposed well work, including the drilling and plugging back of any pilot hole:

The well will be started with a conductor rig drilling a 36" hole to Conductor programmed depth then running 24" casing and grout cement back to surface. The conductor rig will move out and the drilling rig will move in and rig up. The drilling rig will then spud a 17 1/2" hole and drill to fresh water casing (Surface) to the programmed depth, Run 13- 3/8" casing and cement to surface. The rig will continue drilling a 12- 1/2" intermediate hole to the programmed depth, run 9-5/8" casing and cement to surface. The rig with then continue to drill a 8- 3/4" hole to a designed Pilot Hole Depth, log the well, and then set a cement kick-off plug from Pilot hole TD to designed kick-off point. Once the plug has cured, the plan is to then start drilling the curve and lateral section to the programmed total measured depth. run 5 1/2" casing and cement according to the program.

20) Describe fracturing/stimulating methods in detail, including anticipated max pressure and max rate:

The well will be completed using a plug and perforation method and stimulated with a slickwater and sand slurry. The anticipated maximum rate will be 90 bpm and the maximum pressure will be 9,500 psi.

- 21) Total Area to be disturbed, including roads, stockpile area, pits, etc., (acres): 29.78
- 22) Area to be disturbed for well pad only, less access road (acres): 9.15
- 23) Describe centralizer placement for each casing string:

24"- No centralizers 13 3/8" - one bow spring centralizer on every other joint 9 5/8" - one bow spring centralizer every third joint from TD to surface 5 1/2" - one semi rigid centralizer on every joint from TD of casing to end of curve. Then every other joint to KOP. Every third joint from KOP to 1,400'; there will be no centralizers from 1,400' to surface.

24) Describe all cement additives associated with each cement type:

24" will be grouted from surface. The 13-3/8" casing will be cemented to surface with Class A cement and no greater than 3% CaCl (calcium chloride). The 9-5/8" casing will be cemented to surface with Type 1 cement, & no greater than 3% calcium chloride. The 5-1/2" production string will be cemented back to 1,150' (+/- 200' above the casing shoe for the 9-5/8") with Type 1 or Class A cement retarder (to extend pumpability) cellophane flaked for fluid loss, Bentonite gel as an extender (increased pumpability and fluid loss), a defoaming agent to decrease cement foaming during mixing to insure the cement is of proper weight to placement and possibly a gypsum gas blocking additive to aid in blocking/gas migration (in combination with other additive mentioned here, helps cement achieve a "right-angle" set) during the plastic phase of the cement set-up.

25) Proposed borehole conditioning procedures:

Top holes will be drilled with fresh water to KOP. At KOP, the wellbore will be loaded with synthetic oil based mud, barite-weighted mud system with such properties as to build a filter-cake on the face to the bore-hole. This will provide lubricity as well as stabilizing the well bore. We will begin rotating the drill string and mud will be circulated upon reaching TD until no further cuttings are observed coming across the shaker screens. Once clean mud is circulated back to surface, we will pull three stands of drill pipe, load the hole, pull three stands and load the hole. The weight indicator on the rig will be monitored for any occurrences of drag and if any are notices, we will re-run the previous stand of pipe pulled across and circulate 2X bottoms up while watching the shakers for signs of cuttings. Once at the base of the curve, the string will be continuously rotated while pumping 2X bottoms up. We will pull three stands and fill the hole until we reach the vertical section of the well.

*Note: Attach additional sheets as needed.



047-033-05907

Office of Gil and Gas

AUG 2 9 2017

VM/ Department of Environmental Protection

Purpose

The purpose of this pad-specific Hydraulic Fracturing Monitoring Plan is to identify and notify conventional well operators near Arsenal Resources hydraulic fracturing in Harrison County, WV prior to hydraulic fracturing at the following Arsenal Resources wells on the Pritt South 215 Pad.

Due to the apparent presence of unique geological conditions, the potential for communication between deep geologic zones exists in this area. This potential communication, via natural gas, water, or both, may occur between hydraulically fractured wells in the Marcellus formation (approximately 7,900'TVD) and existing conventional natural gas wells in the partially-depleted, relatively high permeability Benson formation (approximately 4,600' TVD).

The plan is being implemented as an additional safety measure to be utilized in conjunction with best management practices and emergency action plans for this site. These additional measures include pre-notification of conventional well operators of the timing and location of the hydraulic fracturing, establishment of measures conventional well operators should implement, and assurance that the Division of Oil and Gas is notified of the timeline, as well as any issues that may arise during fracturing.

1. Communications with Conventional Operators.

Arsenal Resources, using available data (WV Geological Survey, WVDEP Website, and IHS data service), has identified all known conventional wells and well operators within 500 feet of this pad and the lateral sections. A map showing these wells along with a list of the wells and operators is included in Attachment A.

Upon approval of this plan, Arsenal Resources will notify these operators, via letter, of the hydraulic fracturing schedule for these wells. A copy of this letter is included in Attachment B.

The letter provides recommendations to these conventional operators to 1) increase their monitoring of their wells during that time period, 2) ensure that their well head equipment is sound, and 3) provide immediate notification to Arsenal Resources and the OOG in the event of any changes in their well conditions.

Specifically, the letter recommends that conventional well operators conduct the following activities during and after fracturing operations:

- Inspect their surface equipment prior to fracturing to establish integrity and establish prefrac well conditions.
- Observe wells closely during and after fracturing and monitor for abnormal increases in water, gas or pressure.
- 3. Inspect or install master valves rated to 3,000 psi or other necessary equipment for wellhead integrity.
- Notify the OOG and Arsenal Resources if any changes in water, gas production, pressure or other anomalies are identified.



RECEIVED Office of Oil and Gas

AUG 2 9 2017

WV Department of Environmental Protection

2. Reporting

Arsenal Resources will provide information relating to the hydraulic fracturing schedule, communication with conventional operators, and ongoing monitoring of the work upon request of OOG or immediately after any event of any noted abnormalities.



Click or tap to enter a date.

Alliance Petroleum Corporation Address State

RE: Click or tap here to enter text.

Dear Sir/Madam,

Arsenal Resources has developed a Marcellus pad Pritt South 201 Pad, located in Harrison County, WV. As an owner or operator of conventional natural gas wells in this area, we are requesting your assistance in this matter.

Due to the apparent presence of unique geological conditions, the potential for communication between deep geologic zones exists in this area. This potential communication, via natural gas, water, or both, may occur between hydraulically fractured wells in the Marcellus formation (approximately 7,900' TVD) and existing conventional natural gas wells included in the attached well list for which you are believed to be the operator.

ARSENAL RESOURCES anticipates conducting hydraulic fracturing at the Pritt South 201 Pad during the Quarter of 2017. We have identified conventional natural gas wells operated by your company within 500' (lateral distance) of our newly planned wells. Plats for each well on this pad are attached.

We recommend that conventional well operators conduct the following activities before, during and after fracturing operations:

- 1. Inspect surface equipment, prior to fracturing, to establish integrity and establish well conditions.
- Observe wells closely during and after fracturing and monitor for abnormal increases in water, gas, or pressure.
- Inspect or install master valves rated to 3,000 psi or other necessary equipment for wellhead integrity.
- Notify the OOG and ARSENAL RESOURCES if any changes in water, gas production, pressure
 or other anomalies are identified.

Please feel free to contact me at 724-940-1218 with any questions or comments. You may also contact the WV Office of Oil and Gas at 304-926-0499.

Sincerely,

Kelly Davis Permitting Specialist

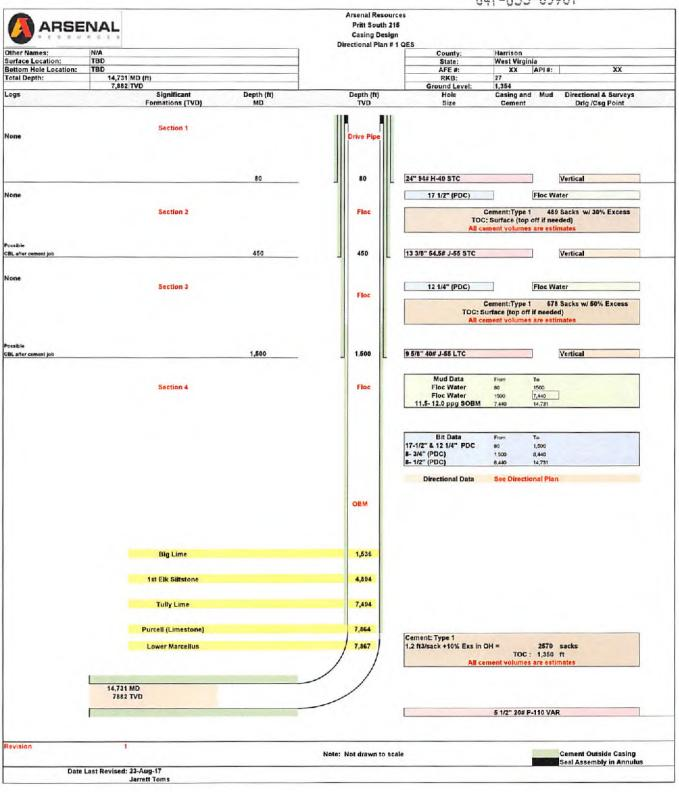
Area of Review Report - Pritt South Pad, 215 Lateral, Harrison County, WV

Name	API Number	Operator Name / Address	Well Type	Latitude	Longitude	Total Depth	Perforated Formation(s)	Producing Zones not Perforated
F Joseph 1	033-02184	Alliance Petroleum Corporation	Existing	39.258085	-80.188587	4549	Fifth, Speechley	AN
Morris 1	033-00976	Alliance Petroleum Corporation	Existing	39,248641	-80.184921	4375	Big Injun, Gantz, Benson	42
F Joseph 3	033-03008	Alliance Petroleum Corporation	Existing	39,261569	-80,191488	4596	Big Injun, Fifty-foot, Bayard, Benson	NA

Office of Oil and Gas

AUG 29 2017

WW Department of Environmental Protection



Office of Oil and Gas

AUG 29 2017

WV Department of Environmental Protection WW-9 (4/16) AUG 2 9 2017

WV Department of Environmental Protection

API Number 47 -	033	
Operator's	Well No	. Pritt South 215

STATE OF WEST VIRGINIA DEPARTMENT OF ENVIRONMENTAL PROTECTION OFFICE OF OIL AND GAS

FLUIDS/ CUTTINGS DISPOSAL & RECLAMATION PLAN

Operator Name Arsenal Resources OP Code 494519412
Watershed (HUC 10) Beards Run & Pigtail Run Quadrangle Brownton
Do you anticipate using more than 5,000 bbls of water to complete the proposed well work? Yes V
Will a pit be used? Yes V No No
If so, please describe anticipated pit waste: Produced Water
Will a synthetic liner be used in the pit? Yes No If so, what ml.? 60 ml
Proposed Disposal Method For Treated Pit Wastes: Land Application SDW 8/24/2017
Underground Injection (UIC Permit Number)
Reuse (at API Number Various Off Site Disposal (Supply form WW-9 for disposal location)
Other (Explain
Will closed loop system be used? If so, describe: Yes, The closed loop system will contain all of the drilling medium and drill cuttings on location to than be taken to a landfill.
Drilling medium anticipated for this well (vertical and horizontal)? Air, freshwater, oil based, etc. Vertical Freshwater Horizontal Synthetic oil based must
-If oil based, what type? Synthetic, petroleum, etc. Synthetic
Additives to be used in drilling medium? Bentonite, Soap and Polymer sticks, Soda Ash, Sodium Bicarbonate, Defoamer, Base Oil, Emulsifiers, Lime, & Barite
Drill cuttings disposal method? Leave in pit, landfill, removed offsite, etc. Landfill
-If left in pit and plan to solidify what medium will be used? (cement, lime, sawdust) N/A
-Landfill or offsite name/permit number? Advanced Disposal Services, Chestnut Valley Landfill
Permittee shall provide written notice to the Office of Oil and Gas of any load of drill cuttings or associated waste rejected at any
West Virginia solid waste facility. The notice shall be provided within 24 hours of rejection and the permittee shall also disclose where it was properly disposed.
I certify that I understand and agree to the terms and conditions of the GENERAL WATER POLLUTION PERMIT issued on August 1, 2005, by the Office of Oil and Gas of the West Virginia Department of Environmental Protection. I understand that the provisions of the permit are enforceable by law. Violations of any term or condition of the general permit and/or other applicable law or regulation can lead to enforcement action. I certify under penalty of law that I have personally examined and am familiar with the information submitted on this application form and all attachments thereto and that based on my inquiry of those individuals immediately responsible for obtaining the information, I believe that the information is true, accurate, and complete. I am aware that there are significant penalties for submitting false information, including the possibility of fine or imprisonment. Company Official Signature Company Official Title Designated Agent Designated Agent
25th
Subscribed and sworn before me this 25th day of August ,2017 NOTARY PUBLIC OFFICIAL SEAL
Notan Rubing State of West Virginia Kelly A EDDY
My commission expires September 18, 2018 My COMMISSION BY PURPER CORP. TO THE COMMISSION BY PURPER COMMISSION B

Operator's Well No. Pritt South 215

	ent: Acres Disturbed_	29.78 Prevegetation pH 6.8	average
Lime 4	Tons/acre or to corr	ect to pH 6.0-7.5	
Fertilizer type 10-20)-20		
Fertilizer amount 500	0	lbs/acre	
Mulch 2		Tons/acre	
		Seed Mixtures	
Tem	porary	Permanent	
Seed Type	lbs/acre	Seed Type	lbs/acre
Annual Rye	40	Swisher Meadow Mix	100
Field Bromegrass	40		
Winter Rye	168		
Winter Wheat	180		
Attach: Maps(s) of road, location, pit ar provided). If water from the pit acreage, of the land application Photocopied section of involved	will be land applied, in area.	d application (unless engineered plans including this clude dimensions (L x W x D) of the pit, and dimensions	s info have been sions (L x W), and
Maps(s) of road, location, pit are provided). If water from the pit acreage, of the land application	will be land applied, in area. d 7.5' topographic sheet	clude dimensions (L x W x D) of the pit, and dimens	s info have been sions (L x W), an
Maps(s) of road, location, pit as provided). If water from the pit acreage, of the land application Photocopied section of involved Plan Approved by:	will be land applied, in area. d 7.5' topographic sheet	clude dimensions (L x W x D) of the pit, and dimens	sions (L x W), an
Maps(s) of road, location, pit are provided). If water from the pit acreage, of the land application Photocopied section of involved Plan Approved by: Pre-seed / I	will be land applied, in area. d 7.5' topographic sheet A Warra mulch all distu	clude dimensions (L x W x D) of the pit, and dimense	oly possible
Maps(s) of road, location, pit are provided). If water from the pit acreage, of the land application Photocopied section of involved Plan Approved by: Pre-seed / I	will be land applied, in area. d 7.5' topographic sheet A Warra mulch all distu	clude dimensions (L x W x D) of the pit, and dimens	oly possible
Maps(s) of road, location, pit are provided). If water from the pit acreage, of the land application Photocopied section of involved Plan Approved by: Pre-seed / I	will be land applied, in area. d 7.5' topographic sheet A Warra mulch all distu	clude dimensions (L x W x D) of the pit, and dimense	oly possible
Maps(s) of road, location, pit are provided). If water from the pit acreage, of the land application Photocopied section of involved Plan Approved by: Plan Approved by: Pre-seed / I per regulation. Upg	will be land applied, in area. d 7.5' topographic sheet A Warra mulch all distu	clude dimensions (L x W x D) of the pit, and dimense	oly possible
Maps(s) of road, location, pit are provided). If water from the pit acreage, of the land application Photocopied section of involved Plan Approved by: Plan Approved by: Pre-seed / I per regulation. Upg	will be land applied, in area. d 7.5' topographic sheet A Warra mulch all distu	clude dimensions (L x W x D) of the pit, and dimense	oly possible
Maps(s) of road, location, pit are provided). If water from the pit acreage, of the land application Photocopied section of involved Plan Approved by: Plan Approved by: Pre-seed / I per regulation. Upg	will be land applied, in area. d 7.5' topographic sheet A Warra mulch all distu	clude dimensions (L x W x D) of the pit, and dimense	oly possible
Maps(s) of road, location, pit are provided). If water from the pit acreage, of the land application Photocopied section of involved Plan Approved by: Plan Approved by: Pre-seed / I per regulation. Upg	will be land applied, in area. d 7.5' topographic sheet A Warra mulch all distu	clude dimensions (L x W x D) of the pit, and dimense	oly possible
Maps(s) of road, location, pit are provided). If water from the pit acreage, of the land application Photocopied section of involved Plan Approved by: Plan Approved by: Pre-seed / I per regulation. Upg	will be land applied, in area. d 7.5' topographic sheet A Warra mulch all distu	clude dimensions (L x W x D) of the pit, and dimense	oly possible
Maps(s) of road, location, pit are provided). If water from the pit acreage, of the land application Photocopied section of involved Plan Approved by: Plan Approved by: Per regulation. Upg necessary.	will be land applied, in area. d 7.5' topographic sheet when the state of the sta	bed areas as soon as reasonab	oly possible
Maps(s) of road, location, pit are provided). If water from the pit acreage, of the land application Photocopied section of involved Plan Approved by: Plan Approved by: Pre-seed / I per regulation. Upg	will be land applied, in area. d 7.5' topographic sheet when the state of the sta	clude dimensions (L x W x D) of the pit, and dimense	oly possible

AUG 29 2017



SITE SAFETY PLAN

Pritt South #215 WELL PAD

911 Address:

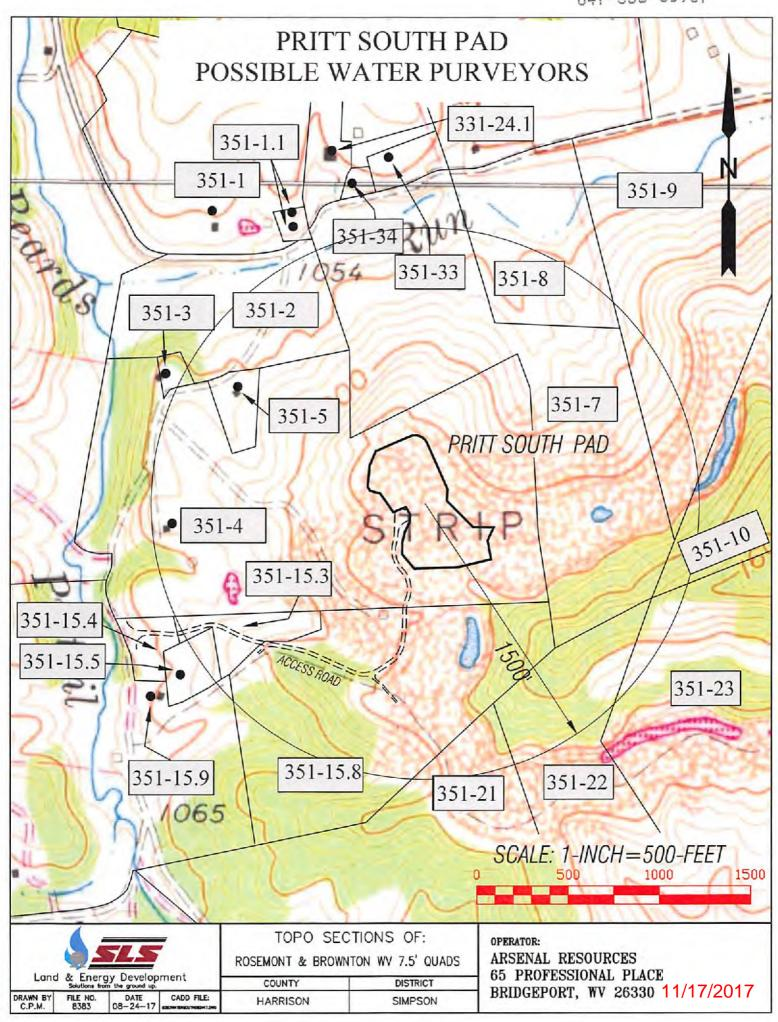
3460 Green Valley Road

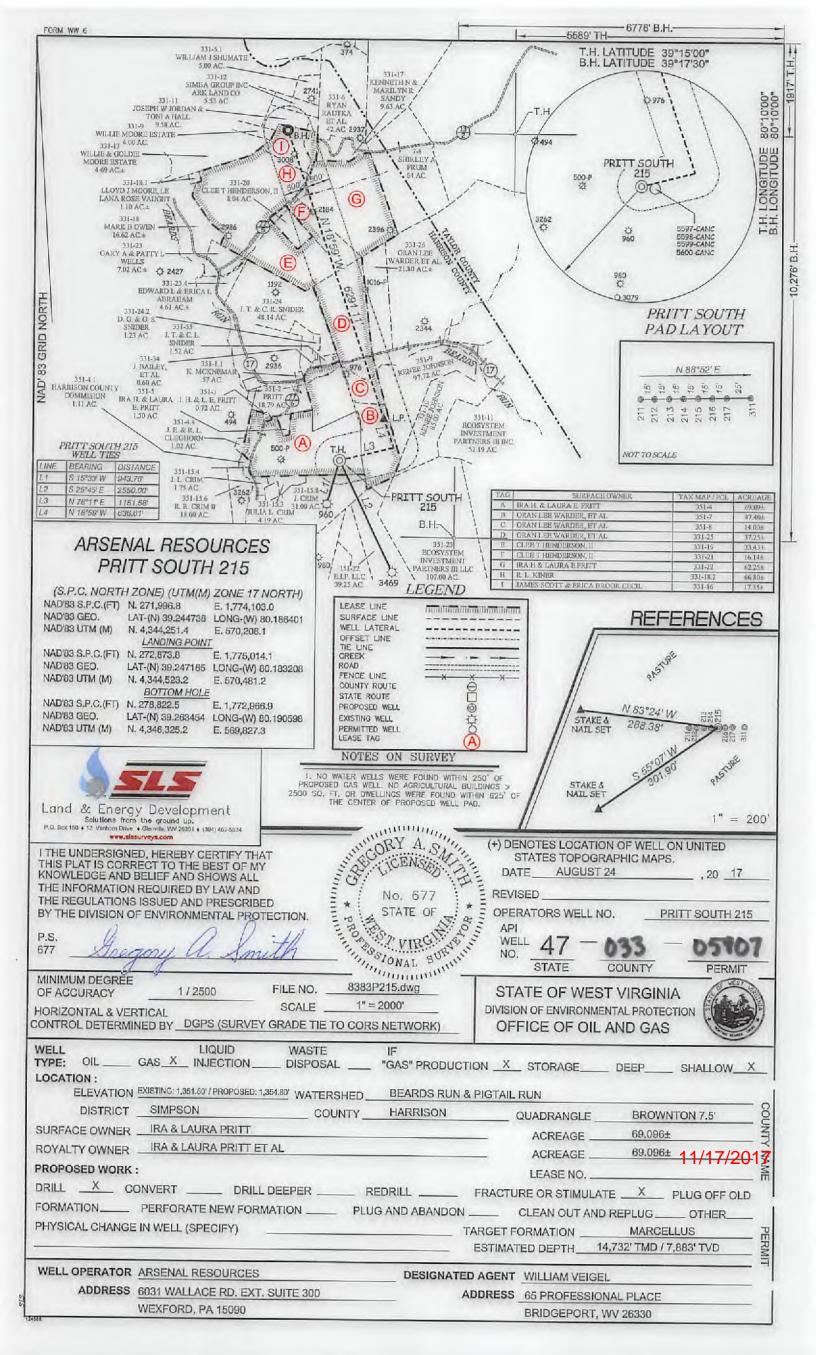
Bridgeport, WV 26330

SAW 8/24/2017

> RECEIVED Office of Oil and Gas

AUG 2 9 2017





Operator's Well No.	Pritt South 215
---------------------	-----------------

INFORMATION SUPPLIED UNDER WEST VIRGINIA CODE Chapter 22, Article 6A, Section 5(a)(5) IN LIEU OF FILING LEASE(S) AND OTHER CONTINUING CONTRACT(S)

Under the oath required to make the verification on page 1 of this Notice and Application, I depose and say that I am the person who signed the Notice and Application for the Applicant, and that –

- (1) the tract of land is the same tract described in this Application, partly or wholly depicted in the accompanying plat, and described in the Construction and Reclamation Plan;
- (2) the parties and recordation data (if recorded) for lease(s) or other continuing contract(s) by which the Applicant claims the right to extract, produce or market the oil or gas are as follows:

Lease Name or
Number Grantor, Lessor, etc. Grantee, Lessee, etc. Royalty Book/Page

* See Attached

RECEIVED Office of Oil and Gas

AUG 2 9 2017

WV Department of Environmental Protection

Acknowledgement of Possible Permitting/Approval In Addition to the Office of Oil and Gas

The permit applicant for the proposed well work addressed in this application hereby acknowledges the possibility of the need for permits and/or approvals from local, state, or federal entities in addition to the DEP, Office of Oil and Gas, including but not limited to the following:

- WV Division of Water and Waste Management
- WV Division of Natural Resources WV Division of Highways
- U.S. Army Corps of Engineers
- U.S. Fish and Wildlife Service
- County Floodplain Coordinator

The applicant further acknowledges that any Office of Oil and Gas permit in no way overrides, replaces, or nullifies the need for other permits/approvals that may be necessary and further affirms that all needed permits/approvals should be acquired from the appropriate authority before the affected activity is initiated.

Well Operator: Arsenal Resources

By: William Veigel

Its: Designated Agent

Page 1 of 10

	AA	Attachment to WW-6A1. Pritt South 215			
Letter Designation/Number Designation on Plat	Grantor, Lessor, Assignor, etc.	Grantee, Lessee, Assignee, etc.	Royalty	Book/Page	Acreage
A [Lease 00006622 (WVL03143.000)]	Ira Pritt and Laura E. Pritt, Husband and Wife	Carrizo (Marcellus) LLC	15.00%	1448 / 804 1579/26	92.06
	Carrizo (Marcellus) LLC	ACP II Marcellus LLC and Carrizo (Marcellus) LLC		1460/1083	
	Carrizo (Marcellus) LLC and ACP II Marcellus LLC	PDC Mountaineer, LLC		1518/395	
	PDC Mountaineer, LLC	River Ridge Energy, LLC		59/1263	
9 G	O. Carl Morris and Rachel L. Morris, his wife; William T. Morris and Willa				:
[Lease 00004364 (WVL00561.000)]	R. Morris, his wife; Mary Morris Warder and Willis E. Warder, her	Petroleum Development Corporation	12.50%	1018/107	122
	Petroleum Development	PDC Mountaineer, LLC		1474/612	
	Corporation			20(4)02	
	PDC Mountaineer, LLC	River Ridge Energy, LLC		59/1263	
E, F [Lease 00004184 (WVL00469.001)]	Bernard F. Joseph and Frenna J. Joseph, his wife	Petroleum Development Corporation	12.50%	1088/890	157
	Petroleum Development Corporation	PDC Mountaineer, LLC		1440/364	
	PDC Mountaineer, LLC	River Ridge Energy, LLC		59/1263	
G [Lease 00007873]	Walter B. Goodwin and Dorothy Goodwin, his wife	Petro-Lewis Corporation	12.50%	1062/396	62.25
	Petro-Lewis Corporation	Partnership Properties Company		1072/213	
	Partnership Properties Company	Eastern American Energy Corporation		1124/449	
	Eastern American Energy Corporation	Energy Corporation of America		59/879 1441/1003	
	Energy Corporation of America	Mar Key, LLC		1596/1233	

RECEIVED Office of Oil and Gas

WV Department of Environmental Protection

H [Lease 00007842]	Mark Rodney Nuzum, a married man dealing in his sole and separate property	Mar Key, LLC	12.50%	1597/404	37.78
H [Lease 00007845]	Janielle Elizabeth Williams, a single woman	Mar Key, LLC	12.50%	1599/318	37.78
H [Lease 00007846]	Terry Lewis Nuzum, a single man	Mar Key, LLC	12.50%	1598/1179	37.78
l [Lease 00004034 (WVL00410.001)]	Eileen Oldroyd and Arthur D. Oldroyd, her husband, and Bernice E. Casey, widow	West Virginia Energies, Inc.	12.50%	1130/523	17.35
	West Virginia Energies, Inc.	Petroleum Development Corporation		1138/155	
	Petroleum Development Corporation	PDC Mountaineer, LLC		1440/364	
	PDC Mountaineer, LLC	River Ridge Energy, LLC		59/1263	
l [Lease 00004048 (WVL00410.015)]	Bernard F. Joseph and Frenna J. Joseph, his wife	Petroleum Development Corporation	12.50%	1135/107	17.35
	Petroleum Development Corporation	PDC Mountaineer, LLC		1440/364	
	PDC Mountaineer, LLC	River Ridge Energy, LLC		59/1263	

PECEIVED Office of Oil and Gas

WV Decartment of Environmental Protection

West Virginia Secretary of State — Online Data Services

Business and Licensing

Online Data Services Help

Business Organization Detail

NOTICE: The West Virginia Secretary of State's Office makes every reasonable effort to ensure the accuracy of information. However, we make no representation or warranty as to the correctness or completeness of the information. If information is missing from this page, it is not in the The West Virginia Secretary of State's database.

MAR KEY LLC

Organization Information								
Org Type	Effective Date	Established Date	Filing Date	Charter	Class	Sec Type	Termination Date	Termination Reason
LLC Limited Liability Company	7/11/2011		7/11/2011	Domestic	Profit			

Business Purpose	2111 - Mining, Quarrying, Oil & Gas Extraction - Oil and Gas Extraction - Crude Oil and Natural Gas Extraction	Capital Stock		
Charter County		Control Number	99Q1F	
Charter State	w	Excess Acres		
At Will Term	Α	Member Managed	MBR	
At Will Term Years		Par Value		Office of Cil and

Wy Department of Wy Departmental Protection Environmental Protection 11/17/2017

Authorized Shares	
	\dashv

Addresses		
Туре	Address	
Designated Office Address	65 PROFESSIONAL PLACE SUITE 200 BRIDGEPORT, WV, 26330	
Mailing Address	6031 WALLACE ROAD EXTENSION SUITE 300 WEXFORD, PA, 15090 USA	
Notice of Process Address	CORPORATION SERVICE COMPANY 209 WEST WASHINGTON STREET CHARLESTON, WV, 25302	
Principal Office Address	6031 WALLACE ROAD EXTENSION SUITE 300 WEXFORD, PA, 15090 USA	
/pe	Address	

Officers		
Туре	Name/Address	
Member	MOUNTAINEER KEYSTONE ENERGY LLC 6031 WALLACE ROAD EXTENSION SUITE 300 WEXFORD, PA, 15090	
Organizer	PAUL M HERZING 560 EPSILON DR. PITTSBURGH, PA, 15238 USA	
уре	Name/Address	

	AUG 292	ρ17
Annual Reports	WV Departm Environmental P	Int of
Date filed		
	11/1	7/201

Date filed	
5/8/2012	
6/28/2013	-
4/28/2014	
6/30/2015	
6/20/2016	

For more information, please contact the Secretary of State's Office at 304-558-8000.

Thursday, February 23, 2017 — 9:08 AM

© 2017 State of West Virginia

RECEIVED Office of Oil and Gas

AUG 29 2017

Agreement to Drill, Complete and Operate Oil & Gas Wells

This Agreement to Drill, Complete and Operate Oil & Gas Wells (this "Agreement"), by and among Arsenal Resources LLC, a West Virginia limited liability company ("Arsenal"), River Ridge Energy, LLC, a Delaware limited liability company ("River Ridge Holdings"), and River Ridge Energy, Holdings, LLC, a Delaware limited liability company ("River Ridge Holdings"), is effective as of March 1, 2017. (the "Effective Date") and sets forth the terms pursuant to which Arsenal will drill, complete and operate the Wells (as defined below) on behalf of River Ridge and River Ridge Holdings. Arsenal, River Ridge, and River Ridge Holdings are each a "Party" and are collectively the "Parties". In consideration of the foregoing and the respective agreements hereinafter set forth and the mutual benefits to be derived therefrom, the Parties, intending to be legally bound, hereby agree as follows:

- 1. Term: This Agreement is effective from the Effective Date until terminated by Arsenal on the one hand or River Ridge and River Ridge Holdings on the other hand with 30 days' written notice to the other Party or Parties, as applicable (the "Term").
- 2. Authorization to Operate: River Ridge and River Holdings authorize Arsenal to undertake and perform, on River Ridge and River Ridge Holdings behalf, all operations, including without limitation permit applications, well pad preparation, drilling and completing wells, and marketing gas, oil and other hydrocarbons therefrom with respect to all oil and gas wells to be drilled on oil and gas leasehold acreage held by River Ridge or River Ridge Holdings. River Ridge, River Ridge Holdings and Arsenal are affiliates with a common parent. Arsenal was formed to operate oil and gas leasehold acreage held by River Ridge, River Ridge Holdings and certain other affiliates. Arsenal agrees that it shall, in a good and workmanlike manner and in accordance with industry standards as they prevail in the area, drill, complete and operate oil and gas wells on leasehold acreage owned by River Ridge or River Ridge Holdings from time to time as directed by River Ridge or River Ridge Holdings (collectively, the "Wells").
- 3. No Third Party Beneficiary: This Agreement is for the benefit of the Parties and is not for the benefit of any third party.
- 4. Counterparts: This Agreement may be simultaneously executed in several counterparts and via facsimile or similar electronic transmittal, each of which shall be deemed to be an original and taken together shall constitute one and the same instrument.

[Signature Page Follows]

Office of Oil and Gas

. WV Department of Environmental Protection

11/17/2017

IN WITNESS WHEREOF, Arsenal, River Ridge, and River Ridge Holdings have caused their duly authorized representatives to execute this Agreement as of the Effective Date.

ARSENAL RESOURCES LLC

Name: Joel E. Symonds

Title: Vice President - Land

RIVER RIDGE ENERGY, LLC

Name: Joel E. Symonds

Title: Vice President - Land

RIVER RIDGE HOLDINGS, LLC

Name: Joel E. Symonds

Title: Vice President - Land

RECEIVED Office of Cil and Gas

AUG 29 2017

WV Department of Environmental Protection 11/17/2017

Agreement to Drill, Complete and Operate Oil & Gas Wells

This Agreement to Drill, Complete and Operate Oil & Gas Wells (this "Agreement"), by and among Mountaineer Keystone LLC, a West Virginia limited liability company ("Mountaineer Keystone"), PDC Mountaineer, LLC, a Delaware limited liability company ("PDC"), and PDC Mountaineer Holdings, LLC, a Delaware limited liability company ("PDC Holdings"), is effective as of October 15, 2014. (the "Effective Date") and sets forth the terms pursuant to which Mountaineer Keystone will drill, complete and operate the Wells (as defined below) on behalf of PDC and PDC Holdings. Mountaineer Keystone, PDC, and PDC Holdings are each a "Party" and are collectively the "Parties". In consideration of the foregoing and the respective agreements hereinafter set forth and the mutual benefits to be derived therefrom, the Parties, intending to be legally bound, hereby agree as follows:

- 1. Term: This Agreement is effective from the Effective Date until terminated by Mountaineer Keystone on the one hand or PDC and PDC Holdings on the other hand with 30 days' written notice to the other Party or Parties, as applicable (the "Term").
- 2. Authorization to Operate: PDC and PDC Holdings authorize Mountaineer Keystone to undertake and perform, on PDC and PDC Holdings behalf, all operations, including without limitation permit applications, well pad preparation, drilling and completing wells, and marketing gas, oil and other hydrocarbons therefrom with respect to all oil and gas wells to be drilled on oil and gas leasehold acreage held by PDC or PDC Holdings. PDC, PDC Holdings and Mountaineer Keystone are affiliates with a common parent. Mountaineer Keystone was formed to operate oil and gas leasehold acreage held by PDC, PDC Holdings and certain other affiliates. Mountaineer Keystone agrees that it shall, in a good and workmanlike manner and in accordance with industry standards as they prevail in the area, drill, complete and operate oil and gas wells on leasehold acreage owned by PDC or PDC Holdings from time to time as directed by PDC or PDC Holdings (collectively, the "Wells").
- 3. No Third Party Beneficiary: This Agreement is for the benefit of the Parties and is not for the benefit of any third party.
- 4. Counterparts: This Agreement may be simultaneously executed in several counterparts and via facsimile or similar electronic transmittal, each of which shall be deemed to be an original and taken together shall constitute one and the same instrument.

[Signature Page Follows]

RECEIVED Office of Oil and Gas

AUG 2 9 2017

WV Department of Environmental Protection IN WITNESS WHEREOF, Mountaineer Kcystone, PDC, and PDC Holdings have caused their duly authorized representatives to execute this Agreement as of the Effective Date.

MOUNTAINEER KEYSTONE LLC

By: Name: 2.4-1 Keel

Title: CEO

PDC MOUNTAINEER, LLC

Name: Blat Kal

Title: Coo

PDC MOUNTAINEER HOLDINGS, LLC

Name: Rhat Keel

Title: CEO

RECEIVED Office of Oil and Gas

AUG 2 9 2017

VM/ Denartment of Environmental Protection





August 24, 2017

Mr. James Martin, Chief of Oil and Gas West Virginia Department of Environmental Protection 601 57th Street, SE Charleston, WV 25304

RE: Ownership of Roadways; Pritt South Pad; 211HM - 217HM

Dear Mr. Martin:

In preparation of filing a permit application for the above referenced well, the Title Department of Arsenal Resources has conducted a thorough title examination in order to determine the ownership of the oil and gas underlying all roadways crossed by the proposed well[s]. The findings of the title examination show that some of the roadways crossed by the proposed well[s] are owned in fee by the West Virginia Department of Transportation, Division of Highways and that some are only right of ways. If owned in fee by the West Virginia Department of Transportation, Division of Highways, a lease covering its interest in the roadway or roadways has been properly obtained and provided in the application materials. If a right of way only, the oil and gas underlying such roadway or roadways is owned by the adjoining landowners and is also covered by the leaseholds provided in the application materials.

If you have any questions, concerns or need further information, please do not hesitate to contact me at the address listed below.

Sincerely.

Coty Brandon

Senior Title Attorney

ty Brandon

RECEIVED Office of Oil and Gas

AUG 2 9 2017

WV Department of Environmental Protection

6031 Wallace Road Ext, Suite 300 Wexford, PA 15090 P: 724-940-1100 F: 800-428-0981 www.arsenairesources.com

STATE OF WEST VIRGINIA DEPARTMENT OF ENVIRONMENTAL PROTECTION, OFFICE OF OIL AND GAS NOTICE CERTIFICATION

Notice has been given: Pursuant to the provisions in West Virginia Code § 22-6 below for the tract of land as follows: State: West Virginia County: Harrison	Well Pad Name	II No. Pritt South 215 Pritt South
Pursuant to the provisions in West Virginia Code § 22-oblew for the tract of land as follows: State: West Virginia County: Harrison	Well Pad Name	e: Pritt South
Pursuant to the provisions in West Virginia Code § 22-oblew for the tract of land as follows: State: West Virginia County: Harrison	6A, the Operator has provided the required	d parties with the Notice Forms listed
Pursuant to the provisions in West Virginia Code § 22-oblew for the tract of land as follows: State: West Virginia County: Harrison	6A, the Operator has provided the required	d parties with the Notice Forms listed
State: West Virginia County: Harrison		a parties with the riotice rolling fisted
County: Harrison		
· · · · · · · · · · · · · · · · · · ·		208.1
District. Ciarres	Northing: 4,34	4,251.4
District: Simpson		nty Route 17
Quadrangle: Brownton	Generally used farm name: Ira F	Pritt
Watershed: Beards Run & Pigtail Run	_	
it has provided the owners of the surface described information required by subsections (b) and (c), section of giving the surface owner notice of entry to survey requirements of subsection (b), section sixteen of this Virginia Code § 22-6A-11(b), the applicant shall tender of this article have been completed by the applicant.	sixteen of this article; (ii) that the require pursuant to subsection (a), section ten of article were waived in writing by the	ement was deemed satisfied as a result of this article six-a; or (iii) the notice surface owner; and Pursuant to West
Pursuant to West Virginia Code § 22-6A, the Operator that the Operator has properly served the required par *PLEASE CHECK ALL THAT APPLY		OOG OFFICE USE ONLY
☐ 1. NOTICE OF SEISMIC ACTIVITY or SEI	NOTICE NOT REQUIRED BECAUSE SMIC ACTIVITY WAS CONDUCTED	
☐ 2. NOTICE OF ENTRY FOR PLAT SURVEY	or NO PLAT SURVEY WAS COND	UCTED RECEIVED
NO	NOTICE NOT REQUIRED BECAUSE TICE OF ENTRY FOR PLAT SURVEY AS CONDUCTED or	RECEIVED/ NOT REQUIRED
	WRITTEN WAIVER BY SURFACE ((PLEASE ATTACH)	OWNER
■ 4. NOTICE OF PLANNED OPERATION		☐ RECEIVED
■ 5. PUBLIC NOTICE		RECEIVED
■ 6. NOTICE OF APPLICATION		RECEIVED

Required Attachments:

The Operator shall attach to this Notice Certification Form all Notice Forms and Certifications of Notice that have been provided to the required parties and/or any associated written waivers. For the Public Notice, the operator shall attach a copy of the Class II Legal Advertisement with publication date verification or the associated Affidavit of Publication. The attached Notice Forms and Certifications of Notice shall serve as proof that the required parties have been noticed as required under West Virginia Code § 22-6A. Pursuant to West Virginia Code § 22-6A-11(b), the Certification of Notice to the person may be made by affidavit of personal service, the return receipt card or other postal receipt for certified mailing.

AUG 2 9 2017

Office of Uil and Gas

By:

Certification of Notice is hereby given:

THEREFORE, I William Veige ___, have read and understand the notice requirements within West Virginia Code § 22-6A. I certify that as required under West Virginia Code § 22-6A, I have served the attached copies of the Notice Forms, identified above, to the required parties through personal service, by registered mail or by any method of delivery that requires a receipt or signature confirmation. I certify under penalty of law that I have personally examined and am familiar with the information submitted in this Notice Certification and all attachments, and that based on my inquiry of those individuals immediately responsible for obtaining the information, I believe that the information is true accurate and complete. I am aware that there are significant penalties for submitting false information, including the possibility of fine and imprisonment.

Well Operator: Arsenal Resources

William Veigel

Its: Designated Agent

Telephone: 724-940-1218 Address: 6031 Wallace Road Extension, Suite 300

Wexford, PA 15090

Facsimile: 304-848-9134

Email: keddy@arsenalresources.com

NOTARY PUBLIC OFFICIAL SEAL STATE OF WEST VIRGINIA KELLY A. EDDY RT 2 BOX 225A JANE LEW, WV 26378 MY COMMISSION EXPIRES SEPT. 18, 2018 Subscribed and sworn before me this 25

day of Au

My Commission Expires

Notary Public

Oil and Gas Privacy Notice:

The Office of Oil and Gas processes your personal information, such as name, address and telephone number, as part of our regulatory duties. Your personal information may be disclosed to other State agencies or third parties in the normal course of business or as needed to comply with statutory or regulatory requirements, including Freedom of Information Act requests. Our office will appropriately secure your personal information. If you have any questions about our use or your personal information, please contact DEP's Chief Privacy Officer at depprivacyofficer@wv.gov.

RECEIVED Office of Oil and Gas

WW-6A (9-13)

API NO. 47- 033 OPERATOR WELL NO. Pritt South 215 Well Pad Name: Pritt South

STATE OF WEST VIRGINIA DEPARTMENT OF ENVIRONMENTAL PROTECTION, OFFICE OF OIL AND GAS NOTICE OF APPLICATION

8-28-17
APPROVAL FOR THE
OF AN IMPOUNDMENT OR PIT
-10(b)
-10(D)
THOD OF DELIVERY THAT REQUIRES A
CEIPT OR SIGNATURE CONFIRMATION
located; (2) The owners of record of the surface tract or tracts overlying the c, if the surface tract is to be used for roads or other land disturbance as resuant to subsection (c), section seven of this article; (3) The coal owner, ill proposed to be drilled is located [sic] is known to be underlain by one or refer tracts overlying the oil and gas leasehold being developed by the proposed instruction, enlargement, alteration, repair, removal or abandonment of any (5) Any surface owner or water purveyor who is known to the applicant to one thousand five hundred feet of the center of the well pad which is used to and (6) The operator of any natural gas storage field within which the hree tenants in common or other co-owners of interests described in ideant may serve the documents required upon the person described in the on eight, article one, chapter eleven-a of this code. (2) Notwithstanding any not notice to a landowner, unless the lien holder is the landowner. W. Va. o provide the Well Site Safety Plan ("WSSP") to the surface owner and any ing as provided in section 15 of this rule.
ice ☑Well Plat Notice is hereby provided to:
COAL OWNER OR LESSEE
Name: See Attached List
Address:
COAL OPERATOR
Name:
Address:
Tituli bibli
☑ SURFACE OWNER OF WATER WELL
AND/OR WATER PURVEYOR(s)
Address:
HONER LEON OF LAWALLEUP LE CAR SMORA CHE FIRE
OPERATOR OF ANY NATURAL GAS STORAGE FIELD
Name:
Name:
*Please attach additional forms if necessary

Office of Oil and Gas

AUG 2 9 2017 WV 11/17/2017 Environmental Protection WW-6A (8-13) Office of Calanta Gas

AUG 2 9 2017

Why the selection of B. To named by the cools

API NO. 47-033

OPERATOR WELL NO. Pritt South 215

Well Pad Name: Pritt South

Notice is hereby given:

Pursuant to West Virginia Code § 22-6A-10(b), notice is hereby given that the undersigned well operator has applied for a permit for well work or for a certificate of approval for the construction of an impoundment or pit.

This Notice Shall Include:

Pursuant to W. Va. Code § 22-6A-10(b), this notice shall include: (1) copies of the application; (2) the erosion and sediment control plan required by section seven of this article; and (3) the well plat.

Pursuant to W. Va. Code § 22-6A-10(f), this notice shall include: (1) a statement of the time limits for filing written comments; (2) who may file written comments; (3) the name and address of the secretary for the purpose of filing the comments and obtaining additional information; and (4) a statement that the persons may request, at the time of submitting written comments, notice of the permit decision and a list of persons qualified to test water.

Pursuant to W. Va. Code R. § 35-8-5.7.a, the operator shall provide the Well Site Safety Plan to the surface owner and any water purveyor or surface owner subject to notice and water testing as provided in section 15 of this rule.

Pursuant to W. Va. Code R. § 35-8-15.2.c, this notice shall: (1) contain a statement of the surface owner's and water purveyor's right to request sampling and analysis; (2) advise the surface owner and water purveyor of the rebuttable presumption for contamination or deprivation of a fresh water source or supply; advise the surface owner and water purveyor that refusal to allow the operator to conduct a pre-drilling water well test constitutes a method to rebut the presumption of liability; (3) advise the surface owner and water purveyor of his or her independent right to sample and analyze any water supply at his or her own expense; advise the surface owner and water purveyor whether or not the operator will utilize an independent laboratory to analyze any sample; and (4) advise the surface owner and or water purveyor that he or she can obtain from the Chief a list of water testing laboratories in the subject area capable of and qualified to test water supplies in accordance with standard acceptable methods.

Additional information related to horizontal drilling may be obtained from the Secretary, at the WV Department of Environmental Protection headquarters, located at 601 57th Street, SE, Charleston, WV 25304 (304-926-0450) or by visiting www.dep.wv.gov/oil-and-gas/pages/default.aspx.

Well Location Restrictions

Pursuant to W. Va. Code § 22-6A-12, Wells may not be drilled within two hundred fifty feet measured horizontally from any existing water well or developed spring used for human or domestic animal consumption. The center of well pads may not be located within six hundred twenty-five feet of an occupied dwelling structure, or a building two thousand five hundred square feet or larger used to house or shelter dairy cattle or poultry husbandry. This limitation is applicable to those wells, developed springs, dwellings or agricultural buildings that existed on the date a notice to the surface owner of planned entry for surveying or staking as provided in section ten of this article or a notice of intent to drill a horizontal well as provided in subsection (b), section sixteen of this article was provided, whichever occurs first, and to any dwelling under construction prior to that date. This limitation may be waived by written consent of the surface owner transmitted to the department and recorded in the real property records maintained by the clerk of the county commission for the county in which such property is located. Furthermore, the well operator may be granted a variance by the secretary from these distance restrictions upon submission of a plan which identifies the sufficient measures, facilities or practices to be employed during well site construction, drilling and operations. The variance, if granted, shall include terms and conditions the department requires to ensure the safety and protection of affected persons and property. The terms and conditions may include insurance, bonding and indemnification, as well as technical requirements. (b) No well pad may be prepared or well drilled within one hundred feet measured horizontally from any perennial stream, natural or artificial lake, pond or reservoir, or a wetland, or within three hundred feet of a naturally reproducing trout stream. No well pad may be located within one thousand feet of a surface or ground water intake of a public water supply. The distance from the public water supply as identified by the department shall be measured as follows: (1) For a surface water intake on a lake or reservoir, the distance shall be measured from the boundary of the lake or reservoir. (2) For a surface water intake on a flowing stream, the distance shall be measured from a semicircular radius extending upstream of the surface water intake. (3) For a groundwater source, the distance shall be measured from the wellhead or spring. The department may, in its discretion, waive these distance restrictions upon submission of a plan identifying sufficient measures, facilities or practices to be employed during well site construction, drilling and operations to protect the waters of the state. A waiver, if granted, shall impose any permit conditions as the secretary considers necessary. (c) Notwithstanding the foregoing provisions of this section, nothing contained in this section prevents an operator from conducting the activities permitted or authorized by a Clean Water Act Section 404 permit or other approval from the United States Army Corps of Engineers within any waters of the state or within the restricted areas referenced in this section. (d) The well location restrictions set forth in this section shall not apply to any well on a multiple well pad if at least one of the wells was permitted prior to the effective date of this article. (e) The secretary shall, by December 31, 2012, report to the Legislature on the noise, light, dust and volatile organic compounds generated by the drilling of horizontal wells as they relate to the well location restrictions regarding occupied dwelling structures pursuant to this section. Upon a finding, if any, by the secretary that the well location restrictions regarding occupied dwelling structures are inadequate or otherwise require alteration to address the items WW-6A (8-13)

API NO. 47-033__-

OPERATOR WELL NO. Pritt South 215

Well Pad Name: Pritt South

examined in the study required by this subsection, the secretary shall have the authority to propose for promulgation legislative rules establishing guidelines and procedures regarding reasonable levels of noise, light, dust and volatile organic compounds relating to drilling horizontal wells, including reasonable means of mitigating such factors, if necessary.

Water Well Testing:

Pursuant to West Virginia Code § 22-6A-10(d), notification shall be made, with respect to surface landowners identified in subsection (b) or water purveyors identified in subdivision (5), subsection (b) of this section, of the opportunity for testing their water well. The operator shall provide an analysis to such surface landowner or water purveyor at their request.

Water Testing Laboratories:

Pursuant to West Virginia Code § 22-6A-10(i), persons entitled to notice pursuant to subsection (b) of this section may contact the department to ascertain the names and locations of water testing laboratories in the subject area capable and qualified to test water supplies in accordance with standard accepted methods. In compiling that list of names the department shall consult with the state Bureau for Public Health and local health departments. A surface owner and water purveyor has an independent right to sample and analyze any water supply at his or her own expense. The laboratory utilized by the operator shall be approved by the agency as being certified and capable of performing sample analyses in accordance with this section.

Rebuttable Presumption for Contamination or Deprivation of a Fresh Water Source or Supply:

W. Va. Code § 22-6A-18 requires that (b) unless rebutted by one of the defenses established in subsection (c) of this section, in any action for contamination or deprivation of a fresh water source or supply within one thousand five hundred feet of the center of the well pad for horizontal well, there is a rebuttable presumption that the drilling and the oil or gas well or either was the proximate cause of the contamination or deprivation of the fresh water source or supply. (c) In order to rebut the presumption of liability established in subsection (b) of this section, the operator must prove by a preponderance of the evidence one of the following defenses: (1) The pollution existed prior to the drilling or alteration activity as determined by a predrilling or prealteration water well test. (2) The landowner or water purveyor refused to allow the operator access to the property to conduct a predrilling or prealteration water well test. (3) The water supply is not within one thousand five hundred feet of the well. (4) The pollution occurred more than six months after completion of drilling or alteration activities. (5) The pollution occurred as the result of some cause other than the drilling or alteration activity. (d) Any operator electing to preserve its defenses under subdivision (1), subsection (c) of this section shall retain the services of an independent certified laboratory to conduct the predrilling or prealteration water well test. A copy of the results of the test shall be submitted to the department and the surface owner or water purveyor in a manner prescribed by the secretary. (e) Any operator shall replace the water supply of an owner of interest in real property who obtains all or part of that owner's supply of water for domestic, agricultural, industrial or other legitimate use from an underground or surface source with a comparable water supply where the secretary determines that the water supply has been affected by contamination, diminution or interruption proximately caused by the oil or gas operation, unless waived in writing by that owner. (f) The secretary may order the operator conducting the oil or gas operation to: (1) Provide an emergency drinking water supply within twenty-four hours; (2) Provide temporary water supply within seventy-two hours; (3) Within thirty days begin activities to establish a permanent water supply or submit a proposal to the secretary outlining the measures and timetables to be used in establishing a permanent supply. The total time in providing a permanent water supply may not exceed two years. If the operator demonstrates that providing a permanent replacement water supply cannot be completed within two years, the secretary may extend the time frame on case-by-case basis; and (4) Pay all reasonable costs incurred by the real property owner in securing a water supply. (g) A person as described in subsection (b) of this section aggrieved under the provisions of subsections (b), (e) or (f) of this section may seek relief in court... (i) Notwithstanding the denial of the operator of responsibility for the damage to the real property owner's water supply or the status of any appeal on determination of liability for the damage to the real property owner's water supply, the operator may not discontinue providing the required water service until authorized to do so by the secretary or a court of competent jurisdiction.

Written Comment:

Pursuant to West Virginia Code § 22-6A-11(a), all persons described in subsection (b), section ten of this article may file written comments with the secretary as to the location or construction of the applicant's proposed well work within thirty days after the application is filed with the secretary. All persons described in West Virginia Code § 22-6A-10(b) may file written comments as to the location or construction of the applicant's proposed well work to the Secretary at:

| RECEIVED Office of Oil and Gas

Chief, Office of Oil and Gas
Department of Environmental Protection
601 57th St. SE
Charleston, WV 25304
(304) 926-0450

AUG 2 9 2017

WV Department of Environmental Protection

Such persons may request, at the time of submitting written comments, notice of the permit decision and a list of persons qualified to test water. NOTE: YOU ARE NOT REQUIRED TO FILE ANY COMMENT.

WW-6A (8-13) API NO. 47- 033

OPERATOR WELL NO. Pritt South 215

Well Pad Name: Pritt South

Time Limits and Methods for Filing Comments.

The law requires these materials to be served on or before the date the operator files its Application. You have **THIRTY (30) DAYS** after the filing date to file your comments. Comments must be filed in person or received in the mail by the Chief's office by the time stated above. You may call the Chief's office to be sure of the date. Check with your postmaster to ensure adequate delivery time or to arrange special expedited handling. If you have been contacted by the well operator and you have signed a "voluntary statement of no objection" to the planned work described in these materials, then the permit may be issued at any time.

Pursuant to West Virginia Code § 22-6A-11(c)(2), Any objections of the affected coal operators and coal seam owners and lessees shall be addressed through the processes and procedures that exist under sections fifteen, seventeen and forty, article six of this chapter, as applicable and as incorporated into this article by section five of this article. The written comments filed by the parties entitled to notice under subdivisions (1), (2), (4), (5) and (6), subsection (b), section ten of this article shall be considered by the secretary in the permit issuance process, but the parties are not entitled to participate in the processes and proceedings that exist under sections fifteen, seventeen or forty, article six of this chapter, as applicable and as incorporated into this article by section five of this article.

Comment Requirements

Your comments must be in writing and include your name, address and telephone number, the well operator's name and well number and the approximate location of the proposed well site including district and county from the application. You may add other documents, such as sketches, maps or photographs to support your comments.

Disclaimer: All comments received will be placed on our web site http://www.dep.wv.gov/oil-and-gas/Horizontal-Permits/Pages/default.aspx and the applicant will automatically be forwarded an email notice that such comments have been submitted. The applicant will be expected to provide a response to comments submitted by any surface owner, water purveyor or natural gas storage operator noticed within the application.

Permit Denial or Condition

The Chief has the power to deny or condition a well work permit. Pursuant to West Virginia Code § 22-6A-8(d), the permit may not be issued or be conditioned, including conditions with respect to the location of the well and access roads prior to issuance if the director determines that:

- (1) The proposed well work will constitute a hazard to the safety of persons:
- (2) The plan for soil erosion and sediment control is not adequate or effective;
- (3) Damage would occur to publicly owned lands or resources; or
- (4) The proposed well work fails to protect fresh water sources or supplies.

A permit may also be denied under West Virginia Code § 22-6A-7(k), the secretary shall deny the issuance of a permit if the secretary determines that the applicant has committed a substantial violation of a previously issued permit for a horizontal well, including the applicable erosion and sediment control plan associated with the previously issued permit, or a substantial violation of one or more of the rules promulgated under this article, and in each instance has failed to abate or seek review of the violation within the time prescribed by the secretary pursuant to the provisions of subdivisions (1) and (2), subsection (a), section five of this article and the rules promulgated hereunder, which time may not be unreasonable.

Pursuant to West Virginia Code § 22-6A-10(g), any person entitled to submit written comments to the secretary pursuant to subsection (a), section eleven of this article, shall also be entitled to receive from the secretary a copy of the permit as issued or a copy of the order modifying or denying the permit if the person requests receipt of them as a part of the written comments submitted concerning the permit application. Such persons may request, at the time of submitting written comments, notice of the permit decision and a list of persons qualified to test water.

RECEIVED Office of Oil and Gas

AUG 2 9 2017

WV Department of Environmental Protection WW-6A (8-13)

API NO. 47-033

OPERATOR WELL NO. Pritt South 215

Well Pad Name: Pritt South

Notice is hereby given by:

Well Operator: Arsenal Resources

Telephone: 724-940-1218

Email: keddy@arsenalresources.com

Address: 6031 Wallace Road Extension, Suite 300

Wexford, PA 15090

Facsimile: 304-848-9134

Oil and Gas Privacy Notice:

The Office of Oil and Gas processes your personal information, such as name, address and telephone number, as part of our regulatory duties. Your personal information may be disclosed to other State agencies or third parties in the normal course of business or as needed to comply with statutory or regulatory requirements, including Freedom of Information Act requests. Our office will appropriately secure your personal information. If you have any questions about our use or your personal information, please contact DEP's Chief Privacy Officer at depprivacyofficer@wv.gov.

NOTARY PUBLIC OFFICIAL SEAL STATE OF WEST VIRGINIA KELLY A. EDDY RT 2 BOX 225A JANE LEW. WV 26378 MY COMMISSION EXPIRES SEPT. 18, 2018 Subscribed and sworn before me this 25th day of August 2017.

Notary Public

My Commission Expires

RECEIVED Office of Oil and Gas

AUG 2 9 2017

Arsenal Resources Pritt South Well Pad WW-6A Notice of Application (Attachment)

Surface Owner(s) by (Road and/or Other Disturbance):

Ira H. Pritt & Laura E. Pritt (Drill Site & Access Road) 3444 Green Valley Road Bridgeport, WV 26330

Della R. Riffle (Access Road) 11 Crim Lane Bridgeport, WV 26330

Julia Crim (Access Road) 75 Crim Lane Bridgeport, WV 26330

Sandy Crim (Access Road) 75 Crim Lane Bridgeport, WV 26330

Coal Owner, Operator or Lessee:

Heirs of Virginia A. Tetrick Estate d/b/a, Tetrick Mineral Properties, J.V. 92 16th Street Wheeling, WV 26003

I.L. Morris P.O. Box 397 Glenville, WV 26351

Edith Gans Burns 264 South Lake Road Columbia, SC 29223

RECEIVED
Office of Oil and Gas

AUG 2 9 2017

WW Department of Environmental Protection

1 | Page

11/17/2017

Coal Owner, Operator or Lessee, continued:

Rebecca Turner, William & Robert Snyder Title Building, Suite 400 110 Saint Paul Street Baltimore, MD 21202

Mike Ross, Inc. P.O. Box 219 Coalton, WV 26257

Spartan Exploration Company P.O. Box 316 Mt. Pleasant, MI 48858

Ryan C. Radtka 205 Mystic Drive Morgantown, WV 26508

Helen M. Burton P.O. Box 8179 Nutter Fort, WV 26301

CoalQuest Development, LLC 100 Tygart Drive Grafton, WV 26354

Water Purveyors:

Kevin McNemar 1048 Indiana Ave. Stonewood, WV 26301

Lucas Johnson etal C/O Thomas Johnson RR 4 Box 560 Bridgeport, WV 26330

Ira & Laura Pritt 3444 Green Valley Road Bridgeport, WV 26330



PECEIVED
Office of Cil and Gas

AUG 2 9 2017

WV Department of Environmental Protection

Water Purveyors, continued:

Oran Warder etal 2381 Silverado Drive Weatherford, TX 76087

Renee Johnson 511 Beards Run Road Bridgeport, WV 26330

Ronald & Jody Crim 2825 Green Valley Road Bridgeport, WV 26330

Julia Crim 75 Crim Lane Bridgeport, WV 26330

Sandy Crim 75 Crim Lane Bridgeport, WV 26330

Della R. Riffle 11 Crim Lane Bridgeport, WV 26330

Ecosystem Investment
Partners III, LLC
2002 Clipper Park Road, Suite 201
Baltimore, MD 21211

John & Cynthia Snider 95 Beards Run Road Bridgeport, WV 26330

Joyce Bailey etal PO Box 4 Rosemont, WV 26424

Joshua Thompson 143 Beards Run Road Bridgeport, WV 26330

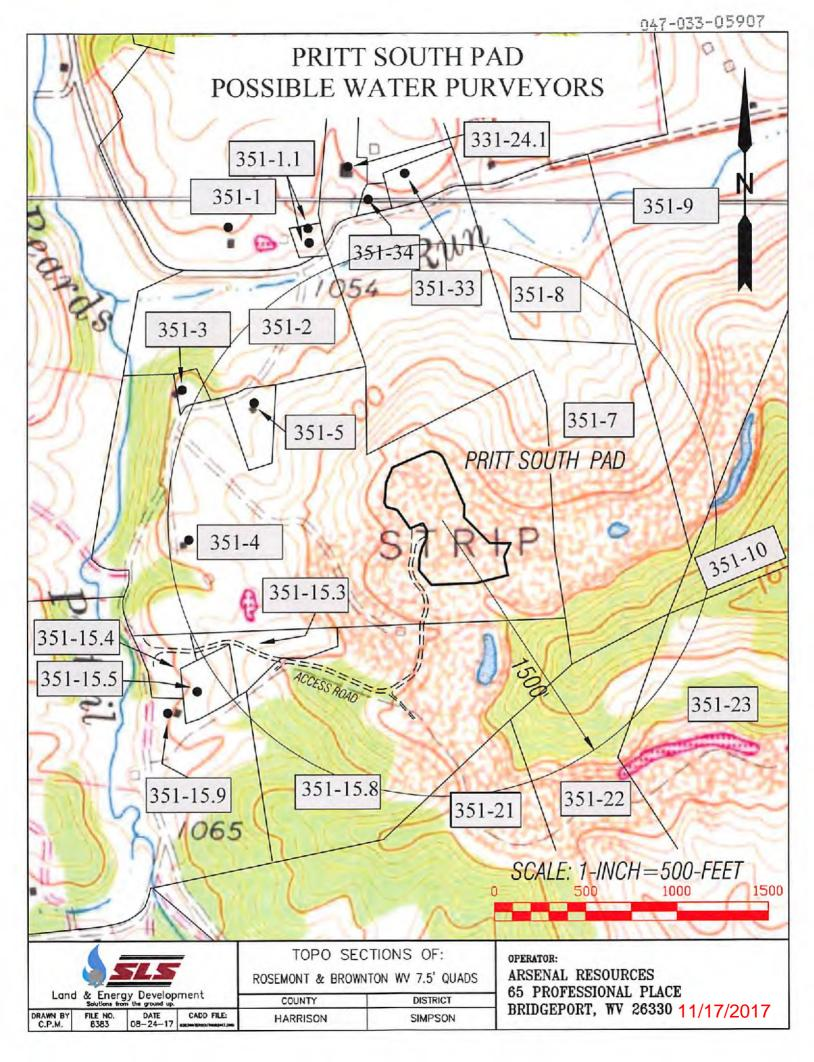


RECEIVED Office of Oil and Gas

AUG 2 9 2017

WV Department of Environmental Protection

3 | Page 11/17/2017





Possible Water Purveyors within 1500' of Pritt South Pad

351-1

Kevin McNemar 3658 Green Valley Road Bridgeport, WV 26330-6884

351-1.1

Lucas Johnson etal C/O Debra Ann Goodwin 104 Rose Ave. Clarksburg, WV 26301

351-2 Ira & Laura Pritt 3444 Green Valley Road Bridgeport, WV 26330

351-3

Ira & Laura Pritt 3444 Green Valley Road Bridgeport, WV 26330

351-4

Ira & Laura Pritt 3444 Green Valley Road Bridgeport, WV 26330

351-5

Ira & Laura Pritt 3444 Green Valley Road Bridgeport, WV 26330

351-7

Oran Warder etal 2381 Silverado Drive Weatherford, TX 76087

351-8

Oran Warder etal 2381 Silverado Drive Weatherford, TX 76087

351-9

Renee Johnson 511 Beards Run Road Bridgeport, WV 26330

351-10

Renee Johnson 511 Beards Run Road Bridgeport, WV 26330

351-15

Ronald & Jody Crim 2825 Green Valley Rd. Bridgeport, WV 26330

RECEIVED Office of Oil and Gas

AUG 2 9 2017

WV Department of Environmental Protection





351-15.3

Julia Crim 75 Crim Lane Bridgeport, WV 26330

351-15.4

Julia Crim 75 Crim Lane Bridgeport, WV 26330

351-15.5

Sandy Crim 75 Crim Lane Bridgeport, WV 26330

351-15.8

Julia Crim 75 Crim Lane Bridgeport, WV 26330

351-15.9

Della R. Riffle 11 Crim Lane Bridgeport, WV 26330

351-21

Ecosystem Investment
Partners III, LLC
2002 Clipper Park Road, Suite 201
Baltimore, MD 21211

351-22

Ecosystem Investment
Partners III, LLC
2002 Clipper Park Road, Suite 201
Baltimore, MD 21211

351-23

Ecosystem Investment
Partners III, LLC
2002 Clipper Park Road, Suite 201
Baltimore, MD 21211

351-33

John & Cynthia Snider 95 Beards Run Road Bridgeport, WV 26330

351-34

Wilma Suter C/O Joyce E. Bailey etal P.O. Box 4 Rosemont, WV 26424 RECEIVED Office of Oil and Gas

AUG 2 9 2017

VVV Department of Environmental Protection





331-24.1 Joshua Thompson 143 Beards Run Road Bridgeport, WV 26330

> RECEIVED Office of Oil and Gas

AUG 2 9 2017

WW Department of Environmental Protection



WW-6A4 (1/12) Operator Well No. Pritt South 215

STATE OF WEST VIRGINIA DEPARTMENT OF ENVIRONMENTAL PROTECTION, OFFICE OF OIL AND GAS NOTICE OF INTENT TO DRILL

Pursuant to W. Va. Code § 22-6A-16(b), the Notice of Intent to Drill is only required if the notice requirements of W. Va. Code § 22-6A-10(a) have NOT been met or if the Notice of Intent to Drill requirement has NOT been waived in writing by the surface owner.

	Requirement: Notice shall be provided at ce: 8-25-17 Date Pern	least TEN (10) days prior to filing a nit Application Filed: & 2		Gas
Delivery met	thod pursuant to West Virginia Code § 22	2-6A-16(b)	AUG 2 9 20	17
☐ HAND	■ CERTIFIED MAIL	UP COTTON	WV Departrasti Environmental Pro	
DELIVE	ERY RETURN RECEIPT REQU	UESTED	Environmenta : 15	
receipt reques drilling a hori of this subsec subsection ma and if availab	V. Va. Code § 22-6A-16(b), at least ten days sted or hand delivery, give the surface owns izontal well: <i>Provided</i> , That notice given per tion as of the date the notice was provided ay be waived in writing by the surface owns ole, facsimile number and electronic mail ad	er notice of its intent to enter upon the pursuant to subsection (a), section to the surface owner: <i>Provided, hower.</i> The notice, if required, shall includess of the operator and the operator	ne surface owner's land for the purpose of n of this article satisfies the requirements vever. That the notice requirements of this ude the name, address, telephone number.	
	reby provided to the SURFACE OW	A Company of the Comp		/
Name: Ira H. Pr	tt & Laura E. Pritt Green Valley Road	Name:Address:		
C C 0 45 4 5 C		Address.	/	
Notice is he Pursuant to W	reby given; Vest Virginia Code § 22-6A-16(b), notice is			
Notice is he Pursuant to W the surface ov State: County: District: Quadrangle: Watershed: This Notice Pursuant to V facsimile num related to hor	reby given; Vest Virginia Code § 22-6A-16(b), notice is wher's land for the purpose of drilling a hortwest Virginia Harrison Simpson Brownton	izontal well on the tract of land as fo UTM NAD 83 Easting: Northing: Public Road Access: Generally used farm name: notice shall include the name, addreperator and the operator's authorize Secretary, at the WV Department o	llows: 570,208.1 4,344,251.4 County Route 17 Ira Pritt ess, telephone number, and if available, and representative. Additional information of Environmental Protection headquarters,	
Notice is he Pursuant to W the surface ov State: County: District: Quadrangle: Watershed: This Notice Pursuant to W facsimile num related to hor located at 601 Notice is he	reby given: Vest Virginia Code § 22-6A-16(b), notice is wher's land for the purpose of drilling a hori- West Virginia Harrison Simpson Brownton Beards Run & Pigtail Run Shall Include: West Virginia Code § 22-6A-16(b), this makes and electronic mail address of the opiciontal drilling may be obtained from the 157th Street, SE, Charleston, WV 25304 (30 reby given by:	izontal well on the tract of land as for the control of land as for l	llows: 570,208.1 4,344,251.4 County Route 17 Ira Pritt ess, telephone number, and if available, and representative. Additional information of Environmental Protection headquarters,	
Notice is he Pursuant to W the surface ov State: County: District: Quadrangle: Watershed: This Notice Pursuant to V facsimile nun related to hor located at 601 Notice is he Well Operato	reby given: Vest Virginia Code § 22-6A-16(b), notice is wher's land for the purpose of drilling a hori- West Virginia Harrison Simpson Brownton Beards Run & Pigtail Run Shall Include: West Virginia Code § 22-6A-16(b), this makes and electronic mail address of the opiciontal drilling may be obtained from the 157th Street, SE, Charleston, WV 25304 (30 reby given by:	izontal well on the tract of land as for Lasting: With NAD 83 Easting: Northing: Public Road Access: Generally used farm name: Notice shall include the name, addreserator and the operator's authorized Secretary, at the WV Department of 04-926-0450) or by visiting www.de	llows: 570,208.1 4,344,251.4 County Route 17 Ira Pritt ess, telephone number, and if available, and representative. Additional information of Environmental Protection headquarters,	
Notice is he Pursuant to W the surface ov State: County: District: Quadrangle: Watershed: This Notice Pursuant to W facsimile num related to hor located at 601 Notice is he Well Operato Address:	reby given: Vest Virginia Code § 22-6A-16(b), notice is wher's land for the purpose of drilling a horiwest Virginia Harrison Simpson Brownton Beards Run & Pigtail Run Shall Include: West Virginia Code § 22-6A-16(b), this makes and electronic mail address of the optizontal drilling may be obtained from the 157th Street, SE, Charleston, WV 25304 (30 reby given by: Arsenal Resources 6031 Wallace Road Extension, Suite 300	izontal well on the tract of land as for Easting: UTM NAD 83 Easting: Northing: Public Road Access: Generally used farm name: notice shall include the name, addressertary, at the WV Department of 04-926-0450) or by visiting www.de Authorized Representative: Address:	llows: 570,208.1 4,344,251.4 County Route 17 Ira Pritt ess, telephone number, and if available, and representative. Additional information of Environmental Protection headquarters, p.wv.gov/oil-and-gas/pages/default.aspx.	
Notice is he Pursuant to W the surface ov State: County: District: Quadrangle: Watershed: This Notice Pursuant to W facsimile num related to hor located at 601 Notice is he Well Operato Address: Wexford, PA 150	reby given: Vest Virginia Code § 22-6A-16(b), notice is wher's land for the purpose of drilling a horiwest Virginia Harrison Simpson Brownton Beards Run & Pigtail Run Shall Include: West Virginia Code § 22-6A-16(b), this makes and electronic mail address of the optizontal drilling may be obtained from the 157th Street, SE, Charleston, WV 25304 (30 reby given by: Arsenal Resources 6031 Wallace Road Extension, Suite 300	izontal well on the tract of land as for Easting: UTM NAD 83 Easting: Northing: Public Road Access: Generally used farm name: notice shall include the name, address authorized Representative: Address: Bridgeport, WV 26330	llows: 570,208.1 4,344,251.4 County Route 17 Ira Pritt ess, telephone number, and if available, and representative. Additional information of Environmental Protection headquarters, p.wv.gov/oil-and-gas/pages/default.aspx. William Veigel	
Notice is he Pursuant to W the surface ov State: County: District: Quadrangle: Watershed: This Notice Pursuant to V facsimile nun related to hor located at 601 Notice is he Well Operato Address: Wexford, PA 150 Telephone:	reby given: Vest Virginia Code § 22-6A-16(b), notice is wher's land for the purpose of drilling a horiwest Virginia Harrison Simpson Brownton Beards Run & Pigtail Run Shall Include: West Virginia Code § 22-6A-16(b), this makes and electronic mail address of the optizontal drilling may be obtained from the 157th Street, SE, Charleston, WV 25304 (30 reby given by: Arsenal Resources 6031 Wallace Road Extension, Suite 300	izontal well on the tract of land as for the control of the contro	llows: 570,208.1 4,344,251.4 County Route 17 Ira Pritt ess, telephone number, and if available, and representative. Additional information of Environmental Protection headquarters, p.wv.gov/oil-and-gas/pages/default.aspx. William Veigel	
Notice is he Pursuant to W the surface ov State: County: District: Quadrangle: Watershed: This Notice Pursuant to W facsimile num related to hor located at 601 Notice is he Well Operato Address: Wexford, PA 150	reby given: Vest Virginia Code § 22-6A-16(b), notice is wher's land for the purpose of drilling a hortwest Virginia Harrison Simpson Brownton Beards Run & Pigtail Run Shall Include: West Virginia Code § 22-6A-16(b), this more and electronic mail address of the optizontal drilling may be obtained from the 157th Street, SE, Charleston, WV 25304 (30 reby given by: Arsenal Resources 6031 Wallace Road Extension, Suite 300	izontal well on the tract of land as for Easting: UTM NAD 83 Easting: Northing: Public Road Access: Generally used farm name: notice shall include the name, address authorized Representative: Address: Bridgeport, WV 26330	llows: 570,208.1 4,344,251.4 County Route 17 Ira Pritt ess, telephone number, and if available, and representative. Additional information of Environmental Protection headquarters, p.wv.gov/oil-and-gas/pages/default.aspx. William Veigel 65 Professional Place, Suite 200	

Oil and Gas Privacy Notice:

The Office of Oil and Gas processes your personal information, such as name, address and telephone number, as part of our regulatory duties. Your personal information may be disclosed to other State agencies or third parties in the normal course of business or as needed to comply with statutory or regulatory requirements, including Freedom of Information Act requests. Our office will appropriately secure your personal information. If you have any questions about our use or your personal information, please contact DEP's Chief Privacy Officer at deprivacyofficer@wv.gov.

WW-6A5 (1/12) Operator Well No. Pritt South 215

STATE OF WEST VIRGINIA DEPARTMENT OF ENVIRONMENTAL PROTECTION, OFFICE OF OIL AND GAS NOTICE OF PLANNED OPERATION

		vided no later than the filing date of pr rmit Application Filed: 8-28		Office of Cil and Ga
	2 A T			AUG 2 9 2017
Delivery met	thod pursuant to West Virginia C	ode § 22-6A-16(c)		
	FIED MAIL	☐ HAND		WV Department of Environmental Protect
RETUI	RN RECEIPT REQUESTED	DELIVERY		
return receipt the planned of required to be drilling of a damages to th (d) The notice of notice. Notice is her (at the addres	requested or hand delivery, give the operation. The notice required by the provided by subsection (b), section horizontal well; and (3) A propose the surface affected by oil and gas ones required by this section shall be supposed to the SURFACE Cost listed in the records of the sheriff	at the time of notice):	used for the drilling of a copy of this code sec r whose land will be us eement containing an of e compensable under an	a horizontal well notice of tion; (2) The information ed in conjunction with the offer of compensation for rticle six-b of this chapter.
	itt & Laura E. Pritt	Name:		/
				/
Address: 3444	Green Valley Road	Address:		
Address: 3444 Bridgeport, WV 2	6330	Address:		/
Address: 3444 Bridgeport, WV 20 Notice is her Pursuant to W	eby given: Vest Virginia Code § 22-6A-16(c),	notice is hereby given that the undersi	igned well operator has the tract of land as follo	
Address: 3444 Bridgeport, WV 20 Notice is her Pursuant to W operation on State:	reby given: Vest Virginia Code § 22-6A-16(c), the surface owner's land for the pu	notice is hereby given that the undersi	igned well operator has the tract of land as follo ing: 570,208.1	
Address: 3444 Bridgeport, WV 20 Notice is her Pursuant to W operation on State: County:	eby given: Vest Virginia Code § 22-6A-16(c), the surface owner's land for the pu West Virginia Harrison	notice is hereby given that the undersi prose of drilling a horizontal well on UTM NAD 83 Easti North	igned well operator has the tract of land as folloing: 570,208.1 hing: 4,344,251.4 County Route 17	
Address: 3444 Bridgeport, WV 20 Notice is her Pursuant to W operation on State: County: District:	eby given: Vest Virginia Code § 22-6A-16(c), the surface owner's land for the pu West Virginia Harrison Simpson	notice is hereby given that the undersi irpose of drilling a horizontal well on UTM NAD 83 Easti North Public Road Access:	igned well operator has the tract of land as folloing: 570,208.1 hing: 4,344,251.4 County Route 17	
Address: 3444 Bridgeport, WV 20 Notice is her Pursuant to W operation on State: County: District: Quadrangle: Watershed: This Notice S Pursuant to W to be provide horizontal we surface affect information r	reby given: Vest Virginia Code § 22-6A-16(c), the surface owner's land for the put west Virginia Harrison Simpson Brownton Beards Run & Pigtail Run Shall Include: Vest Virginia Code § 22-6A-16(c), ed by W. Va. Code § 22-6A-10(b) ell; and (3) A proposed surface use ted by oil and gas operations to the related to horizontal drilling may be located at 601 57th Street, SE,	notice is hereby given that the undersi irpose of drilling a horizontal well on UTM NAD 83 Easti North Public Road Access:	igned well operator has the tract of land as following: 570,208.1 hing: 4,344,251.4 County Route 17 Ira Pritt of this code section; (2) Il be used in conjunctioning an offer of compende under article six-b one WV Department of	The information required ion with the drilling of a sation for damages to the of this chapter. Additional Environmental Protection
Address: 3444 Bridgeport, WV 20 Notice is her Pursuant to W operation on State: County: District: Quadrangle: Watershed: This Notice S Pursuant to W to be provide horizontal we surface affect information r headquarters, gas/pages/def	reby given: Vest Virginia Code § 22-6A-16(c), the surface owner's land for the put west Virginia Harrison Simpson Brownton Beards Run & Pigtail Run Shall Include: Vest Virginia Code § 22-6A-16(c), ed by W. Va. Code § 22-6A-10(b) ell; and (3) A proposed surface use ted by oil and gas operations to the related to horizontal drilling may be located at 601 57th Street, SE, fault.aspx.	notice is hereby given that the undersing pose of drilling a horizontal well on UTM NAD 83 Easting North Public Road Access: Generally used farming this notice shall include: (1)A copy of to a surface owner whose land will and compensation agreement contains the extent the damages are compensable obtained from the Secretary, at the Charleston, WV 25304 (304-926-	igned well operator has the tract of land as following: 570,208.1 hing: 4,344,251.4 County Route 17 arme: Ira Pritt of this code section; (2) Il be used in conjunctioning an offer of compende under article six-b one WV Department of 10,0450) or by visiting in the track of the wide with the track of the wide with the track of 10,0450 or by visiting in the track of 10	The information required ion with the drilling of a sation for damages to the of this chapter. Additional Environmental Protection
Address: 3444 Bridgeport, WV 22 Notice is her Pursuant to W operation on State: County: District: Quadrangle: Watershed: This Notice S Pursuant to W to be provide horizontal we surface affect information r headquarters, gas/pages/def	reby given: Vest Virginia Code § 22-6A-16(c), the surface owner's land for the put west Virginia Harrison Simpson Brownton Beards Run & Pigtail Run Shall Include: Vest Virginia Code § 22-6A-16(c), ed by W. Va. Code § 22-6A-10(b) ell; and (3) A proposed surface use ted by oil and gas operations to the related to horizontal drilling may be located at 601 57th Street, SE, fault.aspx. Of: Arsenal Resources	notice is hereby given that the undersing pose of drilling a horizontal well on UTM NAD 83 Easting North Public Road Access: Generally used farming this notice shall include: (1)A copy of to a surface owner whose land will and compensation agreement contains the extent the damages are compensable obtained from the Secretary, at the Charleston, WV 25304 (304-926-Address: 6031 Walland Charleston)	igned well operator has the tract of land as following: 570,208.1 hing: 4,344,251.4 County Route 17 Ira Pritt of this code section; (2) Il be used in conjunctioning an offer of compension of the under article six-boute WV Department of the UV Department of the	The information required ion with the drilling of a sation for damages to the of this chapter. Additional Environmental Protection
Address: 3444 Bridgeport, WV 20 Notice is her Pursuant to W operation on State: County: District: Quadrangle: Watershed: This Notice S Pursuant to W to be provide horizontal we surface affect information r headquarters, gas/pages/def	reby given: Vest Virginia Code § 22-6A-16(c), the surface owner's land for the put west Virginia Harrison Simpson Brownton Beards Run & Pigtail Run Shall Include: Vest Virginia Code § 22-6A-16(c), ed by W. Va. Code § 22-6A-10(b) ell; and (3) A proposed surface use ted by oil and gas operations to the related to horizontal drilling may be located at 601 57th Street, SE, fault.aspx.	notice is hereby given that the undersing pose of drilling a horizontal well on UTM NAD 83 Easting North Public Road Access: Generally used farming this notice shall include: (1)A copy of to a surface owner whose land will and compensation agreement contains the extent the damages are compensable obtained from the Secretary, at the Charleston, WV 25304 (304-926-	igned well operator has the tract of land as following: 570,208.1 hing: 4,344,251.4 County Route 17 Ira Pritt of this code section; (2) Il be used in conjunctioning an offer of compende under article six-b one WV Department of 10450) or by visiting the compensation of the WV Department of 10450) or by visiting the compensation of the WV Department of 10450.	The information required ion with the drilling of a sation for damages to the of this chapter. Additional Environmental Protection

Oil and Gas Privacy Notice:

The Office of Oil and Gas processes your personal information, such as name, address and telephone number, as part of our regulatory duties. Your personal information may be disclosed to other State agencies or third parties in the normal course of business or as needed to comply with statutory or regulatory requirements, including Freedom of Information Act requests. Our office will appropriately secure your personal information. If you have any questions about our use or your personal information, please contact DEP's Chief Privacy Officer at deprivacyofficer@wv.gov.

WW-6AW (1-12)

API NO. 47-077 - C	5907
OPERATOR WELL NO.	See Attached
Well Pad Name: Pritt South	

STATE OF WEST VIRGINIA DEPARTMENT OF ENVIRONMENTAL PROTECTION, OFFICE OF OIL AND GAS

VOLUNTARY STATEMEN **OF NO OBJECTION**

Instructions to Persons Named on Page WW-6A

The well operator named on page WW-6A is applying for a permit from the State of West Virginia to conduct oil or gas well work. Well work permits are valid for twenty-four (24) months. Please contact the listed well operator and the Office of Oil and Gas if you do not own any interest in the listed surface tract.

Comment and Waiver Provisions

Pursuant to West Virginia Code § 22-6A-11(a), all persons described in subsection (b), section ten of this article may file written comments with the secretary as to the location or construction of the applicant's proposed well work within thirty days after the application is filed with the secretary.

Pursuant to West Virginia Code § 22-6A-8(b) No permit may be issued less than thirty days after the filing date of the application for any well work except plugging or replugging; and no permit for plugging or replugging may be issued less than five days after the filing date of the application except a permit for plugging or replugging a dry hole: Provided, That if the applicant certifies that all persons entitled to notice of the application under the provisions of subsection (b), section ten of this article have been served in person or by certified mail, return receipt requested, with a copy of the well work application, including the erosion and sediment control plan, if required, and the well plat, and further files written statements of no objection by all such persons, the secretary may issue the well work permit at any time.

VOLUNTARY STATEMENT OF NO OBJECTION

provisions lis WW-6A and required, and State: County: District: Quadrangle: Watershed:	ted above, and that I have received copies of a attachments consisting of pages one (1) thro the well plat, all for proposed well work on the West Virginia Harrison Brownson Brownson Brownson Brownson Brownson Brownson Harrison Brownson Brownson	Notice of A ough tract of land a UTM NAD Public Roa Generally t	pplication, an A, including as follows: 83	pplication for a Well Work Permit on Form the erosion and sediment control plan, if See Attached See Attached County Route 17 ha Pritt	
*Please check	the box that applies		FOR EXECUT	TON BY A NATHRAL PERSON	
□ SURFAC	CE OWNER		Signature:	serve Bailest	
☐ SURFACE OWNER (Road and/or Other Disturbance)		æ)	Print Name:	Loyas Bailey	
□ SURFAC	E OWNER (Impoundments/Pits)		Date: 9/5	//-N	
	WNER OR LESSEE	į	FOR EXECUTION BY A CORPORATION, ETC. Company:		
L COAL O	WNER OR LESSEE		By:		
COAL O	PERATOR		Its:	BEOD.	
■ WATER	PURVEYOR		Signature:	Bailey Color Oil and Gas	
□ OPERAT	OR OF ANY NATURAL GAS STORAGE	E FIELD	Date: 975	18 2017	
	Privacy Notice: Oil and Gas processes your personal informatio	n, such as na	me, address and	Environmental Protest	

The Office of Oil and Gas processes your personal information, such as name, address and telephone number, as part of our regulatory duties. Your personal information may be disclosed to other State agencies or third parties in the normal course of business or as needed to comply with statutory or regulatory requirements, including Freedom of Information Act requests. Our office will appropriately secure your personal information. If you have any questions about our use or your personal information, please contact DEP's Chief Privacy Officer at depprivacyofficer@wv.gov.



WEST VIRGINIA DEPARTMENT OF TRANSPORTATION

Division of Highways

1900 Kanawha Boulevard East • Building Five • Room 110 Charleston, West Virginia 25305-0430 • (304) 558-3505

Thomas J. Smith, P. E. Secretary of Transportation/ Commissioner of Highways

Jim Justice Governor

October 31, 2017

James A. Martin, Chief Office of Oil and Gas Department of Environmental Protection 601 57th Street, SE Charleston, WV 25304

Subject: DOH Permit for the Ira Pritt Well Pad, Harrison County
Pritt South 215

Dear Mr. Martin,

This well site will be accessed from a Permit #04-2015-0617 transferred to Arsenal Resources for access to the State Road for a well site located off of Harrison County Route 77/6 SLS.

The operator has signed a DISTRICT WIDE OIL AND GAS ROAD MAINTENANCE BONDING AGREEMENT and provided the required Bond. This operator is currently in compliance with the DOH OIL AND GAS POLICY dated January 3, 2012.

Very Truly Yours,

Gary K. Clayton, P.E.

Day K. Clayton

Regional Maintenance Engineer

Cc: Kelly Davis

ARSENAL Resources

CH. OM. D-4

File

Well Name # Pritt South 215					
	FRACTURING ADDITIVES				
-	PURPOSE	TRADE NAME	CAS#		
Additive #1:	Friction Reducer	WFRA-405	Proprietary		
Additive #2:	Scale Inhibitor	SI-1000	7440-21-3		
Additive #3:	Biocide	BIOCLEAR 2000	25314-61-8		
Additive #4:	Gelling Agent	LGC-15	9000-30-0		
Additive #5:	Corrosion Inhibitor	Al-300	111-76-2		
Additive #6:	Gel Breaker	AP-One	7727-54-0		
Additive #7:	Acid	HCI - 7.5%	7647-01-0		

RECEIVED
Office of Oil and Gas

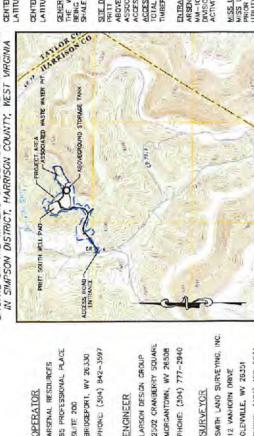
AUG 29 2017

WW Department of Environmental Frotoction

PRITT SOUTH SITE PLAN ARSENAL RESOURCES

(PROPOSED WELLS NO. 201, 202, 203, 204, 205, 206, 301, 211, 212, 213, 214, 215, 216, & 311)

SITUATE ON THE WATERS OF BEARDS RUN AND PIGTAIL RUN IN SIMPSON DISTRICT, HARRISON COUNTY, WEST VIRGINIA



2502 CRANBERRY SQUARE PHONE: (304) 777-2940

4.19 AC

TM 351 PAR 15.3 TOTAL PROPERTY AREA TOTAL DISTURBED AREA:

JULIA CRIM

LARSON DESIGN GROUP

ENGINEER

TOTAL PROPERTY AREA: 31 AC

JULIA CRIM TM 351 PAR 15.8

65 PROFESSIONAL PLACE

SUITE 200

TOTAL PROPERTY AREA: 47.40 AC

ORAN WARDER TM 351 PAR

ARSENAL RESOURCES

OPERATOR

IRA PRITT TA 351 PAR 4 TOTAL PROPERTY AREA: 69,06 AC TOTAL DISTURBED AREA: 14,57 AC

MAP 351 PARCELS 4, 7, 15, 15.3, 15.5

SURFACE OWNER:

SIMPSON DISTRICT

TAX PARCEL:

PROJECT INFORMATION PROJECT NAME: PRITT SOUTH

PHONE: (304) 842-3597 BRIDGEPORT, WV 26330

MORGANTOWN, WV 26508

SURVEYOR

SANDY CRIM
TM 351 PAR 15.5
TOTAL PROPERTY AREA: 2.05 AC
TOTAL DISTURBED AREA: 0.05 AC

BROWNTON QUADRANGLE WEST WRGINIA SCALE: 1" = 2000"

PHONE: (304) 462-5634

CLENVILLE, WV 26351 12 VANHORN DRIVE

MISS Utility of West Virginio 1–800–245–4448
West Virginio Stote Low (Section XIV: Chapter 24–C)
Requires that you call two business days before you dig in the state of West Virginia.



6/2/2017 21313

1. THERE ARE NO WILLANDS WITHIN 100 FEET OF THE WELL PAD LOD.

2. THERE RAE NO PREPARALL, STREAMS, UNKES, POUSS, ON RESERVENEN WITHIN 100 FEET OF THE WELL PAD LOD.

3. THERE ARE NO PROLUDING IRROUT STREAMS, WITHIN 100 FEET OF THE WELL PAD AND LOD.

4. THERE ARE NO ARAUGHAILY PROCUCING IRROUT STREAMS, WITHIN 100 FEET OF THE WELL PAD AND LOD.

5. THERE ARE NO ARAUGHAILS THATLE SKI DEVELORD STREAMS WITHIN 20 FEET OF THE WELL PAN.

6. THERE ARE NO OCCUPIED DWICLING STRUCTURES WITHIN 625 FEET OF THE WELL PAD.

7. THERE ARE NO AGRICULTURAL BUILDINGS LARGER THAN 2.500 SOUARE FEET WITHIN 625 FEET OF THE CENTER OF THE WELL PAD.

-80.192380 (NAD 83) LONGITUDE CENTER OF PRITT SOUTH WELL PAD ACCESS ROAD ENTRANCE OCATION COORDINATES ATTUDE: 39.241841

(NAD 83) -80.185139 CENTER OF ASSOCIATED WASTE WATER PIT LATITUDE: 39.244714 LONGITUDE: CENTER OF ABOVEGROUND STORAGE

THE WELL PAD, ASSOCIATED PIT, AND ABOVECROUND STORAGE TANK ARE STANDARD TO AND IN THE DEVELOPMENT OF INDIVIDUAL MARCELLUS SHARE GAS WELLS. GENERAL DESCRIPTION

SNO SIATE / HOSSI

(NAD 83)

-80.183541

LONGITUDE:

39.245265

LATITUDE:

RSENAL RESOURCES
10 Professional Place
116 200
116 200
119 304 842 3597

HO YE

(NAD 83)

-80.186800

LONGITUDE:

LATITUDE: 39.245319

arson Design Grot

AC PRITT SOUTH WELL PAD = 9:15 AC
ABOVEGROUND STORAGE TARK PAD = 3.33 A
ASSOCIATED WASTE WATER PIT = 4:98 AC
ACCESS ROAD TO WELL PADS = 1:65 AC
ACCESS ROAD TO AST / PIT = 1:65 AC TOTAL SITE DISTURBANCE = 29.78 AC SITE DISTURBANCE COMPUTATIONS

ENCROACHMENT PERMIT (FORM PARTMENT OF TRANSPORTATION MAENCEMENT OF CONSTRUCTION ARSENAL RESOURCES WILL OBTAIN AN ENCROACHMENT WM-109) FROM THE WEST VIRIGINIA DEPARTMENT OF THE DIVISION OF HIGHWAYS, PRIOR TO COMMENCEMENT OF INTRANCE PERMIT ACTIVITIES. MISS UTILITY STATEMENT MISS UTILITY OF WEST VIRGINA WAS NOTED FOR THE LOCATING OF UTILITIES HENDS TO THIS PROJECT DESIGN, TOKET #150919304. IN ADDITION, MISS UTILITY WILL BE CONTACTED PRIOR TO START OF THE PROJECT.

Senior Land
Senior Land
Phone 204-482 267

| Phone 204-482 267
| Phone 204-482 267
| Phone 204-482 267
| Phone 204-482 267
| Phone 204-482 267
| Phone 204-482 267
| Phone 204-482 267
| Phone 204-482 267
| Phone 204-482 267
| Phone 204-482 267
| Phone 204-482 267
| Phone 204-482 267
| Phone 204-482 267
| Phone 204-482 267
| Phone 204-482 267
| Phone 204-482 267
| Phone 204-482 267
| Phone 204-482 267
| Phone 204-482 267
| Phone 204-482 267
| Phone 204-482 267
| Phone 204-482 267
| Phone 204-482 267
| Phone 204-482 267
| Phone 204-482 267
| Phone 204-482 267
| Phone 204-482 267
| Phone 204-482 267
| Phone 204-482 267
| Phone 204-482 267
| Phone 204-482 267
| Phone 204-482 267
| Phone 204-482 267
| Phone 204-482 267
| Phone 204-482 267
| Phone 204-482 267
| Phone 204-482 267
| Phone 204-482 267
| Phone 204-482 267
| Phone 204-482 267
| Phone 204-482 267
| Phone 204-482 267
| Phone 204-482 267
| Phone 204-482 267
| Phone 204-482 267
| Phone 204-482 267
| Phone 204-482 267
| Phone 204-482 267
| Phone 204-482 267
| Phone 204-482 267
| Phone 204-482 267
| Phone 204-482 267
| Phone 204-482 267
| Phone 204-482 267
| Phone 204-482 267
| Phone 204-482 267
| Phone 204-482 267
| Phone 204-482 267
| Phone 204-482 267
| Phone 204-482 267
| Phone 204-482 267
| Phone 204-482 267
| Phone 204-482 267
| Phone 204-482 267
| Phone 204-482 267
| Phone 204-482 267
| Phone 204-482 267
| Phone 204-482 267
| Phone 204-482 267
| Phone 204-482 267
| Phone 204-482 267
| Phone 204-482 267
| Phone 204-482 267
| Phone 204-482 267
| Phone 204-482 267
| Phone 204-482 267
| Phone 204-482 267
| Phone 204-482 267
| Phone 204-482 267
| Phone 204-482 267
| Phone 204-482 267
| Phone 204-482 267
| Phone 204-482 267
| Phone 204-482 267
| Phone 204-482 267
| Phone 204-482 267
| Phone 204-482 267
| Phone 204-482 267
| Phone 204-482 267
| Phone 204-482 267
| Phone 204-482 267
| Phone 204-482 267
| Phone 204-482 267
| Phone 204-482 267
| Phone 204-482 267
| Phone 204-482 267
| Phone 204-482 267
| Phone 204-482 267
| Phone 204-482 267
| Phone 204-482 267
| P

COVER SHEET PLAN HAPPERON COUNTY, WEST VINDULA

ELOODPLAIN NOTE

THE PROPOSED LIMITS OF DISTURBANCE FOR THIS PROJECT IS NOT LOCATED WITHIN THE EXSTING FEMA 100—YEAR FLOODPLAIN. NO FEMA MAP EXISTS FOR THIS LOCATION IN HARRISON COUNTY.

ENVERNMENTAL NOTES

WELLAND DELINEATIONS WERE PERFORMED ON MARCH 17, 2015, MARCH 11, WELLAND DELINEATIONS WERE PERFORMED ON MARCH 17, 2015 BY ALLSTAR ZOLIS, APPRIL 8, 2015, MAY 8, 2015 AND MARCH 17, 2017 BY ALLSTAR ECOLOCY TO REVIEW HE SITE FOR WATERS AND WELLANDS THAT ARE MOST LIKELY WITHIN THE RECULLATORY PURNEW OF THE U.S. ARMY CORPS OF DIGINERRY (USACE SOUTH) AND/OR THE WEST WRIGHIA DEPARTMENT OF ENVIRONMENTAL PROTECTION (WANDED). HIS STRONGLY PECOMMENDED THAT THE AFORENMENT OF BULLMEATION SHOWN ON THIS EXHIBIT PRIGRAT OF STALL FORMER THE PROPERTY DESCRIBED HEARTH, THE DEFLOCER SHALL CONSTRUCTION ON THE DEPORTED FROM HE FIDERAL AND/OR STALE RECULATORY AGENCIES PRICH TO ANY PROPOSED MARACES TO WATERS OF THE U.S., INCLUDING WELLAND FILLS AND STREAM GROSSINGS.

A COTECHNICAL INVESTIGATION OF THE REPORDED SITE WAS CONDUCTED BY CA. CONFY ENCHRERING ON JULY 17 THROUGH AUI'Y 30, 3012, THE REPORT PREPARED BY CA. COVEY ENGINEERING, DATED JULY 2012 REFLECTS THE RECOMMENT ON THE INFORMATION AND RECOMMENTATIONS CONTINUED IN THIS REPORT WAS USED IN THE PERPARATION OF THESE PLASS. PEEPER TO THE SUBSURFACE INVESTIGATION, THE SUBSURFACE INVESTIGATION REPORT BY GA. COVEY FOR ADDITIONAL INFORMATION. GEOTECHNICAL NOTE



10793-005

DECT NO.



WASTE WATER PIT CROSS SECTIONS ACCESS ROAD CROSS SECTIONS

RECLAMATION PLAN

DETAILS

25-37

WELL PAD CROSS SECTIONS

OVERALL PLAN SHEET INDEX

GENERAL NOTES

COVER SHEET

SHEET INDEX

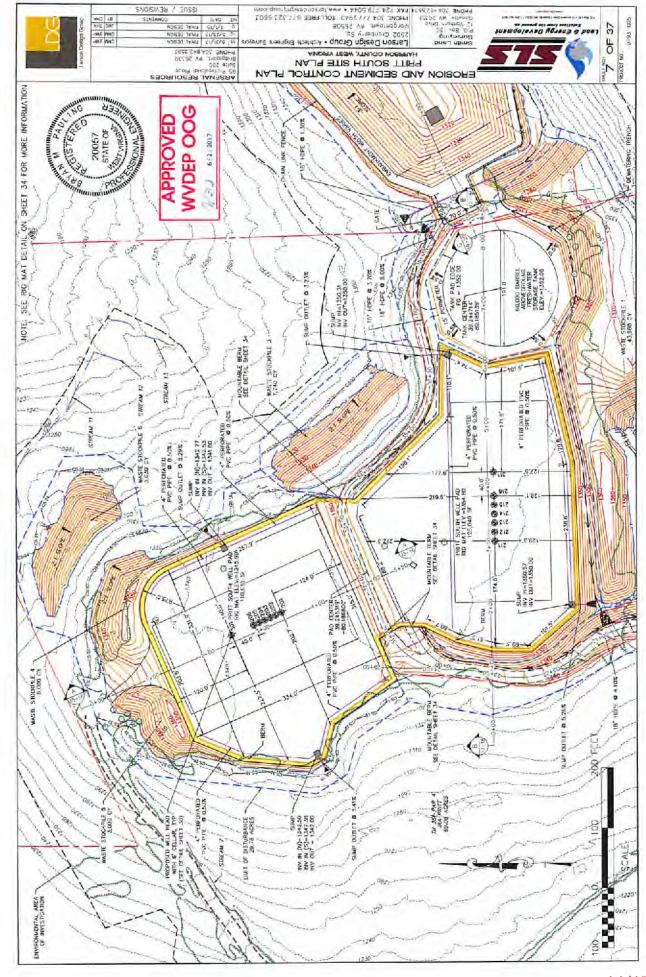
ACCESS ROAD PROFILE

10-14 15-18 19-20 21-24

SITE LAYOUT

5-8

11/17/2017







West Virginia Department of Environmental Protection Office of Oil & Gas 601 57th Street SE Charleston, WV 25304-2345

DEP Office	e Use only
Date Received by Oil & Gas:	8-29-17
Assigned Impoundment ID #:	033WPA 00094

Permit Associated Impoundment / Pit Registration

Instruction: This form is to be used to register impoundments or waste pits, greater than 5,000 bbls, that are associated with a WVDEP, Office of Oil and Gas, well drilling permit. An associated impoundment or pit means it has been designed and included in the well drilling permit application, will follow the reclamation time frame of well work permit, and will be approved in conjunction with the well work permit. An impoundment ID number will be assigned by WVDEP, Office of Oil and Gas, to all impoundments and pits. This impoundment ID number will be sent to the applicant following receipt of this form by WVDEP. Please reference this impoundment ID number with all future correspondence and reference to this impoundment. Conditions as described in W.Va. State Rule §35-4-21 will be followed as it relates to impoundments and pits.

Section 1 - Operator Information

Operator Name:	Arsenal Resources		
Operator ID:	494519412		
Address: Street	65 Professional Place Suite 200		
City:	B 17	State: WV	Zip: 26330
Contact Name:	Larry "Eddie" Carder	Contact Title:	Regulatory Affairs Manager
Contact Phone:		Contact Email:	ecarder@arsenalresources.com

Section 2 - Engineering / Design Contractor Information

Company Name:	Smith Land Surveying, Inc. &	Larson Design Group	p
Address: Street	12 Vanhorn Dr.		
City:	Glenville	State: WV	Zip: 26351
Contact Name:	Chris Moyers	Contact Title:	Sr. Design Coordinator
Contact Phone:	304-462-5634	Contact Email:	cmoyers@slssurveys.com
	ngineer: Bryan Pauling		
Professional Engineer F	Registration Number: 20057		







Office of Oil and Gas

AUG 2 9 2017

WV Department of Environmental Protection

Section 3 - Impoundment / Pit Information

Type of Structure. Check one of two	_			
☐ Freshwater Impoundment	⊠ Wa	iste Pit		
Note: Any waste in a pit will make it a wa	aste pit.			
Name of Structure (Company Name	:) Pritt South Associated Pit			
County: Harrison		Simpson		
USGS 7.5' Quad Map Name: Brow	wnton			
Farm Name: Pritt				
Pad Name: Pritt South Pad				
Surface Owner Name: Oran Warder				
Physical Description of Location: The Physical Description of Location:			-	
With the access road entrance being 0.				
(Note: Give general location, example: 2 mile:		ft on Buffalo Creek)		
	eards Run			
Distance (Drainage Distance) to nea	rest perennial stream: 1400'-	+/-		
Location Coordinates (NAD83, Decir	• ,			
	Longitude (Use negative sign))·	N.I.	
OTIVI Cooldinates.		H312	N	
Access Road Coordinates (junction of	- ·	n\· -80.192459		
Latitude: 39.243282	Longitude (Use negative sign	····	A.1	
UTM Coordinates : 569687	E <u>4344</u>	1000	N	
Associated Discouries				
Approximate Dimensions Length: 612' +/- Wie	dth: 200' +/-	Height: 32.9		
Note: If irregularly shaped, give approximate of		neight		
Total Capacity - Provide all units of	measure helow:			
·	allons: 16,278,095	Acre-Feet: 49.96		
Darrois.				
Capacity with 2' Freeboad – Provide	all units of measure below:			
•	illons: 14,320,480	Acre-Feet: 43.95		
Incised volume:				
	illons: 1,662,011	Acre-Feet: 5.10		
Net impounded volume: (Total volume less incised volume.)				
Barrels: <u>348,002</u> Ga	allons: 14,616,084	Acre-Feet: 44.86		
				
Anticipated Construction Start Date	(00::::::3):	ine 2017		
	Note: No construction may begin on Associoated impoundment until WVDEP issues the drilling permit. At least 7			
calendar days prior to confirmed construction start date, notify the Office of Oil & Gas, and the local Oil and Gas inspector of construction start date. Use form IMP-2, "Notification of Impoundment / Pit Construction."				



Section 4 - Associated Well Numbers and API Numbers. List associated well numbers and API number. API numbers may not be assigned at time of registering this impoundment, if so list as pending.

Well Number(s):	API Number(s) – If issued:	
See Attached		
		RECEIVED Office of Oil and Gas
		AUG 2 9 2017
		WV Department of Environmental Protect
Erosion and Sediment ControlReclamation Plan, certified b	ol Plan, certified by WV Registered P.E. by WV Registered P.E.	
Section 6 - Dam Standard		
defined as a dam, under W.\ all permits regulating dams v	nas been evaluated by the applicant to determine it do /a Rule §47-34. If the design of this structure qualifier will be required prior to registering the structure with the WVDEP, Div. Of Water and Waste, is available for research	s it to be defined as a dam, ne Office of Oil and Gas.
Section / -Comments - Pro	ovide any additional comments concerning the	nis project



Section 8 - Application Certification

I hereby certify that the information listed above is true and accurate. I understand that this pit/impoundment is to be constructed only in a location appropriate for the storage of water, including wastewater, and will be constructed in accordance with plans designed and certified by a West Virginia registered professional engineer. I further recognize that all required plans have been submitted to the Office of Oil and Gas. I understand that after construction, and prior to any fluid being placed in the pit/impoundment, it shall be inspected by a West Virginia registered professional engineer to ensure compliance with the certified design and construction plan, and that the professional engineer shall certify that this structure was constructed in accordance with design and construction plans. I understand that such certification shall be in writing to the Chief and that no fluids may be placed in the pit/impoundment until the certification has been filed with the chief. I agree that this pit/impoundment shall be constructed, maintained, operated and closed in accordance with all applicable laws and rules, including the requirements of W. Va. Code R § 35-4-2.

Name: Bryan Paling	
Title: Diesclar	
Signature:	
Taken, subscribed and sworn to before me this, Notary Public: The pay of the composition of the compositio	May 20 17
My commission expires. 4/18/2/	
Notary Seal:	RECEIVED
COMMONWEALTH OF PENNSYLVANIA NOTARIAL SEAL	Office of Oil and Gas
Kristen Ann Campbell, Notary Public Armstrong Twp., Lycoming County My Commission Expires April 18, 2021	AUG 2 9 2017
MEMBER, PENNSYLVANIA ASSOCIATION OF NOTARIES	WV Department of Environmental Protection

Section 9. Submittal Instructions

Submit original paper copy of application to:

West Virginia Department of Environmental Protection
Office of Oil and Gas
Impoundment Registration
601 57th Street, SE
Charleston WW 25304

Email PDF file format of this application and all related engineering Plans to : <u>Depimpoundments@wv.gov</u>

IMP 1A - Section 4 - Associated Well Numbers and API Numbers Well Numbers Pritt 201 Pritt 202 Pritt 203 Pritt 204 Pritt 205 Pritt 206 Pritt 207 Pritt 301 Pritt 211 Pritt 212 Pritt 213 Pritt 214 Pritt 215 Pritt 216 Pritt 217 Pritt 311 **API Numbers**

Not Yet Assigned by the WV DEP

Office of Oil and Gas

AUG 2 9 2017

WW Department of Environmental Protection