

west virginia department of environmental protection

Office of Oil and Gas 601 57th Street, S.E. Charleston, WV 25304 (304) 926-0450 fax: (304) 926-0452

Harold D. Ward, Cabinet Secretary www.dep.wv.gov

Friday, January 17, 2025 PERMIT MODIFICATION APPROVAL Horizontal 6A / New Drill

DIVERSIFIED PRODUCTION LLC 101 MCQUISTON DRIVE

JACKSON CENTER, PA 16133

Re:

Permit Modification Approval for Abbey South 8MH

47-033-06048-00-00

Extending Well Pad

DIVERSIFIED PRODUCTION LLC

The Office of Oil and Gas has reviewed the attached permit modification for the above referenced permit. The attached modification has been approved and well work may begin. Please be reminded that the oil and gas inspector is to be notified twenty-four (24) hours before permitted well work is commenced.

If there are any questions, please feel free to contact me at (304) 926-0450.

Martin

Operator's Well Number: Abbey South 8 MH

Farm Name: Long Ridge West Virginia LLC

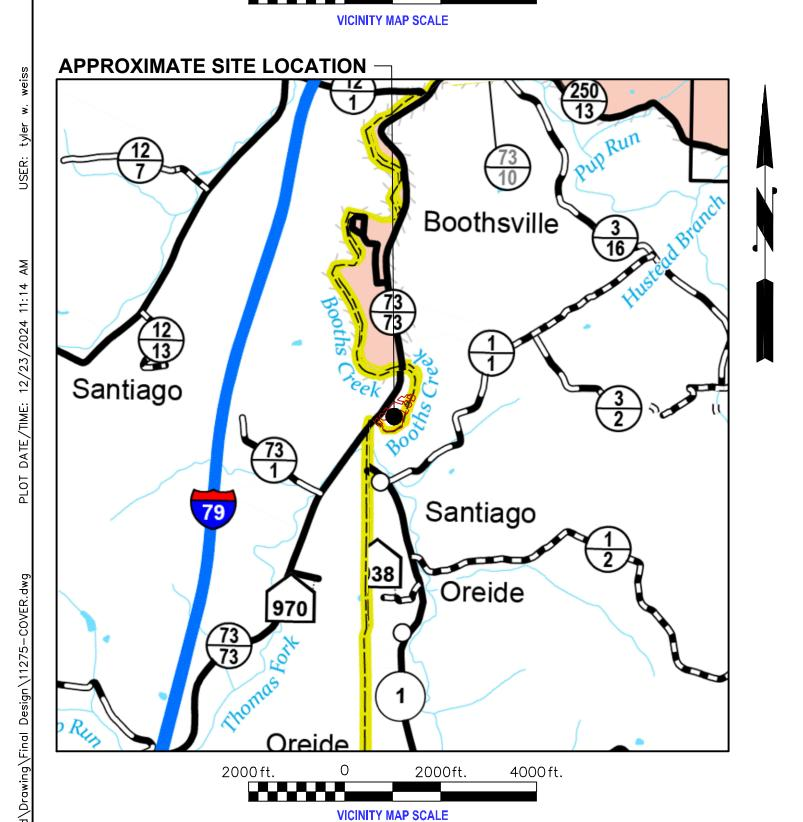
U.S. WELL NUMBER: 47-033-06048-00-00

Horizontal 6A New Drill

Date Modification Issued: 1/17/2025

Promoting a healthy environment.

APPROXIMATE SITE LOCATION —



WELL RESTRICTIONS CHECKLIST (HORIZONTAL 6A WELLS) AT LEAST 100 FEET FROM PAD AND LOD (INCLUDING ANY E&S CONTROL FEATURE) TO ANY PERENNIAL STREAM, LAKE, POND, RESERVOIR OR AT LEAST 300 FEET FROM PAD AND LOD (INCLUDING ANY E&S CONTROL FEATURE) TO ANY NATURALLY PRODUCING TROUT STREAM: AT LEAST 1000 FEET FROM PAD AND LOD (INCLUDING ANY E&S CONTROL FEATURE) TO ANY GROUND WATER INTAKE OR PUBLIC WATER AT LEAST 250 FEET FROM ANY EXISTING WATER WELL OR DEVELOPED SPRING TO WELL BEING DRILLED: YES AT LEAST 625 FEET FROM AN OCCUPIED DWELLING STRUCTURE TO CENTER OF PAD: YES AT LEAST 625 FEET FROM AGRICULTURAL BUILDINGS LARGER THAN 2500 SQAURE FEET TO THE CENTER OF PAD:

CONTRACTOR SHALL NOTIFY THE ONE-CALL SYSTEM OF THE INTENDED EXCAVATION OR DEMOLITION NOT LESS THAN FORTY-EIGHT (48) HOURS, EXCLUDING SATURDAYS, SUNDAYS AND LEGAL FEDERAL OR STATE HOLIDAYS, NOR MORE THAN TEN (10) WORK DAYS PRIOR TO THE BEGINNING OF SUCH WORK. CALL811.COM/811-IN-YOUR-STATE

ABBEY WELL PAD ISSUED FOR CONSTRUCTION PLANS T70-11275 HARRISON COUNTY, WEST VIRGINIA **DECEMBER 2024**

Disturbance Summary

1	Duamantu Ouenan	(District Toy Man Dancel)	Access Road	Well Pad	Laydown Area	Stockpile	Total	
	Property Owner	(District - Tax Map - Parcel)	Disturbance (Ac.)					
	WILLOW CREEK N	MHV LLC (17-5-210-44.2)	0.35	2.52	1.80	0.78	5.45	
	WILLOW CREEK N	MHV LLC (17-5-210-44.1)	0.00	0.00	0.00	0.53	0.53	
	Total	Disturbance	0.35	2.52	1.80	1.31	5.98	

39 CATHERINE DRIVE SHINNSTON, WV 2643





DIVERSIFIED PRODUCTION, LLC PHONE: (304) 543-1779 101 McQUISTON DRIVE JACKSON CENTER, PA 16133

CONTACTS

CLIENT'S CONTACT DIVERSIFIED PRODUCTION, LLC ATTN: JIM BOWER (412) 551-3585

BRIDGEPORT, WV OFFICE 600 WHITE OAKS BLVD. BRIDGEPORT, WV 26330 (304) 624-4108

ENGINEER THE THRASHER GROUP ATTN: COLE ANDERSON, P.E. (304) 624-4108

PLAN REPRODUCTION WARNING

PO BOX 940

THESE PLANS ARE INTENDED TO BE PLOTTED ON ANSI D (22" X 34") SHEETS. FOR REDUCTIONS, REFER TO GRAPHIC SCALE. THESE PLANS HAVE BEEN CREATED FOR FULL COLOR PLOTTING. ANY SET OF THESE PLANS THAT IS NOT PLOTTED IN FULL COLOR SHALL NOT BE CONSIDERED ADEQUATE FOR CONSTRUCTION PURPOSES. **WARNING**: INFORMATION MAY BE LOST IN COPYING AND/OR GRAY SCALE PLOTTING.

THE INFORMATION CONTAINED HEREIN IS THE SOLE PROPERTY OF THE THRASHER GROUP INC. REPRODUCTION OF THESE DOCUMENTS IN WHOLE OR IN PART, FOR ANY REASON WITHOUT PRIOR WRITTEN PERMISSION, IS STRICTLY PROHIBITED.

SHEET INDEX


SHEET COVER GENERAL NOTES QUANTITIES SITE SAFETY MAP EXISTING CONDITIONS OVERALL SITE PLAN OVERALL SITE PLAN WITH ORTHO ACCESS ROAD STA. 100+00 - 102+25 BUILDING ACCESS ROAD PLAN & PROFILE ACCESS ROAD SECTIONS LOCATIONS MELL PAD BASELINE WELL PAD SECTIONS WELL PAD SECTIONS STOCKPILE BASELINES STOCKPILE SECTIONS
GENERAL NOTES QUANTITIES SITE SAFETY MAP EXISTING CONDITIONS OVERALL SITE PLAN OVERALL SITE PLAN WITH ORTHO ACCESS ROAD STA. 100+00 - 102+25 BUILDING ACCESS ROAD PLAN & PROFILE ACCESS ROAD SECTIONS DETAILED WELL PAD PLAN WELL PAD BASELINE WELL PAD SECTIONS STOCKPILE BASELINES
QUANTITIES QUANTITIES QUANTITIES SITE SAFETY MAP EXISTING CONDITIONS OVERALL SITE PLAN OVERALL SITE PLAN WITH ORTHO ACCESS ROAD STA. 100+00 - 102+25 BUILDING ACCESS ROAD PLAN & PROFILE ACCESS ROAD SECTIONS DETAILED WELL PAD PLAN WELL PAD BASELINE WELL PAD SECTIONS STOCKPILE BASELINES
4 SITE SAFETY MAP 5 EXISTING CONDITIONS 6 OVERALL SITE PLAN 7 OVERALL SITE PLAN WITH ORTHO 8 ACCESS ROAD STA. 100+00 - 102+25 9 BUILDING ACCESS ROAD PLAN & PROFILE 10 ACCESS ROAD SECTIONS 11 DETAILED WELL PAD PLAN 12 WELL PAD BASELINE 13 WELL PAD SECTIONS 14 STOCKPILE BASELINES
5 EXISTING CONDITIONS 6 OVERALL SITE PLAN 7 OVERALL SITE PLAN WITH ORTHO 8 ACCESS ROAD STA. 100+00 - 102+25 9 BUILDING ACCESS ROAD PLAN & PROFILE 10 ACCESS ROAD SECTIONS 11 DETAILED WELL PAD PLAN 12 WELL PAD BASELINE 13 WELL PAD SECTIONS 14 STOCKPILE BASELINES
6 OVERALL SITE PLAN 7 OVERALL SITE PLAN WITH ORTHO 8 ACCESS ROAD STA. 100+00 - 102+25 9 BUILDING ACCESS ROAD PLAN & PROFILE 10 ACCESS ROAD SECTIONS 11 DETAILED WELL PAD PLAN 12 WELL PAD BASELINE 13 WELL PAD SECTIONS 14 STOCKPILE BASELINES
7 OVERALL SITE PLAN WITH ORTHO 8 ACCESS ROAD STA. 100+00 - 102+25 9 BUILDING ACCESS ROAD PLAN & PROFILE 10 ACCESS ROAD SECTIONS 11 DETAILED WELL PAD PLAN 12 WELL PAD BASELINE 13 WELL PAD SECTIONS 14 STOCKPILE BASELINES
8 ACCESS ROAD STA. 100+00 - 102+25 9 BUILDING ACCESS ROAD PLAN & PROFILE 10 ACCESS ROAD SECTIONS 11 DETAILED WELL PAD PLAN 12 WELL PAD BASELINE 13 WELL PAD SECTIONS 14 STOCKPILE BASELINES
9 BUILDING ACCESS ROAD PLAN & PROFILE 10 ACCESS ROAD SECTIONS 11 DETAILED WELL PAD PLAN 12 WELL PAD BASELINE 13 WELL PAD SECTIONS 14 STOCKPILE BASELINES
10 ACCESS ROAD SECTIONS 11 DETAILED WELL PAD PLAN 12 WELL PAD BASELINE 13 WELL PAD SECTIONS 14 STOCKPILE BASELINES
11 DETAILED WELL PAD PLAN 12 WELL PAD BASELINE 13 WELL PAD SECTIONS 14 STOCKPILE BASELINES
12 WELL PAD BASELINE 13 WELL PAD SECTIONS 14 STOCKPILE BASELINES
13 WELL PAD SECTIONS 14 STOCKPILE BASELINES
14 STOCKPILE BASELINES
15 STOCKPILE SECTIONS
16 CULVERT PROFILE
17 OVERALL GEOMETRIC LAYOUT
18 GEOMETRIC LAYOUT TABLES
19 RECLAMATION PLAN
20 TYPICAL SECTIONS

Abbey Well Pad Well Head Coordinates										
Coordinate Label	2MH	4MH	6MH	8MH						
Latitude	N 39.373639°	N 39.373667°	N 39.373696°	N 39.373724°						
Longitude	W 80.201062°	W 80.201024°	W 80.200986°	W 80.200947°						
WV83-N Northing	318,976.473 ft	318,986.775 ft	318,996.963 ft	319,007.378 ft						
WV83-N Easting	1,770,317.364 ft	1,770,328.270 ft	1,770,339.053 ft	1,770,350.077 f						
UTM 83-17 Northing	4,358,545.395 m	4,358,548.589 m	4,358,551.747 m	4,358,554.976 m						
UTM 83-17 Easting	568,816.540 m	568,819.810 m	568,823.044 m	568,826.350 m						

DETAILS

	Abbey Well Pad Site Coordinates											
Coordinate Label	Access Road	Well Pad Center	Well Pad N	Well Pad NE	Well Pad SE	Well Pad SW	Well Pad NW					
Coordinate Laber	Beginning	vveli rau celitei	Corner	Corner	Corner	Corner	Corner					
Latitude	N 39.373609°	N 39.373601°	N 39.373988°	N 39.373788°	N 39.373422°	N 39.373222°	N 39.373547°					
Longitude	W 80.201663°	W 80.200808°	W 80.200725°	W 80.200150°	W 80.200340°	W 80.201280°	W 80.201436°					
WV83-N Northing	318,966.860 ft	318,962.143 ft	319,103.067 ft	319,028.748 ft	318,895.827 ft	318,825.258 ft	318,943.849 ft					
WV83-N Easting	1,770,147.360 ft	1,770,389.115 ft	1,770,413.762 ft	1,770,575.610 ft	1,770,520.953 ft	1,770,254.547 ft	1,770,211.489 ft					
UTM 83-17 Northing	4,358,541.603 m	4,358,541.393 m	4,358,584.453 m	4,358,562.631 m	4,358,521.857 m	4,358,499.005 m	4,358,534.918 m					
UTM 83-17 Easting	568.764.794 m	568.838.473 m	568.845.267 m	568,894.954 m	568,878.976 m	568.798.169 m	568,784,449 m					

REVISION NUMBER	REVISED SHEETS	BY	DATE	DESCRIPTION
IFC1	6,7,11-15,17,18	DMP	12.20.2024	EXPANDED WELL PAD

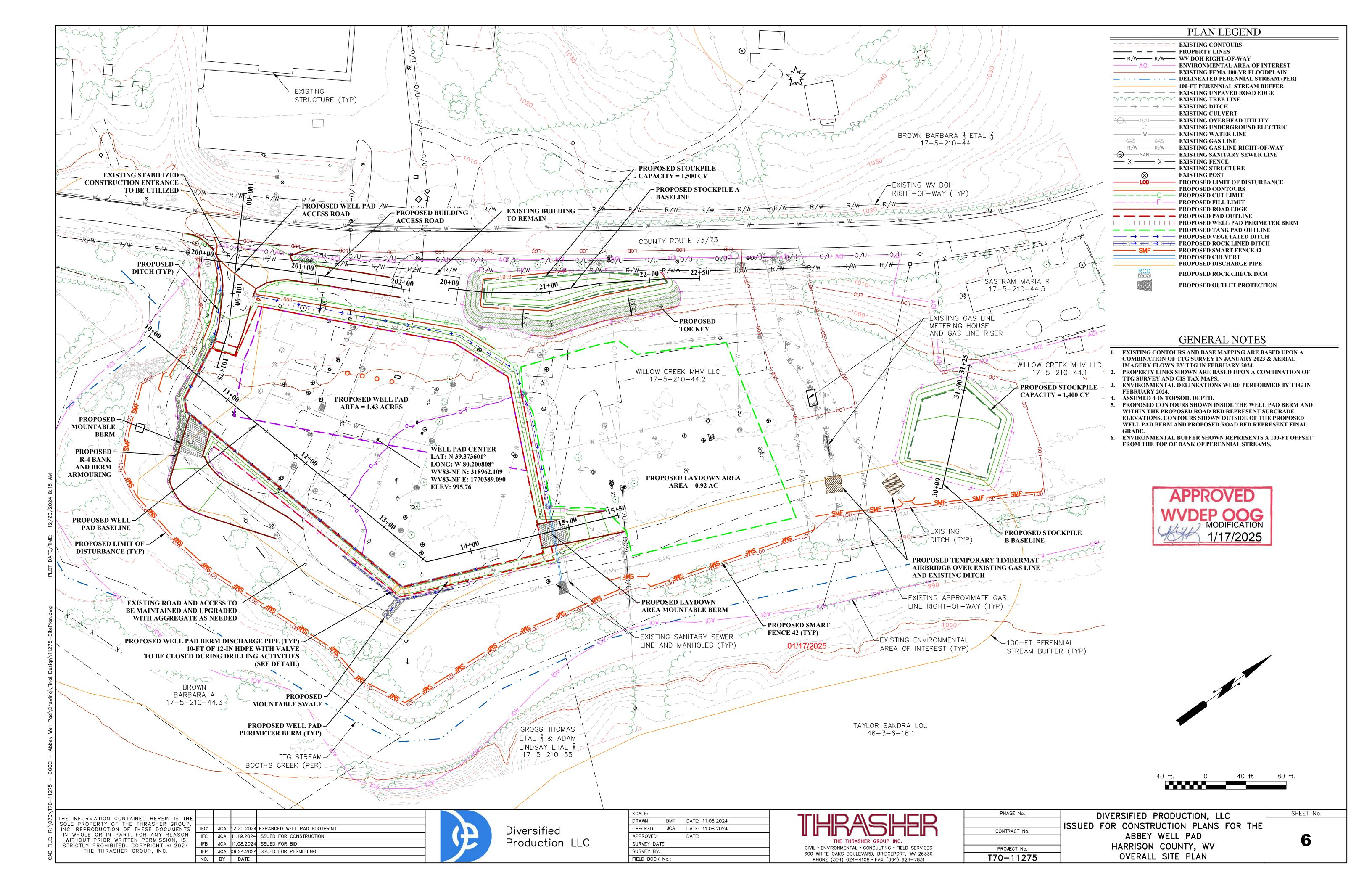


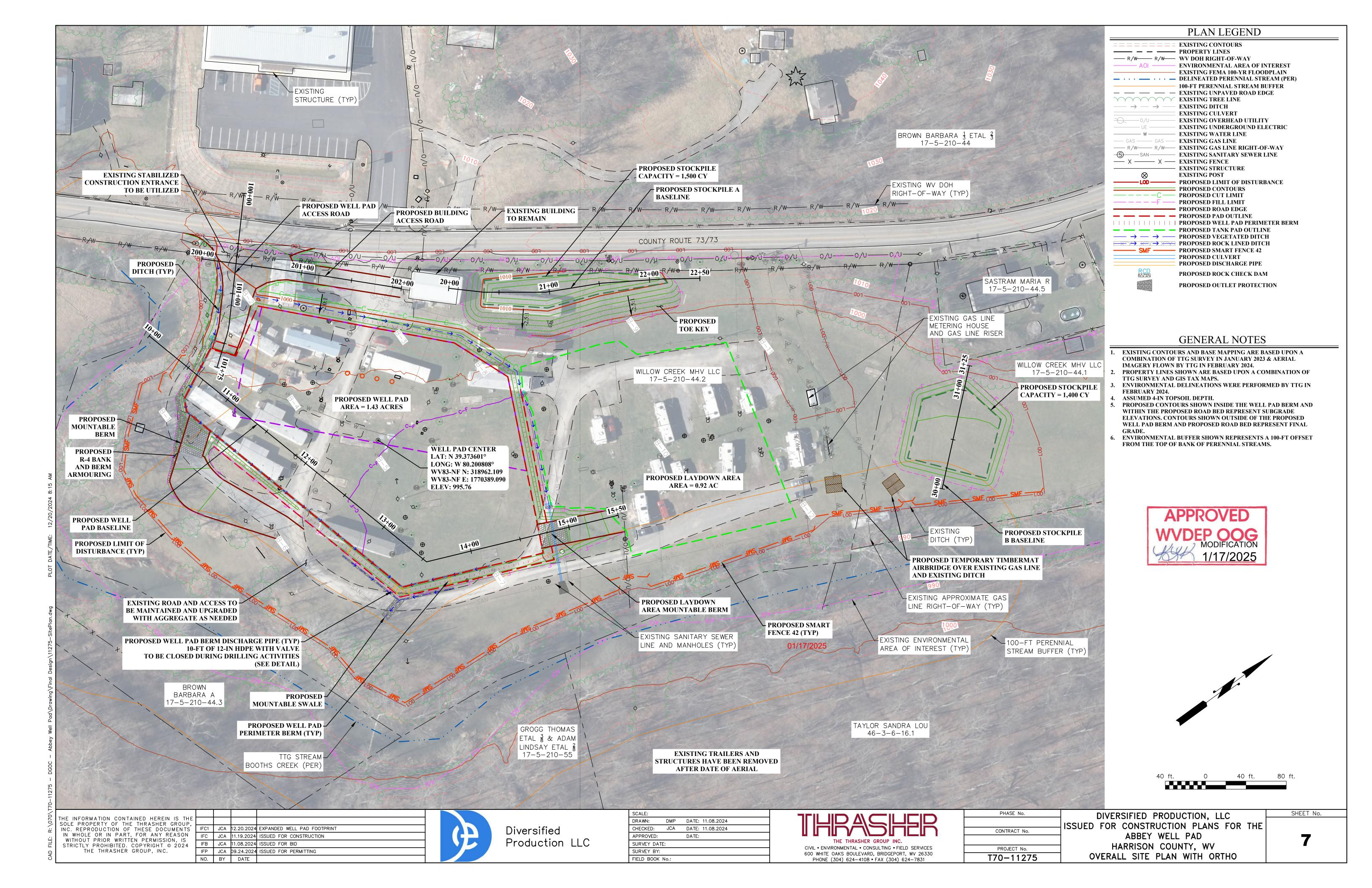
JAMES C. ANDERSON, WV P.E. #25316

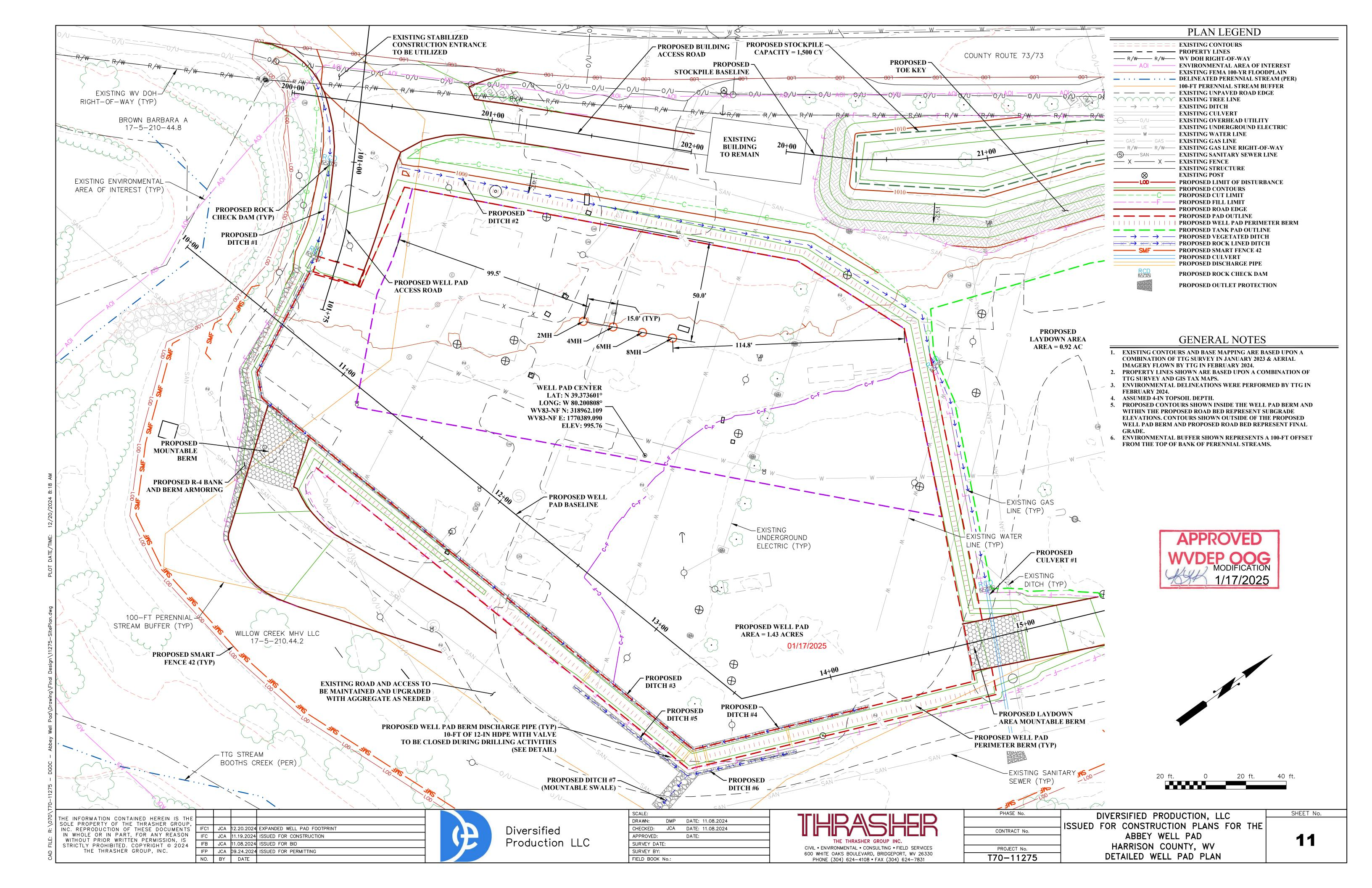
ISSUED FOR PERMITS	DATE: <u>09.24.2024</u>	BY:	JCA
ISSUED FOR BID	DATE: 11.08.2024	BY:	JCA

ISSUED FOR CONSTRUCTION

DATE: 11.19.2024





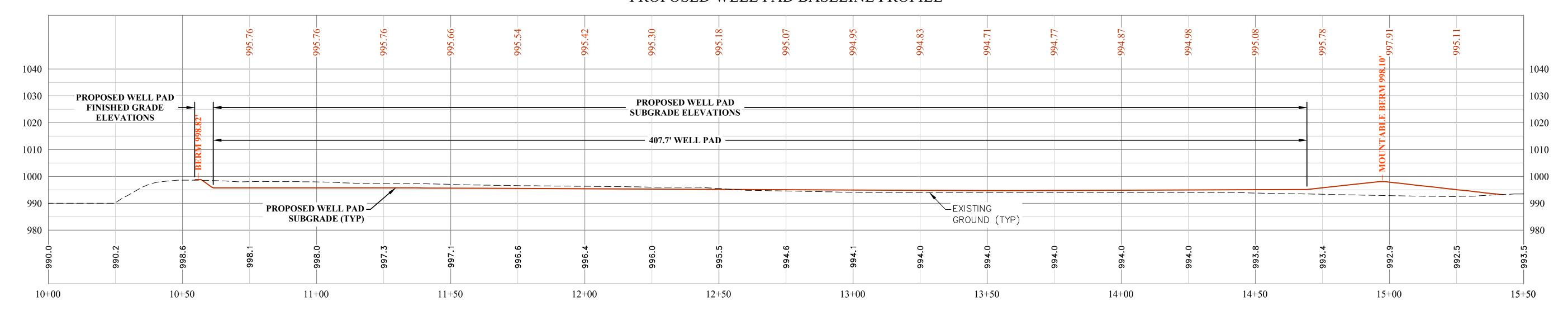


----- EXISTING GROUND
PROPOSED GRADE
PROPOSED CULVERT

GENERAL NOTES

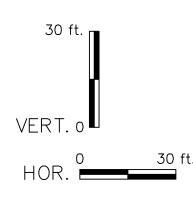
1. PROPOSED CONTOURS SHOWN INSIDE THE WELL PAD BERM AND WITHIN THE PROPOSED ROAD BED REPRESENT SUBGRADE ELEVATIONS. CONTOURS SHOWN OUTSIDE OF THE PROPOSED WELL PAD BERM AND PROPOSED ROAD BED REPRESENT FINAL GRADE.

PROPOSED WELL PAD BASELINE PROFILE



01/17/2025





	THE INFORMATION CONTAINED HEREIN IS THE
-	SOLE PROPERTY OF THE THRASHER GROUP,
	INC. REPRODUCTION OF THESE DOCUMENTS
	IN WHOLE OR IN PART, FOR ANY REASON
	WITHOUT PRIOR WRITTEN PERMISSION. IS
	STRICTLY PROHIBITED. COPYRIGHT © 2024
	THE THRASHER GROUP, INC.

IFC1 IFC IFB IFP NO.	JCA JCA	11.19.2024 11.08.2024	ISSUED FOR CONSTRUCTION ISSUED FOR BID		争		Diversified Production Ll	
NO.	BY	DATE						_
	IFC IFB IFP	IFC JCA IFB JCA IFP JCA	IFC JCA 11.19.2024 IFB JCA 11.08.2024 IFP JCA 09.24.2024	IFC JCA 11.19.2024 ISSUED FOR CONSTRUCTION IFB JCA 11.08.2024 ISSUED FOR BID IFP JCA 09.24.2024 ISSUED FOR PERMITTING	IFC JCA 11.19.2024 ISSUED FOR CONSTRUCTION IFB JCA 11.08.2024 ISSUED FOR BID IFP JCA 09.24.2024 ISSUED FOR PERMITTING	IFC JCA 11.19.2024 ISSUED FOR CONSTRUCTION IFB JCA 11.08.2024 ISSUED FOR BID IFP JCA 09.24.2024 ISSUED FOR PERMITTING	IFC JCA 11.19.2024 ISSUED FOR CONSTRUCTION IFB JCA 11.08.2024 ISSUED FOR BID IFP JCA 09.24.2024 ISSUED FOR PERMITTING	IFC JCA 11.19.2024 ISSUED FOR CONSTRUCTION IFB JCA 11.08.2024 ISSUED FOR BID IFP JCA 09.24.2024 ISSUED FOR PERMITTING DIVERSITIED Production LI

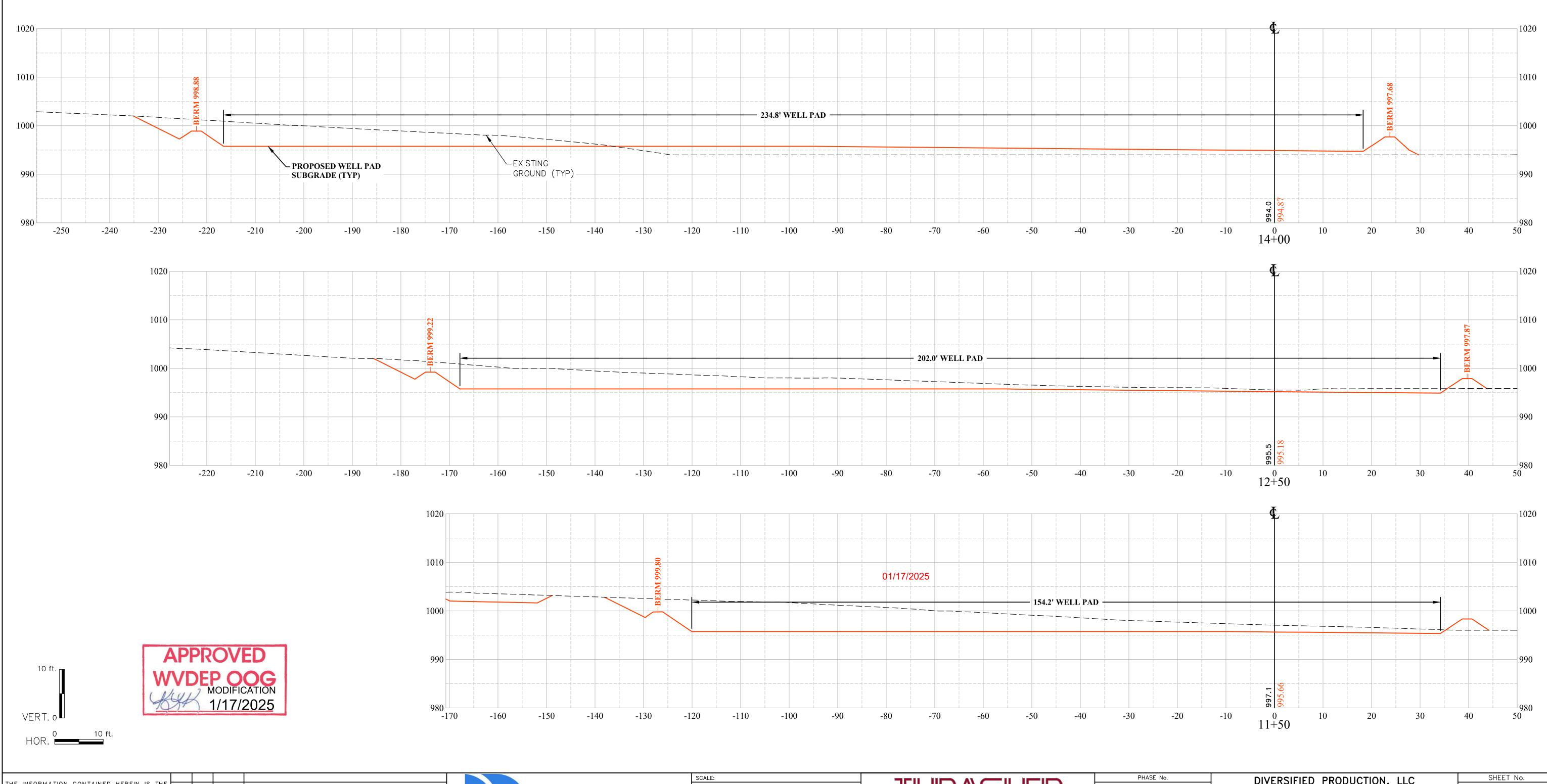
SCALE:		
DRAWN:	DMP	DATE: 11.08.2024
CHECKED:	JCA	DATE: 11.08.2024
APPROVED:		DATE:
SURVEY DAT	E:	
SURVEY BY:		
FIELD BOOK	No.:	

THRASHER
THE THRASHER GROUP INC.
CIVIL . ENVIRONMENTAL . CONSULTING . FIELD SERVICES
600 WHITE OAKS BOULEVARD, BRIDGEPORT, WV 26330
PHONE (304) 624-4108 • FAX (304) 624-7831

PHASE No.	DIVERSIFIED PRODUCTION, LLC
	ISSUED FOR CONSTRUCTION PLANS FOR THE
CONTRACT No.	
	ABBEY WELL PAD
	LIABBICON COUNTY WAY
PROJECT No.	HARRISON COUNTY, WV
T70-11275	WELL PAD BASELINE

12

SECTION LEGEND ---- EXISTING GROUND - PROPOSED GRADE GENERAL NOTES PROPOSED CONTOURS SHOWN INSIDE THE WELL PAD BERM AND WITHIN THE PROPOSED ROAD BED REPRESENT SUBGRADE ELEVATIONS. CONTOURS SHOWN OUTSIDE OF THE PROPOSED WELL PAD BERM AND PROPOSED ROAD BED REPRESENT FINAL GRADE. 14 + 0012+50 11+50 SHEET No. PHASE No. DIVERSIFIED PRODUCTION, LLC ISSUED FOR CONSTRUCTION PLANS FOR THE CONTRACT No. ABBEY WELL PAD **13** HARRISON COUNTY, WV PROJECT No. WELL PAD SECTIONS T70-11275



THE INFORMATION CONTAINED HEREIN IS THE SOLE PROPERTY OF THE THRASHER GROUP, INC. REPRODUCTION OF THESE DOCUMENTS IN WHOLE OR IN PART, FOR ANY REASON WITHOUT PRIOR WRITTEN PERMISSION, IS STRICTLY PROHIBITED. COPYRIGHT © 2024 THE THRASHER GROUP, INC.

IFC1 | JCA | 12.20.2024 EXPANDED WELL PAD FOOTPRINT

IFC JCA 11.19.2024 ISSUED FOR CONSTRUCTION

IFP JCA 09.24.2024 ISSUED FOR PERMITTING

IFB JCA 11.08.2024 ISSUED FOR BID

NO. BY DATE

Diversified Production LLC DRAWN: DMP DATE: 11.08.2024 CHECKED: JCA DATE: 11.08.2024 APPROVED: SURVEY DATE: SURVEY BY: FIELD BOOK No.:

THE THRASHER GROUP INC. CIVIL • ENVIRONMENTAL • CONSULTING • FIELD SERVICES 600 WHITE OAKS BOULEVARD, BRIDGEPORT, WV 26330 PHONE (304) 624-4108 • FAX (304) 624-7831

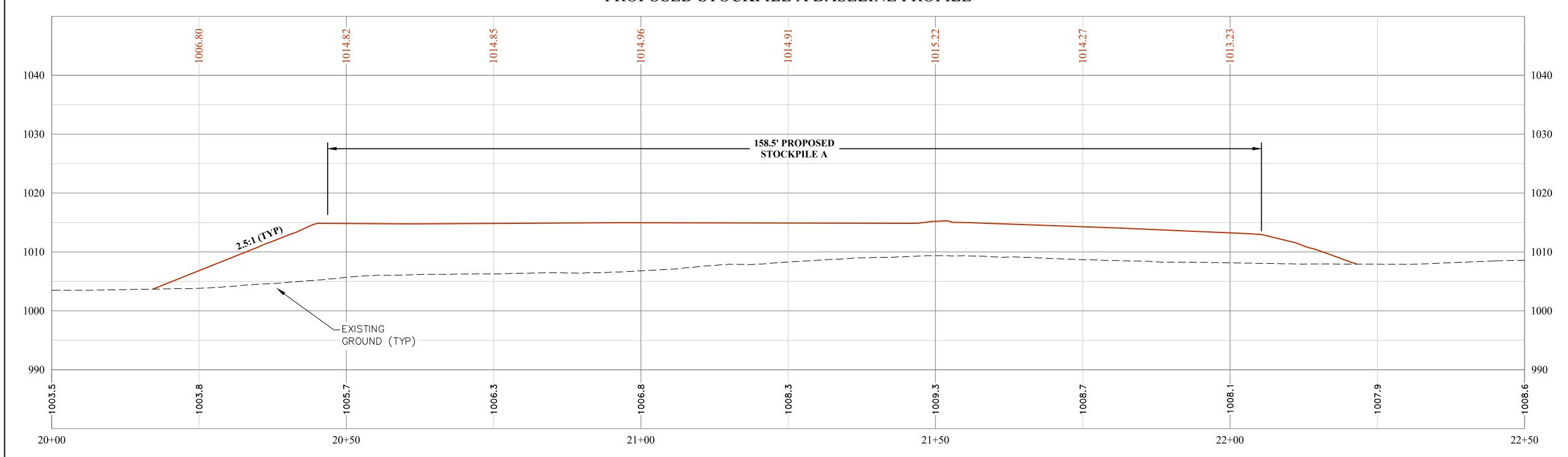
PROFILE LEGEND

---- EXISTING GROUND PROPOSED GRADE PROPOSED CULVERT

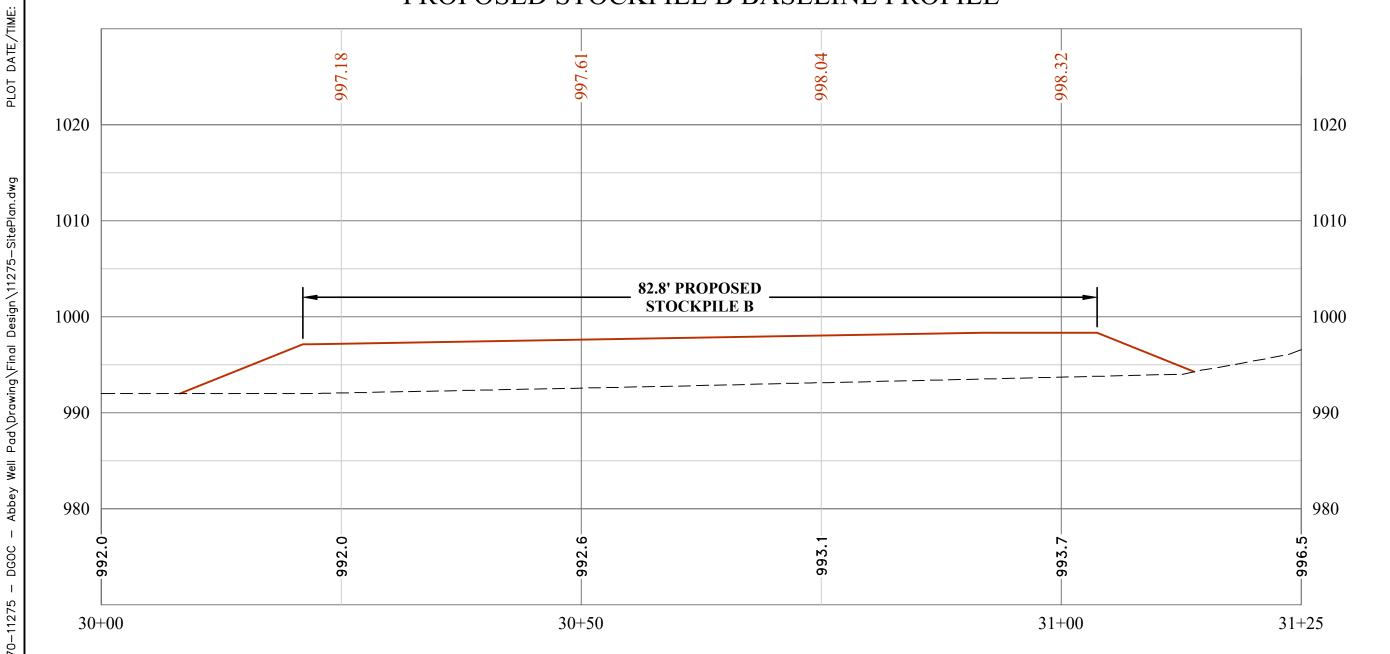
GENERAL NOTES

PROPOSED CONTOURS SHOWN INSIDE THE WELL PAD BERM AND WITHIN THE PROPOSED ROAD BED REPRESENT SUBGRADE ELEVATIONS. CONTOURS SHOWN OUTSIDE OF THE PROPOSED WELL PAD BERM AND PROPOSED ROAD BED REPRESENT FINAL

PROPOSED STOCKPILE A BASELINE PROFILE

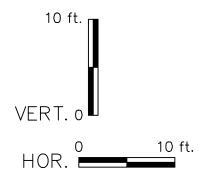


PROPOSED STOCKPILE B BASELINE PROFILE



01/17/2025





	l '					
E INFORMATION CONTAINED HEREIN IS THE LE PROPERTY OF THE THRASHER GROUP.						
C. REPRODUCTION OF THESE DOCUMENTS	IFC1	JCA	12.20.2024	EXPANDED WELL PAD FOOTPRINT		Divers
N WHOLE OR IN PART, FOR ANY REASON WITHOUT PRIOR WRITTEN PERMISSION. IS	IFC	JCA	11.19.2024	ISSUED FOR CONSTRUCTION		
TRICTLY PROHIBITED. COPYRIGHT © 2024	IFB	JCA	11.08.2024	ISSUED FOR BID		Produ
THE THRASHER GROUP, INC.	IFP	JCA	09.24.2024	ISSUED FOR PERMITTING		
	NO.	BY	DATE			

	Diversified	
レレ	Production	LLC

SCALE: DRAWN: DMP CHECKED: JCA APPROVED:	DATE: 11.08.2024 DATE: 11.08.2024 DATE:	THRASHER GROUP INC.
CHECKED: JCA	DATE: 11.08.2024	
APPROVED:	DATE:	
SURVEY DATE:		
SURVEY BY:		CIVIL • ENVIRONMENTAL • CONSULTING • FIELD SERVICES 600 WHITE OAKS BOULEVARD, BRIDGEPORT, WV 26330
FIELD BOOK No.:		PHONE (304) 624-4108 • FAX (304) 624-7831

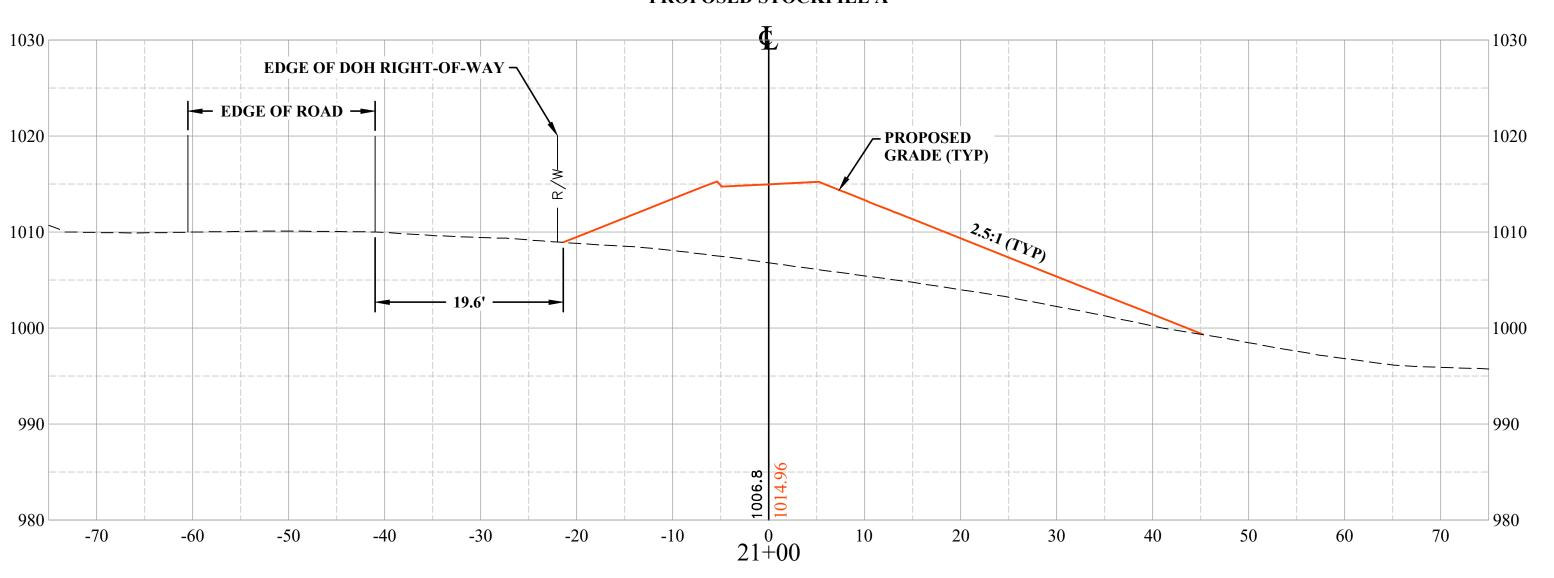
PHASE No.	
	ISSUE
CONTRACT No.	13301
PROJECT No.	
T70-11275	

DIVERSIFIED PRODUCTION, LLC UED FOR CONSTRUCTION PLANS FOR THE ABBEY WELL PAD HARRISON COUNTY, WV STOCKPILE BASELINES

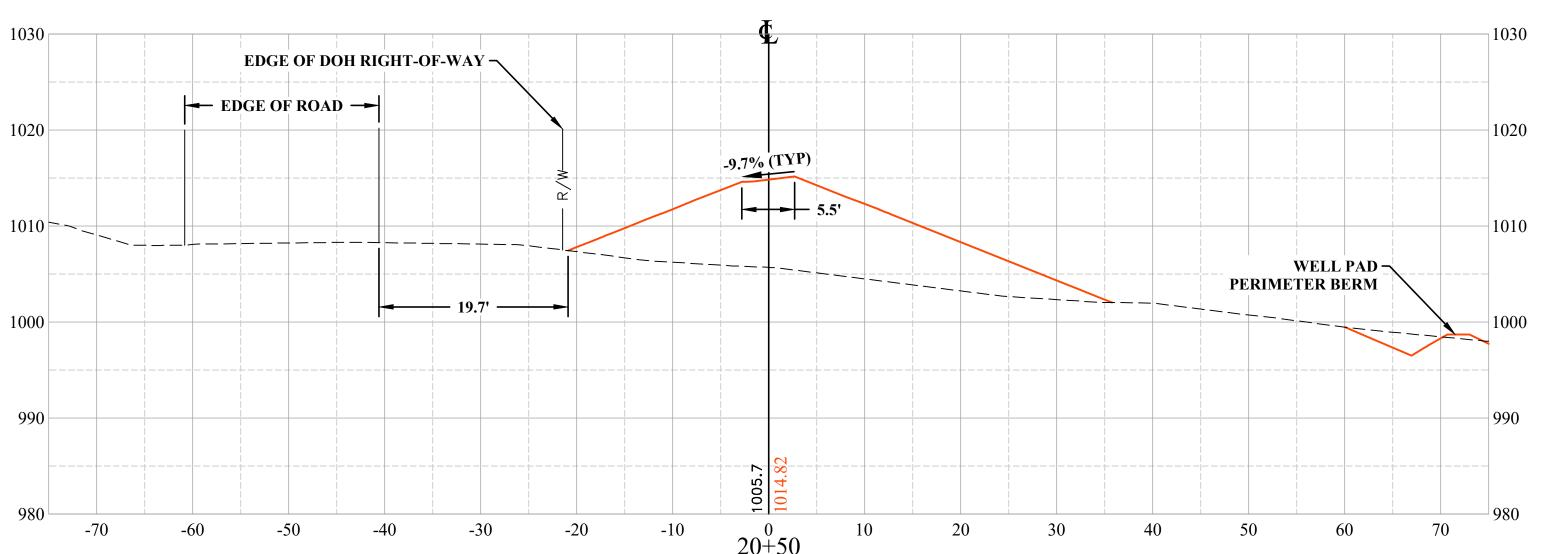
14

SHEET No.

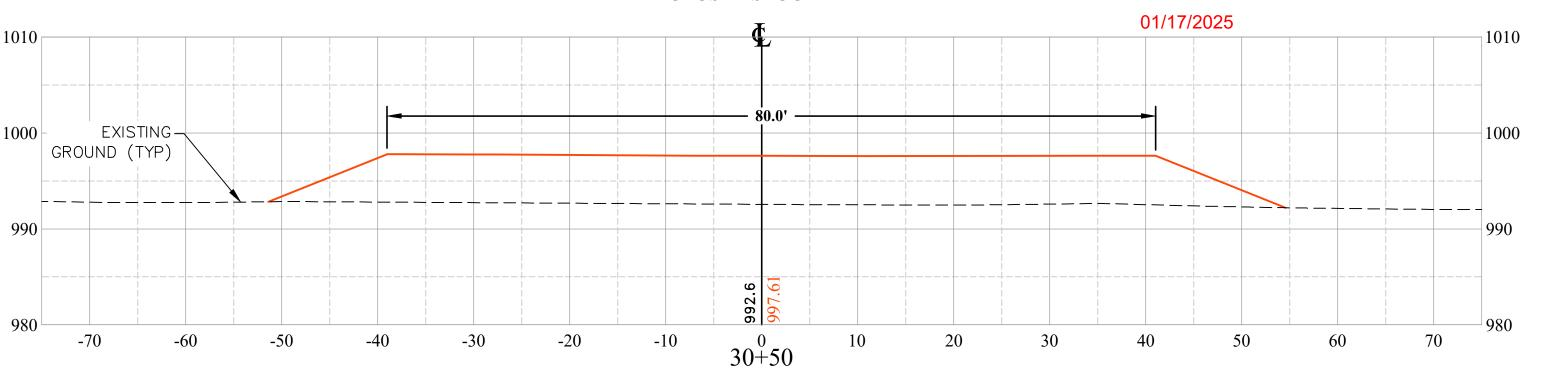
PROPOSED STOCKPILE A











5 ft. VERT. o

SECTION LEGEND

- PROPOSED GRADE

GENERAL NOTES

PROPOSED CONTOURS SHOWN INSIDE THE WELL PAD BERM AND

WELL PAD BERM AND PROPOSED ROAD BED REPRESENT FINAL

WITHIN THE PROPOSED ROAD BED REPRESENT SUBGRADE ELEVATIONS. CONTOURS SHOWN OUTSIDE OF THE PROPOSED

---- EXISTING GROUND

GRADE.

THE INFORMATION CONTAINED HEREIN IS THE SOLE PROPERTY OF THE THRASHER GROUP, INC. REPRODUCTION OF THESE DOCUMENTS IN WHOLE OR IN PART, FOR ANY REASON WITHOUT PRIOR WRITTEN PERMISSION, IS STRICTLY PROHIBITED. COPYRIGHT © 2024 THE THRASHER GROUP, INC.

IFC1 JCA 12.20.2024 EXPANDED WELL PAD FOOTPRINT IFC JCA 11.19.2024 ISSUED FOR CONSTRUCTION IFB JCA 11.08.2024 ISSUED FOR BID IFP JCA 09.24.2024 ISSUED FOR PERMITTING NO. BY DATE



SCALE:			1
DRAWN:	DMP	DATE: 11.08.2024	
CHECKED:	JCA	DATE: 11.08.2024	
APPROVED:		DATE:	
SURVEY DAT	E:		
SURVEY BY:			
FIELD BOOK	No.:	_	

THRASHER
THE THRASHER GROUP INC.
CIVIL . ENVIRONMENTAL . CONSULTING . FIELD SERVICES
600 WHITE OAKS BOULEVARD, BRIDGEPORT, WV 26330
PHONE (304) 624-4108 • FAY (304) 624-7831

PHASE No.	DIVERSIFIED
CONTRACT No.	ISSUED FOR CONST
CONTRACT No.	ABBE'
PROJECT No.	HARRISO
T70-11275	STOCKF

D PRODUCTION, LLC STRUCTION PLANS FOR THE BEY WELL PAD SON COUNTY, WV STOCKPILE SECTIONS

SHEET No.

Production LLC

PLAN LEGEND — — — PROPERTY LINES ————— PROPOSED LIMIT OF DISTURBANCE — — — PROPOSED EDGE OF WELL PAD PROPOSED WELL PAD BERM PROPOSED ROAD EDGE — — PROPOSED EDGE OF TOPSOIL STOCKPILE BROWN BARBARA 1 ETAL 2 17-5-210-44 **NOTES** 1. ALL COORDINATES ARE IN NAD83, WEST VIRGINIA STATE PLANES, NORTH ZONE, US FOOT. 2. THRASHER WILL ESTABLISH PROJECT CONTROL PRIOR TO CONSTRUCTION. PROPOSED WELL PAD WELL PAD CORNER **ACCESS ROAD CENTERLINE** LAT: N 39.373547° LONG: W 80.201436° WV83-NF N: 318943.849 ~ PROPOSED BUILDING ~ PROPOSED STOCKPILE A WV83-NF E: 1770211.489 ACCESS ROAD CENTERLINE **BASELINE** ELEV: 996.09 -200+00- WELL PAD CORNER LAT: N 39.373374° LONG: W 80.201415° SASTRAM MARIA R WV83-NF N: 318880.915 17-5-210-44.5 WV83-NF E: 1770216.990 ELEV: 996.09 WELL PAD CORNER WELL PAD CORNER / 💢 LAT: N 39.373419° LAT: N 39.373237° LONG: W 80.201338° LONG: W 80.201322° WV83-NF N: 318897.072 WV83-NF N: 318830.829 WV83-NF E: 1770238.693 WV83-NF E: 1770242.874 WILLOW CREEK MHV LLC ELEV: 996.09 ELEV: 996.09 17-5-210-44.1 WELL PAD CORNER WELL PAD CORNER LAT: N 39.373988° LAT: N 39.373924° LONG: W 80.200725° ~ PROPOSED WELL LONG: W 80.200930° WV83-NF N: 319103.067 PAD BASELINE WV83-NF N: 319079.939 WV83-NF E: 1770413.762 WV83-NF E: 1770355.527 ELEV: 996.09 ELEV: 996.09 ~ PROPOSED WELL PAD PERIMETER BERM (TYP) PROPOSED LAYDOWN AREA PROPOSED WELL PAD AREA = 0.92 ACAREA = 1.43 ACRESWILLOW CREEK MHV LLC 17-5-210-44.2 WELL PAD CORNER - PROPOSED STOCKPILE B LAT: N 39.373222° BASELINE LONG: W 80.201280° WV83-NF N: 318825.258 WV83-NF E: 1770254.547 **ELEV: 996.05** WELL PAD CORNER LAT: N 39.373422° LONG: W 80.200340° WV83-NF N: 318895.827 WV83-NF E: 1770520.953 ELEV: 994.73 WELL PAD CORNER LAT: N 39.373788° LONG: W 80.200150° WV83-NF N: 319028.748 WV83-NF E: 1770575.610 **ELEV: 995.32** - PROPOSED LIMIT OF 01/17/2025 **DISTURBANCE (TYP)** BROWN BARBARA A 17-5-210-44.3 TAYLOR SANDRA LOU GROGG THOMAS 46-3-6-16.1 ETAL 🖁 & ADAM LINDSAY ETAL $\frac{2}{8}$ 17-5-210-55 SHEET No. PHASE No. DIVERSIFIED PRODUCTION, LLC THE INFORMATION CONTAINED HEREIN IS THE SOLE PROPERTY OF THE THRASHER GROUP, INC. REPRODUCTION OF THESE DOCUMENTS DRAWN: DMP DATE: 11.08.2024 ISSUED FOR CONSTRUCTION PLANS FOR THE Diversified CHECKED: JCA DATE: 11.08.2024 IFC1 JCA 12.20.2024 EXPANDED WELL PAD FOOTPRINT CONTRACT No. IN WHOLE OR IN PART, FOR ANY REASON WITHOUT PRIOR WRITTEN PERMISSION, IS STRICTLY PROHIBITED. COPYRIGHT © 2024 THE THRASHER GROUP, INC. ABBEY WELL PAD IFC JCA 11.19.2024 ISSUED FOR CONSTRUCTION APPROVED: **17** Production LLC IFB JCA 11.08.2024 ISSUED FOR BID SURVEY DATE: HARRISON COUNTY, WV CIVIL • ENVIRONMENTAL • CONSULTING • FIELD SERVICES PROJECT No. IFP JCA 09.24.2024 ISSUED FOR PERMITTING SURVEY BY: 600 WHITE OAKS BOULEVARD, BRIDGEPORT, WV 26330 PHONE (304) 624-4108 • FAX (304) 624-7831 OVERALL GEOMETRIC LAYOUT T70-11275 FIELD BOOK No.: NO. BY DATE

	BUILDING ACCESS ROAD															
No.	Туре	Start Station	End Station	Length	Direction	Start Point (WV83-N E,N)	End Point (WV83-N E,N)	PI Station	PI Point	Degree of Curvature by ARC Dc	Delta Angle Δ	Radius R	External Tangent T	Chord Length LC	External Secant E	Mid- Ordinated M
1	Line	200+00.00'	200+77.16'	77.165'	N 43° 45' 10.43" E	1770140.9227',318926.2679'	1770194.2858',318982.0061'									
2	Curve	200+77.16'	201+26.95'	49.790'		1770194.2858',318982.0061'	1770229.1186',319017.5810'	201+02.06'	1770211.5025',318999.9891'	2°35'02"	1°17'11"	2217.426'	24.896'	49.788'	0.140′	0.14
3	Line	201+26.95'	202+00.00'	73.046'	N 45° 02' 21.85" E	1770229.1186',319017.5810'	1770280.8054',319069.1967'									

	WELL PAD BASELINE								
No.	Туре	pe Start Station End Station Length (L) Direction Start Point (WV83-N E,N) End Point (W		End Point (WV83-N E,N)					
1	Line	10+00.00'	13+54.57'	354.572'	N 75° 09′ 48.49″ E	1770171.9939',318839.2564'	1770514.7446',318930.0489'		
2	Line	13+54.57'	15+50.00	195.428	N 22° 21′ 09.19" E	1770514.7446',318930.0489'	1770589.0667',319110.7928'		

	STOCKPILE A BASELINE								
No.	Туре	Start Station	End Station	Length (L)	Direction	Start Point (WV83-N E,N)	End Point (WV83-N E,N)		
1	Line	20+00.00'	20+32.84'	32.836'	N 44° 26′ 02.65″ E	1770317.7688',319098.3734'	1770340.7567',319121.8200'		
2	Line	20+32.84'	21+37.49'	104.656'	N 29° 10′ 03.55″ E	1770340.7567',319121.8200'	1770391.7626',319213.2055'		
3	Line	21+37.49'	21+68.43'	30.937'	N 30° 23′ 44.09″ E	1770391.7626',319213.2055'	1770407.4156',319239.8900'		
4	Line	21+68.43'	21+89.60'	21.175'	N 32° 26′ 31.03″ E	1770407.4156',319239.8900'	1770418.7751',319257.7608'		
5	Line	21+89.60'	22+14.30'	24.695'	N 32° 27′ 11.99″ E	1770418.7751',319257.7608'	1770432.0267',319278.5991'		
6	Line	22+14.30'	22+50.00'	35.700'	N 30° 12′ 22.01″ E	1770432.0267',319278.5991'	1770449.9878',319309.4518'		

STOCKPILE B BASELINE							
No.	Type	Start Station	End Station	Length (L)	Direction	Start Point (WV83-N E,N)	End Point (WV83-N E,N)
1	Line	30+00.00'	31+25.00'	125.000'	N 41° 31' 50.25" W	1770756.650 9',13'193'820065 0'	1770673.7734',319479.6382'

APPROVED
WVDEP OOG
MODIFICATION
1/17/2025

THE INFORMATION CONTAINED HEREIN IS THE SOLE PROPERTY OF THE THRASHER GROUP, INC. REPRODUCTION OF THESE DOCUMENTS IN WHOLE OR IN PART, FOR ANY REASON WITHOUT PRIOR WRITTEN PERMISSION, IS STRICTLY PROHIBITED. COPYRIGHT © 2024 THE THRASHER GROUP, INC.

IFC1 JCA 12.20.2024 EXPANDED WELL PAD FOOTPRINT

IFC JCA 11.19.2024 ISSUED FOR CONSTRUCTION

IFB JCA 11.08.2024 ISSUED FOR BID

IFP JCA 09.24.2024 ISSUED FOR PERMITTING

NO. BY DATE



_			
SCALE:			
DRAWN:	DMP	DATE: 11.08.2024	
CHECKED:	JCA	DATE: 11.08.2024	
APPROVED:		DATE:	
SURVEY DAT	E:		
SURVEY BY:		_	

FIELD BOOK No.:



_		
	PHASE No.	DIV
		ISSUED FO
	CONTRACT No.	
	PROJECT No.	
	T70-11275	GI

DIVERSIFIED PRODUCTION, LLC
UED FOR CONSTRUCTION PLANS FOR THE
ABBEY WELL PAD
HARRISON COUNTY, WV
GEOMETRIC LAYOUT TABLES

SHEET No.