

west virginia department of environmental protection

Office of Oil and Gas 601 57th Street, S.E. Charleston, WV 25304 (304) 926-0450 fax: (304) 926-0452

Harold D. Ward, Cabinet Secretary www.dep.wv.gov

Tuesday, January 10, 2023 PERMIT MODIFICATION APPROVAL Horizontal 6A / New Drill

NORTHEAST NATURAL ENERGY LLC 707 VIRGINIA STREET EAST STE 1200 CHARLESTON, WV 25301

Re: Permit Modification Approval for SULLIVAN 9H 47-061-01920-00-00

Change Lateral Direction/ Change Leases

NORTHEAST NATURAL ENERGY LLC

The Office of Oil and Gas has reviewed the attached permit modification for the above referenced permit. The attached modification has been approved and well work may begin. Please be reminded that the oil and gas inspector is to be notified twenty-four (24) hours before permitted well work is commenced.

If there are any questions, please feel free to contact me at (304) 926-0450.

A. Martin James Chie

Operator's Well Number: SULLIVAN 9H Farm Name: ALAN SULLIVAN U.S. WELL NUMBER: 47-061-01920-00-00 Horizontal 6A New Drill Date Modification Issued: 01/10/2023

Promoting a healthy environment.

WW-6B (04/15)

CK# 85739 # 5000 B EXP Mod

API NO. 47-061 - 01920 MOD OPERATOR WELL NO. 9H Well Pad Name: Sullivan

STATE OF WEST VIRGINIA DEPARTMENT OF ENVIRONMENTAL PROTECTION, OFFICE OF OIL AND GAS WELL WORK PERMIT APPLICATION

1) Well Operate	or: Northeast N	latural Energy	4944	98281	Monongalia	Clay	Grant Town
			Oper	rator ID	County	District	Quadrangle
2) Operator's W	Vell Number: 9H			Well Pac	I Name: Sulliva	an	
3) Farm Name/	Surface Owner:	Alan Sullivan		Public Roa	d Access: Rou	te 27/1	
4) Elevation, cu	urrent ground:	1,520' E	levatior	n, proposed	post-construction	on: 1,476'	
5) Well Type	(a) Gas X	Oil			erground Storag		
	Other					(A. *	
	(b)If Gas Sha	llow X		Deep			
	Hor	izontal X		_			
6) Existing Pad	: Yes or No No						
	rget Formation(s 247', 87', 5200 ps		cipated	Thickness a	nd Expected Pr	essure(s):	
8) Proposed To	tal Vertical Dept	h: 8,247' /					
9) Formation at	t Total Vertical D	epth: Marcellu	IS				
10) Proposed T	otal Measured D	epth: 22,098'	/				
11) Proposed H	Iorizontal Leg Le	ngth: 13,145'	1				
12) Approxima	te Fresh Water S	trata Depths:	50', 1	,262' 🗸			
13) Method to	Determine Fresh	Water Depths:	Drillers	logs from	offset wells		
14) Approxima	te Saltwater Dep	ths: 2,050', 2,5	80' 🗸				
15) Approxima	ite Coal Seam De	pths: 500', 1,26	60' 🧹				
16) Approxima	te Depth to Possi	ble Void (coal n	nine, ka	rst, other):	NA		
	osed well location ing or adjacent to			Yes	No	X	
(a) If Yes, pro	ovide Mine Info:	Name: N/A					RECEIVED
		Depth:				Off	ice of Oil and Gas
		Seam:				J	AN 09 2023
		Owner:				W Enviro	/ Department of
		Gayr Knito	ne owski	Digitally signed by Gayne Knitowski Date: 2023.01.06 16:29:27_05'00'	θ.		

Page 1 of 3

18)

CASING AND TUBING PROGRAM

TYPE	<u>Size</u> (in)	<u>New</u> or <u>Used</u>	<u>Grade</u>	Weight per ft. (lb/ft)	FOOTAGE: For Drilling (ft)	INTERVALS: Left in Well (ft)	CEMENT: <u>Fill-up</u> (Cu. Ft.)/CTS
Conductor	24"	New	NA	NA	100	100	GTS
Fresh Water	13-3/8"	New	J-55	54.5	1,505	1,475*	CTS
Coal							
Intermediate	9-5/8"	New	J-55	36	2,680	2,650 /	CTS
Production	5-1/2"	New	P-110	20	22,098	22,068 /	5,194
Tubing	2-7/8"	New	P-110	6.5	NA		
Liners							

*depth to cover Red Rock formation

Gayne Digitally signed by Gayne Knitowski Knitowski 16:29:50 - 05'00'

TYPE	Size (in)	Wellbore Diameter (in)	<u>Wall</u> Thickness (in)	Burst Pressure (psi)	Anticipated Max. Internal Pressure (psi)	<u>Cement</u> <u>Type</u>	<u>Cement</u> <u>Yield</u> (cu. ft./k)
Conductor	24"	28	0.375	NA	NA	Type 1	1.18
Fresh Water	13-3/8"	17-1/2"	0.380	2,730	500	Class A or L	1.19
Coal							
Intermediate	9-5/8"	12-3/8"	0.395	3,520	2800	Class A or L	1.19
Production	5-1/2"	8-3/4"	0.361	14,360	11,400	50:50 POZ	1.07
Tubing	2-7/8"	NA	0.217	13,870	NA	NA	NA
Liners							

PACKERS

Kind:	
	RECEIVED Office of Oil and Gas
Sizes:	
	JAN 09 2023
Depths Set:	
	WV Department of Environmental Protection

Page 2 of 3

19) Describe proposed well work, including the drilling and plugging back of any pilot hole:

Utilize auger rig to set cellar & conductor. The conductor will be grouted with cement to surface. Mobilize top hole drilling rig. Drill surface section on air. Run surface (freshwater & coal string) casing to desired depth. The surface section will not penetrate sea level. Surface casing will be cemented to surface. Drill intermediate section on air. Run intermediate casing to desired depth. Intermediate casing will be cemented to surface. Drill on air the production section to the start of the curve (KOP). The well will be loaded with synthetic oil base drilling mud (SOBM). Demobilize top hole rig. Mobilize horizontal drilling rig. Finish drilling the production section utilizing MWD surveys and geosteering practices to maintain the wellbore in the Marcellus shale and prevent anti-collision. Production casing will be ran to TD and cement top will be inside the intermediate casing.

20) Describe fracturing/stimulating methods in detail, including anticipated max pressure and max rate:

A cement bond log will determine the top of production casing cement. The production casing will be pressure tested. The hydraulic fracturing equipment will then open the toe sleeves and begin pumping the first stage. The plug-and-perf method will be used for the remaining stages. The max anticipated pressure during frac is 11,200psi and a max rate of 90bpm. After frac, the drillout rig will drill all plugs out of the well. Land production tubing at desired depth. Then flowback well until ready to turn in line to production facilities.

21) Total Area to be disturbed, including roads, stockpile area, pits, etc., (acres): 28.65

22) Area to be disturbed for well pad only, less access road (acres): 15.32

23) Describe centralizer placement for each casing string:

Surface: shoe track & every 3rd joint to surface Intermediate: shoe track & every 3rd joint to surface Production: Rigid bow centralizers at shoe track & every other joint in the lateral to KOP. Bow springs from KOP to surface every third joint.

24) Describe all cement additives associated with each cement type:

Surface: Class A or L Cement + Max 3% bwoc Calcium Chloride Fresh Water blend. Intermediate: Class A or L Cement + Max 3% bwoc Calcium Chloride + Fresh Water. Production: 50:50 Poz (Fly Ash & Class A or L) plus additives such as defoamer, retarder, & fluid loss to meet well specific requirements

25) Proposed borehole conditioning procedures:

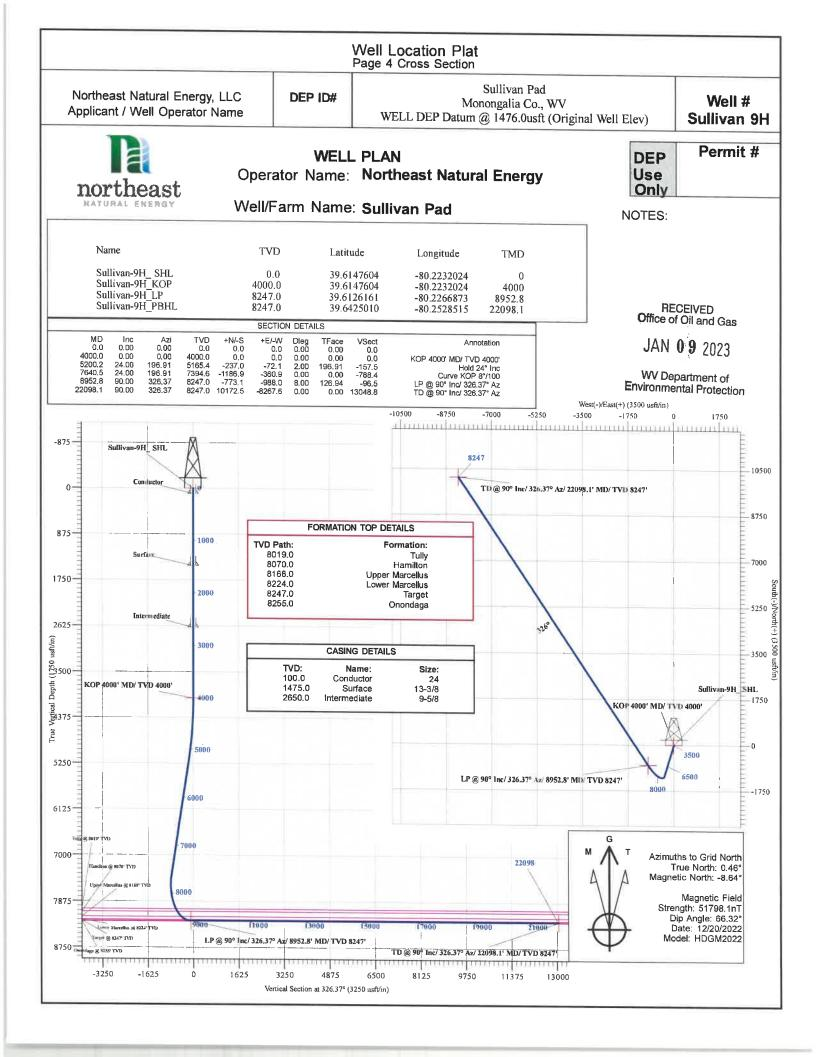
Surface & intermediate on air will utilize high volumetric flow rates of air to ensure the wellbore is clean prior to TOH.

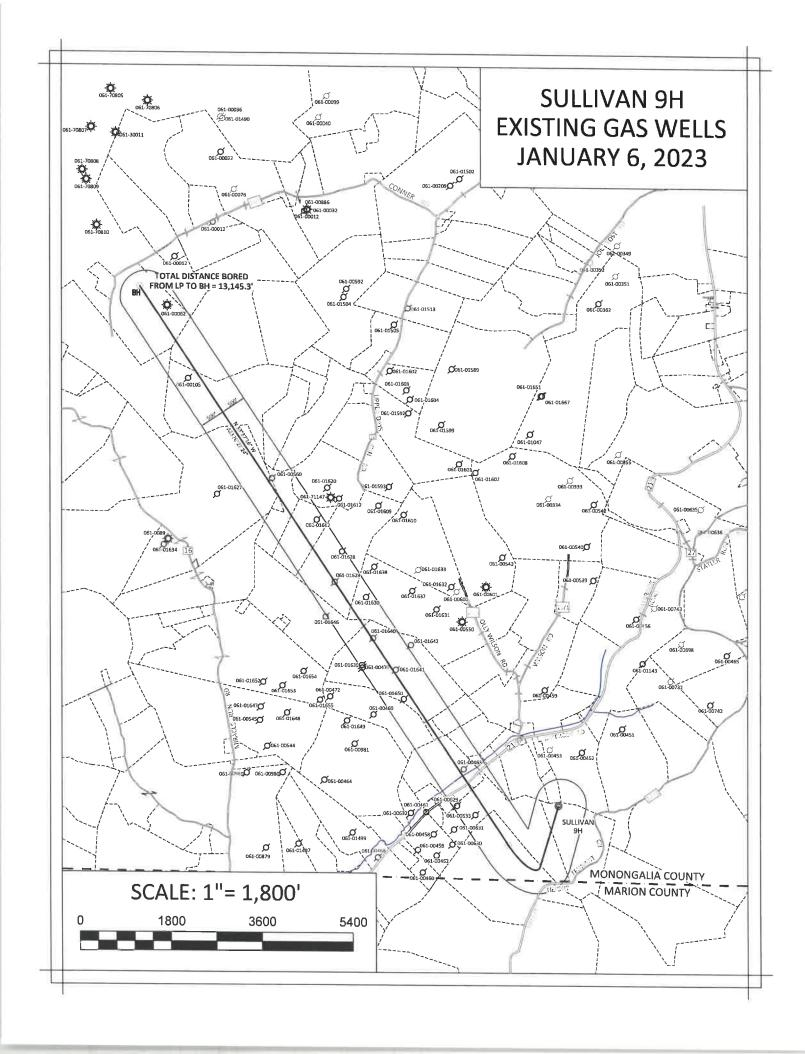
Production section will utilize synthetic oil based drilling mud to properly clean the wellbore. At TD, pump rate and rotation will be maximized and tripping will not begin until shakers flow clean. Production casing will be circulated prior to cementing to ensure a prepared for the for cement.

JAN 09 2023

*Note: Attach additional sheets as needed.

WV Department of Environmental Protection Page 3 of 3







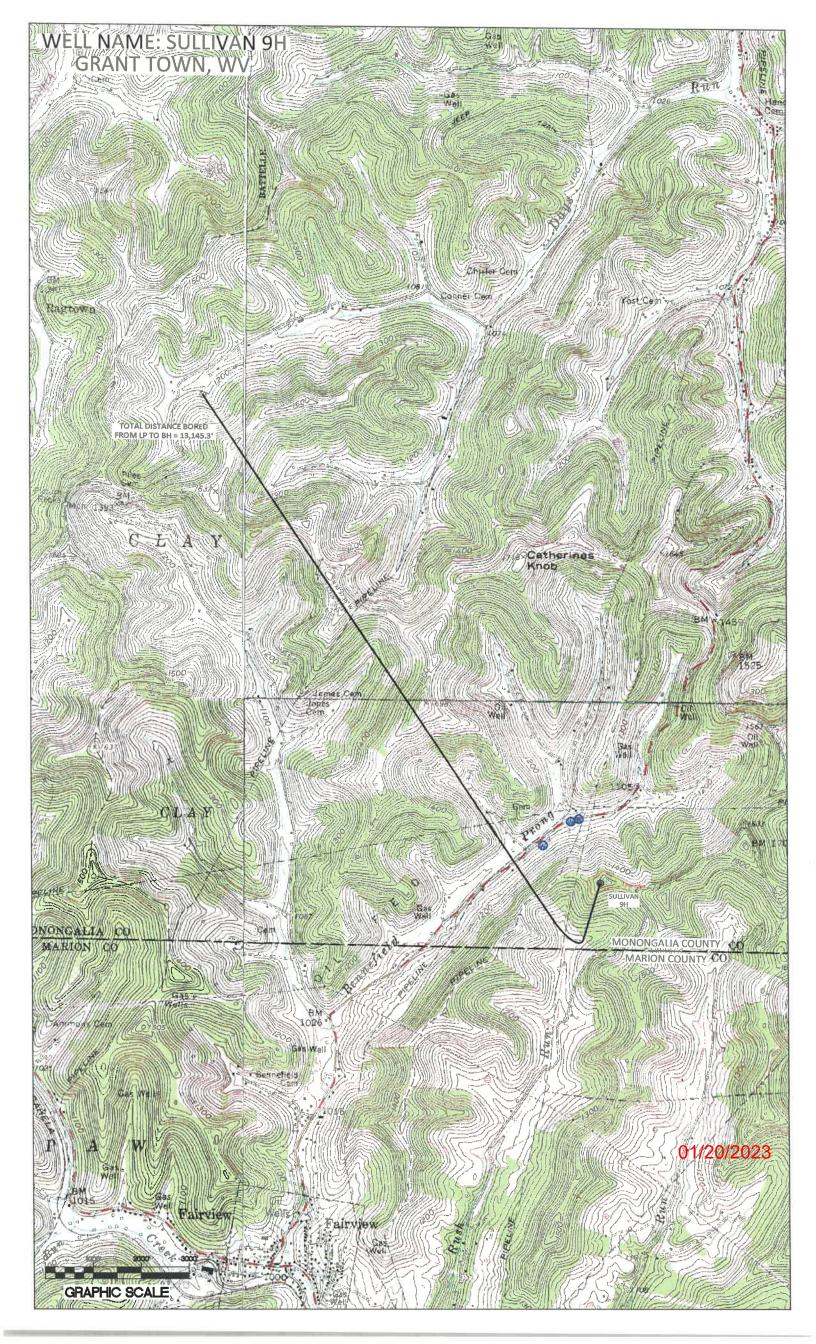
Sullivan 9H AREA OF REVIEW

API Number	Well Name	Well Number	Operator	Latitude (NAD 83)	Longitude (NAD 83)	TMP	DVT	Comments
061-00633	Clifford O. Yost	20	Pennzoil Company	39.614231	-80.229038	4-26-30	2234'	Plugged 8/3/88
061-00629	Bobby Joe Yost	19	Pennzoil Company	39.614701	-80.230331	4-26-30	2031'	Plugged 7/28/88
/ 061-00463	John & Rose Fluharty	ъ	East Resources Inc.	39.616671	-80.22988	4-26-18	1926'	Plugged 6/16/11
~061-01650	Kenneth Albert	NA	Eastern Associated / Peabody Coal Company	39.620416	-80.23411	4-26-12	NA	Plugged 12/5/12
061-01641	Kenneth Albert	4	Eastern Associated / Peabody Coal Company	39.621985	-80.234673	4-26-12	NA	Plugged 4/30/12
1061-01639	Kenneth Albert	NA	Eastern Associated / Peabody Coal Company	39.622231	-80.23707	4-26-12	NA	Plugged 4/25/12
< 061-00470	Kenneth Albert	5	East Resources Inc.	39.622091	-80.237035	4-26-12	NA	Plugged 9/8/05
061-01640	Kenneth Albert	NA	Eastern Associated / Peabody Coal Company	39.62368	-80.236277	4-26-12	NA	Plugged 5/16/12
061-01630	Michael Latocha	4	Eastern Associated / Peabody Coal Company	39.625701	-80.236351	4-19-49	NA	Plugged 6/24/11
061-01629	Edith Darrah	7	Eastern Associated / Peabody Coal Company	39.626475	-80.238542	4-19-24	NA	Plugged 9/14/11
061-01628	Edith Darrah	8	Eastern Associated / Peabody Coal Company	39.628074	-80.238085	4-19-24	3523'	Plugged 12/28/11
061-01612	Edith Darrah	NA	Eastern Associated / Peabody Coal Company	39.629732	-80.240099	4-19-25	NA	NA
 061-00560 	J Eddy	80	Pennzoil Company	NA	NA	4-19-26	NA	NA
× 061-00105	Dolly Wilson	1	Eastern Associated / Peabody Coal Company	39.637574	-80.249421	4-19-7	3661'	Plugged 4/16/09
» 061-00062	Edith Darrah	NA	Eastern Associated / Peabody Coal Company	39.629732	-80.240099	4-19-1.1	NA	NA

RECEIVED Office of Oil and Gas

JAN 0 9 2023

WV Department of Environmental Protection:

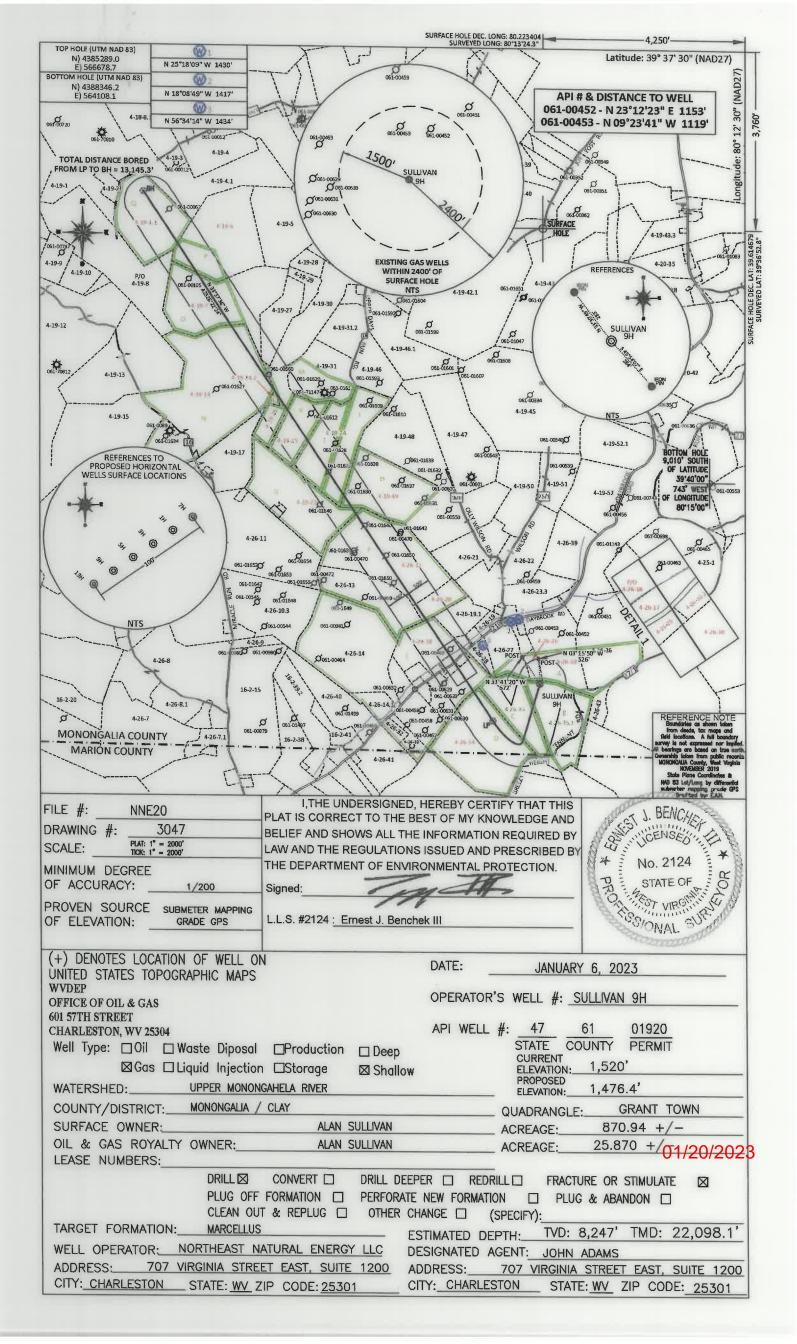


		SURFACE HOLE DEC. LONG: 80,223404 SURVEYED LONG: 80°13'24.3"	4,250'
TOP HOLE (UTM NAD 83) N) 4385289,0 E SECCTOR 7 N 25°18'09" W 1430'	X	$\langle \chi \rangle$	Latitude: 39° 37' 30" (NAD27)
BOTTOM HOLE (UTM NAD 83)	061-00459		027)
N) 4388346.2 E) 564108.1 N 18°08'49" W 1417'			# & DISTANCE TO WELL
4-18-8. N 56°34'14" W 1434'			452 - N 23°12'23" E 1153' 5
061'00720 4-18-8. N 56°34'14" W 1434'	061 00452	061-00452	
419-4	061.00463	1 Miles	001-00049
TOTAL DISTANCE BORED 4-19-3 FROM LP TO BH = 13,145.3' 061-00012	1500' SU	LLIVAN 39	0 051-00249
4-19-1 4-19-2 4-19-4.1	Ø 061-00633	9H	
A 000000000000000000000000000000000000	Ø ⁰⁶¹⁻⁰⁰⁶³¹		
4-19-1.1 4-19-6	4-19-5	SURFACE	00362
		HOLE	4-19-43.3
/061-00747 2	4-19-28 EXISTING G		4-20-35
4-19-9 4-19-10 P/O	WITHIN 2	2400' OF	REFERENCES
4-19-8 061-00105		rs 4-19-42.1 061-01651	
4-19-7	4-19-27 4-19-30 B 061-01592	01604	
4-19-12		061-01599 / Ø	SULLIVAN 9H
	419-46.	061-01047	© ^{9H}
* * / / /	119-31	061-01603	
061-70812 4-19-13 4-19-14.2	061-01520 061-01520 061-01593	061-01607	IBRN 0-42
4-19-14 \$7061-01627	061-71147 061-0161	061-00334	•
4-19-15 N	061-0150 1-01612	4-19-45	NTS 1
125	4-19-24 4-19-46	4-19-47	061-00636
4-19-17	4-19-25 061-01628	061-005400	4-19-52.1 BOTTOM HOLE
REFERENCES TO PROPOSED HORIZONTAL	061 0162 01638 O	061-01633	9,010' SOUTH
WELLS SURFACE LOCATIONS	06-01633		743° WEST 061-00553
	G 4-19-23 061-01630 4-19-49	05 531 3/1 25/1	4-19-52 COSL-00743 OF LONGITUDE
/ *** * @ \	061-01645	061-00550	061.00456
· * • • 4-2	5-11	·01642 4-26-3	OGTODGER THE
	061-01654 061-01655 F 061-01655	12621	061-00465
1 in 0 100 (2 001-005)	050,01659 061,00472		<u>251-00463</u> 4-25-1
(G) / 061-016	47	4-26-23.3	P/0 4-26-18
	5 061-01648 4-26-10.3	4-26-20	4-26-17 \$28-302
NTS	4-20-10.5 (1061-00544 061-00981)	4-26-19.1 AV R OK RD	061700451
FT L H	MA MA	4-26-18	
4-26-8 061-0000 0	51-003800 4-26-14 E	061-061 POST POST POST POST 26-36	15'50' W-36 526'
1		N 33'41'20' WI	
16-2-	15 (15) 4-26-40 (061-00532 O	061-00629 061-00633 061-00633 0 061-00633 0 0 0 0 0 0 0 0 0 0 0 0 0 0 0 0 0	
16-2-20 4-26-8.1	4-26-14		REFERENCE NOTE
Ø 426-7		456D 061-00630 61-00458 0 1-00630 61-00458 0 1-00630 61-0060 61-0000 61-0000 61-0000 61-0000 61-0000 61-0000 61-00000 61-00000 61-000000	Boundaries as shown taken
MONONGALIA COUNTY 4267.1	16-2-38	100 UNION 20 4-06-35.1	survey is not expressed nor implied.
	4-26-41	HEIGHT	Hard Geodia, dox Harga and Held Gootfora. A full boundary survey is not expressed on review. His bearding are board on trave north. Oversentia taken fram public records MONOWELL County, West Virginia NOVEMEER 2019
			State Plane Coordinates & NVD 83 Lat/Long by differential submetter napping grade GPS Throfted by EAM
<u>`</u>		, HEREBY CERTIFY THAT THIS	Superar rapping grade urs
FILE #: NNE20		BEST OF MY KNOWLEDGE AND	No. 2124
DRAWING #:		E INFORMATION REQUIRED BY	CENSE A
SCALE: PLAT: 1" = 2000" TICK: 1" = 2000"	LAW AND THE REGULATION	IS ISSUED AND PRESCRIBED B	A REAL PROPERTY
MINIMUM DEGREE	THE DEPARTMENT OF ENVI	RONMENTAL PROTECTION.	
OF ACCURACY: 1/200	Signed:	a the	B STATE OF G
PROVEN SOURCE SUBMETER MAPPING		7	On TST VIRGINITY
OF ELEVATION: GRADE GPS	L.L.S. #2124 : Ernest J. Benc	hek III	SSIONAL SUF
			Contraction of the
(+) DENOTES LOCATION OF WELL C)N		d
UNITED STATES TOPOGRAPHIC MAPS		DATE: JANUAR	Y 6, 2023
WVDEP		OPERATOR'S WELL #: _	
OFFICE OF OIL & GAS			
601 57TH STREET CHARLESTON, WV 25304		API WELL #: 47	61 01920
Well Type: 0il Waste Diposa	Production Poor		OUNTY PERMIT
		CURRENT ELEVATION:_	1 520'
⊠Gas □Liquid Injectio	5	BRARAED	
WATERSHED: UPPER MONO		ELEVATION:	1,476.4'
COUNTY/DISTRICT: MONONGALIA		QUADRANGLI	GRANT TOWN
SURFACE OWNER:	ALAN SULLIVAN	ACREAGE:	870.94 +/-
			24
OIL & GAS ROYALTY OWNER:		ACREAGE:	25.870 +/01/20/2028
	ALAN SULLIVAN	ACREAGE:	<u>25.870</u> +/01/20/2023
OIL & GAS ROYALTY OWNER: LEASE NUMBERS: DRILL 🖾	ALAN SULLIVAN		
OIL & GAS ROYALTY OWNER: LEASE NUMBERS: DRILL⊠ PLUG OFI	ALAN SULLIVAN	Per Redrill [Fract	
OIL & GAS ROYALTY OWNER: LEASE NUMBERS: DRILL PLUG OFI CLEAN O	ALAN SULLIVAN CONVERT DRILL DEE FORMATION PERFORATI JT & REPLUG OTHER C	PER REDRILL FRACT	TURE OR STIMULATE ⊠ G & ABANDON □
OIL & GAS ROYALTY OWNER: LEASE NUMBERS: DRILL⊠ PLUG OFI	ALAN SULLIVAN	PER REDRILL FRACT	TURE OR STIMULATE
OIL & GAS ROYALTY OWNER: LEASE NUMBERS: DRILL PLUG OFI CLEAN O	ALAN SULLIVAN	PER REDRILL FRACT	TURE OR STIMULATE ⊠ G & ABANDON □ 8,247' TMD: 22,098.1'
OIL & GAS ROYALTY OWNER: LEASE NUMBERS: DRILL⊠ PLUG OFI CLEAN OU TARGET FORMATION:MARCELLU	ALAN SULLIVAN CONVERT DRILL DEE F FORMATION PERFORATI JT & REPLUG OTHER C S NATURAL ENERGY LLC	PER REDRILL FRACT E NEW FORMATION PLU CHANGE (SPECIFY): ESTIMATED DEPTH: TVD: DESIGNATED AGENT: JOHN	TURE OR STIMULATE ⊠ G & ABANDON □ 8,247' TMD: 22,098.1'

4-19-14PENNY S QUICKLE4-19-23BOYD & MARY STARKEY ESTATE4-26-35RANDY LEE & TRINA TENNANT4-26-34SHIRLEY J NEELY, DEANNA M FRAZIER, DONNA J WALDEN & DARRIN NEELY4-26-18ROSE MARIE FLUHARTY4-26-30THOMAS R & LISA A LUZADER4-26-38ADAM CLAY DARRAH4-26-30.2WAYNE WHIPKEY4-26-17ROSE MARIE FLUHARTY4-26-29WAYNE WHIPKEY4-19-14.2PENNY S QUICKLE
4-26-35RANDY LEE & TRINA TENNANT4-26-34SHIRLEY J NEELY, DEANNA M FRAZIER, DONNA J WALDEN & DARRIN NEELY4-26-18ROSE MARIE FLUHARTY4-26-30THOMAS R & LISA A LUZADER4-26-38ADAM CLAY DARRAH4-26-30.2WAYNE WHIPKEY4-26-17ROSE MARIE FLUHARTY4-26-29WAYNE WHIPKEY
4-26-35RANDY LEE & TRINA TENNANT4-26-34SHIRLEY J NEELY, DEANNA M FRAZIER, DONNA J WALDEN & DARRIN NEELY4-26-18ROSE MARIE FLUHARTY4-26-30THOMAS R & LISA A LUZADER4-26-38ADAM CLAY DARRAH4-26-30.2WAYNE WHIPKEY4-26-17ROSE MARIE FLUHARTY4-26-29WAYNE WHIPKEY
4-26-34SHIRLEY J NEELY, DEANNA M FRAZIER, DONNA J WALDEN & DARRIN NEELY4-26-18ROSE MARIE FLUHARTY4-26-30THOMAS R & LISA A LUZADER4-26-38ADAM CLAY DARRAH4-26-30.2WAYNE WHIPKEY4-26-17ROSE MARIE FLUHARTY4-26-29WAYNE WHIPKEY
DONNA J WALDEN & DARRIN NEELY4-26-18ROSE MARIE FLUHARTY4-26-30THOMAS R & LISA A LUZADER4-26-38ADAM CLAY DARRAH4-26-30.2WAYNE WHIPKEY4-26-17ROSE MARIE FLUHARTY4-26-29WAYNE WHIPKEY
4-26-30THOMAS R & LISA A LUZADER4-26-38ADAM CLAY DARRAH4-26-30.2WAYNE WHIPKEY4-26-17ROSE MARIE FLUHARTY4-26-29WAYNE WHIPKEY
4-26-38ADAM CLAY DARRAH4-26-30.2WAYNE WHIPKEY4-26-17ROSE MARIE FLUHARTY4-26-29WAYNE WHIPKEY
4-26-38ADAM CLAY DARRAH4-26-30.2WAYNE WHIPKEY4-26-17ROSE MARIE FLUHARTY4-26-29WAYNE WHIPKEY
4-26-17ROSE MARIE FLUHARTY4-26-29WAYNE WHIPKEY
4-26-29 WAYNE WHIPKEY
FLININT 3 QUICKLE
4-19-26 CHARLES W MOORE; JASON T & KIRSTON KARSON (LIF
4-19-24 EDITH L DARRAH
4-19-25 SHIRLEY L MOORE ESTATE
4-19-49 ROCKY & CATHY J BARR
4-26-12 KENNETH W & RUTH E ALBERT
4-26-35.1 ALAN SULLIVAN
4-26-26 NNE MIDSTREAM LLC
4-26-20 KENNETH W & RUTH E ALBERT
4-19-6 JIMMY R & PAMELA K TENNANT; RAY & ROXANA CAHILL
4-19-7 STEPHEN R WILSON, ET AL
4-19-1.1 KEMBLE D TATE

	LEASE INDEX		
Α	WV-061-000160-001-ACT	1	WV-061-003931-001
В	WV-061-005448-002	J	WV-061-003931-011
С	WV-061-000160-001-ACT	К	WV-061-003931-002
D	WV-061-000165-001 - LA	L	WV-061-000160-001-ACT
Ε	WV-061-000160-001-ACT	Μ	WV-061-003931-011
F	WV-061-005998-001	Ν	WV-061-000160-001-ACT
G	WV-061-004797-039	0	WV-061-004792-004
Н	WV-061-000160-001-ACT	Ρ	WV-061-005788-001
		Q	WV-061-005876-002

FILE #:NEE20	DATE: JANUARY 6, 2023
DRAWING #:3047	OPERATOR'S WELL #: <u>SULLIVAN 9H</u>
SCALE: N/A	API WELL #: <u>47</u> <u>61</u> <u>01920</u> STATE COUNTY PERMIT



WW-6A1 (5/13)

INFORMATION SUPPLIED UNDER WEST VIRGINIA CODE Chapter 22, Article 6A, Section 5(a)(5) IN LIEU OF FILING LEASE(S) AND OTHER CONTINUING CONTRACT(S)

Under the oath required to make the verification on page 1 of this Notice and Application, I depose and say that I am the person who signed the Notice and Application for the Applicant, and that -

- (1) the tract of land is the same tract described in this Application, partly or wholly depicted in the accompanying plat, and described in the Construction and Reclamation Plan;
- (2) the parties and recordation data (if recorded) for lease(s) or other continuing contract(s) by which the Applicant claims the right to extract, produce or market the oil or gas are as follows:

Lease Name or				
Number	Grantor, Lessor, etc.	Grantee, Lessee, etc.	Royalty	Book/Page
				Dectar age

See Attached

Acknowledgement of Possible Permitting/Approval In Addition to the Office of Oil and Gas

The permit applicant for the proposed well work addressed in this application hereby acknowledges the possibility of the need for permits and/or approvals from local, state, or federal entities in addition to the DEP, Office of Oil and Gas, including but not limited to the following:

WV Division of Water and Waste Management ٠

RECEIVED Office of Oil and Gas

- WV Division of Natural Resources WV Division of Highways •
- U.S. Army Corps of Engineers
- U.S. Fish and Wildlife Service •
- . County Floodplain Coordinator

The applicant further acknowledges that any Office of Oil and Gas permit in no way overrides, replaces, or nullifies the need for other permits/approvals that may be necessary and further affirms that all needed permits/approvals should be acquired from the appropriate authority before the affected activity is initiated.

Well Operator:	Northeast Natu	ural Energy	
By:	Hollie Medley	Holl mean	-
Its:	Regulatory Mar	nager	2

Page 1 of 4

01/20/2023

JAN 09 2023

WV Department of Environmental Protection

				Operate	ors Well No.	Sullivan
Tract	Lease Number	Grantor, Lessor, etc.	Grantee, Lessee, etc.	Royalty	Book	Page
A		EQT Production Company	Northeast Natural Energy, LLC	12.5% Royalty or More	1775	44
8	WV-061-005448-002	Alan Sullivan	Northeast Natural Energy, LLC	12.5% Royalty or More	1772	44
c	WV-061-000160-001-ACT	EQT Production Company	Northeast Natural Energy, LLC	12.5% Royalty or More	1772	
D	WV-061-000165-001 - LA	EQT Production Company	Northeast Natural Energy, LLC	12.5% Royalty or More		44
E	WV-061-000160-001-ACT	EQT Production Company	Northeast Natural Energy, LLC	12.5% Royalty or More	1786	405
F	WV-061-005998-001	Ridgetop Appalachia, LLC	Northeast Natural Energy, LLC	12.5% Royalty or More	17/5	44
G	WV-061-004797-039	Clarence Dean Sharp	Northeast Natural Energy, LLC	12.5% Royalty or More	1630	
	WV-061-003976-021	Charlotte A. Britto	Northeast Natural Energy, LLC	12.5% Royalty or More	1630	26
	WV-061-005770-001	NNE (Equinor USA Onshore Properties, Inc. Interest)	Northeast Natural Energy, LLC	12.5% Royalty or More		50 79
	WV-061-004797-015	David Marshall Williams	Northeast Natural Energy, LLC	12.5% Royalty or More	1738	
	WV-061-004797-037	Darrell Conaway a/k/a Henry D. Conaway	Northeast Natural Energy, LLC	12.5% Royalty or More		27
	WV-061-004797-073	Christopher Louis Darnell	Northeast Natural Energy, LLC	12.5% Royalty or More	1619	83
	WV-061-004797-060	Charles Michael Morrison	Northeast Natural Energy, LLC	12.5% Royalty or More	1653	14
	WV-061-004797-059	Candace Ann Morrison Bunner	Northeast Natural Energy, LLC		1650	21
	WV-061-004797-063	Charles Arthur Morrison	Northeast Natural Energy, LLC	12.5% Royalty or Mora 12.5% Royalty or Mora	1650	20
	WV-061-004793-063	David Mitchell Morrison	Northeast Natural Energy, LLC		1650	21
	WV-061-003976-010	Danny J. Yost	Northeast Natural Energy, LLC	12.5% Royalty or More 12.5% Royalty or More	1650	21
	WV-061-003976-008	Phillip D. Yost	Northeast Natural Energy, LLC	12.5% Royalty or More	1557; 1728	476;
	WV-061-003976-014	Randy D. Yost	Northeast Natural Energy, LLC		1557; 1729	478;
_	WV-061-003915-005	Gerald Wayne Stiles	Northeast Natural Energy, LLC	12.5% Royalty or More	1564; 1727	402;
	WV-061-003976-007	David Yost	Northeast Natural Energy, LLC	12.5% Royalty or More	1568; 1727	374; 2
	WV-061-003976-018	Dennis L. Yost and Rhonda A. Yost	Northeast Natural Energy, LLC	12.5% Royalty or More	1575; 1727	849;
	WV-061-003976-009	Diana L. Fulps	Northeast Natural Energy, LLC	12.5% Royalty or More	1577: 1727	24; 3
	WV-061-003976-015	Melinda P. Heidekat	Northeast Natural Energy, LLC	12.5% Royalty or More	1557; 1728	474;
	WV-061-003976-006	Jill Tennant, f/k/a Jill Smith		12.5% Royalty or More	1568; 1727	323;
	WV-061-003976-017	Nancy A. Maggard	Northeast Natural Energy, LLC	12.5% Royalty or More	1564; 1727	405;
	WV-067-003976-011	Jody Lynn Maley	Northeast Natural Energy, LLC	12.5% Royalty or More	1567; 1729	761; -
	WV-061-003976-005	Michael G. Phillips	Northeast Natural Energy, LLC	12.5% Royalty or More	1560; 1728	262;
	WV-061-003976-004	LaNelle C. Stiles	Northeast Natural Energy, LLC	12.5% Royalty or More	1567; 1727	810;
	WV-061-003976-016	Barry D. Yost	Northeast Natural Energy, LLC	12.5% Royalty or More	1567; 1727	805;
	WV-061-003976-013	Connie S. (Yost) Copeland	Northeast Natural Energy, LLC	12.5% Royalty or More	1570; 1729	107; -
	WV-061-003976-012	Dale Lynn Moore	Northeast Natural Energy, LLC	12.5% Royalty or More	1567	76
	WV-061-003976-012	Danny Keith Moore	Northeast Natural Energy, LLC	12.5% Royalty or More	1560; 1728	26D;
	WV-061-003976-012	David Wayne Moore	Northeast Natural Energy, LLC	12.5% Royalty or More	1560; 1728	260;
	WV-061-003976-012	Diane Lynn Long	Northeast Natural Energy, LLC	12.5% Royalty or More	1560; 1728	260;
	WV-061-003976-012	Donniy Lee Moore, a/k/a Donny Lee Moore	Northeast Natural Energy, LLC	12.5% Royalty or More	1560; 1728	260;
	WV-061-003976-002	Gary L. Moore	Northeast Natural Energy, LLC	12.5% Royalty or More	1560; 1728	260;
	WV-061-003976-002	Kenneth R. Moore	Northeast Natural Energy, LLC	12.5% Royalty or More	1567; 1727	71; 3
	WV-061-003976-002	Linda K. Statler	Northeast Natural Energy, LLC	12.5% Royalty or More	1567; 1727	71;3
	WV-061-003976-002	Susan L. Heiskell	Northeast Natural Energy, LLC	12.5% Royalty or More	1567; 1727	71;3
	WV-061-003976-019	Freddie D. Moore	Northeast Natural Energy, LLC	12.5% Royalty or More	1567; 1727	71; 3
н		EQT Production Company	Northeast Natural Energy, LLC	12.5% Royalty or More	1568; 1729	325;
1	WV-061-003931-001	Margaret A. Berdine	Northeast Natural Energy, LLC	12.5% Royalty or More	1775	44
	WV-061-002923-001	Ryan C. Radtka	Northeast Natural Energy, LLC	12.5% Royalty or More	1564	52
	WV-061-003931-002	Gary L. Moore	Northeast Natural Energy, LLC	12.5% Royalty or More	1402	61
	WV-061-003931-002	Linda K. Statler	Northeast Natural Energy, LLC	12.5% Royalty or More	1564	51
	WV-061-003931-002	Kenneth R. Moore	Northeast Natural Energy, LLC	12.5% Royalty or More	1564	51
_	WV-061-003931-002	Susan L. Heiskeli	Northeast Natural Energy, LLC	12.5% Royalty or More	1564	51
	WV-061-003931-008	LaNelle C. Stiles	Northeast Natural Energy, LLC	12.5% Royalty or More	1564	51
	WV-061-003931-007	Jody Lynn Maley	Northeast Natural Energy, LLC	12.5% Royalty or More	1564	53
	WV-061-003931-014	Jill Renee Maley	Northeast Natural Energy, LLC	12.5% Royalty or More	1565	41
	WV-061-003931-019	Kelli D. Wilson	Northeast Natural Ener. y, LLC	12.5% Royalty or More	1557	75
	WV-061-003931-019	Lorri E. Kuhn	Northeast Natural Energy, LLC	12.5% Royalty or More	1564	52
	WV-061-003931-019	Gary D. Yost	Northeast Natural Energy, LLC	12.5% Royalty or More	1564	52
	WV-061-003931-016	Brett L. Yost	Northeast Natural Energy, LLC	12.5% Royally or More	1564	52
			Northeast Netural Energy, LLC	12.5% Royalty or More	1564	52

RECEIVED Office of Oil and Gas

JAN 09 2023

WV Department of Environmental Protection

Tract	Lease Number WV-061-003931-016	Grantor, Lessor, etc. Kami D. Elliott	Grantee, Lessee, etc.	Royalty	Book	Page
	WV-061-003931-016		Northeast Natural Energy, LLC	12.5% Royalty or More	1564	521
	WV-061-003931-003	Dennis L. Yost David D. Yost	Northeast Natural Energy, LLC	12.5% Royalty or More	1564	529
	WV-061-003931-005		Northeast Natural Energy, LLC	12.5% Royalty or More	1568	112
	WV-061-003931-006	Michael G. Phillips	Northeast Natural Energy, LLC	12.5% Royalty or More	1568	283
		Melinda P. Heidekat	Northeast Natural Energy, LLC	12.5% Royalty or More	1557	754
	WV-061-003931-011	Connie Sharon Copeland	Northeast Natural Energy, LLC	12.5% Royalty or More	1562	416
	WV-061-003931-010	Randy D. Yost	Northeast Natural Energy, LLC	12.5% Royalty or More	1562	397
	WV-061-003931-018	Phillip D. Yast	Northeast Natural Energy, LLC	12.5% Royalty or More	1560	255
	WV-061-003931-020	Nancy A. Maggard	Northeast Natural Energy, LLC	12.5% Royalty or More	1567	820
	WV-061-003931-004	Gerald Wayne Stiles	Northeast Natural Energy, LLC	12.5% Royalty or More	1564	513
	WV-061-003931-015	Diana L. Fulps	Northeast Natural Energy, LUC	12.5% Royalty or More	1557	758
	WV-061-003931-012	Linda M. Sutphin	Northeast Natural Energy, LLC	12.5% Royalty or More	1560	264
	WV-061-003915-008	Judith J. Radcliff	Northeast Natural Energy, LLC	12.5% Royalty or More	1559	125
	WV-061-003915-005	James Swiger	Northeast Natural Energy, LLC	12.5% Royalty or More	1560	258
	WV-061-003933-001	Gary S. Williams	Northeast Natural Energy, LLC	12.5% Royalty or More	1567	
с <u>і</u>	WV-061-003931-011	Connie Sharon Copeland	Northeast Natural Energy, LLC	12.5% Royalty or More		818
	WV-061-003931-009	Danny J. Yost	Northeast Natural Energy, LLC	12.5% Royalty or More	1562	416
	WV-061-003931-015	Diana L. Fulps	Northeast Natural Energy, LLC		1567	425
	WV-061-003931-010	Randy D. Yost		12.5% Royalty or More	1557	758
	WV-061-003931-020	Nancy A. Maggard	Northeast Natural Energy, LLC	12.5% Royalty or More	1562	397
	WV-061-003931-004	Gerald Wayne Stiles	Northeast Natural Energy, LLC	12.5% Royalty or More	1567	820
	WV-061-003931-008	LaNelle Stiles	Northeast Natural Energy, LLC	12.5% Royalty or More	1564	513
	WV-061-003931-007	Jody Lynn Maley	Northeast Natural Energy, LLC	12.5% Royalty or More	1564	531
	WV-061-003931-014	Jill Renee Maley	Northeast Natural Energy, LLC	12.5% Royalty or More	1565	417
	WV-061-003931-006	Michael G. Phillips	Northeast Natural Energy, LLC	12.5% Royalty or More	1557	756
	WV-061-003931-013	Melinda P. Heldekat	Northeast Natural Energy, LLC	12.5% Royalty or More	1568	283
	WV-061-003931-005	Dennis L. Yost	Northeast Natural Energy, LLC	12.5% Royalty or More	1557	754
	WV-061-003931-003	David D. Yost	Northeast Natural Energy, LLC	12.5% Royalty or More	1564	529
	WV-061-002923-001	Ryan C. Radtka	Northeast Natural Energy, LLC	12.5% Royalty or More	1568	112
К	WV-061-003931-002	Gary L. Moore	Northeast Natural Energy, LLC	12.5% Royalty or More	1402	615
	WV-061-003931-001	Margaret Ann Berdine	Northeast Natural Energy, LLC	12.5% Royalty or More	1564	516
	WV-061-003931-002	Linda K. Statler	Northeast Natural Energy, LLC	12.5% Royalty or More	1564	523
	WV-061-003931-002	Kenneth R. Moore	Northeast Natural Energy, LLC	12.5% Royalty or More	1564	516
	WV-061-003931-002		Northeast Natural Energy, LLC	12.5% Royalty or More	1564	516
		Susan L. Heiskeli	Northeast Natural Energy, LLC	12.5% Royalty or More	1564	516
11	WV-061-002923-001	Ryan C. Radtka	Northeast Natural Energy, LLC	12.5% Royalty or More	1402	615
		EQT Production Company	Northeast Natural Energy, LLC	12.5% Royalty or More	1775	44
M	WV-061-003931-011	Connie Sharon Copeland	Northeast Natural Energy, LLC	12.5% Royalty or More	1562	44
	WV-061-002923-001	Ryan C. Radtka	Northeast Natural Energy, LLC	12.5% Royalty or More	1402	615
/ N		EQT Production Company	Northeast Natural Energy, LLC	12.5% Royalty or More	1775	
<i>y</i> 0	WV-061-004792-004	Gary L. Moore	Northeast Natural Energy, LLC	12.5% Royalty or More		44
	WV-061-004792-004	Donna G. Moore	Northeast Natural Energy, LLC	12.5% Royalty or More	1614	621
	WV-061-004792-004	William Bruce Moore	Northeast Natural Energy, LLC	12.5% Royalty or More	1614	621
	WV-061-004792-004	Samuel Moore	Northeast Natural Energy, LLC		1614	621
	WV-061-004792-004	Jason Moore	Northeast Natural Energy, LLC	12.5% Royalty or More	1614	621
	WV-061-004792-027	Derrick Wayne Tennant		12.5% Royalty or More	1614	621
	WV-061-004792-027	Eric Blaine Tennant	Northeast Natural Energy, LLC	12.5% Royalty or More	1666	121
	WV-061-004792-027	Darrian Marie Tennapt	Northeast Natural Energy, LLC	12.5% Royalty or More	1666	121
	WV-061-004792-026	Albert George Tennant	Northeast Natural Energy, LLC	12.5% Royalty or More	1666	121
	WV-051-005258-001	David S. Beal	Northeast Natural Energy, LLC	12.5% Royalty or More	1657	335
	WV-061-005258-002	Donald G. Beal	Northeast Natural Energy, LLC	12.5% Royalty or More	1628	631
	WV-061-004792-025	Clifford Eugene Bidwell	Northeast Natural Energy, LLC	12.5% Royalty or More	1628	633
	WV-061-004792-029	James Daniel Krotzer	Northeast Natural Energy, LLC	12.5% Royalty or More	1657	333
	WV-061-005175-004	Karl Von Krotzer	Northeast Natural Energy, LLC	12.5% Royalty or More	1666	125
	WV-061-004792-028	Yolanda Krotzer	Northeast Natural Energy, LLC	12.5% Royalty or More	1653	154
	WV-061-005175-002	Linda Kay Sipe	Northeast Natural Energy, LLC	12.5% Royalty or More	1666	123
			Northeast Natural Energy, LLC	12.5% Royalty or More	1645	250
	WV-061-005501-001	Rachel Haught (Rachel Haught, Trustee of the Stephen Ray Haught Revocable Trust dated December 30, 2014 interest)	Northeast Natural Energy, LLC	12.5% Royalty or More	1650	303
	WV-061-005501-001 WV-061-005175-003 WV-061-005175-005	Carol Tidwell Lauren Lynn Luckert	Northeast Natural Energy, U.C. Northeast Natural Energy, U.C.	12.5% Royalty or More 12.5% Royalty or More	1650	393 252

RECEIVED Office of Oil and Gas

JAN 0 9 2023

WV Department of Environmental Protection

	Lease Number WV-061-005788-001	Grantor, Lessor, etc.	Grantee, Lessee, etc.	Royalty	Book	Page
		Sandy L. Moore	Northeast Natural Energy, LLC	12.5% Royalty or More	1748	762
_	WV-061-001843-009	LeeAnn Shumiloff	Northeast Natural Energy, LLC	12.5% Royalty or More	1688	553
	WV-061-001843-009	Christopher B. Wilson	Northeast Natural Energy, LLC	12.5% Royalty or More	1688	553
-	WV-061-001843-009	Susan Brinegar	Northeast Natural Energy, LLC	12.5% Royalty or More	1688	553
	WV-061-001843-009	Justin Wilson	Northeast Natural Energy, LLC	12.5% Royalty or More	1688	553
	WV-061-001843-009	Deken Wilson	Northeast Natural Energy, LLC	12.5% Royalty or More	1688	553
	WV-061-004792-010	John C. Janes	Northeast Natural Energy, LLC	12.5% Royalty or More	1626	90
	WV-061-004792-008	Janet D. Crabtree	Northeast Natural Energy, LLC	12.5% Royalty or More	1626	86
	WV-061-004792-012	Loruma B. Brokaw	Northeast Natural Energy, LLC	12.5% Royalty or More	1628	28
	WV-061-004792-009	Thomas D. Jones	Northeast Natural Energy, LLC	12.5% Royalty or More	1626	88
	WV-061-004792-001	Marsha Catherine Wilson and Gary L. Wilson, as joint tenants with the right of survivorship	Northeast Natural Energy, LLC	12.5% Royalty or More	1513	317
	WV-061-005137-001	Nancy A. Kallas	Northeast Natural Energy, LLC	12.5% Royalty or More	1618	765
	WV-061-005122-001	Pamela Lane Tennant	Northeast Natural Energy, LLC	12.5% Royalty or More	1618	78
	WV-061-005122-003	Patricia Jane Tennant	Northeast Natural Energy, LLC	12.5% Royalty or More	1618	78:
	WV-061-005122-002	Kimberly Dawn Huggins Coker	Northeast Natural Energy, LLC	12.5% Royalty or More	1618	78
	WV-061-005122-004	James David Tennant	Northeast Natural Energy, LLC	12.5% Royalty or More	1618	75
	WV-061-004792-019	Tonya Smerdell	Northeast Natural Energy, LLC	12.5% Royalty or More	1647	466
	WV-063-004792-017	Terry Shriver	Northeast Natural Energy, LLC	12.5% Royalty or More	1647	46
	WV-061-004792-018	Tina Bragg	Northeast Natural Energy, LLC	12.5% Royalty of More	1647	46.
	WV-061-005122-007	Marcy Annette Taylor	Northeast Natural Energy, LLC	12.5% Royalty or More	1637	744
	WV-061-005122-006	Anthony Scott Taylor	Northeast Natural Energy, LLC	12.5% Royalty or More	1636	257
	WV-061-005277-001	Beth A. Perchuck	Northeast Natural Energy, LLC	12.5% Royalty or More	1637	
	WV-061-004792-011	Reginald K. Tennant	Northeast Natural Energy, LLC	12.5% Royalty or More	1628	603
	WV-063-005188-001	Robert K. Tennant	Northeast Natural Energy, LLC	12.5% Royalty or More	1621	28
	WV-061-004792-002	Susan L. Stuzen	Northeast Natural Energy, LLC	12.5% Royalty or More	1621	
	WV-061-005175-001	Jeffrey Dewayne Williams	Northeast Natural Energy, U.C.	12.5% Royalty or More	1621	37
	WV-061-004792-005	Kenneth D. Williams	Northeast Natural Energy, LLC	12.5% Royalty or More	1615	756
	WV-061-005170-001	Alan K. Tennant	Northeast Natural Energy, LLC	12.5% Royalty or More		585
	WV-061-005170-001	Douglas D. Tennant	Northeast Natural Energy, LLC	12.5% Royalty or More	1621	64
	WV-061-005170-001	Stephen T. Tennant	Northeast Natural Energy, LLC	12.5% Royalty or More	1621	641
	WV-061-005170-001	Eric G. Tennant	Northeast Natural Energy, LLC	12.5% Royalty or More	1621	64
_	WV-061-004792-020	Roxana Cahili	Northeast Natural Energy, LLC	12.5% Royalty or More	1653	
	WV-061-004792-016	Jimmy Randali Tennant	Northeast Natural Energy, LLC	12.5% Royalty or More	1653	18:
	WV-061-004792-015	Pamela Kay Tennant	Northeast Natural Energy, LLC	12.5% Royalty or More		534
	WV-061-004792-014	Silly Ray Tennant	Northeast Natural Energy, LLC	12.5% Royalty or More	1637	72
P	WV-061-005788-001	Sandy L. Moore	Northeast Natural Energy, LLC		1637	71
	WV-061-001843-009	LeeAnn Shumiloff	Northeast Natural Energy, LLC	12.5% Royalty or More	1748	76
	WV-061-001843-009	Christopher B. Wilson	Northeast Natural Energy, LLC	12.5% Royalty or More	1688	55
	WV-061-001843-009	Susan Brinegar	Northeast Natural Energy, LLC Northeast Natural Energy, LLC	12.5% Royalty or More	1688	55
	WV-061-001843-009	Justin Wilson	Northeast Natural Energy, LLC Northeast Natural Energy, LLC	12.5% Royalty or More	1688	55
	WV-061-001843-009	Deken Wilson	Northeast Natural Energy, LLC	12.5% Royalty or More	1688	55
a	WV-061-005876-002	Kemble D. Tate	Northeast Natural Energy, LLC Northeast Natural Energy, LLC	12.5% Royalty or More	1688	55

RECEIVED Office of Oil and Gas

JAN 09 2023

WV Department of Environmental Protection