

west virginia department of environmental protection

Office of Oil and Gas 601 57th Street, S.E. Charleston, WV 25304 (304) 926-0450 fax: (304) 926-0452

Harold D. Ward, Cabinet Secretary www.dep.wv.gov

Monday, November 13, 2023 PERMIT MODIFICATION APPROVAL Horizontal 6A / New Drill

CNX GAS COMPANY LLC 1000 HORIZON VUE DR.

CANONSBURG, PA 15370

Permit Modification Approval for WDTN18AHSM

47-061-01944-00-00

Lateral Extension

CNX GAS COMPANY LLC

The Office of Oil and Gas has reviewed the attached permit modification for the above referenced permit. The attached modification has been approved and well work may begin. Please be reminded that the oil and gas inspector is to be notified twenty-four (24) hours before permitted well work is commenced.

If there are any questions, please feel free to contact me at (304) 926-0450

James A Martin

Chief

Operator's Well Number: WDTN18AHSM

Farm Name: CONSOL MINING COMPANY LLC

U.S. WELL NUMBER: 47-061-01944-00-00

Horizontal 6A New Drill Date Modification Issued: 11/13/2023

Promoting a healthy environment.

API NO. 47-OPERATOR WELL NO. WDTN18AHSM Well Pad Name: WDTN18

STATE OF WEST VIRGINIA DEPARTMENT OF ENVIRONMENTAL PROTECTION, OFFICE OF OIL AND GAS WELL WORK PERMIT APPLICATION

						/		/	
1) Well Operat	or: CNX GAS	COMPAN	Y LLC 4	94458046	MONO	ONGALE	BATTEL	WADEST	OWN
	1		(Operator ID	Count	y	District	Quadrangl	e
2) Operator's V	Well Number: <u>V</u>	/DTN18AH	SM	Wel	l Pad Name:	WDTN	18	material (2017)	
3) Farm Name/	Surface Owner:	CONSOL M	INING CO. L	LC Public	Road Acces	s: CAM	P RUN F	ROAD CR 4	<u> </u>
4) Elevation, co	urrent ground:	1215'	Eleva	ation, propo	osed post-cor	nstruction	: 1199'		
5) Well Type	(a) Gas X		Oil	1	Underground	l Storage			
	Other								
	(b)If Gas Sh	allow >	(Deep)				
	Н	orizontal >	(-	
6) Existing Pad	l: Yes or No Y	ES		200 - 110 - 120 - 1					
	rget Formation(ation is Marcellus				1		()	re ~4600 psi	
8) Proposed To	otal Vertical Dep	oth: 7848'	TVD at TI), dependi	ng on forma	ation dip	/		
9) Formation at	t Total Vertical	Depth: Ma	rcellus Sl	nale (will n	ot penetrate	Ononda	aga)/		
10) Proposed T	otal Measured I	Depth: 29	,847' MD	at TD /					
11) Proposed H	Iorizontal Leg L	ength: 20	,721'	/					
12) Approxima	te Fresh Water	Strata Deptl	ns: 10	03', 111', 1	90', 243', 25	59', 325',	399'/		
13) Method to	Determine Fresh	Water Der	oths: Offs	set Well In	formation				
	te Saltwater De		-	210'		10			<u> </u>
15) Approxima	te Coal Seam D	epths: 448	'-449', 53 [°]	7'-538', 61	2'-613', 614	'-617', 8	73'-878'	, 960'-974'	
16) Approxima	te Depth to Pos	sible Void (coal mine,	karst, othe	r): None A	nticipate	d		
100 TO 10	osed well location			Yes		No >	<	RE	CEIVED
() ICXI	'1 NC T C	27	see min	e man				Office Of	Oil and Ga
(a) If Yes, pro	ovide Mine Info							NOV	-17023
		Depth:						WV Dei	partment of
		Seam:	1 211111111111111111111111111111111111					Environme	ental Protection
		Owner:						occessor in U.S. 7,5	_
		Owner:		ne Knitowski, _{Knit}	itally signed by Gayne towski, Inspector e: 2023.10.25 14:17:43				

Page 1 of 3

API NO. 47-_061 _ 01944

OPERATOR WELL NO. WDTN18AHSM
Well Pad Name: WDTN18

18)

CASING AND TUBING PROGRAM

TYPE	Size (in)	New or Used	<u>Grade</u>	Weight per ft. (lb/ft)	FOOTAGE: For Drilling (ft)	INTERVALS: Left in Well (ft)	CEMENT: Fill-up (Cu. Ft.)/CTS
Conductor	20	New	L/S	<94.0	75	46 -	96 / CTS
Fresh Water	13.375	New	J-55	54.5	1,180	1,151	940 / CTS
Coal	13.375	New	J-55	54.5	1,180	1,151	940 / CTS
Intermediate	9.625	New	J-55	36	2,876	2,847	1,046 / CTS
Production	5.5	New	P-110	23	29,847	29,818 /	2,820 TOC @ 1,550'
Tubing	2.375	New	J-55	4.7	Above assumes RF = 29'	TBD	N/A
Liners	N/A						

Gayne Knitowski, Inspector Digitally signed by Gayne Knitowski, Inspector Date: 2023.10.25 14:18:16-04'00'

ТҮРЕ	Size (in)	Wellbore Diameter (in)	Wall Thickness (in)	Burst Pressure (psi)	Anticipated Max. Internal Pressure (psi)	Cement Type	Cement Yield (cu. ft./k)
Conductor	20	30	.375	N/A	N/A	Type 1	1.18
Fresh Water	13.375	17.5	.380	2,730	<500	Class A	1.19
Coal	13.375	17.5	.380	2,730	<500	Class A	1.19
Intermediate	9.625	12.25	.352	3,520	<2,815	Class A	1.19
Production	5.5	8.75 x 8.5	.415	14,340	~11,000	Class A or H	1.10
Tubing	2.375	N/A	.190	7,700	N/A	N/A	N/A
Liners							

PACKERS

Kind:	N/A		
Sizes:			
Depths Set:			

OPERATOR WELL NO. WDTN18AHSM

Well Pad Name: WDTN18

19) Describe proposed well work, including the drilling and plugging back of any pilot hole:

Utilize conductor rig to set 20" conductor into solid rock and cement back to surface. MIRU drilling rig. Air drill 17-1/2" hole. Run and cement 13-3/8" fresh water casing. Note that the FW/coal casing will be set just above elevation - the casing will NOT be set below ground level (setting depth to isolate sloughing formations and red beds below the Pittsburgh Coal Seam). Air drill 12-1/4" hole. Run and cement 9-5/8" intermediate casing. Air drill 8-3/4" production hole to curve KOP (this section is typically directionally drilled with a slant/tangent profile for anti-collision and for lateral spacing). Displace hole with 12.0-12.8 ppg SOBM. Drill 8-1/2" curve from KOP to landing point. Continue drilling 8-1/2" lateral to TD (geosteer this section to remain in Marcellus target window). Perform clean-up cycle to condition well. Run and cement 5-1/2" production casing. Suspend well and skid to next well or RDMO drilling rig.

20) Describe fracturing/stimulating methods in detail, including anticipated max pressure and max rate:

Test production casing and toe prep well. MIRU stimulation/hydraulic fracturing equipment. Fracture well by pumping required number of stages utilizing plug-and-perf method. Max anticipated treating pressure is ~11,000 psi and max anticipated treating pump rate is ~100 bpm. Number of stages and stage spacing to be finalized after drilling. After last stimulation stage, drill out frac plugs and clean-out well to PBTD. Flow back and clean-up well. Tie well into production. Run tubing when required.

21) Total Area to be disturbed, including roads, stockpile area, pits, etc., (acres): _	

- 22) Area to be disturbed for well pad only, less access road (acres):
- 23) Describe centralizer placement for each casing string:

Fresh water string: centralize shoe joint and every other joint to surface - utilize bow spring centralizers. Intermediate string: centralize shoe joint and every 3rd joint to surface - utilize rigid/bow spring centralizers. Production string: centralize every joint from shoe to TOC - utilize single piece/rigid bow centralizers. Actual centralizer placement may be changed based on hole conditions.

24) Describe all cement additives associated with each cement type:

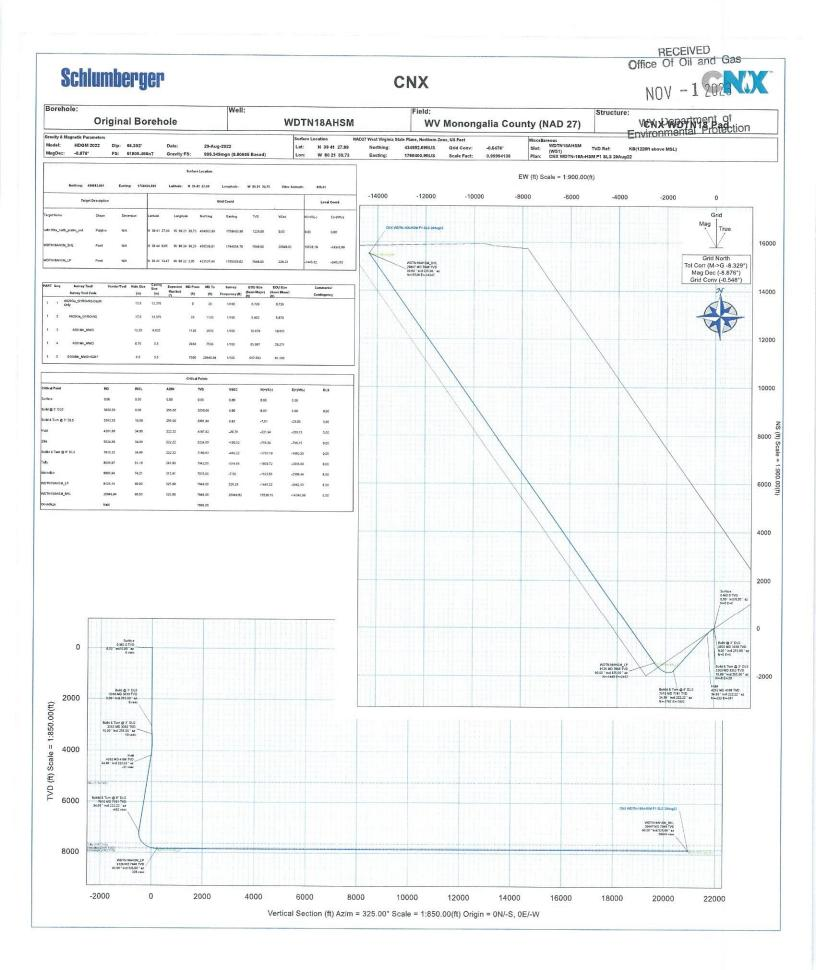
Fresh water/coal string: Class A cement with 1%-3% CaCl2 and 1/4 pps cello-flake/LCM. Intermediate string: Class A cement with 0%-2% CaCl2 and 1/4 pps cello-flake/LCM. Production string: Class A or H cement or Class H:Poz blend with dry blend and/or liquid additives including retarder, suspension agent, gas block, defoamer, fluid loss control, extender, dispersant, anti-settling agent. Actual cement blends may vary slightly depending upon cementing service company utilized.

25) Proposed borehole conditioning procedures:

Air sections are typically vertical holes - will ensure the hole is clean at section TD prior to TOOH to run casing (may require mist and/or soap to clean the hole). For the production hole - once at TD, circulate at max flowrate with max rotation until the shakers clean-up (typically requires multiple bottoms-up). For the production casing - once on bottom with casing, circulate a minimum of one hole volume prior to pumping cement.

*Note: Attach additional sheets as needed.

Page 3 of 3





WDTN18 M1 WV Area of Review

In accordance with WVDEP 35CSR8 Section 5.11, all known shallow oil and gas (SOG) wells have been identified within a 500' radius of the WDTN18 M1 wells that are within West Virginia state boundary. These wells extended their origination in West Virginia cross the state line into Pennsylvania. Any SOG well that falls within the Area of Review (AOR) has been reviewed and is provided in a list that includes API, Operator, Well Name, Well Number, Status, Formation at TD, Total Depth, and Lat/Long (see Figures 3 and 6).

The Marcellus Shale of the Wadestown area is found at an approximate True Vertical Depth (TVD) of 8,000'. In the Wadestown area, there were very few wells that produced from formations deeper than the Bayard Sand (approximately 3,600'). With that being said, there are **no known vertical wells that reach a total depth within 1,500 vertical feet of the Marcellus Shale**. Based on our experience with frac communication and shallow wells, CNX Geology feels that it is highly unlikely for communication to occur with any wells producing in the area above the WDTN18 M1 wells.

The current hypothesis for SOG Communication is that Marcellus frac fluids and pressure intersect and migrate up a nearby fault that acts as a conduit for upward migration and intersection with high permeability reservoirs of the Alexander and Benson. These reservoirs are not developed in the area. Geomechanical data is available that suggests the Tully Limestone to be an adequate upward frac barrier for Marcellus hydraulic fracturing. This data was collected from dipole sonic logs. CNX's nearest sonic data is from the NV20CCV well (Figure 4), approximately 21.4 miles north of the WDTN18 pad. Frac modeling (Figure 5) of the Marcellus in the area does not show significant upward frac growth.

There are no known CNX Marcellus lateral wells that lie within 500' of the proposed WDTN18 M1 wells. If any CNX Marcellus wells existed within 500' of the WDTN18 laterals, we would monitor and utilize the Production Control Room (PCR) to set up alarms via CygNet for any abrupt casing pressure or water rate changes. Those variances are outlined below. If the CNX PCR receives an alarm, the process is to notify the production foreman and production engineer responsible for the pad so that they can analyze if a frac hit is imminent, or if the alarm is of little to no concern. Should a communication event occur that triggers DEP notification requirements per 35CRS8 Section 9.3.a, CNX will follow and implement applicable guidance documents regarding incident reporting and resolution.

- 20% positive or negative rate of change for hourly water log period
- 10% positive or negative rate of change for casing pressure over a period of 30 minutes

There are no 3rd Party Marcellus lateral wells that lie within 500' of the proposed WDTN18 M1 wells in West Virginia.



Figure 1. Zero 3rd Party Marcellus wells lie within a 500′ buffer around the proposed WDTN18 laterals, producing from the Marcellus Shale, shown below.

Well Name/API	Formation	Operator	Orientation	Within Zone of Influence	TVD Dep
N/A					

Figure 2. Zero CNX wells producing from formations within 1,500' above or below the Marcellus Shale and within 500' of proposed WDTN18 laterals.

Well Name/API	Formation	Operator	Orientation	Within Zone of Influence	TVD Dep (ft)
N/A					



WDTN18 M1 Pad Risk Assessment Review

September 13, 2023

Figure 3. 18 wells lie within a 500' buffer around the WDTN18 M1 pad that penetrate the Big Injun Sand or deeper horizons (highlighted green in the table on page 6). The deepest well is 3,740' and produces from the Bayard Sand. No known SOG Communication events have occurred in this area. The pink horizontal wells in the figure below are Pittsburgh Coal seam horizontal laterals.

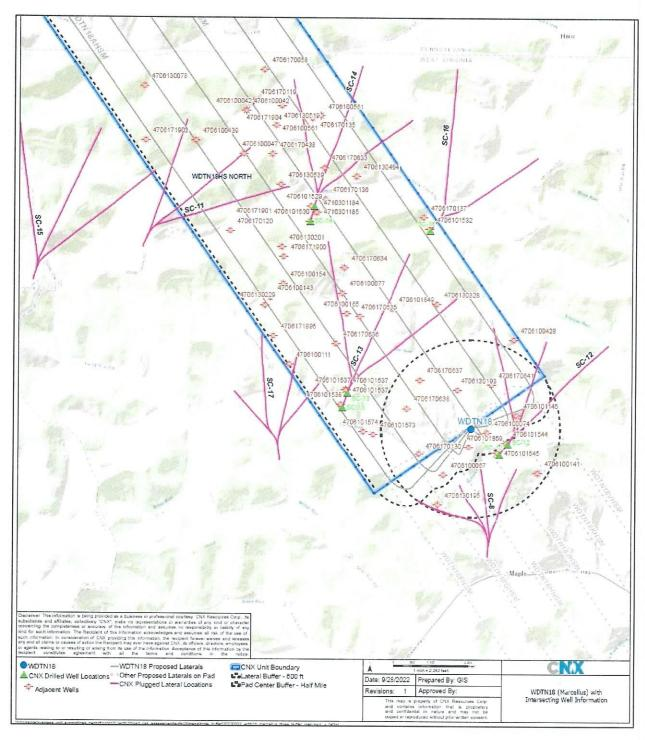
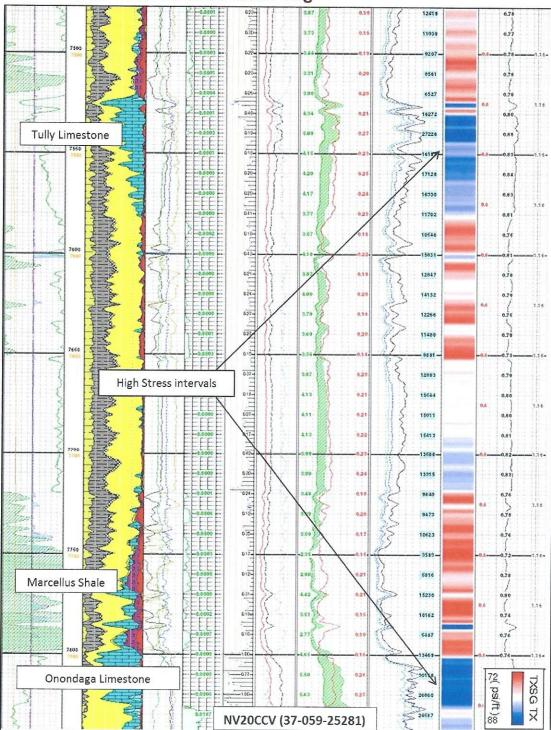




Figure 4. Stratigraphic intervals of high stress should serve as adequate confining layers, or frac barriers, for a Marcellus frac, seen below in the Wadestown Area Stress Profile log.

Wadestown Area Stress Profile Log



4 | Page



Figure 5. Stratigraphic intervals of high stress should serve as adequate frac barriers for a Marcellus frac. The frac modeling example below is from the Oxford area of western Doddridge County, where the Hamilton and Tully are much thinner than Wadestown. Frac modeling predicts frac height of approximately 300'.

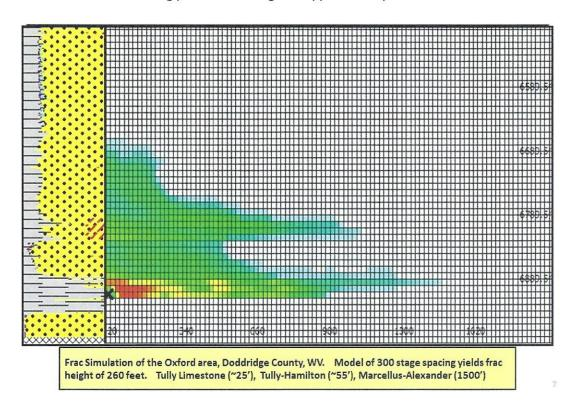
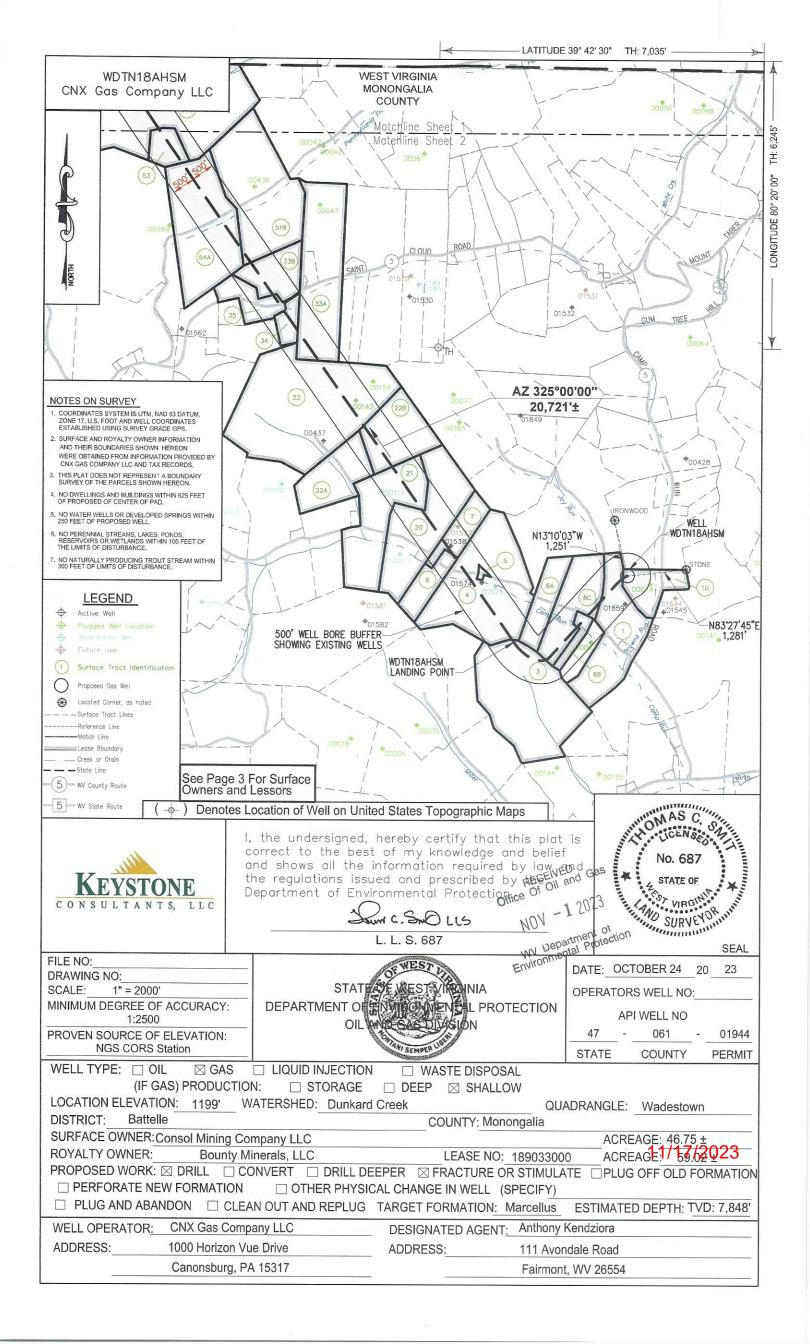
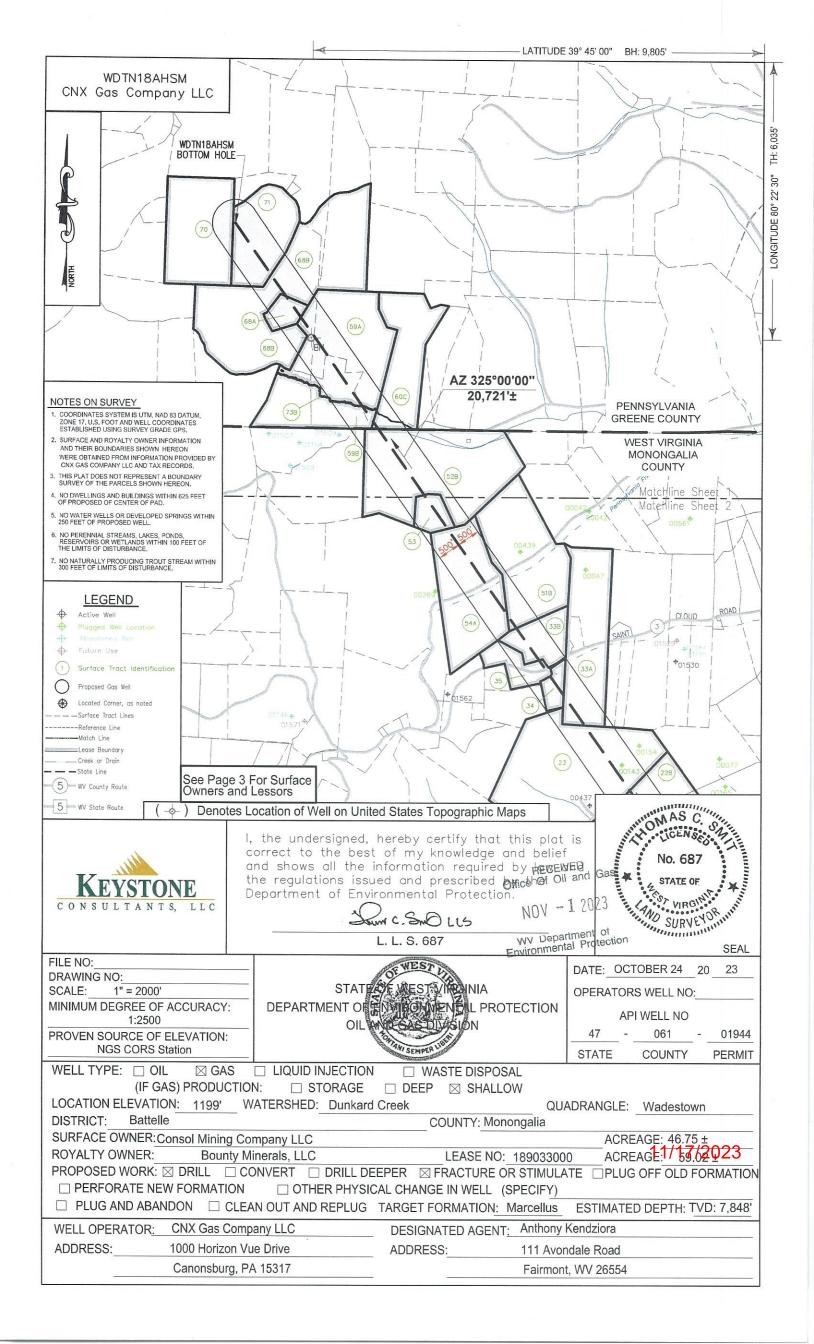




Figure 6. 70 wells lie within the 500' buffer of the entire WDTN18 M1 wells and pad. With the data available, only 18 of them can be verified to penetrate the Big Injun Sand or deeper stratigraphy (green). 14 of them are Pittsburgh Coal seam wells. 38 wells have no Formation or TD information available (status highlighted pink). Completion reports are not available for these on the WVGES website.

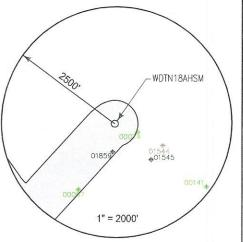
	API Number *	Well Name *				Profile Typ *	Completion Formatio				Longitude - WGS8 -
	47061015320000	TERRA FIRMA COMPANY	SC16A	CNX	OIL & GAS	V	PITTSBURGH COAL	INACTIVE	912	39,707169	-90,382924
	47051001550000	HENNEN, ALEX - HEIRS 1	1	OPER IN MIN.OWNER FLD.NO CODE ASSGN(ORPHAN WELL PROJ)		V	SEWICKLEY COAL	P&A	920	39.700238	-80,371501
	47061015380000	CONSOLIDATION COAL CO.	SC13A	CNX	OIL & GAS	V	PITTSBURGH COAL	INACTIVE	1001	39,692845	-80,371986
		ONSOLIDATION COAL COMPAI	SC12A	CNX	OIL & GAS	V	PITTSBURGH COAL	ACTIVE	1210	39.689061	-90,355512
		ONSOLIDATION COAL COMPAI	SC12	CNX	OIL & GAS	V	UNIDENTIFIED COAL	INACTIVE	1210	39.689912	-80.354837
14	47061015740000	TERRA FIRMA COMPANY	SC 8A	DIVERSIFIED ENERGY	OIL & GAS	V	PITTSBURGH COAL	INACTIVE	1250	39.690665	-80.359574
-	47051015370000	CONSOLIDATION COAL CO.	SC13	CNX	OIL & GAS	Н	PITTSBURGH COAL	INACTIVE	1270	39.69402	-80,371478
14	47051015370100	CONSOLIDATION COAL CO.	SC13	SNX	CBM	н	<null></null>	DRILLED	1270	39.69402	-80.371478
14	47051015370200	CONSOLIDATION COAL CO.	SC13	CNX	CBM	н	<nob< td=""><td>COMPLETED</td><td>1270</td><td>39.69402</td><td>-80.371478</td></nob<>	COMPLETED	1270	39.69402	-80.371478
	47051015290000	MOORE, EDGAR & SETH	SC14	CNX	OIL & GAS	v	PITTSBURGH COAL	INACTIVE	1304	39.708911	-80.375388
	47051015300000	MOORE, EDGAR & SETH	SC14A	CNX	OIL & GAS	v	PITTSBURGH COAL	INACTIVE	1304	39.70788	-80.375445
	47081001430000	E C CLOVIS HEIRS	1			v					
	47051015730000	TERRA FIRMA COMPANY	SC 8	OPER IN MIN.OWNER FLD, NO CODE ASSGN(ORPHAN WELL PROJ)	GAS		PITTSBURGH COAL	F&A	1464	39.701449	-90.379491
				DIVERSIFIED ENERGY	GA.S	٧	UNIDENTIFIED COAL	F&A	1520	39,690478	-80.368527
	47081001540000	CLOVIS, E. C HEIRS 2	2	OPER IN MIN.OWNER FLD, NO CODE ASSGN(ORPHAN WELL PROJ)		ν	PITTSBURGH COAL	P&A	1630	39.702509	-80.378177
	47051701190000	ELI WHITE		GIBSON & GILES	UNKNOWN	U		INACTIVE	2890	39.717309	-80.381557
		M.L. SHRIVER ESTATE 1-2610		(N/A)	GAS	V	BIG INJUN (PRICE&EQ)	PAA	3188	39.687224	-80.361097
	47061000420000	SIX, D.A. 1	1	OPER IN MIN.OWNER FLD, NO CODE ASSGN(ORPHAN WELL PROJ)	UNKNOWN	V	PITTSBURGH COAL	P&A	3195	39.715554	-90,382306
13	47061000420001	SIX, D.A. 1	1	OPER IN MIN.OWNER FLD.NO CODE ASSON(ORPHAN WELL PROJ)	UNKNOWN	V	PITTSBURGH COAL	P&A	3195	39.716554	-80.382306
14	47051305190000	S E KIMBLE		NELSON M RICHARDS	GAS	U	FIFTY-FOOT	INACTIVE	3260	39.715424	-80.379117
	47061000170000	CLOVIS, EVA H, 1		FILLAR ENERGY LLC	UNKNOWN	v		P&A	3362	39.692305	-80.375926
	47051300780000	MRS S R COX		WALKER/CONKLIN/MINTR	WATER	Ú	1ST SALT SAND	INACTIVE	3363	39.71847	-80.393011
	47061000470000	WHITE, JAMES L. 2		(N/A)	UNKNOWN	V	OI ONLI ONIVU	P&A	3371	39.713071	-80.382494
	47051000740000	TENNANT, LEMLEY 5266		(N/A) (N/A)	GAS	v	TUIDTY FOOT		3385		
	47051304840000	J H STILES					THIRTY-FOOT	P&A		39.690707	-90.355592
	47051304840000	C E HENNEN		AM SNIDER	GAS	U	BAYARD	INACTIVE	3448	39.711364	-90,37068
				PITTSBURGH & WV GAS	GAS	V	BAYARD	P&A	3453	39.685078	-80.377426
	47051303740000	LUCINDA SIX		CLOVIS ROY W	GAS	U	BAYARD	INACTIVE	3465	39.708579	-80.359501
	47081011450000	HAINES, E.	2505	A V COMPANY	GAS	V	FIFTH	P&A	3471	39.682173	-90.35359
			1	BIG SAND DRILLING/BIG SANDY GAS	GAS	V	BAYARD	P&A	3501	39.711683	-80.394039
	47061701200000	JAMES L WHITE		(N/A)	UNKNOWN	U		INACTIVE	3520	39,705819	-90.38381
14	47051302290000	E C CLOVIS		PITTSBURGH & WV GAS	GAS	U	BIG INJUN (PRICE&EQ)	INACTIVE	3578	39.700874	-80.380055
74	47061305390000	W FRANK TAYLOR		B GUY & A G PATTERSON	GAS	U	FIFTH	INACTIVE	3690	39.710639	-80.378553
1.	47051001410000	SHRIVER, CHARLES F. 1-3832		A V COMPANY	WATER	V	BAYARD	P&A	3740	39.687472	-80.351244
1	47081018590000	CONSOL MINING COMPANY LLC	WDTN18MHS		UNKNOWN	н		EXPIRED PERMIT	<nul></nul>	39.689504	-80.358481
	47051004280000	SHRIVER 5114		PILLAR ENERGY LLC	GAS	17	WINDELLOO CITYLE	ACTIVE	11000	39.598254	-90.353963
	47081004370000	CLORIS 5390		PILLAR ENERGY LLC	GAS	1/		ACTIVE		39.698981	-80,381831
	47051301930000	CECINIO 2000				Ü					
	47051301950000	MAHLON TENNANT HEIRS		PITTSBURGH & WV GAS	GAS	11	BAYARD	INACTIVE		39.694108	-80.359785
				MANUFACTURERS LIGHT & HEAT CO	GAS		BAYARD	INACTIVE		39.584778	-80.351558
	47081302010000	CHAS WHITE		FITTSBURGH & WV GAS	UNKNOWN	U		INACTIVE		39.705564	-90.378374
	47051302220000	E C CLOVIS	2	PITTSBURGH & WV GAS	GAS	U	BAYARD	INACTIVE		39.703049	-90.385587
	47051303280000	LAURA B TENNANT		MANUFACTURERS LIGHT & HEAT CO	GAS	U	BAYARD	INACTIVE		39.701059	-80,35204
	47051304750000	FRED HENNEN	2	CARNEGIE NATURAL GAS CO	GAS	U	GORDON STRAY	INACTIVE		39.719919	-80.373313
	47051304750001	FRED HENNEN	2	CARNEGIE NATURAL GAS CO	GAS	U	GORDON STRAY	INACTIVE		39.719919	-80.373313
4	47051700590000	R V HENNEN/TAYLOR		BP	UNKNOWN	U	FIFTH	INACTIVE		39.719892	-80.380429
14	47051701300000			OPER IN MIN.OWNER FLD.NO CODE ASSGN/ORPHAN WELL PROJ.	UNKNOWN	U	FIFTH	INACTIVE		39.588838	-80.363724
12	47051701350000	F H HENNEN		CARNEGIE NATURAL GAS CO	UNKNOWN	U		INACTIVE		39,715004	-80.375381
	47081701380000	JOHN G WHITE		CARNEGIE NATURAL GAS CO	UNKNOWN	Ü		INACTIVE		39.709479	-80.373871
	47051701370000	SIMON L WHITE		PHILADELPHIA COMPANY, THE	UNKNOWN	Ü		INACTIVE		39.708124	-80.363544
	47081701570000	HENRY W HAINES		(N/A)	UNKNOWN	Ü					
	47061701610000	ELIJAH C CLOVIS						INACTIVE		39.693478	-90.348335
				MANUFACTURERS LIGHT & HEAT CO	UNKNOWN	U		INACTIVE		39.700584	-90.361932
	47051704380000	S E KIMBLE		(N/A)	UNKNOWN	U		INACTIVE		39.71307	-80.37848
	47061706330000	J G WHITE		BP BP	UNKNOWN	U		INACTIVE		39.712055	-90.374044
	47051705340000	L A STILES		(N/A)	UNKNOWN	U		INACTIVE		39.703915	-80,371794
	47081708350000	ALEX HENNAN		CLOVIS	UNKNOWN	U		INACTIVE		39.699995	-90.370104
4	47081708380000	L HENNEN		(N/A)	UNKNOWN	U		INACTIVE		39,697819	-80.372544
4	47051705370000	MAHLON TENNANT		(N/A)	UNKNOWN	U		INACTIVE		39.684917	-80.363723
14	47051705380000	ROBERT CLOVIS		PHILADELPHIA DIL CO	UNKNOWN	U		INACTIVE		39.692594	-80.355037
	47051705410000	S S WHITE		PHILADELPHIA DIL CO	UNKNOWN	Ü		INACTIVE		39.694626	-80.356216
	47051718950000	ALEX HENNEN		(N/A)	UNKNOWN	11		INACTIVE		39.5984	-80.379115
	17051718950000	ALEX HENNEN		CLOVIS	UNKNOWN	U		INACTIVE		39,69811	-80.380804
	17061719000000	CHARLES WHITE		BP BP	UNKNOWN	U		INACTIVE			
		R PETHLE		(N/A)		Ü				39,704785	-80.378177
					UNKNOWN			INACTIVE		39.707689	-50.382484
14	7051719010000			(N/A)	UNKNOWN	U		INACTIVE		39.714085	-80.392815
-4	47061719030000	ELIZABETH GILMORE			UNKNOWN	U		INACTIVE		39.715989	-80.378552
4	47061719030000 47061719040000	S E KIMBLE		(N/A)							
4	47061719030000 47061719040000 47061000770000	S E KIMBLE ALEX HENNEN		PITTSBURGH & WV GAS	DRY HOLE	V		P&A		39,701883	-80.371981
4	47061719030000 47061719040000 47061000770000 47061004390000	S E KIMBLE ALEX HENNEN OLA SIX		PITTSBURGH & WV GAS EQUITRANS MIDSTREAM	UNKNOWN	V		P&A		39.714087	-80,387581
4	47061719030000 47061719040000 47061000770000	S E KIMBLE ALEX HENNEN	37	PITTSBURGH & WV GAS				P&A P&A			
444	47061719030000 47061719040000 47061000770000 47061004390000	S E KIMBLE ALEX HENNEN OLA SIX	37 37	PITTSBURGH & WV GAS EQUITRANS MIDSTREAM	UNKNOWN	V		P&A P&A		39.714087	-80,387581
4444444	47061719030000 47061719040000 47061000770000 47061004390000 47061005610000	S E KIMBLE ALEX HENNEN OLA SIX HENNEN HENNEN		PITTSBURGH & WV GAS EQUITRANS MIDSTREAM EQT EQT	UNKNOWN GAS GAS	V V V		P&A P&A P&A		39.714087 39.7162 39.7162	-90,387581 -90,374489 -90,374489
44444444	47061719030000 47061719040000 47061000770000 47061004390000 47061005610000 47061005610001	S E KIMBLE ALEX HENNEN OLA SIX HENNEN		PITTSBURGH & WV GAS EQUITRANS MIDSTREAM EQT	UNKNOWN GAS	v v	MAXTON	P&A P&A		39.714087 39.7162	-90,387581 -80,374489

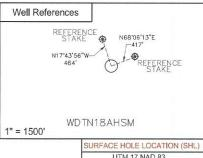




PAGE 3 OF 8

TRACT ID	SURFACE OWNER	LESSOR	PIN			
1	Consol Mining Company LLC	Bounty Minerals, LLC	1-9-37 1-12-7			
		Bounty Minerals III Acquisitions, LLC				
		LOLA Drilling I, LLC				
		Rice Drilling B, LLC				
TRACT ID	SURFACE OWNER	LESSOR	PIN			
3	Consol Mining Company LLC	Norman Core	1-12-4			
		Deep Rock Mineral Group, Inc.				
		Northeast Natural Energy LLC				
		EQT Production Company				
		Kimeric and Company, LLC				
		Antero Resources Corporation				
		Shuman, Inc.				
		Pamela J. Gaston				
TRACT ID	SURFACE OWNER	LESSOR	PIN			
4	Consol Mining Company LLC	Fred C. Park, et al				
		Consolidation Coal Company				
		CONSOL Mining Company LLC				
		CNX Resource Holdings LLC				
		Joseph S. Delaney				
		Michael S. Delaney				
		Earlene Owens and Robert Owens, w/h				
CONTRACTOR AND		Nancy Paulovicks and Jay E. Paulovicks, w/h				
		Martha A. Pryor, a/k/a Martha Ann Pryor by Robert Owens as				
		Agent				
		W. James Shannon				
		Leon E. Delaney				
		Jeff T. Delaney				
		Mary Ellen Bell				
		Lee E. Delaney				
		Martha Ann Price				
	anton acceptance of the control of t	George William Cummins, Jr.				
		David Allen Jolliffe and Donna Sue A. Jolliffe, h/w				
		Lisa Ellen May and Gary A. May, w/h				





	UTIVITI IVAD 03	
	N: 4393679.83	_
	E: 555018.38	
	NAD 83, WV NORTH	_
	N: 435020,064	
	E: 1726964.036	
	LAT/LON DATUM NAD 83	_
	LAT: 39°41'28.278"	
	LON: 80°21'30.010"	
_	LANDING BOINT	-

UTM 17 NAD 83 N: 4393226.99 E: 554275.68 NAD 83, WV NORTH N: 433574.873 E: 1724502.104

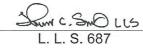
LAT/LON DATUM NAD 83 LAT: 39°41'13.762" LON: 80°22'01.326"

LON: 80°24'35.534"

WDTN18 WELL PAD	BOTTOM HOLE LOCATION (BHL
WDTN TO WELL PAD	UTM 17 NAD 83
	N: 4398337.48 E: 550568.78
	NAD 83, WV NORTH
WDTN18AHSM O O WDTN18UHSM WDTN18BHSM O O WDTN18EHSM	N: 450547.607 E: 1712618.563
WDTN18CHSMOOWDTN18DHSM	LAT/LON DATUM NAD 83
	LAT: 39°44'00.341"



I, the undersigned, hereby certify that this plat is correct to the best of my knowledge and belief and shows all the information required by law and the regulations issued and prescribed by the Department of Environmental Protection.



The state of the s	No. 687 STATE OF SURVEYOR	William William Aire
N	SURVE IN	SEAL

		L. L. S. 087				3	SEAL
FILE NO:		WEST	D.4	TE: OCI	TOBER 24	20	23
DRAWING NO:		Or	I DF	(IE	OBLICZT	_ 20	
SCALE: 1" = 1000'	St.	EXEST VINCINIA		RATORS W	/ELL NO: _		
MINIMUM DEGREE OF ACCURACY: 1:2500	80	ENTICON ENTAL PROT	ECTION	API	WELL NO		
PROVEN SOURCE OF ELEVATION:	-			47 -	061		01944
NGS CORS Station	_	ANI SEMPER LIB	s	TATE	COUNTY		PERMIT
WELL TYPE: ☐ OIL ☐ GAS	☐ LIQUID INJECTION	☐ WASTE DISPOSAL					
(IF GAS) PRODUCTION	N: STORAGE	☐ DEEP ☐ SHALLOV	V				
LOCATION ELEVATION: 1199'	WATERSHED: Dunkard	d Creek	QUADR	ANGLE:	Wadesto	own	
DISTRICT: Battelle		COUNTY: Mono	ngalia				
SURFACE OWNER: Consol Mining C	company LLC			ACRE	AGE: 46	7 5 /5	023
ROYALTY OWNER: Bounty	Minerals, LLC	LEASE NO:	189033000	ACRE	AGE: 59	9.02	<u>020</u>
PROPOSED WORK: ⊠ DRILL □	CONVERT DRILL DE	EPER 🗵 FRACTURE OR	STIMULATE		OFF OLD	FOR	MATION
☐ PERFORATE NEW FORMATION	☐ OTHER PHYSIC	CAL CHANGE IN WELL (SP	ECIFY)				
\square PLUG AND ABANDON \square CL	EAN OUT AND REPLUG	TARGET FORMATION: N	/larcellus E	STIMATE	D DEPTH:	TVD	: 7,848'
WELL OPERATOR: CNX Gas Com	pany LLC	DESIGNATED AGENT:_	Anthony Ker	idziora			
ADDRESS: 1000 Horizon	/ue Drive	ADDRESS:	111 Avondal	e Road			
Canonsburg, I	PA 15317		Fairmont, W	V 26554			

PAGE 4 OF 8

TRACT ID	SURFACE OWNER	LESSOR	PIN
5	Consol Mining Company LLC	Fred C. Park, et al	1-9-34
			1-9-34.1
	Account of the months of the control	Consolidation Coal Company	
		CONSOL Mining Company LLC	
	AUDEL OF AUDIE	CNX Resource Holdings LLC	
TRACT ID	SURFACE OWNER	LESSOR	PIN
6	Consol Mining Company LLC	Mike Ross, Inc.	1-9-29
FDACTID	CUREA CE CUANTER	Waco Oil & Gas Co., Inc.	
TRACT ID	SURFACE OWNER	LESSOR	PIN
/	Consol Mining Company LLC	Ronnie Lee Jones and Elizabeth Ann Jones, h/w	1-9-30
		Consolidation Coal Company CONSOL Mining Company LLC	
	TO CONTINUE PROPERTY AND ADDRESS OF THE PROPERTY ADDRESS OF THE PROPER	CNX Resource Holdings LLC	
RACT ID	SURFACE OWNER	LESSOR	PIN
8A	Consol Mining Company LLC	Martha Sue Kerr	1-9-36
OA	Consor willing Company LLC	Larry A. Kerr	1-3-30
		Antero Resources Corporation	
		Afficero Resources Corporation	
		Bruce Scott Carpenter	
		Patti Carpenter	
		Bruce P. Carpenter	
		Jeannine Osmanski and Robert E. Osmanski, w/h	
FRACT ID	SURFACE OWNER	LESSOR	PIN
8B	Consol Mining Company LLC	Martha Sue Kerr	1-12-5
00	Consor withing Company LLC	Larry A. Kerr	1-12-3
		Antero Resources Corporation	
		Antero Nesources Corporation	
		Bruce Scott Carpenter	
		Patti Carpenter	
		Bruce P. Carpenter	
		Jeannine Osmanski and Robert E. Osmanski, w/h	
FRACT ID	SURFACE OWNER	LESSOR	PIN
8C	Consol Mining Company LLC	Martha Sue Kerr	1-9-36
	consor withing company LLC	Larry A. Kerr	1330
		Antero Resources Corporation	
		Antero Resources corporation	
		Bruce Scott Carpenter	
		Patti Carpenter	1
		Bruce P. Carpenter	
		Jeannine Osmanski and Robert E. Osmanski, w/h	
		Rodney A Clovis	
		Christopher Lance Clovis	
		Timothy Steele Clovis a/k/a Timothy S. Clovis	1
		Clinton Alan Clovis a/k/a Clint Clovis	
		Robin L. Clovis Wade a/k/a Robin Lynn Clovis	
		James Douglas Campbell	
		Robert York Uren	
		Pennie Mae Gurley	
		Tiffany May Coker and Micahel D. Coker, w/h	
		Joseph Allen Campbell and Kathryn Ernst Campbell, h/w	
		Dorothy Ione Harcum	
	er partining middle of constant constant days and the constant of the constant	David Hilirion Campbell and Sheryl L. Campbell, h/w	
		Regina Kay Orfanos and Anthony Orfanos, w/h	
		Michelle Law	
		Tina Law	
		Robin Lynn Campbell	11/17/20 2
		Susan Cale Teter and Gary Teter, w/h	
		John Edward Cale	
		PALLI MARANIA ANIA	



API WELL NO

47 - 061 - 01944

STATE COUNTY PERMIT

PAGE 5 OF 8

PAGE	5 UF 8	
	Edwin R. White a/k/a Eddie White and Patricia White, h/w	
	Cherrie Anderson Yost a/k/a Cherrie Anderson Yost	
	Douglas Yost	
	David Yost	
	Nancy Bohannon	
	Mary Jo Morris	
8	Janet Egland	
	David Allen Jolliffe and Donna Sue A. Jolliffe, h/w	
	Lisa Ellen May and Gary A. May, w/h	
	William James Shannon	
	Nancy Paulovicks	
	Robert Owens and Earlene Owens, h/w	
	Mary Ellen Bell	
	Martha Ann Prince	
	Charles R. Delaney	
	Shawn Delaney	
	Larry Delaney	
	George William Cummins, Jr.	
	Lee E. Delaney and Shannon Delaney, h/w	
	Susan D. Delaney	
	Joseph S. Delaney	
	Michael S. Delaney and Susan Delaney, h/w	
	Nola Chisler and Charles D. Chisler, w/h	
	Jay Park and Carolyn S. Park, h/w	
	Donna J. Glaspell a/k/a Donna J. Snyder	
	Debra Lynn Lundgren	
	Cheryl Darlene Fordyce	
	Robert Henderson Fordyce a/k/a Robert H. Fordyce and	
	Patricia A. Fordyce, h/w	
	Martha Sue Cvechko and John M. Cvechko, w/h	
	Brenda Lou Painter f/k/a Brenda Lou Henderson	
	Cheryl Lynn Stout	
	James Michael Cale and Laura W. Cale, h/w	
	John Smith	
	Robert L. Smith a/k/a Bob Smith and Carol Smith, h/w	
	William M. Smith a/k/a Bill Smith and Ruth C. Smith, h/w	
	Greg Rowland and Brady Rowland, h/w	
	Carol Neal	
1	William F. Henderson a/k/a Willaim F. Hendeson a/k/a Bill	
	Henderson	
	Steve Edward Henderson	
	Matthew David Stiles	
	Mark Douglas Stiles, a/k/a Mark Dougas Stiles	
	Marcia Stiles Batson	
	James Aspinall and Marion Aspinall, h/w	
	Robert S. Elliott	
	Robert Scott Davis and Jennifer Davis, h/w	
	Olen Ray Harker	
	Jo Ann Henderson	
	John Gaertner	
	Taylor Nicole Best Office	RECEIVED Of Oil and (
	Kevin Russell Beasley	or on and (
	Magnus Audbjorn Sonofthor	V - 1 2023
	Shannon Renee Sutton	(0)
		epartment of
	lessica Bergevine Environ	hontal -
	Jessica Bergevine Environr	nental Protect
	Jessica Bergevine Environr	nental Protect
	Jessica Bergevine Environr Drema L. Howard	
	Jessica Bergevine Environ	
	Jessica Bergevine Environr Drema L. Howard	

KEYSTONE CONSULTANTS, LLC

API WELL NO

47 - 061 - 01944

STATE COUNTY PERMIT

PAGE 6 OF 8

TRACT ID	SURFACE OWNER	LESSOR	PIN
10	Consol Mining Company LLC	Eastern Associated Coal Corporation	1-9-37
		·	1-9-38
RACTID	SURFACE OWNER	LESSOR	PIN
20	Consol Mining Company LLC	Donald C. Clovis and Donna P. Clovis, h/w	1-9-28
_		0.0000000000000000000000000000000000000	1-9-28.2
RACT ID	SURFACE OWNER	LESSOR	PIN
21	Consol Mining Company LLC	Donald C. Clovis and Donna P. Clovis, h/w	1-9-27
			1-9-28.2
RACT ID	SURFACE OWNER	LESSOR	PIN
22A	CNX RCPC LLC	Joseph Muto	1-9-21
		Milan W. Cikovich, Jr. and Susan K. Cikovich	
		Steven E. Hennen	
		Gregory S. Clark	
		Carl J. Woods	
		Mark A. Clark	
		Beverly A. Tonge	
		Wanda Lee Shaffer	
		Denzil L. Hennen and Bonnie L. Hennen, h/w	
		Eugene D. Hennen	
		Nancy K. Haddix	
		Carolyn S. Moore and James E. Moore, w/h	
		Charlie Fudge	
		Mary Sargent Hennen	
		Belinda T. Shriver and Chalres C. Shriver, w/h	
		Donna K. Wickham	
		Denise Mitchell	
		Marjorie Woods White	
		James R. Hennen, Jr.	
		Judy Kay Marshall and Graham Marshall, h/w	
		Mary Virginia Davis	
		EQT Production Company	
	LESSON TO THE PROPERTY OF	r roduction company	
		Danna P. Hannan	
		Donna R. Hennen	
		WOG Leaseing, LLC	
		Pottin Chart	
		Betty Short	
		Don Fordyce	
		Mildred Louise Walton	
		Linda S. Sansone and Charles F. Sansone, w/h	
		Karen S. Gray	
		Helene M. Muetzel	
		Cecil Hennen	
		Roger L. Pratt	
		Milan W. Cikovich, Jr., individually and as Trustee of the	
		Amended and Restated Milan W. Cikovich Testamentary Trust	
		F/B/O Francine R. Cikovich, and Christine Michelle Park,	
		individually and as Trsutee of the Amended and Restated	
		Milan W. Cikovich Testamentary Trust F/B/O Francine R.	
		Cikovich	
		Melissa Ann Hennen Limbaugh	
		Three Rivers Royalty II, LLC	
		Connie Jean Thompson Hennen	
		Richard P. Hennen	
		Bonnie Lee Hennen Winnen	1000
		David L. Liming and Nancy A. Liming, h/w	
		Herbert Lee Haines and Linda R. Haines, h/w	
		Helen Pecora	
		Dorothy Chohrach	
easses		Patricia A. Cooney	
		Nancy Irwin Singer	***************************************
		James C. Irwin	
		Jeannette Irwin Prout	
		St. John's Evangelical Protestant Church	
		Nelson James Hennen, Jr.	
		Francis J. Waldron Hennen	
		Delores Ann Hennen Bryant	
		Clark H. Hennen	
		Clark H. Hennen Ronald Fordyce	
		Clark H. Hennen Ronald Fordyce James Cox	
		Clark H. Hennen Ronald Fordyce James Cox Ralph E. Hixenbaugh	
		Clark H. Hennen Ronald Fordyce James Cox Ralph E. Hixenbaugh Frank Hennen	
		Clark H. Hennen Ronald Fordyce James Cox Ralph E. Hixenbaugh Frank Hennen Frank Hennen	
		Clark H. Hennen Ronald Fordyce James Cox Ralph E. Hixenbaugh Frank Hennen	

Office Of Oil and Gas

NOV -1 7023

WV Department of Environmental Protection

11/17/2023



API WELL NO

47 - 061 - 01944

STATE COUNTY

PERMIT

PAGE 7 OF 8

TRACT ID	SURFACE OWNER	LESSOR	PIN
22B	CNX RCPC LLC	Joseph Muto	1-9-2
		Milan W. Cikovich, Jr. and Susan K. Cikovich	
		Steven E. Hennen	
		Gregory S. Clark	
		Carl J. Woods	
		Mark A. Clark	
		Beverly A. Tonge	
		Wanda Lee Shaffer	
		Denzil L. Hennen and Bonnie L. Hennen, h/w	
		Eugene D. Hennen	
		Nancy K. Haddix	
		Carolyn S. Moore and James E. Moore, w/h	
		Charlie Fudge	
		Mary Sargent Hennen	
		Belinda T. Shriver and Chalres C. Shriver, w/h	
		Donna K. Wickham	
		Denise Mitchell	
		Marjorie Woods White	
		James R. Hennen, Jr.	
		Judy Kay Marshall and Graham Marshall, h/w	
		Mary Virginia Davis	
		EQT Production Company	
			CONTRACTOR CONTRACTOR
		Donna R. Hennen	1
		WOG Leaseing, LLC	
	310.50	Betty Short	the transfer
		Don Fordyce	
		Mildred Louise Walton	
		Linda S. Sansone and Charles F. Sansone, w/h	
		Karen S. Gray	
		Helene M. Muetzel	100
		Cecil Hennen	
		Roger L. Pratt	
		Milan W. Cikovich, Jr., individually and as Trustee of the	
		Amended and Restated Milan W. Cikovich Testamentary Trust	
		F/B/O Francine R. Cikovich, and Christine Michelle Park,	
		individually and as Trsutee of the Amended and Restated	
		Milan W. Cikovich Testamentary Trust F/B/O Francine R.	
		Cikovich	
		Melissa Ann Hennen Limbaugh	
		Three Rivers Royalty II, LLC	
		Connie Jean Thompson Hennen	
		Richard P. Hennen	
		Bonnie Lee Hennen Winnen	
		David L. Liming and Nancy A. Liming, h/w	
		Herbert Lee Haines and Linda R. Haines, h/w	
		Helen Pecora	
		Dorothy Chohrach	
		Patricia A. Cooney	
		Nancy Irwin Singer	
		James C. Irwin	
		Jeannette Irwin Prout	
		St. John's Evangelical Protestant Church	
	. 402	Nelson James Hennen, Jr.	
	41	Francis J. Waldron Hennen	
	100200000000000000000000000000000000000	Delores Ann Hennen Bryant	
		Clark H. Hennen	
		Ronald Fordyce	
		James Cox	
		Ralph E. Hixenbaugh	
		Frank Hennen	
	Mark Mark Mark Mark Mark Mark Mark Mark	Frank Hennen	
		Carol A. Irwin	
		Bernard A. Yocke	
ACT ID	SURFACE OWNER	LESSOR	DIT:
23	Consol Mining Company LLC		PIN
	Consor willing Company LLC	Russell Scotchell and Robin G. Scotchell, h/w	1-9-22
		Consolidation Coal Company	
-		CONSOL Mining Company LLC	
ACT ID	STIDEACE OWNER	CNX Resource Holdings LLC	19.00
	SURFACE OWNER	LESSOR	PIN
33A	Robert L. Slider, et al	Larry Charles Taylor, individually and as trustee for the	1-9-1
		Generation-Skipping Trust FBO Larry Charles Taylor	1-9-1.
1			1-9-1.
			1-9-1.
1		Samata Taylor-Sturm, a/k/a Dixie Taylor-Sturm and Michael	
		Douglas Sturm, wife and husband	
		Linda Suzann Miller, individually and as trustee for the	
		Generation-Skipping Trust FBO Linda Suzann Miller	
ACT ID	SURFACE OWNER	Chrysanthe E. Taylor a/k/a Chris Taylor LESSOR	PIN
		Chrysanthe E. Taylor a/k/a Chris Taylor LESSOR	PIN 1-9-1
ACT ID	SURFACE OWNER Joey A. Slider, et ux	Chrysanthe E. Taylor a/k/a Chris Taylor LESSOR Larry Charles Taylor, individually and as trustee for the	PIN 1-9-1.2
		Chrysanthe E. Taylor a/k/a Chris Taylor LESSOR Larry Charles Taylor, individually and as trustee for the Generation-Skipping Trust FBO Larry Charles Taylor	Noncomposition to
		Chrysanthe E. Taylor a/k/a Chris Taylor LESSOR Larry Charles Taylor, individually and as trustee for the Generation-Skipping Trust FBO Larry Charles Taylor Samata Taylor-Sturm, a/k/a Dixie Taylor-Sturm and Michael	Noncomposition to
		Chrysanthe E. Taylor a/k/a Chris Taylor LESSOR Larry Charles Taylor, individually and as trustee for the Generation-Skipping Trust FBO Larry Charles Taylor Samata Taylor-Sturm, a/k/a Dixie Taylor-Sturm and Michael Douglas Sturm, wife and husband	Noncomposition to
		Chrysanthe E. Taylor a/k/a Chris Taylor LESSOR Larry Charles Taylor, individually and as trustee for the Generation-Skipping Trust FBO Larry Charles Taylor Samata Taylor-Sturm, a/k/a Dixie Taylor-Sturm and Michael	Noncomposition to

11/17/2023



API WELL NO

47 - 061 - 01944

STATE COUNTY PERMIT

PAGE 8 OF 8

TRACT ID	SURFACE OWNER	LESSOR	DIE
34	Consol Mining Company LLC	Jenny Lynn Clark and Philip E. Clark, w/h	PIN
	Company EEC	Clyde F. Hostutler and June Hostutler, h/w	1-9-2
		George W. Hostutler	
TRACT ID	SURFACE OWNER	LESSOR	
35	David Henderson, et ux		PIN
33	David Helidelsoll, et ux	David Henderson and Gail Henderson, h/w	1-10-
		Antero Resources Corporation	
		V 1.00	
		Kenneth Jeffrey Campbell	
		Robert William Campbell	
		Janice Kay Dorsey Whitaker	
		Janet Lynn Dorsey Stukins	
		James W. Dorsey	
		Daniel Bruce Booth, aka Daniel B. Booth	
		William Charles Booth, aka William C. Booth	
		David Lee Booth aka David L. Booth	
		Gary Arthur Kesteven	
		Wendy C. Hershey fka Wendy C. Kesteven	
		Gary Allan Booth	
		Judith Ann Booth Taylor aka Judy A. Taylor	
TRACT ID	SURFACE OWNER	LESSOR	PIN
51B	Monongalia County Coal Resources Inc.	Wild Thing Barnstormers, LLC	1-2-1
		Accord land Services, LLC	
		Stanhagen Legal LLC	
	A DESCRIPTION OF THE PROPERTY	MP&G Legacy Holding, LLC	
		Regina Schrimper	
		Latricia Estridge	
		Jon Walton	-
		Ellis Shannon McCreadie	-
		Sarah E. Roark, f/k/a Sarah E. McCreadie	-
		Anna Marie Boortz	-
		Virginia Smalley	
		Clareen Frances Gomez	
diament de		Timothy Michael Kleinhenz and Verallen M. Kleinhenz, h/w	
		Gregory Joseph Kleinhenz	
		Dora Irene Antel Six	
		Alice Clara Conwell, a/k/a Alice Clarie Conwell	
		Judith Six	
		Marjorie Oakley	
		David M. McCallum	
		Michael Stephen Kleinhenz	
		Mark Anthony Kleinhenz	
		Andrea Lee Chapman	
		Anthony Francis Kleinhenz	
		Carol Marie Murray	
		Barbara Ann Dillon	
		Linda Samuels	
H.		Jimmie Kyle Core	
- Estate		Donna DiPietrantonio, f/k/a Donna Romey	
		Wilma Arlene Coffey	
		Monongalia County Coal Company	
RACT ID	SURFACE OWNER	LESSOR	PIN
52B	Cucumber Tree Farm Inc.	Cucumber Tree Farm, Inc.	AT THE ASS.
	Cacamber free Faith IIIC.	Mountain V Oil and Gas, Inc.	1-1-9
		Hayden Harper Energy Pennsylvania, LLC	
		Bluestone Energy Partners	
		Antero Resources Bluestone LLC	
		Antero Resources Appalachian Corporation	
		Energy Corporation of America	
DA 677 :-	CURT	EQT Production Company	
RACT ID	SURFACE OWNER	LESSOR	PIN
53	Cucumber Tree Farm Inc.	Cucumber Tree Farm, Inc.	1-1-9
		Mountain V Oil and Gas, Inc.	
		Hayden Harper Energy Pennsylvania, LLC	
		Bluestone Energy Partners	
	2-13-1-1-1-1-1-1-1-1-1-1-1-1-1-1-1-1-1-1	Antero Resources Bluestone LLC	
		Antero Resources Appalachian Corporation	
	+ 1 × 10 × 10 × 10 × 10 × 10 × 10 × 10 ×	Energy Corporation of America	
	1/20	EQT Production Company	
RACT ID	SURFACE OWNER	EQT Production Company LESSOR	PINI
RACT ID		LESSOR	PIN 1-1-6
	Frank G. Cox, Jr., et ux		PIN 1-1-6

11/17/2023



API WELL NO

_____ - ____ 061 ___ - ___ 01944

STATE

COUNTY

PERMIT

WW-6A1 (5/13)

Operator's	Well No.	WDTN18AHSM
------------	----------	------------

INFORMATION SUPPLIED UNDER WEST VIRGINIA CODE Chapter 22, Article 6A, Section 5(a)(5) IN LIEU OF FILING LEASE(S) AND OTHER CONTINUING CONTRACT(S)

Under the oath required to make the verification on page 1 of this Notice and Application, I depose and say that I am the person who signed the Notice and Application for the Applicant, and that -

- (1) the tract of land is the same tract described in this Application, partly or wholly depicted in the accompanying plat, and described in the Construction and Reclamation Plan;
- (2) the parties and recordation data (if recorded) for lease(s) or other continuing contract(s) by which the Applicant claims the right to extract, produce or market the oil or gas are as follows:

Lease Name or Number

Grantor, Lessor, etc.

Grantee, Lessee, etc.

Royalty

Book/Page

See Attached

Acknowledgement of Possible Permitting/Approval In Addition to the Office of Oil and Gas

The permit applicant for the proposed well work addressed in this application hereby acknowledges the possibility of the need for permits and/or approvals from local, state, or federal entities in addition to the DEP, Office of Oil and Gas, including but not limited to the following:

- WV Division of Water and Waste Management
- WV Division of Natural Resources WV Division of Highways
- U.S. Army Corps of Engineers
- U.S. Fish and Wildlife Service
- County Floodplain Coordinator

The applicant further acknowledges that any Office of Oil and Gas permit in no way overrides, replaces, or nullifies the need for other permits/approvals that may be necessary and further affirms that all needed permits/approvals should be acquired from the appropriate authority before the affected activity is initiated.

Well Operator: CNX GAS COMPANY LLC

By:

SARAH WEIGAND

Its:

MANAGER PERMITTING SERVICES

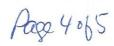
1 1-9-37 189033000 Consol Mining Company LLC Bounty Minerals, LLC LOLA Drilling I, LLC Not Ie Bounty Minerals III Acquisitions, LLC LOLA Drilling I, LLC Not Ie Rice Drilling B, LLC CXX Gas Company LLC CXX Gas Company LLC Ass Ext. D Tax Map & Title Opinion QLS Surface Owner Grantor, Lessor, etc Grantor, Lessor, etc Grantor, Lessor, etc Parcel I 189030000 Consol Mining Company LLC Norman Core Deep Rock Mineral Group, Inc. Northeast Natural Energy LLC Ass LOLA Drilling I, LLC Not Ie Ass CX Production Company CXX Gas Company LLC Norman Core Deep Rock Mineral Group, Inc. Northeast Natural Energy LLC Ass Northeast Natural Energy LLC Ass X Northeast Natural E	Book/P
Percel # Bounty Minerals, LLC LOLA Drilling I, LLC Not le Rice Drilling B, LLC Rice LOLA Drilling I, LLC Not le Rice Drilling B, LLC Rice LOLA Drilling I, LLC Not le Rice Drilling B, LLC Rice LOLA Drilling LLC Ri	ss than 1/8 1586/. ss than 1/8 1586/. ss than 1/8 1586/. gnment 133/7 gnment 159/8 evalty Book/P
1-12-7 Bounty Minerals II Acquisitions, LLC LOLA Drilling I, LLC Bounty Minerals III Acquisitions, LLC LOLA Drilling I, LLC Not lee Rice Drilling B, LLC Ass Ass Ass Ass Pactel Rice Drilling B, LLC Ass Ass Ass Rice Drilling B, LLC Ass Ass Ass Rice Drilling B, LLC Rice Drilling B, LLC Ass Rice Drilling B, LLC R	ss than 1/8 1586/- ignment 133/7 ignment 159/8 poyalty Book/P
Bounty Minerals III Acquisitions, LLC LOLA Drilling I, LLC Not let IOLA Drilling I, LLC Not let IOLA Drilling I, LLC Ass Rice Ording B, LLC Ass Rice Ording B, LLC CAN Gas Company LLC Ass Rice Ording B, LLC CAN Gas Company LLC Ass Rice Ording B, LLC CAN Gas Company LLC Ass Company LLC Ass Parcel # Granter, Lesser, etc Farcel # Granter, Lesser, etc Rice Ording B, LLC CAN Gas Company LLC Ass Company LLC Ass Rice Ording B, LLC CAN Gas Company LLC Ass Company LLC Ass Can Gas Can	ss than 1/8 1586// ignment 133/7 ignment 159/8 5004/P
Contact Cont	ignment 133/7 ignment 159/8 ovalty Book/P
Ass Ret DI Tax May & Title Opinion QLS Parcel # Title Opinion QLS Surface Owner Grantor, Lessor, etc Ret DI Tax May & Title Opinion QLS Parcel # Surface Owner Grantor, Lessor, etc Ret Deep Rock Mineral Group, Inc. Northeast Natural Energy LLC Ass And As	gnment 159/8 oyalty Book/P
Parcel # Stantee, Lesses, etc River	
Deep Rock Mineral Group, Inc. Deep Rock Mineral Group, Inc. Northeast Natural Energy LLC Assis Ortheast Natural Energy LLC CLC EQUIPMENT OF COMMENT OF COM	
Deep Rock Mineral Group, Inc. Northeast Natural Energy LIC Assi Northeast Natural Energy LIC EQT Production Company EQT Production Company CNX Gas Company LIC Memorandu Kimeric and Company, LIC Antero Resources Corporation Not let	is than 1/8 1596/2
EQT Production Company CNX Gas Company LLC Memorandum Kimeric and Company, LLC Antero Resources Corporation Not let	gnment 135/8
Kimeric and Company, LLC Antero Resources Corporation Not let	gnment 159/6 m Of Agreement 1812/6
Antero Resources Corporation CNX Gas Company LLC Assi	s than 1/8 1776/6 gnment 158/3
Shuman, Inc. CNX Gas Company LLC Not lea	
	s than 1/8 1779/1 s than 1/8 1804/3
Tax Map 8 Title Opinion QLS Surface Owner Grantor, Lessor, etc Grantee, Lessee, etc Re	yalty Book/P.
4 1-9-35 188605000 Consol Mining Company LIC Fred C Park et al.	
Consolidation Coal Company CONSOL Mining Company LLC Qu	Fee 1305/5 itclaim 1489/1
	itclaim 1603/7
Qui	tclaim 1670/6
	s than 1/8 1631/3
Earlene Owens and Robert Owens, w/h CRX Gas Company LLC Not les	s than 1/8 1631/3 s than 1/8 1631/3
Nancy Paulovicks and Jay E. Paulovicks, w/h CNX Gas Company LLC Not les	s than 1/8 1631/5
W. James Shannon CNX Gas Company LLC Not les	s than 1/8 1631/4 s than 1/8 1631/4
Leon E. Delaney CNX Gas Company LLC Not les	s than 1/8 1629/5
Mary Ellen Bell CNX Gas Company LLC NOT less	s than 1/8 1629/5 s than 1/8 1634/1
Lee E. Delaney CNX Gas Company LLC Not les	than 1/8 1634/7
George William Cummins, Jr. CNX Gas Company LLC NOT less	than 1/8 1635/2 than 1/8 1639/5
Usavic Allen Jollithe and Donna Sue A. Jollithe, h/w CNX Gas Company LLC Not less	than 1/8 1634/9
TOURS AND A Title Onloin OLS Surface Owner	than 1/8 1636/30
Parcel # Grantee, Lessee, etc Ro	yalty Book/Pa
1-9-34 188514000 Consol Mining Company LLC Fred C. Park, et al Consolidation Coal Company F	ee 1305/5
Consolidation Coal Company CONSCI Mining Company If Coal Company	
CONSOL Mining Company LLC CNX Resource Holdings LLC Quit	claim 1489/10 claim 1603/7
	claim 1670/66
ID Tax Maps & Title Opinion QLS Surface Owner Grantor, Lessor, etc Grantee, Lessee, etc Ro Parcel # F Grantee, Lessee, etc Ro	yalty Book/Pa
19-29 188601000 Corsol Mining Company LLC Mike Ross, Inc. CNX Gas Company LLC National Control of the Ross of the	
	than 1/8 1618/82 than 1/8 1629/52
1D Tax Map & Title Opinion QLS Surface Owner Grantor, Lessor, etc Grantee, Lessee, etc Ro	yalty Book/Pa
Parcel # 1.0.30 19860000 ConstMile Co. 110	alty Book/Pa
Consolidation Coal Company Consolidation Coal Company F	The second secon
CONSOL Mining Company LLC CNX Resource Holdings LLC Quit	claim 1489/10 claim 1603/78
The second of th	claim 1667/8
ID Tax Map 8. Title Opinion QLS Surface Owner Grantor, Lessor, etc Grantee, Lessee, etc Roy Parcel #	alty Book/Pa
1-9-36 189015000 Consol Mining Company LLC Martha Sue Kerr Antero Resources Corporation Not less	than 1/8 1577/29
Antero Resources Corporation Not less	than 1/8 1577/29
A SOUR ASSESSMENT OF A SOUR AS	nment 133/438
Bruce Scott Carpenter CNX Gas Company LLC Not less Patti Carpenter CNX Gas Company LLC Not less Not less	
Bruce P. Carpenter CNX Gas Company LLC Not less	
Jeannine Osmanski and Robert E. Osmanski, w/h CNX Gas Company LC Rolless No less	than 1/8 1527/69
1D Tax Map & Title Opinion QLS Surface Owner Grantor, Lessor, etc Grantee, Lessee, etc Boy	alty Book/Pag
1-12-5 188015000 Consol Mining Company LLC Marths Sue Kerr Antero Resources Corporation Not less	than 1/8 1577/29
Larry A. Kerr Antero Resources Corporation Not less	than 1/8 1577/29
- Annual Control of the Control of t	ment 133/438
Bruce Scott Carpenter CNX. Gas Company LLC Not less: Patt Carpenter CNX. Gas Company LLC Not less:	
Bruce P. Carpenter CNX Gas Company LLC Not less	
Jannine Osmanski and Robert E. Osmanski, w/h CNX Gas Company LLC Not less t	
ID Tax Map & Title Opinion QLS Surface Owner Grantor, Lessor, etc Grantee, Lessee, etc Royal #	alty Book/Pag
19-36 189015000 Consol Mining Company LIC Marths Sup Kerr	
Larry A. Kerr Antero nesources Corporation Not less Antero Resources Corporation Not less Antero Resources Corporation Not less to the Control of the Contr	
Antero Resources Corporation CNX Gas Company LC Assign	
Bruce Scott Carpenter CNX Gas Company LLC Not less 1	han 1/8 1527/680
Patt Carpenter CNX Gas Company LLC Not less t	han 1/8 1527/684
Jeannine Osmanski and Robert E. Osmanski, w/h CNX Gas Company LLC Not less t	
Rodney A Clovis CNX Gas Company LLC Not less t	han 1/8 1790/332
Timothy Steele Clovis a/k/a Timothy S. Clovis CNX Gas Company LLC Not less: CNX Gas Company LLC Not less:	
Cilinton Alan Clovis Affa, C lint Clovis Poblic Licensia Works Affa Child Clovis Poblic Licensia Works Affa Child Chil	han 1/8 1790/567
	han 1/8 1792/60 han 1/8 1795/347
James Douglas Campbell CNX Gas Company LLC Not less t	han 1/8 1813/109
James Douglas Campbell CNX Gas Company LLC Not less t Robert York Uren CNX Gas Company LLC Not less t	han 1/8 1808/134 han 1/8 1810/526
James Douglas Campbell	
James Douglas Campbell CNX Gas Company LLC Not less t Robert York Uren CNX Gas Company LLC Not less t Pennie Mae Gurley CNX Gas Company LLC Not less t Tiffany May Coker and Micabel D. Coker, w/h CNX Gas Company LLC Not less t Joseph Allen Campbell and Kathryn Ernst Campbell, h/w CNX Gas Company LLC Not less t Deneths can be appeal and Kathryn Ernst Campbell, h/w CNX Gas Company LLC Not less t	han 1/8 1799/356
James Douglas Campbell CNX Gas Company LLC Not less t Robert York Uren CNX Gas Company LLC Not less t Pennie Mae Gurley CNX Gas Company LLC Not less t Tiffany May Coker and Micahel D. Coker, w/h CNX Gas Company LLC Not less t Joseph Allen Campbell and Kathryn Ernst Campbell, h/w CNX Gas Company LLC Not less t Dorothy Ione Harcum CNX Gas Company LLC Not less t Dorothy Ione Harcum CNX Gas Company LLC Not less t Out of Hillino Campbell and Sheryl L. Campbell, h/w CNX Gas Company LLC Not less th	han 1/8 1799/356 han 1/8 1799/831
James Douglas Campbell CNX Gas Company LLC Not less to Robert York Uren CNX Gas Company LLC Not less to Pennie Mae Gurley CNX Gas Company LLC Not less to Pennie Mae Gurley CNX Gas Company LLC Not less to Tiffany May Coler and Micahel D. Coker, w/h CNX Gas Company LLC Not less to Joseph Allen Campbell and Kathryn Ernst Campbell, h/w CNX Gas Company LLC Not less to Dorothy Ione Harcum CNX Gas Company LLC Not less to Dorothy Ione Harcum CNX Gas Company LLC Not less to Regina Kay Orlanos and Anthony Orlanos, w/h CNX Gas Company LLC Not less to Metals to Regina Kay Orlanos and Anthony Orlanos, w/h CNX Gas Company LLC Not less to Metals to Metals to Regina Kay Orlanos and Anthony Orlanos, w/h CNX Gas Company LLC Not less to Metals to Regina Kay Orlanos and Anthony Orlanos, w/h CNX Gas Company LLC Not less to Metals to Regina Kay Orlanos and Anthony Orlanos, w/h CNX Gas Company LLC Not less to Metals to Regina Kay Orlanos and Anthony Orlanos, w/h CNX Gas Company LLC Not less to Metals to Regina Kay Orlanos and Anthony Orlanos, w/h	han 1/8 1799/356 han 1/8 1799/831 han 1/8 1808/844 han 1/8 1800/26
James Douglas Campbell CNX Gas Company LLC Not less to Robert York Uren CNX Gas Company LLC Not less to Pennie Mae Gurley CNX Gas Company LLC Not less to Tiffany May Color and Micahel D. Coker, w/h CNX Gas Company LLC Not less to Joseph Allen Campbell and Kathryn Ernst Campbell, h/w CNX Gas Company LLC Not less to Dorothy Ione Harcum CNX Gas Company LLC Not less to Dorothy Ione Harcum CNX Gas Company LLC Not less to Down Million Campbell and Sheryl L. Campbell, h/w CNX Gas Company LLC Not less to Regina Kay Orfanos and Anthony Orfanos, w/h CNX Gas Company LLC Not less to Michelle Law CNX Gas Company LLC Not Less to Michelle Law CNX Gas Company LLC Not Less to Michelle Law CNX Gas Company LLC Not Less to Michelle Law CNX Gas Company LLC Not Less to Michelle Law CNX Gas Company LLC Not Less to Michelle Law CNX Gas Company LLC Not Less to Michelle Law CNX Gas Company LLC Not Less to Michelle Law CNX Gas Company LLC Not Less to Michelle Law CNX Gas Company LLC Not Less to Michelle Law CNX Gas Company LLC Not Less to Michelle Law CNX Gas Company	han 1/8 1799/356 han 1/8 1799/831 han 1/8 1808/84 han 1/8 1800/26 han 1/8 1795/367
James Douglas Campbell CNX Gas Company LLC Robert York Uren CNX Gas Company LLC Pennice Mae Gurley Pennice Mae Gurley CNX Gas Company LLC Rottless T Tiffany May Coker and Micabel D. Goker, w/h CNX Gas Company LLC Not less t Joseph Allen Campbell and Kathryn Ernst Campbell, h/w CNX Gas Company LLC Not less t Dorothy Inone Harcum CNX Gas Company LLC Not less t David Hillrion Campbell and Sheryl L. Campbell, h/w CNX Gas Company LLC Not less t Regina Kay Orfanos and Anthony Orfanos, w/h CNX Gas Company LLC Not less t Michelle Law CNX Gas Company LLC Not less t Tine Law CNX Gas Company LLC Not less t Robin Lynn Campbell Robin Lynn Campbell CNX Gas Company LLC Not less t Robin Lynn Campbell CNX Gas Company LLC Not less t Robin Lynn Campbell CNX Gas Company LLC Not less th Robin Lynn Campbell CNX Gas Company LLC Not less th Robin Lynn Campbell CNX Gas Company LLC Not less th Robin Lynn Campbell CNX Gas Company LLC Not less th Robin Lynn Campbell CNX Gas Company LLC Not less th Robin Lynn Campbell CNX Gas Company LLC Not less th Robin Lynn Campbell CNX Gas Company LLC Not less th Robin Lynn Campbell CNX Gas Company LLC Not less th Robin Lynn Campbell CNX Gas Company LLC Not less th Robin Lynn Campbell CNX Gas Company LLC Not less th Robin Lynn Campbell CNX Gas Company LLC Not less th Robin Lynn Campbell CNX Gas Company LLC Not less th Robin Lynn Campbell CNX Gas Company LLC Not less th CNX Gas Company LLC Not l	han 1/8 1799/356 han 1/8 1799/831 han 1/8 1808/844 han 1/8 1800/26 han 1/8 1795/367 han 1/8 1795/367 han 1/8 1795/367 han 1/8 1796/50
James Douglas Campbell Robert York Uren Robert York Uren Robert York Uren Robert York Uren Pennie Mae Gurley Iffiamy May Coker and Michael D. Coker, w/h Robert York Uren Joseph Allen Campbell and Kathryn Ernst Campbell, h/w Row Koas Company LLC Not less to Dorottly Inne Harcum Row Koas Company LLC Not less to Dorottly Inne Harcum Row Koas Company LLC Not less to Regins Kay Orfanos and Anthony Orfanos, w/h Regins Kay Orfanos and Anthony Orfanos, w/h Row Koas Company LLC Not less to Michelle Law Robin Lynn Campbell Robin Lynn Campbell Robin Lynn Campbell CNX Gas Company LLC Not less to Robin Lynn Campbell CNX Gas Company LLC Not less to Robin Lynn Campbell CNX Gas Company LLC Not less to Robin Lynn Campbell CNX Gas Company LLC Not less to Robin Lynn Campbell CNX Gas Company LLC Not less to Robin Lynn Campbell CNX Gas Company LLC Not less to Robin Lynn Campbell CNX Gas Company LLC Not less to Robin Lynn Campbell CNX Gas Company LLC Not less to Robin Lynn Campbell CNX Gas Company LLC Not less to Robin Lynn Campbell CNX Gas Company LLC Not less to Robin Lynn Campbell Rober Edward Lyn Robin Lynn Campbell Rober Edward Lynn Robin Lynn Cam	han 1/8 1799/355 han 1/8 1799/835 han 1/8 1809/844 han 1/8 1809/84 han 1/8 1800/26 han 1/8 1795/367 han 1/8 1795/367 han 1/8 1795/367 han 1/8 1792/706 han 1/8 1794/197 han 1/8 1794/197
James Douglas Campbell Robert York Uren Pennie Mae Gurley Tiffany May Coker and Micahel D. Coker, w/h Robert Way Company LLC Robert Way Company LLC	han 1/8 1799/356 han 1/8 1799/836 han 1/8 1799/836 han 1/8 1800/844 han 1/8 1800/864 han 1/8 1800/26 han 1/8 1795/86 han 1/8 1795/50 han 1/8 1795/50 han 1/8 1794/197 han 1/8 1794/197 han 1/8 1794/202 han 1/8 1784/202 han 1/8 1788/4202
James Douglas Campbell Robert York Uren Robert York Uren Pennie Mae Gurley Pennie Mae Gurley Rottes to CNX Gas Company LLC Pennie Mae Gurley Rottes to CNX Gas Company LLC Rottes to CNX Gas Company LLC Not less to CNX Gas Company LLC Not less to Dorothly Index Campbell and Kathryn Ernst Campbell, h/w Rottes to Dorothly Index CNX Gas Company LLC Rottes to Dorothly Index CNX Gas Company LLC Not less to CNX Gas Company LLC Not less to CNX Gas Company LLC Rottes to CNX Gas Company LLC Rottes to CNX Gas Company LLC Rottes to CNX Gas Company LLC Not less to CNX Gas Company LLC Rothless to CNX Gas Company LLC Not less to CNX Gas Company LLC Rothin Lynn Campbell Susan Cale Teter and Gary Teter, w/h CNX Gas Company LLC Not less to John Edward Cale CNX Gas Company LLC Not less to Lawyer and Lawyer Lawyer LLC Not less to Lawyer LLC Rottes LLC Karen L. Haught and Jimmie A. Haught, w/h CNX Gas Company LLC Not less to Company LLC Not less to CNX Gas Company L	han 1/8 1799/356 han 1/8 1799/356 han 1/8 1799/351 han 1/8 1800/844 han 1/8 1800/844 han 1/8 1800/84 han 1/8 1795/367 han 1/8 1795/367 han 1/8 1795/367 han 1/8 1795/376 han 1/8 1794/197 han 1/8 1794/197 han 1/8 1794/197 han 1/8 1798/455
James Douglas Campbell Robert York Uren Robert William Uren Uren Uren Uren Uren Uren Uren Uren	han 1/8 1799/356 han 1/8 1799/356 han 1/8 1799/356 han 1/8 1800/26 han 1/8 1800/26 han 1/8 1799/35 han 1/8 1799/35 han 1/8 1799/35 han 1/8 1799/35 han 1/8 1794/197 han 1/8 1794/197 han 1/8 1794/197 han 1/8 1789/455 han 1/8 1789/456 han 1/8 1789/456 han 1/8 1792/696 han 1/8 1792

Page 2065

				Mary Jo Morris	CNX Gas Company LLC	Not less than 1/8	1794/17
				Janet Egland	CNX Gas Company LLC	Not less than 1/8	1804/6
				David Allen Jolliffe and Donna Sue A. Jolliffe, h/w Lisa Ellen May and Gary A. May, w/h	CNX Gas Company LLC	Not less than 1/8	1793/77
				William James Shannon	CNX Gas Company LLC CNX Gas Company LLC	Not less than 1/8 Not less than 1/8	1792/67
	-			Nancy Paulovicks	CNX Gas Company LLC	Not less than 1/8	1800/1
				Robert Owens and Earlene Owens, h/w Mary Ellen Bell	CNX Gas Company LLC	Not less than 1/8	1795/37
				Martha Ann Prince	CNX Gas Company LLC CNX Gas Company LLC	Not less than 1/8 Not less than 1/8	1792/68
				Charles R. Delaney	CNX Gas Company LLC	Not less than 1/8	1792/70
_				Shawn Delaney	CNX Gas Company LLC	Not less than 1/8	1794/1
_				Larry Delaney George William Cummins, Jr.	CNX Gas Company LLC CNX Gas Company LLC	Not less than 1/8	1794/1
				Lee E. Delaney and Shannon Delaney, h/w	CNX Gas Company LLC	Not less than 1/8 Not less than 1/8	1793/1 1794/1
-				Susan D. Delaney	CNX Gas Company LLC	Not less than 1/8	1795/3
				Joseph S. Delaney	CNX Gas Company LLC	Not less than 1/8	1795/4
				Michael S. Delaney and Susan Delaney, h/w Nola Chisler and Charles D. Chisler, w/h	CNX Gas Company LLC	Not less than 1/8	1795/3
				Jay Park and Carolyn S. Park, h/w	CNX Gas Company LLC CNX Gas Company LLC	Not less than 1/8 Not less than 1/8	1792/2 1792/2
				Donna J. Glaspell a/k/a Donna J. Snyder	CNX Gas Company LLC	Not less than 1/8	1792/2
				Debra Lynn Lundgren	CNX Gas Company LLC	Not less than 1/8	1792/7
	-			Cheryl Darlene Fordyce Robert Henderson Fordyce a/k/a Robert H. Fordyce and Patricia A. Fordyce, h/w	CNX Gas Company LLC	Not less than 1/8	1797/4
				Robert Renderson Fordyce a/k/a Robert R. Fordyce and Patricia A. Fordyce, n/w	CNX Gas Company LLC	Not less than 1/8	1797/4
				Martha Sue Cvechko and John M. Cvechko, w/h	CNX Gas Company LLC	Not less than 1/8	1801/1
-				Brenda Lou Painter f/k/a Brenda Lou Henderson	CNX Gas Company LLC	Not less than 1/8	1801/1
				Cheryl Lynn Stout James Michael Cale and Laura W. Cale, h/w	CNX Gas Company LLC CNX Gas Company LLC	Not less than 1/8 Not less than 1/8	1795/3
				John Smith	CNX Gas Company LLC	Not less than 1/8	1795/3 1796/4
				Robert L. Smith a/k/a Bob Smith and Carol Smith, h/w	CNX Gas Company LLC	Not less than 1/8	1796/3
				William M. Smith a/k/a Bill Smith and Ruth C. Smith, h/w	CNX Gas Company LLC	Not less than 1/8	1796/4
				Greg Rowland and Brady Rowland, h/w Carol Neal	CNX Gas Company LLC	Not less than 1/8	1798/6
				William F. Henderson a/k/a Willaim F. Hendeson a/k/a Bill Henderson	CNX Gas Company LLC CNX Gas Company LLC	Not less than 1/8 Not less than 1/8	1798/8 1798/8
				Steve Edward Henderson	CNX Gas Company LLC	Not less than 1/8	1798/6
	-			Mark Dougles Stiles	CNX Gas Company LLC	Not less than 1/8	1813/1
				Mark Douglas Stiles, a/k/a Mark Dougas Stiles Marcia Stiles Batson	CNX Gas Company LLC CNX Gas Company LLC	Not less than 1/8	1814/1
				James Aspinall and Marion Aspinall, h/w	CNX Gas Company LLC	Not less than 1/8 Not less than 1/8	1817/5 1810/5
				Robert S. Elliott	CNX Gas Company LLC	Not less than 1/8	1797/4
				Robert Scott Davis and Jennifer Davis, h/w	CNX Gas Company LLC	Not less than 1/8	1792/4
				Olen Ray Harker Jo Ann Henderson	CNX Gas Company LLC	Not less than 1/8	164/50
				John Gaertner	CNX Gas Company LLC CNX Gas Company LLC	Not less than 1/8 Not less than 1/8	164/50
				Taylor Nicole Best	CNX Gas Company LLC	Not less than 1/8	164/50
	-			Kevin Russell Beasley	CNX Gas Company LLC	Not less than 1/8	164/50
				Magnus Audbjorn Sonofthor Shannon Renee Sutton	CNX Gas Company LLC CNX Gas Company LLC	Not less than 1/8	164/50
				Jessica Bergevine	CNX Gas Company LLC	Not less than 1/8 Not less than 1/8	164/50 164/50
-				Drema L. Howard Arnold Lebron Uren	CNX Gas Company LLC	Fee	1789/72
				Victor A. White	CNX Gas Company LLC CNX Gas Company LLC	Fee Fee	1806/8
				CNX Resource Holding LLC	CNX Gas Company LLC	Fee	1820/49
ct ID	Parcel	Title Opinion QLS	Surface Owner	Grantor, Lessor, etc	Grantee, Lessee, etc	Royalty	Book/Pa
10	1-9-37 1-9-38	203527000	Consol Mining Company LLC	Eastern Associated Coal Corporation	CNX Gas Company LLC	Fee	1267/25
ct ID	Tax Map & Parcel	Title Opinion QLS	Surface Owner	Grantor, Lessor, etc	Grantee, Lessee, etc	Royalty	Book/Pa
		205035000		Donald C. Clovis and Donna P. Clovis, h/w	CNX Gas Company LLC	Not less than 1/8	1732/81
20	1-9-28 1-9-28.2	203033000	Consol Mining Company LLC	III DO VICIO EN DE CINCO EN DE COMO DE COMO ANSIGNA ANOMA DE LA COMO DE COMO D	CHA das company EEC	NOT less than 1/8	17001778900
	1-9-28 1-9-28.2 Tax Map &		Consol Mining Company LLC Surface Owner	Grantor, Lessor, etc		100000000000000000000000000000000000000	
	1-9-28 1-9-28.2 Tax Map & Parcel 1-9-27			Grantor, Lessor, etc Donald C. Clovis and Donna P. Clovis, h/w	Grantee, Lessee, etc	Royalty Not less than 1/8	Book/Pa
et ID	1-9-28 1-9-28.2 Tax Map & Parcel 1-9-27 1-9-28.2	Title Opinion QLS	Surface Owner Consol Mining Company LLC	Donald C. Clovis and Donna P. Clovis, h/w	Grantee, Lessee, etc CNX Gas Company LLC	Royalty Not less than 1/8	Book/Pa 1732/81
et ID	1-9-28 1-9-28.2 Tax Map & Parcel 1-9-27 1-9-28.2	Title Opinion QLS	Surface Owner		Grantee, Lessee, etc	Royalty	Book/Pa 1732/81
t ID	1-9-28 1-9-28.2 Tax Map & Parcel 1-9-27 1-9-28.2 Tax Map &	Title Opinion QLS	Surface Owner Consol Mining Company LLC	Donald C. Clovis and Donna P. Clovis, h/w Grantor, Lessor, etc Joseph Muto	Grantee, Lessee, etc CNX Gas Company LLC	Royalty Not less than 1/8	Book/Pa
t ID	1-9-28 1-9-28.2 Tax Map & Parcel 1-9-27 1-9-28.2 Tax Map & Parcel	Title Opinion QLS # 205035000 Title Opinion QLS #	Surface Owner Consol Mining Company LLC Surface Owner	Donald C. Clovis and Donna P. Clovis, h/w Grantor, Lessor, etc Joseph Muto Milan W. Cikovich, Jr. and Susan K. Cikovich	Grantee, Lessee, etc CNX Gas Company LLC Grantee, Lessee, etc EQT Production Company EQT Production Company	Royalty Not less than 1/8 Royalty Not less than 1/8 Not less than 1/8	Book/Pa 1732/81 Book/Pa 1636/4 1641/45
t ID	1-9-28 1-9-28.2 Tax Map & Parcel 1-9-27 1-9-28.2 Tax Map & Parcel	Title Opinion QLS # 205035000 Title Opinion QLS #	Surface Owner Consol Mining Company LLC Surface Owner	Donald C. Clovis and Donna P. Clovis, h/w Grantor, Lessor, etc Joseph Muto Milan W. Cikovich, Jr. and Susan K. Cikovich Steven E. Hennen	Grantee, Lessee, etc CNX Gas Company LLC Grantee, Lessee, etc EQT Production Company EQT Production Company EQT Production Company	Royalty Not less than 1/8 Royalty Not less than 1/8 Not less than 1/8 Not less than 1/8	Book/Pa 1732/81 Book/Pa 1636/4 1641/45 1629/73
t ID	1-9-28 1-9-28.2 Tax Map & Parcel 1-9-27 1-9-28.2 Tax Map & Parcel	Title Opinion QLS # 205035000 Title Opinion QLS #	Surface Owner Consol Mining Company LLC Surface Owner	Donald C. Clovis and Donna P. Clovis, h/w Grantor, Lessor, etc Joseph Muto Milan W. Cikovich, Jr. and Susan K. Cikovich	Grantee, Lessee, etc CNX Gas Company LLC Grantee, Lessee, etc EQT Production Company EQT Production Company EQT Production Company EQT Production Company	Royalty Not less than 1/8 Royalty Not less than 1/8 Not less than 1/8	Book/Pa 1732/81 Book/Pa 1636/4 1641/45 1629/75 1623/9
t ID	1-9-28 1-9-28.2 Tax Map & Parcel 1-9-27 1-9-28.2 Tax Map & Parcel	Title Opinion QLS # 205035000 Title Opinion QLS #	Surface Owner Consol Mining Company LLC Surface Owner	Donald C. Clovis and Donna P. Clovis, h/w Grantor, Lessor, etc Joseph Muto Milan W. Cikovich, Jr. and Susan K. Cikovich Steven E. Hennen Gregory S. Clark Carl J. Woods Mark A. Clark	Grantee, Lessee, etc CNX Gas Company LLC Grantee, Lessee, etc EQT Production Company	Royalty Not less than 1/8 Royalty Not less than 1/8 Not less than 1/8	Book/Pa 1732/81 Book/Pa 1636/4 1641/45 1629/75 1623/9
t ID	1-9-28 1-9-28.2 Tax Map & Parcel 1-9-27 1-9-28.2 Tax Map & Parcel	Title Opinion QLS # 205035000 Title Opinion QLS #	Surface Owner Consol Mining Company LLC Surface Owner	Donald C. Clovis and Donna P. Clovis, h/w Grantor, Lessor, etc Joseph Muto Milan W. Cikovich, Jr. and Susan K. Cikovich Steven E. Hennen Gregory S. Clark Carl J. Woods Mark A. Clark Beveri Y. A. Tonge	Grantee, Lessee, etc CNX Gas Company LLC Grantee, Lessee, etc EQT Production Company	Royalty Not less than 1/8 Royalty Not less than 1/8	Book/Pa 1732/8: Book/Pa 1636/4 1641/4: 1629/7: 1623/9 1623/9 1623/9
t ID	1-9-28 1-9-28.2 Tax Map & Parcel 1-9-27 1-9-28.2 Tax Map & Parcel	Title Opinion QLS # 205035000 Title Opinion QLS #	Surface Owner Consol Mining Company LLC Surface Owner	Donald C. Clovis and Donna P. Clovis, h/w Grantor, Lessor, etc Joseph Muto Milan W. Cikovich, Jr. and Susan K. Cikovich Steven E. Hennen Gregory S. Clark Carl J. Woods Mark A. Clark Beveriy A. Tonge Wanda Lee Shaffer	Grantee, Lessee, etc CNX Gas Company LLC Grantee, Lessee, etc EQT Production Company	Royalty	Book/Ps 1732/8: Book/Ps 1636/4 1641/45 1629/7: 1623/9 1623/9 1623/9
t ID	1-9-28 1-9-28.2 Tax Map & Parcel 1-9-27 1-9-28.2 Tax Map & Parcel	Title Opinion QLS # 205035000 Title Opinion QLS #	Surface Owner Consol Mining Company LLC Surface Owner	Donald C. Clovis and Donna P. Clovis, h/w Grantor, Lessor, etc Joseph Muto Milan W. Cikovich, Jr. and Susan K. Cikovich Steven E. Hennen Gregory S. Clark Carl J. Woods Mark A. Clark Beveriy A. Tonge Wanda Lee Shaffer Denzil L. Hennen and Bonnie L. Hennen, h/w Eugene D. Hennen	Grantee, Lessee, etc CNX Gas Company LLC Grantee, Lessee, etc EQT Production Company	Royalty Not less than 1/8 Royalty Not less than 1/8	Book/Pt 1732/8 Book/Pt 1636/4 1641/4 1629/7 1623/9 1623/9 1623/7
t ID	1-9-28 1-9-28.2 Tax Map & Parcel 1-9-27 1-9-28.2 Tax Map & Parcel	Title Opinion QLS # 205035000 Title Opinion QLS #	Surface Owner Consol Mining Company LLC Surface Owner	Donald C. Clovis and Donna P. Clovis, h/w Grantor, Lessar, etc Joseph Muto Milan W. Cikovich, Jr. and Susan K. Cikovich Steven E. Hennen Gregory S. Clark Carl J. Woods Mark A. Clark Beverly A. Tonge Wanda tee Shaffer Denzil L. Hennen and Bonnie L. Hennen, h/w Eugene D. Hennen Nancy K. Haddix	Grantee, Lessee, etc CNX Gas Company LLC Grantee, Lessee, etc EQ1 Production Company	Royalty Not less than 1/8 Royalty Not less than 1/8	Book/Pt 1732/8 Book/Pt 1636/4 1641/4 1629/7 1623/9 1623/9 1623/1 1623/1 1622/4 1622/4
t ID	1-9-28 1-9-28.2 Tax Map & Parcel 1-9-27 1-9-28.2 Tax Map & Parcel	Title Opinion QLS # 205035000 Title Opinion QLS #	Surface Owner Consol Mining Company LLC Surface Owner	Donald C. Clovis and Donna P. Clovis, h/w Grantor, Lessor, etc Joseph Muto Milan W. Cikovich, Jr. and Susan K. Cikovich Steven E. Hennen Gregory S. Clark Carl J. Woods Mark A. Clark Beverly A. Tonge Wanda Lee Shaffer Denzil L. Hennen and Bonnie L. Hennen, h/w Eugene D. Hennen Nancy K. Haddix Carolyn S. Moore and James E. Moore, w/h	Grantee, Lessee, etc CNX Gas Company LLC Grantee, Lessee, etc EQT Production Company	Royalty Not less than 1/8 Royalty Not less than 1/8	Book/Ps 1732/8 Book/Ps 1636/4 1641/4 1623/9 1623/9 1623/9 1622/4 1622/4 1622/4
t ID	1-9-28 1-9-28.2 Tax Map & Parcel 1-9-27 1-9-28.2 Tax Map & Parcel	Title Opinion QLS # 205035000 Title Opinion QLS #	Surface Owner Consol Mining Company LLC Surface Owner	Donald C. Clovis and Donna P. Clovis, h/w Grantor, Lessor, etc Joseph Muto Milan W. Cikovich, Jr. and Susan K. Cikovich Steven E. Hennen Gregory S. Clark Carl J. Woods Mark A. Clark Beveriy A. Tonge Wanda Lee Shaffer Denzil L. Hennen and Bonnie L. Hennen, h/w Eugene D. Hennen Nancy K. Haddix Carolyn S. Moore and James E. Moore, w/h Charlie Fudge	Grantee, Lessee, etc CNX Gas Company LLC Grantee, Lessee, etc EQT Production Company	Royalty Not less than 1/8 Royalty Not less than 1/8	Book/P: 1732/8 Book/P: 1636/A: 1641/4: 1623/9: 1623/9: 1623/9: 1623/9: 1622/4: 1622/4: 1622/4: 1622/4:
t ID	1-9-28 1-9-28.2 Tax Map & Parcel 1-9-27 1-9-28.2 Tax Map & Parcel	Title Opinion QLS # 205035000 Title Opinion QLS #	Surface Owner Consol Mining Company LLC Surface Owner	Donald C. Clovis and Donna P. Clovis, h/w Grantor, Lessor, etc Joseph Muto Milan W. Cikovich, Jr. and Susan K. Cikovich Steven E. Hennen Gregory S. Clark Carl J. Woods Mark A. Clark Beveriy A. Tonge Wanda Lee Shaffer Denzil I. Hennen and Bonnie L. Hennen, h/w Eugene D. Hennen Nancy K. Haddix Carolyn S. Moore and James E. Moore, w/h Charile rudge Mary Sargent Hennen Mary Sargent Hennen Belinda T. Shriver and Chalres C. Shriver, w/h	Grantee, Lessee, etc CNX Gas Company LLC Grantee, Lessee, etc EQT Production Company	Royalty Not less than 1/8 Royalty Not less than 1/8	Book/P: 1732/8 Book/P: 1636/4 1641/4 1629/7 1623/9 1629/7 1623/9 1629/7 1623/4 1630
ID.	1-9-28 1-9-28.2 Tax Map & Parcel 1-9-27 1-9-28.2 Tax Map & Parcel	Title Opinion QLS # 205035000 Title Opinion QLS #	Surface Owner Consol Mining Company LLC Surface Owner	Grantor, Lessor, etc Joseph Muto Milan W, Cikovich, Jr. and Susan K. Cikovich Steven E. Hennen Gregory S. Clark Carl J. Woods Mark A. Clark Beverly A. Tonge Wanda Lee Shaffer Denzil L. Hennen and Bonnie L. Hennen, h/w Eugene D. Hennen Nancy K. Haddix Carolyn S. Moore and James E. Moore, w/h Charlie Fudge Mary Sargent Hennen Belinda T. Shriver and Chalres C. Shriver, w/h Donna K. Wickham	Grantee, Lessee, etc CNX Gas Company LLC Grantee, Lessee, etc EQT Production Company	Royalty Not less than 1/8 Royalty Not less than 1/8	Book/Pt 1732/8 Book/Pt 1536/8 1536/14 1629/7 1623/3 1623/3 1623/4 1622/4 1622/4 1622/4 1622/4 1622/4 1622/4 1622/4 1622/4
t ID	1-9-28 1-9-28.2 Tax Map & Parcel 1-9-27 1-9-28.2 Tax Map & Parcel	Title Opinion QLS # 205035000 Title Opinion QLS #	Surface Owner Consol Mining Company LLC Surface Owner	Donald C. Clovis and Donna P. Clovis, h/w Grantor, Lessor, etc Joseph Muto Milan W. Cikovich, Jr. and Susan K. Cikovich Steven E. Hennen Gregory S. Clark Carl J. Woods Mark A. Clark Beveriy A. Tonge Wanda Lee Shaffer Denzil L. Hennen and Bonnie L. Hennen, h/w Eugene D. Hennen Nancy K. Haddix Carolyn S. Moore and James E. Moore, w/h Charlie Fudge Mary Sargent Hennen Belinda T. Shriver and Chalres C. Shriver, w/h Donna K. Wickham Denise Mitchell	Grantee, Lessee, etc CNX Gas Company LLC Grantee, Lessee, etc EQT Production Company	Royalty Not less than 1/8 Royalty Not less than 1/8	Book/Ps 1732/8 Book/Ps 1636/4 1641/4 1629/7 1623/9 1623/9 1622/4 1622/4 1625/1 1625/7 1625/7 1625/7 1625/7
t ID	1-9-28 1-9-28.2 Tax Map & Parcel 1-9-27 1-9-28.2 Tax Map & Parcel	Title Opinion QLS # 205035000 Title Opinion QLS #	Surface Owner Consol Mining Company LLC Surface Owner	Grantor, Lessor, etc Joseph Muto Milan W, Cikovich, Jr. and Susan K. Cikovich Steven E. Hennen Gregory S. Clark Carl J. Woods Mark A. Clark Beverly A. Tonge Wanda Lee Shaffer Denzil L. Hennen and Bonnie L. Hennen, h/w Eugene D. Hennen Nancy K. Haddix Carolyn S. Moore and James E. Moore, w/h Charlie Fudge Mary Sargent Hennen Belinda T. Shriver and Chalres C. Shriver, w/h Donna K. Wickham	Grantee, Lessee, etc CNX Gas Company LLC Grantee, Lessee, etc EQI Production Company	Royalty Not less than 1/8 Royalty Not less than 1/8	Book/Ps 1732/8 Book/Ps 1636/4 1636/4 1629/7/1 1622/9 1622/9 1622/4
t ID	1-9-28 1-9-28.2 Tax Map & Parcel 1-9-27 1-9-28.2 Tax Map & Parcel	Title Opinion QLS # 205035000 Title Opinion QLS #	Surface Owner Consol Mining Company LLC Surface Owner	Grantor, Lessor, etc Joseph Muto Milan W, Cikovich, Jr. and Susan K. Cikovich Steven E. Hennen Gregory S. Clark Carl J. Woods Mark A. Clark Beverly A. Tonge Wanda Lee Shaffer Denzil L. Hennen and Bonnie L. Hennen, h/w Eugene D. Hennen Nancy K. Haddix Carolyn S. Moore and James E. Moore, w/h Chaffer Lorge Many Sargent Hennen Belinda T. Shriver and Chafres C. Shriver, w/h Donna K. Wickham Denise Mitchell Marjork Woods White James R. Hennen, Jr. Judy Kay Marshall and Graham Marshall, h/w	Grantee, Lessee, etc CNX Gas Company LLC Grantee, Lessee, etc EQT Production Company	Royalty Not less than 1/8 Royalty Not less than 1/8	Book/P: 1732/8 Book/P: 1636/P: 1636/P: 1641/4: 1629/7: 1623/3: 1623/3: 1623/9: 1623/9: 1623/9: 1623/9: 1623/9: 1623/9: 1623/9: 1623/9: 1623/9: 1623/9: 1623/9: 1623/9: 1623/9: 1623/9: 1623/9: 1623/9: 1623/9: 1623/9: 1623/9: 1629/7: 1629/7: 1629/7: 1629/7:
t ID	1-9-28 1-9-28.2 Tax Map & Parcel 1-9-27 1-9-28.2 Tax Map & Parcel	Title Opinion QLS # 205035000 Title Opinion QLS #	Surface Owner Consol Mining Company LLC Surface Owner	Grantor, Lessor, etc Grantor, Lessor, etc Joseph Muto Milan W. Cikovich, Jr. and Susan K. Cikovich Steven E. Hennen Gregory S. Clark Carl J. Woods Mark A. Clark Beverly A. Tonge Wands Lee Shaffer Denzil I. Hennen and Bonnie L. Hennen, h/w Eugene D. Hennen Nancy K. Haddix Carolyn S. Moore and James E. Moore, w/h Charlie Fudge Mary Sargent Hennen Belinda T. Shriver and Chalres C. Shriver, w/h Donna K. Wickham Denise Mitchell Marjorie Woods White James R. Hennen, Jr. Judy Kay Marshall and Graham Marshall, h/w Mary Virginia Davis	Grantee, Lessee, etc CNX Gas Company LLC Grantee, Lessee, etc EQT Production Company	Royalty Not less than 1/8 Royalty Not less than 1/8	Book/Ps 1732/8: Book/Ps 1636/Ps 1636/Ps 1636/Ps 1636/Ps 1629/Ps 1629/Ps 1623/9 1623/9 1623/9 1623/9 1622/4 1622/4 1622/4 1622/7 1629/Ps 1629/Ps 1629/Ps 1629/Ps 1629/Ps 1629/Ps
t ID	1-9-28 1-9-28.2 Tax Map & Parcel 1-9-27 1-9-28.2 Tax Map & Parcel	Title Opinion QLS # 205035000 Title Opinion QLS #	Surface Owner Consol Mining Company LLC Surface Owner	Grantor, Lessor, etc Joseph Muto Milan W, Cikovich, Jr. and Susan K. Cikovich Steven E. Hennen Gregory S. Clark Carl J. Woods Mark A. Clark Beverly A. Tonge Wanda Lee Shaffer Denzil L. Hennen and Bonnie L. Hennen, h/w Eugene D. Hennen Nancy K. Haddix Carolyn S. Moore and James E. Moore, w/h Chaffer Lorge Many Sargent Hennen Belinda T. Shriver and Chafres C. Shriver, w/h Donna K. Wickham Denise Mitchell Marjork Woods White James R. Hennen, Jr. Judy Kay Marshall and Graham Marshall, h/w	Grantee, Lessee, etc CNX Gas Company LLC Grantee, Lessee, etc EQT Production Company	Royalty Not less than 1/8 Royalty Not less than 1/8	Book/Ps 1732/8: Book/Ps 1636/Ps 1636/Ps 1636/Ps 1636/Ps 1629/Ps 1629/Ps 1623/9 1623/9 1623/9 1623/9 1622/4 1622/4 1622/4 1622/7 1629/Ps 1629/Ps 1629/Ps 1629/Ps 1629/Ps 1629/Ps
t ID	1-9-28 1-9-28.2 Tax Map & Parcel 1-9-27 1-9-28.2 Tax Map & Parcel	Title Opinion QLS # 205035000 Title Opinion QLS #	Surface Owner Consol Mining Company LLC Surface Owner	Grantor, Lessor, etc Grantor, Lessor, etc Joseph Muto Milan W. Cikovich, Jr. and Susan K. Cikovich Steven E. Hennen Gregory S. Clark Carl J. Woods Mark A. Clark Beverly A. Tonge Wands Lee Shaffer Denzil I. Hennen and Bonnie L. Hennen, h/w Eugene D. Hennen Nancy K. Haddix Carolyn S. Moore and James E. Moore, w/h Charlie Fudge Mary Sargent Hennen Belinda T. Shriver and Chalres C. Shriver, w/h Donna K. Wickham Denise Mitchell Marjorie Woods White James R. Hennen, Jr. Judy Kay Marshall and Graham Marshall, h/w Mary Virginia Davis	Grantee, Lessee, etc CNX Gas Company LLC Grantee, Lessee, etc EQT Production Company	Royalty Not less than 1/8 Royalty Not less than 1/8	Book/Ps 1732/8: Book/Ps 1636/4: 1641/4: 1629/7: 1623/9: 1623/9: 1623/9: 1623/9: 1622/4: 1622/4: 1622/4: 1622/4: 1622/4: 1622/4: 1622/4: 1629/7: 1629
t ID	1-9-28 1-9-28.2 Tax Map & Parcel 1-9-27 1-9-28.2 Tax Map & Parcel	Title Opinion QLS # 205035000 Title Opinion QLS #	Surface Owner Consol Mining Company LLC Surface Owner	Grantor, Lessor, etc Joseph Muto Millan W. Cikovich, Jr. and Susan K. Cikovich Steven E. Hennen Gregory S. Clark Carl J. Woods Mark A. Clark Beverly A. Tonge Wanda Lee Shaffer Denzil L. Hennen and Bonnie L. Hennen, h/w Eugene D. Hennen Nancy K. Haddix Carolyn S. Moore and James E. Moore, w/h Charlie Fudge Mary Sargent Hennen Belinda T. Shriver and Chalres C. Shriver, w/h Donna K. Wickham Denise Mitchell Marjork Woods White James R. Hennen, Jr. Judy Kay Marshall and Graham Marshall, h/w Mary Virginia Davis ECI Production Company	Grantee, Lessee, etc CNX Gas Company LLC Grantee, Lessee, etc EQT Production Company	Royalty Not less than 1/8 Royalty Not less than 1/8	Book/Pa 1732/8i Book/Pa 1732/8i Book/Pa 1636/4 1629/7i 1623/9 1623/9 1623/9 1622/44 1622/44 1622/44 1622/45 1623/16 1629/7i 1639/17 1639/17 1647/86 1559/17 1647/86
t ID	1-9-28 1-9-28.2 Tax Map & Parcel 1-9-27 1-9-28.2 Tax Map & Parcel	Title Opinion QLS # 205035000 Title Opinion QLS #	Surface Owner Consol Mining Company LLC Surface Owner	Grantor, Lessor, etc Joseph Muto Millan W. Cikovich, Jr. and Susan K. Cikovich Steven E. Hennen Gregory S. Clark Carl J. Woods Mark A. Clark Beveriy A. Tonge Wanda Lee Shaffer Denzil L. Hennen and Bonnie L. Hennen, h/w Eugene D. Hennen Nancy K. Haddix Carolyn S. Moore and James E. Moore, w/h Charlie Fudge Mary Sargent Hennen Belinda T. Shriver and Chalres C. Shriver, w/h Donna K. Wicksham Denise Mitchell Marjorke Woods White James R. Hennen, Jr. Jouly Kay Marshall and Graham Marshall, h/w Mary Vinginia Davis CQI Production Company Donna R. Hennen Donna R. Hennen Donna R. Hennen Mary Vinginia Davis CQI Production Company Donna R. Hennen Donna R. Hennen	Grantee, Lessee, etc CNX Gas Company LLC Grantee, Lessee, etc EQT Production Company EQT Production EQT Prod	Royalty Not less than 1/8 Royalty Not less than 1/8 Assignment	Book/Ps 1732/si Book/Ps 1332/si 1636/4 1629/7: 1629/7: 1623/9 1623/9 1623/9 1623/9 1622/4*
t ID	1-9-28 1-9-28.2 Tax Map & Parcel 1-9-27 1-9-28.2 Tax Map & Parcel	Title Opinion QLS # 205035000 Title Opinion QLS #	Surface Owner Consol Mining Company LLC Surface Owner	Grantor, Lessor, etc Grantor, Lessor, etc Joseph Muto Milan W. Cikovich, Jr. and Susan K. Cikovich Steven E. Hennen Gregory S. Clark Carl J. Woods Mark A. Clark Beverly A. Tonge Wanda Lee Shaffer Denzil L. Hennen and Bonnie L. Hennen, h/w Eugene D. Hennen Mancy K. Haddix Carolyn S. Moore and James E. Moore, w/h Charlie Fudge Mary Sargent Hennen Belinda T. Shriver and Chalres C. Shriver, w/h Donna K. Wickham Denise Mitchell Marjorie Woods White James R. Hennen, Jr. Judy Kay Marshall and Graham Marshall, h/w Mary Viginia Davis ECT Froduction Company Donna R. Hennen WoG Lesseng, LLC Betty Short	Grantee, Lessee, etc CRX Gas Company LLC Grantee, Lessee, etc EQT Production Company EQT Production Expany EQT Production E	Royalty	Book/Pa 1732/81 1636/Pa 1636/Pa 1636/Pa 1636/Pa 1629/Pi
t ID	1-9-28 1-9-28.2 Tax Map & Parcel 1-9-27 1-9-28.2 Tax Map & Parcel	Title Opinion QLS # 205035000 Title Opinion QLS #	Surface Owner Consol Mining Company LLC Surface Owner	Grantor, Lessor, etc Joseph Muto Millan W. Cikovich, Jr. and Susan K. Cikovich Steven E. Hennen Gregory S. Clark Carl J. Woods Mark A. Clark Beveriy A. Tonge Wanda Lee Shaffer Denzil L. Hennen and Bonnie L. Hennen, h/w Eugene D. Hennen Nancy K. Haddix Carolyn S. Moore and James E. Moore, w/h Charlie Fudge Mary Sargent Hennen Belinda T. Shriver and Chalres C. Shriver, w/h Donna K. Wicksham Denise Mitchell Marjorke Woods White James R. Hennen, Jr. Jouly Kay Marshall and Graham Marshall, h/w Mary Vinginia Davis CQI Production Company Donna R. Hennen Donna R. Hennen Donna R. Hennen Mary Vinginia Davis CQI Production Company Donna R. Hennen Donna R. Hennen	Grantee, Lessee, etc CNX Gas Company LLC Grantee, Lessee, etc EQT Production Company EQT Production Expany EQ	Royalty Not less than 1/8 Royalty Not less than 1/8 Less than 1/8 Not less than 1/8 Not less than 1/8 Not less than 1/8	Book/Pa 1732/6i Book/Pa 1732/6i 1636/4 1641/41 1629/7i 1623/9 1623/9 1623/9 1623/9 1622/44 1622/44 1622/44 1629/7i
t ID	1-9-28 1-9-28.2 Tax Map & Parcel 1-9-27 1-9-28.2 Tax Map & Parcel	Title Opinion QLS # 205035000 Title Opinion QLS #	Surface Owner Consol Mining Company LLC Surface Owner	Grantor, Lessar, etc Joseph Muto Millan W. Cikovich, Jr. and Susan K. Cikovich Steven E. Hennen Gregory S. Clark Carl J. Woods Mark A. Clark Beveri Y. A. Tong Wanda Lee Shaffer Denzil L. Hennen and Bonnie L. Hennen, h/w Eugene D. Hennen Nancy K. Haddix Carolyn S. Moore and James E. Moore, w/h Charlie Fudge Many Sargent Hennen Belinda T. Shriver and Charles C. Shriver, w/h Donna K. Wickham Denise Mitchell Maryorie Woods White James R. Hennen, Jr. Judy Kay Marshall and Graham Marshall, h/w Mary Virginia Davis GCI Production Company Donna R. Hennen WGG Lesseing, LLC Betty Short Don Fordyce Mildred Louise Walton Linds S. Sansone and Charles F. Sansone, w/h Mildred Louise Walton Linds S. Sansone and Charles F. Sansone, w/h	Grantee, Lessee, etc CNX Gas Company LLC Grantee, Lessee, etc EQT Production Company EQT Production EQT P	Royalty	Book/Pa 1732/81 1636/Pa 1636/Pa 1636/Pa 1641/45 1629/75 1629/76 1630/43 1622/45 162
t ID	1-9-28 1-9-28.2 Tax Map & Parcel 1-9-27 1-9-28.2 Tax Map & Parcel	Title Opinion QLS # 205035000 Title Opinion QLS #	Surface Owner Consol Mining Company LLC Surface Owner	Grantor, Lessor, etc Joseph Muto Milan W, Cikovich, Jr. and Susan K. Cikovich Steven E. Hennen Gregory S. Clark Carl J. Woods Mark A. Clark Beverly A. Tonge Wanda Lee Shaffer Denzil L. Hennen and Bonnie L. Hennen, h/w Eugene D. Hennen Nancy K. Haddix Carolyn S. Moore and James E. Moore, w/h Charlie Fudge Mary Sargent Hennen Belinda T. Shriver and Chalres C. Shriver, w/h Donna K. Wickham Denise Mitchell Marjorie Woods White James R. Hennen, Jr. Judy kay Marshall and Graham Marshall, h/w Mary Virginia Davis EQT Production Company Donna R. Hennen WOG Lesseing, LLC Betty Short Don Fordvee Mildred Louise Walton Mildred Louise Walton Mildred Louise Walton Linda S. Sansone and Charles F. Sansone, w/h Karen S. Gray	Grantee, Lessee, etc CNX Gas Company LLC Grantee, Lessee, etc EQI Production Company EQI Production Expany EQI Production	Royalty Not less than 1/8	Book/Pa 1732/81 1636/Pa 1636/Pa 1636/Pa 1636/Pa 1639/Pa 1629/Pi 1639/12 1649/Pi 1659/Pi 1659/Pi 1659/Pi 1659/Pi 1659/Pi 1659/Pi 1659/Pi
t ID	1-9-28 1-9-28.2 Tax Map & Parcel 1-9-27 1-9-28.2 Tax Map & Parcel	Title Opinion QLS # 205035000 Title Opinion QLS #	Surface Owner Consol Mining Company LLC Surface Owner	Grantor, Lessar, etc Joseph Muto Milan W. Cikovich, Jr. and Susan K. Cikovich Steven E. Hennen Gregory S. Clark Carl J. Woods Mark A. Clark Beveri P. A. Tonge Wanda Lee Shaffer Denzil L. Hennen and Bonnie L. Hennen, h/w Eugene D. Hennen Nancy K. Haddix Carolyn S. Moore and James E. Moore, w/h Charlie Fudge Mary Sargent Hennen Beilinda T. Shriver and Challes G. Shriver, w/h Donna K. Wickham Denise Mitchell Marjorie Woods White James R. Hennen, Jr. Judy Kay Marshall and Graham Marshall, h/w Mary Virginia Davis EQT Production Company Donna R. Hennen WGG Lesseing, LLC Betty Short Don Fordyee Mildred Louise Walton Linda S. Sansone and Charles F. Sansone, w/h Karen S. Gray Helene M. Muetzel	Grantee, Lessee, etc CNX Gas Company LLC Grantee, Lessee, etc Grantee, Lessee, etc EQT Production Company EQT Production Expany	Royalty Not less than 1/8 Royalty Not less than 1/8	Book/Pa 1732/81 Book/Pa 1636/Pa 1636/Pa 1636/Pa 1629/76 1629/76 1633/91 1629/76 1637/91 1637/91 1637/91 1637/91 1647/71 1647/72 1647/71 1647/72 1647/71 1647/72 1657/72 1657/72 1657/72
t ID	1-9-28 1-9-28.2 Tax Map & Parcel 1-9-27 1-9-28.2 Tax Map & Parcel	Title Opinion QLS # 205035000 Title Opinion QLS #	Surface Owner Consol Mining Company LLC Surface Owner	Grantor, Lessar, etc Joseph Muto Milan W. Cikovich, Jr. and Susan K. Cikovich Steven E. Hennen Gregory S. Clark Carl J. Woods Mark A. Clark Beveri P. A. Tonge Wanda Lee Shaffer Denzil L. Hennen and Bonnie L. Hennen, h/w Eugene D. Hennen Nancy K. Haddix Carolyn S. Moore and James E. Moore, w/h Charlie Fudge Mary Sargent Hennen Belinda T. Shriver and Chalres C. Shriver, w/h Donna K. Wickham Denise Mitchell Marjorie Woods White James R. Hennen, Jr. Judy Kay Marshall and Graham Marshall, h/w Mary Virginia Davis EQT Production Company Donna R. Hennen WGG Leaseing, LLC Betty Short Don Fordyee Mildred Louise Walton Linda S. Sansone and Charles F. Sansone, w/h Karen S. Gray Helene M. Muetzel Cecil Hennen Roger L. Pratt	Grantee, Lessee, etc CNX Gas Company LLC Grantee, Lessee, etc EQT Production Company EQT Production EQT P	Royalty	Book/Pa 1732/81 Book/Pa 1732/81 Book/Pa 1636/4 1629/74 1629/74 1629/74 1629/74 1629/74 1629/74 1629/74 1629/74 1629/74 1629/75 1639/17 1647/72 1639/17 1647/72 1639/77 1639/77 1639/77 1639/77 1639/77 1639/77
et ID	1-9-28 1-9-28.2 Tax Map & Parcel 1-9-27 1-9-28.2 Tax Map & Parcel	Title Opinion QLS # 205035000 Title Opinion QLS #	Surface Owner Consol Mining Company LLC Surface Owner	Grantor, Lessor, etc Joseph Muto Milan W. Cikovich, Jr. and Susan K. Cikovich Steven E. Hennen Gregory S. Clark Carl J. Woods Mark A. Clark Beverly A. Tonge Wanda Lee Shaffer Denzil L. Hennen and Bonnie L. Hennen, h/w Eugene D. Hennen Nenry K. Haddix Carolyn S. Moore and James E. Moore, w/h Charler Fudge Mary Sargent Hennen Beilnda T. Shriver and Chalres C. Shriver, w/h Donna K. Wickham Denise Mitchell Marjorie Woods White James R. Hennen, Jr. Judy Kay Marshall and Graham Marshall, h/w Mary Virginia Davis CGI Production Company Donna R. Hennen Donna R. Hennen Donna R. Hennen Milan W. Glkovich J. F., Individually and as Trustee of the Amended and Restated Milan W. Cikovich, Jr., Individually and as Trustee of the Amended and Restated Milan W. Cikovich, Jr., Individually and as Trustee of the Amended and Restated Milan W. Cikovich, Jr., Individually and as Trustee of the Amended and Restated Milan W. Cikovich, Jr., Individually and as Trustee of the Amended and Restated Milan W. Cikovich, Jr., Individually and as Trustee of the Amended and Restated Milan W. Cikovich, Jr., Individually and as Trustee of the Amended and Restated Milan W. Cikovich, Jr., Individually and as Trustee of the Amended and Restated Milan W. Cikovich Testamentary Trust F/B/O Francine R. Cikovich, and Christine	Grantee, Lessee, etc CNX Gas Company LLC Grantee, Lessee, etc Grantee, Lessee, etc EQT Production Company EQT Production Expany	Royalty Not less than 1/8 Royalty Not less than 1/8	Book/Ps 1732/8: Book/Ps 1336/4 1641/4: 1629/7: 1629/7: 1629/7: 1633/9 1629/7: 1633/9: 1629/7: 1637/9: 1637/9: 1637/9: 1637/1629/7: 1639/9
et ID	1-9-28 1-9-28.2 Tax Map & Parcel 1-9-27 1-9-28.2 Tax Map & Parcel	Title Opinion QLS # 205035000 Title Opinion QLS #	Surface Owner Consol Mining Company LLC Surface Owner	Grantor, Lessor, etc Joseph Muto Milan W. Cikovich, Jr. and Susan K. Cikovich Steven E. Hennen Gregory S. Clark Carl J. Woods Mark A. Clark Beverly A. Tonge Wanda Lee Shaffer Denzil L. Hennen and Bonnie L. Hennen, h/w Eugene D. Hennen Nancy K. Haddix Carolyn S. Moore and James E. Moore, w/h Charler Fudge Mary Sargent Hennen Belinda T. Shriver and Chalres C. Shriver, w/h Donna K. Wickham Denise Mitchell Marjorie Woods White James R. Hennen, Jr. Judy Kay Marshall and Graham Marshall, h/w Mary Virginia Devis CGI Production Company Donna R. Hennen Donna R. Hennen Midded Louise Walton Linda S. Sansone and Charles F. Sansone, w/h Karen S. Gray Helene M. Muetzel Cecil Hennen Middred Louise Walton Linda S. Sansone and Charles F. Sansone, w/h Karen S. Gray Helene M. Muetzel Cecil Hennen Milan W. Cikovich, Jr., inclividually and as Trustee of the Amended and Restated Milan W. Cikovich Testamentary Trust F/B/O Francine R. Cikovich, and Christine Milan W. Cikovich Testamentary Trust F/B/O Francine R. Cikovich, and Christine Michelle Park, individually and as Trustee of the Amended and Restated Milan W. Cikovich Testamentary Trust F/B/O Francine R. Cikovich, And Christine Michelle Park, individually and as Trustee of the Amended and Restated Milan W. Cikovich Testamentary Trust F/B/O Francine R. Cikovich, And Christine Michelle Park, individually and as Trustee of the Amended and Restated Milan W. Cikovich Testamentary Trust F/B/O Francine R. Cikovich	Grantee, Lessee, etc CNX Gas Company LLC Grantee, Lessee, etc Grantee, Lessee, etc EQT Production Company EQT Production Expany EQT Production EQT Productio	Royalty Not less than 1/8 Royalty Not less than 1/8	Book/Pa 1732/8i Book/Pa 1732/8i 1636/4 1640/174 1629/77 1623/9 1629/74 1623/9 1629/74 1629/74 1629/74 1629/74 1629/75 1629/74 1629/75 1629
et ID	1-9-28 1-9-28.2 Tax Map & Parcel 1-9-27 1-9-28.2 Tax Map & Parcel	Title Opinion QLS # 205035000 Title Opinion QLS #	Surface Owner Consol Mining Company LLC Surface Owner	Grantor, Lessor, etc Joseph Muto Milan W. Cikovich, Jr. and Susan K. Cikovich Steven E. Hennen Gregory S. Clark Carl J. Woods Mark A. Clark Beveri Y. A. Tonge Wanda Lee Shaffer Denzil L. Hennen and Bonnie L. Hennen, h/w Eugene D. Hennen Nancy K. Haddix Carolyn S. Moore and James E. Moore, w/h Charlie Fudge Mary Sargent Hennen Beilnda T. Shriver and Chalres C. Shriver, w/h Donna K. Wickham Denise Mitchell James R. Hennen, Jr. Judy kay Marshall and Graham Marshall, h/w Mary Virginia Davis CIQ Production Company Donna R. Hennen WGG Lesseing, LLC Betty Short Don Fordye Mildred Louise Walton Linda S. Sansone and Charles F. Sansone, w/h Karen S. Gray Helene M. Muetzal Cecil Hennen Roger L. Pratt Milan W. Cikovich, Jr., inclividually and as Trustee of the Amended and Restated Milan W. Cikovich Testamentary Trust F/B/O Francine R. Cikovich Melissa Ann Hennen (Milos) Estamentary Trust F/B/O Francine R. Cikovich Milsa Nan (Klovich) Testamentary Trust F/B/O Francine R. Cikovich Milsa Sansene and Charlese F. Sransone, R. Cikovich Testamentary Trust F/B/O Francine R. Cikovich Testamentary Trust F/B/O Francine R. Cikovich Testamentary Trust F/B/O Francine R. Cikovich Melissa Ann Hennen Limbaugh (Milos)	Grantee, Lessee, etc CNX Gas Company LLC Grantee, Lessee, etc EQT Production Company EQT Production Expany EQT Production Expany EQT Production EQT Producti	Royalty Not less than 1/8 Royalty Not less than 1/8	Book/Pa 1732/81 Book/Pa 1536/4 1541/4 1529/75 1529/76 1523/91 1523/91 1523/91 1523/91 1523/91 1523/91 1524/71 1529/71 1529/71 1529/71 1529/71 1529/71 1529/71 1529/71 1529/71 1529/71 1529/71 1529/71 1529/72 1529/
t ID	1-9-28 1-9-28.2 Tax Map & Parcel 1-9-27 1-9-28.2 Tax Map & Parcel	Title Opinion QLS # 205035000 Title Opinion QLS #	Surface Owner Consol Mining Company LLC Surface Owner	Grantor, Lessor, etc Joseph Muto Milan W, Cikovich, Jr. and Susan K. Cikovich Steven E. Hennen Gregory S. Clark Carl J. Woods Mark A. Clark Beverly A. Tonge Wanda Lee Shaffer Denzil L. Hennen and Bonnie L. Hennen, h/w Eugene D. Hennen Mancy K. Haddix Carolyn S. Moore and James E. Moore, w/h Charlie Fudge Mary Sagrent Hennen Belinda T. Shriver and Chalres C. Shriver, w/h Donna K. Wickham Denise Mitchell Marjorie Woods White James R. Hennen, Jr. Judy Kay Marshall and Graham Marshall, h/w Mary Viginia Davis ECT Froduction Company Donna R. Hennen WOG Lessening LLC Betty Short Don Fordive Mildred Louise Walton Linda S. Sansone and Charles F. Sansone, w/h Karen S. Gray Helene M. Muetzel Cecil Hennen Roger L. Prett Milan W. Cikovich, Jr., individually and as Trustee of the Amended and Restated Milan W. Cikovich, Jr., individually and as Trustee of the Amended and Restated Milan W. Cikovich Testamentary Trust F/B/O Francine R. Cikovich Milan W. Cikovich Testamentary Trust F/B/O Francine R. Cikovich Milan W. Cikovich Testamentary Trust F/B/O Francine R. Cikovich Milan W. Cikovich Testamentary Trust F/B/O Francine R. Cikovich Milan W. Cikovich Testamentary Trust F/B/O Francine R. Cikovich Milan W. Cikovich Testamentary Trust F/B/O Francine R. Cikovich Milan W. Cikovich Testamentary Trust F/B/O Francine R. Cikovich Melissa Ann Hennen Limbaugh Three Rivers Royalty II, LLC	Grantee, Lessee, etc CNX Gas Company LLC Grantee, Lessee, etc Grantee, Lessee, etc EQT Production Company EQT Production Expany EQT	Royalty Not less than 1/8 Royalty Not less than 1/8	Book/Pa 1732/81 Book/Pa 1636/4 1641/45 1629/75 1629/76 1629/76 1630/43 1622/45 1622
t ID	1-9-28 1-9-28.2 Tax Map & Parcel 1-9-27 1-9-28.2 Tax Map & Parcel	Title Opinion QLS # 205035000 Title Opinion QLS #	Surface Owner Consol Mining Company LLC Surface Owner	Grantor, Lessor, etc Joseph Muto Milan W. Cikovich, Jr. and Susan K. Cikovich Steven E. Hennen Gregory S. Clark Carl J. Woods Mark A. Clark Beveri Y. A. Tonge Wanda Lee Shaffer Denzil L. Hennen and Bonnie L. Hennen, h/w Eugene D. Hennen Nancy K. Haddix Carolyn S. Moore and James E. Moore, w/h Charlie Fudge Mary Sargent Hennen Beilnda T. Shriver and Chalres C. Shriver, w/h Donna K. Wickham Denise Mitchell James R. Hennen, Jr. Judy kay Marshall and Graham Marshall, h/w Mary Virginia Davis CIQ Production Company Donna R. Hennen WGG Lesseing, LLC Betty Short Don Fordye Mildred Louise Walton Linda S. Sansone and Charles F. Sansone, w/h Karen S. Gray Helene M. Muetzal Cecil Hennen Roger L. Pratt Milan W. Cikovich, Jr., inclividually and as Trustee of the Amended and Restated Milan W. Cikovich Testamentary Trust F/B/O Francine R. Cikovich Melissa Ann Hennen (Milos) Estamentary Trust F/B/O Francine R. Cikovich Milsa Nan (Klovich) Testamentary Trust F/B/O Francine R. Cikovich Milsa Sansene and Charlese F. Sransone, R. Cikovich Testamentary Trust F/B/O Francine R. Cikovich Testamentary Trust F/B/O Francine R. Cikovich Testamentary Trust F/B/O Francine R. Cikovich Melissa Ann Hennen Limbaugh (Milos)	Grantee, Lessee, etc CNX Gas Company LLC Grantee, Lessee, etc EQT Production Company EQT Production Expany EQT Production Expany EQT Production Expany EQT Production EQT Pr	Royalty Not less than 1/8 Royalty Not less than 1/8	Book/Pa 1732/81 Book/Pa 1536/4 1541/45 1629/75 1629/76 1623/91 1623/91 1623/91 1623/91 1623/91 1623/91 1620/75 1620/76 1620
t ID	1-9-28 1-9-28.2 Tax Map & Parcel 1-9-27 1-9-28.2 Tax Map & Parcel	Title Opinion QLS # 205035000 Title Opinion QLS #	Surface Owner Consol Mining Company LLC Surface Owner	Grantor, Lessor, etc Joseph Muto Millan W. Cikovich, Jr. and Susan K. Cikovich Steven E. Hennen Gregory S. Clark Carl J. Woods Mark A. Clark Beverly A. Tonge Wanda Lee Shaffer Denzil L. Hennen and Bonnie L. Hennen, h/w Eugene D. Hennen Nancy K. Haddix Carolyn S. Moore and James E. Moore, w/h Charlie Fudge Mary Sargent Hennen Belinda T. Shriver and Chalres C. Shriver, w/h Donna K. Wicksham Denise Mitchell Marjorie Woods White James R. Hennen, Jr. Judy Kay Marshall and Graham Marshall, h/w Mary Vinginia Davis CQT Production Company Donna R. Hennen WGG Lesseing, LLC Betty Short Don Fordye Mildred Louise Walton Linda S. Sansone and Charles F. Sansone, w/h Karen S. Gray Helene M. Muetzel Cecil Hennen Roger L. Prett Milan W. Cikovich, Jr., individually and as Trustee of the Amended and Restated Milan W. Cikovich Testamentary Trust F/B/O Francine R. Cikovich Melissa Ann Hennen Limbaugh Three Rivers Royalty II, LLC Connie Learn Honnen Limbaugh Three Rivers Royalty II, LLC Connie Learn Honnen Richard P. Hennen	Grantee, Lessee, etc CNX Gas Company LLC Grantee, Lessee, etc EQT Production Company EQT Production Expany EQT Production EQT Pro	Royalty Not less than 1/8 Royalty Not less than 1/8	Book/Pa 1732/81 Book/Pa 1636/4 1641/45 1629/75 1629/76 1629/76 1630/43 1622/45 1622/45 1622/45 1622/45 1622/45 1622/45 1622/45 1622/45 1622/45 1627/75 1639/77 1649/77 1649/77 1649/77 1649/77 1649/77 1649/77 1649/77 1649/77 1648/77 1659/77 1659/77 1659/77 1659/77 1659/77 1659/77 1659/77 1659/77 1659/77 1659/77 1659/77 1659/77 1659/77 1659/77 1659/77 1659/77 1659/77 1659/77 1659/75 1659/75 1659/75 1659/75 1659/75
t ID	1-9-28 1-9-28.2 Tax Map & Parcel 1-9-27 1-9-28.2 Tax Map & Parcel	Title Opinion QLS # 205035000 Title Opinion QLS #	Surface Owner Consol Mining Company LLC Surface Owner	Grantor, Lessor, etc Joseph Muto Milan W. Cikovich, Jr. and Susan K. Cikovich Steven E. Hennen Gregory S. Clark Carl J. Woods Mark A. Clark Beverly A. Tonge Wanda Lee Shaffer Denzil L. Hennen and Bonnie L. Hennen, h/w Eugene D. Hennen Nancy K. Haddix Carolyn S. Moore and James E. Moore, w/h Charlie Fudge Mary Sargent Hennen Belinda T. Shriver and Chalres C. Shriver, w/h Donna K. Wickham Denise Mitchell James R. Hennen, Jr. Judy kay Marshall and Graham Marshall, h/w Mary Vigginia Davis EQT Production Company Donna R. Hennen WOG Leaseing, LLC Betty Short Don Fordvee Mildred Louise Walton Ulrida S. Sansone and Charles F. Sansone, w/h Mildred Louise Walton Mildred Louise Walton Mildred Louise Walton Mildra W. Cikovich, Jr., Individually and as Trustee of the Amended and Restated Millan W. Cikovich, Jr., Individually and as Trustee of the Amended and Restated Millan W. Cikovich, Jr., Individually and as Trustee of the Amended and Restated Millan W. Cikovich, Jr., Individually and as Trustee of the Amended and Restated Millan W. Cikovich, Jr., Individually and as Trustee of the Amended and Restated Millan W. Cikovich Testamentary Trust F/B/O Francine R. Cikovich, and Christine Miller Lease Thompson Hennen Richard P. Hennen Bonnie Lee Hennen Limbaugh Three Rivers Royalty II, LLC Connie Lean Thompson Hennen Bonnie Lee Hennen Bonn	Grantee, Lessee, etc CRX Gas Company LLC Grantee, Lessee, etc Grantee, Lessee, etc Grantee, Lessee, etc EQT Production Company EQT Production Expany EQT Production EQT	Royalty	Book/Pa 1732/81 1636/Pa 1636/Pa 1636/Pa 1636/Pa 1636/Pa 1629/75 1629/76 1630/43 1629/76 1630/43 1622/45 162
t ID	1-9-28 1-9-28.2 Tax Map & Parcel 1-9-27 1-9-28.2 Tax Map & Parcel	Title Opinion QLS # 205035000 Title Opinion QLS #	Surface Owner Consol Mining Company LLC Surface Owner	Grantor, Lessor, etc Joseph Muto Millan W. Cikovich, Jr. and Susan K. Cikovich Steven E. Hennen Gregory S. Clark Carl J. Woods Mark A. Clark Beveri Y. A. Tong Wanda Lee Shaffer Denzil L. Hennen and Bonnie L. Hennen, h/w Eugene D. Hennen Nancy K. Haddix Carolyn S. Moore and James E. Moore, w/h Charlie Fudge Mary Sargent Hennen Belinda T. Shriver and Chalres C. Shriver, w/h Donna K. Wickham Denise Mitchell Marjorie Woods White James R. Hennen, Jr. Judy Kay Marshall and Graham Marshall, h/w Mary Vinginia Davis Cit Production Company Donna R. Hennen WGG Lesseing, LLC Betty Short Don Fordive Mildred Louise Walton Linda S. Sansone and Charles F. Sansone, w/h Karen S. Gray Helene M. Muetzel Cecil Hennen Roger L. Prett Milan W. Cikovich, Jr., individually and as Trustee of the Amended and Restated Milan W. Cikovich Testamentary Trust F/B/O Francine R. Cikovich, and Christine Milan W. Cikovich Testamentary Trust F/B/O Francine R. Cikovich, and Christine Milan W. Cikovich Testamentary Trust F/B/O Francine R. Cikovich, and Christine Milan W. Cikovich Testamentary Trust F/B/O Francine R. Cikovich Milan W. Cikovich Testamentary Trust F/B/O Francine R. Cikovich Milan W. Cikovich Testamentary Trust F/B/O Francine R. Cikovich Milan W. Cikovich Testamentary Trust F/B/O Francine R. Cikovich Milans Romen Limbaugh Three Rivers Royally II, LLC Connie learn Thompson Hennen Richard P. Hennen Bonnie Lee Hennen Winnen David L. Liming and Nancy A. Liming, h/w	Grantee, Lessee, etc CNX Gas Company LLC Grantee, Lessee, etc EQT Production Company EQT Production Expany EQT Production Company EQT Production Expany	Royalty Not less than 1/8 Royalty Not less than 1/8 Assignment Not less than 1/8	Book/Pa 1732/8i Book/Pa 1732/8i 1636/4 1641/42 1629/7i 1639/7i 1644/7i 1629/7i 1644/7i 1659/7i 1646/7i 1659/8i 1646/7i 1659/8i
t ID	1-9-28 1-9-28.2 Tax Map & Parcel 1-9-27 1-9-28.2 Tax Map & Parcel	Title Opinion QLS # 205035000 Title Opinion QLS #	Surface Owner Consol Mining Company LLC Surface Owner	Grantor, Lessor, etc Joseph Muto Milan W. Cikovich, Jr. and Susan K. Cikovich Steven E. Hennen Gregory S. Clark Carl J. Woods Mark A. Clark Beverly A. Tonge Wanda Lee Shaffer Denzil L. Hennen and Bonnie L. Hennen, h/w Eugene D. Hennen Nancy K. Haddix Carolyn S. Moore and James E. Moore, w/h Charlie Fudge Mary Sargent Hennen Belinda T. Shriver and Chalres C. Shriver, w/h Donna K. Wickham Denise Mitchell James R. Hennen, Jr. Judy kay Marshall and Graham Marshall, h/w Mary Vigginia Davis EQT Production Company Donna R. Hennen WOG Leaseing, LLC Betty Short Don Fordvee Mildred Louise Walton Ulrida S. Sansone and Charles F. Sansone, w/h Mildred Louise Walton Mildred Louise Walton Mildred Louise Walton Mildra W. Cikovich, Jr., Individually and as Trustee of the Amended and Restated Millan W. Cikovich, Jr., Individually and as Trustee of the Amended and Restated Millan W. Cikovich, Jr., Individually and as Trustee of the Amended and Restated Millan W. Cikovich, Jr., Individually and as Trustee of the Amended and Restated Millan W. Cikovich, Jr., Individually and as Trustee of the Amended and Restated Millan W. Cikovich Testamentary Trust F/B/O Francine R. Cikovich, and Christine Miller Lease Thompson Hennen Richard P. Hennen Bonnie Lee Hennen Limbaugh Three Rivers Royalty II, LLC Connie Lean Thompson Hennen Bonnie Lee Hennen Bonn	Grantee, Lessee, etc CRX Gas Company LLC Grantee, Lessee, etc Grantee, Lessee, etc Grantee, Lessee, etc EQT Production Company EQT Production Equipment EQT Production EQT Prod	Royalty Not less than 1/8	Book/Pa 1732/81 1636/A 1636/Pa 1636/Pa 1636/Pa 1629/75 1629/76 1630/93 1629/76 1630/93 1629/76 1630/93 1629/76 1630/93 1629/76 1630/93 1629/76 1639/97 1639/97 1639/97 1639/97 1649/77 1649/77 1659/77 1659/77 1659/77 1659/77 1659/77 1659/76 1658/76
et ID	1-9-28 1-9-28.2 Tax Map & Parcel 1-9-27 1-9-28.2 Tax Map & Parcel	Title Opinion QLS # 205035000 Title Opinion QLS #	Surface Owner Consol Mining Company LLC Surface Owner	Grantor, Lessor, etc Joseph Muto Milan W. Cikovich, Jr. and Susan K. Cikovich Steven E. Hennen Gregory S. Clark Carl J. Woods Mark A. Clark Beverly A. Tonge Wanda Lee Shaffer Denzil L. Hennen and Bonnie L. Hennen, h/w Eugene D. Hennen Nancy K. Haddix Carolyn S. Moore and James E. Moore, w/h Charlie Fudge Mary Sargent Hennen Belinda T. Shriver and Charles C. Shriver, w/h Donna K. Wickham Denise Mitchell James R. Hennen, Jr. Judy Kay Marshall and Graham Marshall, h/w Mary Vigginia Davis CQT Production Company Donna R. Hennen WGG Lesseing, LLC Betty Short Don Fordyce Mildred Louise Walton Linda S. Sansone and Charles F. Sansone, w/h Karen S. Gray Helene M. Muetzel Cecil Hennen Roger L. Pratt Milan W. Cikovich, Jr., individually and as Trustee of the Amended and Restated Milan W. Cikovich Testamentary Trust Ff@JO Francine R. Cikovich, and Christine Milan W. Cikovich Testamentary Trust Ff@JO Francine R. Cikovich and Restated Milan W. Cikovich Testamentary Trust Ff@JO Francine R. Cikovich Milessa Ann Hennen Limbaugh Three Rivers Royally B. LLC Cannie Jean Thompson Hennen Richard P. Hennen Bonnie Lee Hennen Winnen Donird L. Liming and Narry A. Liming, h/w Helber Peccra	Grantee, Lessee, etc CNX Gas Company LLC Grantee, Lessee, etc EQT Production Company EQT Production Expany EQT Production Company EQT Production Expany	Royalty Not less than 1/8 Royalty Not less than 1/8 Assignment Not less than 1/8	Book/Paj 1732/81 Book/Paj 1732/81 1636/48 1641/49 1623/95 1623/95 1623/95 1623/95 1623/95 1623/95 1623/95 1623/95 1623/95 1623/95 1623/95 1623/95 1623/95 1623/95 1623/95 1623/95 1623/95 1623/95 1623/95 1639/17: 1644/71: 1637/72: 1803/72: 1803/72: 1803/72: 1803/14: 1648/73: 1655/29: 1648/95 1655/29: 1648/95 1655/29: 1648/95 1655/29: 1648/95 1655/29: 1648/97: 1803/96: 1655/29
et ID	1-9-28 1-9-28.2 Tax Map & Parcel 1-9-27 1-9-28.2 Tax Map & Parcel	Title Opinion QLS # 205035000 Title Opinion QLS #	Surface Owner Consol Mining Company LLC Surface Owner	Grantor, Lessor, etc Joseph Muto Milan W. Cikovich, Jr. and Susan K. Cikovich Steven E. Hennen Gregory S. Clark Carl J. Woods Mark A. Clark Beveri Y. A. Tong Wanda Lee Shaffer Denzil L. Hennen and Bonnie L. Hennen, h/w Eugene D. Hennen Nancy K. Haddix Carolyn S. Moore and James E. Moore, w/h Charlie Fudge Mary Sargent Hennen Beilnda T. Shriver and Chalres C. Shriver, w/h Donna K. Wickham Denise Mitchell Maryorie Woods White James R. Hennen, Jr. Judy Kay Marshall and Graham Marshall, h/w Mary Virginia Davis ECT Production Company Donna R. Hennen WGG Leaseing, LLC Betty Short Don Fordye Mildred Louise Walton Linda S. Sansone and Charles F. Sansone, w/h Karen S. Gray Helene M. Muetzel Cecil Hennen Roger L. Pratt Milan W. Cikovich, Jr., individually and as Trustee of the Amended and Restated Milan W. Cikovich Testamentary Trust F/B/O Francine R. Cikovich, and Christine Milan W. Cikovich Testamentary Trust F/B/O Francine R. Cikovich, and Christine Milan W. Cikovich Testamentary Trust F/B/O Francine R. Cikovich, and Christine Milan W. Cikovich Testamentary Trust F/B/O Francine R. Cikovich, and Christine Milan W. Cikovich Testamentary Trust F/B/O Francine R. Cikovich, and Christine Milan W. Cikovich Testamentary Trust F/B/O Francine R. Cikovich, and Christine Milan W. Cikovich Testamentary Trust F/B/O Francine R. Cikovich, and Christine Milan W. Cikovich Testamentary Trust F/B/O Francine R. Cikovich, and Christine Milan W. Cikovich Testamentary Trust F/B/O Francine R. Cikovich, and Christine Milan W. Cikovich Testamentary Trust F/B/O Francine R. Cikovich, and Christine Milan W. Cikovich Testamentary Trust F/B/O Francine R. Cikovich, and Christine Milan W. Cikovich Testamentary Trust F/B/O Francine R. Cikovich, and Christine Milan W. Cikovich Testamentary Trust F/B/O Francine R. Cikovich, and Christine Milan W. Cikovich Testamentary Trust F/B/O Francine R. Cikovich, and Christine Milan W. Cikovich Testamentary Trust F/B/O Francine R. Cikovich Maren S. Annes Milan W. Cikovich Testamentary Trust F/B/O Francine R. Cikovi	Grantee, Lessee, etc CNX Gas Company LLC Grantee, Lessee, etc Grantee, Lessee, etc EQT Production Company EQT Production Expany EQT Production E	Royalty Not less than 1/8 Royalty Not less than 1/8	Book/Paj 1732/81 Book/Paj 1732/81 1636/46 1641/49 1623/95 1623/95 1623/95 1623/95 1623/95 1623/95 1623/95 1623/95 1624/45 1635/64 1657/11 1644/71 1657/12 1803/72 1803/21
et ID	1-9-28 1-9-28.2 Tax Map & Parcel 1-9-27 1-9-28.2 Tax Map & Parcel	Title Opinion QLS # 205035000 Title Opinion QLS #	Surface Owner Consol Mining Company LLC Surface Owner	Grantor, Lessor, etc Joseph Muto Milan W. Cikovich, Jr. and Susan K. Cikovich Steven E. Hennene Gregory S. Clark Carl J. Woods Mark A. Clark Beverly A. Tonge Wanda Lee Shaffer Denzil I. Hennen and Bonnie L. Hennen, h/w Eugene D. Hennen Nancy K. Haddix Carolyn S. Moore and James E. Moore, w/h Charlie Fudge Mary Sargent Hennen Belinda T. Shriver and Chalres C. Shriver, w/h Donna K. Wickham Denise Bitcheil Mary Sargent Hennen Belinda T. Shriver and Chalres C. Shriver, w/h Donna K. Wickham Denise Bitcheil James R. Hennen, Jr. Judy Kay Marshall and Graham Marshall, h/w Mary Virginia Davis CGT Production Company Donna R. Hennen WGG Lesseing, LtC Betty Short Don Fordye Mildred Louise Walton Linda S. Sansone and Charles F. Sansone, w/h Karen S. Gray Helene M. Muetzel Cecil Hennen Roger L. Pratt Milan W. Cikovich, Jr., individually and as Trustee of the Amended and Restated Milan W. Cikovich Testamentary Trust F/B/O Francine R. Cikovich, and Christine Milas And Hennen Limbaugh Three Rivers Royalty II, LtC Connie Lean Thompson Hennen Richard P. Hennen Bonnie Lee Hennen Winnen David L. Liming and Nancy A. Liming, h/w Herbert Lee Haines and Linda R. Halnes, h/w	Grantee, Lessee, etc CRX Gas Company LLC Grantee, Lessee, etc Grantee, Lessee, etc Grantee, Lessee, etc EQT Production Company EQT Production Expany EQT Production Expany EQT Production EQT Prod	Royalty	Book/Pa 1732/81 1636/Fa 1636/Fa 1636/Fa 1636/Fa 1639/Fa 1629/Fa 162



-	-			St. John's Evangelical Protestant Church Nelson James Hennen, Jr.	CNX Gas Company LLC CNX Gas Company LLC	Not less than 1/8	1648/7
				Francis J. Waldron Hennen		Not less than 1/8	168/22
				Delores Ann Hennen Bryant	CNX Gas Company LLC CNX Gas Company LLC	Fee	1645/4
				Clark H. Hennen	CNX Gas Company LLC	Fee Fee	1650/5
				Ronald Fordyce James Cox	CNX Gas Company LLC	Fee	1650/5
				Ralph E. Hixenbaugh	CNX Gas Company LLC CNX Gas Company LLC	Fee Fee	1653/69
				Frank Hennen Frank Hennen	CNX Gas Company LLC	Fee	1661/2
				Carol A. Irwin	CNX Gas Company LLC CNX Gas Company LLC	Fee Fee	1680/1
				Bernard A. Yocke	CNX Gas Company LLC	Fee	1645/40
ect ID		Title Opinion QLS	Surface Owner	Grantor, Lessor, etc	Grantee, Lessee, etc	Royalty	
2B	Parcel 1-9-21	188816000	CNX RCPC LLC	Joseph Muto		Royalty	Book/Pa
				Milan W. Cikovich, Jr. and Susan K. Cikovich	EQT Production Company EQT Production Company	Not less than 1/8 Not less than 1/8	1636/4
				Steven E. Hennen	EQT Production Company	Not less than 1/8 Not less than 1/8	1641/4 1629/7
				Gregory S. Clark Carl J. Woods	EQT Production Company	Not less than 1/8	1623/9
		(1)		Mark A. Clark	EQT Production Company EQT Production Company	Not less than 1/8 Not less than 1/8	1629/7
				Beverly A. Tonge Wanda Lee Shaffer	EQT Production Company	Not less than 1/8	1623/9
				Denzil L. Hennen and Bonnie L. Hennen, h/w	EQT Production Company EQT Production Company	Not less than 1/8	1629/7
-				Eugene D. Hennen	EQT Production Company	Not less than 1/8 Not less than 1/8	1630/4 1622/4
				Nancy K. Haddix Carolyn S. Moore and James E. Moore, w/h	EQT Production Company	Not less than 1/8	1622/4
_				Charlie Fudge	EQT Production Company EQT Production Company	Not less than 1/8 Not less than 1/8	1622/4
				Mary Sargent Hennen	EQT Production Company	Not less than 1/8	1657/1
				Belinda T. Shriver and Chalres C. Shriver, w/h Donna K. Wickham	EQT Production Company EQT Production Company	Not less than 1/8	1622/4
				Denise Mitchell	EQT Production Company	Not less than 1/8 Not less than 1/8	1629/74
				Marjorie Woods White James R. Hennen, Jr.	EQT Production Company	Not less than 1/8	1629/75
				Judy Kay Marshall and Graham Marshall, h/w	EQT Production Company EQT Production Company	Not less than 1/8 Not less than 1/8	1639/17
		1		Mary Virginia Davis	EQT Production Company	Not less than 1/8 Not less than 1/8	1644/71
				EQT Production Company	CNX Gas Company LLC	Assignment	159/80
				Donna R. Hennen	WOG Leasing, LLC	Not less than 1/8	1800/21
				WOG Leaseing, LLC	CNX Gas Company LLC	Assignment	161/36
				Betty Short	CNX Gas Company LLC	Not less than 1/8	1648/72
				Don Fordyce Mildred Louise Walton	CNX Gas Company LLC	Not less than 1/8	1653/74
				Mildred Louise Walton Linda S. Sansone and Charles F. Sansone, w/h	CNX Gas Company LLC CNX Gas Company LLC	Not less than 1/8	1803/72
-				Karen S. Gray	CNX Gas Company LLC	Not less than 1/8 Not less than 1/8	1807/78
				Helene M. Muetzel Cecil Hennen	CNX Gas Company LLC	Not less than 1/8	1653/75
				Roger L. Pratt	CNX Gas Company LLC CNX Gas Company LLC	Not less than 1/8 Not less than 1/8	1826/36
				Milan W. Cikovich, Jr., individually and as Trustee of the Amended and Restated	CNX Gas Company LLC	Not less than 1/8	1808/14 1648/73
				Milan W. Cikovich Testamentary Trust F/B/O Francine R. Cikovich, and Christine Michelle Park, Individually and as Trsutee of the Amended and Restated Milan W.			P P
-				Cikovich Testamentary Trust F/B/O Francine R. Cikovich			
				Melissa Ann Hennen Limbaugh Three Rivers Royalty II, LLC	CNX Gas Company LLC	Not less than 1/8	1655/29
				Connie Jean Thompson Hennen	CNX Gas Company LLC CNX Gas Company LLC	Not less than 1/8 Not less than 1/8	1616/65
				Richard P. Hennen	CNX Gas Company LLC	Not less than 1/8	1656/35- 1648/69-
				Bonnie Lee Hennen Winnen David L. Liming and Nancy A. Liming, h/w	CNX Gas Company LLC CNX Gas Company LLC	Not less than 1/8	1645/11
-				Herbert Lee Haines and Linda R. Haines, h/w	CNX Gas Company LLC	Not less than 1/8 Not less than 1/8	1520/79
				Helen Pecora Dorothy Chohrach	CNX Gas Company LLC	Not less than 1/8	1648/72
				Patricia A. Cooney	CNX Gas Company LLC CNX Gas Company LLC	Not less than 1/8	1645/32
-				Nancy Irwin Singer	CNX Gas Company LLC	Not less than 1/8 Not less than 1/8	1645/57 1644/80
				James C. Irwin Jeannette Irwin Prout	CNX Gas Company LLC	Not less than 1/8	1645/37
				St. John's Evangelical Protestant Church	CNX Gas Company LLC CNX Gas Company LLC	Not less than 1/8 Not less than 1/8	1648/74
				Nelson James Hennen, Jr.	CNX Gas Company LLC	Not less than 1/8	168/220
				Francis J. Waldron Hennen	CNX Gas Company LLC	Fee	
-				Delores Ann Hennen Bryant	CNX Gas Company LLC	Fee	1645/403
				Clark H. Hennen Ronald Fordyce	CNX Gas Company LLC	Fee	1650/594
-				James Cox	CNX Gas Company LLC CNX Gas Company LLC	Fee Fee	1650/581 1653/690
+	-			Ralph E. Hixenbaugh	CNX Gas Company LLC	Fee	1645/418
				Frank Hennen	CNX Gas Company LLC CNX Gas Company LLC	Fee Fee	1661/213
				Carol A. Irwin	CNX Gas Company LLC	Fee	1680/131
				Bernard A. Yocke	CNX Gas Company LLC	Fee	1645/413
D I	ax Map & Parcel	Title Opinion QLS	Surface Owner	Grantor, Lessor, etc	Grantee, Lessee, etc	Royalty	Book/Pag
	1-9-22	189383000	Consol Mining Company LLC	Russell Scotchell and Robin G. Scotchell, h/w			
				Consolidation Coal Company	Consolidation Coal Company CONSOL Mining Company LLC	Fee Quitclaim	1306/582 1489/107
+				CONSOL Mining Company LLC CNY Resource Holding LLC	CNX Resource Holdings LLC	Quitclaim	1603/78
				CNX Resource Holdings LLC	CNX Gas Company LLC	Quitclaim	1716/644
D I	ax Map & Parcel	Title Opinion QLS	Surface Owner	Grantor, Lessor, etc	Grantee, Lessee, etc	Royalty	Book/Page
	1-9-1	189590000	Robert L. Slider, et al	Larry Charles Taylor, individually and as trustee for the Generation-Skipping Trust	The state of the s	60 360-5005	
	1-9-1.1			FBO Larry Charles Taylor, marvidually and as trustee for the Generation-Skipping Trust	CNX Gas Company LLC	Not less than 1/8	1521/200
	1-9-1.3 1-9-1.4			27 MA			
				Samata Taylor-Sturm, a/k/a Dixie Taylor-Sturm and Michael Douglas Sturm, wife and	CNX Gas Company LLC	Not loss than 1/0	1=
+				husband		Not less than 1/8	1511/142
				Linda Suzann Miller, individually and as trustee for the Generation-Skipping Trust FBO Linda Suzann Miller	CNX Gas Company LLC	Not less than 1/8	1512/752
-				Chrysanthe E. Taylor a/k/a Chris Taylor	CNX Gas Company LLC	Not less than 1/8	1512/756
) T	вх Мар &	Fitle Opinion QLS	Surface Owner	Grantes Lorenz at:			
	Parcel	#	REPORT LANGE	Grantor, Lessor, etc	Grantee, Lessee, etc	Royalty	Book/Page
1	1-9-1.2	189590000	Joey A. Slider, et ux	Larry Charles Taylor, Individually and as trustee for the Generation-Skipping Trust	CNX Gas Company LLC	Not less than 1/8	1521/200
+				FBO Larry Charles Taylor Samata Taylor-Sturm, a/k/a Dixie Taylor-Sturm and Michael Douglas Sturm, wife and			80,000
+				husband	Crea Gas Company LLC	Not less than 1/8	1511/142
				Linda Suzann Miller, Individually and as trustee for the Generation-Skipping Trust FBO Linda Suzann Miller	CNX Gas Company LLC	Not less than 1/8	1512/752
				Chrysanthe E. Taylor a/k/a Chris Taylor	CNX Gas Company LLC	Not less than 2 to	
Ta	w Man O	litle Oninia - OLS	Conference Constitution Constit		Siss Gus Company LLC	Not less than 1/8	1512/756
	Parcel	Title Opinion QLS	Surface Owner	Grantor, Lessor, etc	Grantee, Lessee, etc	Royalty	Book/Page
	1-9-2	189592000	Consol Mining Company LLC	Jenny Lynn Clark and Philip E. Clark, w/h	CNX Gas Company LLC	Not less than 1/8	
+				Clyde F. Hostutler and June Hostutler, h/w	CNX Gas Company LLC	Not less than 1/8	1520/457 1520/793
				George W. Hostutler	CNX Gas Company LLC	Not less than 1/8	1652/51
		itle Opinion QLS	Surface Owner	Grantor, Lessor, etc	Grantee, Lessee, etc	Royalty	Book/Page
	Parcel	189466000	David Henderson, et ux	ACCES OF A CONTROL			SE - 00 ISV
			Duesto reclinerson), et ux	David Henderson and Gail Henderson, h/w	Antero Resources Corporation	Not less than 1/8	1625/278
	1-10-5			Antero Resources Corporation	CNX Gas Company II C		
	1-10-5				CNX Gas Company LLC	Assignment	139/186
	1-10-5			Kenneth Jeffrey Campbell	CNX Gas Company LLC CNX Gas Company LLC CNX Gas Company LLC		



-				Janice Kay Dorsey Whitaker	CNV Con Common 115		
				Janet Lynn Dorsey Stukins	CNX Gas Company LLC	Not less than 1/8	1644/29
				James W. Dorsey	CNX Gas Company LLC	Not less than 1/8	1644/26
-					CNX Gas Company LLC	Not less than 1/8	1644/26
	-			Daniel Bruce Booth, aka Daniel B. Booth	CNX Gas Company LLC	Not less than 1/8	1644/81
_	+			William Charles Booth, aka William C. Booth	CNX Gas Company LLC	Not less than 1/8	1645/1
	-			David Lee Booth aka David L. Booth	CNX Gas Company LLC	Not less than 1/8	1645/2
				Gary Arthur Kesteven	CNX Gas Company LLC		
				Wendy C. Hershey fka Wendy C. Kesteven	CNX Gas Company LLC	Not less than 1/8	1646/3
				Gary Allan Booth		Not less than 1/8	1646/4
					CNX Gas Company LLC	Not less than 1/8	1646/4
				Judith Ann Booth Taylor aka Judy A. Taylor	CNX Gas Company LLC	Not less than 1/8	1652/
ract ID	Tou Man C	k Title Opinion QLS					
actio		1000	Surface Owner	Grantor, Lessor, etc	Grantee, Lessee, etc	Royalty	Book/Pa
	Parcel	#				noyaity	DUOKIP
51B	1-2-1	189460000	Monongalia County Coal Resources Inc.	Wild Thing Barnstormers, LLC	CNX Gas Company LLC		
				Accord land Services, LLC	CNX Gas Company LLC	Not less than 1/8	1734/2
				Stanhagen Legal LLC		Not less than 1/8	1734/2
					CNX Gas Company LLC	Not less than 1/8	1734/2
	+			MP&G Legacy Holding, LLC	CNX Gas Company LLC	Not less than 1/8	1733/4
	-			Regina Schrimper	CNX Gas Company LLC	Not less than 1/8	1652/1
_				Latricia Estridge	CNX Gas Company LLC		
				Jon Walton	CNX Gas Company LLC	Not less than 1/8	1652/4
				Ellis Shannon McCreadie		Not less than 1/8	1651/7
					CNX Gas Company LLC	Not less than 1/8	1652/7
	1			Sarah E. Roark, f/k/a Sarah E. McCreadie	CNX Gas Company LLC	Not less than 1/8	1680/4
	+	-		Anna Marie Boortz	CNX Gas Company LLC	Not less than 1/8	1656/7
				Virginia Smalley	CNX Gas Company LLC	Not less than 1/8	
				Clareen Frances Gomez	CNX Gas Company LLC		1661/2
				Timothy Michael Kleinhenz and Verallen M. Kleinhenz, h/w		Not less than 1/8	1685/6
				Gregory Joseph Kleinhenz	CNX Gas Company LLC	Not less than 1/8	1646/4
					CNX Gas Company LLC	Not less than 1/8	1685/6
				Dora Irene Antel Six	CNX Gas Company LLC	Not less than 1/8	1663/1
	-			Alice Clara Conwell, a/k/a Alice Clarie Conwell	CNX Gas Company LLC	Not less than 1/8	1674/4
				Judith Six	CNX Gas Company LLC	Not less than 1/8	
				Marjorie Oakley	CNX Gas Company LLC		1664/18
				David M. McCallum		Not less than 1/8	1805/45
					CNX Gas Company LLC	Not less than 1/8	1751/65
	1			Michael Stephen Kleinhenz	CNX Gas Company LLC	Not less than 1/8	1826/52
				Mark Anthony Kleinhenz	CNX Gas Company LLC	Not less than 1/8	168/22
				Andrea Lee Chapman	CNX Gas Company LLC		
				Anthony Francis Kleinhenz	CNX Gas Company LLC	Not less than 1/8	168/22
				Carol Marie Murray		Not less than 1/8	168/22
					CNX Gas Company LLC	Not less than 1/8	168/22
				Barbara Ann Dillon	CNX Gas Company LLC	Not less than 1/8	168/22
				Linda Samuels	CNX Gas Company LLC	Not less than 1/8	168/22
-	-					7101100011011270	100/22
				Jimmie Kyle Core	CNX Gas Company LLC		
				Donna DiPietrantonio, f/k/a Donna Romey		Fee	1677/18
				Wilma Ariene Coffey	CNX Gas Company LLC	Fee	1675/27
					CNX Gas Company LLC	Fee	1696/62
	_			Monongalia County Coal Company	CNX Gas Company LLC	Fee	1660/12
7.00	-	-				122	1000/12
ct ID		Title Opinion QLS	Surface Owner	Grantor, Lessor, etc	Grantee, Lessee, etc	Douglt.	0.170
	Parcel				Grantoe, Lessee, etc	Royalty	Book/Pa
2B	1-1-9	239984000	Cucumber Tree Farm Inc.	Cucumber Tree Farm, Inc.	Manager Vollage		-
			- Colombia	Mountain V Oil and Gas, Inc.	Mountain V Oil and Gas, Inc.	Not less than 1/8	1328/40
					Hayden Harper Energy Pennsylvania, LLC	Assignment	100/44
				Hayden Harper Energy Pennsylvania, LLC	Bluestone Energy Partners	Assignment	108/48
				Bluestone Energy Partners	Antero Resources Bluestone LLC	Merger	WVSOS
				Antero Resources Bluestone LLC	Antero Resources Appalachian Corporation	Assignment	
				Antero Resources Appalachian Corporation	Energy Corporation of America		115/803
				Energy Corporation of America	Energy Corporation of America	Assignment	116/92
					EQT Production Company	Assignment	124/688
				EQT Production Company	CNX Gas Company LLC	Assignment	159/79
		W.1 - 1 - 1				The state of the s	
t ID		Title Opinion QLS	Surface Owner	Grantor, Lessor, etc	Grantee, Lessee, etc	Royalty	Beat to
	Parcel	#			similar conception	NOVAILY	Book/Pag
3	1-1-9	301944000	Cucumber Tree Farm Inc.	Cucumber Tree Farm, Inc.	Manual VOI - 10		
				Mountain V Oil and Gas, Inc.	Mountain V Oil and Gas, Inc.	Not less than 1/8	1328/40
				Would and Gas, Inc.	Hayden Harper Energy Pennsylvania, LLC	Assignment	100/444
_				Hayden Harper Energy Pennsylvania, LLC	Bluestone Energy Partners	Assignment	108/486
				Bluestone Energy Partners	Antero Resources Bluestone LLC	Merger	
				Antero Resources Bluestone LLC	Antero Resources Appalachian Corporation		WVSOS
				Antero Resources Appalachian Corporation		Assignment	115/803
					Energy Corporation of America	Assignment	116/92
				Energy Corporation of America	EQT Production Company	Assignment	124/688
_				EQT Production Company	CNX Gas Company LLC	Assignment	159/797
-						- asignment	133/131
t ID	Tax Map &	Title Opinion QLS	Surface Owner	Grantor, Lessor, etc	Grantes Lorres ets	n h	
	Parcel		(A)	5,5,101, 22,301, 210	Grantee, Lessee, etc	Royalty	Book/Pag
IA.	1-1-6	189457000	Frank G. Cox. Jr., et ux	- 1000			
	1-1-0	203437000	Frank G. Cox, Jr., et ux	Frank G. Cox, Jr.	Antero Resources Corporation	Not less than 1/8	1571/789
_				Amy Vandenberghe	Antero Resources Corporation	Not less than 1/8	1571/786
		The second second		Antero Resources Corporation	CNX Gas Company LLC	Assignment	133/438





CNX Center 1000 Horizon Vue Drive Canonsburg, PA 15317-6506 724-485-4000

October 24, 2023

West Virginia Department of Environmental Protection Office of Oil & Gas 601 57th Street, SE Charleston, WV 25304-2345

RE: WDTN18AHSM- *MODIFICATION* Horizontal Drilling Permit Application

To Whom It May Concern:

CNX Gas Company LLC (CNX) is requesting a modification to extend the WDTN18AHSM horizontal lateral well permit. The subject WDTN18 Marcellus lease well, is in Monongalia County.

CNX would like to use the expedited review process for the WDTN18AHSM Modification application and have enclosed a check for: \$15,150.00. CNX previously permitted the "WDTN18AHSM" in September 2023.

If any further information or correspondence is required, please contact me at (724) 485-3244 or SarahWeigand@cnx.com . CX# 2140043929

Sincerely,

Sarah Weigand

RECEIVED
Office Of Oil and Gas

NOV -1 7023

WV Department of Environmental Protection

 From:
 Weigand, Sarah

 To:
 EP, SW OG-Submissions

 Cc:
 Zachwieja, Becky

Subject: CNX AOR for WDTN18 M1 Wells with Origination in West Virginia

Date: Monday, October 9, 2023 11:47:00 AM

Attachments: <u>image001.png</u>

image002.png image003.png image004.png image005.png image006.jpg

20231009 WDTN18 M1 cover letter.pdf

WDTN18 M1 PA AORS.xlsx WDTN18 M1 AOR Well Maps.pdf

20231009 WDTN18 M1 PA monitoring and historic.pdf

Hello,

Please find CNX's AOR for our WDTN18 M1 wells that originate in West Virginia, but cross the southern state line into Pennsylvania. Per the guidance given earlier this year, we were advised that we should follow the AOR requirements and submit to this email. The attached cover letter includes locational information as well as additional documentation of the earlier guidance given, as well as a screenshot of the failed attempt to submit via Greenport. Typically AOR's are submitted individually, however since this isn't getting submitted via Greenport all wells are tabbed in the excel summaries and the PDF for maps includes all individual well maps.

Thank you,

Sarah Weigand

CNX | Manager, Permitting Services

CNX Center | 1000 Horizon Vue Drive | Canonsburg, PA 15317

(724) 485-3244 – office | (412) 628-1829 – mobile



cnx.com

Follow us:











From: <u>Donohue, Thomas E</u>

To: Weigand, Sarah; Zachwieja, Becky

Cc: Campbell, Heather; Keller, Joel; Sabocheck, Scott

Subject: [EXTERNAL] CNX - WDTN18UHSM Well Permit Application

Date: Thursday, October 27, 2022 8:46:28 AM

Attachments: WV Well Plat - CNX.pdf

CAUTION: This email originated from outside CNX. Do not click links or open attachments unless you recognize the sender and believe the content is safe.

Sarah and Becky,

Thank you for your notification that this WV well will be crossing into PA. Please be aware of CNX's obligations to submit an Area of Review survey pursuant to PA Code Ch. 78a.52a for the portion of the well that will exist in Pennsylvania, prior to commencing drilling.

Additionally, if the portion of this well in Pennsylvania is drilled below the top of the Onondaga horizon, CNX will need to adhere to provisions of the Oil & Gas Conservation Law, in particular Section 6. This states in part that "....In areas in which no spacing order has been entered and no application is pending, no permit shall be issued for the drilling of a well unless the location of the well is at least three hundred thirty feet from the nearest outside boundary line of the lease on which it is located: Provided, however, That if the lease is included in a voluntary unit, a well may be located without regard to lease lines if it is not within three hundred thirty feet of the nearest unit line....". Please provide a statement whether or not the portion of the well in Pennsylvania will be drilled below the top of the Onondaga.

Links to PA Code Ch. 78a.52a and the Oil & Gas Conservation Law are below for your reference.

PA Code Ch. 78a.52a – Area of Review http://www.pacodeandbulletin.gov/Display/pacode?

file=/secure/pacode/data/025/chapter78a/chap78atoc.html&d=#78a.52a.

Oil & Gas Conservation Law

http://files.dep.state.pa.us/OilGas/BOGM/BOGMPortalFiles/LawsRegsGuidelines/Act359uc.pdf

Please let me know if you have any questions.

Thanks

Thomas E. Donohue, P.G. | Environmental Program Manager Department of Environmental Protection | District Oil & Gas Operations 400 Waterfront Dr. | Pittsburgh, PA 15222

Phone: 412.442.4004 | Fax: 412.442.4328

www.depweb.state.pa.us