

west virginia department of environmental protection

Office of Oil and Gas 601 57th Street, S.E. Charleston, WV 25304 (304) 926-0450 fax: (304) 926-0452

Harold D. Ward, Cabinet Secretary www.dep.wv.gov

Monday, November 13, 2023 PERMIT MODIFICATION APPROVAL Horizontal 6A / New Drill

CNX GAS COMPANY LLC 1000 HORIZON VUE DR.

CANONSBURG, PA 15370

Re: Permit Modification Approval for WDTN18BHSM 47-061-01945-00-00

Lateral Extension

CNX GAS COMPANY LLC

The Office of Oil and Gas has reviewed the attached permit modification for the above referenced permit. The attached modification has been approved and well work may begin. Please be reminded that the oil and gas inspector is to be notified twenty-four (24) hours before permitted well work is commenced.

If there are any questions, please feel free to contact me at (304) 926-0450.

A. Martin James Chief

Operator's Well Number: WDTN18BHSM Farm Name: CONSOL MINING COMPANY LLC U.S. WELL NUMBER: 47-061-01945-00-00 Horizontal 6A New Drill Date Modification Issued: 11/13/2023

Promoting a healthy environment.

WW-6B (04/15)

API NO. 47-06101945

OPERATOR WELL NO. WDTN18BHSM

Well Pad Name: WDTN18

STATE OF WEST VIRGINIA DEPARTMENT OF ENVIRONMENTAL PROTECTION, OFFICE OF OIL AND GAS WELL WORK PERMIT APPLICATION
1) Well Operator: CNX GAS COMPANY LLC 494458046 MONONGA BATTEL WADESTOWN Operator ID County District Quadrangle
2) Operator's Well Number: WDTN18BHSM Well Pad Name: WDTN18 /
3) Farm Name/Surface Owner: CONSOL MINING CO. LLC Public Road Access: CAMP RUN ROAD CR 4
4) Elevation, current ground: 1215' Elevation, proposed post-construction: 1199'
5) Well Type (a) Gas X Oil Underground Storage
Other
(b)If Gas Shallow X Deep Horizontal X
6) Existing Pad: Yes or No YES
7) Proposed Target Formation(s), Depth(s), Anticipated Thickness and Expected Pressure(s): Target formation is Marcellus Shale @ 7815' - 7868' TVD, 53' thick, expected formation pressure ~4600 psi
8) Proposed Total Vertical Depth: 7848' TVD at TD, depending on formation dip
9) Formation at Total Vertical Depth: Marcellus Shale (will not penetrate Onondaga)
10) Proposed Total Measured Depth: 28,378 MD at TD /
11) Proposed Horizontal Leg Length: 19,741' / NOV -1 2023
12) Approximate Fresh Water Strata Depths: 103', 111', 190', 243', 259', 325', 399' WV Department of Environmental Protection
13) Method to Determine Fresh Water Depths: Offset Well Information
14) Approximate Saltwater Depths: 2415', 3045', 3210'
15) Approximate Coal Seam Depths: <u>448'-449', 537'-538', 612'-613', 614'-617', 873'-878', 960'-974'</u>
16) Approximate Depth to Possible Void (coal mine, karst, other): None Anticipated
17) Does Proposed well location contain coal seams directly overlying or adjacent to an active mine? Yes No X
(a) If Yes, provide Mine Info: Name: see mine map
Depth:
Seam:
114004392 Owner:
Seam: CKA 2140043930 Owner: # 1500 118.123 Tode 11. Tode 11. Tode 11. Gayne Signe Milowski, Inspector Signe Anitowski, Inspector Signe
Page 1 of 3

WW-6B (04/15)

APINO. 47-706101945

OPERATOR WELL NO. WDTN18BHSM Well Pad Name: WDTN18

18)

CASING AND TUBING PROGRAM

TYPE	Size (in)	<u>New</u> <u>or</u> <u>Used</u>	Grade	Weight per ft. (lb/ft)	FOOTAGE: For Drilling (ft)	INTERVALS: Left in Well (ft)	CEMENT: <u>Fill-up</u> (Cu. Ft.)/CTS
Conductor	20	New	L/S	<94.0	75	46	96 / CTS
Fresh Water	13.375	New	J-55	54.5	1,180	1,151	940 / CTS ,
Coal	13.375	New	J-55	54.5	1,180	1,151	940 / CTS
Intermediate	9.625	New	J-55	36	2,876	2,847	1,046 / CTS
Production	5.5	New	P-110	23	28,378	28,349 /	2,616 TOC @ 1,550'
Tubing	2.375	New	J-55	4.7	Above assumes RF = 29'	TBD	N/A
Liners	N/A						



ТҮРЕ	Size (in)	<u>Wellbore</u> Diameter (in)	<u>Wall</u> <u>Thickness</u> <u>(in)</u>	Burst Pressure (psi)	<u>Anticipated</u> <u>Max. Internal</u> <u>Pressure (psi)</u>	<u>Cement</u> <u>Type</u>	<u>Cement</u> <u>Yield</u> (cu. ft./k)
Conductor	20	30	.375	N/A	N/A	Type 1	1.18
Fresh Water	13.375	17.5	.380	2,730	<500	Class A	1.19
Coal	13.375	17.5	.380	2,730	<500	Class A	1.19
Intermediate	9.625	12.25	.352	3,520	<2,815	Class A	1.19
Production	5.5	8.75 x 8.5	.415	14,340 /	~11,000	Class A or H	1.1
Tubing	2.375	N/A	.190	7,700	N/A	N/A	N/A
Liners							

PACKERS

Kind:	N/A		
Sizes:			
Depths Set:			

Page 2 of 3

OPERATOR WELL NO. WDTN18BHSM Well Pad Name: WDTN18

19) Describe proposed well work, including the drilling and plugging back of any pilot hole:

Utilize conductor rig to set 20" conductor into solid rock and cement back to surface. MIRU drilling rig. Air drill 17-1/2" hole. Run and cement 13-3/8" fresh water casing. Note that the FW/coal casing will be set just above elevation - the casing will NOT be set below ground level (setting depth to isolate sloughing formations and red beds below the Pittsburgh Coal Seam). Air drill 12-1/4" hole. Run and cement 9-5/8" intermediate casing. Air drill 8-3/4" production hole to curve KOP (this section is typically directionally drilled with a slant/tangent profile for anti-collision and for lateral spacing). Displace hole with 12.0-12.8 ppg SOBM. Drill 8-1/2" curve from KOP to landing point. Continue drilling 8-1/2" lateral to TD (geosteer this section to remain in Marcellus target window). Perform clean-up cycle to condition well. Run and cement 5-1/2" production casing. Suspend well and skid to next well or RDMO drilling rig.

20) Describe fracturing/stimulating methods in detail, including anticipated max pressure and max rate:

Test production casing and toe prep well. MIRU stimulation/hydraulic fracturing equipment. Fracture well by pumping required number of stages utilizing plug-and-perf method. Max anticipated treating pressure is ~11,000 psi and max anticipated treating pump rate is ~100 bpm. Number of stages and stage spacing to be finalized after drilling. After last stimulation stage, drill out frac plugs and clean-out well to PBTD. Flow back and clean-up well. Tie well into production. Run tubing when required.

21) Total Area to be disturbed, including roads, stockpile area, pits, etc., (acres):	28.06
22) Area to be disturbed for well pad only, less access road (acres):	24.6

23) Describe centralizer placement for each casing string:

Fresh water string: centralize shoe joint and every other joint to surface - utilize bow spring centralizers. Intermediate string: centralize shoe joint and every 3rd joint to surface - utilize rigid/bow spring centralizers. Production string: centralize every joint from shoe to TOC - utilize single piece/rigid bow centralizers. Actual centralizer placement may be changed based on hole conditions.

24) Describe all cement additives associated with each cement type:

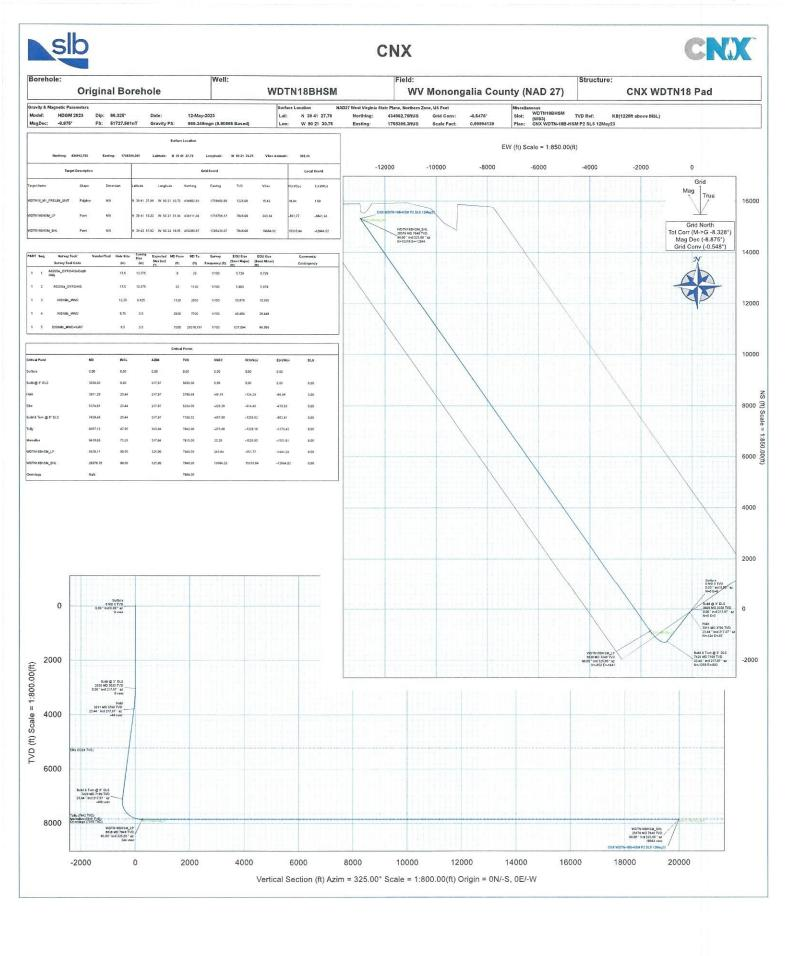
Fresh water/coal string: Class A cement with 1%-3% CaCl2 and 1/4 pps cello-flake/LCM. Intermediate string: Class A cement with 0%-2% CaCl2 and 1/4 pps cello-flake/LCM. Production string: Class A or H cement or Class H:Poz blend with dry blend and/or liquid additives including retarder, suspension agent, gas block, defoamer, fluid loss control, extender, dispersant, anti-settling agent. Actual cement blends may vary slightly depending upon cementing service company utilized.

25) Proposed borehole conditioning procedures:

Air sections are typically vertical holes - will ensure the hole is clean at section TD prior to TOOH to run casing (may require mist and/or soap to clean the hole). For the production hole - once at TD, circulate at max flowrate with max rotation until the shakers clean-up (typically requires multiple bottoms-up). For the production casing - once on bottom with casing, circulate a minimum of one hole volume prior to pumping cement.

*Note: Attach additional sheets as needed.

Page 3 of 3



September 13, 2023

WDTN18 M1 WV Area of Review

In accordance with WVDEP 35CSR8 Section 5.11, all known shallow oil and gas (SOG) wells have been identified within a 500' radius of the WDTN18 M1 wells that are within West Virginia state boundary. These wells extended their origination in West Virginia cross the state line into Pennsylvania. Any SOG well that falls within the Area of Review (AOR) has been reviewed and is provided in a list that includes API, Operator, Well Name, Well Number, Status, Formation at TD, Total Depth, and Lat/Long (see Figures 3 and 6).

The Marcellus Shale of the Wadestown area is found at an approximate True Vertical Depth (TVD) of 8,000'. In the Wadestown area, there were very few wells that produced from formations deeper than the Bayard Sand (approximately 3,600'). With that being said, there are **no known vertical wells that reach a total depth within 1,500 vertical feet of the Marcellus Shale**. Based on our experience with frac communication and shallow wells, CNX Geology feels that it is highly unlikely for communication to occur with any wells producing in the area above the WDTN18 M1 wells.

The current hypothesis for SOG Communication is that Marcellus frac fluids and pressure intersect and migrate up a nearby fault that acts as a conduit for upward migration and intersection with high permeability reservoirs of the Alexander and Benson. These reservoirs are not developed in the area. Geomechanical data is available that suggests the Tully Limestone to be an adequate upward frac barrier for Marcellus hydraulic fracturing. This data was collected from dipole sonic logs. CNX's nearest sonic data is from the NV20CCV well (Figure 4), approximately 21.4 miles north of the WDTN18 pad. Frac modeling (Figure 5) of the Marcellus in the area does not show significant upward frac growth.

There are no known CNX Marcellus lateral wells that lie within 500' of the proposed WDTN18 M1 wells. If any CNX Marcellus wells existed within 500' of the WDTN18 laterals, we would monitor and utilize the Production Control Room (PCR) to set up alarms via CygNet for any abrupt casing pressure or water rate changes. Those variances are outlined below. If the CNX PCR receives an alarm, the process is to notify the production foreman and production engineer responsible for the pad so that they can analyze if a frac hit is imminent, or if the alarm is of little to no concern. Should a communication event occur that triggers DEP notification requirements per 35CRS8 Section 9.3.a, CNX will follow and implement applicable guidance documents regarding incident reporting and resolution.

- 20% positive or negative rate of change for hourly water log period
- 10% positive or negative rate of change for casing pressure over a period of 30 minutes

There are no 3rd Party Marcellus lateral wells that lie within 500' of the proposed WDTN18 M1 wells in West Virginia.

1 | Page

September 13, 2023



Figure 1. Zero 3rd Party Marcellus wells lie within a 500' buffer around the proposed WDTN18 laterals, producing from the Marcellus Shale, shown below.

Well Name/API	Formation	Operator	Orientation	Within Zone of Influence	TVD Depth (ft)
N/A					

Figure 2. Zero CNX wells producing from formations within 1,500' above or below the Marcellus Shale and within 500' of proposed WDTN18 laterals.

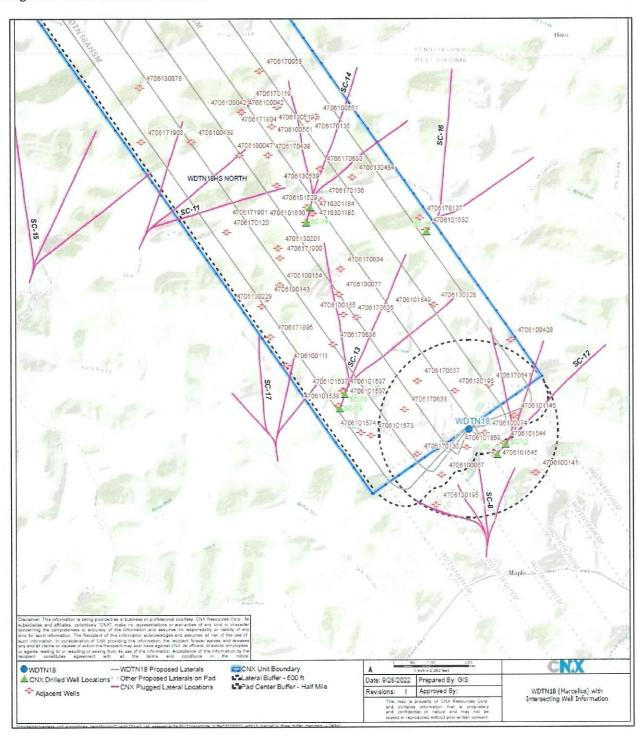
Well Name/API	Formation	Operator	Orientation	Within Zone of Influence	TVD Depth (ft)
N/A					

2 | Page



WDTN18 M1 Pad Risk Assessment Review

September 13, 2023 Figure 3. 18 wells lie within a 500' buffer around the WDTN18 M1 pad that penetrate the Big Injun Sand or deeper horizons (highlighted green in the table on page 6). The deepest well is 3,740' and produces from the Bayard Sand. No known SOG Communication events have occurred in this area. The pink horizontal wells in the figure below are Pittsburgh Coal seam horizontal laterals.



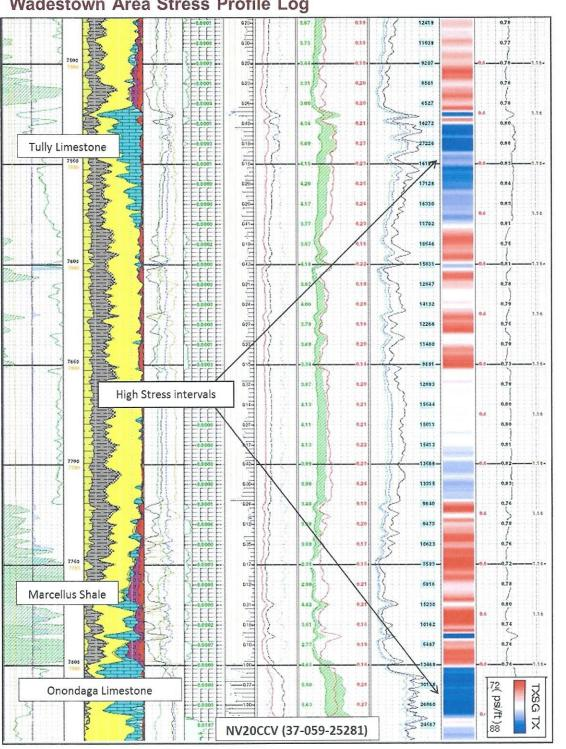
3 | Page



WDTN18 M1 Pad Risk Assessment Review

September 13, 2023

Figure 4. Stratigraphic intervals of high stress should serve as adequate confining layers, or frac barriers, for a Marcellus frac, seen below in the Wadestown Area Stress Profile log.



Wadestown Area Stress Profile Log

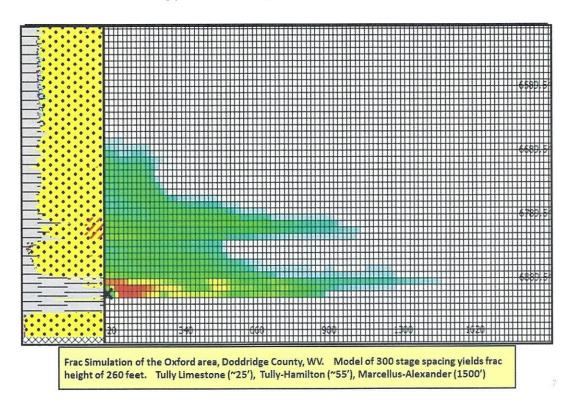
4 | Page



WDTN18 M1 Pad Risk Assessment Review

September 13, 2023

Figure 5. Stratigraphic intervals of high stress should serve as adequate frac barriers for a Marcellus frac. The frac modeling example below is from the Oxford area of western Doddridge County, where the Hamilton and Tully are much thinner than Wadestown. Frac modeling predicts frac height of approximately 300'.



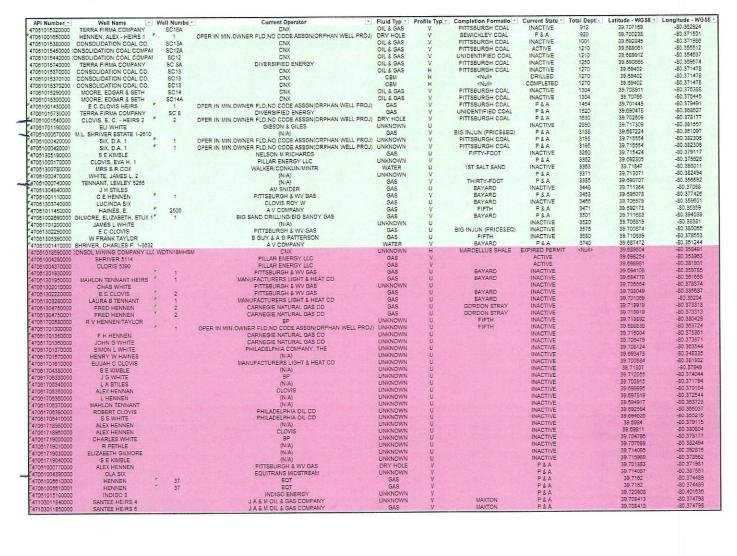
5 | Page



WDTN18 M1 Pad Risk Assessment Review

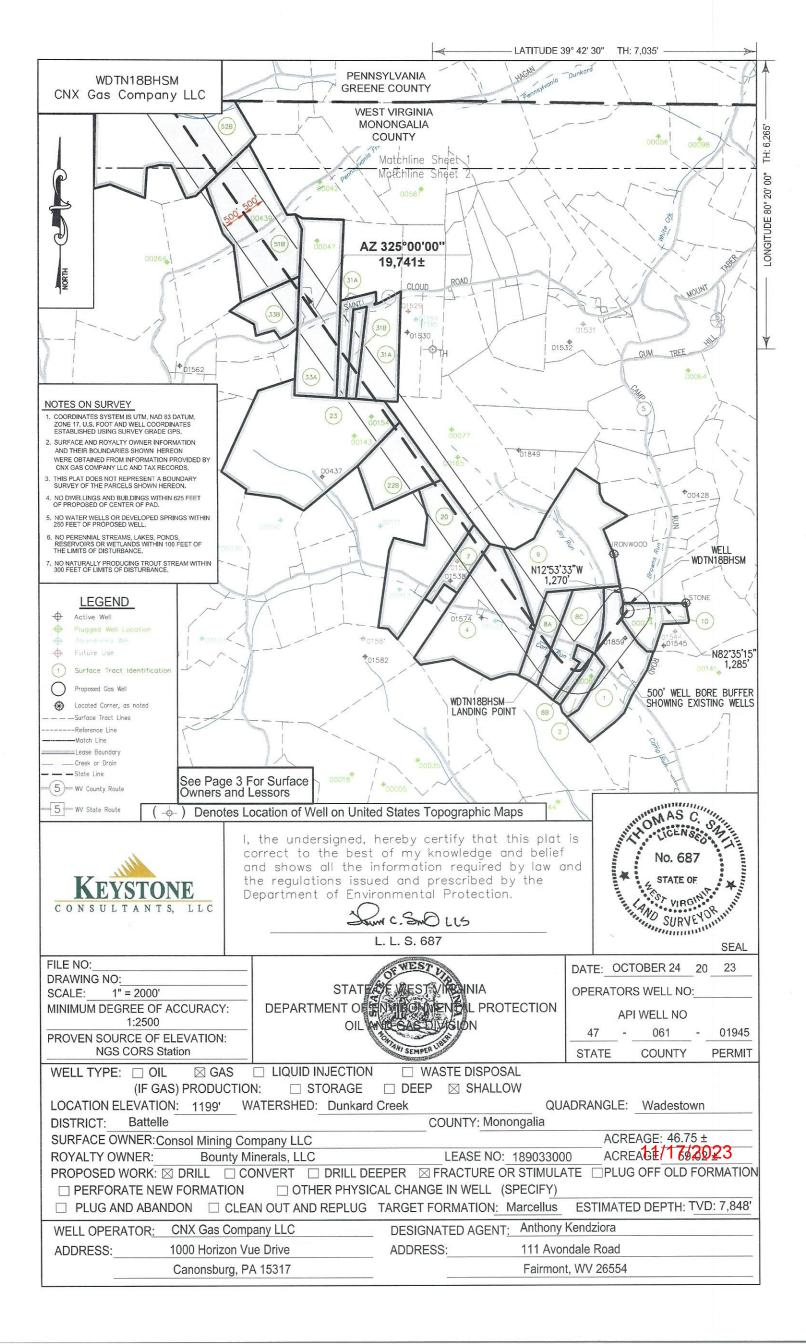
September 13, 2023

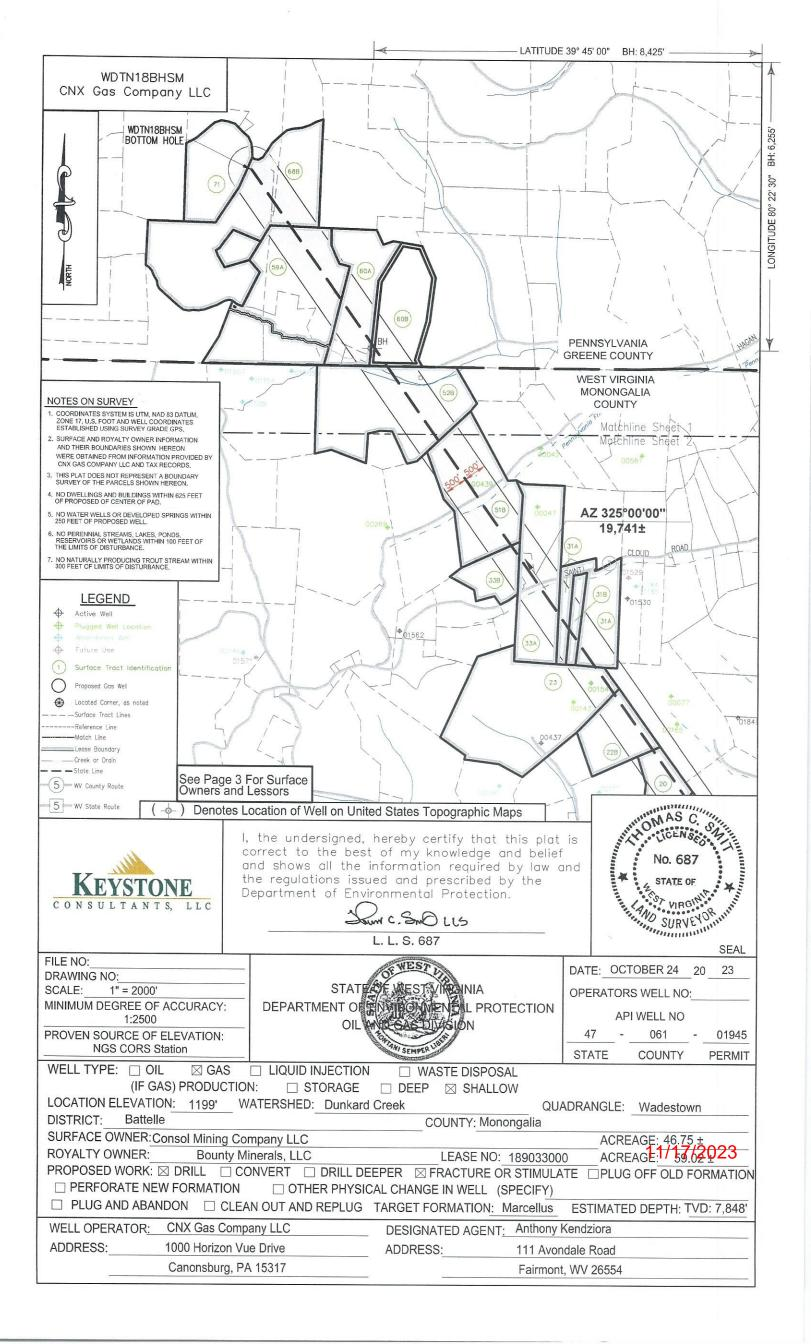
Figure 6. 70 wells lie within the 500' buffer of the entire WDTN18 M1 wells and pad. With the data available, only 18 of them can be verified to penetrate the Big Injun Sand or deeper stratigraphy (green). 14 of them are Pittsburgh Coal seam wells. 38 wells have no Formation or TD information available (status highlighted pink). Completion reports are not available for these on the WVGES website.



11/17/2023

6 | Page





	WDTN18BHSM					
CNX	Gas Company LLC	PAGE 3 OF 7		/		
RACTID	SURFACE OWNER	LESSOR	PIN			
1	Consol Mining Company LLC	Bounty Minerals, LLC	1-9-37	\neg / \land	2	
		Bounty Minerals III Acquisitions, LLC	1-12-7		2500,	WDTN18BHSM
		LOLA Drilling I, LLC		= /	\searrow	\prec
RACTID	SURFACE OWNER	Rice Drilling B, LLC LESSOR	PIN	$+$ $ $ \setminus		5)
2	CNX RCPC LLC	Marion C. Martell	1-12-6	\exists \land	\backslash	00074
		Terra Firma Company CNX Land LLC		- \	01859	01544 01545
RACTID	SURFACE OWNER	LESSOR	PIN		/	/
4	Consol Mining Company LLC	Fred C. Park, et al Consolidation Coal Company	1-9-35		00087	00141
		CONSOL Mining Company LLC			00007	
		CNX Resource Holdings LLC		7	1"=	2000'
		Joseph S. Delaney		-		
		Michael S. Delaney			Well References	
		Earlene Owens and Robert Owens, w/h Nancy Paulovicks and Jay E. Paulovicks, w/h		- -	REFERE	ENCE
		Martha A. Pryor, a/k/a Martha Ann Pryor by Robert Owens as				7 -426
		Agent	ļ	-	N16*49'53 483'	3"W- L REFERENCE
		W. James Shannon Leon E. Delaney		-		U STAKE
		Jeff T. Delaney				
		Mary Ellen Bell Lee E. Delaney		-		
		Martha Ann Price		- 1,	" = 1500'	TN18BHSM
		George William Cummins, Jr. David Allen Jolliffe and Donna Sue A. Jolliffe, h/w				SURFACE HOLE LOCATION (SH
		Lisa Ellen May and Gary A. May, w/h				UTM 17 NAD 83 N: 4393673.74
ACTID	SURFACE OWNER	LESSOR	PIN			E: 555018.00
7	Consol Mining Company LLC	Ronnie Lee Jones and Elizabeth Ann Jones, h/w Consolidation Coal Company	1-9-30	-		NAD 83, WV NORTH N: 435000.128
		CONSOL Mining Company LLC		_		N: 435000.128 E: 1726962.442
ACTID	SURFACE OWNER	CNX Resource Holdings LLC LESSOR	PIN	-		LAT/LON DATUM NAD 83
8A	Consol Mining Company LLC	Martha Sue Kerr	1-9-36			LAT: 39°41'28.081" LON: 80°21'30.028"
		Larry A. Kerr				LANDING POINT
		Antero Resources Corporation				UTM 17 NAD 83
		Bruce Scott Carpenter				N: 4393405.91 E: 554522.33
		Patti Carpenter Bruce P. Carpenter				NAD 83, WV NORTH
		Jeannine Osmanski and Robert E. Osmanski, w/h				N: 434148.436 E: 1725321.277
						LAT/LON DATUM NAD 83
						1 AT. 00044140 E008
						LAT: 39°41'19.508"
						LON: 80°21'50.918"
				WDTN18 W	ELL PAD	LON: 80°21'50.918" BOTTOM HOLE LOCATION (BH UTM 17 NAD 83
				WDTN18 W	ELL PAD	LON: 80°21'50.918" BOTTOM HOLE LOCATION (BI
						LON: 80°21'50.918" BOTTOM HOLE LOCATION (BH UTM 17 NAD 83 N: 4398274.66 E: 550990.77 NAD 83, WV NORTH
				WDTN18AHSM ()	O WDTN18UHSM	LON: 80°21'50.918" BOTTOM HOLE LOCATION (BH UTM 17 NAD 83 N: 4398274.66 E: 550990.77
					O WDTN18UHSM O WDTN18EHSM	LON: 80°21'50.918" BOTTOM HOLE LOCATION (BH UTM 17 NAD 83 N: 4398274.66 E: 550990.77 NAD 83, WV NORTH N: 450318.333 E: 1713999.842 LAT/LON DATUM NAD 83
				WDTN18AHSM () WDTN18BHSM ()	O WDTN18UHSM O WDTN18EHSM	LON: 80°21'50.918" BOTTOM HOLE LOCATION (BH UTM 17 NAD 83 N: 4398274.66 E: 550990.77 NAD 83, WV NORTH N: 450318.333 E: 1713999.842 LAT/LON DATUM NAD 83 LAT: 39°43'58.213"
				WDTN18AHSM () WDTN18BHSM ()	O WDTN18UHSM O WDTN18EHSM O WDTN18DHSM	LON: 80°21'50.918" BOTTOM HOLE LOCATION (BH UTM 17 NAD 83 N: 4398274.66 E: 55090.77 NAD 83, WV NORTH N: 450318.333 E: 1713999.842 LAT/LON DATUM NAD 83 LAT: 39°43'58.213" LON: 80°24'17.824"
CON	SULTANTS, LLC	I, the undersigned, hereby cert correct to the best of my kno and shows all the information the regulations issued and pre Department of Environmental F Crew c.Swo L.L.S. 687	owledg requir scribe Protec	wDTN18AHSM O(wDTN18BHSM O(wDTN18CHSM O(wDTN18CHSM O(at this plat e and belief red by law o d by the	O WDTN18UHSM O WDTN18EHSM O WDTN18DHSM	LON: 80°21'50.918" BOTTOM HOLE LOCATION (BH UTM 17 NAD 83 N: 4398274.66 E: 55090.77 NAD 83, WV NORTH N: 450318.333 E: 1713999.842 LAT/LON DATUM NAD 83 LAT: 39°43'58.213" LON: 80°24'17.824"
		correct to the best of my kno and shows all the information the regulations issued and pre Department of Environmental F	owledg requir scribe Protec	wDTN18AHSM O(wDTN18BHSM O(wDTN18CHSM O(wDTN18CHSM O(at this plat e and belief red by law o d by the	O WDTN18UHSM O WDTN18EHSM O WDTN18DHSM	LON: 80°21'50.918" BOTTOM HOLE LOCATION (BI UTM 17 NAD 83 N: 4398274.66 E: 550990.77 NAD 83, WV NORTH N: 450318.333 E: 1713999.842 LAT7LON DATUM NAD 83 LAT: 39°43'58.213" LON: 80°24'17.824" NO. 687 STATE OF VIR GINLOR SURVEYOR
FILE NO	D:	correct to the best of my kno and shows all the information the regulations issued and pre Department of Environmental F L. L. S. 687	owledg requir scribe Protec	WDTN18AHSM O(WDTN18BHSM O(WDTN18CHSM O(at this plat e and belief red by law o d by the tion.	O WDTN18UHSM O WDTN18EHSM O WDTN18DHSM	LON: 80°21'50.918" BOTTOM HOLE LOCATION (BI UTM 17 NAD 83 N: 4398274.66 E: 550990.77 NAD 83, WV NORTH N: 450318.333 E: 1713999.842 LAT/LON DATUM NAD 83 LAT: 39°43'58.213" LON: 80°24'17.824" NO. 687 STATE OF VIRGINITY SURVEYOR
FILE NO	D: NG NO:	correct to the best of my kno and shows all the information the regulations issued and pre Department of Environmental F L. L. S. 687	viedg requir scribe Protec	WDTN18AHSM O(WDTN18BHSM O(WDTN18CHSM O(at this plat e and belief red by law o d by the tion.	O WDTN18UHSM O WDTN18EHSM O WDTN18DHSM	LON: 80°21'50.918" BOTTOM HOLE LOCATION (B) UTM 17 NAD 83 N: 4398274.66 E: 550990.77 NAD 83, WV NORTH N: 450318.333 E: 1713999.842 LAT/LON DATUM NAD 83 LAT: 39°43'58.213" LON: 80°24'17.824" NO. 687 STATE OF VIR GINUT SURVEY OR SURVEY OR SEA TOBER 24 20 23
FILE NO DRAWII SCALE:	D:	correct to the best of my kno and shows all the information the regulations issued and pre Department of Environmental F C.S.C L. L. S. 687	viedg requir scribe Protec	WDTN18AHSM O(WDTN18BHSM O(WDTN18CHSM O(at this plat e and belief red by law o d by the tion.	O WDTN18UHSM O WDTN18EHSM O WDTN18DHSM is and Date: OC OPERATORS V	LON: 80°21'50.918" BOTTOM HOLE LOCATION (B) UTM 17 NAD 83 N: 4398274.66 E: 550990.77 NAD 83, WV NORTH N: 450318.333 E: 1713999.842 LAT/LON DATUM NAD 83 LAT: 39°43'58.213" LON: 80°24'17.824" NO. 687 STATE OF VIRGINIUM SURVEYOR VIRGINIUM SEA TOBER 24 20 23
FILE NO DRAWII SCALE: MINIMU	D:	correct to the best of my kno and shows all the information the regulations issued and pre Department of Environmental F Correct C.S.CO L. L. S. 687 L. L. S. 687 DEPARTMENT OF MEST OIL WITCO DI	viedg requir scribe Protec	WDTN18AHSM O(WDTN18BHSM O(WDTN18CHSM O(at this plat e and belief red by law o d by the tion.	O WDTN18UHSM O WDTN18EHSM O WDTN18DHSM is and Date: OC OPERATORS V	LON: 80°21'50.918" BOTTOM HOLE LOCATION (B) UTM 17 NAD 83 N: 4398274.66 E: 550990.77 NAD 83, WV NORTH N: 450318.333 E: 1713999.842 LAT/LON DATUM NAD 83 LAT: 39°43'58.213" LON: 80°24'17.824" NO. 687 STATE OF VIRGING SURVEY OR SURVEY OR SEA TOBER 24 20 23 WELL NO:
FILE NO DRAWII SCALE: MINIMU	D:	correct to the best of my known and shows all the information the regulations issued and pre Department of Environmental F Conversion C.S. L. L. S. 687 L. L. S. 687 DEPARTMENT OF MEST OIL WILCOMPENDENT	viedg requir scribe Protec	WDTN18AHSM O(WDTN18BHSM O(WDTN18CHSM O(at this plat e and belief red by law o d by the tion.	O WDTN18UHSM O WDTN18EHSM O WDTN18DHSM is and DATE: OC OPERATORS V AP 47 -	LON: 80°21'50.918" BOTTOM HOLE LOCATION (B) UTM 17 NAD 83 N: 4398274.66 E: 550990.77 NAD 83, WV NORTH N: 450318.333 E: 1713999.842 LAT: 39°43'58.213" LON: 80°24'17.824" NO. 687 STATE OF VIR GINUT SURVEY OR UN SURVEY OR UN SURVEY OR UN SURVEY OR UN SURVEY OR UN SURVEY OR UN SEA
FILE NC DRAWII SCALE: MINIMU PROVE	D: NG NO: 1" = 1000' JM DEGREE OF ACCURAC 1:2500 N SOURCE OF ELEVATION NGS CORS Station	Correct to the best of my known and shows all the information the regulations issued and pre Department of Environmental F Correct C.S.C. L. L. S. 687 L. L. S. 687 DEPARTMENT OF THEST OIL WILL SENPER UNITED TO SENPER UNITED TO	ELCS	WDTN18AHSM O(WDTN18BHSM O(WDTN18CHSM O(at this plat e and belief red by law o d by the tion.	O WDTN18UHSM O WDTN18EHSM O WDTN18DHSM is f and DATE: OC OPERATORS V AP	LON: 80°21'50.918" BOTTOM HOLE LOCATION (BI UTM 17 NAD 83 N: 4398274.66 E: 550990.77 NAD 83, WV NORTH N: 450318.333 E: 1713999.842 LAT/LON DATUM NAD 83 LAT/LON DATUM NAD 83 LAT/LON DATUM NAD 83 LAT/LON BATUM NAD 83 LAT/LON BATUM NAD 83 LAT/LON BATUM NAD 83 LAT: 39°43'58.213" LON: 80°24'17.824" NO. 687 STATE OF VIRGINUM SURVEY OR SURVEY OR SEA TOBER 24 20 23 VELL NO: 061 0194
FILE NO DRAWII SCALE: MINIMU	D: NG NO: IM DEGREE OF ACCURAC 1:2500 N SOURCE OF ELEVATIOI NGS CORS Station TYPE: □ OIL ⊠ G	AS LIQUID INJECTION WAS	viedg requi scribe rotec LLS SCINIA	WDTN18AHSM O(WDTN18BHSM O(WDTN18CHSM O(at this plat e and belief red by law of d by the tion.	O WDTN18UHSM O WDTN18EHSM O WDTN18DHSM is and DATE: OC OPERATORS V AP 47 -	LON: 80°21'50.918" BOTTOM HOLE LOCATION (BI UTM 17 NAD 83 N: 4398274.66 E: 550890.77 NAD 83, WV NORTH N: 450318.333 E: 1713999.842 LAT/LON DATUM NAD 83 LAT: 39°43'58.213" LON: 80°24'17.824" NO. 687 STATE OF VIRGINIUM SURVEYOR SURVEYOR TOBER 24 20 23 WELL NO 061 - 0194
FILE NC DRAWII SCALE: MINIMU PROVE	D: NG NO: IM DEGREE OF ACCURAC 1:2500 N SOURCE OF ELEVATION NGS CORS Station TYPE:	CTION:	ELCS	WDTN18AHSM O(WDTN18BHSM O(WDTN18CHSM O(WDTN18CHSM O(at this plat e and belief red by law of d by the tion.	O WD TN 18UH SM O WD TN 18EH SM O WD TN 18DH SM is fand DATE: OC OPERATORS V AP 47 - STATE	LON: 80°21'50.918" BOTTOM HOLE LOCATION (BI UTM 17 NAD 83 N: 4398274.66 E: 550990.77 NAD 83, WV NORTH N: 4398274.66 E: 550990.77 NAD 83, WV NORTH N: 450318.333 E: 1713999.842 LAT/LON DATUM NAD 83 LAT: 39°43'58.213" LON: 80°24'17.824" NO. 687 STATE OF VIRGINUT SURVEYOR SEA TOBER 24 20 VIRGINUT SEA TOBER 24 20 VIRGINUT VIRGINUT SEA TOBER 24 20 VIRGINUT VIRGINUT
FILE NC DRAWII SCALE: MINIMU PROVE WELL	D: NG NO: 1" = 1000' M DEGREE OF ACCURAC 1:2500 N SOURCE OF ELEVATION NGS CORS Station TYPE: OIL G. (IF GAS) PRODUC ON ELEVATION: 1199	AS LIQUID INJECTION WAS AS LIQUID INJECTION WAS CTION: STORAGE DEEP WATERSHED: Dunkard Creek	E DISP Market School	WDTN18AHSM O(WDTN18BHSM O(WDTN18CHSM O(WDTN18CHSM O(at this plat e and belief red by law of d by the tion. PROTECTION OSAL ALLOW QU	O WD TN 18UH SM O WD TN 18EH SM O WD TN 18DH SM is fand DATE: OC OPERATORS V AP 47 - STATE	LON: 80°21'50.918" BOTTOM HOLE LOCATION (BI UTM 17 NAD 83 N: 4398274.66 E: 550990.77 NAD 83, WV NORTH N: 450318.333 E: 1713999.842 LAT/LON DATUM NAD 83 LAT/LON DATUM NAD 83 LAT/LON DATUM NAD 83 LAT/LON BATUM NAD 83 LAT/LON BATUM NAD 83 LAT/LON BATUM NAD 83 LAT: 39°43'58.213" LON: 80°24'17.824" NO. 687 STATE OF VIRGINUM SURVEY OR SURVEY OR SEA TOBER 24 20 23 VELL NO: 061 0194
FILE NC DRAWII SCALE: MINIMU PROVE WELL UCATIO	D: NG NO: JM DEGREE OF ACCURAC 1:2500 N SOURCE OF ELEVATION NGS CORS Station TYPE: □ OIL ☑ G. (IF GAS) PRODUC ON ELEVATION: 1199 CT: Battelle	AS LIQUID INJECTION WAS AS LIQUID INJECTION WAS CTION: STORAGE DEEP WATERSHED: Dunkard Creek	E DISP Market School	WDTN18AHSM O(WDTN18BHSM O(WDTN18CHSM O(WDTN18CHSM O(at this plat e and belief red by law of d by the tion.	O WD TN 18UHSM O WD TN 18EHSM O WD TN 18DHSM is and DATE: OC OPERATORS V AP 47 	LON: 80°21'50.918" BOTTOM HOLE LOCATION (BI UTM 17 NAD 83 N: 4398274.66 E: 550990.77 NAD 83, WV NORTH N: 450318.333 E: 1713999.842 LAT/LON DATUM NAD 83 LAT/LON DATUM NAD 83 LAT/LON DATUM NAD 83 LAT/LON BATUM NAD 83 LAT/LON BATUM NAD 83 LAT: 39°43'58.213° LON: 80°24'17.824° NO. 687 STATE OF VIRGINUE SEA TOBER 24 20 VIRGINUE SEA TOBER 24 20 VIRGINUE SEA TOBER 24 20 VIRCUE VELL NO: O61 0194 COUNTY PERMIT
FILE NC DRAWII SCALE: MINIMU PROVE WELL VWELL LOCATIO DISTRI SURFA	D:NG NO: If = 1000' JM DEGREE OF ACCURAC 1:2500 N SOURCE OF ELEVATION NGS CORS Station TYPE: OIL Ø G (IF GAS) PRODUC ON ELEVATION: 1199 CT: Battelle ACE OWNER: Consol Mini	AS LIQUID INJECTION WAS AS LIQUID INJECTION WAS CTION: STORAGE DEEP WATERSHED: Dunkard Creek COL COL COL COL COL COL COL COL	owledg requi scribe rotec LLS SON ELS SON TE DISP SON TE DISP SON	WDTN18AHSM O(WDTN18BHSM O(WDTN18CHSM O(WDTN18CHSM O(at this plat e and belief red by law of d by the tion. PROTECTION OSAL ALLOW QU Monongalia	O WDTN18UHSM O WDTN18EHSM O WDTN18EHSM is fand DATE: OC OPERATORS V AP 47 - STATE ADRANGLE: ACRE	LON: 80°21'50.918" BOTTOM HOLE LOCATION (BI UTM 17 NAD 83 N: 4398274.66 E: 550990.77 NAD 83, WV NORTH N: 450318.333 E: 1713999.842 LAT/LON DATUM NAD 83 LAT: 39°43'58.213" LON: 80°24'17.824" NO. 687 STATE 0F STATE 0F NO. 687 STA
FILE NC DRAWII SCALE: MINIMU PROVE WELL VWELL LOCATIO DISTRI SURFA ROYAL	D: NG NO: 1" = 1000' IM DEGREE OF ACCURAC 1:2500 N SOURCE OF ELEVATION NGS CORS Station TYPE: OIL \boxtimes G (IF GAS) PRODUC ON ELEVATION: 1199 CT: Battelle CE OWNER: Consol Mini TY OWNER: Bou	Correct to the best of my known and shows all the information the regulations issued and pre Department of Environmental F C.S.C L. L. S. 687 DEPARTMENT OF TEST DEPARTMENT OF TEST OIL N: DEPARTMENT OF TEST OIL CONTENT AS LIQUID INJECTION WAS CTION: STORAGE DEEP WATERSHED: Dunkard Creek CONTENT	ELASE I	WDTN18AHSM O(WDTN18BHSM O(WDTN18CHSM O(WDTN18CHSM O(e and belief red by law of d by the tion. PROTECTION OSAL ALLOW QU Monongalia	O WD TN 18UH SM O WD TN 18EH SM O WD TN 18DH SM is and DATE: OC OPERATORS V AP 47 - STATE ADRANGLE: ACRE 00 ACRE	LON: 80°21'50.918" BOTTOM HOLE LOCATION (B) UTM 17 NAD 83 N: 4398274.66 E: 55090.77 NAD 83, WV NORTH N: 450318.333 E: 1713999.842 LAT/LON DATUM NAD 83 LAT: 39°43'58.213" LON: 80°24'17.824" NO. 687 STATE OF VIRGINUT NO. 687 STATE OF VIRGINUT SEA TOBER 24 20 23 WELL NO 061 - 0194 COUNTY PERMI Wadestown ACE1 7462/0223 EAGE: 59.02 ±
FILE NC DRAWII SCALE: MINIMU PROVE WELL VWELL LOCATIO DISTRI SURFA ROYAL	D:NG NO: If = 1000' JM DEGREE OF ACCURAC 1:2500 N SOURCE OF ELEVATION NGS CORS Station TYPE: OIL Ø G (IF GAS) PRODUC ON ELEVATION: 1199 CT: Battelle ACE OWNER: Consol Mini	Correct to the best of my known and shows all the information the regulations issued and pre Department of Environmental F C.S.O L. L. S. 687 DEPARTMENT OF VEST N: DEPARTMENT OF VEST OIL VIENT AS LIQUID INJECTION WAS CTION: STORAGE DEEP WATERSHED: Dunkard Creek COUNT ing Company LLC UNIVERT DRILL DEEPER SFR	ELLS NEAL F SON NEAL F SON ELLS NEAL F SON UNTY: LEASE I CACTUR	WDTN18AHSM O(WDTN18BHSM O(WDTN18CHSM O(WDTN18CHSM O(WDTN18CHSM O(at this plat e and belief red by law of d by the tion. PROTECTION OSAL ALLOW QU Monongalia	O WD TN 18UH SM O WD TN 18EH SM O WD TN 18DH SM is and DATE: OC OPERATORS V AP 47 - STATE ADRANGLE: ACRE 00 ACRE	LON: 80°21'50.918" BOTTOM HOLE LOCATION (B) UTM 17 NAD 83 N: 4398274.66 E: 55090.77 NAD 83, WV NORTH N: 450318.333 E: 1713999.842 LAT/LON DATUM NAD 83 LAT: 39°43'58.213" LON: 80°24'17.824" NO. 687 STATE OF VIRGINUT NO. 687 STATE OF VIRGINUT SEA TOBER 24 20 23 WELL NO 061 - 0194 COUNTY PERMI Wadestown ACE1 7462/0223 EAGE: 59.02 ±
FILE NC DRAWIN SCALE: MINIMU PROVE WELL LOCATIO DISTRI SURFA ROYAL PROPO	D: NG NO: 1" = 1000' JM DEGREE OF ACCURAC 1:2500 N SOURCE OF ELEVATION NGS CORS Station TYPE: OIL G. (IF GAS) PRODUC ON ELEVATION: 1199 CT: Battelle ACE OWNER: Consol Mini TY OWNER: Bou DSED WORK: DRILL ERFORATE NEW FORMAT	Correct to the best of my known and shows all the information the regulations issued and pre Department of Environmental F C.S.C. L. L. S. 687 DEPARTMENT OF N: DEPARTMENT OF OIL AS LIQUID INJECTION WAS CTION: STORAGE DEEP WATERSHED: Dunkard Creek CONVERT DRILL DEEPER CON UNIT CONVERT DRILL DEEPER FR ION OTHER PHYSICAL CHANGE II	EASE I NELLS	WDTN18AHSM O(WDTN18BHSM O(WDTN18CHSM O(WD	O WDTN18UHSM O WDTN18EHSM D WDTN18DHSM is fand DATE: OC OPERATORS V AP 47 - STATE ADRANGLE: ACRE 00 ACRE 10 ACRE	LON: 80°21'50.918" BOTTOM HOLE LOCATION (B) UTM 17 NAD 83 N: 4398274.66 E: 550990.77 NAD 83, WV NORTH N: 450318.333 E: 1713999.842 LAT/LON DATUM NAD 83 LAT: 39°43'58.213" LON: 80°24'17.824" NO. 687 STATE OF NO. 687 STATE OF VIRGINIC VIRGINIC SURVEYOR VIRGINIC SURVEYOR VIRGINIC
FILE NC DRAWII SCALE: MINIMU PROVE WELL LOCATIO DISTRI- SURFA ROYAL PROPC	D: NG NO: 1" = 1000' JM DEGREE OF ACCURAC 1:2500 N SOURCE OF ELEVATION NGS CORS Station TYPE: OIL G. (IF GAS) PRODUC ON ELEVATION: 1199 CT: Battelle ACE OWNER: Consol Mini TY OWNER: Bou DSED WORK: DRILL ERFORATE NEW FORMAT	Correct to the best of my known and shows all the information the regulations issued and pre Department of Environmental F C.S.C. L. L. S. 687 DEPARTMENT OF N: N: N: DEPARTMENT OF OIL AS LIQUID INJECTION WAS CTION: STORAGE DEEP WATERSHED: Dunkard Creek COL ing Company LLC Unty Minerals, LLC	EASE I NELLS	WDTN18AHSM O(WDTN18BHSM O(WDTN18CHSM O(WD	O WDTN18UHSM O WDTN18EHSM D WDTN18DHSM is fand DATE: OC OPERATORS V AP 47 - STATE ADRANGLE: ACRE 00 ACRE 10 ACRE	LON: 80°21'50.918" BOTTOM HOLE LOCATION (BI UTM 17 NAD 83 N: 4398274.66 E: 550990.77 NAD 83, WV NORTH N: 450318.333 E: 1713999.842 LAT/LON DATUM NAD 83 LAT: 39°43'58.213" LON: 80°24'17.824" NO. 687 STATE 0F NO. 687 STATE 0F VIRGINUT SURVEYOR SEA TOBER 24 20 23 VELL NO 061 - 0194 COUNTY PERMIT Wadestown ACE1 7462/923
FILE NC DRAWIN SCALE: MINIMU PROVE WELL UCATIO DISTRI SURFA ROYAL PROPC PROPC	D: NG NO: 1" = 1000' JM DEGREE OF ACCURAC 1:2500 N SOURCE OF ELEVATION NGS CORS Station TYPE: OIL GA (IF GAS) PRODUC ON ELEVATION: 1199 CT: Battelle ACE OWNER: Consol Mini TY OWNER: Bou DSED WORK: DRILL ERFORATE NEW FORMAT LUG AND ABANDON	Correct to the best of my known and shows all the information the regulations issued and predepartment of Environmental Formation the regulation of Environmental Formation (Environmental Formation (Enviro	NEAL F SON NEAL F SON TE DISP SON TE DISP SON UNTY: LEASE I ACTUF N WELL RMATIC	WDTN18AHSM O(WDTN18BHSM O(WDTN18CHSM O(WDTN18CHSM O(WDTN18CHSM O(C at this plat e and belief red by law of d by the tion. PROTECTION OSAL ALLOW QU Monongalia NO: 18903300 RE OR STIMULA (SPECIFY)_ DN: Marcellus	O WD TN 18UH SM O WD TN 18EH SM O WD TN 18DH SM is and DATE: OC OPERATORS V AP 47 	LON: 80°21'50.918" BOTTOM HOLE LOCATION (B) UTM 17 NAD 83 N: 4398274.66 E: 550990.77 NAD 83, WV NORTH N: 450318.333 E: 1713999.842 LAT/LON DATUM NAD 83 LAT: 39°43'58.213" LON: 80°24'17.824" NO. 687 STATE OF NO. 687 STATE OF VIRGINIC VIRGINIC SURVEYOR VIRGINIC SURVEYOR VIRGINIC
FILE NC DRAWIN SCALE: MINIMU PROVE	D:	Correct to the best of my known and shows all the information the regulations issued and predepartment of Environmental Formation the regulation of Environmental Formation (Environmental Formation (Enviro	ELEASE I RACTUF NUNTY: LEASE I RACTUF NUNTY: LEASE I RACTUF NUNTY: ED AGI	WDTN18AHSM O (WDTN18BHSM O (WDTN18CHSM O (WDTN18	O WD TN 18UH SM O WD TN 18EH SM O WD TN 18DH SM is and DATE: OC OPERATORS V AP 47 	LON: 80°21'50.918" BOTTOM HOLE LOCATION (B) UTM 17 NAD 83 N: 4398274.66 E: 550990.77 NAD 83, WV NORTH N: 450318.333 E: 1713999.842 LAT/LON DATUM NAD 83 LAT: 39°43'58.213" LON: 80°24'17.824" NO. 687 STATE OF NO. 687 STATE OF VIRGINIC VIRGINIC SURVEYOR VIRGINIC SURVEYOR VIRGINIC

ACT ID	SURFACE OWNER	LESSOR	PIN
8B	Consol Mining Company LLC	Martha Sue Kerr	1-12-5
		Larry A. Kerr	
		Antero Resources Corporation	
		Bruce Scott Carpenter	
		Patti Carpenter	
		Bruce P. Carpenter	
		Jeannine Osmanski and Robert E. Osmanski, w/h	
RACT ID	SURFACE OWNER	LESSOR	PIN
8C	Consol Mining Company LLC	Martha Sue Kerr	1-9-36
		Larry A. Kerr	
		Antero Resources Corporation	
		Bruce Scott Carpenter	
	-	Patti Carpenter	
		Bruce P. Carpenter	
		Jeannine Osmanski and Robert E. Osmanski, w/h	
		Rodney A Clovis Christopher Lance Clovis	
	4		
		Timothy Steele Clovis a/k/a Timothy S. Clovis Clinton Alan Clovis a/k/a Clint Clovis	
		Robin L. Clovis Wade a/k/a Robin Lynn Clovis	
		James Douglas Campbell	
		Robert York Uren	
		Pennie Mae Gurley	-
		Tiffany May Coker and Micahel D. Coker, w/h	-
		Joseph Allen Campbell and Kathryn Ernst Campbell, h/w	
		Dorothy Ione Harcum	-
		David Hilirion Campbell and Sheryl L. Campbell, h/w	
		Regina Kay Orfanos and Anthony Orfanos, w/h	
		Michelle Law	
		Tina Law	
		Robin Lynn Campbell	_
		Susan Cale Teter and Gary Teter, w/h	
		John Edward Cale	
		Karen L. Haught and Jimmie A. Haught, w/h	
		Edwin R. White a/k/a Eddie White and Patricia White, h/w	
		Cherrie Anderson Yost a/k/a Cherrie Anderson Yost	
		Douglas Yost	
		David Yost	
		Nancy Bohannon	
		Mary Jo Morris	
		Janet Egland	
		David Allen Jolliffe and Donna Sue A. Jolliffe, h/w	
		Lisa Ellen May and Gary A. May, w/h	
		William James Shannon	
		Nancy Paulovicks	
		Robert Owens and Earlene Owens, h/w	
		Mary Ellen Bell	
		Martha Ann Prince	
		Charles R. Delaney	
		Shawn Delaney	
		Larry Delaney	
		George William Cummins, Jr.	1
		Lee E. Delaney and Shannon Delaney, h/w	
		Susan D. Delaney	11/17/20
		Joseph S. Delaney	
		Michael S. Delaney and Susan Delaney, h/w	
		Nola Chisler and Charles D. Chisler, w/h	
		Jay Park and Carolyn S. Park, h/w	

CNX Ga	s Company LLC	AGE 5 OF 7	
TRACT ID	SURFACE OWNER		
8C	Consol Mining Company LLC	LESSOR	PIN
	company LLC		1-9-36
		Debra Lynn Lundgren Cheryl Darlene Fordyce	
			_
		Robert Henderson Fordyce a/k/a Robert H. Fordyce and	
		Patricia A. Fordyce, h/w	
		Martha Sue Cvechko and John M. Cvechko, w/h	
		Brenda Lou Painter f/k/a Brenda Lou Henderson	
		Cheryl Lynn Stout	
		James Michael Cale and Laura W. Cale, h/w John Smith	
		Robert L. Smith a/k/a Bob Smith and Carol Smith, h/w	
		William M. Smith a/k/a Bill Smith and Ruth C. Smith, h/w	
		Greg Rowland and Brady Rowland, h/w Carol Neal	
			-
		William F. Henderson a/k/a Willaim F. Hendeson a/k/a Bill Henderson	
		Steve Edward Henderson	_
		Matthew David Stiles	
		Mark Douglas Stiles, a/k/a Mark Dougas Stiles Marcia Stiles Batson	
		James Aspinall and Marion Aspinall, h/w Robert S. Elliott	
		Robert Scott Davis and Jennifer Davis, h/w	
		Olen Ray Harker	
		Jo Ann Henderson	
		John Gaertner	
		Taylor Nicole Best	
		Kevin Russell Beasley	
		Magnus Audbjorn Sonofthor	
		Shannon Renee Sutton	
		Jessica Bergevine	
			-
		Drema L. Howard	
		Arnold Lebron Uren	
		Victor A. White	
		CNX Resource Holding LLC	
RACTID	SURFACE OWNER	LESSOR	PIN
9	Consol Mining Company LLC	Paul Reeder, single and Doris L. Wenck, single	1-9-32
		au needer, single and bons L. Wenck, single	1-9-32
		Consolidation Coal Company	1-9-55
		CONSOL Mining Company LLC	
		CNX Resource Holdings LLC	
RACTID	SURFACE OWNER	LESSOR	DIN
10	Consol Mining Company LLC	Eastern Associated Coal Corporation	PIN
Automotive ex-	o subary LEC		1-9-37
RACTID	SURFACE OWNER	LESSOR	1-9-38 PIN
20	Consol Mining Company LLC	Donald C. Clovis and Donna P. Clovis, h/w	1-9-28
			1-9-20

RECEIVED Office Of Oil and Gas

NP1/17/2023

WV Department of Environmental Protection



ACTID	SURFACE OWNER	PAGE 6 OF 7		_
22B		LESSOR	PIN	
220	CNX RCPC LLC	Joseph Muto	1-9-21	_
		Milan W. Cikovich, Jr. and Susan K. Cikovich		
		Steven E. Hennen		
		Gregory S. Clark Carl J. Woods		_
		Mark A. Clark		_
				4
		Beverly A. Tonge Wanda Lee Shaffer		4
				_
		Denzil L. Hennen and Bonnie L. Hennen, h/w		_
		Eugene D. Hennen Nancy K. Haddix		_
		Carolyn S. Moore and James E. Moore, w/h		-
		Charlie Fudge		-
		Mary Sargent Hennen		-
		Belinda T. Shriver and Chalres C. Shriver, w/h		-
		Donna K. Wickham	and the second second	-
		Denise Mitchell		-
		Marjorie Woods White		-
		James R. Hennen, Jr.		-
		Judy Kay Marshall and Graham Marshall, h/w		-
		Mary Virginia Davis		-
		EQT Production Company		-
				-
		Donna R. Hennen		-
		WOG Leaseing, LLC		-
			1000	-
		Betty Short		4
		Don Fordyce		-
		Mildred Louise Walton		-
_		Linda S. Sansone and Charles F. Sansone, w/h		-
		Karen S. Grav		-1
		Helene M. Muetzel		-
		Cecil Hennen	1	-
		Roger L. Pratt	Actively and a	-
		Milan W. Cikovich, Jr., individually and as Trustee of the		-
		Amended and Restated Milan W. Cikovich Testamentary Trust		
		F/B/O Francine R. Cikovich, and Christine Michelle Park,		
		individually and as Trsutee of the Amended and Restated		
		Milan W. Cikovich Testamentary Trust F/B/O Francine R.		
		Cikovich		
		Melissa Ann Hennen Limbaugh		-
		Three Rivers Royalty II, LLC		-
		Connie Jean Thompson Hennen		
		Richard P. Hennen		-
		Bonnie Lee Hennen Winnen		1
		David L. Liming and Nancy A. Liming, h/w		
		Herbert Lee Haines and Linda R. Haines, h/w		-
		Helen Pecora	ar 10- 40- 10- 10- 10-	1
		Dorothy Chohrach		-
		Patricia A. Cooney		1
Sec. 199		Nancy Irwin Singer		-
		James C. Irwin		1
		Jeannette Irwin Prout		
		St. John's Evangelical Protestant Church		1
		Nelson James Hennen, Jr.		
			an a	1
		Francis J. Waldron Hennen		1
		Delores Ann Hennen Bryant		
		Clark H. Hennen	Offic	RECEIVED Of Oil and
		Ronald Fordyce	Unic	
		James Cox	N	bv - 1 202
		Ralph E. Hixenbaugh	11/1	7/2023
		Frank Hennen	WV	Department nmental Prote
		Frank Hennen	Enviro	nmental Prote
		Carol A. Irwin		
		Bernard A. Yocke		
N.	11	APIWE		
		47 -	061 -	01945
	STONE			

		GE 7 OF 7		
RACTIC		LESSOR	PIN	
23	Consol Mining Company LLC	Russell Scotchell and Robin G. Scotchell, h/w	1-9-22	
		Consolidation Coal Company		
e ana come		CONSOL Mining Company LLC		_
RACTID	SURFACE OWNER	CNX Resource Holdings LLC		_
31A	Melinda Tennant	LESSOR Charles W. Long and Melinda Tennant, JTROS	PIN	_
RACTID		LESSOR	1-9-3	-
31B	Consol Mining Company LLC	Deborah K. Metz and Terry D. Metz, w/h	PIN 1-9-3.2	-
		Consolidation Coal Company	1-9-5.2	-
		CONSOL Mining Company LLC		-
		CNX Resource Holdings LLC		
RACTID		LESSOR	PIN	
33A	Robert L. Slider, et ux, et al	Larry Charles Taylor, individually and as trustee for the	1-9-1	
		Generation-Skipping Trust FBO Larry Charles Taylor	1-9-1.1	
			1-9-1.3	
		Compte Taulon Stummer - // /- D' 1 T. J. C	1-9-1.4	_
		Samata Taylor-Sturm, a/k/a Dixie Taylor-Sturm and Michael		
		Douglas Sturm Linda Suzann Miller, individually and as trustee for the		-
		Generation-Skipping Trust FBO Linda Suzann Miller		
		Chrysanthe E. Taylor a/k/a Chris Taylor		-
RACTID	SURFACE OWNER	LESSOR	PIN	1
33B	Joey A. Slider, et ux	Larry Charles Taylor, individually and as trustee for the	1-9-1.2	1
		Generation-Skipping Trust FBO Larry Charles Taylor		
		Samata Taylor-Sturm, a/k/a Dixie Taylor-Sturm and Michael		1
		Douglas Sturm, wife and husband		
		Linda Suzann Miller, individually and as trustee for the]
		Generation-Skipping Trust FBO Linda Suzann Miller		
DACTIO		Chrysanthe E. Taylor a/k/a Chris Taylor		
S1B	SURFACE OWNER	LESSOR	PIN	-
DTD	Monongalia County Coal Resources Inc.	Wild Thing Barnstormers, LLC	1-2-1	-
		Accord land Services, LLC		-
		Stanhagen Legal LLC MP&G Legacy Holding, LLC		
		Regina Schrimper		-
		Latricia Estridge		-
		Jon Walton		-
		Ellis Shannon McCreadie		-
		Sarah E. Roark, f/k/a Sarah E. McCreadie		-
		Anna Marie Boortz		
		Virginia Smalley		1
		Clareen Frances Gomez		
		Timothy Michael Kleinhenz and Verallen M. Kleinhenz, h/w		
		Gregory Joseph Kleinhenz		-
_		Dora Irene Antel Six		
		Alice Clara Conwell, a/k/a Alice Clarie Conwell Judith Six		-
		Marjorie Oakley		
		David M. McCallum		
		Michael Stephen Kleinhenz		
		Mark Anthony Kleinhenz	+	
		Andrea Lee Chapman		
		Anthony Francis Kleinhenz		
		Carol Marie Murray		
		Barbara Ann Dillon		
		Linda Samuels		
		Jimmie Kyle Core		
		Donna DiPietrantonio, f/k/a Donna Romey		
		Wilma Arlene Coffey		
ACTID	SURFACE OWNER	Monongalia County Coal Company LESSOR	BIN	
52B		LESSOR Cucumber Tree Farm, Inc.	PIN	DEACHER
		Mountain V Oil & Gas, Inc.	1-1-9	Office Of Oil and G
		Hayden Harper Energy Pennsylvania, LLC		
		Bluestone Energy Partners		11/110/2023
		Antero Resources Bluestone LLC		
		Antero Resources Appalachian Corporation		WV Department of Environmental Prote
		Energy Corporation of America		Environmentar moto
		EQT Production Company		
			API WELL NC	

WW-6A1 (5/13) Operator's Well No. WDTN18BHSM

INFORMATION SUPPLIED UNDER WEST VIRGINIA CODE Chapter 22, Article 6A, Section 5(a)(5) IN LIEU OF FILING LEASE(S) AND OTHER CONTINUING CONTRACT(S)

Under the oath required to make the verification on page 1 of this Notice and Application, I depose and say that I am the person who signed the Notice and Application for the Applicant, and that –

- (1) the tract of land is the same tract described in this Application, partly or wholly depicted in the accompanying plat, and described in the Construction and Reclamation Plan;
- (2) the parties and recordation data (if recorded) for lease(s) or other continuing contract(s) by which the Applicant claims the right to extract, produce or market the oil or gas are as follows:

Lease Name or Number

 Number
 Grantor, Lessor, etc.
 Grantee, Lessee, etc.
 Royalty
 Book/Page

See Attached

RECEIVED Office Of Oil and Gas

NOV -1 2023

WV Department of Environmental Protection

Acknowledgement of Possible Permitting/Approval In Addition to the Office of Oil and Gas

The permit applicant for the proposed well work addressed in this application hereby acknowledges the possibility of the need for permits and/or approvals from local, state, or federal entities in addition to the DEP, Office of Oil and Gas, including but not limited to the following:

- WV Division of Water and Waste Management
- WV Division of Natural Resources WV Division of Highways
- U.S. Army Corps of Engineers
- U.S. Fish and Wildlife Service
- County Floodplain Coordinator

The applicant further acknowledges that any Office of Oil and Gas permit in no way overrides, replaces, or nullifies the need for other permits/approvals that may be necessary and further affirms that all needed permits/approvals should be acquired from the appropriate authority before the affected activity is initiated.

Well Operator:	CNX GAS COMPANY LLC	de	0
By:	SARAH WEIGAND SALA	Lelle	1)
Its:	MANAGER PERMITTING SERVICES	0	+
	3		_

11/17/2023

Page 1 of Y

I ract ID	-						
	Tax Map 8 Parcel	Litle Opinion QLS #	Surface Owner	Grantor, Lessor, etc	Grantee, Lessee, etc	Royalty	Book/Pa
1	1-9-37 1-12-7	189033000	Consol Mining Company LLC	Bounty Minerals, LLC	LOLA Drilling I, LLC	Not less than 1/8	1586/32
				Bounty Minerals III Acquisitions, LLC	LOLA Drilling I, LLC		88
				LOLA Drilling I, LLC Rice Drilling B, LLC	Rice Drilling B, LLC	Not less than 1/8 Assignment	1586/32
ct ID	Tax Map &	Title Opinion QLS	Surface Owner		CNX Gas Company LLC	Assignment	159/80
2	Parcel 1-12-6	# 189031000		Grantor, Lessor, etc	Grantee, Lessee, etc	Royalty	Book/Pa
-	1-12-0	189031000	CNX RCPC LLC	Marion C. Martell Terra Firma Company	Terra Firma Company CNX Land LLC	Fee	1297/58
				CNX Land LLC	CNX Gas Company LLC	Quitclaim	60/312 1665/24
ict ID	Tax Map & Parcel	Title Opinion QLS	Surface Owner	Grantor, Lessor, etc	Grantee, Lessee, etc	Royalty	Book/Pa
4	1-9-35	188605000	Consol Mining Company LLC	Fred C. Park, et al	Consolidation Coal Company		
_				Consolidation Coal Company CONSOL Mining Company LLC	CONSOL Mining Company LLC	Fee Quitclaim	1305/53 1489/10
				CNX Resource Holdings LLC	CNX Resource Holdings LLC CNX Gas Company LLC	Quitclaim Quitclaim	1603/71
				Joseph S. Delaney	CNX Gas Company LLC	Not less than 1/8	
_				Michael S. Delaney Earlene Owens and Robert Owens, w/h	CNX Gas Company LLC CNX Gas Company LLC	Not less than 1/8	1631/3 1631/3
				Nancy Paulovicks and Jay E. Paulovicks, w/h Martha A. Pryor, a/k/a Martha Ann Pryor by Robert Owens as Agent	CNX Gas Company LLC	Not less than 1/8 Not less than 1/8	1631/52
_				W. James Shannon	CNX Gas Company LLC CNX Gas Company LLC	Not less than 1/8 Not less than 1/8	1631/42 1631/47
				Leon E. Delaney Jeff T. Delaney	CNX Gas Company LLC CNX Gas Company LLC	Not less than 1/8	1629/51
				Mary Ellen Bell Lee E. Delaney	CNX Gas Company LLC	Not less than 1/8 Not less than 1/8	1629/51
				Martha Ann Price	CNX Gas Company LLC CNX Gas Company LLC	Not less than 1/8 Not less than 1/8	1634/75
_				George William Cummins, Jr. David Allen Jolliffe and Donna Sue A. Jolliffe, h/w	CNX Gas Company LLC CNX Gas Company LLC	Not less than 1/8 Not less than 1/8	1639/53
+ 10				Lisa Ellen May and Gary A. May, w/h	CNX Gas Company LLC	Not less than 1/8 Not less than 1/8	1634/90 1636/30
	Parcel	Title Opinion QLS #	Surface Owner	Grantor, Lessor, etc	Grantee, Lessee, etc	Royalty	Book/Pag
7	1-9-30	188602000	Consol Mining Company LLC	Ronnie Lee Jones and Elizabeth Ann Jones, h/w	Consolidation Coal Company	Fee	1298/683
				Consolidation Coal Company CONSOL Mining Company LLC	CONSOL Mining Company LLC CNX Resource Holdings LLC	Quitclaim	1489/107
				CNX Resource Holdings LLC	CNX Gas Company LLC	Quitclaim Quitclaim	1603/78 1667/86
t ID	Tax Map & Parcel	Title Opinion QLS #	Surface Owner	Grantor, Lessor, etc	Grantee, Lessee, etc	Royalty	Book/Pag
A	1-9-36	189015000	Consol Mining Company LLC	Martha Sue Kerr	Antero Resources Corporation	Not less than 1/8	1577/294
				Larry A. Kerr Antero Resources Corporation	Antero Resources Corporation CNX Gas Company LLC	Not less than 1/8	1577/297
				Bruce Scott Carpenter		Assignment	133/438
-				Patti Carpenter	CNX Gas Company LLC CNX Gas Company LLC	Not less than 1/8 Not less than 1/8	1527/680
				Bruce P. Carpenter Jeannine Osmanski and Robert E. Osmanski, w/h	CNX Gas Company LLC CNX Gas Company LLC	Not less than 1/8	1527/688
t ID	Tax Map &	Title Opinion QLS	Surface Owner	Grantor, Lessor, etc		Not less than 1/8	1527/692
в	Parcel 1-12-5	# 189015000	Consol Mining Company LLC	Martha Sue Kerr	Grantee, Lessee, etc	Royalty	Book/Page
			company ce	Larry A. Kerr	Antero Resources Corporation Antero Resources Corporation	Not less than 1/8 Not less than 1/8	1577/294
				Antero Resources Corporation	CNX Gas Company LLC	Assignment	1577/297 133/438
-				Bruce Scott Carpenter Patti Carpenter	CNX Gas Company LLC	Not less than 1/8	1527/680
-				Bruce P. Carpenter	CNX Gas Company LLC CNX Gas Company LLC	Not less than 1/8 Not less than 1/8	1527/684
				Jeannine Osmanski and Robert E. Osmanski, w/h	CNX Gas Company LLC	Not less than 1/8	
10	Tax Man & 1	Title Oninian OLS				Not less than 1/6	1527/692
-	Parcel	Title Opinion QLS	Surface Owner	Grantor, Lessor, etc	Grantee, Lessee, etc	Royalty	
-	Tax Map & 1 Parcel 1-9-36		Surface Owner Consol Mining Company LLC	Martha Sue Kerr	Antero Resources Corporation	Royalty Not less than 1/8	Book/Page 1577/294
_	Parcel	2				Royalty	Book/Page 1577/294 1577/297
_	Parcel	2		Martha Sue Kerr Larry A. Kerr Antero Resources Corporation Bruce Scott Carpenter	Antero Resources Corporation Antero Resources Corporation CNX Gas Company LLC	Royalty Not less than 1/8 Not less than 1/8 Assignment	Book/Page 1577/294 1577/297 133/438
-	Parcel	2		Martha Sue Kerr Larry A. Kerr Antero Resources Corporation Bruce Scott Carpenter Patti Carpenter Patti Carpenter	Antero Resources Corporation Antero Resources Corporation CNX Gas Company LLC CNX Gas Company LLC CNX Gas Company LLC	Royalty Not less than 1/8 Not less than 1/8 Assignment Not less than 1/8 Not less than 1/8	Book/Page 1577/294 1577/297 133/438 1527/680 1527/684
_	Parcel	2		Martha Sue Kerr Larry A, Kerr Antero Resources Corporation Bruce Scott Carpenter Patil Carpenter Bruce P, Carpenter Bruce P, Carpenter Jeanning Camanski and Robert E. Osmanski, w/h	Antero Resources Corporation Antero Resources Corporation CNX Gas Company LLC CNX Gas Company LLC	Boyalty Not less than 1/8 Not less than 1/8	Book/Page 1577/294 1577/297 133/438 1527/680
	Parcel	2		Martha Sue Kerr Larry A, Kerr Antero Resources Corporation Bruce Scott Carpenter Patil Carpenter Bruce P, Carpenter Bruce P, Carpenter Jeannine Osmanski and Robert E. Osmanski, w/h Rođney A Clovis	Antero Resources Corporation Antero Resources Corporation CNX Gas Company LLC CNX Gas Company LLC	Royalty Not less than 1/8 Not less than 1/8 Assignment Not less than 1/8 Not less than 1/8	Book/Page 1577/294 1577/297 133/438 1527/680 1527/684 1527/688
_	Parcel	2		Martha Sue Kerr Larry A, Kerr Antero Resources Corporation Patuse Scott Carpenter Patti Carpenter Patti Carpenter Jeannine Comanski and Robert E. Osmanski, w/h Rođney A Clovis Christopher Lance Clovis Timothy Steele Clovis af//a Timothy S. Clovis Clinon Alan Clovis af//a Timothy S. Clovis	Antero Resources Corporation Antero Resources Corporation CNX Gas Company LLC CNX Gas Company LLC	Boyalty Not less than 1/8 Not less than 1/8	Book/Page 1577/294 1577/297 133/438 1527/680 1527/684 1527/682 1527/692 1790/332 1790/332
_	Parcel	2		Martha Sue Kerr Larry A. Kerr Antero Resources Corporation Bruce Scott Carpenter Patil Carpenter Bruce P. Carpenter Bruce P. Carpenter Isonnice Osmanski and Robert E. Osmanski, w/h Rodney A Clovis Christopher Lance Clovis Timothy Stele Clovis a// Timothy S. Clovis	Antero Resources Corporation Antero Resources Corporation CNX Gas Company LLC CNX Gas Company LLC	Boyalty Not less than 1/8 Not less than 1/8	Book/Page 1577/294 1577/297 133/438 1527/680 1527/682 1527/692 1790/332 1790/332 1790/342 1790/342 1790/542
	Parcel	2		Martha Sue Kerr Larry A, Kerr Antero Resources Corporation Bruce Scott Carpenter Patil Carpenter Patil Carpenter Bruce P, Carpenter Isrunce P, Carpenter Isrunce P, Carpenter Isrunce Clowis Af/A Clowis Clinton Alan Clowis Af/A Timothy S. Clovis Clinton Alan Clovis Af/A Clint Clovis Clinton Alan Clovis Clinton Clinton Alan Clovis Clinton Clinton Alan Clovis Clinton Alan Clinton Clinton Clinton Alan Clinton Clinto	Antero Resources Corporation Antero Resources Corporation CNX Gas Company LLC CNX Gas Company LLC	Boyalty Not less than 1/8 Not less than 1/8 Assignment Not less than 1/8 Not less than 1/8	Book/Page 1577/294 1577/297 133/438 1527/688 1527/688 1527/692 1790/332 1790/332 1790/337 1790/342 1790/567
	Parcel	2		Martha Sue Kerr Larry A, Kerr Antero Resources Corporation Bruce Scott Carpenter Patil Carpenter Bruce P, Carpenter Bruce P, Carpenter Bruce P, Carpenter Isennice Consanski and Robert E. Osmanski, w/h Rodney A Clovis Christopher Lance Clovis Timothy Steele Clovis af/JA Timothy S. Clovis Clinton Alan Clovis af/JA (J Timothy S. Clovis Clinton Alan Clovis af/JA (J Timothy S. Clovis Robin L. Clovis Wade af/JA Robit Lynn Clovis James Douglas Campbell Robert Vork Uren Pennie Mae Gurley Tiffany May Coker and Micahel D. Coker, w/h	Antero Resources Corporation Antero Resources Corporation CNX Gas Company LLC CNX Gas Company LLC	Royalty Not less than 1/8 Not less than 1/8	Book/Page 1577/294 1577/297 133/438 1527/686 1527/686 1527/686 1527/692 1790/332 1790/342 1790/342 1790/347 1795/347 1313/109 1808/134
	Parcel	2		Martha Sue Kerr Larry A, Kerr Antero Resources Corporation Bruce Scott Carpenter Patti Carpenter Bruce P, Carpenter Bruce P, Carpenter Bruce P, Carpenter Isonnice Consensaki and Robert E. Osmanski, w/h Rodney A Clovis Christopher Lance Clovis Timothy Steele Clovis af/A Clint Clovis Clinton Alan Clovis af/A Clint Clovis Robin L. Clovis Wade a/IA Robin Lynn Clovis Robin L. Clovis Wade a/IA Robin Lynn Clovis Brows Douglas Campbell Robert York Ven Pennie Mac Gurley Tiffany May Coker and Micahel D. Coker, w/h Joseph Allen Campbell and Kathryn Ernst Campbell, h/w Dorothy Ione Harcum	Antero Resources Corporation Antero Resources Corporation CNK Gas Company LLC CNK Gas Company LLC	Royalty Not less than 1/8 Assignment Not less than 1/8 Not less than 1/8	Book/Page 1577/294 1577/297 133/438 1527/684 1527/692 1790/332 1790/342 1790/342 1790/342 1790/342 1790/342 1790/342 1790/342 1790/342 1795/347 1813/109 1813/1
	Parcel	2		Martha Sue Kerr Larry A. Kerr Artero Resources Corporation Bruce Scott Carpenter Patti Carpenter Patti Carpenter Patti Carpenter Patti Carpenter Patti Carpenter Dennie Ana Govis Christopher Lance Clovis Devid Hilfion Campbell and Karlyn Ernst Campbell, h/w Dorothy Lone Harcum	Antero Resources Corporation Antero Resources Corporation CNX Gas Company LLC CNX Gas Company LLC	Boyalty Not less than 1/8 Not less than 1/8	Book/Page 1577/294 1577/297 133/438 1527/680 1527/680 1527/682 1790/332 1790/342 1700/342 1700/3
	Parcel	2		Martha Sue Kerr Larry A. Kerr Antero Resources Corporation Bruce Scot Carpenter Patti Carpenter Patti Carpenter Patti Carpenter Patti Carpenter Patti Carpenter Patti Carpenter Dennie Ande Clovis Christopher Lance Christopher Lance Christopher	Antero Resources Corporation Antero Resources Corporation CNX Gas Company LLC CNX Gas Company LLC	Boyalty Not less than 1/8 Not less than 1/8	Book/Page 1577/294 1577/297 135/488 1527/680 1527/684 1527/684 1527/682 1790/332 1790/332 1790/337 1790/342 1790/357 1792/50 1795/347 1813/109 1813/10
	Parcel	2	Consol Mining Company LLC	Martha Sue Kerr Larry A, Kerr Antero Resources Corporation Bruce Scott Carpenter Patil Carpenter Bruce P, Carpenter Christopher Lance Clovis Chri	Antero Resources Corporation Antero Resources Corporation CNX Gas Company LIC CNX Gas Company LIC	Boyalty Not less than 1/8 Not less than 1/8	Book/Page 1577/294 1577/297 137/397 132/382 1527/684 1527/684 1527/684 1527/684 1527/684 1790/387 1790/387 1790/387 1790/387 1790/387 1790/387 1790/387 1790/387 1799/356 1799/356 1799/351 1000/24 1800/26 1795/367 1795/357 1755/357 1755/357
	Parcel	2	Consol Mining Company LLC	Martha Sue Kerr Larry A. Kerr Altero Resources Corporation Bruce Scott Carpenter Patti Carpenter Patti Carpenter Damine Comanki and Robert E. Osmanski, w/h Rodney A Clovis Christopher Lance Clovis Timothy Steele Clovis af/A Timothy S. Clovis Clinton Alan Clovis af/A Timothy S. Clovis Robin L. Clovis Wade af/A/a Robin Lynn Clovis Robin L. Clovis Wade af/A/a Robin Lynn Clovis Robin L. Clovis Wade af/A/a Robin Lynn Clovis Imares Douglas Campbell Robert York Uren Pennie Mae Gurley Tiffany May Coker and Michael D. Coker, w/h Joseph Allen Campbell and Kathryn Ernst Campbell, h/w Dorothy Ione LargedI and Sheryl L. Campbell, h/w Robin Law Tima Law	Antero Resources Corporation Antero Resources Corporation CNK Gas Company LLC CNK Gas Company LLC	Boyalty Not less than 1/8 Not less than 1/8	Book/Page 1577/294 1577/297 133/438 1527/684 1527/684 1527/684 1527/684 1527/684 1527/684 1527/694 1790/337 1790/347 1790/357 1790/357 1790/357 1790/357 1799/356 1799/356 1799/356 1799/356 1799/356 1799/356 1799/356 1799/357 1790/347 1700/347 1700/3
	Parcel	2	Consol Mining Company LLC	Martha Sue Kerr Larry A. Kerr Larry A. Kerr Bruce Scott Carporation Bruce Scott Carporation Bruce Scott Carporate Bruce P. Carponter Patti Carponter Patti Carponter Bruce P. Carponter Dentify Steele Clovis and Robert E. Osmanski, w/h Rodney A Clovis Clinton Alan Clovis aff/A Clintothy S. Clovis Clinton Alan Clovis aff/A Clintothy S. Clovis Clinton Alan Clovis aff/A Clintothy S. Clovis Robin L. Clovis Wade aff/A Robin Lynn Clovis Brobert York Uren Pennie Mae Gurley Tiffany May Coker and Michael D. Coker, w/h Joseph Allen Campbell and Steryl L. Campbell, h/w Regina Kay Orfanos and Anthony Orfanos, w/h Michelle Law Tha Law Robin Lynn Campbell Stan Call Clever and Michael D. Caker, w/h Michelle Law Tha Law Robin Lynn Campbell Stan Call Clever and Anthony Orfanos, w/h Michelle Law Tha Law Robin Lynn Campbell Stan Clare Teter and Gary Teter, w/h Iohn Edward Cale	Antero Resources Corporation Antero Resources Corporation CNK Gas Company LLC CIX Gas Comp	Boyalty Not less than 1/8 Not less than 1/8	Book/Page 1577/294 1577/297 133/438 1527/680 1527/684 1527/684 1527/684 1527/684 1527/684 1527/682 1790/382 1790/387 1790/387 1790/387 1792/607 1795/367 1795/867 1795/87 1796/97 179
	Parcel	2	Consol Mining Company LLC	Martha Sue Kerr Larry A. Kerr Larry A. Kerr Antero Resources Corporation Bruce Scott Carpenter Patti Carpenter Christopher Lance Clovis Christopher Clovis Christopher Lanceron Not Staffa Christopher Clovis Christopher Lanceron Nots Christopher Lanceron Nots Christopher Lanceron Christopher Lanceron Nots Christopher Lanceron Nots Christopher Lanceron Nots Christopher Lanceron Christopher Lanceron N	Antero Resources Corporation Antero Resources Corporation CNK Gas Company LLC CNK Gas Comp	Boyalty Not less than 1/8 Not less than 1/8	Book/Page 1577/294 1577/297 133/438 1527/680 1527/684 1527/684 1527/684 1527/684 1790/332 1790/342 1790/347 1792/60 1795/347 183/109 1808/344 1800/26 1799/831 1508/844 1800/26 1795/367 1796/57 1796/57 1796/37 1796/37 1796/37 1796/37 1796/37 1795/37 1796/37 1795/37 1795/37 1795/37 1795/37 1795/37 1795/37 1795/37 1795/37 1795/37 1795/37 1796/37 1795/37 1795/37 1795/37 1795/37 1796/37 1796/37 1795/37 1796/37 1796/37 1796/37 1796/37 1796/37 1796/37 1796/37 1796/37 1796/37 1796/37 1796/37 1796/37 1796/37 1796/37 1797/36 1795/37 1797/36 1795/37 1795/37 1796/37 1795/37 1796/37 1795/37 1796/37 1795/37 1796/37 1795/37 1796/37 1795/37 1796/37 1795/37 1795/37 1795/37 1795/37 1795/37 1795/37 1795/37 1795/37 1795/37 1795/37 1795/37 1795/37 1795/37 1795/37 1795/37 1795/37 1796/37 1795/37 1795/37 1795/37 1795/37 1795/37 1795/37 1796/37 1795/37 1796
	Parcel	2	Consol Mining Company LLC	Martha Sue Kerr Larry A. Kerr Larry A. Kerr Antero Resources Corporation Bruce Scatt Carpenter Patti Carpenter Patti Carpenter Patti Carpenter Patti Carpenter Christopher Lance Clovis Chriter Clovis Clovis Christopher Clovis Christopher Lance Clo	Antero Resources Corporation Antero Resources Corporation CNX Gas Company LIC CNX Gas Comp	Boyalty Not less than 1/8 Not less than 1/8	Book/Page 1577/294 1577/297 133/438 1527/684 1527/684 1527/684 1527/684 1527/684 1527/684 1790/382 1790/382 1790/382 1790/37 1790/381 1790/382 1799/386 1799/381 1808/344 1810/26 1799/381 1508/844 1800/26 1795/387 1796/50 1795/387 1796/50 1795/387 1796/50 1795/387 1796/50 1795/387 1796/50 1792/206 1792/296 1792/296 1792/296 1792/250
	Parcel	2	Consol Mining Company LLC	Martha Sue Kerr Larry A, Kerr Antero Resources Corporation Bruse Scott Carpenter Bruse Scott Carpenter Bruse P, Carpenter Bruse P, Carpenter Bruse P, Carpenter Bruse P, Carpenter Christopher Lance Clovis Robin L, Clovis Wade g/A/A Ribhi Lynn Clovis Robin L, Clovis Wade g/A/A Robin Lynn Clovis Dorothy Ionel Harcum David Hillion Campbell and Starly IL Campbell, h/w Robin Lynn Campbell and Sheryl L Campbell, h/w Robin Lynn Campbell Sasan Cale Teter and Gary Teter, w/h John Edward Cale Karen L, Haught and Jimmie A, Haught, w/h Cherrie Anderson Yost 3/J/A Cherrie Anderson Yost Dougla's Yot	Antero Resources Corporation Antero Resources Corporation CNX Gas Company LIC CNX Gas COmp	Boyalty Not less than 1/8 Not	Book/Page 1577/294 1577/297 135/488 1527/680 1527/684 1527/684 1527/682 1790/332 1790/337 1790/337 1790/337 1790/337 1790/337 1790/337 1790/337 1790/337 1790/337 1790/337 1790/337 1790/337 1790/337 1790/337 1790/337 1790/337 1795/347 1795/347 1792/250 1792/250 1794/127 1794/1
	Parcel	2	Consol Mining Company LLC	Martha Sue Kerr Larry A. Kerr Antero Resources Corporation Pruce Scott Carpenter Patti Carpenter Patti Carpenter Patti Carpenter Patti Carpenter Bruce P. Carpenter Bruce P. Carpenter Druce Scott Carpenter Christopher Lance Clovis Christopher Lance Clovis Christopher Lance Clovis Robin L. Clovis Wade g/k/a Ribhi Lynn Clovis Robin L. Clovis Wade g/k/a Robin Lynn Clovis Pannie Mae Gurley Tiffany May Coker and Micahel D. Coker, w/h Dorothy fone Hareum David Hillion Campbell and Starlyn Frint Campbell, h/w Robin Lynn Campbell and Starlyn Frint Campbell, h/w Robin Lynn Campbell and Sheryl L. Campbell, h/w Robin Lynn Campbell Sosan Cale Texter and Gary Tetr, w/h John Sdward Cale Cherrie Anderson Yost a/k/a Cherrie Anderson Yost Douglas Yost David Yost Nancy Bohannon Mary Jo Morris	Antero Resources Corporation Antero Resources Corporation CNX Gas Company LLC CNX Gas Company LC CNX G	Boyalty Not less than 1/8 Not	Book/Page 1577/294 1577/297 137/387 137/387 1527/680 1527/680 1527/680 1527/680 1527/680 1790/337 1790/337 1790/337 1790/337 1790/337 1790/337 1790/337 1790/337 1790/337 1790/337 1790/337 1790/337 1790/337 1792/506 1792/506 1792/706 1792/706 1792/706 1792/706 1792/706 1792/706 1792/707 1794/377 1793/723 1794/172
	Parcel	2	Consol Mining Company LLC	Martha Sue Kerr Larry A. Kerr Antero Resources Corporation Bruce Scott Carpenter Patti Carpenter Patti Carpenter Patti Carpenter Patti Carpenter Dennie Mac Surgenter Christopher Lance Clovis Christopher Lancer Clovis Christopher Lance Clovis Chri	Antero Resources Corporation Antero Resources Corporation CNK Gas Company LLC CNK Gas	Boyalty Not less than 1/8 Not	Book/Page 1577/294 1577/297 137/38 1577/690 1577/690 1577/690 1577/690 1577/690 1577/690 1790/337 1790/37
_	Parcel	2	Consol Mining Company LLC	Martha Sue Kerr Larry A. Kerr Larry A. Kerr Antero Resources Corporation Bruce Scott Carpenter Patti Carpenter Patti Carpenter Patti Carpenter Patti Carpenter Christopher Lance Clovis Chrite Clovis Christopher Lance Clovis Christopher Lance Clovi	Antero Resources Corporation Antero Resources Corporation CNX Gas Company LLC CNX Gas COmp	Boyalty Not less than 1/8 Not	Book/Page 1577/234 1577/237 1577/237 1577/237 1577/630 1577/630 1577/630 1577/632 1790/337 1790/337 1790/337 1790/337 1790/337 1790/337 1790/337 1790/337 1790/337 1790/337 1790/337 1790/337 1790/337 1790/337 1790/337 1790/337 1792/356 1792/206 1793/237 1793/733 1793/733 1793/738 1793/
_	Parcel	2	Consol Mining Company LLC	Martha Sue Kerr Larry A. Kerr Larry A. Kerr Antero Resources Corporation Bruce Scatt Cargenter Patti Cargenter Patti Cargenter Patti Cargenter Patti Cargenter Dennie Mac Clovis Christopher Lance Clovis Christopher Lance Clovis Christopher Lances Christopher Lan	Antero Resources Corporation Antero Resources Corporation CNK Gas Company LLC CNK Gas	Boyalty Not less than 1/8 Not	Book/Page 1577/294 1577/297 133/38 1527/684 1527/684 1527/684 1527/684 1527/684 1527/684 1527/684 1790/337 1792/506 1792/506 1792/206 1792/21 1794/127
-	Parcel	2	Consol Mining Company LLC	Martha Sue Kerr Larry A. Kerr Larry A. Kerr Antero Resources Corporation Bruce Scatt Cargenter Patti Cargenter Patti Cargenter Patti Cargenter Dennie Osmanski and Robert E. Osmanski, w/h Rodney A. Clovis Christopher Lance Clovis Christopher Lance Clovis Christopher Lances Ch	Antero Resources Corporation Antero Resources Corporation CNK Gas Company LLC CNK Gas Company LC CNK Gas Company LC CNK Gas Company LC CNK Gas Company LC CNK Gas Company	Boyalty Not less than 1/8 Not	Book/Page 1577/294 1577/297 133/38 1527/684 1527/684 1527/684 1527/684 1527/684 1527/684 1790/337 1792/506 1793/723 1794/177 1793/723 1794/177 1793/723 1794/177 1793/723 1794/177 1793/723 1794/177 1793/723 1794/177 1793/723 1794/177 1793/723 1794/177 1793/723 1794/177 1793/723 1792/506
-	Parcel	2	Consol Mining Company LLC	Martha Sue Kerr Larry A. Kerr Larry A. Kerr Antero Resources Corporation Bruse Scott Carpenter Patti Carpenter Patti Carpenter Patti Carpenter Christopher Lance Clovis Chr	Antero Resources Corporation Antero Resources Corporation CNK Gas Company LLC CNK Gas	Boyalty Not less than 1/8 Not	Book/Page 1577/294 1577/297 133/438 1527/684 1527/684 1527/684 1527/684 1527/684 1527/684 1527/692 1790/337 1792/685 1792/708 1792/2681 1792/2681 1792/2701 1795/347 1795/347 1793/238 1793/238 1793/256 1793/258 1792/2681 1795/347 1795/347 1793/228 1793/288 1792/688 1792/788 1792/788 1792/788 1792/788 1792/788 1792/788 1792/788 1792/788 1792/788 1792/788 1792/788 1792/788 1792/788 1792/788 1792/788 1792/788 1792/788 1792/788 17
-	Parcel	2	Consol Mining Company LLC	Martha Sue Kerr Larry A. Kerr Larry A. Kerr Antero Resources Corporation Bruse Scott Carpenter Patti Carpenter Patti Carpenter Patti Carpenter Patti Carpenter Patti Carpenter Patti Carpenter Chistopher Lance Clovis Clovis Chistopher Lance Clovis Chistopher Lance Clovis Chistopher Lance Clovis Clovi	Antero Resources Corporation Antero Resources Corporation CNK Gas Company LLC CNK Gas	Boyalty Not less than 1/8 Not	Book/Page 1577/294 1577/297 133/438 1527/684 1527/684 1527/684 1527/684 1527/684 1790/332 1790/337 1790/332 1790/337 1790/337 1790/337 1790/337 1790/337 1790/337 1790/337 1790/337 1792/30 1792/30 1795/347 1794/132 1793/232 1792/670 1793/232 1793/23
	Parcel	2	Consol Mining Company LLC	Martha Sue Kerr Larry A. Kerr Larry A. Kerr Antero Resources Corporation Bruse Scott Carpenter Patti Carpenter Patti Carpenter Patti Carpenter Patti Carpenter Patti Carpenter Christopher Lance Clovis Christopher Lance Clo	Antero Resources Corporation Antero Resources Corporation CNK Gas Company LIC CNK Gas	Boyalty Not less than 1/8 Not	Book/Page 1577/294 1577/297 133/438 1527/684 1527/684 1527/684 1527/682 1790/337 1790/357 1790/3
-	Parcel	2	Consol Mining Company LLC	Martha Sue Kerr Larry A. Kerr Antero Resources Corporation Prive Scott Carpenter Patti Carpenter Patti Carpenter Patti Carpenter Patti Carpenter Patti Carpenter Patti Carpenter David Pathover Constraints and Robert E. Osmanski, w/h Rodney A Clovis Christopher Lance Clovis Timothy Steele Clovis af/A (Timothy S. Clovis Clinton Alan Clovis af/A (Timothy S. Clovis Robin L. Clovis Wade af/A Robin Lynn Clovis Robin L. Clovis Wade af/A Robin Lynn Clovis Robin L. Clovis Wade af/A Robin Lynn Clovis Panie Mac Gurley Tiffany May Coker and Michael D. Coker, w/h Ioseph Allen Campbell and Kathryn Ernst Campbell, h/w Dorothy tone Harcum David Hiltion Campbell and Steryl L. Campbell, h/w Dorothy tone Harcum David Hiltion Campbell and Steryl L. Campbell, h/w Robin Lynn Campbell Stana Cale Text and Gary Tetr, w/h Ichael Law Than Law Robin Lynn Campbell Sava Clevis Care and Gary Tetr, w/h Ichael and Jimnie A. Haught, w/h Edwin R. White af/A Eddie White and Patricla White, h/w Cherrie Anderson Yost af/A Cherrie Anderson Yost Douglas Yost Bavid Yost Nancy Padavokis Robert Owens and Earlene Owens, h/w William James Shannon Mary Jo Mornis James Dannon Mary Jo Mornis James Tegland David Allen Jolliffe and Donna Sue A. Jolliffe, h/w William James Shannon Nany Palowicks Robert Owens and Earlene Owens, h/w Ming Tellen Bell Martha Ann Prince Charles R. Delaney Garge William Cummins, Jr.	Antero Resources Corporation Antero Resources Corporation CNX Gas Company LLC CIX Gas Comp	Boyalty Not less than 1/8 Not	Book/Page 1577/294 1577/297 135/48 1527/684 1527/684 1527/684 1527/684 1790/332 1790/337 1790/327 1790/30
_	Parcel	2	Consol Mining Company LLC	Martha Sue Kerr Larry A. Kerr Antero Resources Corporation Pruce Scott Carpenter Patti Carpenter David Standard Covis Christopher Lance Clovis Christo	Antero Resources Corporation Antero Resources Corporation CNK Gas Company LLC CNK Gas	Boyalty Not less than 1/8 Not	Book/Page 1577/294 1577/297 133/438 1527/680 1527/680 1527/680 1527/680 1527/680 1527/680 1527/680 1527/680 1790/337 1790/327 1792/506 1792/506 1792/506 1792/507 1792/507 1792/507 1792/507 1790/327 1790/3

Page 2084

11/17/2023

Page 3584

4706101945

				Cheryl Darlene Fordyce	CNX Gas Company LLC CNX Gas Company LLC	Not less than 1/8 Not less than 1/8	1792
				Robert Henderson Fordyce a/k/a Robert H. Fordyce and Patricia A. Fordyce, h/w	CNX Gas Company LLC	Not less than 1/8	1797
				Martha Sue Cvechko and John M. Cvechko, w/h	CNX Gas Company LLC	Not less than 1/8	
				Brenda Lou Painter f/k/a Brenda Lou Henderson	CNX Gas Company LLC	Not less than 1/8	180:
	-			Cheryl Lynn Stout	CNX Gas Company LLC	Not less than 1/8	1795
				James Michael Cale and Laura W. Cale, h/w John Smith	CNX Gas Company LLC CNX Gas Company LLC	Not less than 1/8	1795
				Robert L. Smith a/k/a Bob Smith and Carol Smith, h/w	CNX Gas Company LLC	Not less than 1/8 Not less than 1/8	179
				William M. Smith a/k/a Bill Smith and Ruth C. Smith, h/w	CNX Gas Company LLC	Not less than 1/8	179
				Greg Rowland and Brady Rowland, h/w Carol Neal	CNX Gas Company LLC	Not less than 1/8	1798
				William F. Henderson a/k/a Willaim F. Hendeson a/k/a Bill Henderson	CNX Gas Company LLC	Not less than 1/8	1798
				Steve Edward Henderson	CNX Gas Company LLC CNX Gas Company LLC	Not less than 1/8 Not less than 1/8	1798
				Matthew David Stiles	CNX Gas Company LLC	Not less than 1/8 Not less than 1/8	1798
	-			Mark Douglas Stiles, a/k/a Mark Dougas Stiles	CNX Gas Company LLC	Not less than 1/8	1814
				Marcia Stiles Batson James Aspinall and Marion Aspinall, h/w	CNX Gas Company LLC	Not less than 1/8	1817
				Robert S. Elliott	CNX Gas Company LLC CNX Gas Company LLC	Not less than 1/8	1810
				Robert Scott Davis and Jennifer Davis, h/w	CNX Gas Company LLC	Not less than 1/8 Not less than 1/8	1797, 1792
				Olen Ray Harker	CNX Gas Company LLC	Not less than 1/8	164/
				Jo Ann Henderson John Gaertner	CNX Gas Company LLC	Not less than 1/8	164/
				Taylor Nicole Best	CNX Gas Company LLC CNX Gas Company LLC	Not less than 1/8	164/
				Kevin Russell Beasley	CNX Gas Company LLC	Not less than 1/8 Not less than 1/8	164/
				Magnus Audbjorn Sonofthor	CNX Gas Company LLC	Not less than 1/8	164/
				Shannon Renee Sutton Jessica Bergevine	CNX Gas Company LLC	Not less than 1/8	164/
				Jessica bergevine	CNX Gas Company LLC	Not less than 1/8	164/5
				Drema L. Howard	CNX Gas Company LLC	Fee	1700
				Arnold Lebron Uren	CNX Gas Company LLC	Fee	1789/
_	-			Victor A. White	CNX Gas Company LLC	Fee	1806/
	1			CNX Resource Holding LLC	CNX Gas Company LLC	Fee	1820/-
Fract ID		Title Opinion	Surface Owner	Grantor, Lessor, etc	Grantee, Lessee, etc	Develo	
9	Parcel 1-9-32 1-9-33	QLS # 188616000	Consol Mining Company LLC	Paul Reeder, single and Doris L. Wenck, single	Consolidation Coal Company	Royalty	Book/F 1309/-
				Consolidation Coal Company	CONSOL Mining Company LLC		
_				CONSOL Mining Company LLC	CNX Resource Holdings LLC	Quitclaim Quitclaim	1489/
				CNX Resource Holdings LLC	CNX Gas Company LLC	Quitclaim	1667/
ract ID	Tax Map &	Title Opinion QLS	Surface Owner	Grantor, Lessor, etc			
	Parcel	#	ounder owner	Grantor, Lessor, etc	Grantee, Lessee, etc	Royalty	Book/P
10	1-9-37 1-9-38	203527000	Consol Mining Company LLC	Eastern Associated Coal Corporation	CNX Gas Company LLC	Fee	1267/2
							/
ract ID	Tax Map & Parcel	Title Opinion QLS	Surface Owner	Grantor, Lessor, etc	Grantee, Lessee, etc	Royalty	Book/P
20	1-9-28	205035000	Consol Mining Company LLC	Donald C. Clovis and Donna P. Clovis, h/w	CNX Gas Company LLC		
	1-9-28.2					Not less than 1/8	1732/8
ract ID	Tax Map &	Title Opinion QLS	Surface Owner	Grantor, Lessor, etc	Grante- 1		
22B	Parcel 1-9-21	# 188816000			Grantee, Lessee, etc	Royalty	Book/P
	1-9-21	100010000	CNX RCPC LLC	Joseph Muto Milan W. Cikovich, Jr. and Susan K. Cikovich	EQT Production Company	Not less than 1/8	1636/4
				Millan W. Cikovich, Jr. and Susan K. Cikovich Steven E. Hennen	EQT Production Company	Not less than 1/8	1641/4
				Gregory S. Clark	EQT Production Company EQT Production Company	Not less than 1/8 Not less than 1/8	1629/7
				Carl J. Woods	EQT Production Company	Not less than 1/8 Not less than 1/8	1623/9
				Mark A. Clark	EQT Production Company	Not less than 1/8	1629//
				Beverly A. Tonge Wanda Lee Shaffer	EQT Production Company	Not less than 1/8	1623/9
				Wanda Lee Shaffer Denzil L. Hennen and Bonnie L. Hennen, h/w	EQT Production Company	Not less than 1/8	1629/7
				Eugene D. Hennen	EQT Production Company EQT Production Company	Not less than 1/8	1630/4
				Nancy K. Haddix	EQT Production Company EQT Production Company	Not less than 1/8 Not less than 1/8	1622/4
	-			Carolyn S. Moore and James E. Moore, w/h	EQT Production Company	Not less than 1/8 Not less than 1/8	1622/4
				Charlie Fudge	EQT Production Company	Not less than 1/8	1635/6
				Mary Sargent Hennen Belinda T. Shriver and Chalres C. Shriver, w/h	EQT Production Company	Not less than 1/8	1657/1
				Donna K. Wickham	EQT Production Company	Not less than 1/8	1622/4
				Denise Mitchell	EQT Production Company EQT Production Company	Not less than 1/8 Not less than 1/8	1629/7
				Marjorie Woods White	EQT Production Company	Not less than 1/8 Not less than 1/8	1629/7
				James R. Hennen, Jr.	EQT Production Company	Not less than 1/8	1629/1
				Judy Kay Marshall and Graham Marshall, h/w	EQT Production Company	Not less than 1/8	1644/7:
				Mary Virginia Davis EQT Production Company	EQT Production Company	Not less than 1/8	1647/8
				sector company	CNX Gas Company LLC	Assignment	159/80
				Donna R. Hennen	WOG Leasing, LLC	Not less than 1/8	1800/21
				WOG Leaseing, LLC	CNX Gas Company LLC	Assignment	161/36
				Betty Short	CIW C		
				Don Fordyce	CNX Gas Company LLC CNX Gas Company LLC	Not less than 1/8	1648/72
				Mildred Louise Walton	CNX Gas Company LLC CNX Gas Company LLC	Not less than 1/8 Not less than 1/8	1653/74 1803/72
				Linda S. Sansone and Charles F. Sansone, w/h	CNX Gas Company LLC	Not less than 1/8 Not less than 1/8	1803/72 1807/78
				Karen S. Gray	CNX Gas Company LLC	Not less than 1/8	1650/66
				Helene M. Muetzel Cecil Hennen	CNX Gas Company LLC	Not less than 1/8	1653/75
				Roger L. Pratt	CNX Gas Company LLC CNX Gas Company LLC	Not less than 1/8	1826/3
				Milan W. Cikovich, Jr., individually and as Trustee of the Amended and Restated	CNX Gas Company LLC CNX Gas Company LLC	Not less than 1/8 Not less than 1/8	1808/14
				Milan W. Cikovich Testamentary Trust F/B/O Francine R. Cikovich, and Christine			1048/73
				Michelle Park, individually and as Trsutee of the Amended and Restated Milan W. Cikovich Testamentary Trust F/B/O Francine R. Cikovich			
_				Melissa Ann Hennen Limbaugh	CNX Gas Company LLC	Max Laurada, et de	
				Three Rivers Royalty II, LLC	CNX Gas Company LLC CNX Gas Company LLC	Not less than 1/8 Not less than 1/8	1655/25
	-			Connie Jean Thompson Hennen	CNX Gas Company LLC	Not less than 1/8	1616/65
				Richard P. Hennen	CNX Gas Company LLC	Not less than 1/8	1648/69
				Bonnie Lee Hennen Winnen David L. Liming and Nancy A. Liming, h/w	CNX Gas Company LLC CNX Gas Company LLC	Not less than 1/8	1645/11
				Herbert Lee Haines and Linda R. Haines, h/w	CNX Gas Company LLC CNX Gas Company LLC	Not less than 1/8 Not less than 1/8	1520/79
				Helen Pecora	CNX Gas Company LLC	Not less than 1/8	1804/30
-				Dorothy Chohrach Patricia A. Cooney	CNX Gas Company LLC	Not less than 1/8	1645/3
				Patricia A. Cooney Nancy Irwin Singer	CNX Gas Company LLC	Not less than 1/8	1645/57
				James C. Irwin	CNX Gas Company LLC CNX Gas Company LLC	Not less than 1/8 Not less than 1/8	1644/80
				Jeannette Irwin Prout	CNX Gas Company LLC	Not less than 1/8 Not less than 1/8	1645/37 1648/74
				St. John's Evangelical Protestant Church Nelson James Hennen, Jr.	CNX Gas Company LLC	Not less than 1/8	1648/70
					CNX Gas Company LLC	Not less than 1/8	168/220
				Francis J. Waldron Hennen Delores Ann Hennen Bryant	CNX Gas Company LLC	Fee	1645/40
				Delores Ann Hennen Bryant Clark H. Hennen	CNX Gas Company LLC CNX Gas Company LLC	Fee	1650/57
				Ronald Fordyce	CNX Gas Company LLC	Fee Fee	1650/59 1650/58
				James Cox	CNX Gas Company LLC	Fee	1653/690
				Ralph E. Hixenbaugh	CNX Gas Company LLC	Fee	1645/41
				Frank Hennen Frank Hennen	CNX Gas Company LLC	Fee	1661/213
				Carol A. Irwin	CNX Gas Company LLC CNX Gas Company LLC	Fee	1680/13
				Bernard A. Yocke	CNX Gas Company LLC	Fee	1645/403
-							
ct ID T	ax Map & Ti	tle Opinion QLS	Surface Owner	Grantor, Jesson etc	Grantes !		
	ax Map & Ti Parcel 1-9-22	tle Opinion QLS # 189383000	Surface Owner Consol Mining Company LLC	Grantor, Lessor, etc	Grantee, Lessee, etc	Royalty	Book/Pag

				Consolidation Coal Company	CONSOL Mining Company LLC	Quitclaim	1489/10
				CONSOL Mining Company LLC	CNX Resource Holdings LLC	Quitclaim	1603/7
				CNX Resource Holdings LLC	CNX Gas Company LLC	Quitclaim	1603/7 1716/64
Tract I	Parcel	& Title Opinion QLS #	Surface Owner	Grantor, Lessor, etc	Grantee, Lessee, etc	Royalty	Book/Pa
31A	1-9-3	188560000	Melinda Tennant	Charles W. Long and Melinda Tennant, JTROS	CNX Gas Company LLC	Not less than 1/8	1510/80
Tract ID	Parcel		Surface Owner	Grantor, Lessor, etc	Grantee, Lessee, etc	Royalty	
31B	1-9-3.2	# 188560000	Consol Mining Company LLC	Deborah K. Metz and Terry D. Metz, w/h		Noyarty	Book/Pa
	-			Consolidation Coal Company	Consolidation Coal Company	Fee	1305/:
				CONSOL Mining Company LLC	CONSOL Mining Company LLC CNX Resource Holdings LLC	Quitclaim	1489/10
	-			CNX Resource Holdings LLC	CNX Resource Holdings LLC CNX Gas Company LLC	Quitclaim	1603/7
Tract ID	Tax Map 8	& Title Opinion QLS	Surface Owner		sources sources	Quiteaim	1716/64
33A	Parcel 1-9-1	# 189590000		Grantor, Lessor, etc	Grantee, Lessee, etc	Royalty	Book/Pa
354	1-9-1.1 1-9-1.3 1-9-1.4	189590000	Robert L. Slider, et ux, et al	Larry Charles Taylor, individually and as trustee for the Generation-Skipping Trust FBO Larry Charles Taylor	CNX Gas Company LLC	Not less than 1/8	1511/14
	-			Samata Taylor-Sturm, a/k/a Dixie Taylor-Sturm and Michael Douglas Sturm	CNX Gas Company LLC	Not less than 1/8	
				Linda Suzann Miller, individually and as trustee for the Generation-Skipping Trust	CNX Gas Company LLC	Not less than 1/8 Not less than 1/8	1512/75
				FBO Linda Suzann Miller	47 25	Not less than 1/8	1512/20
				Chrysanthe E. Taylor a/k/a Chris Taylor	CNX Gas Company LLC	Not less than 1/8	1512/75
ract ID	Tax Map 8 Parcel	Title Opinion QLS #	Surface Owner	Grantor, Lessor, etc	Grantee, Lessee, etc	Royalty	Book/Pa
33B	1-9-1.2	189590000	Joey A. Slider, et ux	Larry Charles Taylor, Individually and as trustee for the Generation-Skipping Trust	CNX Gas Company LLC	Not less than 1/8	1521/20
				FBO Larry Charles Taylor Samata Taylor-Sturm, a/k/a Dixie Taylor-Sturm and Michael Douglas Sturm, wife and	CNX Gas Company LLC	Not less than 1/8	1511/14
				husband Linda Suzann Miller, individually and as trustee for the Generation-Skipping Trust	CNX Gas Company LLC	Not less than 1/8	1511/14
				FBO Linda Suzann Miller Chrysanthe E. Taylor a/k/a Chris Taylor	CNX Gas Company LLC		
ract ID	Tax Map &	Title Opinion QLS	Surface Owner			Not less than 1/8	1512/75
518	Parcel 1-2-1	Ħ		Grantor, Lessor, etc	Grantee, Lessee, etc	Royalty	Book/Pag
		105400000	Monongalia County Coal Resources Inc.	Wild Thing Barnstormers, LLC Accord land Services, LLC	CNX Gas Company LLC	Not less than 1/8	1734/279
				Stanhagen Legal LLC	CNX Gas Company LLC	Not less than 1/8	1734/274
				MP&G Legacy Holding, LLC	CNX Gas Company LLC	Not less than 1/8	1734/284
				Regina Schrimper	CNX Gas Company LLC	Not less than 1/8	1733/414
				Latricia Estridge	CNX Gas Company LLC CNX Gas Company LLC	Not less than 1/8	1652/16
				Jon Walton	CNX Gas Company LLC	Not less than 1/8	1652/46
				Ellis Shannon McCreadie	CNX Gas Company LLC	Not less than 1/8 Not less than 1/8	1651/79
				Sarah E. Roark, f/k/a Sarah E. McCreadie	CNX Gas Company LLC	Not less than 1/8	1652/700
				Anna Marie Boortz	CNX Gas Company LLC	Not less than 1/8	1680/447
	-			Virginia Smalley	CNX Gas Company LLC	Not less than 1/8	1656/770
				Clareen Frances Gomez	CNX Gas Company LLC	Not less than 1/8	1685/636
				Timothy Michael Kleinhenz and Verallen M. Kleinhenz, h/w	CNX Gas Company LLC	Not less than 1/8	1646/430
	-			Gregory Joseph Kleinhenz	CNX Gas Company LLC	Not less than 1/8	1685/626
					CNX Gas Company LLC	Not less than 1/8	1663/11
					CNX Gas Company LLC	Not less than 1/8	1674/451
					CNX Gas Company LLC	Not less than 1/8	1664/181
					CNX Gas Company LLC	Not less than 1/8	1805/450
					CNX Gas Company LLC	Not less than 1/8	1751/656
_					CNX Gas Company LLC CNX Gas Company LLC	Not less than 1/8	1826/525
					CNX Gas Company LLC CNX Gas Company LLC	Not less than 1/8	168/226
					CNX Gas Company LLC	Not less than 1/8	168/226
					CNX Gas Company LLC	Not less than 1/8	168/226
				Barbara Ann Dillon	CNX Gas Company LLC	Not less than 1/8 Not less than 1/8	168/226
_					CNX Gas Company LLC	Not less than 1/8 Not less than 1/8	168/226 168/226
				Jimmie Kyle Core	CNX Gas Company LLC		
_				Donna DiPietrantonio, f/k/a Donna Romey	CNX Gas Company LLC	Fee	1677/188
				Wilma Arlene Coffey	CNX Gas Company LLC	Fee	1675/278 1696/629
					CNX Gas Company LLC	Fee	1696/629
act ID	Tax Map & Parcel	Title Opinion QLS	Surface Owner	Grantor, Lessor, etc	Grantee, Lessee, etc	Royalty	Book/Page
52B	1-1-9	239984000		Cucumber Tree Farm, Inc.	Mountain V Oil & Gas, Inc.		
				Mountain V Oil & Gas, Inc.	Hayden Harper Energy Pennsylvania, LLC	Not less than 1/8 Assignment	1328/406
				Hayden Harper Energy Pennsylvania, LLC	Bluestone Energy Partners	Assignment	100/444 108/486
				Bluestone Energy Partners	Antero Resources Bluestone LLC	Merger	108/486 WVSOS
						wierger	WVSOS
				Antero Resources Bluestone LLC	Antero Resources Appalachian Corporation		115/203
				Antero Resources Bluestone LLC Antero Resources Appalachian Corporation	Antero Resources Appalachian Corporation Energy Corporation of America	Assignment	115/803
				Antero Resources Bluestone LLC / Antero Resources Appalachina Corporation / Intero Resources Appalachina Corporation / Intergy Corporation of America / L			115/803 116/92 124/688

Page 4064

From:	Donohue, Thomas E
To:	Weigand, Sarah; Zachwieja, Becky
Cc:	Campbell, Heather; Keller, Joel; Sabocheck, Scott
Subject:	[EXTERNAL] CNX - WDTN18UHSM Well Permit Application
Date:	Thursday, October 27, 2022 8:46:28 AM
Attachments:	WV Well Plat - CNX.pdf

CAUTION: This email originated from outside CNX. Do not click links or open attachments unless you recognize the sender and believe the content is safe.

Sarah and Becky,

Thank you for your notification that this WV well will be crossing into PA. Please be aware of CNX's obligations to submit an Area of Review survey pursuant to PA Code Ch. 78a.52a for the portion of the well that will exist in Pennsylvania, prior to commencing drilling.

Additionally, if the portion of this well in Pennsylvania is drilled below the top of the Onondaga horizon, CNX will need to adhere to provisions of the Oil & Gas Conservation Law, in particular Section 6. This states in part that "....In areas in which no spacing order has been entered and no application is pending, no permit shall be issued for the drilling of a well unless the location of the well is at least three hundred thirty feet from the nearest outside boundary line of the lease on which it is located: Provided, however, That if the lease is included in a voluntary unit, a well may be located without regard to lease lines if it is not within three hundred thirty feet of the nearest unit line....". Please provide a statement whether or not the portion of the well in Pennsylvania will be drilled below the top of the Onondaga.

Links to PA Code Ch. 78a.52a and the Oil & Gas Conservation Law are below for your reference.

PA Code Ch. 78a.52a – Area of Review http://www.pacodeandbulletin.gov/Display/pacode? file=/secure/pacode/data/025/chapter78a/chap78atoc.html&d=#78a.52a.

Oil & Gas Conservation Law <u>http://files.dep.state.pa.us/OilGas/BOGM/BOGMPortalFiles/LawsRegsGuidelines/Act359uc.pdf</u>

Please let me know if you have any questions.

Thanks

Thomas E. Donohue, P.G. | Environmental Program Manager Department of Environmental Protection | District Oil & Gas Operations 400 Waterfront Dr. | Pittsburgh, PA 15222 Phone: 412.442.4004 | Fax: 412.442.4328 www.depweb.state.pa.us

From:	Weigand, Sarah
To:	EP, SW OG-Submissions
Cc:	Zachwieja, Becky
Subject:	CNX AOR for WDTN18 M1 Wells with Origination in West Virginia
Date:	Monday, October 9, 2023 11:47:00 AM
Attachments:	image001.png
	image002.png
	image003.png
	image004.png
	image005.png
	image006.jpg
	20231009 WDTN18 M1 cover letter.pdf
	WDTN18 M1 PA AORs.xlsx
	WDTN18 M1 AOR Well Maps.pdf
	20231009 WDTN18 M1 PA monitoring and historic.pdf

Hello,

Please find CNX's AOR for our WDTN18 M1 wells that originate in West Virginia, but cross the southern state line into Pennsylvania. Per the guidance given earlier this year, we were advised that we should follow the AOR requirements and submit to this email. The attached cover letter includes locational information as well as additional documentation of the earlier guidance given, as well as a screenshot of the failed attempt to submit via Greenport. Typically AOR's are submitted individually, however since this isn't getting submitted via Greenport all wells are tabbed in the excel summaries and the PDF for maps includes all individual well maps.

Thank you,

Sarah Weigand CNX | Manager, Permitting Services CNX Center | 1000 Horizon Vue Drive | Canonsburg, PA 15317 (724) 485-3244 – office | (412) 628-1829 – mobile





CNX Center 1000 Horizon Vue Drive Canonsburg, PA 15317-6506 724-485-4000 cnx.com

November 7, 2023

West Virginia Department of Environmental Protection Office of Oil & Gas Attn: Cragin Blevins 601 57th Street, SE Charleston, WV 25304-2345

RE: WDTN18 A-E MOD Payments

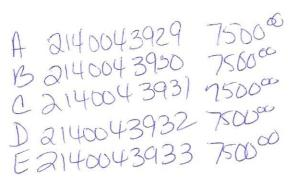
Dear Cragin,

Please find the correct checks for the WDTN18 A, B, C, D, & E MOD permit applications enclosed.

Thank you,

Beety Zachy

Becky Zachwieja



RECEIVED Office of Oil and Gas

NOV 08 2023

WV Department of Environmental Protection



CNX Center 1000 Horizon Vue Drive Canonsburg, PA 15317-6506 724-485-4000 cnx.com

6706101

October 24, 2023

West Virginia Department of Environmental Protection Office of Oil & Gas 601 57th Street, SE Charleston, WV 25304-2345

RE: WDTN18BHSM- *MODIFICATION* Horizontal Drilling Permit Application

To Whom It May Concern:

CNX Gas Company LLC (CNX) is requesting a modification to extend the WDTN18BHSM horizontal lateral well permit. The subject WDTN18 Marcellus lease well, is in Monongalia County.

CNX would like to use the expedited review process for the WDTN18BHSM Modification application and have enclosed a check for: \$15,150.00. CNX previously permitted the "WDTN18BHSM" in September 2023.

If any further information or correspondence is required, please contact me at (724) 485-3244 or <u>SarahWeigand@cnx.com</u>.

Sincerely,

Jarah Weigand

RECEIVED Office Of Oil and Gas NOV -1 2023

WV Department of Environmental Protection