

#### west virginia department of environmental protection

Office of Oil and Gas 601 57th Street, S.E. Charleston, WV 25304 (304) 926-0450 fax: (304) 926-0452

Austin Caperton, Cabinet Secretary www.dep.wv.gov

Friday, September 28, 2018
PERMIT MODIFICATION APPROVAL
Horizontal 6A / New Drill

SWN PRODUCTION COMPANY, LLC POST OFFICE BOX 12359

SPRING, TX 773914954

Re: Permit Modification Approval for CHARLES FRYE OHI 605H

47-069-00242-00-00

Modified lateral

#### SWN PRODUCTION COMPANY, LLC

The Office of Oil and Gas has reviewed the attached permit modification for the above referenced permit. The attached modification has been approved and well work may begin. Please be reminded that the oil and gas inspector is to be notified twenty-four (24) hours before permitted well work is commenced.

If there are any questions, please feel free to contact me at (304) 926-0450.

James A. Martin

Chief

Operator's Well Number: CHARLES FRYE OHI 605H

Farm Name: FRYE, DOROTHY

U.S. WELL NUMBER: 47-069-00242-00-00

Horizontal 6A New Drill

Date Modification Issued: September 28, 2018

Promoting a healthy environment.



WW-6B (04/15)

API NO. 47-069 - 00 2 42 MOD OPERATOR WELL NO. Charles Frye OHI 605H

Well Pad Name: Charles Frye OHI Pad

# STATE OF WEST VIRGINIA DEPARTMENT OF ENVIRONMENTAL PROTECTION. OFFICE OF OIL AND GAS WELL WORK PERMIT APPLICATION

1) Well Operator:	SWN Prod	duction Co., LLC	494512924	069-Ohio	6- Triade	648-Valley Grove
2) Operator's Wel	Number: C	charles Frye OHI	Operator ID 605H Well Pa	County ad Name: Cha	District	Quadrangle
3) Farm Name/Sur	face Owner:	Dorothy Frye & David	W. Frye Public Ro	ad Access: Ma	arlow Run Ro	pad
4) Elevation, curre 5) Well Type (a)		1000 01	evation, proposed		ion: 1266.8	
(b)		allow	Deep			
6) Existing Pad: Ye 7) Proposed Target	es or No Ye		in stad TIL: 1	C. 6	SO 3	5.15
<ol> <li>Proposed Target Target Formation - N</li> </ol>	farcellus, Targe	t Top TVD-6531', Targ	et Base TVD- 6568', A	and Expected P Anticipated Thickne	ressure(s): ess- 37', Associa	ted Pressure- 3924
8) Proposed Total V						1000410 0024
9) Formation at Tot	tal Vertical I	Depth: Marcellus				
10) Proposed Total	Measured D	epth: 21263'				
1) Proposed Horiz	ontal Leg Le	ength: 13335.88'	10			<del>-</del>
2) Approximate Fi	resh Water S	trata Depths:	548'			
3) Method to Dete	rmine Fresh	Water Depths: S	alinity profile & n	earby water w	rells	
4) Approximate Sa						
5) Approximate Co	oal Seam De	pths: 628'		4		
6) Approximate De	epth to Possi	ble Void (coal mir	ne, karst, other): F	Possible void (	628'	
7) Does Proposed directly overlying of	well location r adjacent to	contain coal seam an active mine?	Yes	No.	X Office of	CEIVED Oil and Gas
(a) If Yes, provide	Mine Info:	Name:			MAR 2	2 7 2018
		Depth:			WV Dep	partment of
		Seam:			Environi(16)	ntal Protection
		Owner:				

WW-6B (04/15)

00242 MOV) API NO. 47- 668 OO2 42 OPERATOR WELL NO. Charles Fige OHI 605H Well Pad Name: Charles Fige OHI Pad

18)

# CASING AND TUBING PROGRAM

TYPE		Mari					
	Size (in)	New or Used	Grade	Weight per ft. (Ib/ft)	FOOTAGE: For Drilling (ft)	INTERVALS: Left in Well (ft)	CEMENT: Fill-up (Cu. Ft.)/CTS
Conductor	20"	New	H-40	94#	100'	100'	CTS
Fresh Water	13 3/8"	New	H-40	48#	668'	668'	625 sx/CTS
Coal					177		020 32/010
Intermediate	9 5/8"	New	J-55	36#	2097'	2097'	789 sx/CTS
Production	5 1/2"	New	HCP-110	20#	21263'		lead 580m Tal 2200m myos promotion
Tubing					1,200	21200	E
Liners							

EKU 3.5.18

TYPE	Size (in)	Wellbore Diameter (in)	Wall Thickness (in)	Burst Pressure (psi)	Anticipated Max. Internal Pressure (psi)	Cement Type	Cement Yield (cu. ft./k)
Conductor	20"	30"	0.25	2120	81	Class A	1.19/50% Excess
Fresh Water	13 3/8"	17.5"	0.380	2740	633	Class A	1.19/50% Excess
Coal	9 5/8"	12 1/4"	0.395	3950	1768		1.19/50% Excess
Intermediate	7"	8 3/4"	0.317	4360	3250		1.20/50% Excess
Production	5 1/2"	8 3/4"	0.361	12360	9500		
Tubing				12000	5500	Oldos A	1.20/00 /g EXC655
Liners							

#### PACKERS

Kind:	
Sizes:	
Depths Set:	

3

Office of Oil and Gas

MAR 27 2018

Pater Wy Department of Protection



99/28/2018 SWN Production Company, LLC 179 Innovation Drive Jane Lew, WV 26378 Tel: 304 884 1610 Fax: 304 471 2497

www.swn.com

March 26, 2018

Ms. Laura Adkins Office of Oil & Gas 601 57<sup>th</sup> Street Charleston, WV 25304

RE: Modification to: Charles Frye OHI 605H

Dear Ms. Adkins

Enclosed please find the updated 6B, casing program, plat, & 6A1 for the above captioned well. This well is situated on the Frye's property, in Triadelphia District, Ohio County, West Virginia.

If you have any questions or desire additional information, please me at 304-884-1614

Thank you.

Sincerely,

Brittany Woody

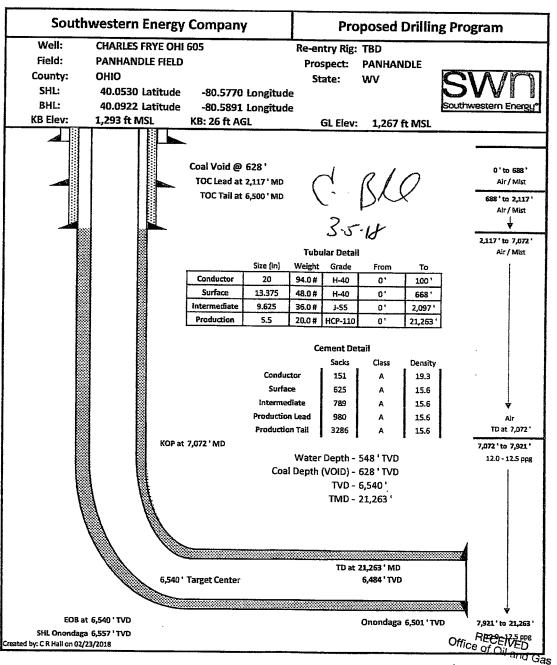
Regulatory Analyst

Southwestern Energy Production Company, LLC

RECEIVED Office of Oil and Gas

MAR 27 2018

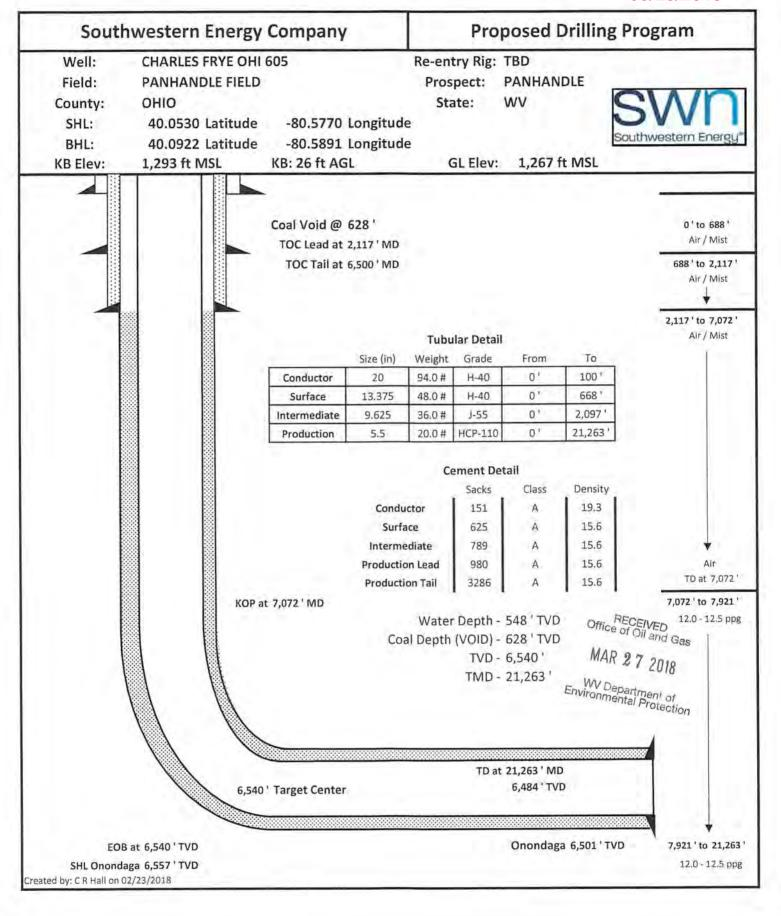
WV Department of Environmental Protection

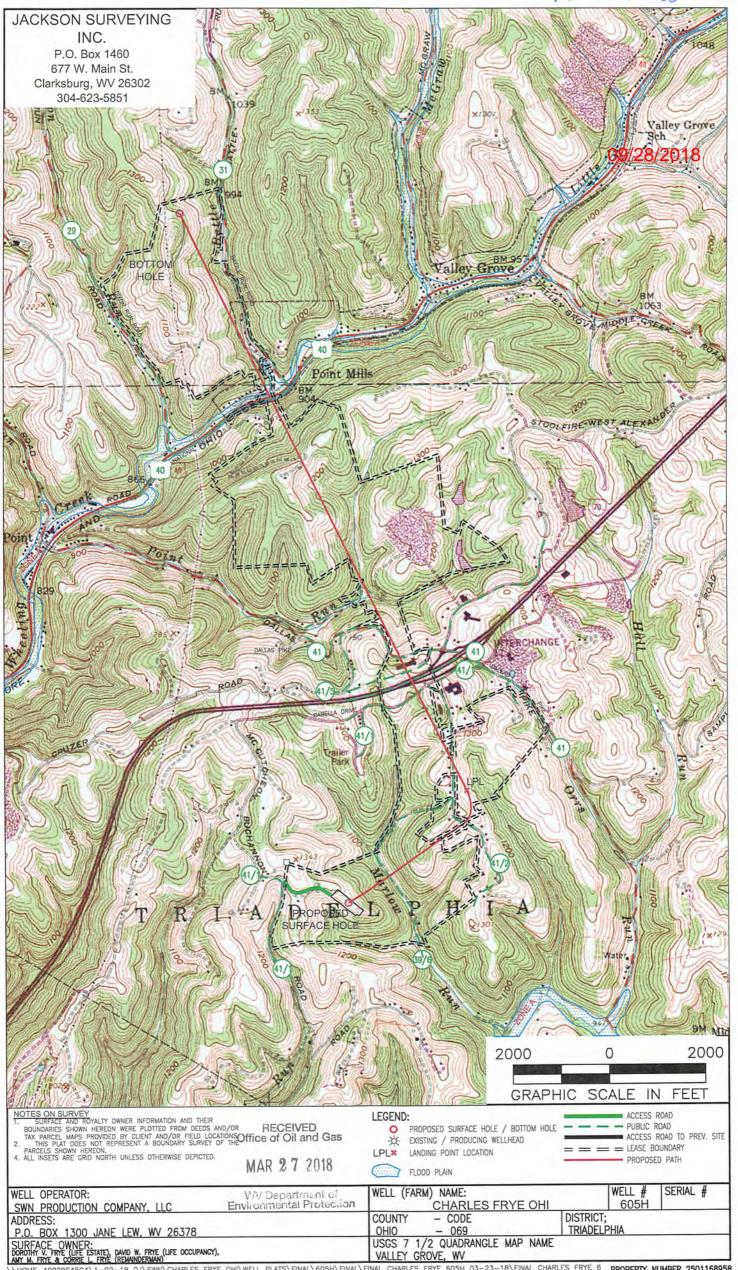


MAR 2 7 2018

WV Department of Environmental Protection

## 09/28/2018





47 069-00242 mol) 09/28/2018

WW-6A1 (5/13)

Operator's Well No. Charles Frye OHI 605H

## INFORMATION SUPPLIED UNDER WEST VIRGINIA CODE Chapter 22, Article 6A, Section 5(a)(5) IN LIEU OF FILING LEASE(S) AND OTHER CONTINUING CONTRACT(S)

Under the oath required to make the verification on page 1 of this Notice and Application, I depose and say that I am the person who signed the Notice and Application for the Applicant, and that –

- (1) the tract of land is the same tract described in this Application, partly or wholly depicted in the accompanying plat, and described in the Construction and Reclamation Plan;
- (2) the parties and recordation data (if recorded) for lease(s) or other continuing contract(s) by which the Applicant claims the right to extract, produce or market the oil or gas are as follows:

Number	Grantor, Lessor, etc.	Grantee, Lessee, etc.	Royalty	Book/Page
TAUITIOCI	Grantor, Lesson, etc.	Grantec, Lessee, etc.	itoyaity	DOOK! ag

See Exhibit

### Acknowledgement of Possible Permitting/Approval In Addition to the Office of Oil and Gas

The permit applicant for the proposed well work addressed in this application hereby acknowledges the possibility of the need for permits and/or approvals from local, state, or federal entities in addition to the DEP, Office of Oil and Gas, including but not limited to the following:

WV Division of Water and Waste Management

· WV Division of Natural Resources WV Division of Highways

U.S. Army Corps of Engineers

- U.S. Fish and Wildlife Service
- County Floodplain Coordinator

Office of Oil and Gas
MAR 2 7 2018

WV Department of Environmental Protection

The applicant further acknowledges that any Office of Oil and Gas permit in no way overrides, replaces, or nullifies the need for other permits/approvals that may be necessary and further affirms that all needed permits/approvals should be acquired from the appropriate authority before the affected activity is initiated.

Well Operator:	SWN Production Company	
By:	n	
Its:	Staff Landman	

Page 1 of

47 069 00242 MBI

EXHIBIT "A"

Attached to and made a part of the State of West Virginia Oil and Gas Permit Form, WW-6A1, by SWN Production Company, L.L.C., Operator
Charles Frye OHI 605H
Ohio County, West Virginia

#	TMP	LESSOR	LESSEE	ROYALTY	BK/PG
1)	06-T14-1	Dorothy V. Frye, A widow	Great Lakes Energy Partners, LLC		775/335
•			Chesapeake Appalachia, L.L.C.	12.50%	808/375
			SWN Production Company, LLC		883/204
2)	06-T9-20	George L. Dunn and Nancy M. Dunn, husband and wife	Chesapeake Appalachia, L.L.C.	· · · · · ·	705/556
			SWN Production Company, LLC	14.00%	795/556
					885/524
3)	) 06-T9-20.44	Charles Porter and Sarah Ann Porter	Chesapeake Appalachia, L.L.C.	19.00%	807/294
-			SWN Production Company, LLC	18.00%	883/291
1)	) 06-T9-20.2	Nancy Dunn, a married woman dealing in her sole and	Chesapeake Appalachia, L.L.C.		015/242
		separate property	SWN Production Company, LLC	18.00%	815/243
					883/228
5)	) 06-T9-20.13	.13 David A. Williams and Janie G. Williams, husband and wife	Chesapeake Appalachia, L.L.C.	16.00%	877/525
			SWN Production Company, LLC	16.00%	895/477
5)	06-T9-20.11	11 David A. Williams and Janie G. Williams, husband and wife	Chesapeake Appalachia, L.L.C.	16.00%	877/525
			SWN Production Company, LLC	16.00%	895/477
7)	06-T9-20.8	James E. Dunn and Donna M. Dunn, husband and wife	Chesapeake Appalachia, L.L.C.	10.000/	810/664
•			SWN Production Company, LLC	18.00%	883/156
3)	06-T9-20.16	James E. Dunn and Donna M. Dunn, husband and wife	Chesapeake Appalachia, L.L.C.	10.00%	810/664
			SWN Production Company, LLC	18.00%	883/156
9)	06-T9-20.17	Herbert Lynn Richardson and Clara Eileen Richardson,	Chesapeake Appalachia, L.L.C.	10.000/	814/491
		husband and wife	SWN Production Company, LLC	18.00%	884/265
10)	06-T9-20.3	Evelyn Beth Stewart Degennaro, a single woman	Chesapeake Appalachia, L.L.C.	10.000/	873/181
•			SWN Production Company, LLC	18.00%	884/349
11)	06-T9-28	AMC, Inc	Chesapeake Appalachia, L.L.C.	10.000/	846/113
-,		·	SWN Production Company, LLC	18.00%	885/404

47 69 CO242Mi

EXHIBIT "A"

Attached to and made a part of the State of West Virginia Oil and Gas Permit Form, WW-6A1, by SWN Production Company, L.L.C., Operator
Charles Frye OHI 605H
Ohio County, West Virginia

12)	06-T9-18	Dorothy M. Sampson aka Dorothy Mae Sampson, a widow	Chevron USA Inc.		834/8
			Chesapeake Appalachia, L.L.C.	16.00%	867/713
			SWN Production Company, LLC		884/277
13)	06-T9-17	Dorothy M. Sampson aka Dorothy Mae Sampson, a widow	Chevron USA Inc.		834/8
			Chesapeake Appalachia, L.L.C.	16.00%	867/713
			SWN Production Company, LLC		884/277
14)	06-T9-17.8	Dorothy M. Sampson aka Dorothy Mae Sampson, a widow	Chevron USA Inc.		834/8
			Chesapeake Appalachia, L.L.C.	16.00%	867/713
			SWN Production Company, LLC		884/277
15)	06-T9-17.6	Dorothy Mae Sampson, a single woman	Chesapeake Appalachia, L.L.C.	18.00%	873/138
			SWN Production Company, LLC	18.00%	884/349
16)	06-T9-17.7	7.7 Dorothy Mae Sampson, a single woman	Chesapeake Appalachia, L.L.C.	18.00%	873/138
			SWN Production Company, LLC	18.00%	884/349
17)	06-T9-13	Linda M. Orr and Robert Brady Orr, Wife and Husband	Chesapeake Appalachia, L.L.C.	18.00%	872/358
			SWN Production Company, LLC	18.00%	884/349
18}	06-T9-13.3	White Deer Realty, LLC	SWN Production Company, L.L.C.	18.00%	932/457
19)	I-70	White Deer Realty, LLC	SWN Production Company, L.L.C.	18.00%	932/457
	I-70	Gokul, Inc.	Chesapeake Appalachia, L.L.C.		881/326
and the			SWN Production Company, LLC	16.00%	895/477
20)	06-T9-14	Gokul, Inc.	Chesapeake Appalachia, L.L.C.	16.000/	881/326
i			SWN Production Company, LLC	16.00%	895/477
21)	06-T9-13.10	Donald T. Piko, a single man	Chesapeake Appalachia, L.L.C.	10.0001	818/588
			SWN Production Company, LLC	18.00%	885/596
22)	Dallas Pike	West Virginia Department of Transportation, Division of	Chesapeake Appalachia, L.L.C.	45.000	830/11
		Highways	SWN Production Company, LLC	15.00%	883/611



EXHIBIT "A"

Attached to and made a part of the State of West Virginia Oil and Gas Permit Form, WW-6A1, by SWN Production Company, L.L.C., Operator
Charles Frye OHI 605H
Ohio County, West Virginia

23)	06-T9-13.13	Linda M. Orr and Robert Brady Orr, Wife and Husband	Chesapeake Appalachia, L.L.C.	18.00%	872/358
	:	!	SWN Production Company, LLC	10.0070	884/349
24)	24) 06-T9-2.2	Charles W. Ullom and Sylvia E. Ullom, husband and wife	Chesapeake Appalachia, L.L.C.	18.00%	815/520
			SWN Production Company, LLC	16.00%	884/241
25)	06-T9-2.6	Charles W. Ullom and Sylvia E. Ullom, husband and wife	Chesapeake Appalachia, L.L.C.	18.00%	815/524
1			SWN Production Company, LLC	18.00%	883/243
26)	06-T9-2.5	Linda L. Velas, Single	Chesapeake Appalachia, L.L.C.	10.000/	814/483
			SWN Production Company, LLC	18.00%	884/397
27)	06-T9-2	Zola M. Ullom, widow	Chesapeake Appalachia, L.L.C.	18.00%	813/336
			SWN Production Company, LLC		884/397
28)	8) 06-T9-4	Windmill Truckers Center, Inc	Chesapeake Appalachia, L.L.C.	12 500/	790/202
			SWN Production Company, LLC	12.50%	885/482
29)	9) 06-T3-27	Kevin S. Kosem and Brenda A. Kosem, his wife	Chevron USA Inc.		834/30
1			Chesapeake Appalachia, L.L.C.	16.00%	858/359
			SWN Production Company, LLC		884/277
30) ;	06-T3-25	Ruth R. Hall, a widow by and through her Attorney-in-Fact,	Chesapeake Appalachia, L.L.C.	40.000/	863/191
		Dallas J. Hall	SWN Production Company, LLC	18.00%	884/385
31)	08-VG10-14.1	Andrew P. Hogan, a married man, dealing herein with separate property	SWN Production Company, L.L.C.	18.00%	936/229
32)	National Road	West Virginia Department of Transportation, Division of	Chesapeake Appalachia, L.L.C.	45.000/	830/11
·		Highways	SWN Production Company, LLC	15.00%	883/611
33)	08-VG8-5	A. R. Walker and Hilda Miller Walker, his wife	NPAR, LLC		816/499
1			Chevron U.S.A. Inc.	40.000/	827/299
		1	Chesapeake Appalachia, L.L.C.	18.00%	867/713
			SWN Production, LLC		883/742
34)	08-VG10-13	William H. Zink and Mary Zink, husband and wife	Chesapeake Appalachia, L.L.C.	10.000	814/784
1.1			SWN Production Company, LLC	18.00%	885/176



**EXHIBIT "A"**Attached to and made a part of the State of West Virginia Oil and Gas Permit Form, WW-6A1, by SWN Production Company, L.L.C., Operator Charles Frye OHI 605H
Ohio County, West Virginia

35)	08-VG8-2	Eleanor L. Knight, Life Estate & Deborah L. Kosem and Karl L. Kosem, Jr., Remaindermen	SWN Production Company, L.L.C.	14.00%	931/720
36)	08-VG8-1.1	Norma J. Eltringham, divorced, and Michael C. Eltringham, married man dealing in his sole and separate property	a Chesapeake Appalachia, L.L.C. SWN Production Company, LLC	18.00%	836/707 885/164
37)	08-VG8-1	Patty Jean Ebbert, a widow	Chesapeake Appalachia, L.L.C. SWN Production Company, LLC	18.00%	837/765 885/164
38) .	03-L13-18	James E. Ebbert and Mary E. Ebbert, husband and wife	NPAR, LLC Chevron U.S.A. Inc. Chesapeake Appalachia, L.L.C. SWN Production, LLC	18.00%	816/639 827/299 867/713 883/730
39)	03-L13-17.2	Thomas E. Seifert, a single man	NPAR, LLC Chevron U.S.A. Inc. Chesapeake Appalachia, L.L.C. SWN Production, LLC	18.00%	816/641 827/299 867/713 883/730
40)	03-L13-16	Richard G. Deever and Marion W. Deever, his wife	Chevron U.S.A., Inc. Chesapeake Appalachia, L.L.C. SWN Production Company, LLC	16.00%	834/19 867/713 883/730





47 069 00242 09/28/2018 MOD

SWN Production Company, LLC P O Box 12359 Spring, Texas 77391-2359 www.swn.com

February 27, 2018

Ms. Laura Adkins WV DEP Office of Oil & Gas 601 57<sup>th</sup> St., SE Charleston, WV 25304

**RE:** SWN's proposed New Well: Charles Frye OHI 605H in Ohio County, West Virginia, Drilling under McCutcheon Road, 3554 I-70, Valley Grove Road, Cruzer Road, Dallas Pike, Co Hwy 39/6, and Middle Creek Road.

Dear Ms. Adkins:

SWN Production Company, LLC ("SWN") is applying for a drilling permit for the above referenced well. The State of West Virginia has raised some concern as to SWN's right to drill under McCutcheon Road, 3554 I-70, Valley Grove Road, Cruzer Road, Dallas Pike, Co Hwy 39/6, and Middle Creek Road. Please be advised that SWN has leased all mineral owners under said route as it relates to the above-referenced well and unit.

Thank you.

Sincerely,

Robert Walter Staff Landman SWN Production Company, LLC

PO Box 12359

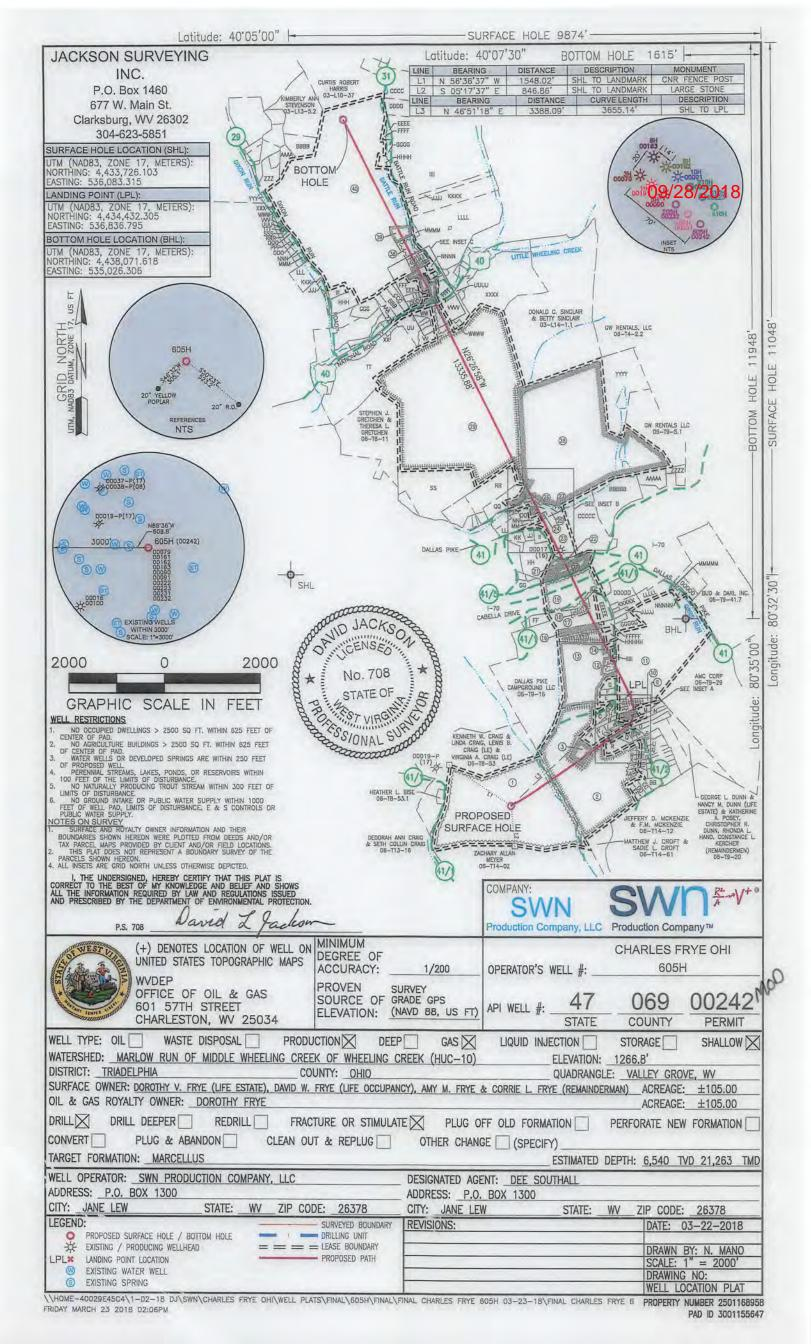
Spring, TX 77391-2359

Office of Oil and Gas
MAR 2 7 2018

WV Department of
Environmental Protection

R2 W/+

The Right People doing the Right Things, wisely investing the cash flow from our underlying Assets, will create Value+<sup>3</sup>



47 \$069 - 00242 MOD

JACKSON SURVEYING INC.
P.O. Box 1460
677 W. Main St.
Clarksburg, WV 26302
304-623-5851

09/28/2018

	WELL BORE TABLE FOR SURFACE / ROYALTY O	
TRACT	SURFACE OWNER (S) / ROYALTY OWNER (R)	TAX PARCEL
1	DOROTHY V. FRYE (LIFE ESTATE), DAVID W. FRYE	06-T14-01
	(LIFE OCCUPANCY), AMY M. FRYE & CORRIE L. FRYE (REMAINDERMEN) (S)/ DOROTHY FRYE (R)	
TRACT	SURFACE OWNER	TAX PARCEL
2	GEORGE L. DUNN & NANCY M. DUNN (LE), KATHERINE A. POSEY, CHRISTOPHER R. DUNN,	06-T9-20
	RHONDA L. HAND & CONSTANCE L. KERCHER (S)	
3	SARAH ANN PORTER (S)	06-T9-20.44
4	GEORGE L. DUNN & NANCY M. DUNN (LIFE ESTATE) & KATHERINE A. POSEY, CHRISTOPHER R. DUNN, RHONDA L. HAND & CONSTANCE L. KERCHER (REMAINDERMEN) (S)	06-T9-20.2
5	DAVID WILLIAMS & JANIE G. WILLIAMS (S)	06-T9-20.13
6	DAVID WILLIAMS & JANIE G. WILLIAMS (S)	06-T9-20.11
7	JAMES E. DUNN & D.M. DUNN (S)	06-T9-20.8
8	JAMES E. DUNN & D.M. DUNN (S)	06-T9-20.16
9	JEREMY A. STEWART AND AMANDA J. STEWART (S)	06-T9-20.17
10	EVELYN BETH STEWART DEGENNARO (S)	06-T9-20.3
11	AMC INC. (S)	06-T9-28
12	DOROTHY M. SAMPSON A/K/A DOROTHY MAE SAMPSON (S)	06-T9-18
13	DOROTHY M. SAMPSON A/K/A DOROTHY MAE SAMPSON (S)	06-T9-17
14	DOROTHY M. SAMPSON (S)	06-T9-17.8
15	CHEROKEE TRADING POST, INC. (S)	06-T9-17.6
16	CHEROKEE TRADING POST, INC. (S)	06-T9-17.7
17	LINDA M. ORR & ROBERT BRADY ORR (S)	06-T9-13
18	WHITE DEER REALTY, INC. (S)	06-T9-13.3
19	WEST VIRGINIA DEPARTMENT OF TRANSPORTION DIVISION OF HIGHWAY (S)	1-70
20	GOKUL INC. (S)	06-T9-14
21	DONALD T. PIKO (S)	06-T9-13.10
22	WEST VIRGINIA DEPARTMENT OF TRANSPORTATION DIVISION OF HIGHWAYS (S)	DALLAS PIKE
23	LINDA M. ORR & ROBERT BRADY ORR (S)	06-T9-13.13
24	CHARLES W. ULLOM & S.E. ULLOM (S)	06-T9-2.2
25	CHARLES W. ULLOM & SYLVIA E. ULLOM (S)	06-T9-2.6
26	LINDA L. VELAS (S)	06-T9-2.5
27	CAROL L. HOWARD (S)	06-T9-2
28	WINDMILL TRUCKERS CENTER, INC. (S)	06-T9-04
29	KEVIN S. KOSEM & B.A. KOSEM (S)	06-T3-27
30	RUTH R. HALL (S)	06-T3-25
31	ANDREW P. HOGAN (S)	08-VG10-14.
32	WEST VIRGINIA DEPARTMENT OF TRANSPORTATION DIVISION OF HIGHWAYS (S)	NATIONAL ROAL
33	A.R. WALKER & HILDA M. WALKER (S)	08-VG8-05
34	MARY J. ZINK (S)	08-VG10-13
35	ELEANOR L. KNIGHT, LIFE EST. (S)	08-VG8-02
36	NORMA J. ELTRINGHAM & MICHAEL C. ELTRINGHAM (S)	08-VG8-1.1
37	PATTY J. EBBERT (S)	08-VG8-01
38	JAMES E. EBBERT & MARY E. EBBERT (S)	03-L13-18
39	THOMAS E. SEIFERT (S)	03-L13-17.2
40	RICHARD G. DEEVER (S)	03-L13-16

	SWN Production Company, LLC	Production Compar	R <sup>2</sup> A A V + ®
OPERATOR'S WELL #:	CHARLES FRYE OHI 605H		DATE: 03-22-2018  DRAWN BY: N. MANO
DISTRICT: TRIADELPHIA	COUNTY: OHIO	STATE: WV	SCALE: N/A DRAWING NO: WELL LOCATION PLAT 3
	WELL #: DISTRICT: TRIADELPHIA	Production Company, LLC  OPERATOR'S CHARLES FRYE OHI WELL #: 605H  DISTRICT: COUNTY: OHIO	Production Company, LLC   Production Company

JACKSON SURVEYING INC. P.O. Box 1460 677 W. Main St. Clarksburg, WV 26302 304-623-5851

# 09/28/2018

	ADJOINING OWNERS TABLE			ADJOINING OWNERS TABLE	
TRACT	SURFACE OWNER	TAX PARCEL	TRACT	SURFACE OWNER	TAX PARCEL
Α	PHILIP MARQUART & KERSTEN MARQUART	06-T9-20.45	III	HARRY E. HOLMAN & C.L. HOLMAN	06-T3-12
В	JOSHUA R. BOYD & AMY M. BOYD	06-T9-20.39	JJJ	KEITH E. BARON & C.J. BARON	03-L13-15
C	JOSHUA R. BOYD & AMY M. BOYD	06-T9-20.18	KKK	GARY L. DEMERSKI & MARY C. DEMERSKI	03-L13-14
D	JOSHUA R. BOYD & AMY M. BOYD	06-T9-20.22	LLL	JAMES C. KNIGHT & D.L. KNIGHT	03-L13-13
E	BRIAN D. DOLENCE & DONNA J. DOLENCE	06-T9-17.1	MMM	STEVEN P. SHEARER	03-L13-12.2
F	FLOYD L. WENSEL & M. WENSEL	06-T9-17.3	NNN	JOLLY W. WHEELER, SR. &	03-L13-12
G	BRIDGET D. MURRAY & DAVID S. MURRAY	06-T9-17.4		SARAH JANE, LIFE EST. ET AL	
H	JOSHUA R. BOYD & AMY M. BOYD	06-T9-20.52	000	JOLLY W. WHEELER, SR. &	03-L13-11.1
1	WILLIAM C. SCHUETZ & SANDRA SCHUETZ	06-T9-20.6	1000	SARAH JANE, LIFE EST. ET AL	
J	WILLIAM C. SCHUETZ & SANDRA SCHUETZ	06-T9-20.5	PPP	KEITH BARON & CAROLYN BARON	03-L13-11
K	NICOLE SEIFERT	06-T9-20.51	QQQ	KEITH E. BARON & CAROLYN J. BARON	03-L13-11.2
Ĺ	SARAH ANN PORTER	06-T9-20.41	RRR	JAMES E. WHEELER, JR. & B.J. WHEELER	03-L13-10
M	JAMES E. DUNN & DONNA M. DUNN	06-T9-20.15	SSS	JAMES E. WHEELER, JR. & B.J. WHEELER	03-L13-09
N	DAVID A. WILLIAMS & JANIE G. WILLIAMS	06-T9-20.14	TIT	JAMES E. WHEELER, III & CHRISTINE WHEELER	03-L13-08
0	MICHAEL P. ORTH & BRENDA K. CUNNINGHAM	06-T9-20.35	UUU	JAMES E. WHEELER, III & CHRISTINE WHEELER	03-L13-08.1
P	THOMAS E. POSEY & K.A. POSEY	06-T9-20.36	W	RHONDA L. FLANEGIN	03-L13-07
Q	CONSTANCE L. KERCHER	06-T9-20.49	WWW	TYSON L. LOVERIDGE & VANESSA LOVERIDGE	03-L13-06
R	CHRISTOPHER R. DUNN & TANAKA H. DUNN	06-T9-20.46	XXX	BOARD OF COMM. OHIO CO.	03-L13-06.3
S	GEORGE L. DUNN & NANCY M. DUNN	06-T9-20.50	YYY	KIMBERLY STEVENSON, JAMES STEVENSON,	03-L13-06.1
	JAMES L. ABERCROMBIE & DIANA L. ABERCROMBIE	06-T9-20.30	111	BRENDA DELGADO & BRENDA STEVENSON	00 LIO 00.1
T	The state of the s	06-T9-20.29	ZZZ	JAMES ALAN STEVENSON	03-L13-05.4
U	JAMES L. ABERCROMBIE & DIANA L. ABERCROMBIE				03-L13-05.3
٧	ROBERT J. ALOE	06-T9-20.23	AAAA	SANDRA LYNN STEVENSON-MOKROS	03-L13-05.5
W	MICHAEL J. WHEELER	06-T9-20.31	BBBB	KIMBERLY STEVENSON	
X	MICHAEL J. WHEELER	06-T9-20.26	CCCC	ARCH J. DIERINGER, JR.	03-L10-45.1
Y	MICHAEL J. WHEELER	06-T9-20.37	DDDD	C.A. EVANS & R.A. DIERINGER	03-L13-21.1
Z	BRENT A. HILL & PATTY J. HILL	06-T9-20.47	EEEE	ARLEY NEMO	03-L13-20
AA	BRENT A. HILL & PATTY J. HILL	06-T9-20.32		ARLEY NEMO	03-L13-16.1
BB	DONALD W. PEGG & J.L. PEGG	06-T9-20.1	GGGG	RICHARD DEEVER	03-L13-20.1
CC	GARY FLANEGIN	06-T9-20.20	НННН	GREGORY R. GANTZER	03-L13-19
DD	MICHAEL W. NASH & C.J. NASH	06-T9-20.19	1011	ARCH J. DIERINGER, JR.	03-L13-21
EE	LISA A. OLIVER	06-T9-20.21	UUUU	ALVIN YODER	03-L13-21.2
FF	DALLAS PIKE CAMPGROUND, L.L.C.	06-T9-15	KKKK	ALVIN YODER	03-L13-22
GG	FREDERICK H. TUSTIN	06-T9-15.1	LLLL	FRESH AIR FARM, INC.	08-VG8-11
HH	LINDA M. ORR & ROBERT BRADY ORR	06-T9-13.12	MMMM	HORST LOHR	03-L13-17
11	LINDA M. ORR & ROBERT BRADY ORR	06-T9-13.4	NNNN	MARY E. HOLMAN	08-VG8-03
JJ	LINDA M. ORR & ROBERT BRADY ORR	06-T9-13.8	0000	ELEANOR L. KNIGHT, LE	08-VG8-07
KK	LINDA M. ORR & ROBERT BRADY	06-T9-13.11	PPPP	ELEANOR L. KNIGHT, LE	08-VG8-06
LL	ALLEN L. GELLNER & D.M. GELLNER	06-T9-1	QQQQ	DEBORAH LYNN KOSEM	08-VG8-06.1
MM	DEBRA M. GELLNER & A. GELLNER	06-T9-2.1	RRRR	A.R. WALKER & HILDA M. WALKER	08-VG8-08
NN	LINDA L. VELAS	06-T9-2.3	SSSS	KARL L. KOSEM, JR. & D. L. KOSEM	08-VG8-09
00	DEBRA M. GELLNER & ALLEN L. GELLNER	06-T9-2.4	TITT	VILLAGE OF VALLEY GROVE	08-VG8-10
PP	BILLIE JO LONG	06-T9-1.1	UUUU	ROBERT A. BROCK & WILMA E. BROCK	08-VG10-14
QQ	RANDAL ALAN HOWARD	06-T8-16	WW	RICHARD HENRY & REBECCA HENRY	08-T3-26
RR	JOEL GEORGE MCFARLAND, BRIAN N. MILAN &	06-T8-13	wwww	ROBERT A. BROCK & WILMA E. BROCK	08-T3-26.1
IXIX	DON EARL MCFARLAND	00 10 10	XXXX	JAMES K. GIBSON	08-L14-01
cc		06-T8-12	YYYY	G W RENTALS, L.L.C.	06-T9-5.2
SS	JOEL GEORGE MCFARLAND, BRIAN N. MILAN &	00-10-12		BUD & DARL, INC.	06-T9-6.6
-	DON EARL MCFARLAND	DC T7 DD	ZZZZ	JVB RESTAURANT ENTERPRISES, L.L.C.	06-T9-6.5
TT	CLYDE E. MCCORD	06-T3-20	AAAAA	WINDMILL TRUCKERS CENTER, INC.	06-T9-36.7
UU	ROBERT W. MCCORD JR. & DIANNA L. MCCORD	06-T3-21	BBBBB	HUNTER REALTY PARTNERS, L.L.C.	06-T9-7
W	KENNETH J. BERNIER & L.R. BERNIER	06-T3-24	ccccc	A CONTRACTOR OF THE CONTRACTOR	
WW	CLYDE E. MCCORD & D.C. MCCORD	06-T3-21.1	DDDDD	MONICA, L.L.C.	06-T9-22.4
XX	PAUL R. TEMPLIN SR. & CAROL G. TEMPLIN	06-T3-20.1	EEEEE	CHEROKEE TRADING POST, INC.	06-T9-13.1
YY	MELODY GARRISON	06-T3-33	FFFFF	CHEROKEE TRADING POST, INC.	06-T9-17.2
ZZ	PAUL R. TEMPLIN SR. & C.G. TEMPLIN	08-VG10-01		DONALD T. PIKO	06-T9-28.2
AAA	KARL L. KOSEM, SR. & C.J. KOSEM	08-VG10-2.1		C.A. GOUDY & M.P. GOUDY	06-T9-19
BBB	KARL L. KOSEM, SR. & CAROL J. KOSEM	08-VG10-02	11111	DOROTHY M. SAMPSON	06-T9-17.5
CCC	ALBERT J. TRAGER	08-VG10-03	JJJJJ	RACJAC, L.L.C.	06-T9-24
DDD	DALE A. MULLEY	08-VG10-10	KKKKK	ANAND & AMIT, INC.	06-T9-22
EEE	DONNA L. FISCHER	08-VG10-12	LLLLL	AMC, INC.	06-T9-25
FFF	FRANKLIN COSTANZO	08-VG8-04	MMMMM	AMC, INC.	06-T9-22.2
	The state of the s		-	AMC, INC.	06-T9-27
GGG	GERALD T. MOORE & ANNA M. MOORE	06-T3-15.3	NNNNN	AWG, INC.	00 10 21

REVISIONS:	COMPANY:	SWN Production Company, LLC	SV. Production Co	Many Many Many Many Many Many Many Many
	OPERATOR'S WELL #:	CHARLES FRYE O	HI	DATE: 03-22-2018  DRAWN BY: N. MANO
	DISTRICT: TRIADELPHIA	COUNTY: OHIO	STATE: WV	SCALE: N/A DRAWING NO: WELL LOCATION PLAT