

west virginia department of environmental protection

Office of Oil and Gas 601 57th Street, S.E. Charleston, WV 25304 (304) 926-0450 fax: (304) 926-0452

Harold D. Ward, Cabinet Secretary www.dep.wv.gov

Tuesday, June 27, 2023 PERMIT MODIFICATION APPROVAL Horizontal 6A / New Drill

SWN PRODUCTION COMPANY, LLC POST OFFICE BOX 12359

SPRING, TX 773914954

Re: Permit Modification Approval for MELVIN KAHLE OHI 1H

47-069-00346-00-00

Revised leases

SWN PRODUCTION COMPANY, LLC

The Office of Oil and Gas has reviewed the attached permit modification for the above referenced permit. The attached modification has been approved and well work may begin. Please be reminded that the oil and gas inspector is to be notified twenty-four (24) hours before permitted well work is commenced.

If there are any questions, please feel free to contact me at (304) 926-0450.

James A. Martin

Chief

Operator's Well Number: MELVIN KAHLE OHI 1H

Farm Name: MELVIN M KAHLE JR & CAROL M KAHLE

U.S. WELL NUMBER: 47-069-00346-00-00

Horizontal 6A New Drill Date Modification Issued: 6/27/2023

Promoting a healthy environment.

WW-6B (04/15)



4706900346

OPERATOR WELL NO. Melvin Kahle OHI 1H
Well Pad Name: Melvin Kahle OHI

STATE OF WEST VIRGINIA DEPARTMENT OF ENVIRONMENTAL PROTECTION, OFFICE OF OIL AND GAS WELL WORK PERMIT APPLICATION

| 1) Well Operat | tor: SWN Produ | uction Co., LLC | 494512924 | 069-Ohio | 6-Triade | 674-Wheeling |
|------------------------------|--|---|---|---|----------------------------------|--------------------------|
| -) | | | Operator ID | County | District | Quadrangle |
| 2) Operator's \ | Well Number: Me | elvin Kahle OHI | 1H Well Pad | Name: Melvi | n Kahle OF | 11 |
| 3) Farm Name | /Surface Owner: | Melvin M. Kahle Jr. & Card | Public Roa | d Access: Cha | pel Hill Ro | ad |
| 4) Elevation, c | urrent ground: | 1276' E | levation, proposed | post-constructi | on: 1276' | |
| 5) Well Type | (a) Gas X | Oil _ | Unde | erground Storag | ge | |
| | Other | | | | | |
| | (b)If Gas Sha | allow x | Deep | | | |
| | Но | rizontal × | | | | |
| | d: Yes or No Yes | | 10 - 00min 4 | | ra ne | |
| 7) Proposed Target Formation | arget Formation(s n- Marcellus, Up-Dip well | s), Depth(s), Anti- to the North, Target Top | cipated Thickness a TVD- 6275', Target Base TV | nd Expected Pr D- 6336', Anticipated | ressure(s): Thickness- 61', A | ssociated Pressure- 4118 |
| 8) Proposed To | otal Vertical Dept | th: 6320' | | | | |
| 9) Formation a | nt Total Vertical D | Depth: Marcellu | S | | | |
| 10) Proposed | Total Measured D | Depth: 21756' | | | | |
| 11) Proposed I | Horizontal Leg Le | ength: 14592.5 | 9 | | | |
| 12) Approxima | ate Fresh Water S | Strata Depths: | 336' | | | |
| 13) Method to | Determine Fresh | Water Depths: | Salinity Profile, Me | elvin Kahle 8H | Logs API | 47-069-00070 |
| 14) Approxima | ate Saltwater Dep | oths: 750' Salinit | y Profile | | | |
| 15) Approxima | ate Coal Seam De | epths: 597' | | | | |
| 16) Approxim | ate Depth to Poss | sible Void (coal n | nine, karst, other): | Possible Void | 597'. | |
| | osed well location ving or adjacent to | | | No | x | |
| (a) If Yes, pr | ovide Mine Info: | Name: | | | | |
| | | Depth: | | | | |
| | | Seam: | | | | |
| | | Owner: | | | | |
| | 0.00 | | | | | |

Strader Gover 5/26/2023

OPERATOR WELL NO. Melvin Kahle OHI 1H
Well Pad Name: Melvin Kahle OHI

18)

CASING AND TUBING PROGRAM

| ТҮРЕ | Size (in) | New or Used | Grade | Weight per ft. (lb/ft) | FOOTAGE: For Drilling (ft) | INTERVALS: Left in Well (ft) | CEMENT: Fill-up (Cu. Ft.)/CTS |
|--------------|--------------|-------------------|----------|---------------------------|-------------------------------|------------------------------------|--|
| Conductor | 20" | New | J-55 | 94# | 110' | 110' | CTS |
| Fresh Water | 13 3/8" | New | J-55 | 54.4# | 660' | 660' | 686 sx/CTS |
| Coal | See | Surface | Casing | | | | |
| Intermediate | 9 5/8" | New | J-55 | 36# | 2020' | 2020' | 735 sx/CTS |
| Production | 5 1/2" | New | P-110 HP | 20# | 21756' | 21756' | leed 41/9ps/Fatt 1960es/ 100* traide 3ates |
| Tubing | | | | | | | |
| Liners | | | | | | | |

| TYPE | Size (in) | Wellbore Diameter (in) | Wall Thickness (in) | Burst Pressure (psi) | Anticipated Max. Internal Pressure (psi) | Cement Type | Cement <u>Yield</u> (cu. ft./k) |
|--------------|-----------|---------------------------|---------------------------|-------------------------|--|----------------|---------------------------------------|
| Conductor | 20" | 30" | 0.25 | 2120 | 81 | Class A | 1.20/30% Excess |
| Fresh Water | 13 3/8" | 17.5" | 0.380 | 2730 | 633 | Class A | 1.20/30% Excess |
| Coal | See | Surface | Casing | | | | |
| Intermediate | 9 5/8" | 12 1/4" | 0.395 | 3950 | 1768 | Class A | 1.19/40% Excess |
| Production | 5 1/2" | 8 3/4"-8 1/2" | 0.361 | 14360 | 10500 | Class A | 1.19/5% Excess |
| Tubing | | | | | | | |
| Liners | | | | | | | |

PACKERS

| Kind: | | |
|-------------|--|------|
| Sizes: | | |
| Depths Set: | | |

Strador Gower 5/26/2023

OPERATOR WELL NO. Melvin Kahle OHI 1H
Well Pad Name: Melvin Kahle OHI

19) Describe proposed well work, including the drilling and plugging back of any pilot hole:

Drill and stimulate any potential zones between and including the Benson to Marcellus. **If we should encounter a void place basket above and below void area- balance cement to bottom of void and grout from basket to surface or run external casing packer/cementing stage tool above void interval and perform 2 stage cementing operation dependent upon depth of void. Run casing not less than 20' below void nor more than 75' below void. (*If freshwater is encountered deeper than anticipated it must be protected, set casing 50' below and cts.)

20) Describe fracturing/stimulating methods in detail, including anticipated max pressure and max rate:

Well will be perforated within the target formation and stimulated with a slurry of water, sand, and chemical additives at a high rate. This will be performed in stages with the plug and perf method along the wellbore until the entire lateral has been stimulated within the target formation. All stage plugs are then drilled out and the well is flowed back to surface. In some instances, additional toe prep may be performed by pumping additional water in the toe of the well prior to perforating and pumping Stage 1 to ensure that the toe guns/toe sleeves are fully open prior to pumping stage 1. The well is produced through surface facilities consisting of high pressure production unites, horizontal separation units, water and oil storage tanks. Max press and anticipated max rate- 12,500 psi @ 100 barrels a minute.

- 21) Total Area to be disturbed, including roads, stockpile area, pits, etc., (acres): 8.14
- 22) Area to be disturbed for well pad only, less access road (acres): 7.17
- 23) Describe centralizer placement for each casing string:

All casing strings will be ran with a centralizer at a minimum of 1 per every 3 joints of casing.

24) Describe all cement additives associated with each cement type:

See Attachment ***

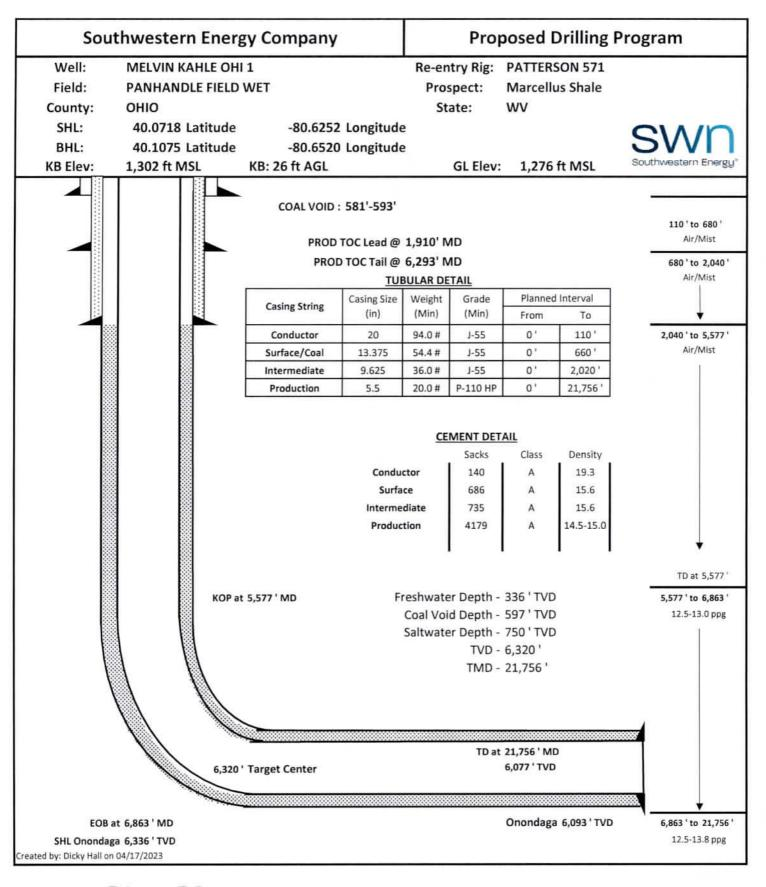
25) Proposed borehole conditioning procedures:

All boreholes will be conditioned with circulation and rotation for a minimum of one bottoms up and continuing until operator is satisfied with borehole conditions.

*Note: Attach additional sheets as needed.

Strader Gower 5/26/2023

Page 3 of 3 06/30/2023



Strader Gover 5/26/2023



4706900346

1300 Fort Pierpont Dr. Ste 201 Morgantown, WV 26508 Tel: 304 884 1610 Fax: 304 471 2497 www.swn.com

April 18, 2023

Mr. Charles Brewer Office of Oil & Gas 601 57th Street Charleston, WV 25304

RE: Proposed New Well: Melvin Kahle OHI 1H

Dear Mr. Brewer

SWN has reviewed the area of the above mentioned well and discovered no shallow wells within 500° of the lateral. This well is situated on the Kahle's property, in Triadelphia District, Ohio County, West Virginia.

If you have any questions or desire additional information, please me at 304-884-1613.

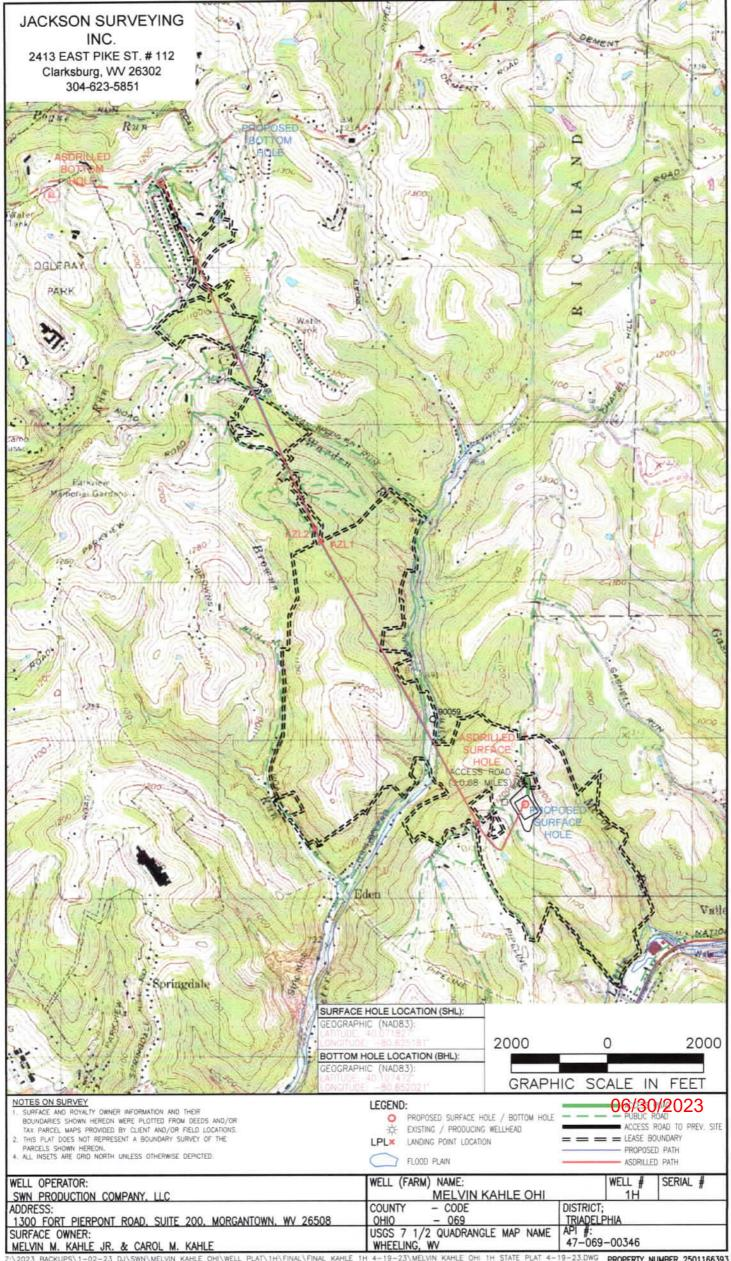
Thank you.

Sincerely,

Dimany honey

Brittany Woody Senior Regulatory Analyst Southwestern Energy Production Company, LLC





JACKSON SURVEYING INC.

2413 EAST PIKE ST. # 112 Clarksburg, WV 26302 304-623-5851



SURFACE HOLE LOCATION (SHL):

LANDING POINT LOCATION (LPL)

AZIMUTH POINT LOCATION-1 (AZL1):

AZIMUTH POINT LOCATION-2 (AZL2):

BOTTOM HOLE LOCATION (BHL) (NAD83, ZONE 17, METERS) THING: 4,439,742,300 Latitude: 40'07'30" |-BOTTOM HOLE 7,557

SURFACE HOLE LOCATION (SHL)

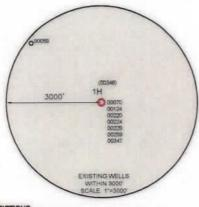
BOTTOM HOLE LOCATION (BHL)



| LINE | BEARING | DISTANCE | DESCRIPTION | MONUMENT |
|------|---------------|----------|-----------------|------------------|
| LT | N 84"18"06" W | 432.17 | SHL TO LANDMARK | FD. T POST |
| 12 | N 09'51'52" W | 424.54 | SHL TO LANDMARK | FD. 1" IRON PIPE |

| LINE | BEARING | DISTANCE | CURVE LENGTH | DESCRIPTION |
|------|---------------|----------|--------------|--------------|
| L3 | S 68'53'29" W | 1,070.88 | 1,840.33 | SHL TO LP |
| L4 | N 27'28'47" W | 283.83 | 283.91 | AZL1 TO AZL2 |

24" BLAC WALNUT



RESTRICTIONS
OCCUPIED DWELLINGS > 2500 SQ FT WITHIN 625 FEET OF

NO OCCUPIED DWELLINGS > 2500 SQ FT. WITHIN 625 FEET OF CENTER OF PAD.

NO AGRICULTURE BUILDINGS > 2500 SD FT. WITHIN 625 FEET OF CENTER OF PAD.

WATER WELLS OR DEVELOPED SPRINGS ARE WITHIN 250 FEET OF PROPOSED WELL.

PERENNIAL STREAMS, LAKES, PONDS, OR RESERVOIRS WITHIN 100 FEET OF THE LIMITS OF DISTURBANCE.

NO NATURALLY PRODUCING TROUT STREAM WITHIN 300 FEET OF LIMITS OF DISTURBANCE WATER SUPPLY WITHIN 1000 FEET OF WELL PAD, LIMITS OF DISTURBANCE, E & S CONTROLS OR PUBLIC WATER SUPPLY WITHIN 1000 FEET OF WELL PAD, LIMITS OF DISTURBANCE, E & S CONTROLS OR PUBLIC WATER SUPPLY.

IOUND IN.

CON SURVEY

ACE AND ROYALTY OWNER INFORMATION AND THEIR

NOARIES SHOWN HEREON WERE PLOTTED FROM DEEDS AND/OR

PARCEL MAPS PROVIDED BY CLIENT AND/OR FIELD LOCATIONS.

PLAT DOES NOT REPRESENT A BOUNDARY SURVEY OF THE


CELS SHOWN HEREON.

INSETS ARE GRID NORTH UNLESS OTHERWISE DEPICTED.

THE UNDERSIGNED, HEREBY CERTIFY THAT THIS

SEST OF MY KNOWLEDGE AND BELIEF A

OF EMPRONMENTAL F



2000 2000 0 GRAPHIC SCALE IN FEET

COMPANY SWN

Production Company, LLC Production Company™



(+) DENOTES LOCATION OF WELL ON MINIMUM UNITED STATES TOPOGRAPHIC MAPS

OIL & GAS ROYALTY OWNER: MELVIN M. KAHLE JR. & CAROL M. KAHLE

David I Jacks

OFFICE OF OIL & GAS 601 57TH STREET CHARLESTON, WV 25034 DEGREE OF ACCURACY:

PROVEN SURVEY
SOURCE OF GRADE GPS
ELEVATION: (NAVD 88, US FT)

OPERATOR'S WELL #:

MELVIN KAHLE OHI 1H

PRODUCTION X DEEP API WELL #:

47 069 COUNTY STATE

00346 PERMIT

WASTE DISPOSAL WELL TYPE: OIL WATERSHED: MCCOY RUN OF LITTLE WHEELING CREEK OF WHEELING CREEK (HUC-10) DISTRICT: TRIADELPHIA

DRILL DEEPER

LIQUID INJECTION ELEVATION:

STORAGE 1,276.2

SHALLOW X

6,385

BOTTOM HOLE

80.37'30"

COUNTY: OHIO SURFACE OWNER: MELVIN M. KAHLE JR. & CAROL M. KAHLE

QUADRANGLE: WHEELING, WV ACREAGE: ±84.99 ACREAGE: ±84.99

FRACTURE OR STIMULATE PLUG OFF OLD FORMATION PERFORATE NEW FORMATION

PLUG & ABANDON

REDRILL CLEAN OUT & REPLUG

OTHER CHANGE X (SPECIFY) ASDRILLED

DESIGNATED AGENT: BRITTANY WOODY

TARGET FORMATION: MARCELLUS

ESTIMATED DEPTH: 06/301/2023 TMD

WELL OPERATOR: SWN PRODUCTION COMPANY, LLC ADDRESS: 1300 FORT PIERPONT ROAD, SUITE 200

CITY: MORGANTOWN STATE: WV ZIP CODE:

26508 SURVEYED BOUNDARY

DRILLING UNIT

CITY: MORGANTOWN REVISIONS:

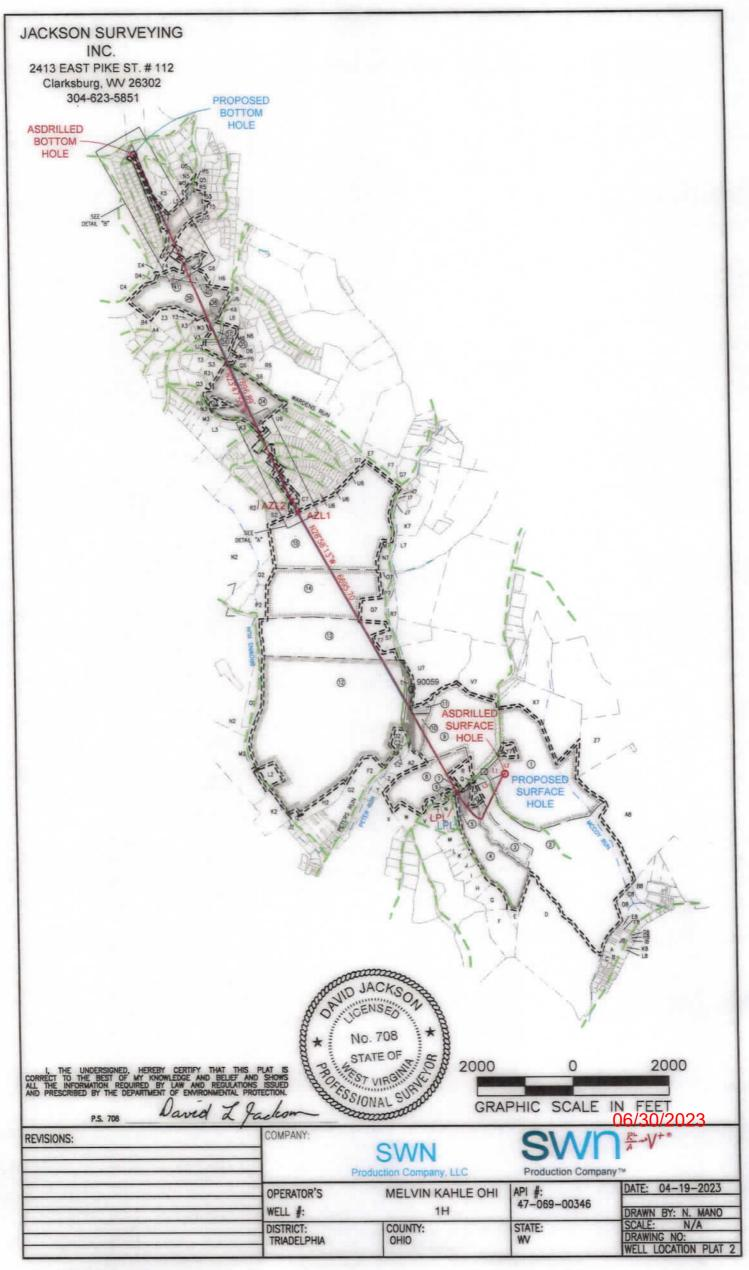
ADDRESS: 1300 FORT PIERPONT ROAD, SUITE 200 STATE: WV

DATE: 04-19-2023

LEGEND:

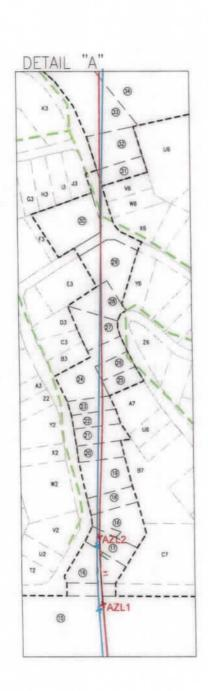
PROPOSED SURFACE HOLE / BOTT PROPOSED SURFACE HOLE / BOTTOM HOLE

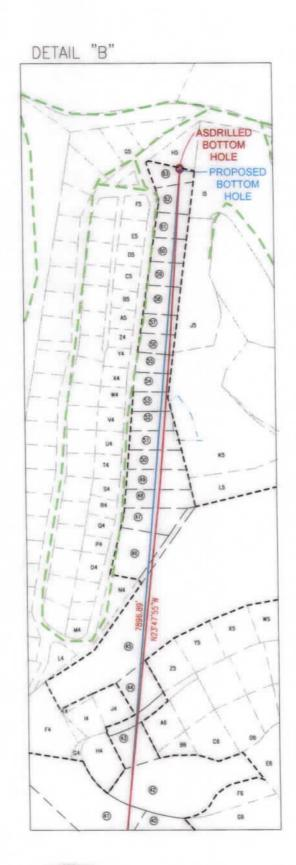
LANDING POINT LOCATION EXISTING WATER WELL EXISTING SPRING = = = LEASE BOUNDARY - ASDRILLED PATH AZLX AZIMUTH POINT LOCATION DRAWING NO: WELL LOCATION PLAT



JACKSON SURVEYING INC. 2413 EAST PIKE ST. # 112

Clarksburg, WV 26302 304-623-5851





David I Ja cko

NO. 708

* NO. 708

* STATE OF STONAL SURGON

COMPANY REVISIONS: SWN Production Company, LLC Production Company DATE: 04-19-2023 MELVIN KAHLE OHI OPERATOR'S 47-069-00346 DRAWN BY: N. MANO SCALE: N/A DRAWING NO: WELL LOCATION PLAT 3 WELL #: STATE: DISTRICT: TRIADELPHIA COUNTY: OHIO

06/30/2023

JACKSON SURVEYING

INC. 2413 EAST PIKE ST. # 112 Clarksburg, WV 26302 304-623-5851

| | WELL BORE TRACTS | |
|-------|--|--|
| RACT | SURFACE OWNER (S) / ROYALTY OWNER (R) | TAX PARCEL |
| 1 | KAHLE MELVIN W JR & CAROL M (5) | 6-17-170 |
| TRACT | SURFACE OWNER (S) | TAXPARCEL |
| 2 | DICKEY THOMAS O III ET AL (S) | 6-T7-171 |
| 3 | DAVIS CONNIE (S) | 6-T7-172.16 |
| 4 | PAXTON DAVID M & CLAIRE (5) | 6-T7-172.19 |
| 5 | MILLER THOMAS & CATHY (5) | 6-17-172.17 |
| 6 | WYCHERLEY TAMMY & JOSEPH E SR (5) | 617-161 |
| 7 | BAKER JOHN & TERRIE (S) | 6-77-170.1 |
| 8 | POLUS JODY & ALEXANDRIA (S) | 6-T7-158 |
| 9 | KAHLE MELVIN W JR (S) | 6-T2-30 |
| 10 | LAUDERMILT MARY A & GE (S) | 6-T2-26 |
| 11 | LAUDERMILT GARY E & M A (S) | 6-T2-26.1 |
| 12 | DICKERSON CYNTHIA ANN ET AL(S) | 6-T2-22 |
| 13 | HATCHER EDWARD A (S) | 6-T2-21 |
| 14 | HATCHER EDWARD A SR (S) | 6-T2-21.4 |
| 15 | HALL EULA BERNICE (S) | 4-R18-3 |
| 16 | NIZAMI SALEEM AHMAD & NIZAMI DENITRA DAWN (S) | 4-R17H-18 |
| 17 | NIZAMI SALEEM AHMAD & NIZAMI DENITRA DAWN (S) | 4-R17H-19 |
| 18 | NIZAMI SALEEM AHMAD & NIZAMI DENITRA DAWN (5) | 4-R17H-17 |
| 19 | RILEY CHRISTOPHER P (5) | 4-R17D-49 |
| 20 | NIZAMI SALEEM & DENITRA (S) | 4-8170-50 |
| 21 | NIZAMI SALEEM & DENITRA (S) | 4-R17D-51 |
| 22 | CUMMINS ALVIN B & S G (5) | 4-R17D-52 |
| 23 | BROZOVICH GEORGE J & VICTORIA L (S) | 4-R17D-53 |
| 24 | BROZOVICH GEORGE J & VICTORIA L (5) | 4-R17D-54 |
| 25 | WEST THOMAS P (S) | 4-R17D-179 |
| 26 | BROZOVICH GEORGE J & VICTORIA L (S) | 4-R17D-178 |
| 27 | BISHOP JOSEPH E JR (5) | 4-R17D-176 |
| 28 | WOOD KAREN (S) | 4-R17D-175 |
| 29 | BAUKNECHT JON R & DONNA M (S) | 4-R17D-64 |
| 30 | YANTZ DAVID R & ELAINE M (5) | 4-R17D-15 |
| | BARRICK LARRY G & JUDITH R (5) | 4-R17D-102 |
| 31 | BARRICK LARRY G & JUDITH R (5) | 4-R17D-104 |
| 33 | WILMOTH WILLIAM D & REBECCA W (S) | 4-R17-60 |
| 34 | KRAMER JOHN N (S) | 4-R14-82 |
| 35 | BUCON CHRISTOPHER J & SAMANTHA L (S) | 4-R14-83.3 |
| 5000 | The second of th | 4-R14-83 |
| 36 | GESSLER TIMOTHY J & SHANNON L (S) | |
| 37 | MASON TRACEY L (S) | 4-R14-83.1 |
| 38 | DUPLAGA MICHAEL III & ALYSSA (5) | 4-R14-49 |
| 39 | WHEELING PARK COMMISSION (5) | 10-W17D-7 |
| 40 | HIGH PHILIP D (S) | 4-R14-46.9 |
| 41 | FITZSIMMONS CLAYTON J (5) | 4-R14-46.1 |
| 42 | WHEELER BROTHERS TRUST (S) | 4-R14-46.1 |
| 43 | PAULL LEE C IV (S) | 4-R14L-11 |
| 44 | SANTINI FEDERICO & ELENA DANGELO (S) | 4-R14L-5 |
| 45 | NANNERS STEPHANIE P (S) | 4-R14-46.5 |
| 46 | WHEELER CHARLES FRANKLIN WHEELER CORRINE N (5) | 10-W14D-5 |
| 47 | WHEELER FRANK W & L TRUSTEES (5) | 10-W14D-6 |
| 48 | CARROLL CAROLA (S) | 10-W14D-6 |
| 49 | FELICI ALFRED & M.F.(S) | 10-W14D-6 |
| 50 | KOTA GARY W & DEBRA A (S) | 10-W14D-6 |
| 51 | BOORD KIMBER LEIGH (5) | 10-W14D-6 |
| 52 | GRANATA LEANNA M (5) | 10-W14D-6 |
| 53 | SMITH NANCY LEE- TOD (S) | 10-W14D- |
| 54 | POLING FRED J & N I (S) | 10-W14D-6 |
| 55 | PELUCHETTE CHRIS P & CAROLL (5) | 10-W14D- |
| 56 | VRANA TYLER M (S) | 10-W14D- |
| 57 | MOZNEY JACOB J & SUSANNE L (5) | 10-W14D- |
| 58 | BERRY PHILIP W & MARY L (5) | 10-W14D- |
| 59 | ARENSBERG CRAIG SCOTT II & KIMBERLY LYNN ARENSBERG (S) | 10-W14D- |
| 60 | ULRICH WILLIAM B.& HENRIANNA LEE JOYNER-ULRICH (5) | 10-W14D- |
| 61 | RIGGS JAMES E & V D (5) | 10-W14D- |
| 62 | PARKER MARSHA & GWEN KELLY (S) | 10-W14D- |
| | and the second s | The same of the sa |

| | ADJOINING OWNERS TABLE | |
|----------|---|---------------------------|
| RACT | SURFACE OWNER | TAX PARCEL |
| A | KOSEM KEVIN S KOSEM BRENDA A | 7-TW7-11 |
| В | KOSEM KEVIN S KOSEM BRENDA A | 7-TW8-1 |
| C | K & B RENTALS LLC | 7-TW8-2.1 |
| D | MCKEE FAMILY IRREVOCABLE TRUST | 7-17-174 |
| E | BARTLETT RANDALL E | 7-17-172.15 |
| F. | BARTLETT RANDALL E & D M | 6-17-172.4 |
| G | KOPYAR JERRY L AND CYNTHIA L | 6-17-172,6 |
| H | DICKEY DAVID A GRAYNOVSKY MARGARET | 6-17-172.3 |
| 1 | BENNETT WILLIAM R & TERRY L | 6-17-172.11 |
| 1 | FURBEE DAVID L & MARY LOU | 6-T7-172.5 6-T7-172.20 |
| K | STRAUB WILLIAM F & NINA J | 6-17-172.7 |
| L | TOMINACK THOMAS SCOTT TOMINACK THOMAS S & M D | 6-17-172.8 |
| M | KNOX MARK A & ALAIRE S | 6-17-172.10 |
| N | SELAK ROBERT T & TAMMY L | 6-17-172.18 |
| P | SELAK ROBERT T & TAMMY L | 6-17-172.13 |
| Q | BUTLER RICHARD R & K J | 6-T7-160.1 |
| R | BUTLER KAREN J | 6-17-160 |
| - | WYCHERLEY TAMMY & JOSEPH E SR | 6-T7-161.1 |
| T | HELMS AMY J & HUBBARD ROBERTS | 6-T7-172.9 |
| U | MCCONNELL SAMANTHA A & DAVID | 6-77-162 |
| V | ANDERSON CLIFFORD R ET AL | 6-17-172 |
| w | HEARN LYLE & KIMBERLIE | 6-17-173 |
| X | LUCKY FARMS LLC | 6-17-163 |
| Y | LAUDERMILT MARY ANN & GARY E SR | 6-T7-142 |
| Z | DANEHART ARTHUR W & P R(LIFE) ENGLAND CYNTHIA A ET AL | 6-17-141 |
| A2 | CROFT REVOCABLE TRUST | 6-T7-139 |
| 82 | JONES LAMBERT | 6-T2-24.1 |
| C2 | CROFT SAMUEL E & ROSE M TRUST CROFT SAMUEL E & ROSE M; TEES | 6-T2-24 |
| 02 | CROFT SAMUEL & ROSE | 6-T2-24.2 |
| E2 | JONES LAMBERT T II | 6-17-138 |
| F2 | SAPORITO MICHAELA & RAE L | 6-T7-136 |
| G2 | FIGARETTI ANTHONY FRANK | 6-T7-137 |
| H2 | FIGARETTI ANTHONY FRANK | 6-T7-180 |
| 12 | WALLACE R W JR & SHOCKEY DAVID G | 6-T7-134 |
| 12 | BAUER HOLLY K & PAUL M | 6-17-112.1 |
| K2 | FRITTER RALPH LEE II FRITTER MELISSA EDITH | 6-17-111 |
| 12 | ORUM M D 6/9 INT, W B ORUM 1/9 K D ORUM 1/9 & J E ORUM 1/9 | 6-T7-135.1 |
| M2 | ORUM WILLIAM A & CYNTHIA | 6-T7-178 |
| N2 | MINCH TIMMY B & AMY L | 6-T2-18 |
| 02 | ORUM WILLIAM A & CYNTHIA E | 6-T2-19.1 |
| P2 | WOJCHOWSKI MORGAN A | 6-12-20 |
| Q2 | POCKL RONALD J | 6-T2-20.1 |
| R2 | VEMURI HOME & GARDEN LLC | 4-R17H-1 |
| S2 | FLUHARTY DAVID L | 4-R17H-8 |
| T2 | JACK PHYLLIS ANN & REUTHER JACQUELINE ANN | 4-R17H-10 |
| U2 | VOSSEN BRIAN & TAMBRIA | 4-R17H-11 |
| V2 | VOSSEN BRIAN & TAMBRIA | 4-R17H-13 |
| W2 | JASKO GERALD & CARLS | 4-R17H-16 |
| X2 | PROTIVA DAVID D & HOLLY A | 4-R17D-38 |
| Y2 | PROTIVA DAVID D & HOLLY A | 4-R17D-40 |
| 22 | WEATHERSON PENNY | 4-R17D-41 |
| A3 | WEATHERSON PENNY | 4-R17D-42 |
| 83 | BAUKNECHT JON R & DONNA M | 4-R17D-56 |
| C3 | BAUKNECHT JON & DONNA MARIE | 4-R17D-57 |
| D3 | LECUYER JOHN & JAN CAREN | 4-R17D-59. |
| E3 | ZUK GREGORY A & JENNIFER R | 4-R17D-62 |
| F3 | KNIERIM PHILIP G & SANDRA S | 4-R17D-15. |
| G3 | MANSUETTO MATTHEW J & MELISSA A | 4-R17D-11 |
| H3 | MANSUETTO MATTHEW J & MEUSSA A | 4-R17D-12 |
| 13 | MANSUETTO MATTHEW J & MEUSSA A | 4-R17D-13 |
| 13 | MANSUETTO MATTHEW 18 MEUSSA A | 4-R17D-14 |
| K3 | NUTTING G OGDEN TRUST | 4-R17-60.2 |
| 1.3 | NUTTING G OGDEN TRUST | _ |
| M3 | GRINDLEY JOHN K & UNDA H | 4-R17-32 4-R17-31 |
| | | B-R17-31 |
| N3 O3 | GRINDLEY JOHN K & LINDA M KRAMER JOHN N | 4-R17-60.3 |

| | | | | 06/30/2023 |
|------------|--------------------------|-----------------------------|------------------------|---|
| REVISIONS: | COMPANY: | SWN Production Company, LLC | SWI Production Company | RA-WY+* |
| | OPERATOR'S WELL #: | MELVIN KAHLE OHI 1H | API # 47-069-00346 | DATE: 04-19-2023 DRAWN BY: N. MANO |
| | DISTRICT: TRIADELPHIA | COUNTY: OHIO | STATE: WV | SCALE: N/A DRAWING NO: WELL LOCATION PLAT |

JACKSON SURVEYING INC.

2413 EAST PIKE ST. # 112 Clarksburg, WV 26302 304-623-5851

| 10.00 | ADJOINING OWNERS TABLE | TAY DADO |
|----------|---|--------------------------|
| ACT | SURFACE OWNER | A.P.M. 92.6 |
| 23 | CUFFARO PETER L | 4-R14-82.6 4-R14-82.8 |
| R3 | MENDENHALL THOMAS T & CHERYL B MENDENHALL T T & C B | 4-R14-82.5 |
| T3 | ROCKEY BRIAN R & JULIANNE | 4-R14-82.4 |
| J3 | GASTON FRANCES K | 4-814-74 |
| V3 | BRADAC CHARLES JJR | 4-814-47 |
| N3 | STRAUSS CARTER W & B S | 4-R14-48 |
| X3 | RANDOLPH LOUIS R & CANDICE A | 4-R14-48.1 |
| Y3 | RANDOLPH LOUIS R & CANDICE A | 10-W17D-9. |
| Z3 | HITCHMAN ROBERT R & STEPHANIE Z | 10-W17D-9 |
| A4 | WARD MARY LOUISE (LE) BOARD SUSAN WARD | 4-R14-60 |
| B4 | LAPP SAMUEL J II & HEATHER A | 4-R14-S0.1 |
| C4 | CITY OF WHEELING | 4-R14-15 |
| D4 | MCBANE DANIEL J & CLARE | 10-W17D-6 |
| E4 | MILLER DAVID W & JUNKERSFELD P | 10-W17D-5 |
| F4 | WAYT MICHAEL T & HEATHER OSHEA | 4-R14L-17 |
| G4 | WAYT MICHAELT & OSHEA H | 4-R14L-18 |
| H4 | PAULLLEE CIV | 4-R14-45.17 |
| 14 | WAYT MICHAEL T & HEATHER A | 4-R14L-16.1 |
| 34 | BURKLAND C DAVIS & LESLIE | 4-R14L-06 |
| K4 | WAYT MICHAELT & HEATHER A | 4-R14L-16.3 |
| L4 | GRIFFITH MATTHEW B | 10-W17D-1 |
| M4 | JACOVETTY GERALD & LAURA - TOD | 10-W14D-5 |
| N4 | CAMPBELL RICHARD W & MARY J | 10-W14D-59 |
| 04 | EDDY MEREDITH D | 10-W14D-5 |
| P4 | PAYNE JAMES & EFATHALIA | 10-W14D-5 |
| Q4 | GHEEN ORVILLE TRUST; SCOTT M GHEEN SUCCESSOR TRSTEE | 10-W14D-5 |
| R4 | SCHERICH RAY M | 10-W14D-5 |
| 54 | CALDABAUGH KENNETH E | 10-W14D-5 |
| T4 | BLAND JACQUEJO | 10-W14D-5 |
| U4 | ANTLAKE JOHN M | 10-W14D-4 |
| V4 | KUNTZ TERRANCE L & M S | 10-W14D-4 |
| W4 | TYRNA PAUL L & RHONDA J | 10-W14D-4 |
| X4 | MARINACCI MICHELLEL | 10-W14D-4 |
| YA | MCKEE JAMES F & L L | 10-W14D-4 |
| Z4 | GONGOLA LAWRENCE K & LINDA | 10-W14D-4 |
| A5 | MORGAN JOSEPH STAFFILENO BRITTANY N | 10-W14D-4 |
| B5 | ODEA LAUREN MARCELLA | 10-W14D-4 |
| C5 | DERROW CHRISTOPHER D | 10-W14D-4 |
| D5 | ULLERY ERIC V & RENEE | 10-W14D-4 |
| E5 | MONDERINE JAMES JR & MARY ANN | 10-W14D- |
| F5 | | 10-W12D- |
| G5 H5 | RANSOM CHARLES M & CRYSTAL G KASSERMAN-MARSHALL SARAH L & DANIEL H | 10-W12D- |
| IS IS | RECCHIO RONALD & AMANDA | 4-R14G-15. |
| 15 | THORN SUSAN CAROL | 4-R14G-1 |
| K5 | TURAK, CHRISTOPHER M & SHAWN R | 4-R14G-1 |
| 15 | NANNERS KENNETH C & STEPHANIE P | 4-R14G-15 |
| M5 | KRALL MARGARET A | 4-R14G-15 |
| N5 | KRALL MARGARET A | 4-R14G-15 |
| 05 | LEEWOOD FARMS ASSOCIATION INC | 4-R14G-17 |
| P5 | LEEWOOD FARMS ASSOCIATION INC | 4-R14G-1 |
| Q5 | GRUBLER BERNARD J | 4-R14-46 |
| R5 | NANNERS KENNETH C & S P | 4-R14-46. |
| 55 | MORANDO TYLERT & CAYLA S | 4-R14H-2 |
| T5 | NANNERS KENNETH C & S P | 4-R14-46 |
| U5 | ALEXANDER SPIRO G & CARLA | 4-R14H-1 |
| V5 | MCDERMOTT R GREGORY & L D | 4-R14M-1 |
| W5 | HERNDON RICHARD G JR HERNDON PAMELA B | 4-R14L- |
| X5 | KLUGDAVID R & P B | 4-R14L- |
| Y5 | PIZARRO CESAR D & E C | 4-R14L- |
| 25 | REED DAVID F & C M | 4-R14L- |
| A6 | BOWMAN PATTIJ | 4-R14L-1 |
| 86 | BOWMAN PATTI J | 4-R14L-1 |
| C6 | MCDONALD KATHIEJ & JOHN T JR | 4-R14L-1 |
| D6 | PELUCHETTE M DAVID & ELAINE | 4-R14L-1 |
| E6 | COYNE KEVIN P | 4-R14-46 |
| F6 | TAYLOR CHRISTOPHER T & BRITTANY N TAYLOR | 4-R14-46. |
| G6 | TAYLOR CHRISTOPHER T & BRITTANY N TAYLOR | 4-R14-46. |
| | TIU CHRISTOPHER & DANA K | 4-R14-46. |

| | ADJOINING OWNERS TABLE | and the last |
|------|--|--------------|
| EACT | SURFACE OWNER | TAX PARCEL |
| 16 | JAMISON LINDA G KOLAS | 4-R14M-3.1 |
| 16 | FULTON JOAN E | 4-R14M-35 |
| K6 | SHEETS DON E | 4-R14R-1.1 |
| L6 | BRINSKY JAMES S & MARY T | 4-R14R-1.3 |
| M6 | BUCON JAMES P & LISA M | 4-R14-83.2 |
| N6 | PATRICK PATRICIA & STEPHEN | 4-R14-85.1 |
| 06 | SCHENERLEIN SCOTT M | 4-R14-85.3 |
| P6 | MARSHALL JENIFER ELAINE | 4-R14-84.1 |
| Q6 | JONES LAMBERT T & E L | 4-R14-84 |
| R6 | OBRIEN SEAN P | 4-R14-85 |
| S6 | JONES LAMBERT T II & MARIAN D | 4-R14-85.2 |
| T6 | MCCARDLE DOUGLAS | 4-R17D-128 |
| U6 | HUMWAY ROSE | 4-R17D-81 |
| V6 | BARRICK LARRY G & JUDITH | 4-R17D-101 |
| W6 | ALBERT ELIVRA | 4-R17D-100 |
| X6 | ALBERT ELVIRA | 4-R17D-99 |
| Y6 | BARRY NANCY | 4-R17D-66 |
| 76 | CAMPBELL THOMAS W & R E | 4-R17D-174 |
| A7 | NIZAMI SALEEM AHMAD & DENITRA DAWN NIZAMI | 4-R17D-180 |
| B7 | NIZAMI SALEEM AHMAD & DENITRA DAWN NIZAMI | 4-R17D-184 |
| C7 | NIZAMI SALEEM & DENITRA | 4-R17H-21.1 |
| - | ROBINSON RICHARD J | 4-R18A-2 |
| D7 | HOPKINS CLARENCE E III | 4-R18-4.2 |
| E7 | | 4-R18-21.4 |
| F7 | CRONIN AMY PERKO CRONIN CHEYENNE WILLIAM | 4-R18-21 |
| G7 | LAFOLLETT MARY BETH LAFOLLET CHRISTOPHER NEAL | |
| H7 | JOSHUA D MILLER | 4-R18-21.1 |
| 17 | JOSHUA D.MILLER | 4-R18-21.5 |
| 17 | HOFFMAN FAMILY IRREVOCABLE TRUST | 4-R18-21.2 |
| K7 | HOFFMAN FAMILY IRREVOCALBE TRUST | 4-R18-27.1 |
| 1.7 | HOFFMAN ROBERT LEE IR & BIERKORETTE BERNADINE | 4-R18-27 |
| M7 | HESS KEITH R & CAROLYN S | 4-R18-2.1 |
| N7 | JOHNSON HARRY E-TOD | 4-R18-2 |
| 07 | HATCHER HOWARD WJR & LJ | 6-T2-21.6 |
| P7 | COVEY ON RISE, LLC | 6-T2-21.5 |
| Q7 | DAILER JAMES M & MARILYN D | 6-T2-21.7 |
| R7 | NEUMAN MICHAEL C & COCHRAN SARAH | 6-T2-21.1 |
| 57 | BARON JAMES C & CAROLYN J | 6-T2-21.2 |
| T7 | BARON JAMES C & CAROLYN J | 6-T2-21.3 |
| U7 | NEUMAN MICHAEL C & COCHRAN SARAH | 6-T2-25 |
| V7 | WALTER DONALD & DIANA | 6-T2-29 |
| W7 | YAHN KEYSTONE TRUST | 6-T2-29.1 |
| X7 | KAHLE MELVIN W JR | 6-T2-36 |
| Y7 | KAHLE MELVIN WJR & C M | 6-17-170.2 |
| Z7 | OCH CHARLES R III & MELISSA R C/O OCH MELISSA RENEE | 6-T8-1 |
| A8 | MARSHALL GARY E & D A | 6-T8-2.1 |
| 88 | RIGGS FRANCIS A & DAISY M ESTS | 6-T8E-3 |
| C8 | MINNOTTE HOLDINGS II LLC | 7-TW7-1.1 |
| D8 | MINNOTTE HOLDINGS II LLC | 7-TW7-2 |
| E8 | NAGLE FAMILY IRREVOCABLY TRUST C/O WESBANCO TRUST SERVICES | 7-TW7-3 |
| F8 | OHIO COUNTY PUBLIC SERV DIST | 7-TW7-4 |
| G8 | OHIO COUNTY PUBLIC SERV DIST | 7-TW7-5 |
| HB | OHIO COUNTY PUBLIC SERV DIST | 7-TW7-6 |
| 18 | COOK DENNIS LSR | 7-TW7-7 |
| 18 | KOSEMKEVINS & BRENDA A | 7-TW7-8 |
| K8 | LAUFFER JEAN C LE & GUTMAN CL LAUFFER ME; HESS MA | 7-TW7-9 |
| 1440 | KOSEM KEVIN S & BRENDA A | 7-TW7-10 |

| REVISIONS: | COMPANY: | SWN Production Company, LLC | SWID F-V+° | | |
|------------|--------------------------|--------------------------------|-----------------------|---|--|
| | OPERATOR'S WELL #: | MELVIN KAHLE OHI 1H | API # 47-069-00346 | DATE: 04-19-2023 DRAWN BY: N. MANO | |
| | DISTRICT: TRIADELPHIA | COUNTY: OHIO | STATE: WV | SCALE: N/A DRAWING NO: WELL LOCATION PLAT 5 | |

WW-6A1 (5/13) Operator's Well No. MELVIN KAHLE OHI 1H

INFORMATION SUPPLIED UNDER WEST VIRGINIA CODE Chapter 22, Article 6A, Section 5(a)(5) IN LIEU OF FILING LEASE(S) AND OTHER CONTINUING CONTRACT(S)

Under the oath required to make the verification on page 1 of this Notice and Application, I depose and say that I am the person who signed the Notice and Application for the Applicant, and that—

- (1) the tract of land is the same tract described in this Application, partly or wholly depicted in the accompanying plat, and described in the Construction and Reclamation Plan;
- (2) the parties and recordation data (if recorded) for lease(s) or other continuing contract(s) by which the Applicant claims the right to extract, produce or market the oil or gas are as follows:

| Lease Name or | | | | |
|---------------|-----------------------|---------------------------------------|---------|-----------|
| Number | Grantor, Lessor, etc. | Grantee, Lessee, etc. | Royalty | Book/Page |
| | | · · · · · · · · · · · · · · · · · · · | | |

See Exhibit A

Acknowledgement of Possible Permitting/Approval In Addition to the Office of Oil and Gas

The permit applicant for the proposed well work addressed in this application hereby acknowledges the possibility of the need for permits and/or approvals from local, state, or federal entities in addition to the DEP, Office of Oil and Gas, including but not limited to the following:

- WV Division of Water and Waste Management
- WV Division of Natural Resources WV Division of Highways
- · U.S. Army Corps of Engineers
- · U.S. Fish and Wildlife Service
- County Floodplain Coordinator

The applicant further acknowledges that any Office of Oil and Gas permit in no way overrides, replaces, or nullifies the need for other permits/approvals that may be necessary and further affirms that all needed permits/approvals should be acquired from the appropriate authority before the affected activity is initiated.

| Well Operator: | SWN Production Co., LLC | the second second |
|----------------|-------------------------|-------------------|
| By: | | Gavin Nadeau, RPL |
| Its: | | Senior Landman |

Page 1 of _____

| | | | EXHIBIT "A" | | | |
|------------|--|---|---|-------------------|--|-----------------------------|
| 1.00 | Service Production | Artached to and made a part of the State of West Virginia Oil | County, West Virginia and Oss Permit Form, WW-6A1, by SWN Production Company, LLC. C | * De la company | | THIEREST NOT LEASED BY SWE |
| *** | ey W. Tior War | the first of the second se | CONTRACT LABORAGE | BOYALTY | TO BENDERAL A | -PRODUCTION CONDANY, LLC.:: |
| 1) | 06-0017-0170-0000 | Melvit W. Kahle, Jr. and Carol M. Kahle, burhand and wife | Great Lakes Energy Partners, L.L.C. Cheespeake Appalachia, L.L.C. SWN Production Company, LLC | 14.00% | 771/494 808/462 883/204 | 0.00% |
| 2) | 06-0077-0171-0000 | Many Angela Dickey, a married woman dealing in her sole and separate property | Chosepoako Appelaches, L. L.C. | 12.50% | 792/213 | 0.00% |
| 3) | 05-0017-0172-0016 | Connie Davis, single | SWN Production Company, LLC Cheseposke Appelachis, L L.C. | 18.00% | 885/512 807:286 | 0.00% |
| 4) | 06-0017-0172-0019 | Brian W. Voscon and Tembria K, Vossen, bashend and wife | SWN Production Company, LLC Chesspeake Appalachia, L.L.C. | 18 00% | 883-291 R06/445 | 0.001, |
| 5) | 06-0017-0172-0017 | Thomas L. Miller and Cathy Ann Miller, bashand and wife | SWN Production Company, LLC Chesapeake Appalachia, L L.C | [8 00% <u>k</u> | RB3/367 R12/648 | 0.00** |
| 6) | 06-00T7-0161-0000 | Joseph T. Subasic, single, and Samunths J. Rohm, single | SWN Production Company, LLC Chesapeake Appelachia, L.L.C. | 8 Q0*i | 884/313 824/361 | 0.00*• |
| 7) | 66-60T7-0170-0001 | Thomas Crisig Burke and Councie to Burke, bushadd and Wife | SWN Production Company, LLC Chesspeake Appelachia, L.L.C. | 13.00*+ | 8\$5:140 820:611 | 0.00% |
| R) | 06-00T7-0158-0000 | 470 Land Company LLC | SWN Production Company, LLC Found Creak Ohio, LLC | 18.00% | 873-532 | |
| | | | Gelfpert Energy Corporation American Petroleum Partners Operating, LLC | | 893-392 909-775 | 0.00% |
| 9) | 06-00T2-0030-0000 | Melvin W. Kahle, Jr. and Carol M. Kahle, hosthand und wife | SWN Production Conspany, LLC Ocust Lakes Energy Persons, L.L.C. | 14.00% | 946/405 771-494 | 0.00% |
| | | | Chesapenke Appalachia, L.L.C. SWN Production Company, (J.C. | | 808/462 883/204 | 0.00% |
| 10) | | Gury E. Laistennill and Mary Ann Laudennill, bashand and mife | Chesaposke Appalachia, L.IC. SWN Production Company, (J.C. | 19.25% | 816/675 884/265 | 0.004.5 |
| 11) | | Gury E. Landarmitt and Mary Ann Lundermilk, husband and wife | Cherapeake Appalachia, Ł. L. C. SWN Production Company, LLC | 19 25% | 816'675 884'265 | 0.00% |
| 12) | O6-00T2-0022-0000 | Rath Hall, widow | NPAR, LLC Cheston U.S.A. Inc. | 18 00*i | 814/339 827/284 | 0.00% |
| | | <u> </u> | Chesapeake Appalachia, L.E.C. SWN Production Company, LLC | | 858/359 883/296 | |
| 13) | 06-00T2-0021-0000 | Edward A. Haseber, single | NPAR, LLC Chevron USA, Inc. | ₹90.81 | 813/411 827/284 | D-000*+ |
| | | | Chesapeake Appalachia, L.L.C. SWN Production Company, LLC | | 8387339 8 \$ 5-2 \$ 4 | |
| 14) | 06-00T2-0021-0004 | Howard W. Hatcher Jr., and Linda J. Hakder, humband and wife | NPAR, LLC Chevron USA, Inc. | 15.00% | 817:516 827:234 | 0.00** |
| | | | Chesspeake Appalachia, L.L.C. SWN Production Company, LLC | | \$58/359 \$85/296 | |
| 15) | 94-9R18-0003-0000 | Bornice C. Hall, Truster and Section under Trust dated March 14, 1995 | Chempeake Appelachia, L.L.C. SWN Production Company, LLC | 14.00% | 799°102 884°217 | 0.00% |
| | | Homer W. Hall. Trustee and Sortice under Trust dated March 14, 1995 | Chesapenke Appalachia, L.L.C. SWN Production Company, I.L.C. | 14.00% | 799-103 184-217 | 4.00.1 |
| 16) | 04-R17H-0018-0000 | Seloum Ahmed Nizami and Denitra Dawa Nizawa, husband and wife | Chesaposke Appalachia, L. L.C. SWN Production Company, LLC | 18 00% | R45/372 883/65 | 0.00** |
| 17) | 04-R17H-0019-0000 | Salvent Ahmad Nizami and Donitre Daven Nizanei, bashand and wife | Chesapoule Appalactia, L. L.C. SWN Production Company, LLC | 18 00** | 845-3.72 885-65 | 9.00% |
| 18) | 94-R17H-0017-0000 | Salestra Ahmed Nizami and Donitra Deven Nizarai, Insuband and wife | Chesapeake Appelachia, L.L.C. SWN Production Company, LLC | 18 00% | 845-372 8 8 5-65 | 0.00% |
| 19) | 04-R17D-0049-0000 | Stonebridge Minerals, LLC | Chesapoake Appalachia, L.L. C 9WN Production Company, LLC | 18.90% | 843-191 883-77 | 0.00% |
| 20) | 04-R17D-0050-0000 | Homer W. Hall and Bernico C. Hall, husband and wife | Chespeake Appalachia, L.E.C. SWN Production Company, LLC | 13.00% | 835:294 834:765 | 0.00*: |
| 21) | 04-R17D-0051-0000 | Honor W. Hall and Bernice C. Hall, husband and wife | Cherapusko Appalachia, L.L.C SWN Production Company, LLC | 18.00% | 835/294 884/765 | 0.00°a |
| 22) | 94-R17D-6052-6600 | James Robert Burler, a married man dealing as his sole and separate property | Chasapeake Appalachia, L.L.C SWN Production Company, LLC | 18,00% | 846:575 885:65 | 0.00** |
| 23) | 04-R1712-0053-0000 | George J. Prozzwich and Victoria L. Brozowsch, husband and wife | Chesapenko Appalachia, L.L.C. SWN Production Company, LLC | 18.00% | 335/771 554/719 | D.00*• |
| 74) | 04-R 713-0054-0000 | George J. Brozzwich and Victoria L. Brozzwich, husband and wafe | Chesapenke Appalachia, L.L.C. SWN Production Company, LLC | 18.00% | \$38/771 \$84/789 | 0.00% |
| 25) | 94-R 712-0179-0000 | Thomas P. West, Jr., adva Thomas P. West, single | Chesaponke Appalachia, [-], C. SWN Production Company, LLC | 18.00% | #25/313 884/705 | 0.00% |
| 26) | D4-R (7D-0178-0000 | George J. Brozovich and Vectoria L. Brozovich, husband and wife | Chosspeake Appalachis, L. L.C. SWN Production Company, LLC | 18.00° k | 839733 885/1 | 9.00% |
| 27) | B4-R 17D-0176-0000 | Joseph E. Bishop, Jr., esseried, dealing in his sold and separate property | Chesapeake Appalachia, L.L.C. SWN Production Company, LLC | 14.00% | 844/634 885/53 | 0.00% |
| 28) | 04-R17D-0175-0000 | David Harold Lappert, single | Chesepeake Appelachis, L. L.C. SWN Production Company, LLC | 14.00% | 858/260 884/493 | |
| | | Donald Lapport, single | Chesapenko Appalachia, L.C.C. 9WN Production Compare, LLC | 14.00° is | 858/255 884/493 | 0.00** |
| | | Karon F Wood, single | Cherapette Appalachia, L.L.C. SWN Production Company, LLC | 14.00% | 858/265 884/493 | |
| 29) | 04-R17D-0064-0000 | Jon R. Baukryecht und Dozens Marie Bankrwecht, a/k/s Dozens M. Bauksocht, husband sad wife | Chempenite Apputechia, L.L.C. SWN Production Company, LLC. | 18.00*4 | 837/756 884/789 | 0.00% |
| 30) | D4-R17D-0015-0000 | David R. Yankz and Elaine M. Yankz, husband and prife | Chemposite Appalachia, L.L.C. SWN Production Company, LLC | 13.00 | 837/761 8\$4/789 | 0.00** |
| 3t) | 04-R17D-0102-0000 | Larry C. Benneck and Jadich R. Bernick, while Judich Bernick, husband and wife | Chesspeake Appaiachia, L.L.C SWN Production Company, LLC | [\$.00*a | 824/311 884/705 | 0.00** |
| 32) | 04-R17D-0104-0000 | Earry C. Burrick and Jeduh R. Berrick, a/k/a Juden Berrick, husband and wife | Chosepeake Appelacha, L.L.C. SWN Production Company, LLC | £8.00% | 824911 | 0.90^• |
| 33) | 04-DR17-0060-0000 | Refusers W. Witmoots and William D. Walmoots, bor busbased | Chesepseke Appalachus, L.L.C. | 88.00% | 884/705 876/58 895/491 | 0.00% |
| 34) | 04-0R14-0082-0000 | John N. Krauner and Kristian Assa Krauner, blanked and wife | SWN Production Company, LLC Chempente Appalation, L.L.C. SWN Production Company LLC | 18.00% | 875/t24 | U.U0% |
| 35) | 04-0R14-0083-0003 | Agracs P. Bucon and Lina M. Bucon, husband and wife | SWN Production Company, LLC SWN Production Company, LLC | 18.00% | \$95/491 960/198 | 0.00% |
| 36) | | Karen M. Hobbs, married, dealing in her sold and separate property | Chesapeako Appulachet, L.L.C. SWN Production Company, LLC | 18.00% | \$16'457 854'681 | 0.00% |
| 17) | _ | Joseph P. Chindrock and Barbers D. Chaotheck, husband and wife | Chospeake Appelactus, L.L.C. SWN Production Company, LLC | 18.00% | 820/175 884/693 | 0.00% |
| 38j 39) | (0-W171)-0007-000X | Michael F. Duplinga, III and Alysia Duplaga, herband and wife Ridgetop Appalachia, LLC, by Bradley Corporate, Arthorized Segmetory | SWN Production Company, LLC SWN Production Company, LLC | 18.00% 18.00% | 976-743 99 1 :589 | 0.00° s 0.00° s |
| 40) 4() | 04-0R14-0046-0009 04-0R14-0046-0013 | Philip D. High, segio Cleyton J. Fitzsimpous, single | SWN Production Company, LLC SWN Production Company, LLC | 18.00% 18.00% | 999/124 939/378 | 0.00% |
| 42) 43} | 04-R14L-0011-0000 | Wheeler Brothers Trust, represented becaln by Wesley P. Wheeler, Trustee Lee C. Paull. IV, marmed, dealing in his separate property | SWN Production Company, LLC SWN Production Company, LLC | 18.00% 18.00% | 002:623 976/726 | 0.00% 0.00% |
| 44) 45) | | Dogus, I, Donaldo, widow, by Shipbea J. Marphy, Power-of-Artomay Shephanic P, Nasyers | SWN Production Company, LLC Chesaposke Appalachia, L.L.C | \$.00% \$.00% | 977/243 866/110 | 0.00% 6.00% |
| 46) | 10-W 4D-0059-000 | Charles Whoeler and Currant Wheeler, harbert and wife | SWN Production Company, LLC SWN Production Company, LLC | 12.00% | 824-373 970/794 | 0.00% |
| 47) 48) | 10-W 4D-0060-000H | Charles Wheeler and Cornes Wheeler, hosband and wife Carol A Caroll, a widow | SWN Production Company, LLC SWN Production Continuity, LLC | 18.00% 18.00% | 970/794 970/436 | 0.00% 0.00% |
| 49) | 16-W 4D-0062-0009 | Affind Fallet & Mary F. Fellet, husband and wife Cary Kota and Debra Kota, husband and wife | SWN Production Company, LLC SWN Production Conspany, LLC | 17.00% 16.00% | 1020/585 984:117 | 0.00% 0.00% |
| 51) 52) | 10-W14D-0064-000 | Sambor Leigh Boord, stagle Demonic C. Organia and Lessons M. Oruneta, Inakurd and wife | SWN Production Company, LLC SWN Production Company, LLC | 18.00% | 985/744 £005/376 | 0.00% 0.00% |
| 53) | 10-W14D-0066-000 | Wayne E. Smith and Nancy Lee Smith, hestend and wife | SWN Production Company, LLC SWN Production Company, LLC SWN Production Company, LLC | 18.00% 18.00% | 97#351 970/473 | 0.00% 0.00% |
| 34) 35) | [0-W14D-0068-000 | Fred J. Poling and Nancy I. Poline, hestered and wife Chris P. Patuchette and Carol L. Peluchetta, justimed and wife | SWN Production Company, LLC | 18.00% 18.00% | 99-118 976-720 | 0.00% 0.00% 0.00% |
| 57) | 10-W14D-0069-000 | Jacob J. Mozney and Sesamo L. Mozney | SWN Production Company, LLC SWN Production Company, LLC | 18.00% | 972/220 | 0.00% |
| 58) 59) | 10-W14D-0072 <u>-00</u> 0 | Philip W. Berry and Mary L. Berry, husband and wife Craig Scott Avousbory, II, married, dealing in his separate property | SWN Production Company, LLC SWN Production Company, LLC | 18.00% 18.00% | 970/442 999/106 | 0.00% 0.00% |
| 60) 61) | | William B. Unich and Herrimma Lee Joyner-Unich, httpband and wafe Virginia D. Rigge, a widow | 9WN Production Company, LLC SWN Production Company, LLC | 18.00% 18.00% | 974/364 970/430 | 0.00% 0.00% |

| "A" THEIRX3 | | | | |
|--|-----------------------------|-----------|---------|---|
| Meiven Kahle OHI | 1H | | | |
| Ohlo County, West Virginia | | | | |
| Attached to and mode a part of the State of West Virginia Oil and Gas Permit Form, WW-6A1, by SWN Production Company, 1,1,C., Operator | | | | |
| | Control (Anti- | T ROYALTY | | INTEREST NOT LEASED BY SWIN! PRODUCTION COMPANY LLC: |
| 62) 10-9/14D-007S-0000 Betty A. Coulting, a widow | SWN Production Company, LEC | 18.00% | 969/291 | 0.00*- |
| 63] [G-W] 2D-0004-0000 lames J. Auderson and Eather M. Anderson, hubband and wife | SWN Production Company, LLC | 18.00% | 969-315 | D.90** |
| END OF EXHIBIT "A" | | | | |



SWN Production Company, LLC 1300 Fort Pierpont Dr, Ste 201 Morgantown, WV 26508 Tel: 304 884 1610 Fax: 304 471 2497 www.swn.com

July 28, 2022

Mr. Charles Brewer WV DEP Office of Oil & Gas 601 57th St., SE Charleston, WV 25304

RE: SWN's proposed New Well: Melvin Kahle OHI 201H in Ohio County, West Virginia, Drilling under Turkey Trot Lane, Bittersweet Dr, Chapel Hill Road, Peters Run Road, Gravel Road, Arborland Road, Warden Run Road, Aarons Woods Ct, and Bello Vedere Ave.

Dear Mr. Brewer:

SWN Production Company, LLC ("SWN") is applying for a drilling permit for the above referenced well. The State of West Virginia has raised some concern as to SWN's right to drill under Turkey Trot Lane, Bittersweet Dr, Chapel Hill Road, Peters Run Road, Gravel Road, Arborland Road, Warden Run Road, Aarons Woods Ct, and Bello Vedere Ave. Be advised that SWN has leased all mineral owners under said route as it relates to the above-referenced well and unit.

Respectfully,

SWN Production Company, LLC

Gavin Nadeau, RPL

Landman

R- 2V+