

JACKSON SURVEYING INC.

2413 EAST PIKE ST. # 112 Clarksburg, WV 26302 304-623-5851



SURFACE HOLE LOCATION (SHL):

LANDING POINT LOCATION (LPL)

AZIMUTH POINT LOCATION-1 (AZL1):

AZIMUTH POINT LOCATION-2 (AZL2):

BOTTOM HOLE LOCATION (BHL) (NAD83, ZONE 17, METERS) THING: 4,439,742,300 Latitude: 40'07'30" BOTTOM HOLE 7,557

SURFACE HOLE LOCATION (SHL)

ANDING POINT LOCATION (LPL)

MUTH POINT LOCATION-2 (AZL2)

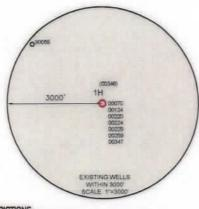
BOTTOM HOLE LOCATION (BHL)



LINE	BEARING	DISTANCE	DESCRIPTION	MONUMENT
LT	N 84"18"06" W	432.17	SHL TO LANDMARK	FD. T POST
12	N 09'51'52" W	424.54	SHL TO LANDMARK	FD. 1" IRON PIPE

LINE	BEARING	DISTANCE	CURVE LENGTH	DESCRIPTION
L3	S 68'53'29" W	1,070.88	1,840.33	SHL TO LP
L4	N 27'28'47" W	783.83	283.91	AZL1 TO AZL2

24" BLAC WALNUT



RESTRICTIONS OCCUPED DWELLINGS > 2500 SQ FT WITHIN 625 FEET OF

NO OCCUPIED DIPLLINGS > 2500 SQ FT. WITHIN 625 FEET OF CENTER OF PAD.

NO AGRICULTURE BUILDINGS > 2500 SQ FT. WITHIN 625 FEET OF CENTER OF PAD.

WATER WELLS OR DEVELOPED SPRINGS ARE WITHIN 250 FEET OF PROPOSED WELL.

PERENNIAL STREAMS, LAKES, PONDS, OR RESERVOIRS WITHIN 100 FEET OF THE LIMITS OF DISTURBANCE.

NO NATURALLY PRODUCING TROUT STREAM WITHIN 300 FEET OF LIMITS OF DISTURBANCE.

NO GROUND INTAKE OR PUBLIC WATER SUPPLY WITHIN 1000 FEET OF WELL PAD, LIMITS OF DISTURBANCE, E & S CONTROLS OR PUBLIC WATER SUPPLY WITHIN 1000 FEET OF WELL PAD, LIMITS OF DISTURBANCE, E & S CONTROLS OR PUBLIC WATER SUPPLY WITHIN 1000 FEET OF WELL PAD, LIMITS OF DISTURBANCE, E & S CONTROLS OR PUBLIC WATER SUPPLY.

S ON SURVEY

FACE AND ROYALTY OWNER INFORMATION AND THEIR

NOARIES SHOWN HEREON WERE PLOTTED FROM DEEDS AND/OR

PARCEL MAPS PROVIDED BY CUIENT AND/OR FIELD LOCATIONS.

FILAT DOES NOT REPRESENT A BOUNDARY SURVEY OF THE


CELS SHOWN HEREON.

INSETS ARE GRID NORTH UNLESS OTHERWISE DEPICTED.

THE UNDERSIGNED, HEREBY CERTIFY THAT THIS

CCT TO THE BEST OF MY KNOWLEDGE AND BELIEF AVIEW OF THE INFORMATION REQUIEDD BY LAW AND REQUILATION

RESCRIBED BY THE DEPARTMENT OF ENVIRONMENTAL PI David I Jacks



2000 2000 0 GRAPHIC SCALE IN FEET

COMPANY:

duction Company, LLC Production Company



(+) DENOTES LOCATION OF WELL ON MINIMUM DEGREE

WVDEP OFFICE OF OIL & GAS 601 57TH STREET CHARLESTON, WV 25034 DEGREE OF ACCURACY:

PROVEN SURVEY
SOURCE OF GRADE GPS
ELEVATION: (NAVD 88, US FT)

OPERATOR'S WELL #:

MELVIN KAHLE OHI 1H

6,385

BOTTOM HOLE

80.37'30"

069 00346 47 API WELL #: COUNTY PERMIT

- 44	OII	CHI A LL	-01	014	***	
WELL TYPE:	OIL	WA	STE	DISP	05	SAL
WATERSHED:	MCCOY	RUN	OF	LITTL	E	WH
DISTRICT: T	RIADELPH	IA				

STATE

WELL TYPE: OIL WASTE	DISPUSAL PRODUCTION X DEEP	GAS X LIQUID INDECTION	STURMUE SHALLOW >
WATERSHED: MCCOY RUN OF	LITTLE WHEELING CREEK OF WHEELING CREEK (HU	C-10) ELEVATION:	1,276.2
DISTRICT: TRIADELPHIA	COUNTY: OHIO	QUADRANGL	E: WHEELING, WV
SURFACE OWNER: MELVIN M.	KAHLE JR. & CAROL M. KAHLE	ACREAGE:	±84.99
OIL & GAS ROYALTY OWNER:	MELVIN M. KAHLE JR. & CAROL M. KAHLE	ACREAGE:	±84.99
DRILL DEEPER	REDRILL FRACTURE OR STIMULATE	PLUG OFF OLD FORMATION	PERFORATE NEW FORMATION

TARGET FORMATION: MARCELLUS

PLUG & ABANDON CLEAN OUT & REPLUG OTHER CHANGE X (SPECIFY) ASDRILLED

ESTIMATED DEPTH: 06/30/2023 TMD DESIGNATED AGENT: BRITTANY WOODY

WELL	OPER	RATOR:	SWN	PRODUCT	ION CO	MPANY,	LLC	
ADDR	ESS:	1300	FORT	PIERPONT	ROAD,	SUITE	200	
CITY:	MOR	RGANTO	WN		STATE:	WV	ZIP	CODE:
LEGEN	ND:							SI
0	PRO	POSED SI	JRFACE I	HOLE / BOTTO	M HOLE	-		DF

* EXISTING / PRODUCING WELLHEAD LPL* LANDING POINT LOCATION

SURVEYED BOUNDARY

DRILLING UNIT = LEASE BOUNDARY - ASDRILLED PATH

26508

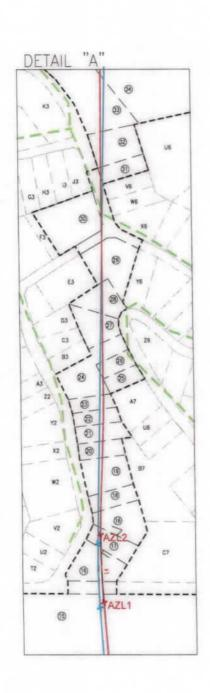
ZIP CODE: CITY: MORGANTOWN STATE: DATE: 04-19-2023 REVISIONS:

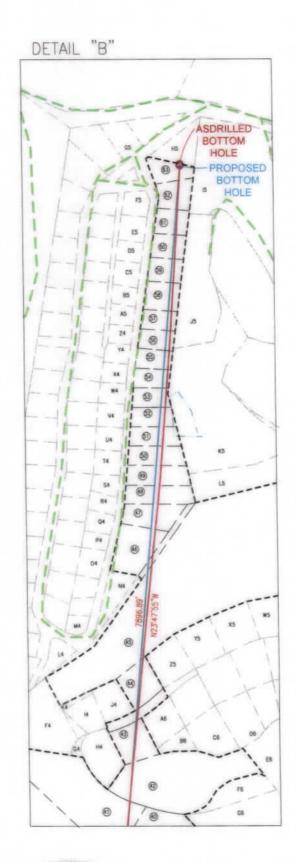
ADDRESS: 1300 FORT PIERPONT ROAD, SUITE 200

EXISTING WATER WELL EXISTING SPRING

JACKSON SURVEYING INC. 2413 EAST PIKE ST. # 112

Clarksburg, WV 26302 304-623-5851





David I Ja cko

NO. 708

* NO. 708

* STATE OF STONAL SURGON

COMPANY REVISIONS: SWN Production Company, LLC Production Company DATE: 04-19-2023 MELVIN KAHLE OHI OPERATOR'S 47-069-00346 DRAWN BY: N. MANO SCALE: N/A DRAWING NO: WELL LOCATION PLAT 3 WELL #: STATE: DISTRICT: TRIADELPHIA COUNTY: OHIO

06/30/2023

JACKSON SURVEYING

INC. 2413 EAST PIKE ST. # 112 Clarksburg, WV 26302 304-623-5851

- 2	WELL BORE TRACTS	
RACT	SURFACE OWNER (S) / ROYALTY OWNER (R)	TAX PARCEL
1	KAHLE MELVIN W JR & CAROL M (5)	6-17-170
TRACT	SURFACE OWNER (S)	TAXPARCEL
2	DICKEY THOMAS O III ET AL (S)	6-T7-171
3	DAVIS CONNIE (S)	6-T7-172.16
4	PAXTON DAVID M & CLAIRE (5)	6-T7-172.19
5	MILLER THOMAS & CATHY (5)	6-17-172.17
6	WYCHERLEY TAMMY & JOSEPH E SR (5)	617-161
7	BAKER JOHN & TERRIE (S)	6-17-170.1
8	POLUS JODY & ALEXANDRIA (S)	6-T7-158
9	KAHLE MELVIN W JR (S)	6-T2-30
10	LAUDERMILT MARY A & GE (S)	6-T2-26
11	LAUDERMILT GARY E & M A (S)	6-T2-26.1
12	DICKERSON CYNTHIA ANN ET AL (S)	6-T2-22
13	HATCHER EDWARD A (S)	6-T2-21
14	HATCHER EDWARD A SR (S)	6-T2-21.4
15	HALL EULA BERNICE (S)	4-R18-3
16	NIZAMI SALEEM AHMAD & NIZAMI DENITRA DAWN (S)	4-R17H-18
17	NIZAMI SALEEM AHMAD & NIZAMI DENITRA DAWN (S)	4-R17H-19
18	NIZAMI SALEEM AHMAD & NIZAMI DENITRA DAWN (5)	4-R17H-17
19	RILEY CHRISTOPHER P (5)	4-R17D-49
20	NIZAMI SALEEM & DENITRA (S)	4-8170-50
21	NIZAMI SALEEM & DENITRA (5)	4-R17D-51
22	CUMMINS ALVIN B & S G (5)	4-R17D-52
23	BROZOVICH GEORGE J & VICTORIA L (S)	4-R17D-53
24	BROZOVICH GEORGE J & VICTORIA L (5)	4-R17D-54
25	WEST THOMAS P (S)	4-R17D-179
26	BROZOVICH GEORGE J & VICTORIA L (S)	4-R17D-178
27	BISHOP JOSEPH E JR (5)	4-R17D-176
28	WOOD KAREN (S)	4-R17D-175
29	BAUKNECHT JON R & DONNA M (S)	4-R17D-64
30	YANTZ DAVID R & ELAINE M (5)	4-R17D-15
- CO	BARRICK LARRY G & JUDITHR (5)	4-R17D-102
31	BARRICK LARRY G & JUDITHR (5)	4-R17D-104
33	WILMOTH WILLIAM D & REBECCA W (S)	4-R17-60
34	KRAMER JOHN N (S)	4-R14-82
35	BUCON CHRISTOPHER J & SAMANTHA L (S)	4-R14-83.3
5000		4-R14-83
36	GESSLER TIMOTHY J & SHANNON L (S)	4-R14-83.1
37	MASON TRACEY L (5)	4-R14-49
38	DUPLAGA MICHAEL III & ALYSSA (5)	
39	WHEELING PARK COMMISSION (5)	10-W17D-7 4-R14-46.9
40	HIGH PHILIP D (S)	_
41	FITZSIMMONS CLAYTON J (5)	4-R14-46.1
42	WHEELER BROTHERS TRUST (S)	4-R14-46.1
43	PAUL LEE CIV (S)	4-R14L-11
44	SANTINI FEDERICO & ELENA DANGELO (S)	4-R14L-5
45	NANNERS STEPHANIE P (5)	4-R14-46.5
46	WHEELER CHARLES FRANKLIN WHEELER CORRINE N (S)	10-W140-5
47	WHEELER FRANK W & L TRUSTEES (5)	10-W14D-6
48	CARROLL CAROLA (S)	10-W14D-6
49	FELICI ALFRED & M F (S)	10-W14D-6
50	KOTA GARY W & DEBRA A (S)	10-W14D-6
51	BOORD KIMBER LEIGH (5)	10-W14D-6
52	GRANATA LEANNA M (S)	10-W14D-6
53	SMITH NANCY LEE- TOD (S)	10-W14D-6
54	POLING FRED J & N I (S)	10-W14D-6
55	PELUCHETTE CHRIS P & CAROL L (S)	10-W14D-6
56	VRANA TYLER M (S)	10-W14D-
57	MOZNEY JACOB J & SUSANNE L (S)	10-W14D-
58	BERRY PHILIP W & MARY L (5)	10-W14D-
59	ARENSBERG CRAIG SCOTT II & KIMBERLY LYNN ARENSBERG (S)	10-W14D-
60	ULRICH WILLIAM B & HENRIANNA LEE JOYNER-ULRICH (5)	10-W14D-
61	RIGGS JAMES E & V D (5)	10-W14D-
62	PARKER MARSHA & GWEN KELLY (S)	10-W14D-

	ADJOINING OWNERS TABLE	
LACT	SURFACE OWNER	TAX PARCEL
A	KOSEM KEVIN S KOSEM BRENDA A	7-TW7-11
В	KOSEM KEVIN S KOSEM BRENDA A	7-TW8-1
C	K & B RENTALS LLC	7-TW8-2.1
D	MCKEE FAMILY IRREVOCABLE TRUST	7-17-174
E	BARTLETT RANDALL E	6-17-172.4
-	BARTLETT RANDALL E & D M KOPYAR JERRY L AND CYNTHIA L	6-17-172.6
G H	DICKEY DAVID A GRAYNOVSKY MARGARET	6-17-172.3
1	BENNETT WILLIAM R & TERRY L	6-T7-172.11
1	FURBEE DAVID L & MARY LOU	6-T7-172.5
K	STRAUB WILLIAM F & NINA J	6-17-172.20
L	TOMINACK THOMAS SCOTT	6-17-172.7
M	TOMINACK THOMAS 5 & M.D.	6-17-172.8
N	KNOX MARK A & ALAIRE S	6-17-172.10
0	SELAK ROBERT T & TAMMY L	6-17-172.18
P	SELAK ROBERT T & TAMMY L	6-17-172.13
Q	BUTLER RICHARD R & K J	6-T7-160.1
R	BUTLER KAREN J	6-17-160
5	WYCHERLEY TAMMY & JOSEPH ESR	6-T7-161.1
T	HELMS AMY J & HUBBARD ROBERTS	6-T7-172.9
U	MCCONNELL SAMANTHA A & DAVID	6-77-162
V	ANDERSON CLIFFORD R ET AL	6-17-172
W	HEARN LYLE & KIMBERLIE	6-17-173
X	LUCKY FARMS LLC	6-T7-163
Y	LAUDERMILT MARY ANN & GARY E SR	6-T7-142
Z	DANEHART ARTHUR W & P R(LIFE) ENGLAND CYNTHIA A ET AL	6-T7-141
A2	CROFT REVOCABLE TRUST	6-T7-139
82	JONES LAMBERT	6-T2-24.1
C2	CROFT SAMUEL E & ROSE M TRUST CROFT SAMUEL E & ROSE M; TEES	6-T2-24
D2	CROFT SAMUEL & ROSE	6-T2-24.2
E2	JONES LAMBERT T II	6-17-138
F2	SAPORITO MICHAELA & RAE L	6-17-136
G2	FIGARETTI ANTHONY FRANK	6-17-137
H2	FIGARETTI ANTHONY FRANK	6-T7-180
12	WALLACE R W JR & SHOCKEY DAVID G	6-T7-134
12	BAUER HOLLY K & PAUL M	6-17-112.1
K2	FRITTER RALPH LEE II FRITTER MELISSA EDITH	6-17-111
12	ORUM M D 6/9 INT, W B ORUM 1/9 K D ORUM 1/9 & J E ORUM 1/9	6-T7-135.1
M2	ORUM WILLIAM A & CYNTHIA	6-17-178
N2	MINCHTIMMY B & AMY L	6-T2-18
02	ORUM WILLIAM A & CYNTHIA E	6-T2-19.1
P2	WOJCHOWSKI MORGAN A	6-12-20
Q2	POCKL RONALD J	6-T2-20.1
R2	VEMURI HOME & GARDEN LLC	4-R17H-1
52	FLUHARTY DAVID L	4-R17H-8
T2	JACK PHYLLIS ANN & REUTHER JACQUELINE ANN	4-R17H-10
U2	VOSSEN BRIAN & TAMBRIA	4-R17H-11
V2	VOSSEN BRIAN & TAMBRIA	4-R17H-13
W2	JASKO GERALD & CARLS	4-R17H-16
X2	PROTIVA DAVID D & HOLLY A	4-R17D-38
Y2	PROTIVA DAVID D & HOLLY A	4-R17D-40
22	WEATHERSON PENNY	4-R17D-41
A3	WEATHERSON PENNY	4-R17D-42
83	BAUKNECHT JON R & DONNA M	4-R17D-56
C3	BAUKNECHT JON & DONNA MARIE	4-R17D-57
D3	LECUYER JOHN & JAN CAREN	4-R17D-59.
E3	ZUK GREGORY A & JENNIFER R	4-R17D-62
F3	KNIERIM PHILIP G & SANDRA S	4-R17D-15.
G3	MANSUETTO MATTHEW J & MELISSA A	4-R17D-11
H3	MANSUETTO MATTHEW J & MELISSA A	4-R17D-12
13	MANSUETTO MATTHEW J & MELISSA A	4-R17D-13
13.	MANSUETTO MATTHEW J & MELISSA A	4-R17D-14
К3	NUTTING G OGDEN TRUST	4-R17-60.7
1.3	NUTTING G OGDEN TRUST	4-R17-34
M3	GRINDLEY JOHN K & UNDA H	4-R17-32
N3	GRINDLEY JOHN K & LINDA M	4-R17-31
03	KRAMER JOHN N	4-R17-60.1
40.0		4-814-81

				06/30/2023
REVISIONS:	COMPANY:	SWN Production Company, LLC	SVN A V **	
	OPERATOR'S WELL #:	MELVIN KAHLE OHI 1H	API # 47-069-00346	DATE: 04-19-2023 DRAWN BY: N. MANO
	DISTRICT: TRIADELPHIA	COUNTY: OHIO	STATE: WV	SCALE: N/A DRAWING NO: WELL LOCATION PLAT

JACKSON SURVEYING INC.

2413 EAST PIKE ST. # 112 Clarksburg, WV 26302 304-623-5851

10.00	ADJOINING OWNERS TABLE	TAY DADOT
ACT	SURFACE OWNER CUFFARO PETER L	4-R14-82.6
13		177700000000000000000000000000000000000
R3	MENDENHALL THOMAS T & CHERYL B	4-R14-82.8 4-R14-82.5
53	MENDENHALL TT & C B	4-R14-82.4
T3	ROCKEY BRIAN R & JULIANNE GASTON FRANCES K	4-814-74
J3	HOLEST PROPERTY OF THE PROPERT	4-814-47
V3	BRADAC CHARLES JJR	4-R14-48
W3	STRAUSS CARTER W & B S	110000000000000000000000000000000000000
X3	RANDOLPH LOUIS R & CANDICE A	4-R14-48.1
Y3	RANDOLPH LOUIS R & CANDICE A	10-W17D-9.1
Z3	HITCHMAN ROBERT R & STEPHANIE Z	10-W17D-9
A4	WARD MARY LOUISE (LE) BOARD SUSAN WARD	4-R14-60
B/1	LAPP SAMUEL J II & HEATHER A	4-R14-50.1
C4	CITY OF WHEELING	4-R14-15
D4	MCBANE DANIEL J & CLARE	10-W17D-6
E4	MILLER DAVID W & JUNKERSFELD P	10-W17D-5
F4	WAYT MICHAEL T & HEATHER OSHEA	4-R14L-17
G4	WAYT MICHAELT & OSHEA H	4-R14L-18
H4 .	PAULL LEE C IV	4-R14-45.17
1/1	WAYT MICHAELT & HEATHER A	4-R14L-16.1
14	BURKLAND C DAVIS & LESLIE	4-R14L-06
K4	WAYT MICHAELT & HEATHER A	4-R14L-16.3
L4	GRIFFITH MATTHEW B	10-W17D-1
MA	JACOVETTY GERALD & LAURA - TOD	10-W14D-5
N4	CAMPBELL RICHARD W & MARY J	10-W14D-59
100		10-W14D-5
01	EDDY MEREDITH D	10-W14D-5
P4	PAYNE JAMES & EFATHALIA	
Q4	GHEEN ORVILLE TRUST; SCOTT M GHEEN SUCCESSOR TRSTEE	10-W14D-5
R4	SCHERICH RAY M	10-W14D-5
54	CALDABAUGH KENNETH E	10-W14D-5
T4	BLAND JACQUEJO	10-W14D-5
U4	ANTLAKE JOHN M	10-W14D-4
V4	KUNTZ TERRANCE L & M S	10-W14D-4
W4	TYRNA PAUL L & RHONDA J	10-W14D-4
X4	MARINACCI MICHELLE L	10-W14D-4
Y4	MCKEE JAMES F & L L	10-W14D-4
24	GONGOLA LAWRENCE K & LINDA	10-W14D-4
A5	MORGAN JOSEPH STAFFILENO BRITTANY N	10-W14D-4
B5	ODEA LAUREN MARCELLA	10-W14D-4
C5	DERROW CHRISTOPHER D	10-W14D-4
D5	ULLERY ERIC V & RENEE	10-W14D-4
E5	KUNTZ JOSEPH L & C M	10-W14D-3
-		10-W14D-3
F5	MONDERINE JAMES JR & MARY ANN	
G5	RANSOM CHARLES M & CRYSTAL G	10-W12D-
H5	KASSERMAN-MARSHALL SARAH L & DANIEL H	10-W12D-
IS	RECCHIO RONALD & AMANDA	4-R14G-15.
15	THORN SUSAN CAROL	4-R14G-1
K5	TURAK, CHRISTOPHER M & SHAWN R	4-R14G-1
1.5	NANNERS KENNETH C & STEPHANIE P	4-R14G-15.
M5	KRALL MARGARET A	4-R14G-15
N5	KRALL MARGARET A	4-R14G-15
05	LEEWOOD FARMS ASSOCIATION INC	4-R14G-17
P5	LEEWOOD FARMS ASSOCIATION INC	4-R14G-1
Q5	GRUBLER BERNARD J	4-R14-46.
R5	NANNERS KENNETH C & 5 P	4-R14-46.
55	MORANDO TYLER T & CAYLA S	4-R14H-2
T5	NANNERS KENNETH C & S P	4-R14-46
U5	ALEXANDER SPIRO G & CARLA	4-R14H-1
V5	MCDERMOTT R GREGORY & L D	4-R14M-1
W5	HERNDON RICHARD G JR HERNDON PAMELA B	4-R14L-
X5	KLUGDAVID R & P B	4-R14L-
		4-R14L-
Y5	PIZARRO CESAR D & E C	4-R14L-
25 AC	REED DAVID F & C M	120000000000000000000000000000000000000
A6	BOWMAN PATTIJ	4-R14L-1
86	BOWMAN PATTI J	4-R14L-1
C6	MCDONALD KATHIEJ & JOHN T JR	4-R14L-1
D6	PELUCHETTE M DAVID & ELAINE	4-R14L-1
E6	COYNE KEVIN P	4-R14-46
F6	TAYLOR CHRISTOPHER T & BRITTANY N TAYLOR	4-R14-46.
G6	TAYLOR CHRISTOPHER T & BRITTANY N TAYLOR	4-R14-46,

	ADJOINING OWNERS TABLE	and the last
RACT	SURFACE OWNER	TAX PARCEL
16	JAMISON LINDA G KOLAS	4-R14M-3.1
16	FULTON JOAN E	4-R14M-35
K6	SHEETS DON E	4-R14R-1.1
L6	BRINSKY JAMES S & MARY T	4-R14R-1.3
M6	BUCON JAMES P & LISA M	4-R14-83.2
N6	PATRICK PATRICIA & STEPHEN	4-R14-85.1
06	SCHENERLEIN SCOTT M	4-R14-85.3
P6	MARSHALL JENIFER ELAINE	4-R14-84.1
Q6	JONES LAMBERT T & E L	4-R14-84
R6	OBRIEN SEAN P	4-R14-85
S6	JONES LAMBERT TIL & MARIAN D	4-R14-85.2
T6	MCCARDLE DOUGLAS	4-R17D-128
U6	HUMWAY ROSE	4-R17D-81
V6	BARRICK LARRY G & JUDITH	4-R17D-101
W6	ALBERT EUVRA	4-R17D-100
X6	ALBERT ELVIRA	4-R17D-99
Y6	BARRY NANCY	4-R17D-66
76	CAMPBELL THOMAS W & R E	4-R17D-174
A7	NIZAMI SALEEM AHMAD & DENITRA DAWN NIZAMI	4-R17D-180
B7	NIZAMI SALEEM AHMAD & DENITRA DAWN NIZAMI	4-R17D-184
C7	NIZAMI SALEEM & DENITRA	4-R17H-21.1
D7	ROBINSON RICHARD J	4-R18A-2
E7	HOPKINS CLARENCE E III	4-R18-4.2
F7	CRONIN AMY PERKO CRONIN CHEYENNE WILLIAM	4-R18-21.4
G7	LAFOLLETT MARY BETH LAFOLLET CHRISTOPHER NEAL	4-R18-21
H7	JOSHUA D MILLER	4-R18-21.1
17	JOSHUA D MILLER	4-R18-21.5
17	HOFFMAN FAMILY IRREVOCABLE TRUST	4-R18-21.2
K7	HOFFMAN FAMILY IRREVOCABLE TRUST	4-R18-27.1
		4-R18-27
1.7	HOFFMAN ROBERT LEE IR & BIERKORETTE BERNADINE	4-R18-2.1
M7	HESS KEITH R & CAROLYN S	4-R18-2
N7	JOHNSON HARRY E-TOD	6-T2-21.6
07	HATCHER HOWARD W JR & LJ	
P7	COVEY ON RISE, LLC	6-T2-21.5
Q7	DAILER JAMES M & MARILYN D	6-12-21.7
R7	NEUMAN MICHAEL C & COCHRAN SARAH	6-T2-21.1
57	BARON JAMES C & CAROLYN J	6-T2-21.2
T7	BARON JAMES C & CAROLYN J	6-T2-21.3
U7	NEUMAN MICHAEL C & COCHRAN SARAH	6-T2-25
V7	WALTER DONALD & DIANA	6-T2-29
W7	YAHN KEYSTONE TRUST	6-T2-29.1
X7	KAHLE MELVIN W JR	6-T2-36
Y7	KAHLE MELVIN WJR & C M	6-17-170.2
Z7	OCH CHARLES R III & MELISSA R C/O OCH MELISSA RENEE	6-78-1
A8	MARSHALL GARY E & D A	6-T8-2.1
88	RIGGS FRANCIS A & DAISY M ESTS	6-T8E-3
C8	MINNOTTE HOLDINGS II LLC	7-TW7-1.1
D8	MINNOTTE HOLDINGS II LLC	7-TW7-2
E8	NAGLE FAMILY IRREVOCABLY TRUST C/O WESBANCO TRUST SERVICES	7-TW7-3
F8	OHIO COUNTY PUBLIC SERV DIST	7-TW7-4.3
G8	OHIO COUNTY PUBLIC SERV DIST	7-TW7-5
H8	OHIO COUNTY PUBLIC SERV DIST	7-TW7-6
18	COOK DENNIS LSR	7-TW7-7
18	KOSEM KEVIN S & BRENDA A	7-TW7-8
K8	LAUFFER JEAN C LE & GUTMAN CL LAUFFER ME; HESS MA	7-TW7-9
LB	KOSEM KEVIN S & BRENDA A	7-TW7-10

REVISIONS:	COMPANY:	SWN Production Company, LLC	SWIT Production Company	06/30/2023 ***V ⁺ °
	OPERATOR'S WELL #:	MELVIN KAHLE OHI 1H	API # 47-069-00346	DATE: 04-19-2023 DRAWN BY: N. MANO
	DISTRICT: TRIADELPHIA	COUNTY: OHIO	STATE: WV	SCALE: N/A DRAWING NO: WELL LOCATION PLAT 5