

#### west virginia department of environmental protection

Office of Oil and Gas 601 57<sup>th</sup> Street, S.E. Charleston, WV 25304 (304) 926-0450 fax: (304) 926-0452

Harold D. Ward, Cabinet Secretary www.dep.wv.gov

Tuesday, September 28, 2021 WELL WORK PLUGGING PERMIT Vertical Plugging

WEST VIRGINIA LAND RESOURCES, INC. 46226 NATIONAL ROAD WEST ST. CLAIRSVILLE, OH 43950

Re: Permit approval for 40 47-103-01041-00-00

This well work permit is evidence of permission granted to perform the specified well work at the location described on the attached pages and located on the attached plat, subject to the provisions of Chapter 22 of the West Virginia Code of 1931, as amended, and all rules and regulations promulgated thereunder, and to any additional specific conditions and provisions outlined in the pages attached hereto. Notification shall be given by the operator to the Oil and Gas Inspector at least 24 hours prior to the construction of roads, locations, and/or pits for any permitted work. In addition, the well operator shall notify the same inspector 24 hours before any actual well work is commenced and prior to running and cementing casing. Spills or emergency discharges must be promptly reported by the operator to 1-800-642-3074 and to the Oil and Gas Inspector.

Upon completion of the plugging well work, the above named operator will reclaim the site according to the provisions of WV Code 22-6-30. Please be advised that form WR-38, Affidavit of Plugging and Filling Well, is to be submitted to this office within 90 days of completion of permitted well work, as should form WR-34 Discharge Monitoring Report within 30 days of discharge of pits, if applicable. Failure to abide by all statutory and regulatory provisions governing all duties and operations hereunder may result in suspension or revocation of this permit and, in addition, may result in civil and/or criminal penalties being imposed upon the operators.

Per 35 CSR 4-5.2.g this permit will expire in two (2) years from the issue date unless permitted well work is commenced. If there are any questions, please feel free to contact me at (304) 926-0450.

James A. Martin Chief

Operator's Well Number: 40

Farm Name: MORGAN, I. D.

U.S. WELL NUMBER: 47-103-01041-00-00

Vertical Plugging Date Issued: 9/28/2021 I

### **PERMIT CONDITIONS**

West Virginia Code § 22-6-11 allows the Office of Oil and Gas to place specific conditions upon this permit. Permit conditions have the same effect as law. Failure to adhere to the specified permit conditions may result in enforcement action.

### **CONDITIONS**

- 1. All pits must be lined with a minimum of 20 mil thickness synthetic liner.
- 2. In the event of an accident or explosion causing loss of life or serious personal injury in or about the well or while working on the well, the well operator or its contractor shall give notice, stating the particulars of the accident or explosion, to the oil and gas inspector and the Chief within twenty-four (24) hours.
- 3. Well work activities shall not constitute a hazard to the safety of persons.

WW-48 Rev. 2/01

1) Date	AUGUST	18	, 20	21	
2) Opera	tor's				
Well	No.	7323			
3) API W	ell No.	47- 103	0.6	01041	

#### STATE OF WEST VIRGINIA DEPARTMENT OF ENVIRONMENTAL PROTECTION OFFICE OF OIL AND GAS

	APPLICATION FOR A PERM	AIT TO PLUG AND ABANDON
4)	Well Type: Oil X / Gas/ Liquid	d injection/ Waste disposal/
	(If "Gas, Production or Unc	derground storage/ Deep/ Shallow
5)	Location: Elevation 952.25'	Watershed PRICE RUN OF SOUTH FORK FISHING CREEK
	District GRANT	County WETZEL Quadrangle BIG RUN W.VA
6)	Well Operator WEST VIRGINIA LAND RESOURCES INC.	7) Designated Agent DAVID RODDY
	Address 1 BRIDGE STREET	Address 1 BRIDGE STREET
	MONONGAH, WV 26554	MONONGAH, WV 26554
8)	Oil and Gas Inspector to be notified Name BRYAN HARRIS	9)Plugging Contractor Name
	Address P.O. BOX 157	Address
	VOLGA, WV 26238	
	SEE EXHIBIT NOT,  E  MSHA LUIC EXEMPTION  FOR HARRISON COUNTY COUL	-o,
		RECEIVED Office of Oil and Gas
		SEP 17 2021
		WV Department of Environmental Protection
Noti	can commence.	.1 and gas inspector 24 hours before permitted
Work	order approved by inspector Bryan	Narris Date 9/7/21
	U	

### **EXHIBIT NO.1**

From the experience and technology developed since 1970 in plugging oil and gas wells for mining through, Consolidation Coal's Northern West Virginia Operations will utilize the following method to plug all future wells.

### SOLID PLUG METHOD

- (a) If active well: clean out to total depth and plug back according to state regulations to a minimum of 200 feet below lowest minable coal seam.
  - (b) If abandoned well: clean out to first plug 200 feet below lowest minable coal seam.
  - (c) Circulate through tubing or drill steel an expanding Class A cement plug from a minimum of 200 feet below minable coal seam to a point 100 feet above minable coal.

Circulate through tubing or drill steel an expanding Class A cement plug from 100 feet above coal seam to surface.

A monument will be installed with API No. and stating "solid plug".

ALTHOUGH, THIS IS AN ABANDONED WELL, THERE
IS NO DATA TO SHOW THAT IS HAS BEEN PLUGGED.
THEREFORE, MUST PLUG AS AN ACTIVE WELL, (SEE WIGES)

In the matter of:
The Harrison County Coal Company
Harrison County Mine
I.D. No. 46-01318

MSHA 101 C

EXEMPTION

Petition for Modification

Docket No. M-2016-019-C

### **DECISION AND ORDER**

On May 31, 2016, a petition was filed seeking a modification of the application of 30 C.F.R. § 75.1700 to The Harrison County Coal Company's Harrison County Mine located in Marion County, West Virginia. The Petitioner filed the petition to permit an alternative method of compliance with the standard with respect to vertical to horizontal oil and gas wells into the underground coal seams. The petitioner request to amend their current Proposed Decision and Order (PDO) granted by MSHA on July 13, 2001, under Docket M-2001-015-C formerly known as Consolidation Coal Company, Robinson Run No. 95 mine to the alternate method stipulated in the April 29, 2013 PDO granted to ACI Tygart Valley, Leer Mine.

The Petitioner alleges that the proposed alternative method will at all times guarantee no less than the same measure of protection afforded miners under 30 C.F.R. § 75.1700 as that provided by the standard, which states:

### § 75.1700 Oil and gas wells.

Each operator of a coal mine shall take reasonable measures to locate oil and gas wells penetrating coalbeds or any underground area of a coal mine. When located, such operator shall establish and maintain barriers around such oil and gas wells in accordance with State laws and regulations, except that such barriers shall not be less than 300 feet in diameter, unless the Secretary or his authorized representative permits a lesser barrier consistent with the applicable State laws and regulations where such lesser barrier will be adequate to protect against hazards from such wells to the miners in such mine, or unless the Secretary or his authorized representative requires a greater barrier where the depth of the mine, other geologic conditions, or other factors warrant such a greater barrier.

The Petition addresses items for which District Manager approval is required, procedures for cleaning out and preparing oil and gas wells prior to plugging or replugging, procedures for plugging or re-plugging oil or gas wells to the surface, procedures for plugging or re-plugging oil or gas wells for use as degasification boreholes, alternative procedures for preparing and plugging or re-plugging oil or gas

wells, and procedures after approval has been granted to mine through a plugged or replugged well.

Between July 18, 2016 and August 8, 2016 MSHA personnel conducted an investigation of the petition and filed a report of their findings with the Administrator for Coal Mine Safety and Health. The modification granted under Docket No. M-2001-015-C will be superseded and replaced by this amended modification granted under Docket No. M-2016-019-C after this Proposed Amended Decision and Order becomes final.

The mine is represented by United Mine Workers of America (UMWA), AFL-CIO, CLC-1501 with miners' representatives. On July 18, 2016 a pre- investigation meeting between MSHA, the petitioner and miners was held at the Camp Run Portal at an active gas well plugging site for the mine. The meeting was to discuss the petition for modification. Approximately 27 miners on all three shifts were interviewed. An overview and general discussions were held to request feedback, concerns and questions to be presented to MSHA and miner's representatives concerning the 101(c) petition for modification.

After review of the parties' submissions and Joint Motion for Settlement, the following Decision and Order is issued.

#### FINDINGS OF FACT AND CONCLUSIONS OF LAW

The Harrison County Mine employs approximately 243 miners and produces approximately 25,000 tons of bituminous coal per day from the Pittsburgh #8 coal seam with an average mine height of 76 inches. The mine is accessed through 7 exhausting air shafts and 1 slope. The mine operates 3 production shifts per day, 5 days per week, on one working section, and one longwall. The mine liberates 6,326,654 cubic feet of methane on a daily basis.

Although MSHA has granted modifications of this standard at different mines over the years, changing circumstances in oil and gas drilling technology and practices compels MSHA to reconsider the safest approach to mining around or through such wells. In recent years, changes in hydraulic fracturing (fracking) technology, marketplace and resource conditions have led to an increase in the number and depth of oil and gas wells penetrating the Pittsburgh #8 and other coal seams. Since deeper wells are usually associated with higher well pressures, modifications of § 75.1700 must include appropriate measures to better protect miners. In addition to the risks associated with higher well pressures, MSHA is concerned that operators may be preparing and plugging wells to inadequate depths for convenience or to lower costs, which may result in reduced safety for miners.

This Decision and Order reflects the settlement between the Petitioner's proposal and the amended terms and conditions first set forth by MSHA, under the terms set forth below. The major points of compromise include the following:

- 1. Making a diligent effort to remove the casing to the original total depth. If all of the casing can be removed, or if the well contains no casing, the operator shall prepare the well for plugging, and use seals described below, for wells less than 4,000' depth to seal to 200 feet below the coal seam to be mined, or the lowest mineable seam, whichever is lower, or for wells 4,000' deep or greater, seal 400 feet below the coal seam to be mined, or lowest mineable seam, whichever is lower. MSHA retains the right to review and direct the operator's sealing protocol, in the event geologic or well conditions require further measures. As used in this Proposed Amended Decision and Order, in order to make a diligent effort to remove the casing, the operator shall pull a minimum of 150% of casing string weight and/or have made at least three attempts to spear or overshot to grip the casing for the required minimum pull effort. Where casing string length is unknown, a 3,000' casing string will be assumed. The operator shall keep a record of these efforts, including casing length and weights, and make available for MSHA review. The District Manager reserves the right to require additional measures in efforts to remove casing, as appropriate.
- 2. Unknown total depth. If the total depth of the well is unknown the operator must contact the District Manager before proceeding. MSHA believes, by including this step in the process, that miner safety will be better served because the Petitioner and the District Manager can work together to evaluate the conditions of the well to be plugged as well as the safest way to accomplish the plugging. MSHA and the operator will work cooperatively to establish a communications protocol, so that the operator may contact the District Manager while working outside normal working hours.
- 3. Cement. Cement is specified to be used as a plugging material, instead of an unnamed "approved equivalent," as requested by Petitioner.
- 4. Wells vary in depth. The terms and conditions required by MSHA will require operator to prepare these wells for safe intersection by making a diligent effort to remove casing to the total depth if possible, then: cleaning to and setting a plug at least 200' below the coal seam to be mined or lowest mineable seam, whichever is lower; or for wells 4,000' or greater, to at least 400 feet below the coal seam to be mined, or lowest mineable seam, whichever is lower. The operator will then plug from either the attainable bottom or the newly installed plug, as applicable, by pumping expanding cement slurry and pressurizing to at least 200 psi. If the total depth is not reached and casing cannot be removed, these alternative methods included in this proposed decision and order have proven to be safe and effective when properly implemented.

5. Notification - Where the operator is required to notify the District Manager pursuant to the terms of this Proposed Decision and Order, the method of notification will be set forth in the cut-through procedures for each well. The District Manager agrees to provide a number wherein he or his designee is available at all times.

Therefore, the terms and conditions as amended will at all times guarantee no less than the same measure of protection afforded the miners under 30 C.F.R. § 75.1700 for all wells regardless of depth. On the basis of the Petition, comments received, the findings of MSHA's investigation, and the Joint Motion for Settlement by the parties, the Harrison County Coal Company is granted a modification of the application of 30 C.F.R. § 75.1700 to its Harrison County Mine.

### **ORDER**

Under the authority delegated by the Secretary of Labor to the Administrator for Coal Mine Safety and Health, and under § 101(c) of the Federal Mine Safety and Health Act of 1977, 30 U.S.C. § 811(c), and 30 C.F.R. Part 44, a modification of the application of 30 C.F.R. § 75.1700 at The Harrison County Coal Company's Harrison County Mine is hereby:

GRANTED, subject to the following terms and conditions:

### 1. DISTRICT MANAGER APPROVAL REQUIRED

- a. The type of oil or gas well that will be considered under this Petition includes wells that have been depleted of oil or gas production or have not produced oil or gas and may have been plugged, or active conventional vertical wells which are not producing gas or oil, subject to the provisions below. Unconventional wells in the Marcellus, Utica, and all other unconventional shale oil and gas wells are not subject to this modification. Nothing in these provisions is meant to lessen, diminish, or substitute any provision found in applicable state laws or regulations.
- b. A safety barrier of 300 feet in diameter (150 feet between any mined area and a well) shall be maintained around all oil and gas wells (defined herein to include all active, inactive, abandoned, shut-in, previously plugged wells, water injection wells, and carbon dioxide sequestration wells) until approval to proceed with mining has been obtained from the District Manager. Wells that were drilled into potential oil or gas producing formations that did not produce commercial quantities of either gas or oil (exploratory wells, wildcat wells or dry holes) are classified as oil or gas wells by MSHA.

c. Prior to mining within the safety barrier around any well that the mine plans to intersect, the mine operator shall provide to the District Manager a sworn affidavit or declaration executed by a company official, the person at the mine who is in charge of health and safety at the mine, stating that all mandatory procedures for cleaning out, preparing, and plugging each gas or oil well have been completed as described by the terms and conditions of this order.

The affidavit or declaration must be accompanied by all logs, electronic or otherwise, described in subparagraphs 2(a)(2) and 2(a)(3) below and any other records described in those subparagraphs which the District Manager may request. The District Manager will review the affidavit or declaration, the logs and any other records that have been requested, and may inspect the well itself, and will then determine if the operator has complied with the procedures for cleaning out, preparing, and plugging each well as described by the terms and conditions of this Order. If the District Manager determines that the procedures have been complied with, he will provide his approval, and the mine operator may then mine within the safety barrier of the well, subject to the terms of this Order.

If well intersection is not planned, the mine operator may request a permit to reduce the 300 foot diameter of the safety barrier that does not include intersection of the well. The District Manager may require documents and information that help verify the accuracy of the location of the well in respect to the mine maps and mining projections. This information may include survey closure data, down-hole well deviation logs, historical well intersection location data and any additional data required by the District Manager. If the District Manager determines that the proposed barrier reduction is reasonable, he will provide his approval, and the mine operator may then mine within the safety barrier of the well.

d. The terms and conditions of this Order apply to all types of underground coal mining.

### 2. MANDATORY PROCEDURES FOR CLEANING OUT, PREPARING, PLUGGING, AND RE-PLUGGING OIL OR GAS WELLS

a. MANDATORY PROCEDURES FOR CLEANING OUT AND PREPARING VERTICAL OIL AND GAS WELLS PRIOR TO PLUGGING OR RE-PLUGGING

The mine operator shall test for gas emissions inside the hole before cleaning out, preparing, plugging, and re-plugging oil and gas wells. The District Manager shall be contacted if the well is actively producing gas.

(1) A diligent effort shall be made to remove all the casing in the well and clean the well to 200'below the coal seam to be mined, or the lowest mineable coal seam, whichever is lower, or for wells 4,000' or greater, clean the well to 400'below the coal seam to be mined, or the lowest mineable coal seam, whichever is lower.

If the total depth of the well is less than 4,000 feet, the operator shall completely clean out the well from the surface to at least 200 feet below the coal seam to be mined, unless the District Manager requires cleaning to a greater depth based on his judgment as to what is required due to the geological strata, or due to the pressure within the well. The operator shall provide the District Manager with all information it possesses concerning the geological nature of the strata and the pressure of the well. If the total depth of the well is 4,000 feet, or greater, the operator shall completely clean out the well from the surface to at least 400 feet below the coal seam to be mined. Wells of this greater depth are under greater pressure, so the 400 feet requirement provides greater protection for miners. The operator shall make a diligent effort to remove all material from the entire diameter of the well, wall to wall. If the total depth of the well is unknown and there is no historical information, the mine operator must contact the District Manager before proceeding.

Where active wells which are no longer producing are being cleaned and prepared subject to this order, the operator must: 1) attempt to remove all of the casing using a diligent effort, and comply with all other applicable provisions in this order, or 2) if the casing cannot be removed from the total depth, must be filled with cement from the lowest possible depth to 200 feet below the seam to be mined or lowest mineable coal seam, whichever is lower for wells less than 4,000′, or 400 feet below the seam to be mined or lowest mineable coal seam, whichever is lower, for wells 4,000′ or greater, and the other applicable provisions in this order still apply, or 3) if the casing cannot be removed it shall be perforated from 200 feet below the coal seam to be mined, or lowest mineable seam, whichever is lower, or 400 feet below the seam to be mined or lowest mineable coal seam, whichever is lower, for wells 4,000′ or greater, and the annuli shall be cemented or otherwise filled, and the other applicable provisions in this order still apply.

(2) The operator shall prepare down-hole logs for each well. Logs shall consist of a caliper survey, a bond log if appropriate, a deviation survey, and a gamma survey for determining the top, bottom, and thickness of all coal seams down to the coal seam to be mined, or the lowest mineable coal seam, whichever is lower, potential hydrocarbon producing strata and the location of any existing bridge plug. In addition, a journal shall be maintained describing the depth of each material encountered; the nature of each material encountered; bit size and type used to drill each portion of the hole; length and type of each material used to plug the well; length of casing(s) removed, perforated or ripped or left in place; any sections where casing was cut or milled; and other pertinent information concerning cleaning and sealing the well. Invoices, work-orders, and other records relating to all work on the well shall be maintained as part of this journal and provided to MSHA upon request.

(3) When cleaning out the well as provided for in subparagraph (a)(1), the operator shall make a diligent effort to remove all of the casing in the well. Thereafter, the well should be plugged to the attainable bottom, at least 200 feet below the coal seam to be mined or lowest mineable seam, whichever is lower, by pumping expanding cement slurry and pressurizing to at least 200 psi. If the casing cannot be removed, it must be cut, milled, perforated or ripped at sufficient intervals to facilitate the removal of any remaining casing in the coal seam by the mining equipment. Any casing which remains shall be perforated or ripped to permit the injection of cement into voids within and around the well. All casing remaining at the coal seam to be mined shall be perforated or ripped at least every 5 feet from 10 feet below the coal seam to 10 feet above the coal seam.

Perforations or rips are required at least every 50 feet from 200 feet (400 feet if the total well depth is 4,000 feet or greater) below the base of the lowest mineable coal seam up to 100 feet above the uppermost mineable coal seam. For perforations in the Pittsburgh Seam, see Appendix A. The mine operator must take appropriate steps to ensure that the annulus between the casing and the well walls are filled with expanding (minimum 0.5% expansion upon setting) cement and contain no voids.

Jet/sand cutting is one method for ripping or perforating casing with three or more strings of casing in the Pittsburgh coal seam in preparation for mining. This method uses compressed nitrogen gas and sand to cut the well casings as outlined in Appendix A. On active wells cuts start at 200' above the bottom of the casing at 200' intervals, to 200' below the bottom of the Pittsburgh coal seam where Appendix A outlines cut interval minimums.

If it is not possible to remove all of the casing, the operator shall notify the District Manager before any other work is performed. If the well cannot be cleaned out or the casing removed, the operator shall prepare the well as described from the surface to at least 200 feet below the base of

the lowest mineable coal seam for wells less than 4000 feet in depth and 400 feet below the lowest mineable coal seam for wells 4000 feet or greater, unless the District Manager requires cleaning out and removal of casing to a greater depth based on his judgement as to what is required due to geological strata, or due to the pressure within the well.

If the operator, using a casing bond log, can demonstrate to the satisfaction of the District Manager that all annuli in the well are already adequately sealed with cement, then the operator will not be required to perforate or rip the casing for that particular well. When multiple casing and tubing strings are present in the coal horizon(s), any casing which remains shall be ripped or perforated and filled with expanding cement as indicated above. An acceptable casing bond log for each casing and tubing string is needed if used in lieu of ripping or perforating multiple strings.

(4) If the District Manager concludes that the completely cleaned-out well is emitting excessive amounts of gas, the operator must place a mechanical bridge plug in the well.

It must be placed in a competent stratum at least 200 feet (400 feet if the total well depth is 4,000 feet or greater) below the base of the lowest mineable coal seam, but above the top of the uppermost hydrocarbon-producing stratum, unless the District Manager requires a greater distance based on his judgment that it is required due to the geological strata, or due to the pressure within the well. The operator shall provide the District Manager with all information it possesses concerning the geological nature of the strata and the pressure of the well. If it is not possible to set a mechanical bridge plug, an appropriately sized packer may be used. The mine operator shall document what has been done to "kill the well" and plug the hydrocarbon producing strata.

(5) If the upper-most hydrocarbon-producing stratum is within 300 feet of the base of the coal seam to be mined, or lowest mineable seam, whichever is lower, the operator shall properly place mechanical bridge plugs as described in subparagraph (a)(4) to isolate the hydrocarbon-producing stratum from the expanding cement plug.

Nevertheless, the operator shall place a minimum of 200 feet (400 feet if the total well depth is 4,000 feet or greater) of expanding cement below the coal seam to be mined, or lowest mineable seam, whichever is lower, unless the District Manager requires a greater distance based on his judgment that it is required due to the geological strata, or due to the pressure within the well.

### b. MANDATORY PROCEDURES FOR PLUGGING OR RE-PLUGGING OIL OR GAS WELLS TO THE SURFACE

After completely cleaning out the well as specified in paragraph 2(a) above, the following procedures shall be used to plug or re-plug wells:

- (1) The operator shall pump expanding cement slurry down the well to form a plug which runs from at least 200 feet (400 feet if the total well depth is 4,000 feet or greater) below the base of the coal seam to be mined, or lowest mineable seam, whichever is lower, (or lower if required by the District Manager based on his judgment that a lower depth is required due to the geological strata, or due to the pressure within the well) to the surface. The expanding cement will be placed in the well under a pressure of at least 200 pounds per square inch. Portland cement or a lightweight cement mixture may be used to fill the area from 100 feet above the top of the uppermost mineable coal seam (or higher if required by the District Manager based on his judgment that a higher distance is required due to the geological strata, or due to the pressure within the well) to the surface.
- (2) The operator shall embed steel turnings or other small magnetic particles in the top of the cement near the surface to serve as a permanent magnetic monument of the well. In the alternative, a 4-inch or larger diameter casing, set in cement, shall extend at least 36 inches above the ground level with the API well number engraved or welded on the casing. When the hole cannot be marked with a physical monument (e.g. prime farmland), high-resolution GPS coordinates (one-half meter resolution) are required.

### c. MANDATORY PROCEDURES FOR PLUGGING OR RE-PLUGGING OIL AND GAS WELLS FOR USE AS DEGASIFICATION WELLS

After completely cleaning out the well as specified in paragraph 2(a) above, the following procedures shall be utilized when plugging or re-plugging wells that are to be used as degasification wells:

(1) The operator shall set a cement plug in the well by pumping an expanding cement slurry down the tubing to provide at least 200 feet (400 feet if the total well depth is 4,000 feet or greater) of expanding cement below the coal seam to be mined, or lowest mineable seam, whichever is lower, unless the District Manager requires a greater depth based on his judgment that a greater depth is required due to the geological strata, or due to the pressure within the well. The expanding cement will be placed in the well under a pressure of at least 200 pounds per square inch. The top of the expanding cement shall extend at least 50

feet above the top of the coal seam being mined, unless the District Manager requires a greater distance based on his judgment that a greater distance is required due to the geological strata, or due to the pressure within the well.

- (2) The operator shall securely grout into the bedrock of the upper portion of the degasification well a suitable casing in order to protect it. The remainder of this well may be cased or uncased.
- (3) The operator shall fit the top of the degasification casing with a wellhead equipped as required by the District Manager in the approved ventilation plan. Such equipment may include check valves, shut-in valves, sampling ports, flame arrestor equipment, and security fencing.
- (4) Operation of the degasification well shall be addressed in the approved ventilation plan. This may include periodic tests of methane levels and limits on the minimum methane concentrations that may be extracted.
- (5) After the area of the coal mine that is degassed by a well is sealed or the coal mine is abandoned, the operator must plug all degasification wells using the following procedures:
  - (i) The operator shall insert a tube to the bottom of the well or, if not possible, to within 100 feet above the coal seam being mined. Any blockage must be removed to ensure that the tube can be inserted to this depth.
  - (ii) The operator shall set a cement plug in the well by pumping Portland cement or a lightweight cement mixture down the tubing until the well is filled to the surface.
  - (iii) The operator shall embed steel turnings or other small magnetic particles in the top of the cement near the surface to serve as a permanent magnetic monument of the well. In the alternative, a 4inch or larger casing, set in cement, shall extend at least 36 inches above the ground level with the API well number engraved or welded on the casing.
  - (iv) This provision does not apply to traditional degasification holes which have not intersected the seam to be mined, have not commercially produced gas and have no API number.
- d. <u>MANDATORY ALTERNATIVE PROCEDURES FOR PREPARING AND PLUGGING OR RE-PLUGGING OIL OR GAS WELLS</u>

The following provisions apply to all wells which the operator determines, and with which the MSHA District Manager agrees, cannot be completely cleaned out due to damage to the well caused by subsidence, caving, or other factors.

- (1) The operator shall drill a hole adjacent and parallel to the well, to a depth of at least 200 feet (400 feet if the total well depth is 4,000 feet or greater) below the coal seam to be mined, or lowest mineable seam, whichever is lower, unless the District Manager requires a greater depth based on his judgment that a greater depth is required due to the geological strata, or due to the pressure within the well.
- (2) The operator shall use a geophysical sensing device to locate any casing which may remain in the well.
- (3) If the well contains casing(s), the operator shall drill into the well from the parallel hole. From 10 feet below the coal seam to 10 feet above the coal seam, the operator shall perforate or rip all casings at least every 5 feet. Beyond this distance, the operator shall perforate or rip at least every 50 feet from at least 200 feet (400 feet if the total well depth is 4,000 feet or greater) below the base of the coal seam to be mined, or lowest mineable seam, whichever is lower, up to 100 feet above the seam being mined, unless the District Manager requires a greater distance based on his judgment that a greater distance is required due to the geological strata, or due to the pressure within the well. The diagram shown in Appendix A is representative of the locations of the perforations or ripping that must be done.

The operator shall fill the annulus between the casings and between the casings and the well wall with expanding (minimum 0.5% expansion upon setting) cement, and shall ensure that these areas contain no voids. If the operator, using a casing bond log, can demonstrate to the satisfaction of the District Manager that the annulus of the well is adequately sealed with cement, then the operator will not be required to perforate or rip the casing for that particular well, or fill these areas with cement. When multiple casing and tubing strings are present in the coal horizon(s), any casing which remains shall be ripped or perforated and filled with expanding cement as indicated above. An acceptable casing bond log for each casing and tubing string is needed if used in lieu of ripping or perforating multiple strings.

(4) Where the operator determines, and the District Manager agrees, that

there is insufficient casing in the well to allow the method outlined in subparagraph (d)(3) to be used, then the operator shall use a horizontal hydraulic fracturing technique to intercept the original well. From at least 200 feet (400 feet if the total well depth is 4,000 feet or greater) below the base of the coal seam to be mined, or lowest mineable seam, whichever is lower, to a point at least 50 feet above the seam being mined, the operator shall fracture in at least six places at intervals to be agreed upon by the operator and the District Manager after considering the geological strata and the pressure within the well. The operator shall then pump expanding cement into the fractured well in sufficient quantities and in a manner which fills all intercepted voids.

- (5) The operator shall prepare down-hole logs for each well. Logs shall consist of a caliper survey, a bond log if applicable, a deviation survey, and a gamma log for determining the top, bottom, and thickness of all coal seams down to the coal seam to be mined, or lowest mineable seam, whichever is lower, potential hydrocarbon producing strata and the location of any existing bridge plug. The operator may obtain the logs from the adjacent hole rather than the well if the condition of the well makes it impractical to insert the equipment necessary to obtain the log.
- (6) A journal shall be maintained describing the depth of each material encountered; the nature of each material encountered; bit size and type used to drill each portion of the hole; length and type of each material used to plug the well; length of casing(s) removed, perforated or ripped or left in place; any sections where casing was cut or milled; and other pertinent information concerning sealing the well. Invoices, work-orders, and other records relating to all work on the well shall be maintained as part of this journal and provided to MSHA upon request.
- (7) After the operator has plugged the well as described in subparagraphs (d)(3) and/or (d)(4), the operator shall plug the adjacent hole, from the bottom to the surface, with Portland cement or a lightweight cement mixture.

The operator shall embed steel turnings or other small magnetic particles in the top of the cement near the surface to serve as a permanent magnetic monument of the well. In the alternative, a 4-inch or larger casing, set in cement, shall extend at least 36 inches above the ground level.

A combination of the methods outlined in subparagraphs (d)(3) and (d)(4) may have to be used in a single well, depending upon the conditions of the hole and the presence of casings. The operator and the District Manager shall discuss the nature of each hole. The District Manager may

require that more than one method be utilized. The mine operator may submit an alternative plan to the District Manager for approval to use different methods to address wells that cannot be completely cleaned out. The District Manager may require additional documentation and certification by a registered petroleum engineer to support the proposed alternative methods.

### 3. MANDATORY PROCEDURES WHEN MINING WITHIN A 100-FOOT DIAMETER BARRIER AROUND WELL

- a. A representative of the operator, a representative of the miners, the appropriate State agency, or the MSHA District Manager may request that a conference be conducted prior to intersecting any plugged or re-plugged well. Upon receipt of any such request, the District Manager shall schedule such a conference. The party requesting the conference shall notify all other parties listed above within a reasonable time prior to the conference to provide opportunity for participation. The purpose of the conference shall be to review, evaluate, and accommodate any abnormal or unusual circumstance related to the condition of the well or surrounding strata when such conditions are encountered.
- b. The operator shall intersect a well on a shift approved by the District Manager. The operator shall notify the District Manager and the miners' representative in sufficient time prior to intersecting a well in order to provide an opportunity to have representatives present.
- c. When using continuous mining methods, the operator shall install drivage sights at the last open crosscut near the place to be mined to ensure intersection of the well. The drivage sites shall not be more than 50 feet from the well. When using longwall-mining methods, distance markers shall be installed on 5-foot centers for a distance of 50 feet in advance of the well in the headgate entry and in the tailgate entry.
- d. The operator shall ensure that fire-fighting equipment including fire extinguishers, rock dust, and sufficient fire hose to reach the working face area of the well intersection (when either the conventional or continuous mining method is used) is available and operable during all well intersections. The fire hose shall be located in the last open crosscut of the entry or room. The operator shall maintain the water line to the belt conveyor tailpiece along with a sufficient amount of fire hose to reach the farthest point of penetration on the section. When the longwall mining method is used, a hose to the longwall water supply is sufficient.

- e. The operator shall ensure that sufficient supplies of roof support and ventilation materials shall be available and located at the last open crosscut. In addition, emergency plugs and suitable sealing materials shall be available in the immediate area of the well intersection.
- f. On the shift prior to intersecting the well, the operator shall service all equipment and check it for permissibility. Water sprays, water pressures, and water flow rates used for dust and spark suppression shall be examined and any deficiencies corrected.
- g. The operator shall calibrate the methane monitor(s) on the longwall, continuous mining machine, or cutting machine and loading machine on the shift prior to intersecting the well.
- h. When mining is in progress, the operator shall perform tests for methane with a handheld methane detector at least every 10 minutes from the time that mining with the continuous mining machine or longwall face is within 30 feet of the well until the well is intersected. During the actual cutting process, no individual shall be allowed on the return side until the well intersection has been completed, and the area has been examined and declared safe. All workplace examinations on the return side of the shearer will be conducted while the shearer is idle. The operator's most current Approved Ventilation Plan will be followed at all times unless the District Manager deems a greater air velocity for the intersect is necessary.
- i. When using continuous or conventional mining methods, the working place shall be free from accumulations of coal dust and coal spillages, and rock dust shall be placed on the roof, rib, and floor to within 20 feet of the face when intersecting the well. On longwall sections, rock dusting shall be conducted and placed on the roof, rib, and floor up to both the headgate and tailgate gob.
- j. When the well is intersected, the operator shall de-energize all equipment, and thoroughly examine and determine the area to be safe before permitting mining to resume.
- k. After a well has been intersected and the working place determined to be safe, mining shall continue inby the well a sufficient distance to permit adequate ventilation around the area of the well.
- If the casing is cut or milled at the coal seam level, the use of torches should not be necessary. However, in rare instances, torches may be used for inadequately or inaccurately cut or milled casings. No open flame shall be permitted in the area until adequate ventilation has been

established around the well bore and methane levels of less than 1.0% are present in all areas that will be exposed to flames and sparks from the torch. The operator shall apply a thick layer of rock dust to the roof, face, floor, ribs and any exposed coal within 20 feet of the casing prior to the use of torches.

- m. Non-sparking (brass) tools will be available and will be used exclusively to expose and examine cased wells.
- n. No person shall be permitted in the area of the well intersection except those actually engaged in the operation, including company personnel, representatives of the miners, personnel from MSHA, and personnel from the appropriate State agency.
- o. The operator shall alert all personnel in the mine to the planned intersection of the well prior to their going underground if the planned intersection is to occur during their shift. This warning shall be repeated for all shifts until the well has been mined through.
- p. The well intersection shall be under the direct supervision of a certified individual. Instructions concerning the well intersection shall be issued only by the certified individual in charge.
- q. If the mine operator cannot find the well in the longwall panel or if a development section misses the anticipated intersection, the operator shall cease mining to examine for hazardous conditions at the projected location of the well, notify the District Manager, and take reasonable measures to locate the well, including visual observation/inspection or through survey data. Mining may resume if the well is located and no hazardous conditions exist. If the well cannot be located, the mine operator shall work with District Manager to resolve any issues before mining resumes.
- r. The provisions of this Order do not impair the authority of representatives of MSHA to interrupt or halt the well intersection, and to issue a withdrawal order, when they deem it necessary for the safety of the miners. MSHA may order an interruption or cessation of the well intersection and/or a withdrawal of personnel by issuing either a verbal or written order to that effect to a representative of the operator, which order shall include the basis for the order. Operations in the affected area of the mine may not resume until a representative of MSHA permits resumption. The mine operator and miners shall comply with verbal or

- written MSHA orders immediately. All verbal orders shall be committed to writing within a reasonable time as conditions permit.
- s. A copy of this Order shall be maintained at the mine and be available to the miners.
- t. If the well is not plugged to the total depth of all minable coal seams identified in the core hole logs, any coal seams beneath the lowest plug will remain subject to the barrier requirements of 30 C.F.R. § 75.1700, should those coal seams be developed in the future.
- u. All necessary safety precautions and safe practices according to Industry Standards, required by MSHA regulations and State regulatory agencies having jurisdiction over the plugging site will be followed to provide the upmost protection to the miners involved in the process.
- v. All miners involved in the plugging or re-plugging operations will be trained on the contents of this Petition prior to starting the process and a copy of this Petition will be posted at the well site until the plugging or replugging has been completed.
- w. Mechanical bridge plugs should incorporate the best available technologies that are either required or recognized by the State regulatory agency and/or oil and gas industry.
- x. Within 30 days after this Order becomes final, the operator shall submit proposed revisions for its approved 30 C.F.R. Part 48 training plan to the District Manager. These proposed revisions shall include initial and refresher training on compliance with the terms and conditions stated in the Order. The operator shall provide all miners involved in well intersection with training on the requirements of this Order prior to mining within 150 feet of the next well intended to be mined through.
- y. The responsible person required under 30 C.F.R. § 75.1501 Emergency Evacuations, is responsible for well intersection emergencies. The well intersection procedures should be reviewed by the responsible person prior to any planned intersection.
- z. Within 30 days after this Order becomes final, the operator shall submit proposed revisions for its approved mine emergency evacuation and firefighting program of instruction required under 30 C.F.R § 75.1502. The operator will revise the program of instruction to include the hazards and evacuation procedures to be used for well intersections. All

underground miners will be trained in this revised plan within 30 days of submittal.

SUBJECT TO THE ABOVE TERMS AND CONDITIONS, and under the authority delegated by the Secretary of Labor to the Administrator for Coal Mine Safety and Health, and under § 101(c) of the Federal Mine Safety and Health Act of 1977, 30 U.S.C. § 811(c), and 30 C.F.R. Part 44, a modification of the application of 30 C.F.R. § 75.1700 at The Harrison County Coal Company's Harrison County Mine is hereby **GRANTED**.

#### **DISTRIBUTION**

Winfield Wilson
Office of the Solicitor, U.S. Dept. of Labor
201 12th St S, Suite 401
Arlington, VA 22202

Christopher D. Pence Hardy Pence PLLC 500 Lee Street East, Suite 701 Charleston, WV 25301

Stephen Gigliotti
Coal Mine Safety & Health, Safety Division
Mine Safety and Health Administration, U.S. Dept. of Labor
201 12th St S, Suite 401
Arlington, VA 22202

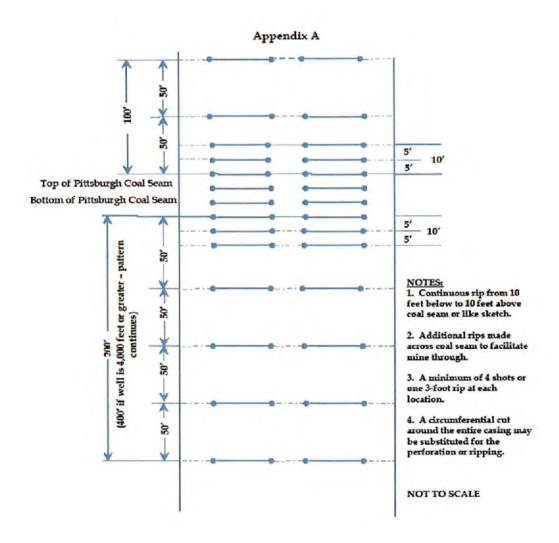
Sheila McConnell
Office of Standards Regulations and Variances
Mine Safety and Health Administration, U.S. Dept. of Labor
201 12th St S, Suite 401
Arlington, VA 22202

David Roddy Harrison County Coal Company 1 Bridge Street Monongali, WV 26554

Greg J. Norman, Director
West Virginia Office of Miners' Health Safety & Training
#7 Players Club Dr. Suite 2
Charleston WV 25311

Todd Toothman UMWA Representative, Harrison County Coal Mine 53 Casey Lane Metz, West Virginia 26585

David Hollis UMWA Representative, Harrison County Coal Mine P. O. Box 362 Pursglove, WV 26546





Select County:	(103) Wetzel	*	Select datatypes:	Check All)	
Enter Permit #:	01041		Location	Production Stratigraphy	☑ Plugging ☑ Sample
Get Data	Reset		Owner/Completion Pay/Show/Water	Logs	Bim Hole Loc

Table Descriptions
County Code Translations
Permit-Numbering Series Usage Notes Contact Information

WV Geological & Economic Survey:

Well: County = 103 Permit = 01041

Report Time: Monday, September 20, 2021 12:32:15 PM

Location Information: View Map

API COUNTY PERMIT TAX DISTRICT QUAD\_75 QUAD\_15 LAT\_DD LON\_DD UTME UTMN
4710301041 Wetzel 1041 unknown unknown unknown

There is no Bottom Hole Location data for this well

Owner Information:

API CMP\_DT SUFFIX STATUS SURFACE\_OWNER WELL\_NUM CO\_NUM LEASE LEASE\_NUM MINERAL\_OWN OPERATOR\_AT\_COMPLETION PROP\_VD PROP\_TRGT\_FM TFM\_EST\_PR
4710301041 44- Original Loc Completed 1D Morgan 40 Pennzoil Company

Completion Information:

API CMP\_DT SPUD\_DT ELEV DATUM FIELD DEEPEST\_FM DEEPEST\_FMT INITIAL\_CLASS FINAL\_CLASS TYPE 4710301041 4-4- 4-4- 4-4- Unclassified unclassified unclassified not available. CMP\_MTHD TVD TMD NEW\_FTG KOD G\_BEF G\_AFT O\_BEF

There is no Pay data for this well

API	PRODUCING OPERATOR	PRD YEAR	ANN GAS	JAN	FEB	MAR	APR	MAY	JUN	JUL	AUG	SEP	OCT	NOA	DCM
4710301041	Fennzoll Company	1981	0	0	0	0	0	0	0	0	0	0	0	0	
4710301041	Fennzoll Company	1982	22	0	0	0	0	0	0	0	0	0	0	0	
4710301041	Pennzoil Company	1983	0	0	0	0	0	D	0	0	0	0	0	0	
4710301041	Pennzoil Company	1984	0	0	0	0	0	0	0	D	0	0	0	0	
4710301041	Pennzoil Products Company	1989	1,629	136	90	150	161	197	136	120		118	157	115	101
4710301041	Pennzoll Products Company	1990	843	110	44	55	87	92	33	49	21	0	98	116	138
4710301041	Pennzoil Products Company	1991	820	111	52	61	45	34	62	42	37	84	100	101	91
4710301041	Pennzoil Products Company	1992	1,734	64	76	47	115	79	300	142	194	99	191	205	222
4710301041	Pennzoil Products Company	1993	1,463	167	94	95	133	140	75	126		149	154	127	111
4710301041	Pennzoil Products Company	1994	464	77	14	24	0	98	61	79		31	0	23	
4710301041	Pennzoil Products Company	1995	470	0	0	58	0	41	128	126	76	41	0	0	
4710301041	Pennzoll Products Company	1996	312	51	0	0	0	0	25	0	61	91	66	16	
4710301041	Pennzoil Products Company	1997	84	0	0	0	0	0	8	17	39	20	0	0	
4710301041	Pennzoil Products Company	1998	231	0	0	0	3	0	34	34			83	15	
4710301041	Pennzoll Products Company	1999	0	0	0	0	0	0	0	0			0	0	
4710301041	East Resources, Inc.	2000	0	0	0	U	0	0	0	0	0	0	0	0	
4710301041	East Resources, Inc.	2001	0	0	0	0	0	0	0	0	0	0	0	0	
4710301041	East Resources, Inc.	2002	0	0	0	0	0	0	0	0			0	0	
4710301041	East Resources, Inc.	2003	0	0	0	0	0	0	0	0			0	0	
4710301041	East Resources, Inc.	2004	0	0	0	0	0	0	0	0			0	0	
4710301041	East Resources, Inc.	2005	12	0	0	0	0	3	9	0			0	0	
4710301041	East Resources, Inc.	2006	0	0	0	0	0	0	0	0	0	0	0	0	
4710301041	East Resources, Inc.	2007	0	0	0	0	0	0	0	0		0	0	0	
4710301041	East Resources, Inc.	2008	241	0	0	0	0	0	0	. 0	165	76	. 0	0	
4710301041	East Resources, Inc.	2010	39	0	0	0	0	0	39	0	0	0	0	0	
4710301041	East Resources, Inc.	2011	201	37	50	17	25	12	4	0		8	4	18	
4710301041	HG Energy, LLC	2012	153	25	24	23	16	0	15	. 0			8	13	11
4710301041	HG Energy, LLC	2013	60	5	5	5	5	5	5	5	5	5	5	5	
4710301041	HG Energy, LLC	2014	. 0	0	0	0	0	0	. 0			0	0		
1710301041	Ascent Resources - Marcellus LLC	2015	0	0	0	0	0	0	0		0	0	0	0	. 14
1710301041	Ascent Resources - Marcellus LLC	2017	0	0	0	0	0	0	0	0	0	0	0	0	1
4710301041	Tribune Resources, LLC	2018	0	0	0	0	0	0	0	0	. 0	0	0	0	
4710301041	Tribune Resources, LLC	2019	0	0	0	0	0	0	0	0	0	0	. 0	0	
	Tribune Resources, LLC	2020		. 0	0	0	0	0	0	0	0	0	. 0	0	

API	PRODUCING_OPERATOR	PRD_YEAR		JAN	FEB	MAR	APR	MAY	JUN	JUL	AUG	SEP	OCT	NOV	DCM
	Pennzoil Company	1981	238	0	0	0	0	0	0	0	0	0	0	0	
	Pennzoil Company	1982	159	0	0	0	0	0	0	0	0	0	0	.0	
4710301041	Pennzoil Company	1983	175	0	0	0	0	0	0	0	0	0	0	0	
4710301041	Pennzoil Company	1984	373	0	0	0	0	0	0	0	0	0	0	0	
4710301041	Pennzoil Products Company	1989	1,370	113	105	113	106	125	118	126	117	106	121	108	112
	Pennzoil Products Company	1990	1,325	123	77	118	108	95	137	129	122	114	108	97	97
4710301041	Pennzoil Products Company	1991	1,003	91	76	79	106	98	73	94	73	87	81	60	8
	Pennzoil Products Company	1992	1,197	144	91	142	126	103	88	92	96	92	78	81	6
	Pennzoil Products Company	1993	935	59	90	85	89	83	65	79	90	78	63	71	8
	Pennzoil Products Company	1994	851	48	69	76	68	74	96	74	72	66	65	72	7
4710301041	Pennzoil Products Company	1995	465	55	56	.55	57	63	70	31	0	0	0	15	6
4710301041	Pennzoil Products Company	1996	680	7.5	66	60	67	68	73	30	60	58	65	58	1
4710301041	Pennzoil Products Company	1997	312	30	20	12	59	82	46	52	11	0	0	0	Q. 1
4710301041	Pennzoil Products Company	1998	303	5	63	40	38	19	35	39	56	8	0	0	
1710301041	Pennzoil Products Company	1999	0	0	0	0	0	0	0	0	0	0	. 0	0	
4710301041	East Resources, Inc.	2000	0	0	0	0	0	0	0	0	0	0	0	0	
4710301041	East Resources, Inc.	2001	0	.0	0	0	0	0	0	0	0	0	0	0	
	East Resources, Inc.	2002	78	0	0	0	0	0	0	0	18	7	29	19	
4710301041	East Resources, Inc.	2003	118	6	0	5	16	27	21	13	8	10	12	0	
4710301041	East Resources, Inc.	2004	79	0	0	0	44	15	15	5	0	0	0	0	
4710301041	East Resources, Inc.	2005	0	0	0	0	0	0	0	0	0	0	0	0	
	East Resources, Inc.	2006	0	0	0	0	0	0	0	0	0	0	0	0	
4710301041	East Resources, Inc.	2007	0	0	0	0	0	0	0	0	0	0	0	0	
	East Resources, Inc.	2008	0	0	0	0	0	0	0	0	0	0	0	0	
	East Resources, Inc.	2010	0	0	0	0	0	0	0	0	0	0	0	0	00
4710301041	East Resources, Inc.	2011	0	0	0	0	0	0	0	0	. 0	0	0	0	
	HG Energy, LLC	2012	0	0	0	0	0	0	0	0	0	0	0	.0	7.73
	HG Energy, LLC	2013	0	0	0	0	0	0	0	0	0	0	0	0	
	HG Energy, LLC	2014	0	0	0	0	0	0	0	0	0	0	0	0	
	Ascent Resources - Marcellus LLC	2015	0	0	0	0	0	0	0	0	0	0	0	0	
	Ascent Resources - Marcellus LLC	2017	0	0											
	Tribune Resources, LLC	2018	0	0	0	0	0	. 0	- 0	0	0	0	0	0	
4710301041	Tribune Resources, LLC	2019	0	0	0	0	0	0	0	0	0	0	0	0	
4710301041	Tribune Resources, LLC	2020	0	0	0	0	0	0	0	0	0	0	0	0	

	NGL Information: (Volumes in	n Bbl) S	ome opera	ators	may	nave	repo	red r	NOL I	inge	CII				
API	PRODUCING_OPERATOR	PRD_YEAR	ANN_NGL	JAN	FEB	MAR	APR	MAY	JUN	JUL	AUG	SEP	OCT	NOV	DCM
4710301041	HG Energy, LLC	2013	0	0	0	0	D	0	0	0	D	D	0	0	0
4710301041	HG Energy, LLC	2014	0	0	0	. 0	0	0	0	0	0	. 0	0	0	. 0
4710301041	Ascent Resources - Marcellus LLC	2015	0	0	. 0	0	0	0	0	0	0	. 0	. 0	0	. 0
4710301041	Tribune Resources, LLC	2018	0	0	0	0	0	0	0	0	0	0	. 0	0	0
4710301041	Tribune Resources, LLC	2019	0	0	0	. 0	0	0	0	0	0	0	0	0	0
	Tribune Resources, LLC	2020	0	0	0	0	0	0	0	0	0	0	- 0	0	0

API	PRODUCING OPERATOR	DDD VEAD	illons)	1036	cen	MAD	Ann	****	******	****	1110	CEN		11417	
	PRODUCING_OPERATOR	PRU TEAR	WHIR AATE	JAN	FEB	MAK	APK	MAT	JUN	JUL	AUG	SEP	OCT	NOV	DCM
4710301041	Tribune Resources, LLC	201B	. 0	0	0	0	0	0	0	0	0	0	0	0	
4710301041	Tribune Resources, LLC	2019	0	0	0	0	0	0	0	0	0	0	0	D	
4710301041	Tribune Resources, LLC	2020	0	0	0	- 0	D	- 0	0	0	0	. 0	0	n	

Harrison Coal Company 1016

WW-4A Revised 6-07

1) Date:	AUGUST 18, 2	021		
2) Operator's Well Number	er			
-	7323			_
3) API Well No.: 47 -	103		01041	

## STATE OF WEST VIRGINIA DEPARTMENT OF ENVIRONMENTAL PROTECTION, OFFICE OF OIL AND GAS NOTICE OF APPLICATION TO PLUG AND ABANDON A WELL

(a) Name	WALTER K. & CHRISTINA	L. EINSMINGER	Name	WEST VIRGINIA LAND I	RESOURCES INC.
Address	8 CRESTVIEW CT		Address	1 BRIDGE STREET	The state of the s
21441000	BLOOMINGDALE, OH 439	010	_ nduress	MONONGAH, WV 26554	1
(b) Name			(b) Coal Ow	ner(s) with Declara	
Address			Name	ner(s) with Deciara	ition
11441000			Address	-	
	-		_ Address	-	
(c) Name			Name		
Address			Address		
11441000			- Address		
T	COMMUNICIPIE				
Inspector	BRYAN HARRIS			see with Declaratio	n
Address	P.O. BOX 157		_ Name		
m-1 1	VOLGA, WV 26238		Address		
Telephone	(304) 553-6087		_		
well		oandon a Well on I order; and		sets out the parties inv	olved in the work and describes t
(1) The well (2) The The reason However, Take notic accompan Protection the Applic	application to Plug and Alits and the plugging work plat (surveyor's map) show you received these document you are not required to take any e that under Chapter 22-6 of thing documents for a permit to with respect to the well at the	pandon a Well on I order; and ring the well location is is that you have rig y action at all. he West Virginia Cod plug and abandon a vi- location described of mailed by registered	this regarding the application, the undersigned well of well with the Chief of the in the attached Application or certified mail or deli-	operator proposes to file or Office of Oil and Gas, We n and depicted on the attac	olved in the work and describes t d in the instructions on the reverses si has filed this Notice and Application a set Virginia Department of Environment shed Form WW-6. Copies of this Notion(s) named above (or by publication
(1) The well (2) The The reason However, Take notic accompan Protection the Applic	application to Plug and Alits and the plugging work plat (surveyor's map) show a you received these document you are not required to take any e that under Chapter 22-6 of the wing documents for a permit to with respect to the well at the ation, and the plat have been	pandon a Well on I order; and ring the well location is is that you have rig y action at all. he West Virginia Cod plug and abandon a vi- location described of mailed by registered	this regarding the application, the undersigned well of well with the Chief of the in the attached Application or certified mail or deli-	operator proposes to file or Office of Oil and Gas, We n and depicted on the attac	d in the instructions on the reverses si has filed this Notice and Application a sst Virginia Department of Environmen shed Form WW-6. Copies of this Noti
(1) The well (2) The The reason However, Take notic accompan Protection the Applic	application to Plug and Alits and the plugging work plat (surveyor's map) show a you received these document you are not required to take any e that under Chapter 22-6 of the wing documents for a permit to with respect to the well at the ation, and the plat have been	pandon a Well on I order; and ring the well location is is that you have right vaction at all. the West Virginia Cod- plug and abandon a vallocation described on mailed by registered	the interpretation on Form WW-6.  In the undersigned well of the well with the Chief of the inthe attached Application or certified mail or delivity to the Chief.	operator proposes to file or Office of Oil and Gas, We in and depicted on the attac vered by hand to the person	d in the instructions on the reverses si has filed this Notice and Application a sst Virginia Department of Environmen shed Form WW-6. Copies of this Noti
(1) The well (2) The The reason However, Take notic accompan Protection the Applic	application to Plug and Alits and the plugging work plat (surveyor's map) show a you received these document you are not required to take any e that under Chapter 22-6 of the wing documents for a permit to with respect to the well at the ation, and the plat have been	pandon a Well on It order; and sing the well location is is that you have right action at all. The West Virginia Code plug and abandon a vilocation described or mailed by registered by of mailing or deliver Well Operator	this regarding the application, the undersigned well of well with the Chief of the in the attached Application or certified mail or deli-	operator proposes to file or Office of Oil and Gas, We in and depicted on the attac vered by hand to the person	d in the instructions on the reverses sin has filed this Notice and Application a set Virginia Department of Environment shed Form WW-6. Copies of this Noti on(s) named above (or by publication
(1) The well (2) The The reason However, Take notic accompan Protection the Applic certain circ	application to Plug and Alits and the plugging work plat (surveyor's map) show you received these document you are not required to take any e that under Chapter 22-6 of thing documents for a permit to with respect to the well at the ation, and the plat have been numstances on or before the da	pandon a Well on I order; and ing the well location is is that you have rig action at all. The West Virginia Cod plug and abandon a vilocation described or mailed by registered by of mailing or deliver Well Operator By:	this regarding the application, the undersigned well of well with the Chief of the attached Application or certified mail or delicity to the Chief.  WEST VIRGINIA LAND	operator proposes to file or Office of Oil and Gas, We in and depicted on the attac vered by hand to the person	has filed this Notice and Application a st Virginia Department of Environmenthed Form WW-6. Copies of this Notion(s) named above (or by publication RECEIVED Office of Olf and Gas
(1) The well (2) The The reason However, Take notic accompan Protection the Applic certain circ	application to Plug and Alits and the plugging work plat (surveyor's map) show a you received these document you are not required to take any e that under Chapter 22-6 of the wing documents for a permit to with respect to the well at the ation, and the plat have been	pandon a Well on I order; and sing the well location at all. The West Virginia Cod plug and abandon a vilocation described or mailed by registered to of mailing or deliver Well Operator By:  Its:	this regarding the application, the undersigned well of well with the Chief of the attached Application or certified mail or delicity to the Chief.  WEST VIRGINIA LAND DAVID RODDY  PROJECT ENGINEER	operator proposes to file or Office of Oil and Gas, We in and depicted on the attac vered by hand to the person	d in the instructions on the reverses sints of this Notice and Application a lest Virginia Department of Environment ched Form WW-6. Copies of this Notion(s) named above (or by publication RECEIVED
(1) The well (2) The The reason However, Take notic accompan Protection the Applic certain circ	application to Plug and Alits and the plugging work plat (aurveyor's map) show a you received these document you are not required to take any e that under Chapter 22-6 of the wing documents for a permit to with respect to the well at the ation, and the plat have been constanted in or	pandon a Well on I order; and ing the well location is is that you have rig action at all. The West Virginia Cod plug and abandon a vilocation described or mailed by registered by of mailing or deliver Well Operator By:	this regarding the application on Form WW-6.  this regarding the application of the attached Application or certified mail or delicity to the Chief.  WEST VIRGINIA LAND DAVID RODDY PROJECT ENGINEER  1 BRIDGE STREET	operator proposes to file or Office of Oil and Gas, We n and depicted on the attac vered by hand to the person RESOURCES INC.	has filed this Notice and Application a set Virginia Department of Environment thed Form WW-6. Copies of this Notion(s) named above (or by publication RECEIVED Office of Olf and Gas
(1) The well (2) The The reason However, Take notic accompan Protection the Applic certain circ	application to Plug and Alits and the plugging work plat (aurveyor's map) show you received these document you are not required to take any e that under Chapter 22-6 of the ying documents for a permit to with respect to the well at the ation, and the plat have been comstances on or before the data comments for a permit to with respect to the well at the ation, and the plat have been comstances on or before the data comments for a permit to with respect to the well at the ation, and the plat have been comstances on or before the data comments for a permit to wait and the plat have been commented to the plat have been compared to the plat have b	pandon a Well on I order; and sing the well location at all. The West Virginia Cod plug and abandon a vilocation described or mailed by registered to of mailing or deliver Well Operator By:  Its:	this regarding the application, the undersigned well of well with the Chief of the attached Application or certified mail or delicity to the Chief.  WEST VIRGINIA LAND DAVID RODDY  PROJECT ENGINEER	operator proposes to file or Office of Oil and Gas, We n and depicted on the attac vered by hand to the person RESOURCES INC.	has filed this Notice and Application a st Virginia Department of Environmenthed Form WW-6. Copies of this Notion(s) named above (or by publication RECEIVED Office of Olf and Gas
(1) The well (2) The The reason However, Take notic accompan Protection the Applic certain circ	application to Plug and Alits and the plugging work plat (aurveyor's map) show a you received these document you are not required to take any e that under Chapter 22-6 of the ying documents for a permit to with respect to the well at the ation, and the plat have been comstances on or before the data comments for a permit to with respect to the well at the ation, and the plat have been comstances on or before the data comments for a permit to with respect to the well at the ation, and the plat have been comstances on or before the data comments for a permit to with respect to the well at the ation.	pandon a Well on It order; and sing the well location is is that you have right action at all. The West Virginia Code plug and abandon a virginia described or mailed by registered to finalling or deliver well Operator By:  Its: Address Telephone	this regarding the application on Form WW-6, this regarding the application of the attached Application or certified mail or delicity to the Chief.  WEST VIRGINIA LAND DAVID RODDY PROJECT ENGINEER 1 BRIDGE STREET MONONGAH, WV 265	operator proposes to file or Office of Oil and Gas, We need by hand to the person RESOURCES INC.	has filed this Notice and Application a set Virginia Department of Environment the Form WW-6. Copies of this Notion(s) named above (or by publication of Company of Copies of Office of Of

Oil and Gas Privacy Notice

The Office of Oil and Gas processes your personal information, such as name, address and phone number, as a part of our regulatory duties. Your personal information may be disclosed to other State agencies or third parties in the normal course of husiness or as needed to comply with statutory or regulatory requirements, including Freedom of Information Act requests. Our office will appropriately secure your personal information. If you have any questions about our use of your personal information, please contact DEP's Chief Privacy Officer at depprivacyoffier@wv.gov.

10/01/2021



Office of Oil and Gas
SEP 17 2021

WW Department of Environmental Protection

API No.	47-103-01041 (
Farm Name	
Well No.	7323

### INSTRUCTIONS TO COAL OPERATORS OWNERS AND LESSEE

The well operator named on the obverse side of WW-4 (B) is about to abandon the well described in the enclosed materials and will commence the work of plugging and abandoning said well on the date the inspector is notified. Which date shall not be less then five days after the day on which this notice and application so mailed is received, or in due course should be received by the Department of Environmental Protection Office of Oil & Gas.

This notice and application is given to you in order that your respective representatives may be present at the plugging and filling of said well. You are further notified that whether you are represented or not the operator will proceed to plug and fill said well in the manner required by Section 24, Article 6, Chapter 22 of the Code and given in detail on obverse side of this application.

NOTE: If you wish this well to be plugged according to 22-6-24(d) then as per Regulation 35CSR4-13.9 you must complete and return to this office on form OB-16 "Request by Coal Operator, Owner, or Lessee for plugging" prior to the issuance of this plugging permit.

	WAIVER		
The undersigned coal operator knas examined this proposed plugging work of done at this location, provided, the well of Virginia Code and the governing regulations	order. The undersigned has perator has complied with	no objection to the	work proposed to be
		2	RECEIVED Office of Oil and Gas
Date: 8-11-2	Inko	- le	SEP 17 2021
	Its Design	CONDY	WV Department of Environmental Protection

WW-9 (5/16)

API Number 47 -	103	01041
Operator's Well No.	7323	

# STATE OF WEST VIRGINIA DEPARTMENT OF ENVIRONMENTAL PROTECTION OFFICE OF OIL AND GAS

FLUIDS/ CUTTINGS DISPOSAL & RECLAMATION PLAN

Operator Name WEST VIRGINIA LAND RESOURCES INC. OP Code
Watershed (HUC 10) PRICE RUN OF SOUTH FORK FISHING CREEK Quadrangle BIG RUN W.VA
Do you anticipate using more than 5,000 bbls of water to complete the proposed well work? Yes No
Will a pit be used? Yes No V
If so, please describe anticipated pit waste:
Will a synthetic liner be used in the pit? Yes No If so, what ml.?
Proposed Disposal Method For Treated Pit Wastes:
Land Application (if selected provide a completed form WW-9-GPP)
Underground Injection ( UIC Permit Number)  Reuse (at API Number )
Off Site Disposal (Supply form WW-9 for disposal location)  Other (Explain Tanks, see attached letter
Will closed loop systembe used? If so, describe: Yes, Gel circulated from tank thru well bore and returned to tank
Drilling medium anticipated for this well (vertical and horizontal)? Air, freshwater, oil based, etc. Gel or Cement
-If oil based, what type? Synthetic, petroleum, etc.
Additives to be used in drilling medium? Bentonite, Bicarbonate of Soda
Drill cuttings disposal method? Leave in pit, landfill, removed offsite, etc. Shaker cutting buried on site.
-If left in pit and plan to solidify what medium will be used? (cement, lime, sawdust) N/A
-Landfill or offsite name/permit number? N/A
-Eardin of offsite frame/perfilt fluttiber:
Permittee shall provide written notice to the Office of Oil and Cas of any load of drill cuttings or associated waste rejected at any West Virginia solid waste facility. The notice shall be provided within 24 hours of rejection and the permittee shall also disclose where it was properly disposed.
I certify that I understand and agree to the terms and conditions of the GENERAL WATER POLLUTION PERMIT issue on April 1, 2016, by the Office of Oil and Cas of the West Virginia Department of Environmental Protection. I understand that the provisions of the permit are enforceable by law. Violations of any term or condition of the general permit and/or other applicable law or regulation can lead to enforcement action.  I certify under penalty of law that I have personally examined and am familiar with the information submitted on the application form and all attachments thereto and that, based on my inquiry of those individuals immediately responsible for obtaining the information. I believe that the information is true, accurate, and complete. I am aware that there are significant penalties for submitting false information, including the possibility of fine or imprisonment.
Company Official (Typed Name) David Roddy
Company Official Title Project Engineer
Sompany Official Title 1 reject Engineer
Subscribed and swom before me this 19th day of August , 2023
My commission expires  Notary Profit  OFFICIAL SEAL - NOTI  STATE OF WEST W  PICHARD WAL  10/08/20/09/09

Consolidation Coal Company Northern West Virginia Operations 1 Bridge Street Monongah, WV 26554

phone: 304-534-4748

304-534-4739

fax:

e-mail: rounicharsh@consolenergy.com

web: www.coalsource.com

\*Name: RONNIE HARSH \*title: Project Engineer

April. 7, 2014

Department of Environmental Protection Office of Oil and Gas 601 57th Street, SE Charleston, WV 25304-2345 Phone: (304) 926-0499 Fax: (304) 926-0452

### To Whom It May Concern:

As per the Department of Environmental Protection, Office of Oil and Gas request, Consolidation Coal Company, Northern West Virginia Operations, submits the following procedures utilizing pit waste.

Upon submitting a well work application (without general permit for Oil and Gas Pit Waste Discharge Application), Consolidation Coal Company, Northern West Virginia Operations, will construct no pits, but instead will use mud tanks to contain all drilling muds.

Once the well is completed, that material (minus the cave material) will be trucked to the next well to be plugged or to DEP impoundment facilities number U-78-83, U-104-83, or U-1011-93.

Sincerely,

Ronnie Harsh **Project Engineer** 

Roma Nand

Operator's Well No. 7313

tilizer type 10-20 tilizer amount 500 tilizer amount 500 tilich 2 Tem td Type tachment	porary   bs/acre  ////	lbs/acre Tons/acre Seed Mixtures	cluding this info have be
Tem d Type tachment  oad, location, pit a water from the pit area in acres, of the	porary    lbs/acre   / / / /    nd proposed area for land a will be land applied, prov	Seed Mixtures  Per Seed Type See Attachment	lbs/acre
Tem d Type tachment  oad, location, pit a water from the pit area in acres, of th	porary    lbs/acre   IC C     nd proposed area for land a will be land applied, prov	Seed Mixtures  Per Seed Type See Attachment	lbs/acre
Tem data Type tachment oad, location, pit a water from the pit area in acres, of the	porary    lbs/acre   IC C     nd proposed area for land a will be land applied, prov	Seed Mixtures  Per  Seed Type  See Attachment	lbs/acre
oad, location, pit a water from the pit area in acres, of the	Ibs/acre  // //  Id of proposed area for land a will be land applied, prov	Seed Type See Attachment	lbs/acre
oad, location, pit a water from the pit area in acres, of the	Ibs/acre  // //  Id of proposed area for land a will be land applied, prov	Seed Type  See Attachment	lbs/acre
oad, location, pit a water from the pit area in acres, of th	nd proposed area for land a	See Attachment	cluding this info have be
oad, location, pit a water from the pit area in acres, of th	nd proposed area for land a	application (unless engineered plans in	cluding this info have be
water from the pil area in acres, of th	will be land applied, prov	application (unless engineered plans include dimensions	cluding this info have be (L, W, D) of the pit, and
section of involve			
section of involve	d 7.5' topographic sheet.		
red by: Ba	yan Harris		
			Hirtic
	34		
-			***
		Date: 9/7/21	
	ed by:	ed by: Bryan Harris	ed by: Bryan Harris

### (ALIDILI SEED) • 1864 E MRIN HILY 68 HOUSE •2 • MOREHERD KY 48351 • RMS • 4923

NOTICE TO CONSUMERS
Thation Arbitration/condition/mediation required
by strend states. Under the seed laws of several
states, statistics, mediation, or constitution is status, exhipation, medication, or constitutor is required as a prorequisite to manifeling a legal action based upon the fature of seed, to which take notice to statuted, to produce as represented. The consumer field like a complish favore for AR, FL, IN, MS, SC, TX, WA, signed only CA, ID, ND, SC) along with the required thing the (where reprincible) with the Commissions/Director/Secretary of Agricultura, Seed Commissions/Director/Secretary of Agricultura, Seed Commissions/Director/Secretary of Agricultura Olicor within such time as to permit expected of the crops, plants, a tree-to by the designated agency and the seedsman from whom the seed was purchased. A copy of the complaint thall be seed in the seed was produced. A copy of the complaint thall be seed to the seed was produced.

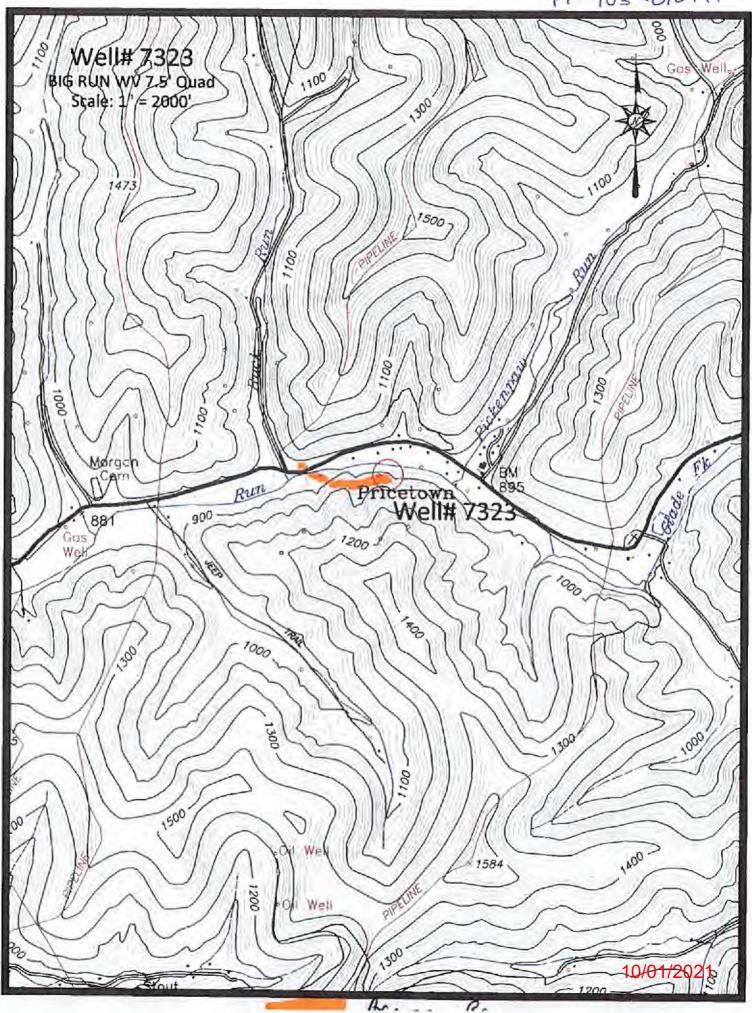
NOTICE TO BUYER WE WARRANT
THAT SEEDS WE SELL WILL CONFORM
TO THE LIBEL DESPORPTION RECURRED
UNDER STATE AND REDERAL LAWS.
WITHIN RECOGNIZED TO LERANCES. WE
MAKE NO WARRANTES. EXPRESSED
OF MERCHANTASS.TTY,
PITNESS POR PURPOSE, OR OTHERWISE,
WHICH WOLLD DITTEND BEYOND SUCH
DESCRIPTIONS, AND IN ANY EVENT CUR
LIABILITY FOR BREACH OF ANY WARRANTY
OR COMPRACT WITH RESPECT TO SUCH
SEED IS LIMITED TO THE PURCHASE
PHOSE OF SUCH ISFEDS.

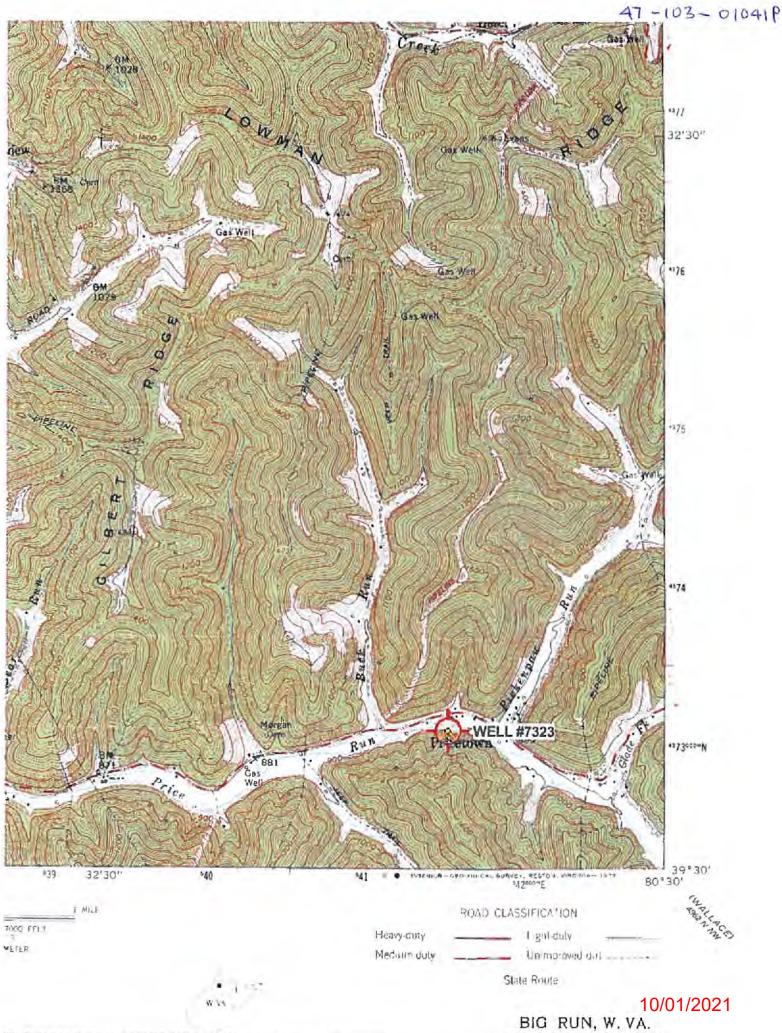
med or an otherwise provided by state status,"

LUI NU:7M1888	EED 2015 INERT: 1.56 HEED SEED:	. <b>26</b>		111000 111000		
KIND ANIAL RYEGRASS ORCHANDERASS OCATING MATERIAL THERMAL OTHER MATERIAL THE MATERIAL	VARIETY POTURAC LINN NOT STATED CLINAX NOT STATED SEMINOLE		· S. 22. 93. 958	######################################	19 19 19 19 19 19 19 19 19 19 19 19 19 1	

Hezo Treatments

NOXIOUS WEEDS PER LO





SEM LITTLETON IS QUADRANGLE

WW-7 8-30-06



# West Virginia Department of Environmental Protection Office of Oil and Gas WELL LOCATION FORM: GPS

API:	47-10	03-01041		_ WELL NO.:		7323
FARM NAI	ME: I.D	. MORGA				
RESPONSI	BLE PART	Y NAME: WE	ST VIRG	BINIA LAND RI	ESC	URCES INC
				DISTRICT: G		
OUADRAN	IGLE: B	IG RUN W	V.VA			
				RISTINIA L.	EII	NSMINGE
ROYALTY	OWNER:					
UTM GPS	NORTHIN	G: 4,373,2	258 m			951 FT
UTM GPS				GPS ELEVA	TIO	N. 290 m
preparing a	new well loc The Office o	ation plat for a p of Oil and Gas wi	lugging pe	submit GPS coor ermit or assigned ept GPS coordina	API	number on the
preparing a rabove well. the following 1. E. h. 2. A. 3. E.	new well loo The Office of g requirement Datum: NAD neight above Accuracy to loo Data Collecti	ation plat for a pof Oil and Gas wints: 1983, Zone: 17 mean sea level (1) Datum – 3.05 me	olugging pe ill not acce North, Co MSL) – m eters	ermit or assigned ept GPS coordina ordinate Units: n eters.	API ites t	number on the hat do not mee
preparing a rabove well. the following 1. E. h. 2. A. 3. E. Survey g	new well loo The Office of g requirement Datum: NAD neight above Accuracy to loo Data Collecting grade GPS	ration plat for a port of Oil and Gas wints: 1983, Zone: 17 mean sea level (10 Datum = 3.05 me on Method:: Post Process Real-Time 1	olugging pe ill not acce North, Co MSL) – m eters sed Differe Differentia	ermit or assigned ept GPS coordinate Units: n eters.	API ites t	number on the hat do not mee
preparing a rabove well. the following 1. E. h. 2. A. 3. E. Survey g	new well loo The Office of g requirement Datum: NAD neight above Accuracy to loo Data Collecting grade GPS	ration plat for a port of Oil and Gas wints: 1983, Zone: 17 mean sea level (10 Datum = 3.05 me on Method:: Post Process Real-Time 1	olugging pe ill not acce North, Co MSL) – m eters sed Differe Differentia	ermit or assigned ept GPS coordinate Units: n eters.	API ites t	number on the hat do not mee
preparing a rabove well. the following 1. E. h. 2. A. 3. E. Survey g	new well loo The Office of g requirement Datum: NAD neight above Accuracy to loo Data Collecting grade GPS	ration plat for a port of Oil and Gas wints:  1983, Zone: 17 mean sea level (10 Datum – 3.05 me on Method:: Post Process  Real-Time 1  X : Post Proc	olugging pe ill not acce North, Co MSL) – m eters sed Differe Differentia	ermit or assigned ept GPS coordinate Units: nuclears.  ential ferential	API ites t	number on the hat do not mee
preparing a rabove well. the following 1. D. h. 2. A. 3. D. Survey g. Mapping 4. I. I the undersibelief and sh	new well loo The Office of g requirement Datum: NAD neight above Accuracy to loo Data Collecting grade GPS g Grade GPS  g Grade GPS  tigned, hereby nows all the interest of the control of the contr	ation plat for a p of Oil and Gas wints: 1983, Zone: 17 mean sea level (1) Datum - 3.05 me on Method:: Post Process  Real-Time I  X : Post Proc  Real-Time I  y certify this data	North, CommSL) - meters  sed Differentiatessed Differentiatessed Differentiatessed Differentiatessed Differentiatessed Differentiates are by many many many many many many many man	ermit or assigned ept GPS coordinate Units: nuclears.  ential ferential	API neter	number on the hat do not meet s, Altitude:
preparing a rabove well. the following 1. D. h. 2. A. 3. D. Survey g. Mapping 4. I. I the undersibelief and sh	new well loo The Office of g requirement Datum: NAD neight above Accuracy to loo Data Collecting grade GPS g Grade GPS  g Grade GPS  tigned, hereby nows all the interest of the control of the contr	ation plat for a port of Oil and Gas wints:  1983, Zone: 17 mean sea level (10 Datum - 3.05 me on Method: _: Post Process  Real-Time I  X: Post Proc  Real-Time I  y certify this data information requ of Oil and Gas.	North, Con MSL) – mo eters sed Differential cessed Differential	ermit or assigned ept GPS coordinate Units: nuclears.  ential	API neter well I y kno	number on the hat do not meet s, Altitude: