

west virginia department of environmental protection

Office of Oil and Gas 601 57th Street, S.E. Charleston, WV 25304 (304) 926-0450 fax: (304) 926-0452

Harold D. Ward, Cabinet Secretary www.dep.wv.gov

Tuesday, April 5, 2022
WELL WORK PLUGGING PERMIT
Vertical Plugging

WEST VIRGINIA LAND RESOURCES, INC. 46226 NATIONAL ROAD WEST ST. CLAIRSVILLE, OH 43950

Re: Permit approval for B.W.PETERSON 22 47-103-01580-00-00

This well work permit is evidence of permission granted to perform the specified well work at the location described on the attached pages and located on the attached plat, subject to the provisions of Chapter 22 of the West Virginia Code of 1931, as amended, and all rules and regulations promulgated thereunder, and to any additional specific conditions and provisions outlined in the pages attached hereto. Notification shall be given by the operator to the Oil and Gas Inspector at least 24 hours prior to the construction of roads, locations, and/or pits for any permitted work. In addition, the well operator shall notify the same inspector 24 hours before any actual well work is commenced and prior to running and cementing casing. Spills or emergency discharges must be promptly reported by the operator to 1-800-642-3074 and to the Oil and Gas Inspector.

Upon completion of the plugging well work, the above named operator will reclaim the site according to the provisions of WV Code 22-6-30. Please be advised that form WR-38, Affidavit of Plugging and Filling Well, is to be submitted to this office within 90 days of completion of permitted well work, as should form WR-34 Discharge Monitoring Report within 30 days of discharge of pits, if applicable. Failure to abide by all statutory and regulatory provisions governing all duties and operations hereunder may result in suspension or revocation of this permit and, in addition, may result in civil and/or criminal penalties being imposed upon the operators.

Per 35 CSR 4-5.2.g this permit will expire in two (2) years from the issue date unless permitted well work is commenced. If there are any questions, please feel free to contact me at (304) 926-0450.

James A. Martin

Operator's Well Number: B.W.PETERSON 22

Farm Name: SOUTHERN COUNTRY FARM

U.S. WELL NUMBER: 47-103-01580-00-00

Vertical Plugging Date Issued: 4/5/2022



PERMIT CONDITIONS

West Virginia Code § 22-6-11 allows the Office of Oil and Gas to place specific conditions upon this permit. Permit conditions have the same effect as law. Failure to adhere to the specified permit conditions may result in enforcement action.

CONDITIONS

- 1. All pits must be lined with a minimum of 20 mil thickness synthetic liner.
- 2. In the event of an accident or explosion causing loss of life or serious personal injury in or about the well or while working on the well, the well operator or its contractor shall give notice, stating the particulars of the accident or explosion, to the oil and gas inspector and the Chief within twenty-four (24) hours.
- 3. Well work activities shall not constitute a hazard to the safety of persons.

WW-4B Rev. 2/01

1) Date	JANUA	RY 20 ,	20	22
2) Opera				
Well	No.	729	9	
3) API W	Well No.	47- 103	-	01580

STATE OF WEST VIRGINIA DEPARTMENT OF ENVIRONMENTAL PROTECTION OFFICE OF OIL AND GAS

) Location: El	evation 1081.09' GRANT		UN OF SOUTH FORK FISHING CREE Quadrangle BIG RUN W.VA
2.	SCIIC STATE	councy	_ Quadrangle
) Well Operator	WEST VIRGINIA LAND RESOURCES INC.	7) Designated Age	nt DAVID RODDY
Address	1 BRIDGE STREET	Addre	ss 1 BRIDGE STREET
	MONONGAH, WV 26554		MONONGAH, WV 26554
3) Oil and Gas I	nspector to be notified	9)Plugging Contr	actor
	YAN HARRIS	Name	
Address P.C	D. BOX 157	Address	
VO	LGA, WV 26238	2.07.79 (0.07.1——	
Work Order:		ess of Being	is we'l is as follows:
Work Order:	SEE EXHIBIT N	ess of Being	TRANS PERES.
Work Order:	SEE EXHIBIT N	ESS OF BEING	RECEIVED Office of Oil and Gas FEB 1 4 2022 WV Department of Environmental Protection

EXHIBIT NO.1

From the experience and technology developed since 1970 in plugging oil and gas wells for mining through, Consolidation Coal's Northern West Virginia Operations will utilize the following method to plug all future wells.

SOLID PLUG METHOD

- (a) If active well: clean out to total depth and plug back according to state regulations to a minimum of 200 feet below lowest minable coal seam.
- (b) If abandoned well: clean out to first plug 200 feet below lowest minable coal seam.
 - (c) Circulate through tubing or drill steel an expanding Class A cement plug from a minimum of 200 feet below minable coal seam to a point 100 feet above minable coal.

Circulate through tubing or drill steel an expanding Class A cement plug from 100 feet above coal seam to surface.

A monument will be installed with API No. and stating "solid plug".

RECEIVED
Office of Oil and Gas

FEB 1 4 2022

WV Department of Environmental Protection MSHA 101C

EXEMPTION

In the matter of: The Harrison County Coal Company Harrison County Mine I.D. No. 46-01318 Petition for Modification

Docket No. M-2016-019-C

DECISION AND ORDER

On May 31, 2016, a petition was filed seeking a modification of the application of 30 C.F.R. § 75.1700 to The Harrison County Coal Company's Harrison County Mine located in Marion County, West Virginia. The Petitioner filed the petition to permit an alternative method of compliance with the standard with respect to vertical to horizontal oil and gas wells into the underground coal seams. The petitioner request to amend their current Proposed Decision and Order (PDO) granted by MSHA on July 13, 2001, under Docket M-2001-015-C formerly known as Consolidation Coal Company, Robinson Run No. 95 mine to the alternate method stipulated in the April 29, 2013 PDO granted to ACI Tygart Valley, Leer Mine.

The Petitioner alleges that the proposed alternative method will at all times guarantee no less than the same measure of protection afforded miners under 30 C.F.R. § 75.1700 as that provided by the standard, which states:

§ 75.1700 Oil and gas wells.

Each operator of a coal mine shall take reasonable measures to locate oil and gas wells penetrating coalbeds or any underground area of a coal mine. When located, such operator shall establish and maintain barriers around such oil and gas wells in accordance with State laws and regulations, except that such barriers shall not be less than 300 feet in diameter, unless the Secretary or his authorized representative permits a lesser barrier consistent with the applicable State laws and regulations where such lesser barrier will be adequate to protect against hazards from such wells to the miners in such mine, or unless the Secretary or his authorized representative requires a greater barrier where the depth of the mine, other geologic conditions, or other factors warrant such a greater barrier.

The Petition addresses items for which District Manager approval is required, procedures for cleaning out and preparing oil and gas wells prior to plugging or replugging, procedures for plugging or re-plugging oil or gas wells to the surface, procedures for plugging or re-plugging oil or gas wells for use as degasification boreholes, alternative procedures for preparing and plugging or re-plugging oil or gas

wells, and procedures after approval has been granted to mine through a plugged or replugged well.

Between July 18, 2016 and August 8, 2016 MSHA personnel conducted an investigation of the petition and filed a report of their findings with the Administrator for Coal Mine Safety and Health. The modification granted under Docket No. M-2001-015-C will be superseded and replaced by this amended modification granted under Docket No. M-2016-019-C after this Proposed Amended Decision and Order becomes final.

The mine is represented by United Mine Workers of America (UMWA), AFL-CIO, CLC-1501 with miners' representatives. On July 18, 2016 a pre- investigation meeting between MSHA, the petitioner and miners was held at the Camp Run Portal at an active gas well plugging site for the mine. The meeting was to discuss the petition for modification. Approximately 27 miners on all three shifts were interviewed. An overview and general discussions were held to request feedback, concerns and questions to be presented to MSHA and miner's representatives concerning the 101(c) petition for modification.

After review of the parties' submissions and Joint Motion for Settlement, the following Decision and Order is issued.

FINDINGS OF FACT AND CONCLUSIONS OF LAW

The Harrison County Mine employs approximately 243 miners and produces approximately 25,000 tons of bituminous coal per day from the Pittsburgh #8 coal seam with an average mine height of 76 inches. The mine is accessed through 7 exhausting air shafts and 1 slope. The mine operates 3 production shifts per day, 5 days per week, on one working section, and one longwall. The mine liberates 6,326,654 cubic feet of methane on a daily basis.

Although MSHA has granted modifications of this standard at different mines over the years, changing circumstances in oil and gas drilling technology and practices compels MSHA to reconsider the safest approach to mining around or through such wells. In recent years, changes in hydraulic fracturing (fracking) technology, marketplace and resource conditions have led to an increase in the number and depth of oil and gas wells penetrating the Pittsburgh #8 and other coal seams. Since deeper wells are usually associated with higher well pressures, modifications of § 75.1700 must include appropriate measures to better protect miners. In addition to the risks associated with higher well pressures, MSHA is concerned that operators may be preparing and plugging wells to inadequate depths for convenience or to lower costs, which may result in reduced safety for miners.

This Decision and Order reflects the settlement between the Petitioner's proposal and the amended terms and conditions first set forth by MSHA, under the terms set forth below. The major points of compromise include the following:

- 1. Making a diligent effort to remove the casing to the original total depth. If all of the casing can be removed, or if the well contains no casing, the operator shall prepare the well for plugging, and use seals described below, for wells less than 4,000' depth to seal to 200 feet below the coal seam to be mined, or the lowest mineable seam, whichever is lower, or for wells 4,000' deep or greater, seal 400 feet below the coal seam to be mined, or lowest mineable seam, whichever is lower. MSHA retains the right to review and direct the operator's sealing protocol, in the event geologic or well conditions require further measures. As used in this Proposed Amended Decision and Order, in order to make a diligent effort to remove the casing, the operator shall pull a minimum of 150% of casing string weight and/or have made at least three attempts to spear or overshot to grip the casing for the required minimum pull effort. Where casing string length is unknown, a 3,000' casing string will be assumed. The operator shall keep a record of these efforts, including casing length and weights, and make available for MSHA review. The District Manager reserves the right to require additional measures in efforts to remove casing, as appropriate.
- 2. Unknown total depth. If the total depth of the well is unknown the operator must contact the District Manager before proceeding. MSHA believes, by including this step in the process, that miner safety will be better served because the Petitioner and the District Manager can work together to evaluate the conditions of the well to be plugged as well as the safest way to accomplish the plugging. MSHA and the operator will work cooperatively to establish a communications protocol, so that the operator may contact the District Manager while working outside normal working hours.
- 3. *Cement*. Cement is specified to be used as a plugging material, instead of an unnamed "approved equivalent," as requested by Petitioner.
- 4. Wells vary in depth. The terms and conditions required by MSHA will require operator to prepare these wells for safe intersection by making a diligent effort to remove casing to the total depth if possible, then: cleaning to and setting a plug at least 200' below the coal seam to be mined or lowest mineable seam, whichever is lower; or for wells 4,000' or greater, to at least 400 feet below the coal seam to be mined, or lowest mineable seam, whichever is lower. The operator will then plug from either the attainable bottom or the newly installed plug, as applicable, by pumping expanding cement slurry and pressurizing to at least 200 psi. If the total depth is not reached and casing cannot be removed, these alternative methods included in this proposed decision and order have proven to be safe and effective when properly implemented.

5. Notification – Where the operator is required to notify the District Manager pursuant to the terms of this Proposed Decision and Order, the method of notification will be set forth in the cut-through procedures for each well. The District Manager agrees to provide a number wherein he or his designee is available at all times.

Therefore, the terms and conditions as amended will at all times guarantee no less than the same measure of protection afforded the miners under 30 C.F.R. § 75.1700 for all wells regardless of depth. On the basis of the Petition, comments received, the findings of MSHA's investigation, and the Joint Motion for Settlement by the parties, the Harrison County Coal Company is granted a modification of the application of 30 C.F.R. § 75.1700 to its Harrison County Mine.

ORDER

Under the authority delegated by the Secretary of Labor to the Administrator for Coal Mine Safety and Health, and under § 101(c) of the Federal Mine Safety and Health Act of 1977, 30 U.S.C. § 811(c), and 30 C.F.R. Part 44, a modification of the application of 30 C.F.R. § 75.1700 at The Harrison County Coal Company's Harrison County Mine is hereby:

GRANTED, subject to the following terms and conditions:

1. DISTRICT MANAGER APPROVAL REQUIRED

- a. The type of oil or gas well that will be considered under this Petition includes wells that have been depleted of oil or gas production or have not produced oil or gas and may have been plugged, or active conventional vertical wells which are not producing gas or oil, subject to the provisions below. Unconventional wells in the Marcellus, Utica, and all other unconventional shale oil and gas wells are not subject to this modification. Nothing in these provisions is meant to lessen, diminish, or substitute any provision found in applicable state laws or regulations.
- b. A safety barrier of 300 feet in diameter (150 feet between any mined area and a well) shall be maintained around all oil and gas wells (defined herein to include all active, inactive, abandoned, shut-in, previously plugged wells, water injection wells, and carbon dioxide sequestration wells) until approval to proceed with mining has been obtained from the District Manager. Wells that were drilled into potential oil or gas producing formations that did not produce commercial quantities of either gas or oil (exploratory wells, wildcat wells or dry holes) are classified as oil or gas wells by MSHA.

c. Prior to mining within the safety barrier around any well that the mine plans to intersect, the mine operator shall provide to the District Manager a sworn affidavit or declaration executed by a company official, the person at the mine who is in charge of health and safety at the mine, stating that all mandatory procedures for cleaning out, preparing, and plugging each gas or oil well have been completed as described by the terms and conditions of this order.

The affidavit or declaration must be accompanied by all logs, electronic or otherwise, described in subparagraphs 2(a)(2) and 2(a)(3) below and any other records described in those subparagraphs which the District Manager may request. The District Manager will review the affidavit or declaration, the logs and any other records that have been requested, and may inspect the well itself, and will then determine if the operator has complied with the procedures for cleaning out, preparing, and plugging each well as described by the terms and conditions of this Order. If the District Manager determines that the procedures have been complied with, he will provide his approval, and the mine operator may then mine within the safety barrier of the well, subject to the terms of this Order.

If well intersection is not planned, the mine operator may request a permit to reduce the 300 foot diameter of the safety barrier that does not include intersection of the well. The District Manager may require documents and information that help verify the accuracy of the location of the well in respect to the mine maps and mining projections. This information may include survey closure data, down-hole well deviation logs, historical well intersection location data and any additional data required by the District Manager. If the District Manager determines that the proposed barrier reduction is reasonable, he will provide his approval, and the mine operator may then mine within the safety barrier of the well.

- d. The terms and conditions of this Order apply to all types of underground coal mining.
- 2. MANDATORY PROCEDURES FOR CLEANING OUT, PREPARING, PLUGGING, AND RE-PLUGGING OIL OR GAS WELLS
 - a. MANDATORY PROCEDURES FOR CLEANING OUT AND PREPARING VERTICAL OIL AND GAS WELLS PRIOR TO PLUGGING OR RE-PLUGGING

The mine operator shall test for gas emissions inside the hole before cleaning out, preparing, plugging, and re-plugging oil and gas wells. The District Manager shall be contacted if the well is actively producing gas.

(1) A diligent effort shall be made to remove all the casing in the well and clean the well to 200'below the coal seam to be mined, or the lowest mineable coal seam, whichever is lower, or for wells 4,000' or greater, clean the well to 400'below the coal seam to be mined, or the lowest mineable coal seam, whichever is lower.

If the total depth of the well is less than 4,000 feet, the operator shall completely clean out the well from the surface to at least 200 feet below the coal seam to be mined, unless the District Manager requires cleaning to a greater depth based on his judgment as to what is required due to the geological strata, or due to the pressure within the well. The operator shall provide the District Manager with all information it possesses concerning the geological nature of the strata and the pressure of the well. If the total depth of the well is 4,000 feet, or greater, the operator shall completely clean out the well from the surface to at least 400 feet below the coal seam to be mined. Wells of this greater depth are under greater pressure, so the 400 feet requirement provides greater protection for miners. The operator shall make a diligent effort to remove all material from the entire diameter of the well, wall to wall. If the total depth of the well is unknown and there is no historical information, the mine operator must contact the District Manager before proceeding.

Where active wells which are no longer producing are being cleaned and prepared subject to this order, the operator must: 1) attempt to remove all of the casing using a diligent effort, and comply with all other applicable provisions in this order, or 2) if the casing cannot be removed from the total depth, must be filled with cement from the lowest possible depth to 200 feet below the seam to be mined or lowest mineable coal seam, whichever is lower for wells less than 4,000', or 400 feet below the seam to be mined or lowest mineable coal seam, whichever is lower, for wells 4,000' or greater, and the other applicable provisions in this order still apply, or 3) if the casing cannot be removed it shall be perforated from 200 feet below the coal seam to be mined, or lowest mineable seam, whichever is lower, or 400 feet below the seam to be mined or lowest mineable coal seam, whichever is lower, for wells 4,000' or greater, and the annuli shall be cemented or otherwise filled, and the other applicable provisions in this order still apply.

(2) The operator shall prepare down-hole logs for each well. Logs shall consist of a caliper survey, a bond log if appropriate, a deviation survey, and a gamma survey for determining the top, bottom, and thickness of all coal seams down to the coal seam to be mined, or the lowest mineable coal seam, whichever is lower, potential hydrocarbon producing strata and the

location of any existing bridge plug. In addition, a journal shall be maintained describing the depth of each material encountered; the nature of each material encountered; bit size and type used to drill each portion of the hole; length and type of each material used to plug the well; length of casing(s) removed, perforated or ripped or left in place; any sections where casing was cut or milled; and other pertinent information concerning cleaning and sealing the well. Invoices, work-orders, and other records relating to all work on the well shall be maintained as part of this journal and provided to MSHA upon request.

(3) When cleaning out the well as provided for in subparagraph (a)(1), the operator shall make a diligent effort to remove all of the casing in the well. Thereafter, the well should be plugged to the attainable bottom, at least 200 feet below the coal seam to be mined or lowest mineable seam, whichever is lower, by pumping expanding cement slurry and pressurizing to at least 200 psi. If the casing cannot be removed, it must be cut, milled, perforated or ripped at sufficient intervals to facilitate the removal of any remaining casing in the coal seam by the mining equipment. Any casing which remains shall be perforated or ripped to permit the injection of cement into voids within and around the well. All casing remaining at the coal seam to be mined shall be perforated or ripped at least every 5 feet from 10 feet below the coal seam to 10 feet above the coal seam.

Perforations or rips are required at least every 50 feet from 200 feet (400 feet if the total well depth is 4,000 feet or greater) below the base of the lowest mineable coal seam up to 100 feet above the uppermost mineable coal seam. For perforations in the Pittsburgh Seam, see Appendix A. The mine operator must take appropriate steps to ensure that the annulus between the casing and the well walls are filled with expanding (minimum 0.5% expansion upon setting) cement and contain no voids.

Jet/sand cutting is one method for ripping or perforating casing with three or more strings of casing in the Pittsburgh coal seam in preparation for mining. This method uses compressed nitrogen gas and sand to cut the well casings as outlined in Appendix A. On active wells cuts start at 200' above the bottom of the casing at 200' intervals, to 200' below the bottom of the Pittsburgh coal seam where Appendix A outlines cut interval minimums.

If it is not possible to remove all of the casing, the operator shall notify the District Manager before any other work is performed. If the well cannot be cleaned out or the casing removed, the operator shall prepare the well as described from the surface to at least 200 feet below the base of

the lowest mineable coal seam for wells less than 4000 feet in depth and 400 feet below the lowest mineable coal seam for wells 4000 feet or greater, unless the District Manager requires cleaning out and removal of casing to a greater depth based on his judgement as to what is required due to geological strata, or due to the pressure within the well.

If the operator, using a casing bond log, can demonstrate to the satisfaction of the District Manager that all annuli in the well are already adequately sealed with cement, then the operator will not be required to perforate or rip the casing for that particular well. When multiple casing and tubing strings are present in the coal horizon(s), any casing which remains shall be ripped or perforated and filled with expanding cement as indicated above. An acceptable casing bond log for each casing and tubing string is needed if used in lieu of ripping or perforating multiple strings.

(4) If the District Manager concludes that the completely cleaned-out well is emitting excessive amounts of gas, the operator must place a mechanical bridge plug in the well.

It must be placed in a competent stratum at least 200 feet (400 feet if the total well depth is 4,000 feet or greater) below the base of the lowest mineable coal seam, but above the top of the uppermost hydrocarbon-producing stratum, unless the District Manager requires a greater distance based on his judgment that it is required due to the geological strata, or due to the pressure within the well. The operator shall provide the District Manager with all information it possesses concerning the geological nature of the strata and the pressure of the well. If it is not possible to set a mechanical bridge plug, an appropriately sized packer may be used. The mine operator shall document what has been done to "kill the well" and plug the hydrocarbon producing strata.

(5) If the upper-most hydrocarbon-producing stratum is within 300 feet of the base of the coal seam to be mined, or lowest mineable seam, whichever is lower, the operator shall properly place mechanical bridge plugs as described in subparagraph (a)(4) to isolate the hydrocarbon-producing stratum from the expanding cement plug.

Nevertheless, the operator shall place a minimum of 200 feet (400 feet if the total well depth is 4,000 feet or greater) of expanding cement below the coal seam to be mined, or lowest mineable seam, whichever is lower, unless the District Manager requires a greater distance based on his judgment that it is required due to the geological strata, or due to the pressure within the well.

b. MANDATORY PROCEDURES FOR PLUGGING OR RE-PLUGGING OIL OR GAS WELLS TO THE SURFACE

After completely cleaning out the well as specified in paragraph 2(a) above, the following procedures shall be used to plug or re-plug wells:

- (1) The operator shall pump expanding cement slurry down the well to form a plug which runs from at least 200 feet (400 feet if the total well depth is 4,000 feet or greater) below the base of the coal seam to be mined, or lowest mineable seam, whichever is lower, (or lower if required by the District Manager based on his judgment that a lower depth is required due to the geological strata, or due to the pressure within the well) to the surface. The expanding cement will be placed in the well under a pressure of at least 200 pounds per square inch. Portland cement or a lightweight cement mixture may be used to fill the area from 100 feet above the top of the uppermost mineable coal seam (or higher if required by the District Manager based on his judgment that a higher distance is required due to the geological strata, or due to the pressure within the well) to the surface.
- (2) The operator shall embed steel turnings or other small magnetic particles in the top of the cement near the surface to serve as a permanent magnetic monument of the well. In the alternative, a 4-inch or larger diameter casing, set in cement, shall extend at least 36 inches above the ground level with the API well number engraved or welded on the casing. When the hole cannot be marked with a physical monument (e.g. prime farmland), high-resolution GPS coordinates (one-half meter resolution) are required.

c. MANDATORY PROCEDURES FOR PLUGGING OR RE-PLUGGING OIL AND GAS WELLS FOR USE AS DEGASIFICATION WELLS

After completely cleaning out the well as specified in paragraph 2(a) above, the following procedures shall be utilized when plugging or re-plugging wells that are to be used as degasification wells:

(1) The operator shall set a cement plug in the well by pumping an expanding cement slurry down the tubing to provide at least 200 feet (400 feet if the total well depth is 4,000 feet or greater) of expanding cement below the coal seam to be mined, or lowest mineable seam, whichever is lower, unless the District Manager requires a greater depth based on his judgment that a greater depth is required due to the geological strata, or due to the pressure within the well. The expanding cement will be placed in the well under a pressure of at least 200 pounds per square inch. The top of the expanding cement shall extend at least 50

feet above the top of the coal seam being mined, unless the District Manager requires a greater distance based on his judgment that a greater distance is required due to the geological strata, or due to the pressure within the well.

- (2) The operator shall securely grout into the bedrock of the upper portion of the degasification well a suitable casing in order to protect it. The remainder of this well may be cased or uncased.
- (3) The operator shall fit the top of the degasification casing with a wellhead equipped as required by the District Manager in the approved ventilation plan. Such equipment may include check valves, shut-in valves, sampling ports, flame arrestor equipment, and security fencing.
- (4) Operation of the degasification well shall be addressed in the approved ventilation plan. This may include periodic tests of methane levels and limits on the minimum methane concentrations that may be extracted.
- (5) After the area of the coal mine that is degassed by a well is sealed or the coal mine is abandoned, the operator must plug all degasification wells using the following procedures:
 - (i) The operator shall insert a tube to the bottom of the well or, if not possible, to within 100 feet above the coal seam being mined. Any blockage must be removed to ensure that the tube can be inserted to this depth.
 - (ii) The operator shall set a cement plug in the well by pumping Portland cement or a lightweight cement mixture down the tubing until the well is filled to the surface.
 - (iii) The operator shall embed steel turnings or other small magnetic particles in the top of the cement near the surface to serve as a permanent magnetic monument of the well. In the alternative, a 4inch or larger casing, set in cement, shall extend at least 36 inches above the ground level with the API well number engraved or welded on the casing.
 - (iv) This provision does not apply to traditional degasification holes which have not intersected the seam to be mined, have not commercially produced gas and have no API number.
- d. MANDATORY ALTERNATIVE PROCEDURES FOR PREPARING AND PLUGGING OR RE-PLUGGING OIL OR GAS WELLS

The following provisions apply to all wells which the operator determines, and with which the MSHA District Manager agrees, cannot be completely cleaned out due to damage to the well caused by subsidence, caving, or other factors.

- (1) The operator shall drill a hole adjacent and parallel to the well, to a depth of at least 200 feet (400 feet if the total well depth is 4,000 feet or greater) below the coal seam to be mined, or lowest mineable seam, whichever is lower, unless the District Manager requires a greater depth based on his judgment that a greater depth is required due to the geological strata, or due to the pressure within the well.
- (2) The operator shall use a geophysical sensing device to locate any casing which may remain in the well.
- (3) If the well contains casing(s), the operator shall drill into the well from the parallel hole. From 10 feet below the coal seam to 10 feet above the coal seam, the operator shall perforate or rip all casings at least every 5 feet. Beyond this distance, the operator shall perforate or rip at least every 50 feet from at least 200 feet (400 feet if the total well depth is 4,000 feet or greater) below the base of the coal seam to be mined, or lowest mineable seam, whichever is lower, up to 100 feet above the seam being mined, unless the District Manager requires a greater distance based on his judgment that a greater distance is required due to the geological strata, or due to the pressure within the well. The diagram shown in Appendix A is representative of the locations of the perforations or ripping that must be done.

The operator shall fill the annulus between the casings and between the casings and the well wall with expanding (minimum 0.5% expansion upon setting) cement, and shall ensure that these areas contain no voids. If the operator, using a casing bond log, can demonstrate to the satisfaction of the District Manager that the annulus of the well is adequately sealed with cement, then the operator will not be required to perforate or rip the casing for that particular well, or fill these areas with cement. When multiple casing and tubing strings are present in the coal horizon(s), any casing which remains shall be ripped or perforated and filled with expanding cement as indicated above. An acceptable casing bond log for each casing and tubing string is needed if used in lieu of ripping or perforating multiple strings.

(4) Where the operator determines, and the District Manager agrees, that

there is insufficient casing in the well to allow the method outlined in subparagraph (d)(3) to be used, then the operator shall use a horizontal hydraulic fracturing technique to intercept the original well. From at least 200 feet (400 feet if the total well depth is 4,000 feet or greater) below the base of the coal seam to be mined, or lowest mineable seam, whichever is lower, to a point at least 50 feet above the seam being mined, the operator shall fracture in at least six places at intervals to be agreed upon by the operator and the District Manager after considering the geological strata and the pressure within the well. The operator shall then pump expanding cement into the fractured well in sufficient quantities and in a manner which fills all intercepted voids.

- (5) The operator shall prepare down-hole logs for each well. Logs shall consist of a caliper survey, a bond log if applicable, a deviation survey, and a gamma log for determining the top, bottom, and thickness of all coal seams down to the coal seam to be mined, or lowest mineable seam, whichever is lower, potential hydrocarbon producing strata and the location of any existing bridge plug. The operator may obtain the logs from the adjacent hole rather than the well if the condition of the well makes it impractical to insert the equipment necessary to obtain the log.
- (6) A journal shall be maintained describing the depth of each material encountered; the nature of each material encountered; bit size and type used to drill each portion of the hole; length and type of each material used to plug the well; length of casing(s) removed, perforated or ripped or left in place; any sections where casing was cut or milled; and other pertinent information concerning sealing the well. Invoices, work-orders, and other records relating to all work on the well shall be maintained as part of this journal and provided to MSHA upon request.
- (7) After the operator has plugged the well as described in subparagraphs (d)(3) and/or (d)(4), the operator shall plug the adjacent hole, from the bottom to the surface, with Portland cement or a lightweight cement mixture.

The operator shall embed steel turnings or other small magnetic particles in the top of the cement near the surface to serve as a permanent magnetic monument of the well. In the alternative, a 4-inch or larger casing, set in cement, shall extend at least 36 inches above the ground level.

A combination of the methods outlined in subparagraphs (d)(3) and (d)(4) may have to be used in a single well, depending upon the conditions of the hole and the presence of casings. The operator and the District Manager shall discuss the nature of each hole. The District Manager may

require that more than one method be utilized. The mine operator may submit an alternative plan to the District Manager for approval to use different methods to address wells that cannot be completely cleaned out. The District Manager may require additional documentation and certification by a registered petroleum engineer to support the proposed alternative methods.

3. MANDATORY PROCEDURES WHEN MINING WITHIN A 100-FOOT DIAMETER BARRIER AROUND WELL

- a. A representative of the operator, a representative of the miners, the appropriate State agency, or the MSHA District Manager may request that a conference be conducted prior to intersecting any plugged or re-plugged well. Upon receipt of any such request, the District Manager shall schedule such a conference. The party requesting the conference shall notify all other parties listed above within a reasonable time prior to the conference to provide opportunity for participation. The purpose of the conference shall be to review, evaluate, and accommodate any abnormal or unusual circumstance related to the condition of the well or surrounding strata when such conditions are encountered.
- b. The operator shall intersect a well on a shift approved by the District Manager. The operator shall notify the District Manager and the miners' representative in sufficient time prior to intersecting a well in order to provide an opportunity to have representatives present.
- c. When using continuous mining methods, the operator shall install drivage sights at the last open crosscut near the place to be mined to ensure intersection of the well. The drivage sites shall not be more than 50 feet from the well. When using longwall-mining methods, distance markers shall be installed on 5-foot centers for a distance of 50 feet in advance of the well in the headgate entry and in the tailgate entry.
- d. The operator shall ensure that fire-fighting equipment including fire extinguishers, rock dust, and sufficient fire hose to reach the working face area of the well intersection (when either the conventional or continuous mining method is used) is available and operable during all well intersections. The fire hose shall be located in the last open crosscut of the entry or room. The operator shall maintain the water line to the belt conveyor tailpiece along with a sufficient amount of fire hose to reach the farthest point of penetration on the section. When the longwall mining method is used, a hose to the longwall water supply is sufficient.

- e. The operator shall ensure that sufficient supplies of roof support and ventilation materials shall be available and located at the last open crosscut. In addition, emergency plugs and suitable sealing materials shall be available in the immediate area of the well intersection.
- f. On the shift prior to intersecting the well, the operator shall service all equipment and check it for permissibility. Water sprays, water pressures, and water flow rates used for dust and spark suppression shall be examined and any deficiencies corrected.
- g. The operator shall calibrate the methane monitor(s) on the longwall, continuous mining machine, or cutting machine and loading machine on the shift prior to intersecting the well.
- h. When mining is in progress, the operator shall perform tests for methane with a handheld methane detector at least every 10 minutes from the time that mining with the continuous mining machine or longwall face is within 30 feet of the well until the well is intersected. During the actual cutting process, no individual shall be allowed on the return side until the well intersection has been completed, and the area has been examined and declared safe. All workplace examinations on the return side of the shearer will be conducted while the shearer is idle. The operator's most current Approved Ventilation Plan will be followed at all times unless the District Manager deems a greater air velocity for the intersect is necessary.
- i. When using continuous or conventional mining methods, the working place shall be free from accumulations of coal dust and coal spillages, and rock dust shall be placed on the roof, rib, and floor to within 20 feet of the face when intersecting the well. On longwall sections, rock dusting shall be conducted and placed on the roof, rib, and floor up to both the headgate and tailgate gob.
- j. When the well is intersected, the operator shall de-energize all equipment, and thoroughly examine and determine the area to be safe before permitting mining to resume.
- k. After a well has been intersected and the working place determined to be safe, mining shall continue inby the well a sufficient distance to permit adequate ventilation around the area of the well.
- If the casing is cut or milled at the coal seam level, the use of torches should not be necessary. However, in rare instances, torches may be used for inadequately or inaccurately cut or milled casings. No open flame shall be permitted in the area until adequate ventilation has been

established around the well bore and methane levels of less than 1.0% are present in all areas that will be exposed to flames and sparks from the torch. The operator shall apply a thick layer of rock dust to the roof, face, floor, ribs and any exposed coal within 20 feet of the casing prior to the use of torches.

- m. Non-sparking (brass) tools will be available and will be used exclusively to expose and examine cased wells.
- n. No person shall be permitted in the area of the well intersection except those actually engaged in the operation, including company personnel, representatives of the miners, personnel from MSHA, and personnel from the appropriate State agency.
- o. The operator shall alert all personnel in the mine to the planned intersection of the well prior to their going underground if the planned intersection is to occur during their shift. This warning shall be repeated for all shifts until the well has been mined through.
- p. The well intersection shall be under the direct supervision of a certified individual. Instructions concerning the well intersection shall be issued only by the certified individual in charge.
- q. If the mine operator cannot find the well in the longwall panel or if a development section misses the anticipated intersection, the operator shall cease mining to examine for hazardous conditions at the projected location of the well, notify the District Manager, and take reasonable measures to locate the well, including visual observation/inspection or through survey data. Mining may resume if the well is located and no hazardous conditions exist. If the well cannot be located, the mine operator shall work with District Manager to resolve any issues before mining resumes.
- r. The provisions of this Order do not impair the authority of representatives of MSHA to interrupt or halt the well intersection, and to issue a withdrawal order, when they deem it necessary for the safety of the miners. MSHA may order an interruption or cessation of the well intersection and/or a withdrawal of personnel by issuing either a verbal or written order to that effect to a representative of the operator, which order shall include the basis for the order. Operations in the affected area of the mine may not resume until a representative of MSHA permits resumption. The mine operator and miners shall comply with verbal or

- written MSHA orders immediately. All verbal orders shall be committed to writing within a reasonable time as conditions permit.
- s. A copy of this Order shall be maintained at the mine and be available to the miners.
- t. If the well is not plugged to the total depth of all minable coal seams identified in the core hole logs, any coal seams beneath the lowest plug will remain subject to the barrier requirements of 30 C.F.R. § 75.1700, should those coal seams be developed in the future.
- u. All necessary safety precautions and safe practices according to Industry Standards, required by MSHA regulations and State regulatory agencies having jurisdiction over the plugging site will be followed to provide the upmost protection to the miners involved in the process.
- v. All miners involved in the plugging or re-plugging operations will be trained on the contents of this Petition prior to starting the process and a copy of this Petition will be posted at the well site until the plugging or replugging has been completed.
- w. Mechanical bridge plugs should incorporate the best available technologies that are either required or recognized by the State regulatory agency and/or oil and gas industry.
- x. Within 30 days after this Order becomes final, the operator shall submit proposed revisions for its approved 30 C.F.R. Part 48 training plan to the District Manager. These proposed revisions shall include initial and refresher training on compliance with the terms and conditions stated in the Order. The operator shall provide all miners involved in well intersection with training on the requirements of this Order prior to mining within 150 feet of the next well intended to be mined through.
- y. The responsible person required under 30 C.F.R. § 75.1501 Emergency Evacuations, is responsible for well intersection emergencies. The well intersection procedures should be reviewed by the responsible person prior to any planned intersection.
- z. Within 30 days after this Order becomes final, the operator shall submit proposed revisions for its approved mine emergency evacuation and firefighting program of instruction required under 30 C.F.R § 75.1502. The operator will revise the program of instruction to include the hazards and evacuation procedures to be used for well intersections. All

underground miners will be trained in this revised plan within 30 days of submittal.

SUBJECT TO THE ABOVE TERMS AND CONDITIONS, and under the authority delegated by the Secretary of Labor to the Administrator for Coal Mine Safety and Health, and under § 101(c) of the Federal Mine Safety and Health Act of 1977, 30 U.S.C. § 811(c), and 30 C.F.R. Part 44, a modification of the application of 30 C.F.R. § 75.1700 at The Harrison County Coal Company's Harrison County Mine is hereby **GRANTED**.

DISTRIBUTION

Winfield Wilson
Office of the Solicitor, U.S. Dept. of Labor
201 12th St S, Suite 401
Arlington, VA 22202

Christopher D. Pence Hardy Pence PLLC 500 Lee Street East, Suite 701 Charleston, WV 25301

Stephen Gigliotti
Coal Mine Safety & Health, Safety Division
Mine Safety and Health Administration, U.S. Dept. of Labor
201 12th St S, Suite 401
Arlington, VA 22202

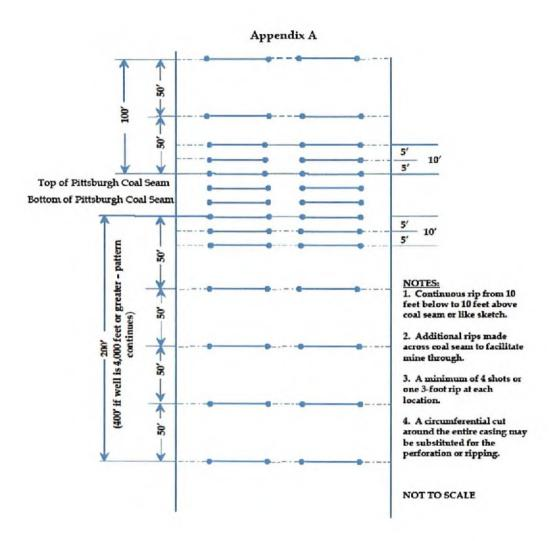
Sheila McConnell
Office of Standards Regulations and Variances
Mine Safety and Health Administration, U.S. Dept. of Labor
201 12th St S, Suite 401
Arlington, VA 22202

David Roddy Harrison County Coal Company 1 Bridge Street Monongah, WV 26554

Greg J. Norman, Director
West Virginia Office of Miners' Health Safety & Training
#7 Players Club Dr. Suite 2
Charleston WV 25311

Todd Toothman UMWA Representative, Harrison County Coal Mine 53 Casey Lane Metz, West Virginia 26585

David Hollis UMWA Representative, Harrison County Coal Mine P. O. Box 362 Pursglove, WV 26546



OFFICIAL SEAL

1604 Race Strant
Parkereburg, West Virginia 25:01

NOTARY PUBLIC STATE OF WEST VIRGINA/08/2022 CURTIS A. LUCAS

WR-38 DATE: 28-Sep-99

My commission expires: June 7, 2000

Oil and Gas Inspector:

Notary Public

STATE OF WEST VIRGINIA DIVISION OF ENVIRONMENTAL PROTECTION OFFICE OF OIL AND GAS

AFFIDAVIT OF PLUGGING AND FILLING WELL

	their respective address SOUTHERN COUN		NOperator We	ll No.: <u>B W F</u>	PETERSON 22	Office of Of Permit	1 & G23
LOCATION:	Elevation: 10 District: GRANT Latitude: 11550 Longitude: 7800	Feet South of	County: 39 Deg.		Sec.	OCT 1 9 WV Divis	sion of
well Type: 0	DIL X GAS	_					
P	UCAS WELL SER O BOX 4652 ARKERSBURG WV	26104	oal Operator r Owner	555 17th DENVER CO		AL	
Agent:CURT	IS A LUCAS		or Owner				
Permit Issue	d Date:						
County of	WETZEL	SS:					
according to wells and we filling the ab Director, say	PERKINS law depose and say re employed by the ove well, and R y that said work wa was plugged and fi	that they are exp above named we ANDAL MICK as commenced of	perienced in the little operator, and note 29th	e work of plug d participated i Oil andGas In	gging and filling oil in the work of plugg aspector represent	ing and	
according to wells and we filling the ab Director, say that the well	law depose and say re employed by the ove well, and Ry that said work was plugged and file.	that they are exp above named we ANDAL MICK as commenced of lied in the following	n the29t) manner:	e work of plug d participated i Oil andGas In day of S	gging and filling oil n the work of plugg aspector represent september , 19	and gas jing and ting the মূণ্ৰ, and	
according to wells and we filling the ab Director, say that the well TYPE Found br	law depose and say re employed by the ove well, and Ry that said work was plugged and find FROM idge @ 830' -	that they are exp above named we ANDAL MICK as commenced of lled in the following TO drove bride	n the 29th manner: PIPE RE	e work of plug d participated i Oil andGas lo day of S MOVED O - can ge	gging and filling oil n the work of plugg rspector represent september , 19 LEFT t no deeper	and gas ging and ting the gg, and	caving
according to wells and we filling the ab Director, say that the well TYPE Found br Cement	law depose and say re employed by the ove well, and Ry that said work was plugged and file FROM idge @ 830' - 2070	that they are expanded we have named we have as commenced of led in the following to the have bride 1830 (to	perienced in the li operator, and the 29th in the 29th in manner: PIPE RETE to 2090	e work of plug d participated in Oil andGas In day of Section 1	gging and filling oil n the work of plugg rspector represent september , 19 LEFT t no deeper	and gas jing and ting the GG, and - Well	caving
according to wells and we filling the ab Director, say that the well TYPE Found br Cement Cement	law depose and say re employed by the ove well, and Ry that said work was plugged and file 830' - 2070 1422	that they are expanded in the following the commenced of the commence o	perienced in the li operator, and in the 29th in manner: PIPE RESTREETED TO THE PERION THE PERION TO THE PERION T	e work of plug d participated in Oil andGas In day of S MOVED - can ge 5 3/16" ted 7" csc	gging and filling oil n the work of plugg rspector represent eptember .19 LEFT t no deeper previously present and the service of the service	and gas jing and ting the gg, and - well ulled 2	caving
according to wells and we filling the ab Director, say that the well TYPE Found br Cement Cement	law depose and say re employed by the ove well, and Ry that said work was plugged and fill FROM idge @ 830' - 2070 1422 910	that they are expanded we have named we have as commenced of the following the hard of the	perienced in the li operator, and in the 29th in manner: PIPE RESTRICT TO THE PROPERTY OF T	e work of plug d participated i Oil andGas In day of S MOVED - can ge 5 3/16" ted 7" csc 1381	gging and filling oil n the work of plugg rspector represent september .19 LEFT t no deeper previously previously previously previously previously 40 40	and gas jing and ting the 199, and - well ulled 2	caving
according to wells and we filling the ab Director, say that the well TYPE Found br Cement Cement Cement	law depose and say re employed by the ove well, and Ry that said work was plugged and file ROM idge 830' - 2070 1422 910 400	that they are expanded in the following the second of the following the second of the following the second of the	n the29t) In the29t) In manner: PIPE RE THE to 2090 Agged) Perforat 6 5/8 Perforat	e work of plug d participated i Oil andGas In day of S MOVED - can ge 5 3/16" ted 7" csc 1381 ted 8" csc	gging and filling oil n the work of plugg rspector represent september .19 LEFT t no deeper previously previo	and gas jing and ting the gg, and - well ulled 2 94	caving
according to wells and we filling the ab Director, say that the well TYPE Found br Cement Cement	law depose and say re employed by the ove well, and Ry that said work was plugged and fill FROM idge @ 830' - 2070 1422 910	that they are expanded we have named we have as commenced of the following the hard of the	n the29t) In the29t) In manner: PIPE RE THE to 2090 Agged) Perforat 6 5/8 Perforat	e work of plug d participated i Oil andGas In day of S MOVED - can ge 5 3/16" ted 7" csc 1381 ted 8" csc	gging and filling oil n the work of plugg rspector represent september .19 LEFT t no deeper previously previo	and gas jing and ting the gg, and - well ulled 2 94	caving
according to wells and we filling the ab Director, say that the well TYPE Found br Cement Cement Cement	law depose and say re employed by the ove well, and Ry that said work was plugged and file 830' - 2070 1422 910 400 100	that they are expanded we have named we annual MICK as commenced of led in the following to the second of the seco	n the29th In operator, and In the29th Ing manner: PIPE RE THE to 2090 Agged) Perforate 6 5/8 Perforate 8 1/4	e work of plug d participated i Oil andGas In day of S MOVED - can ge 5 3/16" ted 7" csc 1381 ted 8" csc 323	gging and filling oil n the work of plugg rspector represent september .19 LEFT t no deeper previously previo	and gas jing and ting the gg, and - well ulled 2 94	caving
according to wells and we filling the ab Director, say that the well TYPE Found br Cement Cement Cement Cement Cement Cement Description	law depose and say re employed by the ove well, and Ry that said work was plugged and file 830' - 2070 1422 910 400 100	that they are expanded we have named we annual MICK as commenced of led in the following TO drove bride 1830 (t. 1322 810 300 surface etween each coint 7" csg	perienced in the li operator, and in the 29th ing manner: PIPE RESTRICT TO THE PERIOD	e work of plug d participated if Oil andGas In day of Section 1	LEFT t no deeper previously propertion of the work of pluggerspector representations of the previously propertion of the previously properties of the previously	and gas jing and ting the 199, and 199,	CEIVED f Oil and Gas
according to wells and we filling the ab Director, say that the well TYPE Found br Cement Cement Cement Cement Cement Obscription Description plugging and	law depose and say re employed by the ove well, and Ry that said work was plugged and file. FROM idge @ 830' - 2070 1422 910 400 100 gel placed be an of monument: 1 jets of the said work was plugged and file.	that they are expanded that they are expanded to the following the following that the following the following that the following that the following the following that the following the foll	perienced in the li operator, and in the 29th ing manner: PIPE RESTRICT TO THE PERIOD	e work of plug d participated if Oil andGas In day of Section 1	LEFT t no deeper previously properties and the summer of pluggers and the summer of pluggers and the summer of the	and gas jing and ting the 199, and 199,	CEIVED

MV 0 1 23

103-1580N

Well Sold to J.		ductions 11		OI ETION	W. 990 A
3001H			MI—COM	PLETION	CO.
SERIAL NOFAF	M_PETE	ISON.B.W.		WELL No	
ELEVATION	. n 5	<u>, </u>	E,		<u></u>
LEASE NO. 1.00			4564	AAP No	2853
WATERS OF Mickery	amp Price	es Fork.	So.Fork	Fishing	Creek
DISTRICT Gras	t COUNT	, Wetze	I STAT	. W.Va	•
DRILLING COMMENCED S	/11/1896	COMPLETED_	10/27/18	96 DEPTH_	2076
BANDE	Top	Воттон	ELEV. TOP	10 CASI	325
POH. COAL ON HIS LINE	860	868		8 1/4	1395
Big Injun Sand	2146	2301		6 5/8	1875
1st Pay	2246			5 3/16-	
Fifty Foot	2888	2898		5	335
Stray Sand	2942	2962			
Gordon Sand	2964			PACKERS AND	DEPTH BET .
1st Pay	2967				
INITIAL PROD_ '95 Bb	B.	SAND_	ie Imi.	.DEPTH22	45
GAS TEST	••	••			
0/6/1000	RTS 10		. 11 .,.	:4. 224	5
REMARKS_ *					
Driland_t	o_Gordon	Sand 3/	7/05 - 5/	1/05. 22	261-2976
REPORTED BY WETZEL	DISTRI	CT	ADAN	DONED_2-	10-55
. 17 15 1 24 16 1	TDISTRIC	٠٠٠.			

RECEIVED
Office of Oil and Gas

FEB 1 4 2022

WV Department of Environmental Protection

04/08/2022

	0052	Acres	4564	Farm Name	⁸ Peters	on, B.W.		We	II No. 22
1. 5 S. E	. W	/6	Loc	ation Made Apa	16 10	96 P	urchased F	rom	
livit District Gra	nt		Rig	Completed Jur	ne 20, 18	96 D	ate Purcha	sed j	
A	zel		Dry	Commenced Se	pt. 11, 1	896 - S	old To	71.00.	
hala .	st Vire	ginia	Dry	Completed Oct	. 27. 18	96 D		,	1580P
A Rights Owned B	y :		Dry	Contractor Qui	lrk Bros.	, D	ate Abando	ned	
	FOR	MATION	ing englebel () in	market Automotive		and the second the second of a	SING REC	ORD	
Kind	Тор	Bottom	Steel Line Moas.	Tests	Size	Bottom Casing Stool Line	Put In Wolf Tally Mons.	Pulled Tally Moas.	Comente
onductor		16		1 1 4	10		325	325	Date
oal, Pitts.	860 1375	868 1390			83	•	1395 1875	ţ	Sizo Csg. Top "
elt Sand	1775	1	•		6 5/8 5 3/I	6 liner	335	1	Bot. "
ig Lime	2078	•				2145		j	:
cncil Cave	2073 2146	2078			5 3/1	6	2313		
.st.Pay Oil	1	7266	2153		[PAC	KERS AND	SHOES	•
Depth was	<u>.</u>	2261			Kin	d	Size	Dopth Set	Date Set
ifty Foot	2888					- :		İ	
oulder	2913			Office of Circles -3.					: :
tray Sand ordon Sand	2942 2964			_	2-26-22	TOF	RPEDO RE	CORD	*
st.Pay Oil	2967	•		SEP 2 193	TATE MALL AND A 1 TO 1	e Tarmay mar had iki iki	· •• _	•	
0-1-3		2976		NV Linita of			Size Shell. To		om Ros i't
Total		25/0			Sept. 6,	99 10 103 20	ľ	245 245 :	٠.
				ار میں اور	Feb.21,		201 2	963 :	• •
	· · ·	APPLIES.			Jan. 7,1		1012"2	96 <u>4</u> .9 <i>03 197</i>	
					11 4- 41	1 40	20 -	·103 · <i>J</i> / /	
		i					!		:
12-12-119	7/1/	and do	بر ب	100	To The Control of The Land	DRI	LLING DE	EPER	
	•				Commenced	Completed	Orlginal	, Final Depti	Contracto
		:			3/7/05	5/1/05	· ;	2976	S.P.0
:			•				:	•	
· .	:				Sin managa	ABAN	DONMENT	RECORD	
:					Filled With	From	То	Size ' Ki	PLUG (z.
		:		·			1		•
			:	<u>;</u>	!	i !	•		:
				į	·	•			
			•	.;		į			;
								RECEIVED) d Gas
Initial Prod. Sand	· *	At Completion	7¢1301Daya A	Aller 🖈			•	FEB 1 4 2	022
ii 95 iii	;	!			APPROVED	•	.· Fi	WV Departme	nt of
Git in Barrata Cas in M. Cu. Ft.						TESTS, NE		04/0	
o to the second of the second second			<u> </u>						

WW-4A Revised 6-07

1) Date:	JANUAR'	Y 20, 2	022		
2) Operator's Well Number	JANUARY 20, 2022 Well Number 7299				
3) API Well No.: 47 -	103		01580		

STATE OF WEST VIRGINIA

		APPLICATIO			
4) Surface Ow	ner(s) to be served:	5)	(a) Coal Operato	r	
(a) Name	MAGNOLIA LAND PA	RTNERS LLC.	/ Name	WEST VIRGINIA LAND RESOL	JRCES INC.
Address	104 S 20TH ST SUITE	ĒΑ	Address	1 BRIDGE STREET	
	PHILADELPHIA, PA 1	9103		MONONGAH, WV 26554	
(b) Name			(b) Coal Ov	vner(s) with Declaration	
Address			Name		
			Address		
(c) Name			Name		
Address			Address		
3) Inspector	BRYAN HARRIS		(c) Coal Le	ssee with Declaration	
Address	P.O. BOX 157		Name		
	VOLGA, WV 26238		Address		
Telephone	(304) 553-6087		-		
(1) The well (2) The reason	application to Plug and A its and the plugging work plat (surveyor's map) show	bandon a Well on I order; and ving the well locate is is that you have rig	Form WW-4B, which on on Form WW-6.	eived this Form and the follows sets out the parties involved in sets out the parties involved in the	in the work and describes the
(1) The well (2) The The reason However, y Take notice accompany Protection, the Application	application to Plug and Alits and the plugging work plat (surveyor's map) show you received these document ou are not required to take any e that under Chapter 22-6 of the ing documents for a permit to with respect to the well at the	bandon a Well on I order; and ving the well location is is that you have rigous y action at all, he West Virginia Code to plug and abandon a vertice of the control of the	Form WW-4B, which on on Form WW-6. whits regarding the appliable, the undersigned well with the Chief of the the attached Application or certified mail or de-	sets out the parties involved i	in the work and describes the instructions on the reverses side and this Notice and Application and inia Department of Environmental True WW-6. Copies of this Notice
(1) The well (2) The The reason However, y Take notice accompany Protection, the Application	application to Plug and Alits and the plugging work plat (surveyor's map) show you received these document ou are not required to take any e that under Chapter 22-6 of the documents for a permit to with respect to the well at the tition, and the plat have been	bandon a Well on I order; and ving the well located is is that you have rig y action at all. The West Virginia Code plug and abandon a velocation described or mailed by registered ay of mailing or deliver	Form WW-4B, which on on Form WW-6. whits regarding the appliable, the undersigned well with the Chief of the of the attached Applicate or certified mail or derry to the Chief.	eation which are summarized in the operator proposes to file or has file of Oil and Gas, West Virgion and depicted on the attached Fo divered by hand to the person(s) national depicted on the person(s) national depicted on the person(s) national depicted on the person(s) national depicted by hand to the person (s) national depicted b	in the work and describes the instructions on the reverses side and this Notice and Application and inia Department of Environmental True WW-6. Copies of this Notice
(1) The well (2) The reason However, y Take notice accompany Protection, the Applicacertain circ	application to Plug and A its and the plugging work plat (surveyor's map) show you received these document ou are not required to take any e that under Chapter 22-6 of the ing documents for a permit to with respect to the well at the atton, and the plat have been umstances) on or before the discovered to the discover	bandon a Well on I order; and ving the well location is is that you have rigous action at all, the West Virginia Code of plug and abandon a velocation described or mailed by registered ay of mailing or deliver Well Operator	Form WW-4B, which on on Form WW-6. This regarding the application of the undersigned well with the Chief of the other of the certified mail or deep to the Chief. WEST VIRGINIA LAN	eation which are summarized in the operator proposes to file or has file of Oil and Gas, West Virgion and depicted on the attached Fo divered by hand to the person(s) national depicted on the person(s) national depicted on the person(s) national depicted on the person(s) national depicted by hand to the person (s) national depicted b	in the work and describes the instructions on the reverses side and this Notice and Application and inia Department of Environmental True WW-6. Copies of this Notice
(1) The well (2) The reason However, y Take notice accompany Protection, the Applicacertain circ	application to Plug and A its and the plugging work plat (surveyor's map) show you received these document ou are not required to take any e that under Chapter 22-6 of thing documents for a permit to with respect to the well at the ation, and the plat have been umstances) on or before the documents or or before the documents.	bandon a Well on I order; and ving the well location is is that you have rig y action at all. the West Virginia Code or plug and abandon a velocation described or mailed by registered ay of mailing or deliver. Well Operator By:	Form WW-4B, which on on Form WW-6. This regarding the application of the undersigned well with the Chief of the other of the other of the chief of the Chief. WEST VIRGINIA LANDAVID RODDY	cation which are summarized in the operator proposes to file or has file to Office of Oil and Gas, West Virgion and depicted on the attached Folivered by hand to the person(s) no ND RESOURCES INC.	in the work and describes the instructions on the reverses side and this Notice and Application and inia Department of Environmenta or WW-6. Copies of this Notice
(1) The well (2) The reason However, y Take notice accompany Protection, the Applicacertain circ	application to Plug and Alits and the plugging work plat (surveyor's map) show you received these document ou are not required to take any e that under Chapter 22-6 of thing documents for a permit to with respect to the well at the ation, and the plat have been umstances) on or before the discovery public of the Corner of	bandon a Well on I order; and ving the well located is is that you have rig y action at all, the West Virginia Cod plug and abandon a velocation described or mailed by registered ay of mailing or deliver Well Operator By: Its:	Form WW-4B, which on on Form WW-6. The separating the appliance of the control of the strategy of the control of the control of the control of the Chief. WEST VIRGINIA LANDAVID RODDY PROJECT ENGINEE	cation which are summarized in the operator proposes to file or has file to Office of Oil and Gas, West Virgion and depicted on the attached Folivered by hand to the person(s) no ND RESOURCES INC.	in the work and describes the instructions on the reverses side and this Notice and Application and inia Department of Environmental True WW-6. Copies of this Notice
(1) The well (2) The The reason However, y Take notice accompany Protection, the Applicacertain circ	application to Plug and Alits and the plugging work plat (surveyor's map) show you received these document ou are not required to take any e that under Chapter 22-6 of the ing documents for a permit to with respect to the well at the atton, and the plat have been umstances) on or before the discovered to the complete the discovered to the complete the discovered to the complete to the complete the discovered to the complete the	bandon a Well on I order; and ving the well location is is that you have rig y action at all. the West Virginia Code or plug and abandon a velocation described or mailed by registered ay of mailing or deliver. Well Operator By:	Form WW-4B, which on on Form WW-6. The strength of the chief of the strength of the chief of the chief of the chief of the chief of the chief. WEST VIRGINIA LANDAVID RODDY PROJECT ENGINEE 1 BRIDGE STREET	eation which are summarized in the operator proposes to file or has file or Office of Oil and Gas, West Virgion and depicted on the attached Folivered by hand to the person(s) nation of the person o	in the work and describes the instructions on the reverses side and this Notice and Application and inia Department of Environmenta or WW-6. Copies of this Notice
(1) The well (2) The The reason However, y Take notice accompany Protection, the Applicacertain circ	application to Plug and A its and the plugging work plat (surveyor's map) show you received these document ou are not required to take any e that under Chapter 22-6 of the ing documents for a permit to with respect to the well at the attion, and the plat have been umstances) on or before the discovered to the discove	bandon a Well on I order; and ving the well location is is that you have rig y action at all. The West Virginia Code is plug and abandon a vertical location described or mailed by registered ay of mailing or deliver well Operator By: Its: Address	Form WW-4B, which on on Form WW-6. The standard signed well with the Chief of the standard mail or deep to the Chief. WEST VIRGINIA LANDAVID RODDY PROJECT ENGINEE 1 BRIDGE STREET MONONGAH, WV 26	eation which are summarized in the operator proposes to file or has file or Office of Oil and Gas, West Virgion and depicted on the attached Folivered by hand to the person(s) nation of the person o	in the work and describes the instructions on the reverses side and this Notice and Application and inia Department of Environmental orm WW-6 Copies of this Notice armed above (or by publication in
(1) The well (2) The The reason However, y Take notice accompany Protection, the Applicacertain circ	application to Plug and Alits and the plugging work plat (surveyor's map) show you received these document ou are not required to take any e that under Chapter 22-6 of the ing documents for a permit to with respect to the well at the attion, and the plat have been umstances) on or before the deletion of the well at the company of the plat have been umstances on or before the deletion.	bandon a Well on I order; and ving the well located is is that you have rig y action at all, the West Virginia Cod plug and abandon a velocation described or mailed by registered ay of mailing or deliver Well Operator By: Its:	Form WW-4B, which on on Form WW-6. The strength of the chief of the strength of the chief of the chief of the chief of the chief of the chief. WEST VIRGINIA LANDAVID RODDY PROJECT ENGINEE 1 BRIDGE STREET	eation which are summarized in the operator proposes to file or has file or Office of Oil and Gas, West Virgion and depicted on the attached Folivered by hand to the person(s) nation of the person o	in the work and describes the instructions on the reverses side and this Notice and Application and inia Department of Environmental The WW-6 Copies of this Notice armed above (or by publication in RECEIVED
(1) The well (2) The reason However, y Take notice accompany Protection, the Applicacertain circ	application to Plug and A its and the plugging work plat (surveyor's map) show you received these document ou are not required to take any e that under Chapter 22-6 of the ing documents for a permit to with respect to the well at the attion, and the plat have been umstances) on or before the discovered to the discove	bandon a Well on I order; and ving the well location is is that you have rig y action at all. the West Virginia Code of plug and abandon a velocation described or mailed by registered ay of mailing or deliver. Well Operator By: Its: Address Telephone	Form WW-4B, which on on Form WW-6. The standard signed well with the Chief of the standard mail or deep to the Chief. WEST VIRGINIA LANDAVID RODDY PROJECT ENGINEE 1 BRIDGE STREET MONONGAH, WV 26	cation which are summarized in the operator proposes to file or has file to Office of Oil and Gas, West Virgion and depicted on the attached Foslivered by hand to the person(s) national depicted on the attached Foslivered by hand to the person(s) national depicted on the attached Foslivered by hand to the person(s) national depicted on the person (s) national depicted on the attached Foslivered by hand to the person (s) national depicted on the person (s) na	in the work and describes the instructions on the reverses side of this Notice and Application and inia Department of Environmental orm WW-6. Copies of this Notice amed above (or by publication in RECEIVED

The Office of Oil and Gas processes your personal information, such as name, address and phone number, as a part of our regulatory duties. Your personal information may be disclosed to other State agencies or third parties in the normal course of business or as needed to comply with statutory or regulatory requirements, including Freedom of Information Act requests. Our office will appropriately secure your personal information. If you have any questions about our use of your personal information, please contact DEP's Chief Privacy Officer at depprivacyoffier@wv.gov.

4710301580Ps

P	U.S. Postal Service™ CERTIFIED MAIL® RECE Domestic Mail Only	IPT
9	For delivery information, visit our website at	www.usps.com®.
2020	OFFICIAL Certified Mail Fee	USE
0001 0	Extra Services & Fees (check box, add fee as appropriate) Return Receipt (hardcopy) Return Receipt (electronic) Certified Mail Restricted Delivery Adult Signature Required \$	Postmark Here
0770	Adult Signature Restricted Delivery \$ Postage \$ Total Postage and Fees \$	S C
7019	Sent To A	tners Flant 3 19107
-	Sec. 3010, April 2015 PSN 7530 02-000-9047 Sec.	Reverse for Instructions

RECEIVED Office of Oil and Gas

FEB 1 4 2022

WV Department of Environmental Protection

API No.	47-103-01580 P
Farm Name	
Well No.	7299

INSTRUCTIONS TO COAL OPERATORS OWNERS AND LESSEE

The well operator named on the obverse side of WW-4 (B) is about to abandon the well described in the enclosed materials and will commence the work of plugging and abandoning said well on the date the inspector is notified. Which date shall not be less then five days after the day on which this notice and application so mailed is received, or in due course should be received by the Department of Environmental Protection Office of Oil & Gas.

This notice and application is given to you in order that your respective representatives may be present at the plugging and filling of said well. You are further notified that whether you are represented or not the operator will proceed to plug and fill said well in the manner required by Section 24, Article 6, Chapter 22 of the Code and given in detail on obverse side of this application.

NOTE: If you wish this well to be plugged according to 22-6-24(d) then as per Regulation 35CSR4-13.9 you must complete and return to this office on form OB-16 "Request by Coal Operator, Owner, or Lessee for plugging" prior to the issuance of this plugging permit.

WAIVER

	WILLTER	
has examined this proposed plugging world	corder. The undersigned hoperator has complied wit	/ of the coal under this well location as no objection to the work proposed to be h all applicable requirements of the West
Date: 1/31/22	By: 1 & &	Ray

RECEIVED
Office of Oil and Gas

FEB 1 4 2022



WW-9 (5/16)

API Number 47 -	103	-	01580
Operator's Well No.	720	79	

STATE OF WEST VIRGINIA DEPARTMENT OF ENVIRONMENTAL PROTECTION OFFICE OF OIL AND GAS

FLUIDS/ CUTTINGS DISPOSAL & RECLAMATION PLAN	
Operator Name_WEST VIRGINIA LAND RESOURCES INC. OP Code	
Watershed (HUC 10) PRICE RUN OF SOUTH FORK FISHING CREEK Quadrangle BIG RUN W.VA	
Do you anticipate using more than 5,000 bbls of water to complete the proposed well work? Yes No Will a pit be used? Yes No	V
If so, please describe anticipated pit waste:	
Will a synthetic liner be used in the pit? Yes No If so, what ml.?	
Proposed Disposal Method For Treated Pit Wastes:	
Land Application (if selected provide a completed form WW-9-GPP) Underground Injection (UIC Permit Number Reuse (at API Number Off Site Disposal (Supply form WW-9 for disposal location) Other (Explain Tanks, see attached letter	
Will closed loop system be used? If so, describe: Yes, Gel circulated from tank thru well bore and returned to tank	
Drilling medium anticipated for this well (vertical and horizontal)? Air, freshwater, oil based, etc. Gelor Cement	
-If oil based, what type? Synthetic, petroleum, etc.	
Additives to be used in drilling medium? Bentonite, Bicarbonate of Soda	
Drill cuttings disposal method? Leave in pit, landfill, removed offsite, etc. Shaker cutting buried on site.	
-If left in pit and plan to solidify what medium will be used? (cement, lime, sawdust) N/A	
-Landfill or offsite name/permit number? N/A	
Permittee shall provide written notice to the Office of Oil and Gas of any load of drill cuttings or associated waste West Virginia solid waste facility. The notice shall be provided within 24 hours of rejection and the permittee sha where it was properly disposed.	e rejected at any ill also di sclose
I certify that I understand and agree to the terms and conditions of the GENERAL WATER POLLUTIO on April 1, 2016, by the Office of Oil and Gas of the West Virginia Department of Environmental Protection. I provisions of the permit are enforceable by law. Violations of any term or condition of the general permit and/or corregulation can lead to enforcement action. I certify under penalty of law that I have personally examined and am familiar with the information application form and all attachments thereto and that, based on my inquiry of those individuals immediately responsible information. I believe that the information is true, accurate, and complete. I am aware that there are significant to the information, including the possibility of fine or imprisonment.	understand that the other applicable law submitted on this possible for a braining
Company Official Signature	RECEIVED
Company Official (Typed Name) David Roddy	Office of Oil and Gas
Company Official Title Project Engineer	FEB 1 4 2022
Subscribed and swom before me this Z8 day of January . 2023	WV Department of Environmental Protection
	OFFICIAL
Notary Public No	OFFICIAL NOTARY PUS

Consolidation Coal Company Northern West Virginia Operations 1 Bridge Street Monongah, WV 26554

phone: 304-534-4748 fax: 304-534-4739

e-mail: ronnieharsh@consolenergy.com

web: www.coalsource.com

*Name: RONNIE HARSH *title: Project Engineer

April. 7, 2014

Department of Environmental Protection Office of Oil and Gas 601 57th Street, SE Charleston, WV 25304-2345 Phone: (304) 926-0499 Fax: (304) 926-0452

To Whom It May Concern:

As per the Department of Environmental Protection, Office of Oil and Gas request, Consolidation Coal Company, Northern West Virginia Operations, submits the following procedures utilizing pit waste.

Upon submitting a well work application (without general permit for Oil and Gas Pit Waste Discharge Application), Consolidation Coal Company, Northern West Virginia Operations, will construct no pits, but instead will use mud tanks to contain all drilling muds.

Once the well is completed, that material (minus the cave material) will be trucked to the next well to be plugged or to DEP impoundment facilities number U-78-83, U-104-83, or U-1011-93.

Sincerely,

Ronnie Harsh Project Engineer

Rome Wand

RECEIVED Office of Oil and Gas

FEB 1 4 2022

WV Department of Environmental Protection

04/08/2022

Operator's Well No. 7297

Propos	ed Revegetation Treatmo	ent: Acres Disturbed 1		Preveg etation pH	
	Lime 3	Tons/acre or to come	ct to pH 6.0		
	Fertilizer type 10-20-	-20 or equivalent			
	Fertilizer amount 500		lbs/acre		
	Mulch_ 2		Tons/acre		
			Seed Mixtures		
	Temp	oorary		Permane	ent
	Seed Type	lbs/acre		Seed Type	lbs/acre
See	Attachment	100	See	Attachment	100
			-		
				4 3k 70	
Attach					
AHISOD:					
		nd proposed area for lan	d application (unle	ss engineered plans including	ng this info have been
Maps(s provide	o) of road, location, pit and ad). If water from the pit	will be land applied, pr	d application (unle: ovide water volume	ss engineered plans includi e, include dimensions (L, V	ng this info have been V, D) of the pit, and dimension
Maps(s provide	of road, location, pit as	will be land applied, pr	d application (unles	ss engineered plans includi e, include dimensions (L, V	ng this info have been V, D) of the pit, and dimension
Maps(s provide (L, W),	o) of road, location, pit and ad). If water from the pit	will be land applied, pre land application area.	ovide water volume	ss engineered plans includi c, include dimensions (L, V	ng this info have been V, D) of the pit, and dimension
Maps(s provide (L, W),	s) of road, location, pit and area in acres, of the	will be land applied, pre land application area.	ovide water volume	ss engineered plans includi e, include dimensions (L, V	ng this info have been V, D) of the pit, and dimension
Maps(s provide (L, W), Photoc	s) of road, location, pit and all of water from the pit and area in acres, of the opied section of involved	will be land applied, pre- land application area. d 7.5' topographic sheet	ovide water volume	e, include dimensions (L, V	V, D) of the pit, and dimension
Maps(s provide (L, W), Photoc	o) of road, location, pit and od). If water from the pit and area in acres, of the opied section of involved oproved by:	will be land applied, pre land application area. d 7.5' topographic sheet	ovide water volume	e, include dimensions (L, V	V, D) of the pit, and dimension
Maps(s provide (L, W), Photoc Plan Aj	o) of road, location, pit and od). If water from the pit and area in acres, of the opied section of involved oproved by:	will be land applied, pre land application area. d 7.5' topographic sheet	ovide water volume	e, include dimensions (L, V	V, D) of the pit, and dimension
Maps(s provide (L, W). Photoc Plan Ap	o) of road, location, pit and od). If water from the pit and area in acres, of the opied section of involved oproved by:	will be land applied, pre land application area. d 7.5' topographic sheet	ovide water volume	e, include dimensions (L, V	V, D) of the pit, and dimension
Maps(s provide L, W), Photoc	o) of road, location, pit and od). If water from the pit and area in acres, of the opied section of involved oproved by:	will be land applied, pre land application area. d 7.5' topographic sheet	ovide water volume	e, include dimensions (L, V	V, D) of the pit, and dimension
Maps(s provide L, W), Photoc	o) of road, location, pit and od). If water from the pit and area in acres, of the opied section of involved oproved by:	will be land applied, pre land application area. d 7.5' topographic sheet	ovide water volume	e, include dimensions (L, V	V, D) of the pit, and dimension
Maps(s provide L, W), Photoc Plan Ap	o) of road, location, pit and od). If water from the pit and area in acres, of the opied section of involved oproved by:	will be land applied, pre land application area. d 7.5' topographic sheet	ovide water volume	e, include dimensions (L, V	V, D) of the pit, and dimension
Maps(s provide (L, W), Photoc Plan Aj	o) of road, location, pit and od). If water from the pit and area in acres, of the opied section of involved oproved by:	will be land applied, pre land application area. d 7.5' topographic sheet	ovide water volume	e, include dimensions (L, V	V, D) of the pit, and dimension
Maps(s provide (L, W), Photoc Plan Aj	o) of road, location, pit and od). If water from the pit and area in acres, of the opied section of involved oproved by:	will be land applied, pre land application area. d 7.5' topographic sheet	ovide water volume	e, include dimensions (L, V	V, D) of the pit, and dimension
Maps(s provide (L, W). Photoc Plan Ap	o) of road, location, pit and od). If water from the pit and area in acres, of the opied section of involved oproved by:	will be land applied, pre land application area. d 7.5' topographic sheet	ovide water volume	e, include dimensions (L, V	V, D) of the pit, and dimension
Maps(s provide (L, W). Photoc Plan Ap	o) of road, location, pit and od). If water from the pit and area in acres, of the opied section of involved oproved by:	will be land applied, pre land application area. d 7.5' topographic sheet	ovide water volume	e, include dimensions (L, V	V, D) of the pit, and dimension
Maps(s provide (L, W). Photoc Plan Ap	o) of road, location, pit and od). If water from the pit and area in acres, of the opied section of involved oproved by:	will be land applied, pre land application area. d 7.5' topographic sheet	ovide water volume	e, include dimensions (L, V	V, D) of the pit, and dimension
Maps (s provide (L, W), Photoc	o) of road, location, pit and all. If water from the pit and area in acres, of the opied section of involves opproved by:	will be land applied, pre land application area. d 7.5' topographic sheet	ovide water volume	e, include dimensions (L, V	V, D) of the pit, and dimension
Maps(s provide (L, W). Photoc Plan Ap Comme	o) of road, location, pit and od). If water from the pit and area in acres, of the opied section of involved oproved by:	will be land applied, pre land application area. d 7.5' topographic sheet	ovide water volume	e, include dimensions (L, V	V. D) of the pit, and dimension

NOTICE TO CONSUMERS

Notice Arbitation/conclusion/mediation required by several states. Under the seed taxes of several states, which seems on conceitation is required as a proroquista to maintaining a legal action based upon the batter of seed, to which this notice is statched, to produce as represented. The consumer that Be a complaint fewort In AR, FL, IN, MS, SC, TX, WA, signed only CA, ID, ND, SD) along with the required thing les (where applicable) with the transmission of Protection Secretary of Agricultural Carco within such time as to permit appeared of the craps, plants, or trees by the designated agency and the seedsman from whom the seed was purchased. A copy of the complaint shall be yould to the selfer by catiled or repstined mail or an otherwise provided by state status.

NOTICE TO BUYER WE WARRANT
THAT SEEDS WE SELL WILL CONFORM
TO THE LABEL DESCRIPTION RECUIRED
UNDER STATE AND REDERAL LAWS.
WITHIN RECOGNIZED TO LERANCES. WE
MAKE NO WARRANTIES. BOPRESSED
OF IMPOUND FOR CONTINUENT,
HITNESS FOR PURPOSE, OR OTHERWISE,
WHICH WOULD EXTEND BEYOND SUCH
DESCRIPTIONS, AND MANY EVENT CUR
LIABILITY FOR BREACH OF ANY WARRANTY
OR COMPACT WITH RESPECT TO SUCH
SEED IS LUMITED TO THE PURCHASE
PHICE OF SUCH ISSEDS.

MIXTURE-COASTAL	(12) 150 3 11 15 15 15 15 15 15 15 15 15 15 15 15					
CROP: .58	INERT: 1.56 WEED SEED:	.26				
KIND ANNIAL RYEGRASS ORCHARDGRASS CORTING MATERIAL PERENIAL RYEGRASS CLOVER CONTING MATERIAL TIMOTHY BIRDSFOOT TREFOIL CONTING MATERIAL LABING CLOVER CONTING MATERIAL	VARIETY HAGNIM POTOMAC LINN NOT STATED CLIMAX NOT STATED SEMINOLE		. 9. 22. 95. 35.85	PURE 98 98 98 98 98 98 98 98 98 98 98 98 98	HARD	DORM TEST - 90 11/16 - 90 11/16 - 90 11/16 - 90 12/16 - 90 12/16 - 90 11/16 - 90 11/16

Hemo Treatments

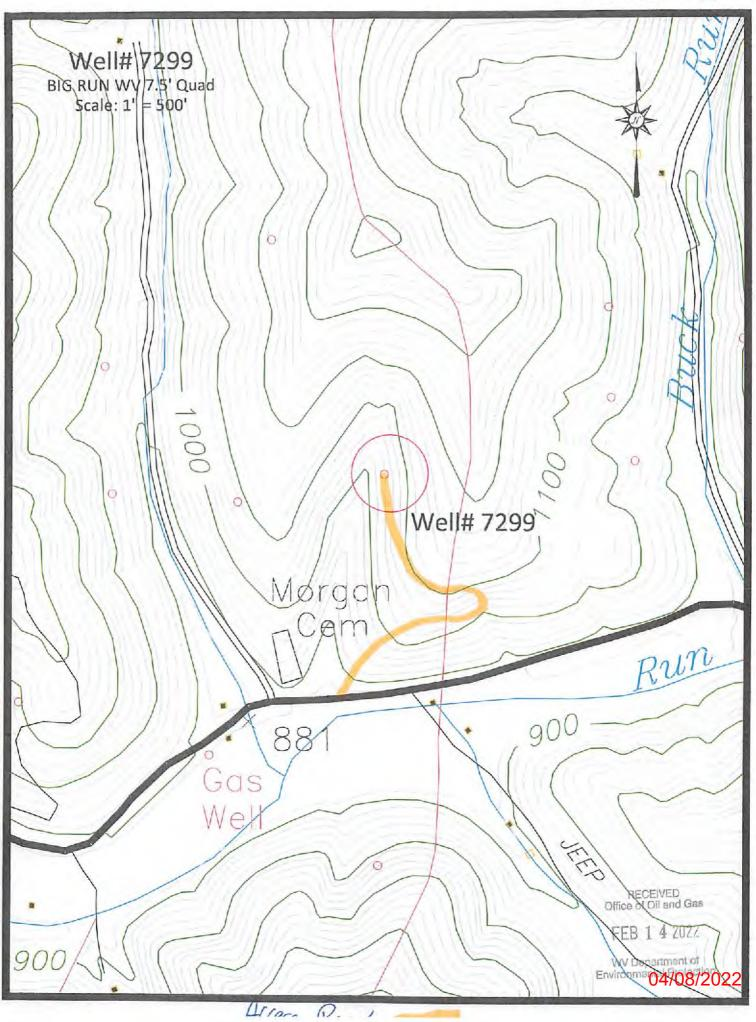
NOXIOUS HEEDS PER LB

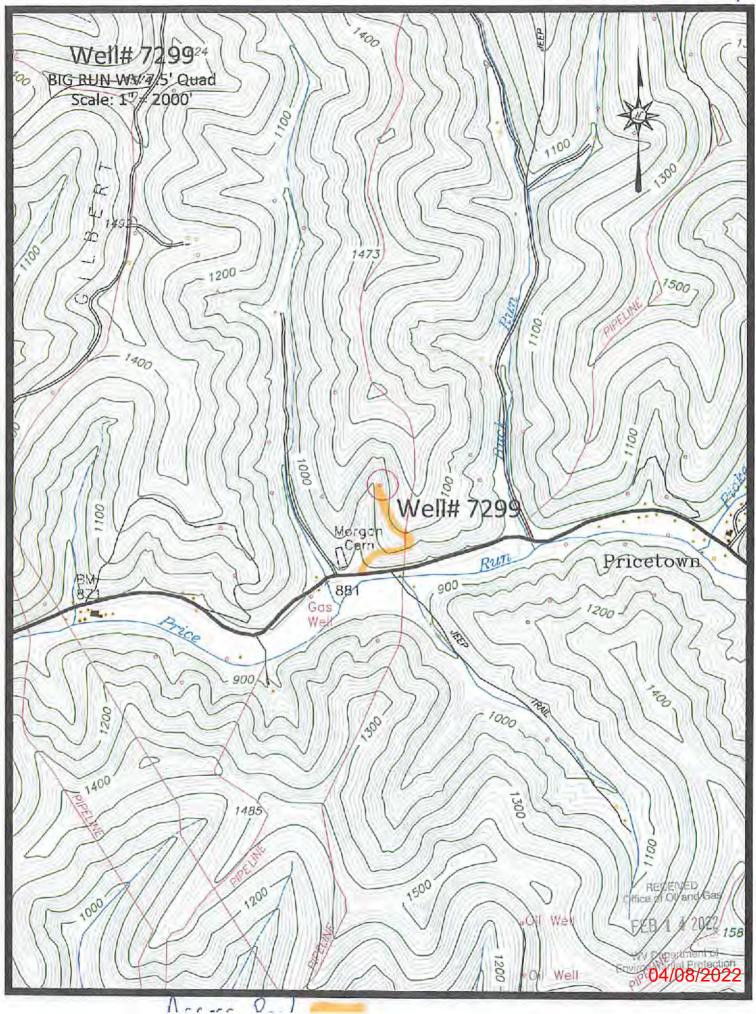
RECEIVED
Office of Oil and Gas

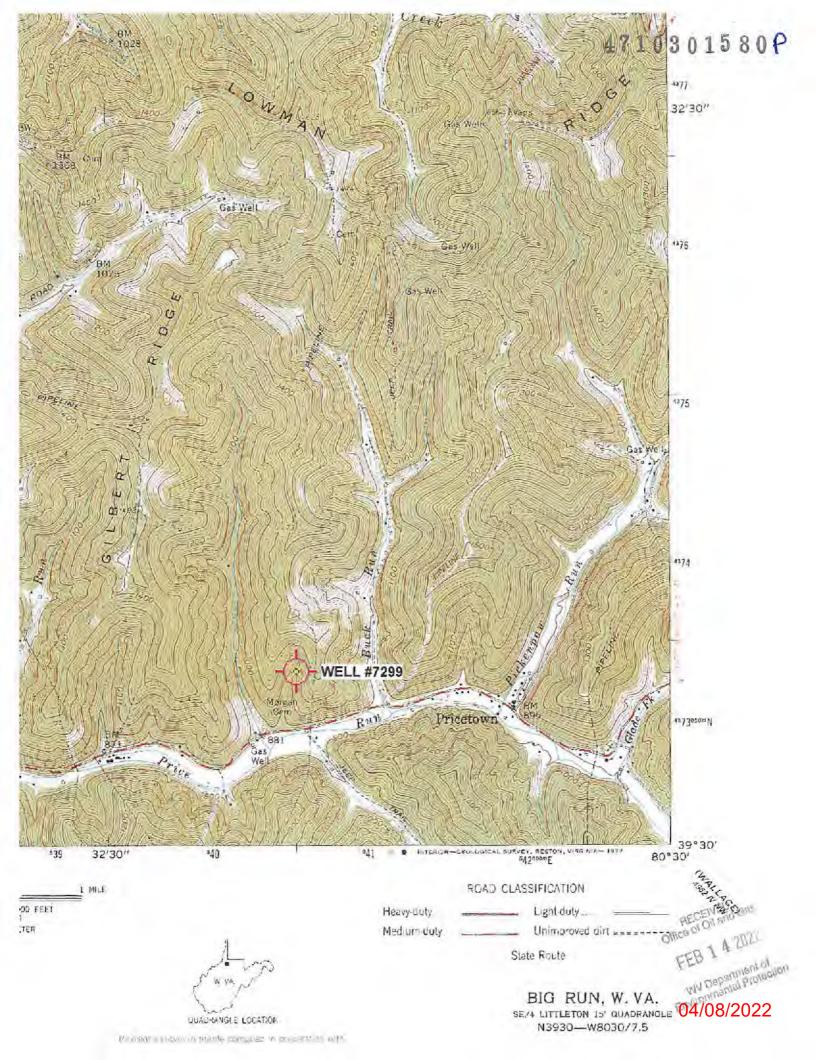
FEB 1 4 2022

WV Department of Environmental Protection

04/08/2022







WV Department of 94/08/2022

Date



West Virginia Department of Environmental Protection Office of Oil and Gas WELL LOCATION FORM: GPS

API: 47-103-01580 WELL NO.: 7299	
FARM NAME: B. W. PETERSON	
RESPONSIBLE PARTY NAME: WEST VIRGINIA LAND RESOURCES INC.	
COUNTY: WETZEL DISTRICT: GRANT	
QUADRANGLE: BIG RUN W.VA	
SURFACE OWNER: MAGNOLIA LAND PARTNERS LLC.	
ROYALTY OWNER:	
UTM GPS NORTHING: 4,373,476 m (1082') UTM GPS EASTING: 540,621 m GPS ELEVATION: 330 m	
UTM GPS EASTING: 540,621 m GPS ELEVATION: 330 m	
The Responsible Party named above has chosen to submit GPS coordinates in lieu of preparing a new well location plat for a plugging permit or assigned API number on the above well. The Office of Oil and Gas will not accept GPS coordinates that do not meet the following requirements: 1. Datum: NAD 1983, Zone: 17 North, Coordinate Units: meters, Altitude: height above mean sea level (MSL) – meters. 2. Accuracy to Datum – 3.05 meters 3. Data Collection Method: Survey grade GPS: Post Processed Differential	
Real-Time Differential	
Mapping Grade GPS X: Post Processed Differential Real-Time Differential	
4. Letter size copy of the topography map showing the well location. I the undersigned, hereby certify this data is correct to the best of my knowledge and	CEIVED if Oil and Gas

Title



Stansberry, Wade A <wade.a.stansberry@wv.gov>

Plugging Vertical Well Work Permit API: 47-103-01580)

1 message

Stansberry, Wade A <wade.a.stansberry@wv.gov>

Tue, Apr 5, 2022 at 12:20 PM

To: Jay Hores <jayhores@coalsource.com>, David Roddy <davidroddy@coalsource.com>, Scott Lemley <slemley@wvassessor.com>, "Greynolds, Kenneth L" <kenneth.l.greynolds@wv.gov>

I have attached a copy of the newly issued well permit number. This will serve as your copy.

47-103-01580 - B. W. PETERSON 22

If you have any questions, then please contact us here at the Office of Oil and Gas.

Thank you,

Wade A. Stansberry
Environmental Resource Specialist 3
West Virginia Department of Environmental Protection
Office of Oil & Gas
601 57th St. SE
Charleston, WV 25304
(304) 926-0499 ext. 41115
(304) 926-0452 fax
Wade.A.Stansberry@wv.gov

2 attachments

47-103-01580 - Copy.pdf 2785K

IR-8 Blank.pdf 228K