BH

6.021

308

80°35'00"

TOP HOLE LONGITUDE

80°35'00"

BOTTOM HOLE LONGITUDE

BIG177H2 EQT PRODUCTION COMPANY

		SURFACE	OWNERS			
G-TM-2-03	DALE K. DULANEY ET UX	5.57 ACRES±	G-TM-7-32	STELLA & LEEK POSTLETHWAIT ET AL	44.60 ACRES:	
G-TM-2-04	JOHN C. COMER ET UX	104.00 ACRES±	G-TM-7-33	JOHN R. & ROSA MARGELLEA COOK	20 ACRES±	
G-TM-2-05	EDWIN L. DULANEY ET UX	104.00 ACRES±	G-TM-7-34	KENNETH & LORRAINE WILDMAN	44.60 ACRES	
G-TM-2-09	ROBERT W. DULANEY	22.87 ACRES±	G-TM-7-60	CODY N. & WALTER N., JR. NORRIS	10 ACRES±	
G-TM-2-10	HARLEY R. DULANEY	38 ACRES±	G-TM-8-16	O. J. & MINNIE M. WYATT HEIRS	31.89 ACRES±	
G-TM-2-10.1	TEORA L. & SANDRA J. DULANEY	1.53 ACRES±	G-TM-8-17	KENNETH & LORRAINE WILDMAN	67 ACRES±	
G-TM-2-10.2	ROBERT W. DULANEY	.45 ACRES±		COASTAL FOREST RESOURCES COMPANY d/b/a COASTAL	337 ACRES±	
G-TM-2-10.3	ROBERT W. DULANEY	.09 ACRES±	G-TM-8-18			
G-TM-2-10.4	HARLEY R. DULANEY	0.130 ACRES±		TIMBERLANDS COMPANY		
G-TM-2-11	EDWIN LEO & LINDA L. DULANEY	26.4 ACRES±	G-TM-8-19	PHILLIP & KIMBERLY SHREVE	46.45 ACRES±	
G-TM-2-12	COASTAL FOREST RESOURCES COMPANY d/b/a COASTAL TIMBERLANDS COMPANY	3.63 ACRES±	G-TM-8-23	DALE DULANEY ET AL	70.81 ACRES±	
			G-TM-8-34	HALLIE HARDBARGER	54.01 ACRES±	
			G-TM-8-35	DEBORAH FRONCZEK ET AL	15.5 ACRES±	
G-TM-2-12.1	TEORA L. & SANDRA DULANEY	4,72 ACRES±	G-TM-8-58	HIGGINS CHAPEL CHURCH OF CHRIST	0.99 ACRES±	
G-TM-2-12.2	TEORA & SANDRA DULANEY	66.64 ACRES±	G-TM-8-64	MARY EASTHAM ET AL	1.45 ACRES±	
G-TM-2-13	ROBERT W. DULANEY	2.14 ACRES±	G-TM-8-65	IKEY & TINA WILLEY	2.15 ACRES±	
G-TM-2-14	TEORA L. & SANDRA J. DULANEY	.498 ACRES±	G-TM-8-66	EQM GATHERING OPOC LLC	0.42 ACRES±	
G-TM-2-15	TEORA L. & SANDRA J. DULANEY	1.023 ACRES±	G-TM-13-4	JEFF, VIRGIL, JR. & DONNAH WILLEY	26,80 ACRES±	
G-TM-2-16	TEORA L. DULANEY	3.187 ACRES±	G-TM-13 4.3	JEFFERY L. WILLEY	3.35 ACRES±	
G-TM-3-05	COASTAL FOREST RESOURCES COMPANY d/b/a COASTAL TIMBERLANDS COMPANY	179.00 ACRES±	G-TM-13-06	COASTAL FOREST RESOURCES COMPANY d/b/a COASTAL TIMBERLANDS COMPANY	217.19 ACRES	
G-TM-3-13	EDWARD L. DULANEY II	164.75 ACRES±	G-TM-13-6.1	COASTAL FOREST RESOURCES		
G-TM-3-23	COASTAL FOREST RESOURCES COMPANY d/b/a COASTAL	167.75 ACRES±		COMPANY d/b/a COASTAL TIMBERLANDS COMPANY	55.06 ACRES±	
~ ~ ~ ~ ~ ~ ~	TIMBERLANDS COMPANY		G-TM-13-07	MANSEL McDIFFITT ET AL	51.8 ACRES±	
G-TM-7-02	ROBERT W. DULANEY	19.43 ACRES±	G-TM-13-12	LESLIE & MIRACLE SUSAN LYDICK	15.02 ACRES±	
G-TM-7-2.1	HARLEY R. DULANEY, JR.	2 ACRES±	G-TM-13-13	LEEMAN E. & LINDA L. DUNN	67.5 ACRES±	
G-TM-7-2.2	CODY N. & WALTER N., JR. NORRIS	2.43 ACRES±	G-TM-13-14	LEEMAN E. & LINDA L. DUNN	12.5 ACRES±	
G-TM-7-03	COASTAL FOREST RESOURCES COMPANY d/b/a COASTAL	178 ACRES±	G-TM-13-15	ROBERT COLE ET AL.	27.75 ACRES±	
			C-TM-18-29	BERNARD LEE, JR & EVELYN M. YOHO	372.90 ACRES+	
G-TM-7-3.1	TIMBERLANDS COMPANY ROBERT W. DULANEY	4 ACRES±	C-TM-18-31	JAMES L. DULANEY, (L/E)	130 19/32	
G-TM-7-3.2	COASTAL FOREST RESOURCES COMPANY d/b/a COASTAL TIMBERLANDS COMPANY	156.98 ACRES±		DONALD & OLIVE DULANEY	ACRES±	
G-TM-7-9	COASTAL FOREST RESOURCES	170.875 ACRES±	NOTES ON			
	COARTAL PORPOR REGOLDINGE					

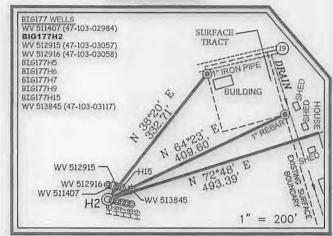
120 ACRES±

NOTES ON SURVEY

1. NO WATER WELLS WERE FOUND WITHIN 250' OF PROPOSED GAS WELL. NO AGRICULTURAL BUILDINGS 2500 SQ. FT. OR GREATER WERE FOUND WITHIN 625' OF THE CENTER OF PROPOSED WELL PAD., SEE REFERENCE BOX FOR DWELLING WITHIN 625' OF THE CENTER OF PROPOSED WELL PAD

2. WELL SPOT CIRCLE (SHEET 3) AND TOPO MARK SCALE IS 1" = 2000".

REFERENCES



(S.P.C. NORTH ZONE) (UTM(M) ZONE 17 NORTH) NAD'27 S.P.C.(FT) N. 396,109.40 E. 1,694,436.07 LAT-(N) 39.582489 LONG-(W) 80.584153 NAD'27 GEO. N. 4,381,511.069 E. 535,727.877 NAD'83 UTM (M) LANDING POINT
NAD'27 S.P.C.(FT) N. 397,282,48 E. 1,690,636.70 NAD'27 GEO. LAT-(N) 39.585583 LONG-(W) 80.597683 NAD'83 UTM (M) N. 4.381.849.108 E. 534.564.389 BOTTOM HOLE NAD'27 S.P.C.(FT) N. 405,676.02 E. 1,686,079.38 LAT-(N) 39.608471 LONG-(W) 80.614221 N. 4,384,383.077 E. 533,133.344 NAD'27 GEO. NAD'83 UTM (M)

COASTAL FOREST RESOURCES
COMPANY d/b/a COASTAL
COMPANY

TIMBERLANDS COMPANY

G-TM-7-10

OF ACCURACY



No. 849
STATE OF
VIRCHIA I THE UNDERSIGNED, HEREBY CERTIFY THAT THIS PLAT IS CORRECT TO THE BEST OF MY KNOWLEDGE AND BELIEF AND SHOWS ALL THE INFORMATION REQUIRED BY LAW AND THE REGULATIONS ISSUED AND PRESCRIBED BY THE DIVISION OF ENVIRONMENTAL PROTECTION.

P.S. 849

MINIMUM DEGREE FILE NO. 6806PBIG177H2.dwg 1/2500 SEE NOTE 2

SCALE

(+) DENOTES LOCATION OF WELL ON UNITED STATES TOPOGRAPHIC MAPS. DATE MAY 4 , 20 _17 REVISED T OPERATORS WELL NO. BIG177H2 API WELL 103 03188 STATE COUNTY PERMIT

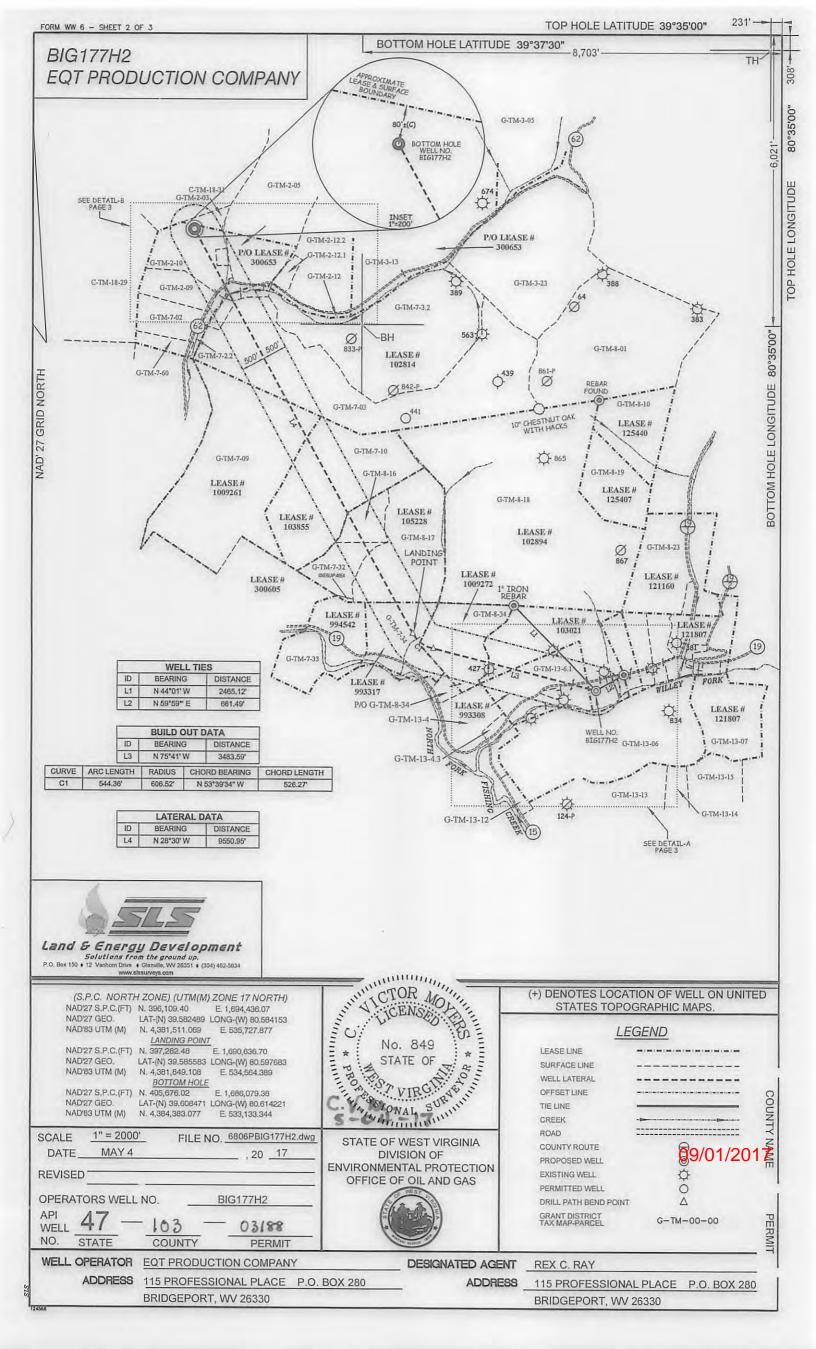
STATE OF WEST VIRGINIA DIVISION OF ENVIRONMENTAL PROTECTION

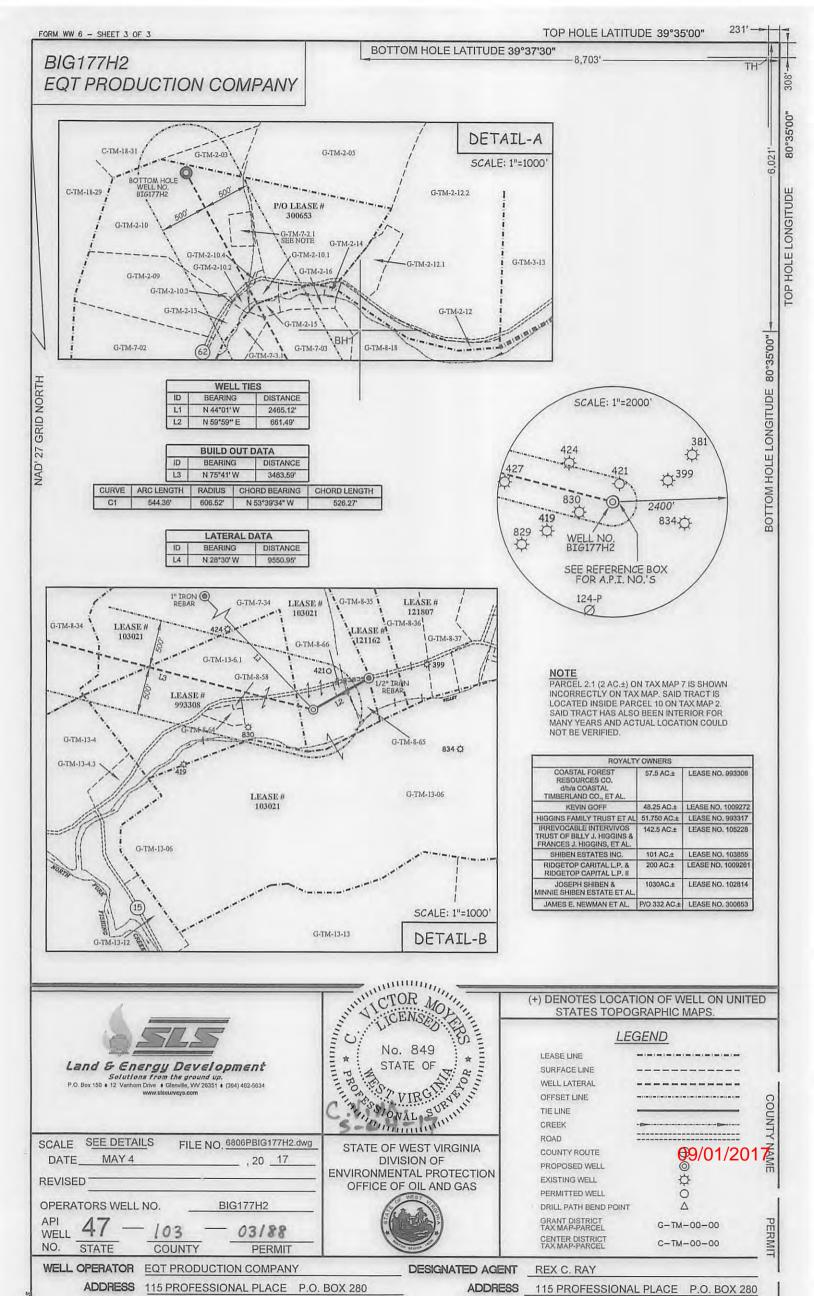


CONTROL DETERMINED BY DGPS	(SURVEY GRADE TIE TO	CORS NETWORK)	OFFICE OF OIL AN	D GAS
W V Landau	QUID WASTE ECTION DISPOSAL	IF "GAS" PRODUC	TION_X STORAGE D	EEP SHALLOWX
PAD ELEVATION8	11' WATERSH	EDWILLEY FORK	OF NORTH FORK FISHING CRE	EEK O
DISTRICT GRANT	cour	NTY WETZEL	QUADRANGLE	BIG RUN 7.5'
SURFACE OWNERCOASTAL F	OREST RESOURCES CO.	d/b/a COASTAL TIMBERL	ANDS CO. ACREAGE	27± OF 217±
ROYALTY OWNER HIGGINS FA	MILY TRUST ET AL.		ACREAGE	242.5 103021 09/01/2017
PROPOSED WORK:			LEASE NO.	
DRILL X CONVERT	DRILL DEEPER	REDRILL	FRACTURE OR STIMULATE	X PLUG OFF OLD
FORMATION PERFORATE	NEW FORMATION	PLUG AND ABANDON	CLEAN OUT AND RE	PLUG OTHER
PHYSICAL CHANGE IN WELL (SPE	CIFY)		ARGET FORMATION	MARCELLUS PR
			ESTIMATED DEPTH	6,881'
WELL OPERATOR EQT PRODUC	TION COMPANY	DESIGNATED	AGENT REX C. RAY	 =

ADDRESS 115 PROFESSIONAL PLACE P.O. BOX 280 BRIDGEPORT, WV 26330

ADDRESS 115 PROFESSIONAL PLACE P.O. BOX 280 BRIDGEPORT, WV 26330





BRIDGEPORT, WV 26330

SIS

BRIDGEPORT, WV 26330