

west virginia department of environmental protection

Office of Oil and Gas 601 57th Street, S.E. Charleston, WV 25304 (304) 926-0450 fax: (304) 926-0452

Austin Caperton, Cabinet Secretary www.dep.wv.gov

Wednesday, February 13, 2019
WELL WORK PLUGGING PERMIT
Not Available Plugging

CONSOLIDATION COAL COMPANY 1 BRIDGE STREET

MONONGAH, WV 265540000

Re: Permit approval for 4571 47-103-03276-00-00

This well work permit is evidence of permission granted to perform the specified well work at the location described on the attached pages and located on the attached plat, subject to the provisions of Chapter 22 of the West Virginia Code of 1931, as amended, and all rules and regulations promulgated thereunder, and to any additional specific conditions and provisions outlined in the pages attached hereto. Notification shall be given by the operator to the Oil and Gas Inspector at least 24 hours prior to the construction of roads, locations, and/or pits for any permitted work. In addition, the well operator shall notify the same inspector 24 hours before any actual well work is commenced and prior to running and cementing casing. Spills or emergency discharges must be promptly reported by the operator to 1-800-642-3074 and to the Oil and Gas Inspector.

Upon completion of the plugging well work, the above named operator will reclaim the site according to the provisions of WV Code 22-6-30. Please be advised that form WR-38, Affidavit of Plugging and Filling Well, is to be submitted to this office within 90 days of completion of permitted well work, as should form WR-34 Discharge Monitoring Report within 30 days of discharge of pits, if applicable. Failure to abide by all statutory and regulatory provisions governing all duties and operations hereunder may result in suspension or revocation of this permit and, in addition, may result in civil and/or criminal penalties being imposed upon the operators.

Per 35 CSR 4-5.2.g this permit will expire in two (2) years from the issue date unless permitted well work is commenced. If there are any questions, please feel free to contact me at (304) 926-0450.

James A. Martin Chief

Operator's Well Number: 4571

Farm Name: MARION COUNTY COAL CO

U.S. WELL NUMBER: 47-103-03276-00-00

Not Available Plugging Date Issued: 2/13/2019

Promoting a healthy environment.

PERMIT CONDITIONS

West Virginia Code §22-6-11 allows the Office of Oil and Gas to place specific conditions upon this permit. Permit conditions have the same effect as law. <u>Failure to adhere to the specified permit conditions may result in enforcement action.</u>

CONDITIONS

- 1. All pits must be lined with a minimum of 20 mil thickness synthetic liner.
- 2. In the event of an accident or explosion causing loss of life or serious personal injury in or about the well or while working on the well, the well operator or its contractor shall give notice, stating the particulars of the accident or explosion, to the oil and gas inspector and the Chief within twenty-four (24) hours.
- 3. Well work activities shall not constitute a hazard to the safety of persons.

WW-4B Rev. 2/01

	1) Date	e DEC	EMB	ER9		20	18	
	2) Ope:	rator	5					4000
	Wel:	No.		4	571			
	3) API	Well	No.	47-	183	_	71346	
PREU	NOUSL	YW	VG	es	AP	I	47.	-103 - 71346

STATE OF WEST VIRGINIA

DEPARTMENT OF ENVIRONMENTAL PROTECTION OFFICE OF OIL AND GAS

	APPLICATION FOR A PER	MIT TO PLUG AND ABANDON
4)	Well Type: Oil X / Gas/ Liquid	d injection/ Waste disposal/
	(If "Gas, Production or Unc	derground storage) Deep/ Shallow
		WEST VIDOINIA CODY OF FIGUROPER
5)	Location: Elevation 1193.40'	Watershed WEST VIRGINIA FORK OF FISH CREEK
	District CHURCH	County WETZEL Quadrangle HUNDRED, WV,PA 7.5
61	Well Operator CONSOLIDATION COAL COMPANY	7) Designated Agent DAVID RODDY
01	Address 1 BRIDGE STREET	Address 1 BRIDGE STREET
	MONONGAH, WV 26554	MONONGAH, WV 26554
8)	Oil and Gas Inspector to be notified	9) Plugging Contractor
	Name DEREK HAUGHT	Name
	Address P.O. BOX 85	Address
	SMITHVILLE, WV 26178	
	MSHA 101 C EXEMPTI	
	fication must be given to the district of can commence.	il and gas inspector 24 hours before permitted

EXHIBIT NO.1

From the experience and technology developed since 1970 in plugging oil and gas wells for mining through, Consolidation Coal's Northern West Virginia Operations will utilize the following method to plug all future wells.

SOLID PLUG METHOD

- (a) If active well: clean out to total depth and plug back according to state regulations to a minimum of 200 feet below lowest minable coal seam.
- (b) If abandoned well: clean out to first plug 200 feet below lowest minable coal seam.
- (c) Circulate through tubing or drill steel an expanding Class A cement plug from a minimum of 200 feet below minable coal seam to a point 100 feet above minable coal.

Circulate through tubing or drill steel an expanding Class A cement plug from 100 feet above coal seam to surface.

A monument will be installed with API No. and stating "solid plug".

Office of Oil and Gas

DEC 1 8 2018

WV Department of Environmental Protection

U. S. Department of Labor

"I ne Sarer, and Health Administration -IIS Nath Billie, and



4 JUN 1991

MSHA 101C EXEMPTION

In the matter of Consolidation Coal Company Loveridge No. 22 Mine I.D. No. 46-01433

Petition for Modification

Docket No. M-90-156-C

PROPOSED DECISION AND ORDER

On October 18, 1990, MSHA received a proposed amendment dated October 16, 1990, to amend a section of Paragraph 4 of a previously issued Decision and Order, Docket No. M-79-59-C, which granted a modification of the application of 30 CFR 75.1700 to Petitioner's Loveridge No. 22 Mine, located in Marion County, West Virginia. The Petitioner alleges that the alternative method outlined in the petition will at all times guarantee no less than the same measure of protection afforded by the standard.

MSHA personnel conducted an investigation of the petition and filed a report of their findings and recommendations with the Administrator for Coal Mine Safety and Health. After a careful review of the entire record, including the petition and MSHA's investigative report and recommendation, this Proposed Decision and Order is issued.

Finding of Fact and Conclusion of Law

The alternative method proposed by the Petitioner (as amended by the recommendations of MSHA) will at all times guarantee no less than the same measure of protection afforded the miners under 30 CFR 75.1700.

On the basis of the petition and the findings of MSHA's investigation, Consolidation Coal Company is granted a modification of the application of 30 CFR 75.1700 to its Loveridge No. 22 Mine.

ORDER

Wherefore, pursuant to the authority delegated by the Secretary of Labor to the Administrator for Coal Mine Safety and Health, and pursuant to Section 101(c) of the Federal Mine Safety and Health Act of 1977, 30 U.S.C., sec. 811(c), it is ordered that Consolidation Coal Company's Petition for Modification of the application of 30 CFR 75.1700 in the Loveridge No. 22 Mine is hereby:

GRANTED, conditioned upon compliance with the following terms and conditions:

- Procedures to be utilized when plugging gas or oil wells.
- (a) Cleaning out and preparing oil and gas wells.

 Prior to plugging an oil or gas well, the following procedure shall be followed:
 - (1) A diligent effort shall be made to clean the borehole to the original total depth. If this depth cannot be reached, the borehole shall be cleaned out to a depth which would permit the placement of at least 200 feet of expanding cement below the base of the lowest mineable coalbed.
 - (2) When cleaning the borehole, a diligent effort shall be made to remove all the casing in the borehole. If it is not possible to remove all casing, the casing which remains shall be perforated, or ripped, at intervals spaced close enough to permit expanding cement slurry to infiltrate the annulus between the casing and the borehole wall for a distance of at least 200 feet below the base of the lowest mineable coalbed.
 - (3) If the cleaned-out borehole produces gas, a mechanical bridge plug shall be placed in the borehole in a competent stratum at least 200 feet below the base of the lowest mineable coalbed, but above the top of the uppermost hydrocarbon-producing stratum. If it is not possible to set a mechanical bridge plug, a substantial brush plug may be used in place of the mechanical bridge plug.
 - (4) A suite of logs shall be made consisting of a caliper survey directional deviation survey, and log(s) suitable for determining the top and bottom of the lowest mineable coalbed and potential hydrocarbon producing strata and the location for the bridge plug.
 - (5) If the uppermost hydrocarbon-producing stratum is within 200 feet of the base of the lowest mineable coalbed, properly placed mechanical bridge plugs or a suitable brush plug described in subparagraph (a) (3) shall

. .

•

be used to isolate the hydrocarbon producing stratum from the expanding cement plug. Nevertheless, a minimum of 200 feet of expanding cement shall be placed below the lowest mineable coalbed.

- (6) The wellbore shall be completely filled and circulated with a gel that inhibits any flow of gas, supports the walls of the borehole, and densifies the expanding cement. This gel shall be pumped through open-end tubing run to a point approximately 20 feet above the bottom of the cleaned out area of the borehole or bridge plug.
- (b) Plugging oil or gas wells to the surface. The following procedures shall be utilized when plugging gas or oil wells to the surface:
 - (1) A cement plug shall be set in the wellbore by pumping an expanding cement slurry down the tubing to displace the gel and fill the borehole to the surface. (As an alternative, the cement slurry may be pumped down the tubing so that the borehole is filled with Portland cement or a Portland cement-fly ash mixture from a point approximately 100 feet above the top of the lowest mineable coalbed to the surface with an expanding cement plug extending from at least 200 feet below the lowest mineable coalbed to the bottom of the Portland cement.) There shall be at least 200 feet of expanding cement below the base of the lowest mineable coalbed.
 - (2) A small quantity of steel turnings, or other small magnetic particles, shall be embedded in the top of the cement near the surface to serve as a permanent magnetic monument of the borehole.
- (c) Plugging oil or gas wells using the vent pipe method. The following procedures shall be utilized when using the vent pipe method for plugging oil and gas wells:
 - (1) A 4 1/2-inch or larger vent pipe shall be run into the wellbore to a depth of 100 feet below the lowest mineable coalbed and swedged to a smaller diameter pipe, if desired, which will extend to a point approximately 20 feet

above the bottom of the cleaned out area of the borehole or bridge plug.

- (2) A cement plug shall be set in the wellbore by pumping an expanding cement slurry, Portland cement, or a Portland cement-fly ash mixture down the tubing to displace the gel so that the borehole is filled with cement. The borehole and the vent pipe shall be filled with expanding cement for a minimum of 200 feet below the base of the lowest mineable coalbed. The top of the expanding cement shall extend upward to a point approximately 100 feet above the top of the lowest mineable coalbed.
- (3) All fluid shall be evacuated from the vent pipe to facilitate testing for gases. During the evacuation of fluid, the expanding cement shall not be disturbed.
- (4) The top of the vent pipe shall be protected to prevent liquids or solids from entering the wellbore, but permit ready access to the full internal diameter of the vent pipe when necessary.
- (d) Plugging oil and gas wells for use as degasification boreholes. The following procedures shall be utilized when plugging oil or gas wells for subsequent use as degasification boreholes:
 - (1) A cement plug shall be set in the wellbore by pumping an expanding cement slurry down the tubing to displace the gel and provide at least 200 feet of expanding cement below the lowest mineable coalbed. The top of the expanding cement shall extend upward to a point above the top of the coalbed being mined. This distance shall be based on the average height of the roof strata breakage for the mine.
 - (2) To facilitate methane drainage, degasification casing of suitable diameter, slotted or perforated throughout its lower 150 to 200 feet, shall be set in the borehole to a point 10 to 30 feet above the top of the expanding cement.
 - (3) The annulus between the degasification casing and the borehole wall shall be cemented from

. . . .

1.

a point immediately above the slots or perforations to the surface.

- (4) The degasification casing shall be cleaned out for its total length.
- (5) The top of the degasification casing shall be fitted with a wellhead equipped as required by the District Manager. Such equipment may include check valves, shutin valves, sampling ports, flame arrestor equipment, and security fencing.
- II. The following procedures shall apply to mining through a plugged oil or gas well:
 - (a) The operator shall notify the District Manager or designee:
 - (1) Prior to mining within 300 feet of the well; and
 - (2) When a specific plan is developed for mining through each well.
 - (b) The MSHA District Manager or designee shall conduct a conference prior to mining through any plugged well to review and approve the specific procedures for mining through the well. Representatives of the operator, the representative of the miners, and the appropriate State agency shall be informed, within a reasonable time prior to the conference, and be given an opportunity to attend and participate. This meeting may be called by the operator.
 - (c) Mining through a plugged well shall be done on a shift approved by the District Manager or designee.
 - (d) The District Manager or designee, representative of the miners, and the appropriate State agency shall be notified by the operator in sufficient time prior to the mining through operation in order to have an opportunity to have representatives present.
 - (e) When using continuous or conventional mining methods, drivage sights shall be installed at the last open crosscut near the place to be mined to ensure intersection of the well, and again if necessary

to ensure that the sight line is not more than 50 feet from the well.

- (f) Firefighting equipment, including fire extinguishers, rock dust, and sufficient fire hose to reach the working face area of the mining through shall be available when either the conventional or continuous mining method is used. The fire hose shall be located in the last open crosscut of the entry or room. When the longwall mining method is implemented, the fire hose shall be extended to the face area of the mine through. All fire hoses shall be ready for operation during the mining through.
- (g) Sufficient supplies of roof support and ventilation materials shall be available and located at the last open crosscut. In addition, an emergency plug and/or plugs, shall be available within the immediate area of the mine through.
- (h) The quantity of air required by the approved ventilation system and methane and dust control plan, but not less than 9,000 cubic feet of air per minute shall be used to ventilate the working face during the mining through operation. On longwall sections, a minimum of 20,000 cfm shall be used to ventilate the working face during the mining through operation.
- (i) Equipment shall be checked for permissibility and serviced on the shift prior to mining through the well.
- (j) The methane monitor on the longwall, continuous mining machine, or cutting machine and loading machine shall be calibrated on the shift prior to mining through the well.
- (k) When mining is in progress, tests for methane shall be made with a hand-held methane detector at least every 10 minutes from the time that mining with the continuous mining machine, cutting machine, or loading machine is within 30 feet of the well until the well is intersected and immediately prior to mining through. When mining with long-wall mining equipment, the tests for methane shall be made at least every 10 minutes when the long-wall face is within 10 feet of the well. During the actual cutting through process, no individual shall be allowed on the return side until mining

. . . .

through has been completed and the area has been examined and declared safe.

- (1) When using continuous or conventional mining methods, the working place shall be free from accumulations of coal dust and coal spillages, and rock dust shall be placed on the roof, rib, and floor to within 20 feet of the face when mining through the well. On longwall sections, rock dusting shall be conducted and placed on the roof, rib, and floor up to both the headgate and tailgate qob.
- (m) When the wellbore is intersected, all equipment shall be deenergized and the place thoroughly examined and determined safe before mining is resumed. Any well casing shall be removed and no open flame shall be permitted in the area until adequate ventilation has been established around the wellbore.
- (n) After a well has been intersected and the working place determined safe, mining shall continue inby the well a sufficient distance to permit adequate ventilation around the area of the wellbore.
- (o) No person shall be permitted in the area of the mining through operation except those actually engaged in the operation, company personnel, representatives of the miners, personnel from MSHA, and personnel from the appropriate State agency.
- (p) The mining through operation shall be under the direct supervision of a certified official. Instructions concerning the mining through operation shall be issued only by the certified official in charge.
- (q) MSHA personnel may interrupt or halt the mining through operation when it is necessary for the safety of the miners.
- (r) A copy of the petition shall be maintained at the mine and be available to the miners.
- (s) The Petitioner shall file a plugging affidavit setting forth the persons who participated in the work, a description of the plugging work, and a certification by the Petitioner that the well has been plugged as described.

- 2 . **

(t) Within 60 days after this Proposed Decision and Order becomes final, the Petitioner shall submit proposed revisions for their approved 30 CFR Part 48 training plan to the Coal Mine Safety and Health District Manager. These proposed revisions shall include initial and refresher training regarding compliance with the alternative method stated in the petition and the special terms and conditions stated in the Proposed Decision and Order.

The terms and conditions of this Proposed Decision and Order shall supersede the Decision and Order, Docket No. M-79-59-C, issued August 17, 1979.

All rights, terms and conditions granted under this Proposed Decision and Order shall terminate if it is not implemented within six months from the date that the Proposed Decision and Order becomes final. However, an extension of time may be granted by the Administrator for good cause shown by the Petitioner.

Any party to this action desiring a hearing on this matter must file in accordance with 30 CFR 44.14, as amended, (55 Federal Register, December 28, 1990) within 30 days. The request for hearing must be filed with the Administrator for Coal Mine Safety and Health, 4015 Wilson Boulevard, Arlington, Virginia 22203.

If a hearing is requested, the request shall contain a concise summary of position on the issues of fact or law desired to be raised by the party requesting the hearing, including specific objections to the proposed decision. A party other than Petitioner who has requested a hearing shall also comment upon all issues of fact or law presented in the petition, and any party to this action requesting a hearing may indicate a desired hearing site. If no request for a hearing is filed within 30 days after service thereof, the Decision and Order will become final and must be posted by the operator on the mine bulletin board at the mine.

Acting Deputy Administrator for Coal Mine Safety and Health

Certificate of Service

I hereby certify that a copy of this proposed decision was served personally or mailed, postage prepaid, this 4th day of , 1991, to:

Walter J. Scheller III, Esq. Consolidation Coal Company Consol Plaza Pittsburgh, Pennsylvania 15241-1421

Robert Stropp, Esq.
United Mine Workers of
America
900 Fifteenth Street, NW.
Washington, DC 20005

Ms. Linda Raisovich-Parsons Special Assistant United Mine Workers of America 900 Fifteenth Street, NW. Washington, DC 20005

* tonk () 1 3

MARY AND GRIFFIN Mine Safety Clerk

12/9/2018

Reset

Get Data

◆ Stratigraphy * Production * Logs (Check All) ◆ Owner/Completion ◆ Pay/Show/Water Select datatypes: Location L

Btm Hole Loc Plugging * Sample

Well: County = 103 Permit = 71346

Report Time: Sunday, December 09, 2018 6:52:39 AM

WV Geological & Economic Survey:

Location Information: View Map AP TAX DISTRICT QUAD_15 LAT_DD LON_DD UTME UTMN COUNTY PERMIT TAX DISTRICT QUAD_15 LAT_DD LON_DD UTME UTMN 4710371346 Water 171346 Church Hundred Manningon 38,645153 -80,415904 580115,5 4388533.6

There is no Bottom Hole Location data for this well

Owner Information:
API CMP_DT SUFFIX STATUS SURFACE OWNER WELL_NUM CO_NUM LEASE LEASE_NUM MINERAL_OWN OPERATOR_AT_COMPLETION PROP_VD PROP_TRGT_FM TFM_EST_PR |
4710371346 -/-+ unknown Prpty Map Anna Palmer |

There is no Pay data for this well

There is no Production Gas data for this well

There is no Production Oil data for this well ** some operators may have reported NGL under Oil

** some operators may have reported NGL under Oil There is no Production NGL data for this well

There is no Production Water data for this well

There is no Stratigraphy data for this well

There is no Wireline (E-Log) data for this well

There is no Plugging data for this well

There is no Sample data for this well

Office of Oil and DEC 18 2018 W Department of Environmental Protection http://www.wvgs.wvnet.edu/oginfo/pipeline/pipeline2.asp?txtsearchapi=4710371346

WW-4A Revised 6-07 47 10 303277619 DECEMBER 9, 202715/2019

1)	Date:	DECEMBER 9, 202715/2019
2)	Operator's Wel	l Number
		4571

3) API Well No.: 47 -

103

71346

STATE OF WEST VIRGINIA DEPARTMENT OF ENVIRONMENTAL PROTECTION, OFFICE OF OIL AND GAS NOTICE OF APPLICATION TO PLUG AND ABANDON A WELL

(a) Name	MARION COUNTY COA		a) Coal Operato Name	CONSOLIDATION COAL CO.	
Address	46226 NATIONAL ROAL	V	Address	1 BRIDGE STREET	
22442 000	ST. CLAIRSVILLE, OH 4	43950		MONONGAH, WV 26554	
(b) Name		34.000	(b) Coal O	wner(s) with Declaration	
Address			Name	(0)	
			Address		
(c) Name			Name		
Address			Address		
6) Inspector	DEREK HAUGHT		(c) Coal Le	ssee with Declaration	
Address	P.O. BOX 85		Name		
	SMITHVILLE, WV 26178	3	Address		
Telephone	(304) 206-7613				
(1) The wel (2) The	its and the plugging wor plat (surveyor's map) sho n you received these docume	Abandon a Well on F k order; and owing the well locatio ents is that you have rig	orm WW-4B, which	n sets out the parties involved in	the work and describes the
(1) The wel (2) The reaso However, Take noti accompar Protection the Appli	application to Plug and lits and the plugging wor plat (surveyor's map) shows a pour received these docume you are not required to take a cee that under Chapter 22-6 or lying documents for a permit to with respect to the well at a cation, and the plat have been	Abandon a Well on Firk order; and owing the well location ents is that you have right any action at all. If the West Virginia Codute to plug and abandon a with the location described or en mailed by registered	Form WW-4B, which on on Form WW-6. this regarding the application, the undersigned well with the Chief of the attached Application certified mail or designed.	n sets out the parties involved in	the work and describes the nstructions on the reverses side. this Notice and Application and in Department of Environmental n WW-6. Copies of this Notice,
(1) The wel (2) The reaso However, Take noti accompar Protection the Appli	application to Plug and lits and the plugging wor plat (surveyor's map) sho n you received these docume you are not required to take a cee that under Chapter 22-6 o lying documents for a permit t, with respect to the well at	Abandon a Well on Firk order; and owing the well location ents is that you have right any action at all. If the West Virginia Codute to plug and abandon a with the location described or en mailed by registered	Form WW-4B, which on on Form WW-6. this regarding the application, the undersigned well with the Chief of the attached Application certified mail or designed.	n sets out the parties involved in ication which are summarized in the ill operator proposes to file or has filed the Office of Oil and Gas, West Virgin tion and depicted on the attached Form	the work and describes the nstructions on the reverses side. this Notice and Application and in Department of Environmental n WW-6. Copies of this Notice,
(1) The wel (2) The reaso However, Take noti accompar Protection the Appli	application to Plug and lits and the plugging wor plat (surveyor's map) shows a pour received these docume you are not required to take a cee that under Chapter 22-6 or lying documents for a permit to with respect to the well at a cation, and the plat have been	Abandon a Well on Firk order; and owing the well location ents is that you have right any action at all. If the West Virginia Codute to plug and abandon a with the location described or en mailed by registered	Form WW-4B, which on on Form WW-6. this regarding the application, the undersigned well with the Chief of the attached Application certified mail or designed.	n sets out the parties involved in ication which are summarized in the ill operator proposes to file or has filed the Office of Oil and Gas, West Virgin tion and depicted on the attached Form	nstructions on the reverses side. this Notice and Application and in Department of Environmental in WW-6. Copies of this Notice, and above (or by publication in
(1) The wel (2) The reason However, Take notic accompant Protection the Applic certain circular controls and the second controls are accompantation to the second controls are accompantation to the second controls are accompanies.	application to Plug and lits and the plugging wor plat (surveyor's map) show you received these docume you are not required to take a ce that under Chapter 22-6 or lying documents for a permit a, with respect to the well at the cation, and the plat have becommstances) on or before the	Abandon a Well on Firk order; and owing the well location ents is that you have right any action at all. If the West Virginia Code to plug and abandon a with the location described or en mailed by registered any of mailing or deliver. Well Operator.	Form WW-4B, which on on Form WW-6. this regarding the application, the undersigned well with the Chief of the attached Application certified mail or designed.	ication which are summarized in the isolation which are summarized in the isolation of the organization and depicted on the attached Formelivered by hand to the person(s) nation.	the work and describes the instructions on the reverses side. this Notice and Application and in Department of Environmental in WW-6. Copies of this Notice, and above (or by publication in
(1) The wel (2) The reason However, Take notic accompant Protection the Applic certain circular controls and the second controls are accompantation to the second controls are accompantation to the second controls are accompanies.	application to Plug and lits and the plugging wor plat (surveyor's map) shows a possible of the plugging work of the plugging work of the plugging documents for a permit property with respect to the well at ecation, and the plat have becommended by the plugging documents for a permit property of the well at the plugging documents for a permit property of the plugging documents for a permit plugging documents for a permit plugging work pluggin	Abandon a Well on Firk order; and owing the well location ents is that you have right any action at all. If the West Virginia Code to plug and abandon a with the location described or en mailed by registered any of mailing or deliver. Well Operator.	Form WW-4B, which on on Form WW-6. this regarding the applicate, the undersigned well with the Chief of the attached Application certified mail or dry to the Chief.	ication which are summarized in the isolation which are summarized in the isolation of the organization and depicted on the attached Formelivered by hand to the person(s) nation.	nstructions on the reverses side. this Notice and Application and in Department of Environmental in WW-6. Copies of this Notice, and above (or by publication in
(1) The wel (2) The reason However, Take notic accompant Protection the Applic certain circular controls and the second controls are accompantation to the second controls are accompantation to the second controls are accompanies.	application to Plug and lits and the plugging wor plat (surveyor's map) show you received these docume you are not required to take a ce that under Chapter 22-6 or ying documents for a permit a, with respect to the well at a cation, and the plat have becommstances) on or before the	Abandon a Well on Firk order; and owing the well location ents is that you have right any action at all. If the West Virginia Code to plug and abandon a with the location described or en mailed by registered any of mailing or deliver. Well Operator.	Form WW-4B, which on on Form WW-6. This regarding the application of the attached Application certified mail or dery to the Chief. *	ication which are summarized in the interest of the interest of the organization which are summarized in the interest of the office of Oil and Gas, West Virgin ition and depicted on the attached Formelivered by hand to the person(s) nare COAL COMPANY	nstructions on the reverses side. this Notice and Application and in Department of Environmental in WW-6. Copies of this Notice, and above (or by publication in
(1) The wel (2) The reason However, Take notic accompant Protection the Applic certain circular controls and the second controls are the second control control contr	application to Plug and lits and the plugging wor plat (surveyor's map) show you received these docume you are not required to take a ce that under Chapter 22-6 or ying documents for a permit a, with respect to the well at a cation, and the plat have becommstances) on or before the cumstances) on or before the cation. OFFICIAL SEAL STATE OF WEST VIRGINIA NOTARY PUBLIC RICHARD WALTON	Abandon a Well on Firk order; and owing the well location ents is that you have rigany action at all. If the West Virginia Code to plug and abandon a withe location described or en mailed by registered aday of mailing or deliver well Operator	Form WW-4B, which on on Form WW-6. This regarding the application of the attached Application certified mail or dry to the Chief. CONSOLIDATION CONSOLIDATI	ication which are summarized in the interest of the interest of the organization which are summarized in the interest of the office of Oil and Gas, West Virgin ition and depicted on the attached Formelivered by hand to the person(s) nare COAL COMPANY	the work and describes the Instructions on the reverses side. It is Notice and Application and in Department of Environmental in WW-6. Copies of this Notice, and above (or by publication in RECEIVED Office of Oil and Gas DEC 18 2018 WV Department of
(1) The wel (2) The reason However, Take notic accompant Protection the Applic certain circular controls and the second controls are the second control control contr	application to Plug and lits and the plugging wor plat (surveyor's map) show a plat (surveyor's map) show a pour received these docume you are not required to take a cee that under Chapter 22-6 or a point of the well at the cation, and the plat have been cumstances) on or before the country public state of west virginia NOTARY PUBLIC RICHARD WALTON 520 PROSPECT AVE FAIRMONT, WY 20554	Abandon a Well on Firk order; and owing the well location ents is that you have right any action at all. If the West Virginia Code to plug and abandon a with the location described or en mailed by registered and any of mailing or delived well Operator Well Operator Well Operator Address	Form WW-4B, which on on Form WW-6. This regarding the application of the attached Application certified mail or dry to the Chief. CONSOLIDATION CONSOLIDATI	ication which are summarized in the is a loperator proposes to file or has filed the Office of Oil and Gas, West Virgin tion and depicted on the attached Formelivered by hand to the person(s) name of the company of t	the work and describes the instructions on the reverses side. this Notice and Application and in Department of Environmental in WW-6. Copies of this Notice, and above (or by publication in RECEIVED Office of Oil and Gas
(1) The wel (2) The reason However, Take notic accompant Protection the Applic certain circular controls and the second controls are the second control control contr	application to Plug and lits and the plugging wor plat (surveyor's map) sho n you received these docume you are not required to take a ce that under Chapter 22-6 o ying documents for a permit n, with respect to the well at cation, and the plat have becommstances) on or before the OFFICIAL SEAL STATE OF WEST VIRGINIA NOTARY PUBLIC RICHARD WALTON 520 PROSPECT AVE	Abandon a Well on Firk order; and owing the well location ents is that you have right any action at all. If the West Virginia Code to plug and abandon a with the location described or en mailed by registered and any of mailing or delived well Operator Well Operator Well Operator Address	Form WW-4B, which on on Form WW-6. This regarding the application of the attached Application certified mail or dry to the Chief. CONSOLIDATION CONSOLIDATI	ication which are summarized in the is a loperator proposes to file or has filed the Office of Oil and Gas, West Virgin tion and depicted on the attached Formelivered by hand to the person(s) name of the company of t	the work and describes the Instructions on the reverses side. It is Notice and Application and in Department of Environmental in WW-6. Copies of this Notice, and above (or by publication in RECEIVED Office of Oil and Gas DEC 18 2018 WV Department of

Oil and Gas Privacy Notice

The Office of Oil and Gas processes your personal information, such as name, address and phone number, as a part of our regulatory duties. Your personal information may be disclosed to other State agencies or third parties in the normal course of business or as needed to comply with statutory or regulatory requirements, including Freedom of Information Act requests. Our office will appropriately secure your personal information. If you have any questions about our use of your personal information, please contact DEP's Chief Privacy Officer at deprivacyoffier@wv.gov.

WW-9 (5/16)

API Number 47 -	103		71346	
Operator's Well No.	457	1		

STATE OF WEST VIRGINIA DEPARTMENT OF ENVIRONMENTAL PROTECTION OFFICE OF OIL AND GAS FLUIDS/ CUTTINGS DISPOSAL & RECLAMATION PLAN

Operator Name_Consolidation Coal Company OP Co-	de 10950
Watershed (HUC 10) WEST VIRGINIA FORK OF FISH CREEK Quadrangle HUNDR	ED, WV,PA 7.5°
Do you anticipate using more than 5,000 bbls of water to complete the proposed well work	? Yes No V
Will a pit be used? Yes No V	
If so, please describe anticipated pit waste:	
Will a synthetic liner be used in the pit? Yes No V If so, what	ml.?
Proposed Disposal Method For Treated Pit Wastes:	TSAIL 10 110 110
Land Application (if selected provide a completed form WW-9-4	GPP) DMH 12/13/18
Underground Injection (UIC Permit Number Reuse (at API Number)
Off Site Disposal (Supply form WW-9 for disposal location) Other (Explain Tanks, see attached letter	· · · · · · · · · · · · · · · · · · ·
Will closed loop systembe used? If so, describe: Yes. Gel circulated from tank thru well bor	e and returned to tank
Drilling medium anticipated for this well (vertical and horizontal)? Air, freshwater, oil bas	
-If oil based, what type? Synthetic, petroleum, etc.	
Additives to be used in drilling medium? Bentonite, Bicarbonate of Soda	AN ESTA
Drill cuttings disposal method? Leave in pit, landfill, removed offsite, etc. Shaker cutting be	iried on site.
-If left in pit and plan to solidify what medium will be used? (cement, lime, sawd	ust) N/A
-Landfill or offsite name/permit number? NA	
Permittee shall provide written notice to the Office of Oil and Gas of any load of drill cutting. West Virginia solid waste facility. The notice shall be provided within 24 hours of rejection where it was properly disposed.	
I certify that I understand and agree to the terms and conditions of the GENERAL on April 1, 2016, by the Office of Oil and Gas of the West Virginia Department of Environ provisions of the permit are enforceable by law. Violations of any term or condition of the por regulation can lead to enforcement action. I certify under penalty of law that I have personally examined and am familiar application form and all attachments thereto and that, based on my inquiry of those individuate information, I believe that the information is true, accurate, and complete. I am awas submitting false information, including the possibility of fine or imprisonment.	mmental Protection. I understand that the general permit and/or other applicable law with the information submitted on this als immediately responsible for obtaining
Company Official Signature	
Company Official (Typed Name) DAVID RODDY	
Company Official Title Project Engineer	
	OFFICIAL BEAL STATE OF WEST VARIABLE NOTATE PUBLIC RICHARD WALTON S20 PROSPECT AVE FARMONT, WV 26854 MY COMM. EXP. JANE 20, 2022
My commission expires June 20 2012	FARMONT, WV 20554 MY COMM. EXP. JUNE 20, 2022 PROBLEM OF THE PROB

Proposed Revegetation Treatm	ent: Acres Disturbed 1	Preveg etation pH	Water and the second se
Lime 3	Tons/acre or to correct to	рН 6.0	
Fertilizer type 10-20	-20 or equivalent	_	
Fertilizer amount 500)	_lbs/acre	
Mulch 2	To	ns/acre	
	<u>s</u>	eed Mixtures	
Tem	porary	Perman	ent
Seed Type	lbs/acre	Seed Type	lbs/acre
See Attachment	100	See Attachment	100
		Control of the Contro	Photographics and the state of
Maps(s) of road, location, pit a rovided). If water from the pit L, W), and area in acres, of the thotocopied section of involve	wilf be land applied, provide and application area. d 7.5' topographic sheet.	lication (unless engineered plans includi water volume, include dimensions (L, V	V, D) of the pit, and dime
faps(s) of road, location, pit a rovided). If water from the pit L. W), and area in acres, of the hotocopied section of involve lan Approved by:	wilf be land applied, provide and application area. d 7.5' topographic sheet.	water volume, include dimensions (L, V	V, D) of the pit, and dime
Maps(s) of road, location, pit a rovided). If water from the pit L, W), and area in acres, of the chotocopied section of involve than Approved by:	will be land applied, provide land application area. d 7.5' topographic sheet.	water volume, include dimensions (L, V	V, D) of the pit, and dime
Plan Approved by: Dirovided). If water from the pitch, W), and area in acres, of the Photocopied section of involve	will be land applied, provide land application area. d 7.5' topographic sheet.	water volume, include dimensions (L, V	V, D) of the pit, and dime
Maps(s) of road, location, pit a provided). If water from the pit L, W), and area in acres, of the Photocopied section of involve Plan Approved by:	will be land applied, provide a land application area. d 7.5' topographic sheet. E.M. Haught	water volume, include dimensions (L, V	V, D) of the pit, and dime

Consolidation Coal Company Northern West Virginia Operations 1 Bridge Street Monongah, WV 26554

phone: 304-534-4748 fax: 304-534-4739

fax: 304-534-4739
e-mail: ronnieharsh@consolenergy.com

web: www.coalsource.com

*Name: RONNIE HARSH *title: Project Engineer

April. 7, 2014

Department of Environmental Protection Office of Oil and Gas 601 57th Street, SE Charleston, WV 25304-2345 Phone: (304) 926-0499 Fax: (304) 926-0452

To Whom It May Concern:

As per the Department of Environmental Protection, Office of Oil and Gas request, Consolidation Coal Company, Northern West Virginia Operations, submits the following procedures utilizing pit waste.

Upon submitting a well work application (without general permit for Oil and Gas Pit Waste Discharge Application), Consolidation Coal Company, Northern West Virginia Operations, will construct no pits, but instead will use mud tanks to contain all drilling muds.

Once the well is completed, that material (minus the cave material) will be trucked to the next well to be plugged or to DEP impoundment facilities number U-78-83, U-104-83, or U-1011-93.

Sincerely,

Ronnie Harsh Project Engineer DEC 18 2018

W Department of Environmental Protection



NOTICE TO CONSUMERS

"Notice: Arbitration/conciliation/mediation required by several states. Under the seed laws of several states, arbitration, mediation, or conciliation is required as a prorequisite to maintaining a legal action based upon the failure of seed, to which this notice is attached, to produce as represented. The consumer shall file a complaint (sworn for AR, FL, IN, MS, CT, TX, WA; signed only CA, ID, ND, SD) along with the required filing fee (where applicable) with the Commissioner/Director/Secretary of Agriculture, Seed Commissioner (IN), or Chief Agricultural Officer within such time as to permit inspection of the crops, plants, or trees by the designated agency and the seedsman from whom the seed was purchased. A copy of the complaint shall be sent to the selter by certified or registered mail or as otherwise provided by state statue."

NOTICE TO BUYER: WE WARRANT
THAT SEEDS WE SELL WILL CONFORM
TO THE LABEL DESCRIPTION REQUIRED
UNDER STATE AND FEDERAL LAWS,
WITHIN RECOGNIZED TOLERANCES. WE
MAKE NO WARRANTIES, EXPRESSED
ON IMPLIED, OF MERCHANTABILITY,
HTINESS FOR PURPOSE, OR OTHERWISE,
WHICH WOULD EXTEND BEYOND SUCH
DESCRIPTIONS, AND IN ANY EVENT OUR
LIABILITY FOR BREACH OF ANY WARRANTY
OR COMPRACT WITH RESPECT TO SUCH
SEED IS LIMITED TO THE PURCHASE
PHICE OF SUCH SEEDS.

MIXTURE-COASTAL S LOT NO:7M1000	SEED 2015 NET WT 50			7H1 989		
CROP: .58	INERT: 1.56 WEED SEED:	. 26				
KIND ANNUAL RYEGRASS ORCHARDGRASS CCOATING MATERIAL PERENNIAL RYEGRASS CLOVER COATING MATERIAL TIMOTHY BIRDSFOOT TREFOIL COATING MATERIAL LADINO CLOVER COATING MATERIAL	VARIETY MAGNUM POTOMAC LINN NOT STATED CLIMAX NOT STATED SEMINOLE		ORG OR OR OR CAN CAN OR	PURE 99 90 90 90 90 90 90 90 90 90 90 90 90	HARD . 90 . 90 . 90 . 90 . 90 . 90 7 . 90 25 . 90	DORM TEST .00 10/16 .00 11/16 .00 11/16 .00 12/16 .00 12/16 .00 12/16 .00 11/16 .00 11/16 .00 11/16
			_	1.70 00	O.O.	NN 8/16

Memo Treatments

NOXIOUS WEEDS PER LB:

RECEIVED
Office of Oil and Gas

DEC 18 2018

WV Department of Environmental Protection N/A

Page of 02/15/2019

API Number 47 - 103 - 71346

Operator's Well No. 457/

STATE OF WEST VIRGINIA DEPARTMENT OF ENVIRONMENTAL PROTECTION OFFICE OF OIL AND GAS GROUNDWATER PROTECTION PLAN

ershed (HUC 10)	:_ WEST VIRGINIA FORK OF FISH CREEK	Quad: HUNDRED, WV,PA 7.5'
m Name:		
List the procedu groundwater.	res used for the treatment and discharge of fluids.	. Include a list of all operations that could contaminate the
Describe proced	lures and equipment used to protect groundwater q	quality from the list of potential contaminant sources above.
List the closest discharge area.	water body, distance to closest water body, and	I distance from closest Well Head Protection Area to the
	water body, distance to closest water body, and	l distance from closest Well Head Protection Area to the
	water body, distance to closest water body, and	
	water body, distance to closest water body, and	RECEIVED Office of Oil and C
	water body, distance to closest water body, and	Office of Oil and O
	water body, distance to closest water body, and	RECEIVED Office of Oil and O DEC 18 20
discharge area.	water body, distance to closest water body, and	RECEIVED Office of Oil and G DEC 18 20 WV Departmental Pro-
discharge area.		RECEIVED Office of Oil and G DEC 18 20 WV Departmental Pro-
discharge area.		RECEIVED Office of Oil and G DEC 18 20 WV Departmental Pro-

5. Discuss any existing groundwater quality data for your facility or an adjacent property.

ww	-9-	GPP
Rev.	5/1	6

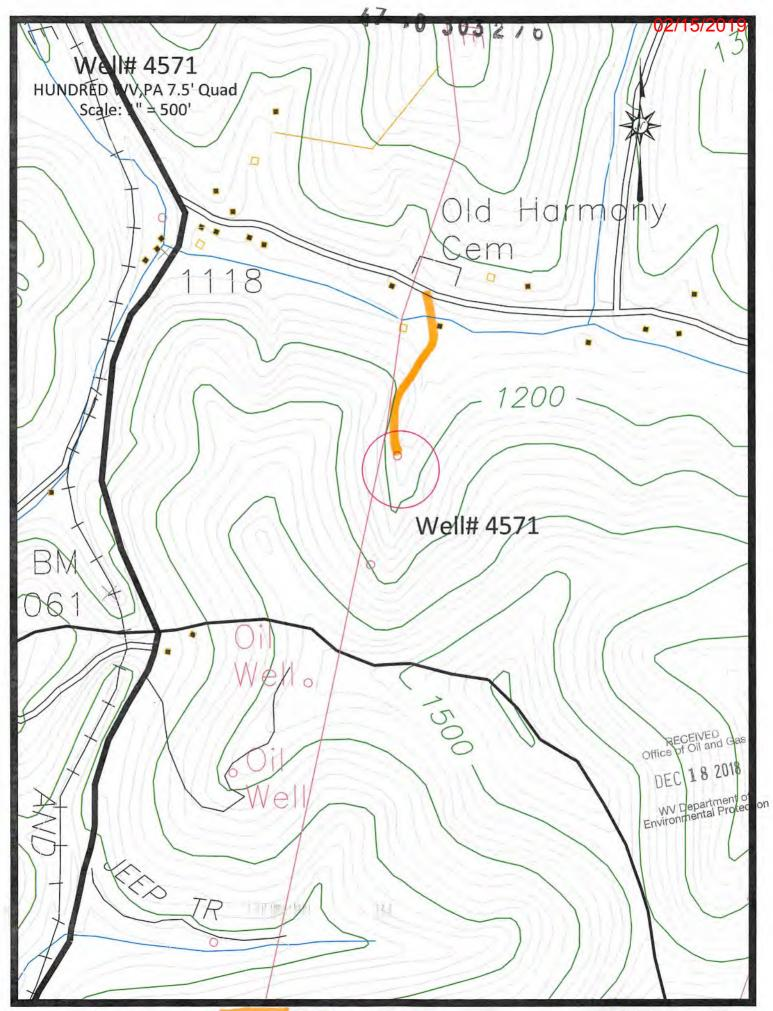
	- /	
N	1	Λ
IV	/	М

Page 2 of 302/35/2016

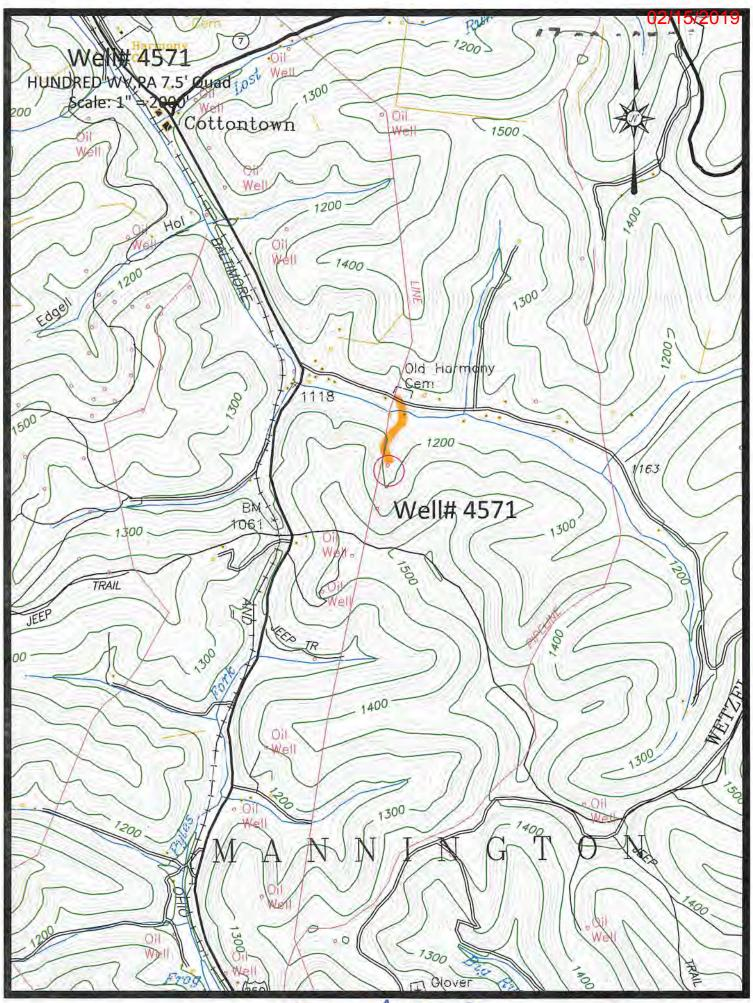
API Number 47 - 103 - 71346

Operator's Well No. 457/

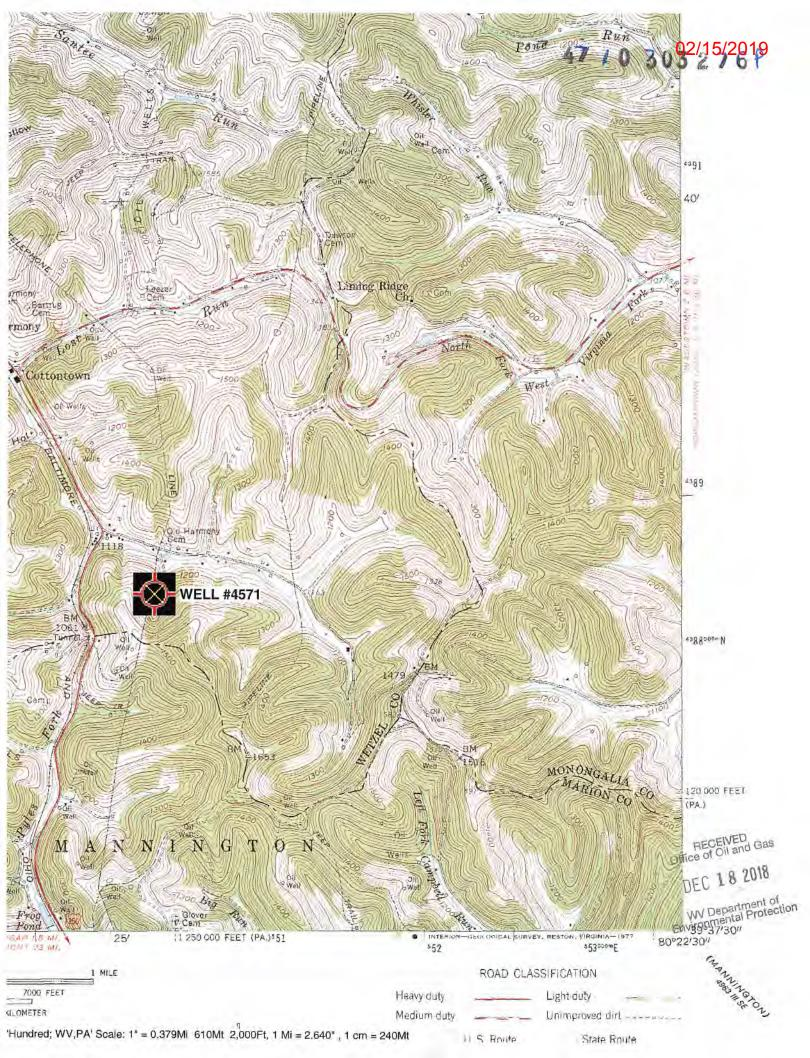
	Environment	all
ovide provisions and frequency for inspections of all GPP elements and equipment	t. DEC 18	rtment c
	RECEIV Office of Oil	
escribe the groundwater protection instruction and training to be provided to the ovide direction on how to prevent groundwater contamination.	e employees. Job procedures shall	
ovide a statement that no waste material will be used for deicing or fill material on	1 the property.	



ALCESS Road



Access Road





West Virginia Department of Environmental Protection Office of Oil and Gas

WELL LOCATION FORM: GPS

47-103-0	3276	1571
Arı:	WELL	NO.:4571
TARITITATIE.	ALMER HRS.	
RESPONSIBLE PARTY NAM	IE: CONSOLIDATION	N COAL COMPANY
COUNTY: WETZE	L DISTRIC	r: CHURCH
QUADRANGLE: HUND	RED WV,PA 7.5'	
SURFACE OWNER: MAF	RION COUNTY C	OAL COMPANY
ROYALTY OWNER:		
UTM GPS NORTHING:	1,388,455 m	(1193.4) LEVATION: 364 m
UTM GPS EASTING: 55	50,294 m _{GPS EI}	LEVATION: 364 m
	Zone: 17 North, Coordinate Usa level (MSL) – meters.	
2. Accuracy to Datum –		
3. Data Collection Meth		DEC 1 8 2018
Survey grade GPS: Pos	al-Time Differential	WV Department o Environmental Protect
Mapping Grade GPS X:		X
	Real-Time Differential	<u> </u>
4. Letter size copy of the undersigned, hereby certify belief and shows all the information prescribed by the Office of Oil a	tion required by law and the	t of my knowledge and
73.L	Professional Surv	eyor DECEMBER 9, 2018
Signature	Title	Date