

west virginia department of environmental protection

Office of Oil and Gas 601 57th Street, S.E. Charleston, WV 25304 (304) 926-0450 fax: (304) 926-0452

Harold D. Ward, Cabinet Secretary www.dep.wv.gov

Thursday, April 29, 2021
WELL WORK PLUGGING PERMIT
Not Available Plugging

WEST VIRGINIA LAND RESOURCES, INC. 46226 NATIONAL ROAD WEST ST. CLAIRSVILLE, OH 43950

Re: Permit approval for 7232 47-103-03390-00-00

This well work permit is evidence of permission granted to perform the specified well work at the location described on the attached pages and located on the attached plat, subject to the provisions of Chapter 22 of the West Virginia Code of 1931, as amended, and all rules and regulations promulgated thereunder, and to any additional specific conditions and provisions outlined in the pages attached hereto. Notification shall be given by the operator to the Oil and Gas Inspector at least 24 hours prior to the construction of roads, locations, and/or pits for any permitted work. In addition, the well operator shall notify the same inspector 24 hours before any actual well work is commenced and prior to running and cementing casing. Spills or emergency discharges must be promptly reported by the operator to 1-800-642-3074 and to the Oil and Gas Inspector.

Upon completion of the plugging well work, the above named operator will reclaim the site according to the provisions of WV Code 22-6-30. Please be advised that form WR-38, Affidavit of Plugging and Filling Well, is to be submitted to this office within 90 days of completion of permitted well work, as should form WR-34 Discharge Monitoring Report within 30 days of discharge of pits, if applicable. Failure to abide by all statutory and regulatory provisions governing all duties and operations hereunder may result in suspension or revocation of this permit and, in addition, may result in civil and/or criminal penalties being imposed upon the operators.

Per 35 CSR 4-5.2.g this permit will expire in two (2) years from the issue date unless permitted well work is commenced. If there are any questions, please feel free to contact me at (304) 926-0450.

James A. Martin Chief

Operator's Well Number: 7232

Farm Name: COASTAL FOREST RESOURC

U.S. WELL NUMBER: 47-103-03390-00-00

Not Available Plugging Date Issued: 4/29/2021

PERMIT CONDITIONS

West Virginia Code §22-6-11 allows the Office of Oil and Gas to place specific conditions upon this permit. Permit conditions have the same effect as law. Failure to adhere to the specified permit conditions may result in enforcement action.

CONDITIONS

- 1. All pits must be lined with a minimum of 20 mil thickness synthetic liner.
- 2. In the event of an accident or explosion causing loss of life or serious personal injury in or about the well or while working on the well, the well operator or its contractor shall give notice, stating the particulars of the accident or explosion, to the oil and gas inspector and the Chief within twenty-four (24) hours.
- 3. Well work activities shall not constitute a hazard to the safety of persons.

WW-4B Rev. 2/01

1) Date	MARCH	113	,	20	20
2) Opera	tor's			-	
Well	No.		7232		
3) API W	ell No	. 47-	103	-	30426

STATE OF WEST VIRGINIA DEPARTMENT OF ENVIRONMENTAL PROTECTION OFFICE OF OIL AND GAS

		OIL AND GAS
	APPLICATION FOR A PER	MIT TO PLUG AND ABANDON
4)	Well Type: Oil X / Gas/ Liqui	d injection/ Waste disposal/
	(If "Gas, Production or Un	derground storage) Deep/ Shallow
in I	7407.00	DRICE BLIN OF SOLITH FORK FISHING ORFER
5)	Location: Elevation 1131.81' District GRANT	Watershed PRICE RUN OF SOUTH FORK FISHING CREEK
	District GRANT	County WETZEL Quadrangle BIG RUN W.VA
6)	Well Operator West Virginia Land Resources	Inc \ Designated Agent DAVID RODDY
	Address 46226 National Road	Address 1 BRIDGE STREET
	St. Clairsville, OH 43950	MONONGAH, WV 26554
8)	Oil and Gas Inspector to be notified	9) Plugging Contractor
	Name DEREK HAUGHT	Name
	Address P.O. BOX 85	Address
	SMITHVILLE, WV 26178	
	MSHA 101 C EXE	1PTIOU
	fication must be given to the district of can commence.	oil and gas inspector 24 hours before permitted
Wor)	order approved by inspector Derek 7	N Haught Date 2/18/21

EXHIBIT NO.1

From the experience and technology developed since 1970 in plugging oil and gas wells for mining through, Consolidation Coal's Northern West Virginia Operations will utilize the following method to plug all future wells.

SOLID PLUG METHOD

- (a) If active well: clean out to total depth and plug back according to state regulations to a minimum of 200 feet below lowest minable coal seam.
- (b) If abandoned well: clean out to first plug 200 feet below lowest minable coal seam.
 - (c) Circulate through tubing or drill steel an expanding Class A cement plug from a minimum of 200 feet below minable coal seam to a point 100 feet above minable coal.

Circulate through tubing or drill steel an expanding Class A cement plug from 100 feet above coal seam to surface.

A monument will be installed with API No. and stating "solid plug".

In the matter of:
The Harrison County Coal Company
Harrison County Mine
I.D. No. 46-01318

Petition for Modification

Docket No. M-2016-019-C

DECISION AND ORDER

On May 31, 2016, a petition was filed seeking a modification of the application of 30 C.F.R. § 75.1700 to The Harrison County Coal Company's Harrison County Mine located in Marion County, West Virginia. The Petitioner filed the petition to permit an alternative method of compliance with the standard with respect to vertical to horizontal oil and gas wells into the underground coal seams. The petitioner request to amend their current Proposed Decision and Order (PDO) granted by MSHA on July 13, 2001, under Docket M-2001-015-C formerly known as Consolidation Coal Company, Robinson Run No. 95 mine to the alternate method stipulated in the April 29, 2013 PDO granted to ACI Tygart Valley, Leer Mine.

The Petitioner alleges that the proposed alternative method will at all times guarantee no less than the same measure of protection afforded miners under 30 C.F.R. § 75.1700 as that provided by the standard, which states:

§ 75.1700 Oil and gas wells.

Each operator of a coal mine shall take reasonable measures to locate oil and gas wells penetrating coalbeds or any underground area of a coal mine. When located, such operator shall establish and maintain barriers around such oil and gas wells in accordance with State laws and regulations, except that such barriers shall not be less than 300 feet in diameter, unless the Secretary or his authorized representative permits a lesser barrier consistent with the applicable State laws and regulations where such lesser barrier will be adequate to protect against hazards from such wells to the miners in such mine, or unless the Secretary or his authorized representative requires a greater barrier where the depth of the mine, other geologic conditions, or other factors warrant such a greater barrier.

The Petition addresses items for which District Manager approval is required,
procedures for cleaning out and preparing oil and gas wells prior to plugging or replugging, procedures for plugging or re-plugging oil or gas wells to the surface,
procedures for plugging or re-plugging oil or gas wells for use as degasification
boreholes, alternative procedures for preparing and plugging or re-plugging oil or gas

WV Department of
Environmental Protection

RECEIVED

wells, and procedures after approval has been granted to mine through a plugged or replugged well.

Between July 18, 2016 and August 8, 2016 MSHA personnel conducted an investigation of the petition and filed a report of their findings with the Administrator for Coal Mine Safety and Health. The modification granted under Docket No. M-2001-015-C will be superseded and replaced by this amended modification granted under Docket No. M-2016-019-C after this Proposed Amended Decision and Order becomes final.

The mine is represented by United Mine Workers of America (UMWA), AFL-CIO, CLC-1501 with miners' representatives. On July 18, 2016 a pre- investigation meeting between MSHA, the petitioner and miners was held at the Camp Run Portal at an active gas well plugging site for the mine. The meeting was to discuss the petition for modification. Approximately 27 miners on all three shifts were interviewed. An overview and general discussions were held to request feedback, concerns and questions to be presented to MSHA and miner's representatives concerning the 101(c) petition for modification.

After review of the parties' submissions and Joint Motion for Settlement, the following Decision and Order is issued.

FINDINGS OF FACT AND CONCLUSIONS OF LAW

The Harrison County Mine employs approximately 243 miners and produces approximately 25,000 tons of bituminous coal per day from the Pittsburgh #8 coal seam with an average mine height of 76 inches. The mine is accessed through 7 exhausting air shafts and 1 slope. The mine operates 3 production shifts per day, 5 days per week, on one working section, and one longwall. The mine liberates 6,326,654 cubic feet of methane on a daily basis.

Although MSHA has granted modifications of this standard at different mines over the years, changing circumstances in oil and gas drilling technology and practices compels MSHA to reconsider the safest approach to mining around or through such wells. In recent years, changes in hydraulic fracturing (fracking) technology, marketplace and resource conditions have led to an increase in the number and depth of oil and gas wells penetrating the Pittsburgh #8 and other coal seams. Since deeper wells are usually associated with higher well pressures, modifications of § 75.1700 must include appropriate measures to better protect miners. In addition to the risks associated with higher well pressures, MSHA is concerned that operators may be preparing and plugging wells to inadequate depths for convenience or to lower costs, which may result in reduced safety for miners.

This Decision and Order reflects the settlement between the Petitioner's proposal and the amended terms and conditions first set forth by MSHA, under the terms set forth below. The major points of compromise include the following:

- 1. *Making a diligent effort to remove the casing to the original total depth.* If all of the casing can be removed, or if the well contains no casing, the operator shall prepare the well for plugging, and use seals described below, for wells less than 4,000' depth to seal to 200 feet below the coal seam to be mined, or the lowest mineable seam, whichever is lower, or for wells 4,000' deep or greater, seal 400 feet below the coal seam to be mined, or lowest mineable seam, whichever is lower. MSHA retains the right to review and direct the operator's sealing protocol, in the event geologic or well conditions require further measures. As used in this Proposed Amended Decision and Order, in order to make a diligent effort to remove the casing, the operator shall pull a minimum of 150% of casing string weight and/or have made at least three attempts to spear or overshot to grip the casing for the required minimum pull effort. Where casing string length is unknown, a 3,000' casing string will be assumed. The operator shall keep a record of these efforts, including casing length and weights, and make available for MSHA review. The District Manager reserves the right to require additional measures in efforts to remove casing, as appropriate.
- 2. *Unknown total depth*. If the total depth of the well is unknown the operator must contact the District Manager before proceeding. MSHA believes, by including this step in the process, that miner safety will be better served because the Petitioner and the District Manager can work together to evaluate the conditions of the well to be plugged as well as the safest way to accomplish the plugging. MSHA and the operator will work cooperatively to establish a communications protocol, so that the operator may contact the District Manager while working outside normal working hours.
- 3. *Cement*. Cement is specified to be used as a plugging material, instead of an unnamed "approved equivalent," as requested by Petitioner.
- 4. Wells vary in depth. The terms and conditions required by MSHA will require operator to prepare these wells for safe intersection by making a diligent effort to remove casing to the total depth if possible, then: cleaning to and setting a plusfice of Oil and Gas at least 200' below the coal seam to be mined or lowest mineable seam, whichever is lower; or for wells 4,000' or greater, to at least 400 feet below the wall 7 2021 coal seam to be mined, or lowest mineable seam, whichever is lower. The operator will then plug from either the attainable bottom or the newly installed ronmental Protection plug, as applicable, by pumping expanding cement slurry and pressurizing to at least 200 psi. If the total depth is not reached and casing cannot be removed, these alternative methods included in this proposed decision and order have proven to be safe and effective when properly implemented.

5. Notification – Where the operator is required to notify the District Manager pursuant to the terms of this Proposed Decision and Order, the method of notification will be set forth in the cut-through procedures for each well. The District Manager agrees to provide a number wherein he or his designee is available at all times.

Therefore, the terms and conditions as amended will at all times guarantee no less than the same measure of protection afforded the miners under 30 C.F.R. § 75.1700 for all wells regardless of depth. On the basis of the Petition, comments received, the findings of MSHA's investigation, and the Joint Motion for Settlement by the parties, the Harrison County Coal Company is granted a modification of the application of 30 C.F.R. § 75.1700 to its Harrison County Mine.

ORDER

Under the authority delegated by the Secretary of Labor to the Administrator for Coal Mine Safety and Health, and under § 101(c) of the Federal Mine Safety and Health Act of 1977, 30 U.S.C. § 811(c), and 30 C.F.R. Part 44, a modification of the application of 30 C.F.R. § 75.1700 at The Harrison County Coal Company's Harrison County Mine is hereby:

GRANTED, subject to the following terms and conditions:

1. <u>DISTRICT MANAGER APPROVAL REQUIRED</u>

- a. The type of oil or gas well that will be considered under this Petition includes wells that have been depleted of oil or gas production or have not produced oil or gas and may have been plugged, or active conventional vertical wells which are not producing gas or oil, subject to the provisions below. Unconventional wells in the Marcellus, Utica, and all other unconventional shale oil and gas wells are not subject to this modification. Nothing in these provisions is meant to lessen, diminish, or substitute any provision found in applicable state laws or regulations.
- b. A safety barrier of 300 feet in diameter (150 feet between any mined area and a well) shall be maintained around all oil and gas wells (defined herein to include all active, inactive, abandoned, shut-in, previously plugged wells, water injection wells, and carbon dioxide sequestration wells) until approval to proceed with mining has been obtained from the District Manager. Wells that were drilled into potential oil or gas producing formations that did not produce commercial quantities of either gas or oil (exploratory wells, wildcat wells or dry holes) are classified as oil or gas wells by MSHA.

c. Prior to mining within the safety barrier around any well that the mine plans to intersect, the mine operator shall provide to the District Manager a sworn affidavit or declaration executed by a company official, the person at the mine who is in charge of health and safety at the mine, stating that all mandatory procedures for cleaning out, preparing, and plugging each gas or oil well have been completed as described by the terms and conditions of this order.

The affidavit or declaration must be accompanied by all logs, electronic or otherwise, described in subparagraphs 2(a)(2) and 2(a)(3) below and any other records described in those subparagraphs which the District Manager may request. The District Manager will review the affidavit or declaration, the logs and any other records that have been requested, and may inspect the well itself, and will then determine if the operator has complied with the procedures for cleaning out, preparing, and plugging each well as described by the terms and conditions of this Order. If the District Manager determines that the procedures have been complied with, he will provide his approval, and the mine operator may then mine within the safety barrier of the well, subject to the terms of this Order.

If well intersection is not planned, the mine operator may request a permit to reduce the 300 foot diameter of the safety barrier that does not include intersection of the well. The District Manager may require documents and information that help verify the accuracy of the location of the well in respect to the mine maps and mining projections. This information may include survey closure data, down-hole well deviation logs, historical well intersection location data and any additional data required by the District Manager. If the District Manager determines that the proposed barrier reduction is reasonable, he will provide his approval, and the mine operator may then mine within the safety barrier of the well.

d. The terms and conditions of this Order apply to all types of underground coal mining.

2. <u>MANDATORY PROCEDURES FOR CLEANING OUT, PREPARING,</u> PLUGGING, AND RE-PLUGGING OIL OR GAS WELLS

RECEIVED
Office of Oil and Gas

MAR 17 2021

a. MANDATORY PROCEDURES FOR CLEANING OUT AND PREPARING VERTICAL OIL AND GAS WELLS PRIOR TO PLUGGING OR RE-PLUGGING

WV Department of Environmental Protection

The mine operator shall test for gas emissions inside the hole before cleaning out, preparing, plugging, and re-plugging oil and gas wells. The District Manager shall be contacted if the well is actively producing gas.

(1) A diligent effort shall be made to remove all the casing in the well and clean the well to 200'below the coal seam to be mined, or the lowest mineable coal seam, whichever is lower, or for wells 4,000' or greater, clean the well to 400'below the coal seam to be mined, or the lowest mineable coal seam, whichever is lower.

If the total depth of the well is less than 4,000 feet, the operator shall completely clean out the well from the surface to at least 200 feet below the coal seam to be mined, unless the District Manager requires cleaning to a greater depth based on his judgment as to what is required due to the geological strata, or due to the pressure within the well. The operator shall provide the District Manager with all information it possesses concerning the geological nature of the strata and the pressure of the well. If the total depth of the well is 4,000 feet, or greater, the operator shall completely clean out the well from the surface to at least 400 feet below the coal seam to be mined. Wells of this greater depth are under greater pressure, so the 400 feet requirement provides greater protection for miners. The operator shall make a diligent effort to remove all material from the entire diameter of the well, wall to wall. If the total depth of the well is unknown and there is no historical information, the mine operator must contact the District Manager before proceeding.

Where active wells which are no longer producing are being cleaned and prepared subject to this order, the operator must: 1) attempt to remove all of the casing using a diligent effort, and comply with all other applicable provisions in this order, or 2) if the casing cannot be removed from the total depth, must be filled with cement from the lowest possible depth to 200 feet below the seam to be mined or lowest mineable coal seam, whichever is lower for wells less than 4,000', or 400 feet below the seam to be mined or lowest mineable coal seam, whichever is lower, for wells 4,000' or greater, and the other applicable provisions in this order still apply, or 3) if the casing cannot be removed it shall be perforated from 200 feet below the coal seam to be mined, or lowest mineable seam, whichever is lower, or 400 feet below the seam to be mined or lowest mineable coal seam, whichever is lower, for wells 4,000' or greater, and the annuli shall be cemented or otherwise filled, and the other applicable provisions in this order still apply.

(2) The operator shall prepare down-hole logs for each well. Logs shall consist of a caliper survey, a bond log if appropriate, a deviation survey, and a gamma survey for determining the top, bottom, and thickness of all coal seams down to the coal seam to be mined, or the lowest mineable coal seam, whichever is lower, potential hydrocarbon producing strata and the

location of any existing bridge plug. In addition, a journal shall be maintained describing the depth of each material encountered; the nature of each material encountered; bit size and type used to drill each portion of the hole; length and type of each material used to plug the well; length of casing(s) removed, perforated or ripped or left in place; any sections where casing was cut or milled; and other pertinent information concerning cleaning and sealing the well. Invoices, work-orders, and other records relating to all work on the well shall be maintained as part of this journal and provided to MSHA upon request.

(3) When cleaning out the well as provided for in subparagraph (a)(1), the operator shall make a diligent effort to remove all of the casing in the well. Thereafter, the well should be plugged to the attainable bottom, at least 200 feet below the coal seam to be mined or lowest mineable seam, whichever is lower, by pumping expanding cement slurry and pressurizing to at least 200 psi. If the casing cannot be removed, it must be cut, milled, perforated or ripped at sufficient intervals to facilitate the removal of any remaining casing in the coal seam by the mining equipment. Any casing which remains shall be perforated or ripped to permit the injection of cement into voids within and around the well. All casing remaining at the coal seam to be mined shall be perforated or ripped at least every 5 feet from 10 feet below the coal seam to 10 feet above the coal seam.

Perforations or rips are required at least every 50 feet from 200 feet (400 feet if the total well depth is 4,000 feet or greater) below the base of the lowest mineable coal seam up to 100 feet above the uppermost mineable coal seam. For perforations in the Pittsburgh Seam, see Appendix A. The mine operator must take appropriate steps to ensure that the annulus between the casing and the well walls are filled with expanding (minimum 0.5% expansion upon setting) cement and contain no voids.

Jet/sand cutting is one method for ripping or perforating casing with three or more strings of casing in the Pittsburgh coal seam in preparation for mining. This method uses compressed nitrogen gas and sand to cut the RECEIVED well casings as outlined in Appendix A. On active wells cuts start at 200′Office of Oil and Gas above the bottom of the casing at 200′ intervals, to 200′ below the bottom of the Pittsburgh coal seam where Appendix A outlines cut interval minimums.

WV Department of Environmental Protection

If it is not possible to remove all of the casing, the operator shall notify the District Manager before any other work is performed. If the well cannot be cleaned out or the casing removed, the operator shall prepare the well as described from the surface to at least 200 feet below the base of

the lowest mineable coal seam for wells less than 4000 feet in depth and 400 feet below the lowest mineable coal seam for wells 4000 feet or greater, unless the District Manager requires cleaning out and removal of casing to a greater depth based on his judgement as to what is required due to geological strata, or due to the pressure within the well.

If the operator, using a casing bond log, can demonstrate to the satisfaction of the District Manager that all annuli in the well are already adequately sealed with cement, then the operator will not be required to perforate or rip the casing for that particular well. When multiple casing and tubing strings are present in the coal horizon(s), any casing which remains shall be ripped or perforated and filled with expanding cement as indicated above. An acceptable casing bond log for each casing and tubing string is needed if used in lieu of ripping or perforating multiple strings.

(4) If the District Manager concludes that the completely cleaned-out well is emitting excessive amounts of gas, the operator must place a mechanical bridge plug in the well.

It must be placed in a competent stratum at least 200 feet (400 feet if the total well depth is 4,000 feet or greater) below the base of the lowest mineable coal seam, but above the top of the uppermost hydrocarbon-producing stratum, unless the District Manager requires a greater distance based on his judgment that it is required due to the geological strata, or due to the pressure within the well. The operator shall provide the District Manager with all information it possesses concerning the geological nature of the strata and the pressure of the well. If it is not possible to set a mechanical bridge plug, an appropriately sized packer may be used. The mine operator shall document what has been done to "kill the well" and plug the hydrocarbon producing strata.

(5) If the upper-most hydrocarbon-producing stratum is within 300 feet of the base of the coal seam to be mined, or lowest mineable seam, whichever is lower, the operator shall properly place mechanical bridge plugs as described in subparagraph (a)(4) to isolate the hydrocarbon-producing stratum from the expanding cement plug.

Nevertheless, the operator shall place a minimum of 200 feet (400 feet if

the total well depth is 4,000 feet or greater) of expanding cement below the coal seam to be mined, or lowest mineable seam, whichever is lower, unless the District Manager requires a greater distance based on his judgment that it is required due to the geological strata, or due to the pressure within the well.

b. MANDATORY PROCEDURES FOR PLUGGING OR RE-PLUGGING OIL OR GAS WELLS TO THE SURFACE

After completely cleaning out the well as specified in paragraph 2(a) above, the following procedures shall be used to plug or re-plug wells:

- (1) The operator shall pump expanding cement slurry down the well to form a plug which runs from at least 200 feet (400 feet if the total well depth is 4,000 feet or greater) below the base of the coal seam to be mined, or lowest mineable seam, whichever is lower, (or lower if required by the District Manager based on his judgment that a lower depth is required due to the geological strata, or due to the pressure within the well) to the surface. The expanding cement will be placed in the well under a pressure of at least 200 pounds per square inch. Portland cement or a lightweight cement mixture may be used to fill the area from 100 feet above the top of the uppermost mineable coal seam (or higher if required by the District Manager based on his judgment that a higher distance is required due to the geological strata, or due to the pressure within the well) to the surface.
- (2) The operator shall embed steel turnings or other small magnetic particles in the top of the cement near the surface to serve as a permanent magnetic monument of the well. In the alternative, a 4-inch or larger diameter casing, set in cement, shall extend at least 36 inches above the ground level with the API well number engraved or welded on the casing. When the hole cannot be marked with a physical monument (e.g. prime farmland), high-resolution GPS coordinates (one-half meter resolution) are required.

c. MANDATORY PROCEDURES FOR PLUGGING OR RE-PLUGGING OIL AND GAS WELLS FOR USE AS DEGASIFICATION WELLS

After completely cleaning out the well as specified in paragraph 2(a) above, the following procedures shall be utilized when plugging or re-plugging wells that are to be used as degasification wells:

RECEIVED Office of Oil and Gas

MAR 17 2021

(1) The operator shall set a cement plug in the well by pumping an expanding cement slurry down the tubing to provide at least 200 feet WV Department of (400 feet if the total well depth is 4,000 feet or greater) of expanding cement below the coal seam to be mined, or lowest mineable seam, whichever is lower, unless the District Manager requires a greater depth based on his judgment that a greater depth is required due to the geological strata, or due to the pressure within the well. The expanding cement will be placed in the well under a pressure of at least 200 pounds per square inch. The top of the expanding cement shall extend at least 50

feet above the top of the coal seam being mined, unless the District Manager requires a greater distance based on his judgment that a greater distance is required due to the geological strata, or due to the pressure within the well.

- (2) The operator shall securely grout into the bedrock of the upper portion of the degasification well a suitable casing in order to protect it. The remainder of this well may be cased or uncased.
- (3) The operator shall fit the top of the degasification casing with a wellhead equipped as required by the District Manager in the approved ventilation plan. Such equipment may include check valves, shut-in valves, sampling ports, flame arrestor equipment, and security fencing.
- (4) Operation of the degasification well shall be addressed in the approved ventilation plan. This may include periodic tests of methane levels and limits on the minimum methane concentrations that may be extracted.
- (5) After the area of the coal mine that is degassed by a well is sealed or the coal mine is abandoned, the operator must plug all degasification wells using the following procedures:
 - (i) The operator shall insert a tube to the bottom of the well or, if not possible, to within 100 feet above the coal seam being mined. Any blockage must be removed to ensure that the tube can be inserted to this depth.
 - (ii) The operator shall set a cement plug in the well by pumping Portland cement or a lightweight cement mixture down the tubing until the well is filled to the surface.
 - (iii) The operator shall embed steel turnings or other small magnetic particles in the top of the cement near the surface to serve as a permanent magnetic monument of the well. In the alternative, a 4-inch or larger casing, set in cement, shall extend at least 36 inches above the ground level with the API well number engraved or welded on the casing.
 - (iv) This provision does not apply to traditional degasification holes which have not intersected the seam to be mined, have not commercially produced gas and have no API number.
- d. <u>MANDATORY ALTERNATIVE PROCEDURES FOR PREPARING AND PLUGGING OR RE-PLUGGING OIL OR GAS WELLS</u>

The following provisions apply to all wells which the operator determines, and with which the MSHA District Manager agrees, cannot be completely cleaned out due to damage to the well caused by subsidence, caving, or other factors.

- (1) The operator shall drill a hole adjacent and parallel to the well, to a depth of at least 200 feet (400 feet if the total well depth is 4,000 feet or greater) below the coal seam to be mined, or lowest mineable seam, whichever is lower, unless the District Manager requires a greater depth based on his judgment that a greater depth is required due to the geological strata, or due to the pressure within the well.
- (2) The operator shall use a geophysical sensing device to locate any casing which may remain in the well.
- (3) If the well contains casing(s), the operator shall drill into the well from the parallel hole. From 10 feet below the coal seam to 10 feet above the coal seam, the operator shall perforate or rip all casings at least every 5 feet. Beyond this distance, the operator shall perforate or rip at least every 50 feet from at least 200 feet (400 feet if the total well depth is 4,000 feet or greater) below the base of the coal seam to be mined, or lowest mineable seam, whichever is lower, up to 100 feet above the seam being mined, unless the District Manager requires a greater distance based on his judgment that a greater distance is required due to the geological strata, or due to the pressure within the well. The diagram shown in Appendix A is representative of the locations of the perforations or ripping that must be done.

The operator shall fill the annulus between the casings and between the casings and the well wall with expanding (minimum 0.5% expansion upon setting) cement, and shall ensure that these areas contain no voids. If the operator, using a casing bond log, can demonstrate to the satisfaction of the District Manager that the annulus of the well is adequately sealed with cement, then the operator will not be required to perfore of oil and Gas perforate or rip the casing for that particular well, or fill these areas with cement. When multiple casing and tubing strings are present in the coal horizon(s), any casing which remains shall be ripped or perforated and wy Department of filled with expanding cement as indicated above. An acceptable casing invironmental Protection bond log for each casing and tubing string is needed if used in lieu of ripping or perforating multiple strings.

(4) Where the operator determines, and the District Manager agrees, that

there is insufficient casing in the well to allow the method outlined in subparagraph (d)(3) to be used, then the operator shall use a horizontal hydraulic fracturing technique to intercept the original well. From at least 200 feet (400 feet if the total well depth is 4,000 feet or greater) below the base of the coal seam to be mined, or lowest mineable seam, whichever is lower, to a point at least 50 feet above the seam being mined, the operator shall fracture in at least six places at intervals to be agreed upon by the operator and the District Manager after considering the geological strata and the pressure within the well. The operator shall then pump expanding cement into the fractured well in sufficient quantities and in a manner which fills all intercepted voids.

- (5) The operator shall prepare down-hole logs for each well. Logs shall consist of a caliper survey, a bond log if applicable, a deviation survey, and a gamma log for determining the top, bottom, and thickness of all coal seams down to the coal seam to be mined, or lowest mineable seam, whichever is lower, potential hydrocarbon producing strata and the location of any existing bridge plug. The operator may obtain the logs from the adjacent hole rather than the well if the condition of the well makes it impractical to insert the equipment necessary to obtain the log.
- (6) A journal shall be maintained describing the depth of each material encountered; the nature of each material encountered; bit size and type used to drill each portion of the hole; length and type of each material used to plug the well; length of casing(s) removed, perforated or ripped or left in place; any sections where casing was cut or milled; and other pertinent information concerning sealing the well. Invoices, work-orders, and other records relating to all work on the well shall be maintained as part of this journal and provided to MSHA upon request.
- (7) After the operator has plugged the well as described in subparagraphs (d)(3) and/or (d)(4), the operator shall plug the adjacent hole, from the bottom to the surface, with Portland cement or a lightweight cement mixture.

The operator shall embed steel turnings or other small magnetic particles in the top of the cement near the surface to serve as a permanent magnetic monument of the well. In the alternative, a 4-inch or larger casing, set in cement, shall extend at least 36 inches above the ground level.

A combination of the methods outlined in subparagraphs (d)(3) and (d)(4) may have to be used in a single well, depending upon the conditions of the hole and the presence of casings. The operator and the District Manager shall discuss the nature of each hole. The District Manager may

require that more than one method be utilized. The mine operator may submit an alternative plan to the District Manager for approval to use different methods to address wells that cannot be completely cleaned out. The District Manager may require additional documentation and certification by a registered petroleum engineer to support the proposed alternative methods.

3. MANDATORY PROCEDURES WHEN MINING WITHIN A 100-FOOT DIAMETER BARRIER AROUND WELL

- a. A representative of the operator, a representative of the miners, the appropriate State agency, or the MSHA District Manager may request that a conference be conducted prior to intersecting any plugged or re-plugged well. Upon receipt of any such request, the District Manager shall schedule such a conference. The party requesting the conference shall notify all other parties listed above within a reasonable time prior to the conference to provide opportunity for participation. The purpose of the conference shall be to review, evaluate, and accommodate any abnormal or unusual circumstance related to the condition of the well or surrounding strata when such conditions are encountered.
- b. The operator shall intersect a well on a shift approved by the District Manager. The operator shall notify the District Manager and the miners' representative in sufficient time prior to intersecting a well in order to provide an opportunity to have representatives present.
- c. When using continuous mining methods, the operator shall install drivage sights at the last open crosscut near the place to be mined to ensure intersection of the well. The drivage sites shall not be more than 50 feet from the well. When using longwall-mining methods, distance markers shall be installed on 5-foot centers for a distance of 50 feet in advance of the well in the headgate entry and in the tailgate entry.
- d. The operator shall ensure that fire-fighting equipment including fire extinguishers, rock dust, and sufficient fire hose to reach the working face office of Oil and Gass area of the well intersection (when either the conventional or continuous mining method is used) is available and operable during all well intersections. The fire hose shall be located in the last open crosscut of the WV Department of entry or room. The operator shall maintain the water line to the belt Environmental Protection conveyor tailpiece along with a sufficient amount of fire hose to reach the farthest point of penetration on the section. When the longwall mining method is used, a hose to the longwall water supply is sufficient.

- e. The operator shall ensure that sufficient supplies of roof support and ventilation materials shall be available and located at the last open crosscut. In addition, emergency plugs and suitable sealing materials shall be available in the immediate area of the well intersection.
- f. On the shift prior to intersecting the well, the operator shall service all equipment and check it for permissibility. Water sprays, water pressures, and water flow rates used for dust and spark suppression shall be examined and any deficiencies corrected.
- g. The operator shall calibrate the methane monitor(s) on the longwall, continuous mining machine, or cutting machine and loading machine on the shift prior to intersecting the well.
- h. When mining is in progress, the operator shall perform tests for methane with a handheld methane detector at least every 10 minutes from the time that mining with the continuous mining machine or longwall face is within 30 feet of the well until the well is intersected. During the actual cutting process, no individual shall be allowed on the return side until the well intersection has been completed, and the area has been examined and declared safe. All workplace examinations on the return side of the shearer will be conducted while the shearer is idle. The operator's most current Approved Ventilation Plan will be followed at all times unless the District Manager deems a greater air velocity for the intersect is necessary.
- i. When using continuous or conventional mining methods, the working place shall be free from accumulations of coal dust and coal spillages, and rock dust shall be placed on the roof, rib, and floor to within 20 feet of the face when intersecting the well. On longwall sections, rock dusting shall be conducted and placed on the roof, rib, and floor up to both the headgate and tailgate gob.
- j. When the well is intersected, the operator shall de-energize all equipment, and thoroughly examine and determine the area to be safe before permitting mining to resume.
- k. After a well has been intersected and the working place determined to be safe, mining shall continue inby the well a sufficient distance to permit adequate ventilation around the area of the well.
- l. If the casing is cut or milled at the coal seam level, the use of torches should not be necessary. However, in rare instances, torches may be used for inadequately or inaccurately cut or milled casings. No open flame shall be permitted in the area until adequate ventilation has been

established around the well bore and methane levels of less than 1.0% are present in all areas that will be exposed to flames and sparks from the torch. The operator shall apply a thick layer of rock dust to the roof, face, floor, ribs and any exposed coal within 20 feet of the casing prior to the use of torches.

- m. Non-sparking (brass) tools will be available and will be used exclusively to expose and examine cased wells.
- n. No person shall be permitted in the area of the well intersection except those actually engaged in the operation, including company personnel, representatives of the miners, personnel from MSHA, and personnel from the appropriate State agency.
- o. The operator shall alert all personnel in the mine to the planned intersection of the well prior to their going underground if the planned intersection is to occur during their shift. This warning shall be repeated for all shifts until the well has been mined through.
- p. The well intersection shall be under the direct supervision of a certified individual. Instructions concerning the well intersection shall be issued only by the certified individual in charge.
- q. If the mine operator cannot find the well in the longwall panel or if a development section misses the anticipated intersection, the operator shall cease mining to examine for hazardous conditions at the projected location of the well, notify the District Manager, and take reasonable measures to locate the well, including visual observation/inspection or through survey data. Mining may resume if the well is located and no hazardous conditions exist. If the well cannot be located, the mine operator shall work with District Manager to resolve any issues before mining resumes.
- r. The provisions of this Order do not impair the authority of representatives RECEIVED of MSHA to interrupt or halt the well intersection, and to issue a withdrawal order, when they deem it necessary for the safety of the MAR 17 2021 miners. MSHA may order an interruption or cessation of the well intersection and/or a withdrawal of personnel by issuing either a verbal Protection or written order to that effect to a representative of the operator, which order shall include the basis for the order. Operations in the affected area of the mine may not resume until a representative of MSHA permits resumption. The mine operator and miners shall comply with verbal or

- written MSHA orders immediately. All verbal orders shall be committed to writing within a reasonable time as conditions permit.
- s. A copy of this Order shall be maintained at the mine and be available to the miners.
- t. If the well is not plugged to the total depth of all minable coal seams identified in the core hole logs, any coal seams beneath the lowest plug will remain subject to the barrier requirements of 30 C.F.R. § 75.1700, should those coal seams be developed in the future.
- u. All necessary safety precautions and safe practices according to Industry Standards, required by MSHA regulations and State regulatory agencies having jurisdiction over the plugging site will be followed to provide the upmost protection to the miners involved in the process.
- v. All miners involved in the plugging or re-plugging operations will be trained on the contents of this Petition prior to starting the process and a copy of this Petition will be posted at the well site until the plugging or replugging has been completed.
- w. Mechanical bridge plugs should incorporate the best available technologies that are either required or recognized by the State regulatory agency and/or oil and gas industry.
- x. Within 30 days after this Order becomes final, the operator shall submit proposed revisions for its approved 30 C.F.R. Part 48 training plan to the District Manager. These proposed revisions shall include initial and refresher training on compliance with the terms and conditions stated in the Order. The operator shall provide all miners involved in well intersection with training on the requirements of this Order prior to mining within 150 feet of the next well intended to be mined through.
- y. The responsible person required under 30 C.F.R. § 75.1501 Emergency Evacuations, is responsible for well intersection emergencies. The well intersection procedures should be reviewed by the responsible person prior to any planned intersection.
- z. Within 30 days after this Order becomes final, the operator shall submit proposed revisions for its approved mine emergency evacuation and firefighting program of instruction required under 30 C.F.R § 75.1502. The operator will revise the program of instruction to include the hazards and evacuation procedures to be used for well intersections. All

underground miners will be trained in this revised plan within 30 days of submittal.

SUBJECT TO THE ABOVE TERMS AND CONDITIONS, and under the authority delegated by the Secretary of Labor to the Administrator for Coal Mine Safety and Health, and under § 101(c) of the Federal Mine Safety and Health Act of 1977, 30 U.S.C. § 811(c), and 30 C.F.R. Part 44, a modification of the application of 30 C.F.R. § 75.1700 at The Harrison County Coal Company's Harrison County Mine is hereby **GRANTED**.

RECEIVED
Office of Oil and Gas

MAR 17 2021

WV Department of Environmental Protection

DISTRIBUTION

Winfield Wilson
Office of the Solicitor, U.S. Dept. of Labor
201 12th St S, Suite 401
Arlington, VA 22202

Christopher D. Pence Hardy Pence PLLC 500 Lee Street East, Suite 701 Charleston, WV 25301

Stephen Gigliotti
Coal Mine Safety & Health, Safety Division
Mine Safety and Health Administration, U.S. Dept. of Labor
201 12th St S, Suite 401
Arlington, VA 22202

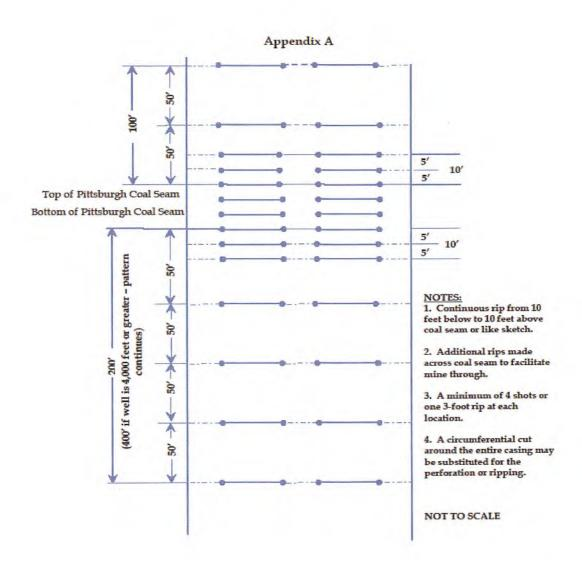
Sheila McConnell
Office of Standards Regulations and Variances
Mine Safety and Health Administration, U.S. Dept. of Labor
201 12th St S, Suite 401
Arlington, VA 22202

David Roddy Harrison County Coal Company 1 Bridge Street Monongah, WV 26554

Greg J. Norman, Director
West Virginia Office of Miners' Health Safety & Training
#7 Players Club Dr. Suite 2
Charleston WV 25311

Todd Toothman UMWA Representative, Harrison County Coal Mine 53 Casey Lane Metz, West Virginia 26585

David Hollis UMWA Representative, Harrison County Coal Mine P. O. Box 362 Pursglove, WV 26546




RECEIVED
Office of Oil and Gne

MAR 1 7 2021

WV Department of Environmental Protection

47-103-03390P

STATE OF WEST VIRGINIA DEPARTMENT OF MINES OIL AND GAS DIVISION



WELL RECORD

(844)

Oll or Gas Well_OIL Company South Penn Haturel Cas Company Left in Well Packers Addres Daion Trost Bldg. Parkersburg, W. Va. Parm B. W. Potorson Acres 4564 Location (waters) Kind of Packer. ElevIIII.44 Well No. 44 District Grant County Votant 486' (Pulled? The surface of tract is owned in fee bRobinson Imp. Co. 1468' (Pulled) Address The Plains, Va. Minute Rives are owned by Hampoop Corporation 105 Pkg. & Tr. Co. Address Wheeling W. Va. 1928 Depth set 300 Blos.
Drilling commerced July 9. 1897 Perf. top. Drilling completed Aug. 30, 1897 Date Shot See balow From - To -Liners Used. Perf. bottom. /10ths Water in..... Inch - -.... /10ths Merc. in..... - -...Cu, Ft. Rock PressureIba COAL WAS ENCOUNTERED AT 893 PEET 78 100 ..bbls., 1st 24 hrs. .INCHES Fresh water.... .DCRES. FEET. Salt waterincers Hard or Soft Formation. Color Top Bottom Pittsburgh Coal 893 899 Salt Sand 1810 1880 Pencil Cave **5770** 2115 Big Line 2115 2180 Big Injun 21.80 Ges 2190 011 2268 Total Depth 2278 SHOT RECORD: 10 Qt. 8 - 1900 Jund 14- 1901 22- 1905 7- 1911 Dec. NOT. Aug



Select County: (103) Wetzel Select datatypes: (Check All) Enter Permit #: 30426

Location Production ✓ Plugging ✓ Sample

Pay/Show/Water

Btm Hole Loc

Usaga Norma Control Information

WV Geological & Economic Survey:

Well: County = 103 Permit = 30426

Report Time: Tuesday, March 10, 2020 2:03:33 PM

Reset

Get Data

There is no Bottom Hole Location data for this well

Owner Information:

API		SUFFOX	STATUS	SURFACE_OWNER	WELL NU	CO_NUM	LEASE	LEASE NUM	MINERAL OWN	OPERATOR_AT_COMPLETION	PROP VD PROP TRGT FM	TEM EST PR
4710330426	6/30/1897	Original Loc	Completed	Robinson Improvement Co	_ 4	4 -	B W Peterson			South Penn Oil (S. Penn Nat. Gas)		
4710330426	6/8/1900	Worked Over	Completed	Robinson Improvement Co	4	4	B W Peterson			South Penn Oil (S. Penn Nat, Gas)		
4710330426	12/14/1901	Worked Over	Completed	Robinson Improvement Co	4	4	B W Peterson			South Penn Oil (S. Penn Nat, Ges)		i
4710330426				Robinson Improvement Co		4	W Peterson			South Penn Oil (S. Penn Nat. Gas)		
4710330426	8/7/1911	Worked Over	Completed	Robinson Improvement Co	4	4	B W Peterson			South Penn Oil (S. Penn Nat. Gas)		

Completion Information:

API		SPUD_DT			FIELD	DEEPEST_FM	DEEPEST_FMT	INITIAL_CLASS	FINAL CLASS	TYPE	RIG	CMP MTHD	TVD	TMD NEW_FTG H	OD G BEF	G AFT	O BEF	O AFT N	GL BEF	NGL AFT P BE	F TI BI	EF P /	₹FT
4710330426		7/9/1897	1111	Ground Level	Smithfield	Big Injun (undill)	Big Injun (undiff)	Development Well	unclassified	Oil w/ Gas Show	Cable Tool	Net/Open H	2278	2278	_ 0	- 0	100	- 0	_	_	0	0	0
4710330426			1111	Ground Level	Smithfield	Big Injun (undiff)	Big Injun (undiff)	unclassified		Oil w/ Gas Show			2278	0	0	0	0	٥			0	0	0
4710330426							Big Injun (undiff)			Oil w/ Gas Show			2278	0	0	0	0	0			0	0	0
4710330426			1111	Ground Level	Smithfield	Big Injun (undiff)	Big Injun (undiff)	unclassified	unclassified	Oil w/ Gas Show			2278	0	0	0	0	O O			Ò	0	0
4710330426	6/7/1911	44-	1111	Ground Level	Smithfield	Big Injun (undiff)	Big Injun (undiff)	unclassified	unclassified	Oil w/ Gas Show	Cable Tool	Shot	2278	0	0	0	0	ð-			0	0	0

Pay/Show/Water Information:

API	CMP_DT	ACTIVITY	PRODUCT	SECTION	DEPTH TOP	FM_TOP	DEPTH BOT	FM BOT	G BEF	G AFT	O BEF	O AFT	WATER	ONTY
4710330426	8/30/1897	Pay	Gas	Vertical	-	-		Big Injun (undiff)		Ġ.				,
4710330426	8/30/1897	Pay	Oil	Vertical				Big Inium (undiff)		ō				

There is no Production Gas data for this well

There is no Production Oil data for this well ** some operators may have reported NGL under Oil

There is no Production NGL data for this well ** some operators may have reported NGL under Oil

There is no Production Water data for this well

Stratigraphy Information:

AP1	SUFFIX	FM	FM QUALITY	DEPTH TOP	DEPTH QUALITY	THICKNESS	THICKNESS_QUALITY	ELEV	DATUM
4710330426	Original Loc	Pittsburgh coat	Well Record		Reasonable		Reasonable		Ground Level
4710330426	Original Loc	Sett Sends (undiff)	Well Record	1810	Ressonable		Reasonable		Ground Level
4710330426	Original Loc	Pencil Cave	Well Record		Reasonable		Reasonable		Ground Level
4710330426	Original Loc	Big Lime	Well Record		Reasonable		Reasonable		Ground Level
4710330436	Original Lon	Big Injun (undiff)	Well Record			93	L/GGSCA ISDAS		
41 10000420	CANGIARI LOC	DAY RIGHT (GROSE)	AAGII MGCOLO	2180	Reasonable			1111	Ground Level

There is no Wireline (E-Log) data for this well

Plugging Information:

API PLG_DT DEPTH_PBT 4710330426 12/22/1942 0

There is no Sample data for this well



- 1	ž	3	#L.5mi	Latitude	39. 3.	51		
				2.		<u>i</u>	,	
			·		WASE W	300		
		`	S. S		4	Societados de Correspondes de		
		EL	The state of the s		16. 176. 176.	3 8		
•		Tuci	A.K.	} 1	14% E 77	Apr C		
		E STA	J E	Ä	, *	9, 3	₹.	
				•	50			
	Co. Co.		X OD	16.5) Spen	•		
	**************************************	2. S.	940 e	12	hoy 24:3			
	, in the second		() ()	88	66			
	,		340 ë	*		¥		
		No. Service	2		> 2	S.		
					78% 2	Ž		
		\$		63,53				
pal: Allegany l Fair	Real Est.Co.		ي ميان	, F. E				
urface: Robins	on Improve	ment Co	7 2/2° V	1. N. 98	·	.•	िं	
urface: Robins	The Plain	25, Va.	A STATE	5E1132 14E1555		٠. •		
		9	S	ا ا ا	1.6	•	je Kj	
			Smith	S 2 (18)	Z in	:	, e	
		:		ne 3 / 27	Могуал Пъ			
				20-	3			
			.s.**	2.16	30		100 P	
lew Location			5 0 0 1043	5,55	\$\ ±.60	A OF	※	
Bardonment 🖁			28 1942 NA E	5 Map No	59			
empany <u>South F</u> odress <u>Parker</u>	enn Natural Shura W	Gas Co.	ST	ATE OF WES		T.		
B.W. Pet	erson		•	DEPARTMENT OF	DIVISION		Į į	
rsotAcres_			WEI	CHARLES L LOCAT		; A D		
Insation (Spirit Lave	o 1:11.44	10.	-11	E NO. WET		¬ Г		
	!	15	4		11 au 11-14au 6	200000		
instrurgie Liff	eron	530 V		a location of we			3	
centy <u>Netzel</u>	District_ <i></i>	rank/	Topograph itude and	ic Maps, scale longitude lines	1 to 62,500, being repres	lat-		
Lectrongle Liff! County Wefzel Trainwer Emmo Trainwer's Registration A No.	District <u>G/</u> DD /1aines	rank/	Topograph itude and by border	ic Maps, scale	1 to 62,500, being repres	let- ented		

WW-4A 1) Date: MARCH 13, 2020 Revised 6-07 2) Operator's Well Number 3) API Well No.: 47 -30426 STATE OF WEST VIRGINIA DEPARTMENT OF ENVIRONMENTAL PROTECTION, OFFICE OF OIL AND GAS NOTICE OF APPLICATION TO PLUG AND ABANDON A WELL 4) Surface Owner(s) to be served: 5) (a) Coal Operato West Virginia Land Resources Inc. (a) Name COASTAL FOREST RESOURCES COMPANY Name 1 Bridge Street Address P.O. BOX 709 Address St. Clairsville, OH 43950 **BUCKHANNON, WV 26201** (b) Name (b) Coal Ow Address Name Address (c) Name Name Address Address 6) Inspector **DEREK HAUGHT** (c) Coal Lessee with Declaration Address P.O. BOX 85 Name SMITHVILLE, WV 26178 Address (304) 206-7613 Telephone TO THE PERSONS NAMED ABOVE: You should have received this Form and the following documents: The application to Plug and Abandon a Well on Form WW-4B, which sets out the parties involved in the work and describes the well its and the plugging work order; and The plat (surveyor's map) showing the well location on Form WW-6. The reason you received these documents is that you have rights regarding the application which are summarized in the instructions on the reverses side. However, you are not required to take any action at all. Take notice that under Chapter 22-6 of the West Virginia Code, the undersigned well operator proposes to file or has filed this Notice and Application and accompanying documents for a permit to plug and abandon a well with the Chief of the Office of Oil and Gas, West Virginia Department of Environmental Protection, with respect to the well at the location described on the attached Application and depicted on the attached Form WW-6. Copies of this Notice, the Application, and the plat have been mailed by registered or certified mail or delivered by hand to the person(s) named above (or by publication in certain circumstances) on or before the day of mailing or delivery to the Chief. West Virginia Land Resources Inc. Well Operato: OFFICIAL SEAL STATE OF WEST VIRGINIA By: DAVID RODDY Its: PROJECT ENGINEER NOTARY PUBLIC RICHARD WALTON Address 1 BRIDGE STREET MONONGAH, WV 26554 820 PROSPECT AVE FAIRMONT, WV 26564 COMM. EXP. JUNE 20, 2022 Telephone (304) 534-4748 sworn before me this My Commission Expires

Oil and Gas Privacy Notice

The Office of Oil and Gas processes your personal information, such as name, address and phone number, as a part of our regulatory duties. Your personal information may be disclosed to other State agencies or third parties in the normal course of business or as needed to comply with statutory or regulatory requirements, including Freedom of Information Act requests. Our office will appropriately secure your personal information. If you have any questions about our use of your personal information, please contact DEP's Chief Privacy Officer at depprivacyoffier wv.gov.

_	omestic Mail Only		al www.tooc.com?
Cert	or delivery informatio a Fee a Services & Fees (check both see Return Receipt (purchopy). Certified Mail Restricted Deliver.	C [A L	Postmark
Post	Adult Signature Required Adult Signature Restricted DelN tage	\$	NO HYDRO
Sen Stre	(Dasta)	Forest Res	

WW-9 (5/16)

API Number 47 -	103	-	30426
Operator's Well No.			

STATE OF WEST VIRGINIA DEPARTMENT OF ENVIRONMENTAL PROTECTION OFFICE OF OIL AND GAS OSAL & RECLAMATION PLAN

Operator Nam West Virginia Land Resources Inc. OP Code 10950
Watershed (HUC 10) PRICE RUN OF SOUTH FORK FISHING CREEK Quadrangle BIG RUN W.VA
Do you anticipate using more than 5,000 bbls of water to complete the proposed well work? Yes No
Will a pit be used? Yes No V
If so, please describe anticipated pit waste:
Will a synthetic liner be used in the pit? Yes No If so, what ml.?
Proposed Disposal Method For Treated Pit Wastes:
Land Application (if selected provide a completed form WW-9-GPP) DWH 2/18/21
Underground Injection (UIC Permit Number) Reuse (at API Number)
Off Site Disposal (Supply form WW-9 for disposal location)
Other (Explain Tanks, see attached letter
Will closed loop systembe used? If so, describe: Yes. Gel circulated from tank thru well bore and returned to tank
Drilling medium anticipated for this well (vertical and horizontal)? Air, freshwater, oil based, etc. Gel or Cement
-If oil based, what type? Synthetic, petroleum, etc.
Additives to be used in drilling medium? Bentonite, Bicarbonate of Soda
Drill cuttings disposal method? Leave in pit, landfill, removed offsite, etc. Shaker cutting buried on site.
-If left in pit and plan to solidify what medium will be used? (cement, lime, sawdust) N/A
-Landfill or offsite name/permit number? N/A
Permittee shall provide written notice to the Office of Oil and Gas of any load of drill cuttings or associated waste rejected at any West Virginia solid waste facility. The notice shall be provided within 24 hours of rejection and the permittee shall also disclose where it was properly disposed.
I certify that I understand and agree to the terms and conditions of the GENERAL WATER POLLUTION PERMIT issued on April 1, 2016, by the Office of Oil and Gas of the West Virginia Department of Environmental Protection. I understand that the provisions of the permit are enforceable by law. Violations of any term or condition of the general permit and/or other applicable law or regulation can lead to enforcement action. I certify under penalty of law that I have personally examined and am familiar with the information submitted on this application form and all attachments thereto and that, based on my inquiry of those individuals immediately responsible for o btaining the information, I believe that the information is true, accurate, and complete. I am aware that there are significant penalties for submitting false information, including the possibility of fine or imprisonment. Company Official Signature
Company Official (Typed Name) David Roddy
Company Official Title Project Engineer
Company Critical Trials
Subscribed and swom before me this 26 m day of January Notate P Notate P
FAIRMONT, WY 28-564 MY COMM, EXP JUNE 20 2022

Consolidation Coal Company Northern West Virginia Operations 1 Bridge Street Monongah, WV 26554

phone: 304-534-4748 304-534-4739

fax:

e-mail: ronnieharsh@consolenergy.com

www.coalsource.com

*Name: RONNIE HARSH *title: Project Engineer

April. 7, 2014

Department of Environmental Protection Office of Oil and Gas 601 57th Street, SE Charleston, WV 25304-2345 Phone: (304) 926-0499 Fax: (304) 926-0452

To Whom It May Concern:

As per the Department of Environmental Protection, Office of Oil and Gas request, Consolidation Coal Company, Northern West Virginia Operations, submits the following procedures utilizing pit waste.

Upon submitting a well work application (without general permit for Oil and Gas Pit Waste Discharge Application), Consolidation Coal Company, Northern West Virginia Operations, will construct no pits, but instead will use mud tanks to contain all drilling muds.

Once the well is completed, that material (minus the cave material) will be trucked to the next well to be plugged or to DEP impoundment facilities number U-78-83, U-104-83, or U-1011-93.

Sincerely,

Ronnie Harsh Project Engineer

Romin Nand

				Operator's V	
roposed Revegetati	on Treatment:	Acres Disturbed	1	Preveg etation p	он
Lime 3		Tons/acre or to com	ect to pH 6.0		
Fertilizer ty	pe <u>10-20-20</u>	or equivalent			
Fertilizer at	mount_500		lbs/acre		
Mulch_2			Tons/acre		
			Seed Mixtu	res	
	Tempora	ary		Perm	anent
Seed Type		lbs/acre		Seed Type	lbs/acre
See Attachn	nent	A	S	ee Attachment	
Attach: Maps(s) of road, locatorovided). If water fi L, W), and area in a	rom the pit wil scres, of the las	ll be land applied, p	rovide water vol	nless engineered plans incluume, include dimensions (L	ading this info have been
Attach: Maps(s) of road, location or road, location or road, location of the fill of the f	ation, pit and promether the pit will ocres, of the law of involved 7.	Il be land applied, p nd application area. 5' topographic shee	rovide water vol	nless engineered plans inclume, include dimensions (L	uding this info have been , W, D) of the pit, and di
Attach: Maps(s) of road, local provided). If water file, W), and area in a Photocopied section Plan Approved by:	ation, pit and prom the pit will acres, of the lar of involved 7.	Il be land applied, p nd application area. 5' topographic shee	rovide water vol	nless engineered plans inclume, include dimensions (L	uding this info have been, W, D) of the pit, and di
Attach: Maps(s) of road, local provided). If water fi L, W), and area in a Photocopied section Plan Approved by:	ation, pit and prom the pit will acres, of the lar of involved 7.	Il be land applied, p nd application area. 5' topographic shee	rovide water vol	nless engineered plans inclume, include dimensions (L	uding this info have been, W, D) of the pit, and di
Attach: Maps(s) of road, local provided). If water fi L, W), and area in a Photocopied section Plan Approved by:	ation, pit and prom the pit will acres, of the lar of involved 7.	Il be land applied, p nd application area. 5' topographic shee	rovide water vol	nless engineered plans inclume, include dimensions (L	uding this info have been, W, D) of the pit, and di
Attach: Maps(s) of road, local provided). If water file, W), and area in a Photocopied section Plan Approved by:	ation, pit and prom the pit will acres, of the lar of involved 7.	Il be land applied, p nd application area. 5' topographic shee	rovide water vol	nless engineered plans inclume, include dimensions (L	uding this info have been, W, D) of the pit, and di
Attach: Maps(s) of road, local provided). If water fi L, W), and area in a Photocopied section Plan Approved by:	ation, pit and prom the pit will acres, of the lar of involved 7.	Il be land applied, p nd application area. 5' topographic shee	rovide water vol	nless engineered plans inclume, include dimensions (L	uding this info have been, W, D) of the pit, and di
Attach: Maps(s) of road, local provided). If water fi L, W), and area in a Photocopied section Plan Approved by:	ation, pit and prom the pit will acres, of the lar of involved 7.	Il be land applied, p nd application area. 5' topographic shee	rovide water vol	nless engineered plans inclume, include dimensions (L	uding this info have been, W, D) of the pit, and di
Attach: Maps(s) of road, local provided). If water fi L, W), and area in a Photocopied section Plan Approved by:	ation, pit and prom the pit will acres, of the lar of involved 7.	Il be land applied, p nd application area. 5' topographic shee	rovide water vol	nless engineered plans inclume, include dimensions (L	uding this info have been, W, D) of the pit, and di
Attach: Maps(s) of road, local provided). If water file, W), and area in a Photocopied section Plan Approved by:	ation, pit and prom the pit will acres, of the lar of involved 7.	Il be land applied, p nd application area. 5' topographic shee	rovide water vol	nless engineered plans inclume, include dimensions (L	uding this info have been, W, D) of the pit, and di
Attach: Maps(s) of road, locorovided). If water file, W), and area in a Photocopied section Plan Approved by: Comments:	ation, pit and prom the pit will acres, of the lar of involved 7.	ll be land applied, p nd application area. 5' topographic shee M. Haught	rovide water vol	nless engineered plans inchume, include dimensions (L	uding this info have been, W, D) of the pit, and di

ALIDILI SELID . 1864 E MRIN HUY 68 HOUSE .2 . MOREHERD KY 48351 . RMS . 4923



NOTICE TO CONSUMERS

"Notice: Arbitration/constitution/invaliation required by several states. Under the seed laws of several states, inhibition, mediation, or condition is respired as a prorequibite to maintaining a legal action broad upon the failure of seed, to which this notice is statched, to produce as represented. The consume that lies a complaint pavorn for AR, FL, IM, MS, BC, TX, WA, algued only CA, ID, NO, BCD) along with the required ting the federal applicable with the Commission with rectangled and the produce and Applications, Seed Commission PR, or Chief Applications, Geed Commission in PR, or Chief Applications of the crops, plants, or trees by the designated approx and the seedsman from whom the seed was purchased. A copy of the complaint shall be sent to the selfer by carefuled or registered mail or ne otherwise provided by state status."

NOTICE TO MAYER WE WARRANT
THAT SEEDS WE SELL WILL CONFORM
TO THE LASEL DESCRIPTION RECURRED
UNDER STATE AND REDERAL LAWS,
WITHIN RECOGNIZED TO ERANGES. WE
MAYE NO WARRANTIES, EXPRESSED
OF IMPUED, OF MERCHANTABULTY,
FITNESS FOR PURPOSE, OR OTHERWISE,
WHICH WOULD EXTEND BEYOND SUCH
DESCRIPTIONS, AND IN ANY EVENT CUR
LIABILITY FOR BREACH OF ANY WARRANTY
OR CONFRACT WITHING SPECT TO SUCH
SEED IS LIMITED TO THE PURCHASE
PHICE OF SUCI ISFEDS.

MIXTURE-CORSTAL SEED LOT NO: 7M1880 CROP: .58 INER	2015 NET UT 50 T: 1.56 LEED SEED	.26		7711646		
KIND ANNIAL RYEGRASS ORCHARDBARSS CORTING MATERIAL FERENIAL RYEGRASS CONTING MATERIAL TIMOTHY BIRDSFOOT TREFOIL CORTING MATERIAL LADING CLOVER CONTING MATERIAL CONTING MATERIAL CONTING MATERIAL CONTING MATERIAL	VARIETY NOTOMAC LINN NOT STATED CLIMAX NOT STATED SEMINOLE		85 85 85 85 8 8 8 8 8 8 8 8 8 8 8 8 8 8	PURE 58 599 599 599 599 599 599 599 599 599	HFIRD 899 899 899 899 899 899 899 899 899 89	DORM 12/166666666666666666666666666666666666

Memo Treatments

MOXIOUS HEEDS PER LB

RECEIVED
Office of Oil and Gas

MAR 17 2021

WV Department of Environmental Protection WW-9- GPP Rev. 5/16

N/A

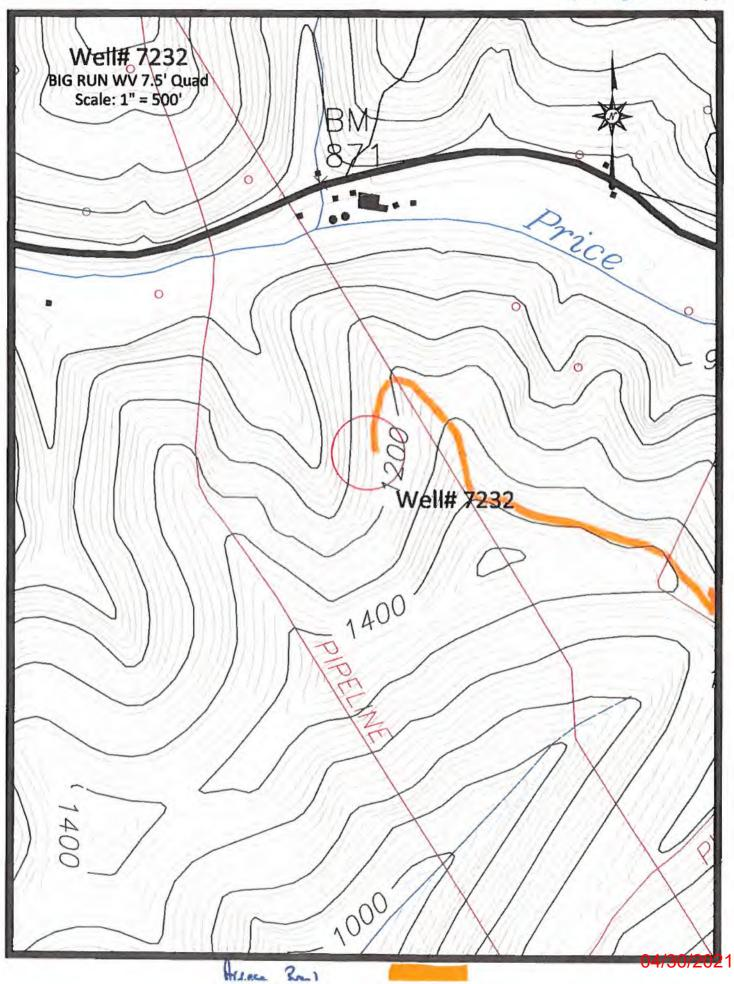
	Page	1	of Z
API Number 47 -	103		30426
Operator's Well No	0.		

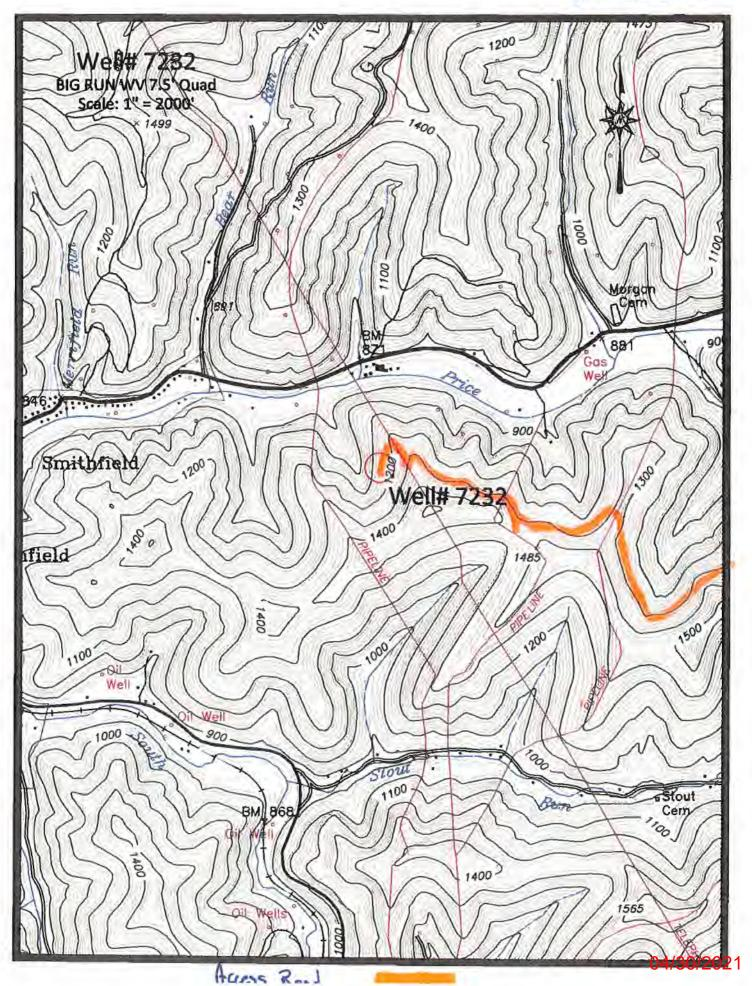
STATE OF WEST VIRGINIA DEPARTMENT OF ENVIRONMENTAL PROTECTION OFFICE OF OIL AND GAS GROUNDWATER PROTECTION PLAN

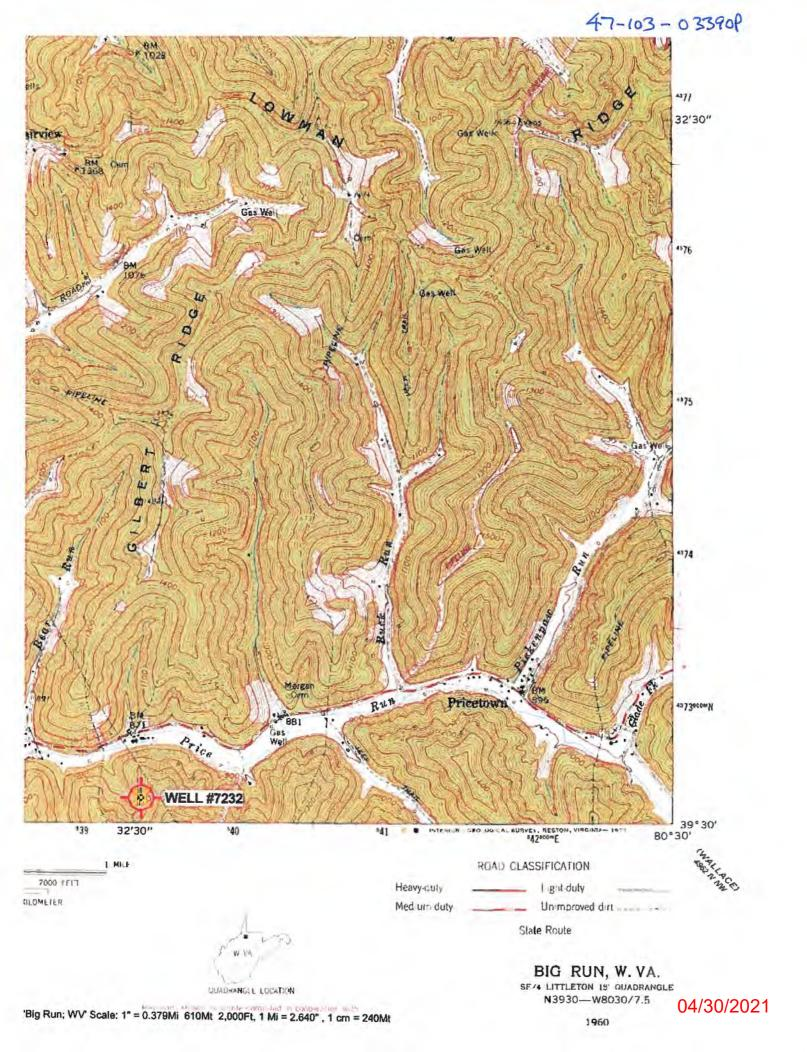
v a	tershed (HUC 10): PRICE RUN OF SOUTH FORK FISHING CREEK	Quad: BIG RUN W.VA		
arr	n Name:			
	List the procedures used for the treatment and discharge of fluids. Include a list of all operations that could contaminate the groundwater.			
	Describe procedures and equipment used to protect groundwater quality	from the list of potential contaminant sources above		
	List the closest water body, distance to closest water body, and dista discharge area.	nce from closest Well Head Protection Area to th		

5. Discuss any existing groundwater quality data for your facility or an adjacent property.

/W-9- GPP ev. 5/16	N/A	API Number 47 - 103 - 30426 Operator's Well No.
Provide a statement that no	o waste material will be used for deicing	g or fill material on the property.
Describe the groundwater provide direction on how to	protection instruction and training to o prevent groundwater contamination.	be provided to the employees. Job procedures shall
Provide provisions and fre	quency for inspections of all GPP eleme	ents and equipment.







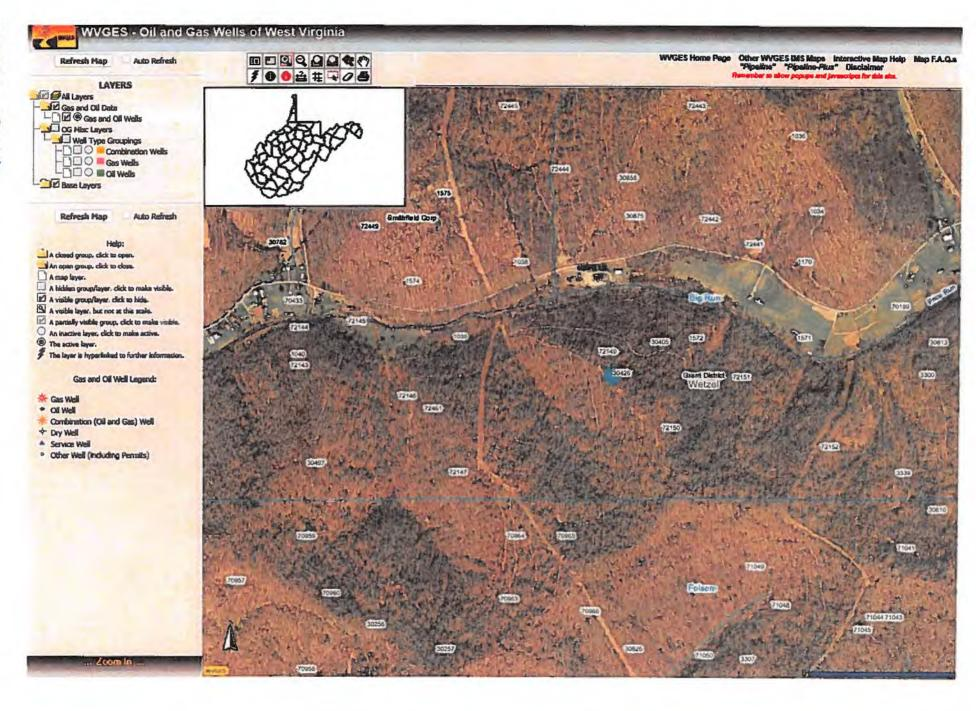
WW-7 8-30-06



West Virginia Department of Environmental Protection Office of Oil and Gas

WELL LOCATION FORM: GPS

API:		3-30426	WELL NO.:_	7232
FARM NA	AME: B. V	V. PETERSO	ON	- Andrews
RESPONS	SIBLE PARTY	NAME: West Virg	ginia Land Resources I	nc.
COUNTY	:_WETZ	EL	DISTRICT: G	
OUADRA	NGLE: BIC	G RUN W.V.	Д	
			EST RESOURC	ES COMPANY
ROYALT	Y OWNER: _			
UTM GPS	NORTHING:	4,372,538	m	(1131/)
UTM GPS	EASTING:_	539,480 m	M GPS ELEVAT	110N: 345 m
the followi 1. 2. 3.	ng requirements Datum: NAD 1 height above m Accuracy to Da Data Collection	s: 983, Zone: 17 North ean sea level (MSL) tum 3.05 meters Method:		
Survey	grade OFS	: Post Processed D		
Mannir	a Grada GDC	Real-Time Differ X : Post Processed	ential X	
Mappii	ig Grade GF5	Real-Time Di		
	T -44		-	Alexander of the second
belief and	signed, hereby o	certify this data is co cormation required b	y map showing the w rrect to the best of my y law and the regulati	knowledge and
5	3/2	Profes	sional Surveyor	MARCH 13, 2020
Signature	1		Title	Date



Roddy, David

From: Haught, Derek M < Derek.M.Haught@wv.gov>

Sent: Thursday, February 18, 2021 3:43 PM **To:** Roddy, David; McLaughlin, Jeffrey W

Cc: Stansberry, Wade A

Subject: RE: [External] Consolidation Coal Company - WV Land Resources -HARCCR - Robinson

Run- Company well number 7232 well plugging permit application - abandoned well

Attachments: 7232 Signed.pdf

CAUTION: This email originated from outside of ACNR, Inc. Do not click links or open attachments unless you recognize the sender and know the content is safe.

Here you go.

From: Roddy, David < DavidRoddy@acnrinc.com> Sent: Thursday, February 18, 2021 9:52 AM

To: Haught, Derek M < Derek.M. Haught@wv.gov>; McLaughlin, Jeffrey W < Jeffrey.W. McLaughlin@wv.gov>

Cc: Stansberry, Wade A < Wade. A. Stansberry@wv.gov>

Subject: [External] Consolidation Coal Company - WV Land Resources -HARCCR - Robinson Run- Company well number

7232 well plugging permit application - abandoned well

CAUTION: External email. Do not click links or open attachments unless you verify sender.

Please review and approve the attached well plugging permit application for abandoned well 7232. If approved, please forward your approval to Jeffrey.W.McLaughlin@wv.gov and copy your approval to me.

A hardcopy has been mailed to Jeff McLaughlin's address.

Contact me with any questions or if you need anything additional. All well records found in DEP's AppXtender have been included.

Thanks,

David Roddy
Project Engineer
ACNR Inc. – Coal Services Group
C: 304-410-8403
O:304-534-4748



RECEIVED
Office of Oil and Gau

MAR I 7 2021

WV Department or Environmental Protection