


## Michael Kuhn 16H Michael Kuhn **EQT Production Company**

		No.				
Tract I.D.	Tax Map No.	Parcel No.	County	District	Surface Tract Owner	Acres
1	20	32	Wetzel	Center	Rachel Elizabeth Wyatt & Sheldon R. Norris	36.40
2	13	8	Wetzel	Church	William B. Francik Jr	48.44
3	17	1	Weizel	Church	Buck Buster Hunt Club of WV Inc.	100.00
4	4	12	Wetzel	Grant	Robert L. McCann Jr. & Andrew S. McCann	190.78
5	5	1	Wetzel	Grant	Raccoon Run Properties LLC	370.01
6	10	21	Wetzel	Grant	Richard L. Ebright	139.18
7	10	21	Wetzei	Grant	John Gump Jr. & Mary Jo. Gump	25.00
8	13	7	Weizel	Church	Daniel T & Kristie D. Park	38,00
0	13	5	Wetzei	Church	Daniel T & Kristie D. Park	48.70
10	14	18.2	Weizel	Church	Edward N. & Jane A. Brown	59.83
11	20	35	Watzel	Center	Rachel Elizabeth Wyatt & Shaldon R. Norris	54.00
-12	20	31	Wetzel	Center	Rachel Elizabeth Wyatt & Sheldon R. Norris	40.00
13	20	27	Wetzei	Center	Robert E. & Linda E. Rix	48.75
14	20	18	Wetzel	Center	Robert E. & Linda E. Rix	80.10
15	20	36	Wetzel	Center	Rachel Elizabeth Wyatt & Sheldon R. Nortis	45.00
16	20	5	Wetzel	Center	Robert F. & Linda Rix	107.00
17	13	- 8	Wetzel	Church	William B. & Parcela S. Franck	26.50
18	1.3	9	Weizel	Church	William B. Francik Jr.	28.00
10	14	30.2	Weizel	Church	Séas W. Stoneking, et al.	25.00
20	13	10	Wetzel	Church	Buck Buster Hunt Club of WV Inc	27.50
21	18	1	Wetzel	Church	Andrew Pintus	31.80
22	18	2	Weizel	Church	David Brickenstein, et al.	98.50
23	14	31	Wetzel	Church	David M. Teegarden	40.00
24	9	12	Watzel	Grant	Burt Berr	80.26
25	9	84	Wetzel	Grant	Calvin N. Barr. stal.	32 92
26	18	10	Wetzei	Church	Steven W. & Carolyn L. Blair	19.00
27	18	11	Welzei	Church	Thomes E. Kahl	29.00
28	18	17	Wetzel	Church	Cecil Summers	57.30
29	10	4	Watzel	Grant	Gary R. Taylor	85.06
30	10	9	Watzel	Grant	Gregory A. Burdine	22.50
31	10	11	Wetzel	Grant	Earney J. Stoneking	3.52
32	10	2.2	Wetzel	Grant	Earney J. & Romona L. Stoneking	0.00
33	10	2	Wetnet	Grant	Joseph W Judge	12.78
34	10	31.1	Wetzel	Grant	Norman & Stacy Adams	0.92
35	10	10	Wetzel	Grant	Leroy & Hazel Kirkpatrick	1.07
36	10	31	Wetzel	Grant	John Gump Jr. & Mary Jo. Gump	10.33
37	10	20	Wetzel	Grant	Billy J. & Frances J. Higgins Irrevocable Trust	21.08
38	18	19	Wetzel	Church	Harold Richmond	45,12
39	10	5	Wetzei	Grant	Ervin Paul Park	99.94
40	10	12	Wetzel	Grant	Gary R. Taylor	6 25
41	10	25	Weizel	Grant	Gary R. Taylor	20.00
47	10	26	Wetzel	Grant	Susan Harper, et al.	13.00
43	10	35	Wetzei	Grant	EQT Gathering, U.C.	24.00
44	10	23	Wetzel	Grant	James L. Greathouse	97.70
45	10	32	Wetzel	Grant	Richard E. & Jay A. Girffith	60.00
46	13	10.1	Watzel	Church	William B. & Pamela S. Franck	1.14
47	14	32	Wetzei	Church	Daniel T & Kristie D. Park	30.00
48	14	32.1	Wetzsi	Church	Unknown	1.00
49	- 10	40	Wetzel	Grant	Ronald Gump	94.50
50	10	33	Wetzel	Grant	Brady Grefe	5.50
5.1	10	33.1	Weizel	Grant	Bobby L. Gump, et al.	1.62
52	10	33.2	Weizel	Grant	Michael Six	0.44
53	14	33	Weizel	Church	Maureen Cable	18.00
54	18	3	Wetzel	Church	William A. & Cathy A. Patterson	53.10
55	10	41	Wetzei	Grant	Joshua R. Gump	18.53
55	10	45.1	Wetzel	Grant	Bruce W. & Crystal F. Bradley	10,00
57	10	45	Wetzei	Grant	Roger L. & Kathy S. Edgell	10.30
58	10	44	Wetzel	Grant	Ronald K. & Deloris P. Gump	4.10
50	15	2	Wetzei	Grant	Coastal Forest Resources Company	81.00
50	15	0	Wetzel	Grant	Coastal Forest Resources Company	49.00
61	15	7	Wetzei	Grant	Timothy E. Titus	115.00
62	15	1	Wetzel	Grant	Timothy E. Titus	43.20
63	10	3	Wetzel	Grant	William & Elsa Stoneking	17.30
64	10	24	Weizel	Grant	Joseph W. Judge	031
85	10	23	Watzel	Grant	Earney Jay & Romona Lou Stoneking	0.20

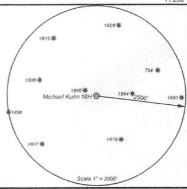


As Drilled Well Information:

Michael Kuhn 16H coordinates are
NAD 27 N: 407,815,08 E: 1,709,551,56
NAD 83 UTM N: 4,385,154,36 E: 540,273,57
Michael Kuhn 16H Kick Out Point coordinates are
NAD 27 N: 407,816,52 E: 1,709,551,07
NAD 83 UTM N: 4,385,154,82 E: 540,273,51
Michael Kuhn 16H Lading Point coordinates are
NAD 27 N: 409,528,61 E: 1,713,124,38
NAD 83 UTM N: 4,385,694,61 E: 541,353,49
Michael Kuhn 16H Boltom Hole coordinates are
NAD 27 N: 307,934,79 E: 1,720,83,877
NAD 83 UTM N: 4,381,926,44 E: 543,705,65
West Virginia Coordinate system of 1927 (North Zone)
based upon Differential GPS Measurements
Plat orientation, corner and well ties are based upon
the grid north meridian.
Well location references are based upon the grid north
meridian.




Lease No.	Owner	Acres
300641	Beulah Deloris Ballard	47
870238	Miriam K. Knowles, a/k/a Miriam M. Knowles and Philip G. Knowles, et al.	26.5
870054	George D. Park, et al.	125
870110	George D. Park, et al.	36.25
870109	Buckbusters Hunting Club of WVA, LLC	127.5
870100	Gail Bickett, et al.	31.8
870099	AMP IV, LP, et al.	98.50
870495	Shiben Estates, Inc.	129
1044950	Patrick Harold Hasenbuhler, et al.	139.18
1018970	Three Rivers Royalty, LLC, et al.	75
300715	Patrick Harold Hasenbuhler, et al.	100.00
870089	Ervin Park, et al.	97.7
870124	Ronald Keith Gump, II and Deloris Paula Gump, et al.	94.5
1047409	Lloyd Joe Prine	11.256





I, the undersigned, hereby certify that this plat is correct to the best of my knowledge and belief and shows all the information required by law and the regulations issued and prescribed by the Department of Environmental Protection.

P.S. 2092



FILE NO: 49-20	482年
DRAWING NO: Michael Kuhn 16H SCALE: 1" = 2000'	STATE OF WEST VIRGINIA
MINIMUM DEGREE OF ACCURACY: 1:2500	DEPARTMENT OF ENVIRONMENTAL PROTECTION OIL AND GAS DIVISION
PROVEN SOURCE OF ELEVATION	OIL AND CAO DIVISION

-	DATE:	Apri	11		20	22	_		
-			S WELL NO	_		Kuhn 1	61		
	API WELL NO								
-	47		103		0	3417			
-	STATE		COUNTY		PE	RMIT	_		

PROVEN SOURCE OF E		And the state of t		47 STA		- 03417 PERMIT	
	. ⊠ GAS □ LIQUI GAS) PRODUCTION : □ TION: 1509' W		WASTE DISPOSAL  EP X SHALLOV  Knob Fork of  Jinia Fork Fishing Creek	٧	E: Big Run		
DISTRICT: Cente	r		COUNTY: Wetz	el			
SURFACE OWNER:	Rachel Elizabeth Wyatt & Sh	eldon R. Norris			ACREAGE:	36.40	
ROYALTY OWNER:	Michael G. Kuhn		LEASE NO: 8	70238	ACREAGE:	202	
PERFORATE NE	E ☑ DRILL ☐ CONVERT EW FORMATION ☐ OTH DON ☐ CLEAN OUT AND	HER PHYSICAL CHAN	NGE IN WELL (SPI	ECIFY)			
	2071 [2022] 111 (2017) 111						
WELL OPERATOR:	EQT Production Company	DESIG	NATED AGENT: Jo	Joseph C. Mallow			
ADDRESS:	400 Woodcliff Drive	ADDR	ESS:11	115 Professional Place PO Box 280			
	Canonsburg, PA 15317		Bi	Bridgeport, WV 26330			

RECEIVED Office of Öil and Gas

JUL 3 1 2023

WV Department of Environmental Protection

<del>12/0</del>1/2023