

west virginia department of environmental protection

Office of Oil and Gas 601 57th Street, S.E. Charleston, WV 25304 (304) 926-0450 fax: (304) 926-0452

Harold D. Ward, Cabinet Secretary www.dep.wv.gov

Monday, October 25, 2021 WELL WORK PLUGGING PERMIT Vertical Plugging

WEST VIRGINIA LAND RESOURCES, INC. 46226 NATIONAL ROAD WEST ST. CLAIRSVILLE, OH 43950

Re: Permit approval for WEST VIRGINIA LAND RESOURCES/ WELL 8195 47-103-03464-00-00

This well work permit is evidence of permission granted to perform the specified well work at the location described on the attached pages and located on the attached plat, subject to the provisions of Chapter 22 of the West Virginia Code of 1931, as amended, and all rules and regulations promulgated thereunder, and to any additional specific conditions and provisions outlined in the pages attached hereto. Notification shall be given by the operator to the Oil and Gas Inspector at least 24 hours prior to the construction of roads, locations, and/or pits for any permitted work. In addition, the well operator shall notify the same inspector 24 hours before any actual well work is commenced and prior to running and cementing casing. Spills or emergency discharges must be promptly reported by the operator to 1-800-642-3074 and to the Oil and Gas Inspector.

Upon completion of the plugging well work, the above named operator will reclaim the site according to the provisions of WV Code 22-6-30. Please be advised that form WR-38, Affidavit of Plugging and Filling Well, is to be submitted to this office within 90 days of completion of permitted well work, as should form WR-34 Discharge Monitoring Report within 30 days of discharge of pits, if applicable. Failure to abide by all statutory and regulatory provisions governing all duties and operations hereunder may result in suspension or revocation of this permit and. in addition, may result in civil and/or criminal penalties being imposed upon the operators.

Per 35 CSR 4-5.2.g this permit will expire in two (2) years from the issue date unless permitted well work is commenced. If there are any questions, please feel free to contact me at (304) 926-0450.

Operator's Well Number: WEST VIRGINIA LAND RESO

Farm Name: WILLIAM LEMLEY

U.S. WELL NUMBER: 47-103-03464-00-00

Vertical Plugging

Date Issued: 10/25/2021



PERMIT CONDITIONS

West Virginia Code § 22-6-11 allows the Office of Oil and Gas to place specific conditions upon this permit. Permit conditions have the same effect as law. Failure to adhere to the specified permit conditions may result in enforcement action.

CONDITIONS

- 1. All pits must be lined with a minimum of 20 mil thickness synthetic liner.
- 2. In the event of an accident or explosion causing loss of life or serious personal injury in or about the well or while working on the well, the well operator or its contractor shall give notice, stating the particulars of the accident or explosion, to the oil and gas inspector and the Chief within twenty-four (24) hours.
- 3. Well work activities shall not constitute a hazard to the safety of persons.

WW-4B Rev. 2/01

1) Date	AUGU5	ST 24	,	20	21
2) Opera	tor's				
Well	No.	8	195		
B) API W	ell No.	47-	103	-	73498

STATE OF WEST VIRGINIA DEPARTMENT OF ENVIRONMENTAL PROTECTION OFFICE OF OIL AND GAS

	OFFICE OF	
	APPLICATION FOR A PERM	MIT TO PLUG AND ABANDON
4)	Well Type: Oil _X / Gas/ Liquid	d injection/ Waste disposal/
	(If "Gas, Production or Und	derground storage) Deep/ Shallow
5)	Location: Elevation 1466.85'	Watershed WEST VIRGINIA FORK OF FISH CREEK
	District CHURCH	County WETZEL Quadrangle HUNDRED W.VA,PA
	Well Operator WEST VIRGINIA LAND RESOURCES INC.	DAVID BODDY
6)	Address 1 BRIDGE STREET	7) Designated Agent DAVID RODDY Address 1 BRIDGE STREET
	MONONGAH, WV 26554	MONONGAH, WV 26554
		WONGNEY, WV 20004
8)	Oil and Gas Inspector to be notified	9)Plugging Contractor
	Name BRYAN HARRIS	Name
	Address P.O. BOX 157	Address
	VOLGA, WV 26238	
	SEE EXHIBIT NO 1 MSHA 101 C EYEMPTION	

EXHIBIT NO.1

From the experience and technology developed since 1970 in plugging oil and gas wells for mining through, Consolidation Coal's Northern West Virginia Operations will utilize the following method to plug all future wells.

SOLID PLUG METHOD

- (a) If active well: clean out to total depth and plug back according to state regulations to a minimum of 200 feet below lowest minable coal seam.
- (b) If abandoned well: clean out to first plug 200 feet below lowest minable coal seam.
- (c) Circulate through tubing or drill steel an expanding Class A cement plug from a minimum of 200 feet below minable coal seam to a point 100 feet above minable coal.

Circulate through tubing or drill steel an expanding Class A cement plug from 100 feet above coal seam to surface.

A monument will be installed with API No. and stating "solid plug".

In the matter of:

The Marion County Coal Company MSHA LOIC

Marion County Mine

I.D. No. 46-01433

Petition for modification

Docket No. M-2016-017-C

DECISION AND ORDER

EXEMPTION

On May 31, 2016, a petition was filed seeking a modification of the application of 30 C.F.R. § 75.1700 to The Marion County Coal Company's Marion County Mine located in Marion County, West Virginia. The Petitioner filed the petition to permit an alternative method of compliance with the standard with respect to vertical to horizontal oil and gas wells into the underground coal seams. The petitioner request to amend their current Proposed Decision Order (PDO) grant by MSHA on June 4, 1991, under Docket M-1990-156-C formerly known as Consolidation Coal Company, Loveridge No. 22 Mine to the alternate method stipulated in the April 29, 2013 PDO granted to ACI Tygart Valley, Leer Mine.

The Petitioner alleges that the proposed alternative method will at all times guarantee no less than the same measure of protection afforded miners under 30 C.F.R. § 75.1700 as that provided by the standard, which states:

§ 75.1700 Oil and gas wells.

Each operator of a coal mine shall take reasonable measures to locate oil and gas wells penetrating coalbeds or any underground area of a coal mine. When located, such operator shall establish and maintain barriers around such oil and gas wells in accordance with State laws and regulations, except that such barriers shall not be less than 300 feet in diameter, unless the Secretary or his authorized representative permits a lesser barrier consistent with the applicable State laws and regulations where such lesser barrier will be adequate to protect against hazards from such wells to the miners in such mine, or unless the Secretary or his authorized representative requires a greater barrier where the depth of the mine, other geologic conditions, or other factors warrant such a greater barrier.

The Petition addresses items for which District Manager approval is required, procedures for cleaning out and preparing oil and gas wells prior to plugging or replugging, procedures for plugging or re-plugging oil or gas wells to the surface, procedures for plugging or re-plugging oil or gas wells for use as degasification boreholes, alternative procedures for preparing and plugging or re-plugging oil or gas wells, and procedures after approval has been granted to mine through a plugged or replugged well.

Between July 20, 2016 and August 3, 2016, MSHA personnel conducted an investigation of the petition and filed a report of their findings with the Administrator for Coal Mine Safety and Health. The modification granted under Docket No. M-1990-156-C will be superseded and replaced by this amended modification granted under Docket No. M-2016-017-C after this Proposed Amended Decision and Order becomes final.

The mine is represented by United Mine Workers of America (UMWA), AFL-CIO, CLC-1638 with miners' representatives and did not file any questions or comments on behalf of the miners.

After review of the parties' submissions and Joint Motion for Settlement, the following Decision and Order is issued.

FINDINGS OF FACT AND CONCLUSIONS OF LAW

The Marion County Mine employs approximately 712 miners and produces approximately 50,000 tons of bituminous coal per day from the Pittsburgh #8 coal seam with an average mine height of 66 inches. At this time, there are no coal seams being mined below (i.e., stratigraphically down section from) the Pittsburgh seam. The mine is accessed through 2 slope and 12 air shafts. The mine operates 3 production shifts per day, 5 days per week, on five working sections, two longwall and three advancing gate sections utilizing continuous mining machines. The mine liberates 11,659,131 cubic feet of methane on a daily basis.

Although MSHA has granted modifications of this standard at different mines over the years, changing circumstances in oil and gas drilling technology and practices compels MSHA to reconsider the safest approach to mining around or through such wells. In recent years, changes in hydraulic fracturing (fracking) technology, marketplace and resource conditions have led to an increase in the number and depth of oil and gas wells penetrating the Pittsburgh #8 and other coal seams. Since deeper wells are usually associated with higher well pressures, modifications of § 75.1700 must include appropriate measures to better protect miners. In addition to the risks associated with higher well pressures, MSHA is concerned that operators may be preparing and plugging wells to inadequate depths for convenience or to lower costs, which may result in reduced safety for miners.

This Decision and Order reflects the settlement between the Petitioner's proposal and the amended terms and conditions first set forth by MSHA, under the terms set forth below. The major points of compromise include the following:

1. Making a diligent effort to remove the casing to the original total depth. If all of the casing can be removed, or if the well contains no casing, the operator shall

prepare the well for plugging, and use seals described below, for wells less than 4,000' depth to seal to 200 feet below the coal seam to be mined, or the lowest mineable seam, whichever is lower, or for wells 4,000' deep or greater, seal 400 feet below the coal seam to be mined, or lowest mineable seam, whichever is lower. MSHA retains the right to review and direct the operator's sealing protocol, in the event geologic or well conditions require further measures. As used in this Proposed Amended Decision and Order, in order to make a diligent effort to remove the casing, the operator shall pull a minimum of 150% of casing string weight and/or have made at least three attempts to spear or overshot to grip the casing for the required minimum pull effort. Where casing string length is unknown, a 3,000' casing string will be assumed. The operator shall keep a record of these efforts, including casing length and weights, and make available for MSHA review. The District Manager reserves the right to require additional measures in efforts to remove casing, as appropriate.

- 2. Unknown total depth. If the total depth of the well is unknown the operator must contact the District Manager before proceeding. MSHA believes, by including this step in the process, that miner safety will be better served because the Petitioner and the District Manager can work together to evaluate the conditions of the well to be plugged as well as the safest way to accomplish the plugging. MSHA and the operator will work cooperatively to establish a communications protocol, so that the operator may contact the District Manager while working outside normal working hours.
- 3. *Cement*. Cement is specified to be used as a plugging material, instead of an unnamed "approved equivalent," as requested by Petitioner.
- 4. Wells vary in depth. The terms and conditions required by MSHA will require operator to prepare these wells for safe intersection by making a diligent effort to remove casing to the total depth if possible, then: cleaning to and setting a plug at least 200' below the coal seam to be mined or lowest mineable seam, whichever is lower; or for wells 4,000' or greater, to at least 400 feet below the coal seam to be mined, or lowest mineable seam, whichever is lower. The operator will then plug from either the attainable bottom or the newly installed plug, as applicable, by pumping expanding cement slurry and pressurizing to at least 200 psi. If the total depth is not reached and casing cannot be removed, these alternative methods included in this proposed decision and order have proven to be safe and effective when properly implemented.
- 5. Notification Where the operator is required to notify the District Manager pursuant to the terms of this Proposed Decision and Order, the method of notification will be set forth in the cut-through procedures for each well. The

District Manager agrees to provide a number wherein he or his designee is available at all times.

Therefore, the terms and conditions as amended will at all times guarantee no less than the same measure of protection afforded the miners under 30 C.F.R. § 75.1700 for all wells regardless of depth. On the basis of the Petition, comments received, the findings of MSHA's investigation, and the Joint Motion for Settlement by the parties, the Marion County Coal Company is granted a modification of the application of 30 C.F.R. § 75.1700 to its Marion County Mine.

ORDER

Under the authority delegated by the Secretary of Labor to the Administrator for Coal Mine Safety and Health, and under § 101(c) of the Federal Mine Safety and Health Act of 1977, 30 U.S.C. § 811(c), and 30 C.F.R. Part 44, a modification of the application of 30 C.F.R. § 75.1700 at The Marion County Coal Company's Marion County Mine is hereby:

GRANTED, subject to the following terms and conditions:

1. <u>DISTRICT MANAGER APPROVAL REQUIRED</u>

- a. The type of oil or gas well that will be considered under this Petition includes wells that have been depleted of oil or gas production or have not produced oil or gas and may have been plugged, or active conventional vertical wells which are not producing gas or oil, subject to the provisions below. Unconventional wells in the Marcellus, Utica, and all other unconventional shale oil and gas wells are not subject to this modification. Nothing in these provisions is meant to lessen, diminish, or substitute any provision found in applicable state laws or regulations.
- b. A safety barrier of 300 feet in diameter (150 feet between any mined area and a well) shall be maintained around all oil and gas wells (defined herein to include all active, inactive, abandoned, shut-in, previously plugged wells, water injection wells, and carbon dioxide sequestration wells) until approval to proceed with mining has been obtained from the District Manager. Wells that were drilled into potential oil or gas producing formations that did not produce commercial quantities of either gas or oil (exploratory wells, wildcat wells or dry holes) are classified as oil or gas wells by MSHA.
- c. Prior to mining within the safety barrier around any well that the mine plans to intersect, the mine operator shall provide to the District Manager a sworn affidavit or declaration executed by a company official, the person at the mine

who is in charge of health and safety at the mine, stating that all mandatory procedures for cleaning out, preparing, and plugging each gas or oil well have been completed as described by the terms and conditions of this order.

The affidavit or declaration must be accompanied by all logs, electronic or otherwise, described in subparagraphs 2(a)(2) and 2(a)(3) below and any other records described in those subparagraphs which the District Manager may request. The District Manager will review the affidavit or declaration, the logs and any other records that have been requested, and may inspect the well itself, and will then determine if the operator has complied with the procedures for cleaning out, preparing, and plugging each well as described by the terms and conditions of this Order. If the District Manager determines that the procedures have been complied with, he will provide his approval, and the mine operator may then mine within the safety barrier of the well, subject to the terms of this Order.

If well intersection is not planned, the mine operator may request a permit to reduce the 300 foot diameter of the safety barrier that does not include intersection of the well. The District Manager may require documents and information that help verify the accuracy of the location of the well in respect to the mine maps and mining projections. This information may include survey closure data, down-hole well deviation logs, historical well intersection location data and any additional data required by the District Manager. If the District Manager determines that the proposed barrier reduction is reasonable, he will provide his approval, and the mine operator may then mine within the safety barrier of the well.

d. The terms and conditions of this Order apply to all types of underground coal mining.

2. MANDATORY PROCEDURES FOR CLEANING OUT, PREPARING, PLUGGING, AND RE-PLUGGING OIL OR GAS WELLS

a. MANDATORY PROCEDURES FOR CLEANING OUT AND PREPARING VERTICAL OIL AND GAS WELLS PRIOR TO PLUGGING OR RE-PLUGGING

The mine operator shall test for gas emissions inside the hole before cleaning out, preparing, plugging, and re-plugging oil and gas wells. The District Manager shall be contacted if the well is actively producing gas.

(1) A diligent effort shall be made to remove all the casing in the well and clean the well to 200'below the coal seam to be mined, or the lowest

mineable coal seam, whichever is lower, or for wells 4,000' or greater, clean the well to 400'below the coal seam to be mined, or the lowest mineable coal seam, whichever is lower.

If the total depth of the well is less than 4,000 feet, the operator shall completely clean out the well from the surface to at least 200 feet below the coal seam to be mined, unless the District Manager requires cleaning to a greater depth based on his judgment as to what is required due to the geological strata, or due to the pressure within the well. The operator shall provide the District Manager with all information it possesses concerning the geological nature of the strata and the pressure of the well. If the total depth of the well is 4,000 feet, or greater, the operator shall completely clean out the well from the surface to at least 400 feet below the coal seam to be mined. Wells of this greater depth are under greater pressure, so the 400 feet requirement provides greater protection for miners. The operator shall make a diligent effort to remove all material from the entire diameter of the well, wall to wall. If the total depth of the well is unknown and there is no historical information, the mine operator must contact the District Manager before proceeding.

Where active wells which are no longer producing are being cleaned and prepared subject to this order, the operator must: 1) attempt to remove all of the casing using a diligent effort, and comply with all other applicable provisions in this order, or 2) if the casing cannot be removed from the total depth, must be filled with cement from the lowest possible depth to 200 feet below the seam to be mined or lowest mineable coal seam, whichever is lower for wells less than 4,000', or 400 feet below the seam to be mined or lowest mineable coal seam, whichever is lower, for wells 4,000' or greater, and the other applicable provisions in this order still apply, or 3) if the casing cannot be removed it shall be perforated from 200 feet below the coal seam to be mined, or lowest mineable seam, whichever is lower, or 400 feet below the seam to be mined or lowest mineable coal seam, whichever is lower, for wells 4,000' or greater, and the annuli shall be cemented or otherwise filled, and the other applicable provisions in this order still apply.

(2) The operator shall prepare down-hole logs for each well. Logs shall consist of a caliper survey, a bond log if appropriate, a deviation survey, and a gamma survey for determining the top, bottom, and thickness of all coal seams down to the coal seam to be mined, or the lowest mineable coal seam, whichever is lower, potential hydrocarbon producing strata and the location of any existing bridge plug. In addition, a journal shall be maintained describing the depth of each material encountered; the nature

of each material encountered; bit size and type used to drill each portion of the hole; length and type of each material used to plug the well; length of casing(s) removed, perforated or ripped or left in place; any sections where casing was cut or milled; and other pertinent information concerning cleaning and sealing the well. Invoices, work-orders, and other records relating to all work on the well shall be maintained as part of this journal and provided to MSHA upon request.

(3) When cleaning out the well as provided for in subparagraph (a)(1), the operator shall make a diligent effort to remove all of the casing in the well. Thereafter, the well should be plugged to the attainable bottom, at least 200 feet below the coal seam to be mined or lowest mineable seam, whichever is lower, by pumping expanding cement slurry and pressurizing to at least 200 psi. If the casing cannot be removed, it must be cut, milled, perforated or ripped at sufficient intervals to facilitate the removal of any remaining casing in the coal seam by the mining equipment. Any casing which remains shall be perforated or ripped to permit the injection of cement into voids within and around the well. All casing remaining at the coal seam to be mined shall be perforated or ripped at least every 5 feet from 10 feet below the coal seam to 10 feet above the coal seam.

Perforations or rips are required at least every 50 feet from 200 feet (400 feet if the total well depth is 4,000 feet or greater) below the base of the lowest mineable coal seam up to 100 feet above the uppermost mineable coal seam. For perforations in the Pittsburgh Seam, see Appendix A. The mine operator must take appropriate steps to ensure that the annulus between the casing and the well walls are filled with expanding (minimum 0.5% expansion upon setting) cement and contain no voids.

Jet/sand cutting is one method for ripping or perforating casing with three or more strings of casing in the Pittsburgh coal seam in preparation for mining. This method uses compressed nitrogen gas and sand to cut the well casings as outlined in Appendix A. On active wells cuts start at 200' above the bottom of the casing at 200' intervals, to 200' below the bottom of the Pittsburgh coal seam where Appendix A outlines cut interval minimums.

If it is not possible to remove all of the casing, the operator shall notify the District Manager before any other work is performed. If the well cannot be cleaned out or the casing removed, the operator shall prepare the well as described from the surface to at least 200 feet below the base of the lowest mineable coal seam for wells less than 4000 feet in depth and

400 feet below the lowest mineable coal seam for wells 4000 feet or greater, unless the District Manager requires cleaning out and removal of casing to a greater depth based on his judgement as to what is required due to geological strata, or due to the pressure within the well.

If the operator, using a casing bond log, can demonstrate to the satisfaction of the District Manager that all annuli in the well are already adequately sealed with cement, then the operator will not be required to perforate or rip the casing for that particular well. When multiple casing and tubing strings are present in the coal horizon(s), any casing which remains shall be ripped or perforated and filled with expanding cement as indicated above. An acceptable casing bond log for each casing and tubing string is needed if used in lieu of ripping or perforating multiple strings.

(4) If the District Manager concludes that the completely cleaned-out well is emitting excessive amounts of gas, the operator must place a mechanical bridge plug in the well.

It must be placed in a competent stratum at least 200 feet (400 feet if the total well depth is 4,000 feet or greater) below the base of the lowest mineable coal seam, but above the top of the uppermost hydrocarbon-producing stratum, unless the District Manager requires a greater distance based on his judgment that it is required due to the geological strata, or due to the pressure within the well. The operator shall provide the District Manager with all information it possesses concerning the geological nature of the strata and the pressure of the well. If it is not possible to set a mechanical bridge plug, an appropriately sized packer may be used. The mine operator shall document what has been done to "kill the well" and plug the hydrocarbon producing strata.

(5) If the upper-most hydrocarbon-producing stratum is within 300 feet of the base of the coal seam to be mined, or lowest mineable seam, whichever is lower, the operator shall properly place mechanical bridge plugs as described in subparagraph (a)(4) to isolate the hydrocarbon-producing stratum from the expanding cement plug.

Nevertheless, the operator shall place a minimum of 200 feet (400 feet if the total well depth is 4,000 feet or greater) of expanding cement below the coal seam to be mined, or lowest mineable seam, whichever is lower, unless the District Manager requires a greater distance based on his judgment that it is required due to the geological strata, or due to the pressure within the well.

b. MANDATORY PROCEDURES FOR PLUGGING OR RE-PLUGGING OIL OR GAS WELLS TO THE SURFACE

After completely cleaning out the well as specified in paragraph 2(a) above, the following procedures shall be used to plug or re-plug wells:

- (1) The operator shall pump expanding cement slurry down the well to form a plug which runs from at least 200 feet (400 feet if the total well depth is 4,000 feet or greater) below the base of the coal seam to be mined, or lowest mineable seam, whichever is lower, (or lower if required by the District Manager based on his judgment that a lower depth is required due to the geological strata, or due to the pressure within the well) to the surface. The expanding cement will be placed in the well under a pressure of at least 200 pounds per square inch. Portland cement or a lightweight cement mixture may be used to fill the area from 100 feet above the top of the uppermost mineable coal seam (or higher if required by the District Manager based on his judgment that a higher distance is required due to the geological strata, or due to the pressure within the well) to the surface.
- (2) The operator shall embed steel turnings or other small magnetic particles in the top of the cement near the surface to serve as a permanent magnetic monument of the well. In the alternative, a 4-inch or larger diameter casing, set in cement, shall extend at least 36 inches above the ground level with the API well number engraved or welded on the casing. When the hole cannot be marked with a physical monument (e.g. prime farmland), high-resolution GPS coordinates (one-half meter resolution) are required.

c. MANDATORY PROCEDURES FOR PLUGGING OR RE-PLUGGING OIL AND GAS WELLS FOR USE AS DEGASIFICATION WELLS

After completely cleaning out the well as specified in paragraph 2(a) above, the following procedures shall be utilized when plugging or re-plugging wells that are to be used as degasification wells:

(1) The operator shall set a cement plug in the well by pumping an expanding cement slurry down the tubing to provide at least 200 feet (400 feet if the total well depth is 4,000 feet or greater) of expanding cement below the coal seam to be mined, or lowest mineable seam, whichever is lower, unless the District Manager requires a greater depth based on his judgment that a greater depth is required due to the geological strata, or due to the pressure within the well. The expanding cement will be placed in the well under a pressure of at least 200 pounds

per square inch. The top of the expanding cement shall extend at least 50 feet above the top of the coal seam being mined, unless the District Manager requires a greater distance based on his judgment that a greater distance is required due to the geological strata, or due to the pressure within the well.

- (2) The operator shall securely grout into the bedrock of the upper portion of the degasification well a suitable casing in order to protect it. The remainder of this well may be cased or uncased.
- (3) The operator shall fit the top of the degasification casing with a wellhead equipped as required by the District Manager in the approved ventilation plan. Such equipment may include check valves, shut-in valves, sampling ports, flame arrestor equipment, and security fencing.
- (4) Operation of the degasification well shall be addressed in the approved ventilation plan. This may include periodic tests of methane levels and limits on the minimum methane concentrations that may be extracted.
- (5) After the area of the coal mine that is degassed by a well is sealed or the coal mine is abandoned, the operator must plug all degasification wells using the following procedures:
 - (i) The operator shall insert a tube to the bottom of the well or, if not possible, to within 100 feet above the coal seam being mined. Any blockage must be removed to ensure that the tube can be inserted to this depth.
 - (ii) The operator shall set a cement plug in the well by pumping Portland cement or a lightweight cement mixture down the tubing until the well is filled to the surface.
 - (iii) The operator shall embed steel turnings or other small magnetic particles in the top of the cement near the surface to serve as a permanent magnetic monument of the well. In the alternative, a 4inch or larger casing, set in cement, shall extend at least 36 inches above the ground level with the API well number engraved or welded on the casing.
 - (iv) This provision does not apply to traditional degasification holes which have not intersected the seam to be mined, have not commercially produced gas and have no API number.

d. MANDATORY ALTERNATIVE PROCEDURES FOR PREPARING AND PLUGGING OR RE-PLUGGING OIL OR GAS WELLS

The following provisions apply to all wells which the operator determines, and with which the MSHA District Manager agrees, cannot be completely cleaned out due to damage to the well caused by subsidence, caving, or other factors.

- (1) The operator shall drill a hole adjacent and parallel to the well, to a depth of at least 200 feet (400 feet if the total well depth is 4,000 feet or greater) below the coal seam to be mined, or lowest mineable seam, whichever is lower, unless the District Manager requires a greater depth based on his judgment that a greater depth is required due to the geological strata, or due to the pressure within the well.
- (2) The operator shall use a geophysical sensing device to locate any casing which may remain in the well.
- (3) If the well contains casing(s), the operator shall drill into the well from the parallel hole. From 10 feet below the coal seam to 10 feet above the coal seam, the operator shall perforate or rip all casings at least every 5 feet. Beyond this distance, the operator shall perforate or rip at least every 50 feet from at least 200 feet (400 feet if the total well depth is 4,000 feet or greater) below the base of the coal seam to be mined, or lowest mineable seam, whichever is lower, up to 100 feet above the seam being mined, unless the District Manager requires a greater distance based on his judgment that a greater distance is required due to the geological strata, or due to the pressure within the well. The diagram shown in Appendix A is representative of the locations of the perforations or ripping that must be done.

The operator shall fill the annulus between the casings and between the casings and the well wall with expanding (minimum 0.5% expansion upon setting) cement, and shall ensure that these areas contain no voids. If the operator, using a casing bond log, can demonstrate to the satisfaction of the District Manager that the annulus of the well is adequately sealed with cement, then the operator will not be required to perforate or rip the casing for that particular well, or fill these areas with cement. When multiple casing and tubing strings are present in the coal horizon(s), any casing which remains shall be ripped or perforated and filled with expanding cement as indicated above. An acceptable casing bond log for each casing and tubing string is needed if used in lieu of

ripping or perforating multiple strings.

- (4) Where the operator determines, and the District Manager agrees, that there is insufficient casing in the well to allow the method outlined in subparagraph (d)(3) to be used, then the operator shall use a horizontal hydraulic fracturing technique to intercept the original well. From at least 200 feet (400 feet if the total well depth is 4,000 feet or greater) below the base of the coal seam to be mined, or lowest mineable seam, whichever is lower, to a point at least 50 feet above the seam being mined, the operator shall fracture in at least six places at intervals to be agreed upon by the operator and the District Manager after considering the geological strata and the pressure within the well. The operator shall then pump expanding cement into the fractured well in sufficient quantities and in a manner which fills all intercepted voids.
- (5) The operator shall prepare down-hole logs for each well. Logs shall consist of a caliper survey, a bond log if applicable, a deviation survey, and a gamma log for determining the top, bottom, and thickness of all coal seams down to the coal seam to be mined, or lowest mineable seam, whichever is lower, potential hydrocarbon producing strata and the location of any existing bridge plug. The operator may obtain the logs from the adjacent hole rather than the well if the condition of the well makes it impractical to insert the equipment necessary to obtain the log.
- (6) A journal shall be maintained describing the depth of each material encountered; the nature of each material encountered; bit size and type used to drill each portion of the hole; length and type of each material used to plug the well; length of casing(s) removed, perforated or ripped or left in place; any sections where casing was cut or milled; and other pertinent information concerning sealing the well. Invoices, work-orders, and other records relating to all work on the well shall be maintained as part of this journal and provided to MSHA upon request.
- (7) After the operator has plugged the well as described in subparagraphs (d)(3) and/or (d)(4), the operator shall plug the adjacent hole, from the bottom to the surface, with Portland cement or a lightweight cement mixture.

The operator shall embed steel turnings or other small magnetic particles in the top of the cement near the surface to serve as a permanent magnetic monument of the well. In the alternative, a 4-inch or larger casing, set in cement, shall extend at least 36 inches above the ground level.

A combination of the methods outlined in subparagraphs (d)(3) and (d)(4) may have to be used in a single well, depending upon the conditions of the hole and the presence of casings. The operator and the District Manager shall discuss the nature of each hole. The District Manager may require that more than one method be utilized. The mine operator may submit an alternative plan to the District Manager for approval to use different methods to address wells that cannot be completely cleaned out. The District Manager may require additional documentation and certification by a registered petroleum engineer to support the proposed alternative methods.

3. MANDATORY PROCEDURES WHEN MINING WITHIN A 100-FOOT DIAMETER BARRIER AROUND WELL

- a. A representative of the operator, a representative of the miners, the appropriate State agency, or the MSHA District Manager may request that a conference be conducted prior to intersecting any plugged or re-plugged well. Upon receipt of any such request, the District Manager shall schedule such a conference. The party requesting the conference shall notify all other parties listed above within a reasonable time prior to the conference to provide opportunity for participation. The purpose of the conference shall be to review, evaluate, and accommodate any abnormal or unusual circumstance related to the condition of the well or surrounding strata when such conditions are encountered.
- b. The operator shall intersect a well on a shift approved by the District Manager. The operator shall notify the District Manager and the miners' representative in sufficient time prior to intersecting a well in order to provide an opportunity to have representatives present.
- c. When using continuous mining methods, the operator shall install drivage sights at the last open crosscut near the place to be mined to ensure intersection of the well. The drivage sites shall not be more than 50 feet from the well. When using longwall-mining methods, distance markers shall be installed on 5-foot centers for a distance of 50 feet in advance of the well in the headgate entry and in the tailgate entry.
- d. The operator shall ensure that fire-fighting equipment including fire extinguishers, rock dust, and sufficient fire hose to reach the working face area of the well intersection (when either the conventional or continuous mining method is used) is available and operable during all well intersections. The fire hose shall be located in the last open crosscut of the entry or room. The operator shall maintain the water line to the belt

conveyor tailpiece along with a sufficient amount of fire hose to reach the farthest point of penetration on the section. When the longwall mining method is used, a hose to the longwall water supply is sufficient.

- e. The operator shall ensure that sufficient supplies of roof support and ventilation materials shall be available and located at the last open crosscut. In addition, emergency plugs and suitable sealing materials shall be available in the immediate area of the well intersection.
- f. On the shift prior to intersecting the well, the operator shall service all equipment and check it for permissibility. Water sprays, water pressures, and water flow rates used for dust and spark suppression shall be examined and any deficiencies corrected.
- g. The operator shall calibrate the methane monitor(s) on the longwall, continuous mining machine, or cutting machine and loading machine on the shift prior to intersecting the well.
- h. When mining is in progress, the operator shall perform tests for methane with a handheld methane detector at least every 10 minutes from the time that mining with the continuous mining machine or longwall face is within 30 feet of the well until the well is intersected. During the actual cutting process, no individual shall be allowed on the return side until the well intersection has been completed, and the area has been examined and declared safe. All workplace examinations on the return side of the shearer will be conducted while the shearer is idle. The operator's most current Approved Ventilation Plan will be followed at all times unless the District Manager deems a greater air velocity for the intersect is necessary.
- i. When using continuous or conventional mining methods, the working place shall be free from accumulations of coal dust and coal spillages, and rock dust shall be placed on the roof, rib, and floor to within 20 feet of the face when intersecting the well. On longwall sections, rock dusting shall be conducted and placed on the roof, rib, and floor up to both the headgate and tailgate gob.
- j. When the well is intersected, the operator shall de-energize all equipment, and thoroughly examine and determine the area to be safe before permitting mining to resume.
- k. After a well has been intersected and the working place determined to be safe, mining shall continue inby the well a sufficient distance to permit adequate ventilation around the area of the well.

- If the casing is cut or milled at the coal seam level, the use of torches should not be necessary. However, in rare instances, torches may be used for inadequately or inaccurately cut or milled casings. No open flame shall be permitted in the area until adequate ventilation has been established around the well bore and methane levels of less than 1.0% are present in all areas that will be exposed to flames and sparks from the torch. The operator shall apply a thick layer of rock dust to the roof, face, floor, ribs and any exposed coal within 20 feet of the casing prior to the use of torches.
- m. Non-sparking (brass) tools will be available and will be used exclusively to expose and examine cased wells.
- n. No person shall be permitted in the area of the well intersection except those actually engaged in the operation, including company personnel, representatives of the miners, personnel from MSHA, and personnel from the appropriate State agency.
- o. The operator shall alert all personnel in the mine to the planned intersection of the well prior to their going underground if the planned intersection is to occur during their shift. This warning shall be repeated for all shifts until the well has been mined through.
- p. The well intersection shall be under the direct supervision of a certified individual. Instructions concerning the well intersection shall be issued only by the certified individual in charge.
- q. If the mine operator cannot find the well in the longwall panel or if a development section misses the anticipated intersection, the operator shall cease mining to examine for hazardous conditions at the projected location of the well, notify the District Manager, and take reasonable measures to locate the well, including visual observation/inspection or through survey data. Mining may resume if the well is located and no hazardous conditions exist. If the well cannot be located, the mine operator shall work with District Manager to resolve any issues before mining resumes.
- r. The provisions of this Order do not impair the authority of representatives of MSHA to interrupt or halt the well intersection, and to issue a withdrawal order, when they deem it necessary for the safety of the miners. MSHA may order an interruption or cessation of the well

intersection and/or a withdrawal of personnel by issuing either a verbal or written order to that effect to a representative of the operator, which order shall include the basis for the order. Operations in the affected area of the mine may not resume until a representative of MSHA permits resumption. The mine operator and miners shall comply with verbal or written MSHA orders immediately. All verbal orders shall be committed to writing within a reasonable time as conditions permit.

- s. A copy of this Order shall be maintained at the mine and be available to the miners.
- t. If the well is not plugged to the total depth of all minable coal seams identified in the core hole logs, any coal seams beneath the lowest plug will remain subject to the barrier requirements of 30 C.F.R. § 75.1700, should those coal seams be developed in the future.
- u. All necessary safety precautions and safe practices according to Industry Standards, required by MSHA regulations and State regulatory agencies having jurisdiction over the plugging site will be followed to provide the upmost protection to the miners involved in the process.
- v. All miners involved in the plugging or re-plugging operations will be trained on the contents of this Petition prior to starting the process and a copy of this Petition will be posted at the well site until the plugging or replugging has been completed.
- w. Mechanical bridge plugs should incorporate the best available technologies that are either required or recognized by the State regulatory agency and/or oil and gas industry.
- x. Within 30 days after this Order becomes final, the operator shall submit proposed revisions for its approved 30 C.F.R. Part 48 training plan to the District Manager. These proposed revisions shall include initial and refresher training on compliance with the terms and conditions stated in the Order. The operator shall provide all miners involved in well intersection with training on the requirements of this Order prior to mining within 150 feet of the next well intended to be mined through.
- y. The responsible person required under 30 C.F.R. § 75.1501 Emergency Evacuations, is responsible for well intersection emergencies. The well intersection procedures should be reviewed by the responsible person prior to any planned intersection.

z. Within 30 days after this Order becomes final, the operator shall submit proposed revisions for its approved mine emergency evacuation and firefighting program of instruction required under 30 C.F.R § 75.1502. The operator will revise the program of instruction to include the hazards and evacuation procedures to be used for well intersections. All underground miners will be trained in this revised plan within 30 days of submittal.

SUBJECT TO THE ABOVE TERMS AND CONDITIONS, and under the authority delegated by the Secretary of Labor to the Administrator for Coal Mine Safety and Health, and under § 101(c) of the Federal Mine Safety and Health Act of 1977, 30 U.S.C. § 811(c), and 30 C.F.R. Part 44, a modification of the application of 30 C.F.R. § 75.1700 at The Marion County Coal Company's Marion County Mine is hereby **GRANTED**.

DISTRIBUTION:

Winfield Wilson
Office of the Solicitor, U.S. Dept. of Labor
201 12th St S, Suite 401
Arlington, VA 22202

Christopher D. Pence Hardy Pence PLLC 500 Lee Street East, Suite 701 Charleston, WV 25301

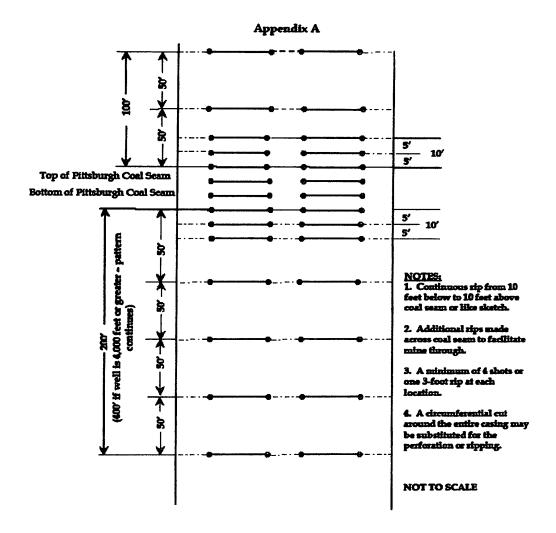
Stephen Gigliotti
Coal Mine Safety & Health, Safety Division
Mine Safety and Health Administration, U.S. Dept. of Labor
201 12th St S, Suite 401
Arlington, VA 22202

Sheila McConnell
Office of Standards Regulations and Variances
Mine Safety and Health Administration, U.S. Dept. of Labor
201 12th St S, Suite 401
Arlington, VA 22202

David Roddy Marion County Coal Company 1 Bridge Street Monongah, WV 26554

Greg J. Norman, Director
West Virginia Office of Miners' Health Safety & Training
#7 Players Club Dr. Suite 2
Charleston WV 25311

Ricky L. Rinehart UMWA Representative, Marion County Coal Mine 67 Cellular Drive Mannington, West Virginia 26582



0			_		
4		/G	E	3	S
0	GEOLOGY	UNDERL	IES	IT	ALL
-49	99	Pipeline	9**		

elect County:	(103) Wetzel	¥	Select datatypes:	Check All)	
nter Permit #;	73498		Location	Production	
Get Data	Reset		Owner/Completion Pay/Show/Water	Stratigraphy Logs	Sample Btm Hole Loc

Permit-Numbering Series Usage Notes Contact Information WVGES Main "Pipeline-Plus" New

WV Geological & Economic Survey:

Well: County = 103 Permit = 73498

Table Descriptions
County Code Translations

Report Time: Monday, October 25, 2021 11:35:11 AM

Location Information: View Map

API COUNTY PERMIT TAX_DISTRICT QUAD_75 QUAD_15 LAT_DD LON_DD UTME UTMN 4710373498 Wetzel 73498 Church Hundred Mannington 39.651958 -80.404628 551078,1 4389298.5

There is no Bottom Hole Location data for this well

Owner Information:

PROP_VD PROP_TRGT_FM TFM_EST_PR CMP DT SUFFIX STATUS SURFACE_OWNER WELL_NUM CO_NUM LEASE LEASE_NUM MINERAL_OWN OPERATOR_AT_COMPLETION Op = Maxton Oil Co Oper in Min.owner fid.no code assgn(Orphan well proj) 4710373498 8/15/1922 Original Loc Completed Ed Litman

Completion Information:

CMP_MTHD TVD TMD NEW_FTG KOD G_BEF G_AFT O_BEF O_AFT NGL_BEF NGL_AFT P_BEF TI_BEF P_AFT TI_AFT CMP_DT SPUD_DT ELEV DATUM FIELD DEEPEST_FM DEEPEST_FMT INITIAL_CLASS FINAL_CLASS TYPE RIG CMP_MTF
8/15/1922 -I-I- Unnamed Thirty-foot Development Well Oil w/ Gas Show unknown unknown 4710373498 8/15/1922 -/-/-

Pay/Show/Water Information:

G BEF G AFT O BEF O AFT WATER ONTY 4710373498 8/15/1922 Pay 3334 Thirty-foot Oil & Gas Vertical 3331 Thirty-foot

There is no Production Gas data for this well

There is no Production Oil data for this well ** some operators may have reported NGL under Oil

There is no Production NGL data for this well ** some operators may have reported NGL under Oil

There is no Production Water data for this well

There is no Stratigraphy data for this well

There is no Wireline (E-Log) data for this well

There is no Plugging data for this well

There is no Sample data for this well

Marion County Mine

471,03034648

WW-4A Revised 6-07

1)	Date:	AUGUST 24, 2	2021		
2)	Operator's Well Numb	er			
		8195			
3)	API Well No.: 47 -	103		73498	

STATE OF WEST VIRGINIA DEPARTMENT OF ENVIRONMENTAL PROTECTION, OFFICE OF OIL AND GAS NOTICE OF APPLICATION TO PLUG AND ABANDON A WELL

(a) Name Address	WILLIAM E. LEMLEY		Name	WEST VIRGINIA LAND F	RESOURCES INC.
Andrage			- 1 N M M M	V or F. W. C. W. W. W. W. W. W. W.	LEGISTICE III.
audress	12121 MASON DIXON HWY		Address	1 BRIDGE STREET	
0.535	BURTON, WV 26562			MONONGAH, WV 26554	
(b) Name				wner(s) with Declara	tion
Address			Name		
	-		Address	-	
(c) Name			Name		
Address			Address		
6) Inspector	BRYAN HARRIS		(c) Coal Le	ssee with Declaratio	n
Address	P.O. BOX 157		Name	THE PARTY OF THE P	
	VOLGA, WV 26238		Address		
	(304) 553-6087				
Telephone	(00-1) 000 0001				
(1) The swell is (2) The p	RSONS NAMED A application to Plug and Abar its and the plugging work or plat (surveyor's map) showin	ndon a Well on F der; and g the well locations that you have rig	Form WW-4B, which on on Form WW-6.	ı sets out the parties invo	e following documents: olved in the work and describes to the instructions on the reverses sin
(1) The awell awel	RSONS NAMED application to Plug and Abar its and the plugging work or plat (surveyor's map) showin you received these documents if ou are not required to take any act that under Chapter 22-6 of the ing documents for a permit to pl with respect to the well at the lotton, and the plat have been me	ndon a Well on F der; and g the well location is that you have rig ction at all. West Virginia Cod- ug and abandon a vocation described on ailed by registered	Form WW-4B, which on on Form WW-6, this regarding the appliance, the undersigned well well with the Chief of the or certified mail or de-	eation which are summarized operator proposes to file or be Office of Oil and Gas, We ion and depicted on the attac	olved in the work and describes t
(1) The awell awel	RSONS NAMED application to Plug and Abarits and the plugging work or plat (surveyor's map) showing you received these documents if ou are not required to take any act that under Chapter 22-6 of the ing documents for a permit to play with respect to the well at the local contents.	ndon a Well on F der; and g the well location is that you have rig ction at all. West Virginia Cod- ug and abandon a vocation described on ailed by registered	Form WW-4B, which on on Form WW-6, this regarding the appliance, the undersigned well well with the Chief of the or certified mail or de-	eation which are summarized operator proposes to file or be Office of Oil and Gas, We ion and depicted on the attac	olved in the work and describes to the instructions on the reverses sin has filed this Notice and Application as St Virginia Department of Environmenthed Form WW-6. Copies of this Notice
(1) The awell awel	RSONS NAMED A application to Plug and Abar its and the plugging work or alat (surveyor's map) showin you received these documents i ou are not required to take any ac that under Chapter 22-6 of the ing documents for a permit to pl with respect to the well at the lo ation, and the plat have been m umstances) on or before the day	ndon a Well on F der; and g the well location is that you have rig ction at all. West Virginia Cod- ug and abandon a virginial described or ailed by registered of mailing or deliver	Form WW-4B, which on on Form WW-6. this regarding the appliance, the undersigned well with the Chief of the the attached Application certified mail or design to the Chief.	eation which are summarized operator proposes to file or be Office of Oil and Gas, We ion and depicted on the attac	olved in the work and describes to the instructions on the reverses sin has filed this Notice and Application as St Virginia Department of Environmenthed Form WW-6. Copies of this Notice
(1) The awell (2) The particle (2) The particle (2) The particle (2) The particle (2) Take notice accompany Protection, the Applied certain circ	RSONS NAMED Application to Plug and Abarits and the plugging work or plat (surveyor's map) showing you received these documents if ou are not required to take any act that under Chapter 22-6 of the ing documents for a permit to play with respect to the well at the lotton, and the plat have been mumstances) on or before the day.	ndon a Well on F der; and g the well location is that you have rig ction at all. West Virginia Cod- ug and abandon a vication described on ailed by registered of mailing or deliver	Form WW-4B, which on on Form WW-6. this regarding the appliance, the undersigned well with the Chief of the the attached Application certified mail or design to the Chief.	cation which are summarized operator proposes to file or laber Office of Oil and Gas, We found depicted on the attacelivered by hand to the personal of the personal office of Oil and the personal office of Oil and Gas, We for and depicted on the attacelivered by hand to the personal office of Oil and to the personal office of Oil and Oil an	I in the instructions on the reverses sinns filed this Notice and Application ast Virginia Department of Environmenthed Form WW-6. Copies of this Notion(s) named above (or by publication
(1) The a well a (2) The p The reason However, y Take notice accompany Protection, the Applicate certain circ	RSONS NAMED A application to Plug and Abar its and the plugging work or plat (surveyor's map) showin you received these documents i ou are not required to take any ac that under Chapter 22-6 of the ing documents for a permit to pl with respect to the well at the lo ation, and the plat have been m umstances) on or before the day	ndon a Well on F der; and g the well location is that you have rig ction at all. West Virginia Cod- ug and abandon a virginial described or ailed by registered of mailing or deliver	Form WW-4B, which on on Form WW-6, this regarding the applice, the undersigned well with the Chief of the other or certified mail or described to the Chief. WEST VIRGINIA LAI	cation which are summarized operator proposes to file or he Office of Oil and Gas, We fin and depicted on the attactivered by hand to the person ND RESOURCES INC.	I in the instructions on the reverses sinns filed this Notice and Application ast Virginia Department of Environmenthed Form WW-6. Copies of this Notion(s) named above (or by publication
(1) The awell (2) The part of the reason However, y Take notice accompany Protection, the Applier certain circ	RSONS NAMED A application to Plug and Abar its and the plugging work or olat (surveyor's map) showin you received these documents i ou are not required to take any ac that under Chapter 22-6 of the ing documents for a permit to pl with respect to the well at the le tition, and the plat have been m umstances) on or before the day IC OFFICIAL SEAL NE DILLY West Virginia	ndon a Well on F der; and g the well location is that you have rig ction at all. West Virginia Coding and abandon a vication described or ailed by registered of mailing or delive Vell Operator y:	Form WW-4B, which on on Form WW-6. this regarding the appliance te, the undersigned well well with the Chief of the in the attached Applicate or certified mail or de- ary to the Chief. WEST VIRGINIA LAI DAVID RODDY	cation which are summarized operator proposes to file or he Office of Oil and Gas, We fin and depicted on the attactivered by hand to the person ND RESOURCES INC.	olved in the work and describes to the instructions on the reverses single filed this Notice and Application ast Virginia Department of Environmenthed Form WW-6. Copies of this Notion(s) named above (or by publication of Control of
(1) The aveil (2) The part of the reason However, y Take notice accompany Protection, the Applica certain circ NOTARY PUBLIF DUA State of My Comm. Exp	RSONS NAMED A application to Plug and Aban its and the plugging work or blat (surveyor's map) showin you received these documents i ou are not required to take any ac e that under Chapter 22-6 of the ing documents for a permit to pl with respect to the well at the lo ation, and the plat have been m umstances) on or before the day WE OFFICIAL SEAL NE DILLY	ndon a Well on F der; and g the well location is that you have rig ction at all. West Virginia Coding and abandon a vication described or ailed by registered of mailing or delive Vell Operator y: Es:	Form WW-4B, which on on Form WW-6. this regarding the appliance, the undersigned well with the Chief of the attached Application certified mail or desiry to the Chief. WEST VIRGINIA LAIDAVID RODDY PROJECT ENGINEE	to sets out the parties involved to the office of Oil and Gas, We ion and depicted on the attacelivered by hand to the personant RESOURCES INC.	I in the instructions on the reverses sinns filed this Notice and Application ast Virginia Department of Environmenthed Form WW-6. Copies of this Notion(s) named above (or by publication
(1) The awell (2) The particle (2) The particle (2) The particle (2) The particle (2) Take notice accompany Protection, the Applied certain circ	RSONS NAMED Application to Plug and Abarits and the plugging work or plat (surveyor's map) showing you received these documents if ou are not required to take any act that under Chapter 22-6 of the ing documents for a permit to play with respect to the well at the lotton, and the plat have been mumstances) on or before the day.	ndon a Well on F der; and g the well location is that you have rig ction at all. West Virginia Cod- ug and abandon a vication described on ailed by registered of mailing or deliver	Form WW-4B, which on on Form WW-6, this regarding the applice, the undersigned well with the Chief of the other or certified mail or described to the Chief. WEST VIRGINIA LAI	cation which are summarized operator proposes to file or laber Office of Oil and Gas, We found depicted on the attacelivered by hand to the personal of the personal office of Oil and the personal office of Oil and Gas, We for and depicted on the attacelivered by hand to the personal office of Oil and to the personal office of Oil and Oil an	I in the instructions on the reverses has filed this Notice and Applications of Environment of Environment Form WW-6. Copies of this Non(s) named above (or by publications)

Oil and Gas Privacy Notice

The Office of Oil and Gas processes your personal information, such as name, address and phone number, as a part of our regulatory duties. Your personal information may be disclosed to other State agencies or third parties in the normal course of business or as needed to comply with statutory or regulatory requirements, including Freedom of Information Act requests. Our office will appropriately secure your personal information. If you have any questions about our use of your personal information, please contact DEP's Chief Privacy Officer at depprivacyoffier@wv.gov.

10/29/2021



Office of Oil and Gas

WV Department of Environmental Protection WW-4B

API No.	47-103-73498
Farm Name	
Well No.	8195

INSTRUCTIONS TO COAL OPERATORS OWNERS AND LESSEE

The well operator named on the obverse side of WW-4 (B) is about to abandon the well described in the enclosed materials and will commence the work of plugging and abandoning said well on the date the inspector is notified. Which date shall not be less then five days after the day on which this notice and application so mailed is received, or in due course should be received by the Department of Environmental Protection Office of Oil & Gas.

This notice and application is given to you in order that your respective representatives may be present at the plugging and filling of said well. You are further notified that whether you are represented or not the operator will proceed to plug and fill said well in the manner required by Section 24, Article 6, Chapter 22 of the Code and given in detail on obverse side of this application.

NOTE: If you wish this well to be plugged according to 22-6-24(d) then as per Regulation 35CSR4-13.9 you must complete and return to this office on form OB-16 "Request by Coal Operator, Owner, or Lessee for plugging" prior to the issuance of this plugging permit.

WAIVER

has examined this proposed plugging work order.	wher / lessee / of the coal under this well location. The undersigned has no objection to the work proposed to be or has complied with all applicable requirements of the West
Date: 9-15-21	By: In Ray

API Number 47 -	103	73498
Operator's Well No.	8195	

STATE OF WEST VIRGINIA DEPARTMENT OF ENVIRONMENTAL PROTECTION OFFICE OF OIL AND GAS

FLUIDS/ CUTTINGS DISPOSAL & RECLAMATION PLAN

Operator Name WEST VIRGINIA LAND RESOURCES INC. OP Code	
Watershed (HUC 10) WEST VIRGINIA FORK OF FISH CREEK Quadrangle HUNDRED W,VA,PA	
Do you anticipate using more than 5,000 bbls of water to complete the proposed well work? Yes	No 🗸
Will a pit be used? Yes No ✓	
If so, please describe anticipated pit waste:	
Will a synthetic liner be used in the pit? Yes No If so, what ml.?	
Proposed Disposal Method For Treated Pit Wastes:	
Land Application (if selected provide a completed form WW-9-GPP)	
Underground Injection (UIC Permit Number)
Reuse (at API Number)
Off Site Disposal (Supply form WW-9 for disposal location) Other (Explain Tanks, see attached letter	
Will closed loop systembe used? If so, describe: Yes. Gel circulated from tank thru well bore and returned to Drilling medium anticipated for this well (vertical and horizontal)? Air, freshwater, oil based, etc. Gel or Ce	
-If oil based, what type? Synthetic, petroleum, etc.	
Additives to be used in drilling medium? Bentonite, Bicarbonate of Soda	RECEIVED Office of Oil and Gas
Drill cuttings disposal method? Leave in pit, landfill, removed offsite, etc. Shaker cutting buried on site.	SEP 28 2021
-If left in pit and plan to solidify what medium will be used? (cement, lime, sawdust) N/A	WV Department of
-Landfill or offsite name/permit number? N/A	Environmental Protection
Permittee shall provide written notice to the Office of Oil and Gas of any load of drill cuttings or associated West Virginia solid waste facility. The notice shall be provided within 24 hours of rejection and the permitte where it was properly disposed.	
I certify that I understand and agree to the terms and conditions of the GENERAL. WATER POLL on April 1, 2016, by the Office of Oil and Gas of the West Virginia. Department of Environmental Protection provisions of the permit are enforceable by law. Violations of any term or condition of the general permit are or regulation can lead to enforcement action. I certify under penalty of law that I have personally examined and am familiar with the information form and all attachments thereto and that, based on my inquiry of those individuals immediately the information, I believe that the information is true, accurate, and complete. I am aware that there are submitting false information, including the possibility of fine or imprisonment. Company Official Signature Device Roads	on. I understand that the nd/or other applicable law mation submitted on this responsible for o btaining
Company Official (Typed Name) David Roddy	
Company Official Title Project Engineer	
Subscribed and swom before me this 26 th day of August , 221	NOTARY PUBLIC OFFICIAL SEAL F DUANE DILLY State of West Virginia
My commission expires 11/22/21	My Comm. Expires Nov 22, 202 105 Pleasant Valley Dr Reedsville WV 2654

Consolidation Coal Company Northern West Virginia Operations 1 Bridge Street Monongah, WV 26554

phone: 304-534-4748 fax: 304-534-4739

e-mail: ronnieharsh@consolenergy.com

web: www.coalsource.com

*Name: RONNIE HARSH *title: Project Engineer

April. 7, 2014

Department of Environmental Protection Office of Oil and Gas 601 57th Street, SE Charleston, WV 25304-2345 Phone: (304) 926-0499 Fax: (304) 926-0452

To Whom It May Concern:

As per the Department of Environmental Protection, Office of Oil and Gas request, Consolidation Coal Company, Northern West Virginia Operations, submits the following procedures utilizing pit waste.

Upon submitting a well work application (without general permit for Oil and Gas Pit Waste Discharge Application), Consolidation Coal Company, Northern West Virginia Operations, will construct no pits, but instead will use mud tanks to contain all drilling muds.

Once the well is completed, that material (minus the cave material) will be trucked to the next well to be plugged or to DEP impoundment facilities number U-78-83, U-104-83, or U-1011-93.

Sincerely,

Ronnie Harsh Project Engineer

Romei Nand

Operator's Well No. 8195

	ent: Acres Disturbed 1	Preveg etation pH	
	Tons/acre or to correct to p	Н 6.0	
Fertilizer type 10-20			
Fertilizer amount 500)	lbs/acre	
Mulch 2	Ton	s/acre	
	Se	eed Mixtures	
Tem	porary	Perman	ent
Seed Type	lbs/acre	Seed Type	lbs/acre
See Attachment	100	See Attachment	100
rovided). If water from the pit L, W), and area in acres, of the Photocopied section of involve	t will be land applied, provide e land application area. ed 7.5' topographic sheet.	lication (unless engineered plans includ water volume, include dimensions (L, V	W, D) of the pit, an
Maps(s) of road, location, pit a provided). If water from the pit L, W), and area in acres, of the Photocopied section of involve Plan Approved by:	t will be land applied, provide e land application area. ed 7.5' topographic sheet.	water volume, include dimensions (L, V	W, D) of the pit, and
Maps(s) of road, location, pit a provided). If water from the pit L, W), and area in acres, of the Photocopied section of involve Plan Approved by:	t will be land applied, provide e land application area. ed 7.5' topographic sheet.	water volume, include dimensions (L, V	W, D) of the pit, and
Maps(s) of road, location, pit a provided). If water from the pit L, W), and area in acres, of the Photocopied section of involve Plan Approved by:	t will be land applied, provide e land application area. ed 7.5' topographic sheet.	water volume, include dimensions (L, V	W, D) of the pit, and
Maps(s) of road, location, pit a provided). If water from the pit L, W), and area in acres, of the Photocopied section of involve Plan Approved by:	t will be land applied, provide e land application area. ed 7.5' topographic sheet.	water volume, include dimensions (L, V	W, D) of the pit, and
Maps(s) of road, location, pit a provided). If water from the pit L, W), and area in acres, of the Photocopied section of involve Plan Approved by:	t will be land applied, provide e land application area. ed 7.5' topographic sheet.	water volume, include dimensions (L, V	W, D) of the pit, and
Maps(s) of road, location, pit a provided). If water from the pit L, W), and area in acres, of the Photocopied section of involve Plan Approved by:	t will be land applied, provide e land application area. ed 7.5' topographic sheet.	water volume, include dimensions (L, V	W, D) of the pit, and
Maps(s) of road, location, pit a provided). If water from the pit L, W), and area in acres, of the Photocopied section of involve Plan Approved by:	t will be land applied, provide e land application area. ed 7.5' topographic sheet.	water volume, include dimensions (L, V	W, D) of the pit, and
Maps(s) of road, location, pit a provided). If water from the pit L, W), and area in acres, of the Photocopied section of involve Plan Approved by:	t will be land applied, provide e land application area. ed 7.5' topographic sheet.	water volume, include dimensions (L, V	W, D) of the pit, an

NOTICE TO CONSUMERS

"Notice Arbitration/conclusion/ineclation required by several states. Under the seed laws of several states. Under the seed laws of several states, whiteston, or conditation is required as a prorequistle to maintaining a legal action based upon the fature of seed, to which this notice is stached, to produce as represented. The consumer shall see a complaint (sworm for AR, FL, IN, MS, SC, TX, WA, signed only CA, ID, ND, SO) along with the required sing see (where applicable) with the Commissions (Director) Secretary of

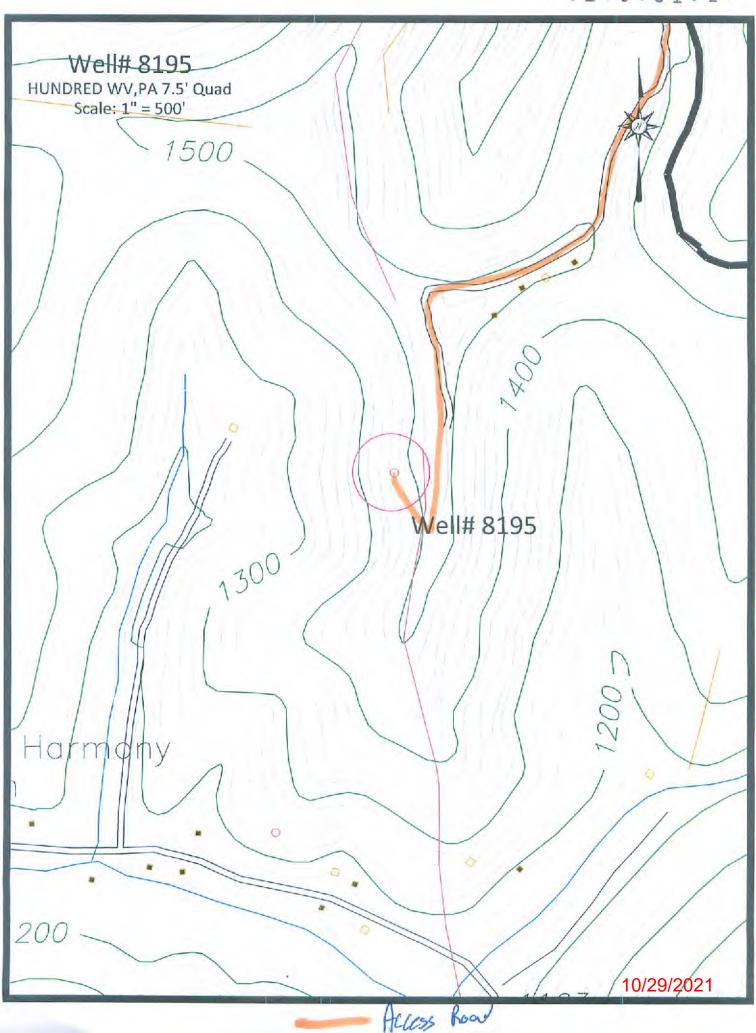
Contenting which to a companing sworm for AR, FL, IM, MS, SC, TX, WA, tigned only CA, ID, ND, SC) stong with the required ting lee (where applicable) with the Commission and Creation Secretary of Agricultura, Seed Commissioner FM, or Chief Agricultural Coloor within such time as to permit inspection of the crops, planta, or trees by the designated agency and the seedsman from whom the seed was purchased. A copy of the complaint shall be yout let the user by cartified or registered mail or an otherwise provided by state status.

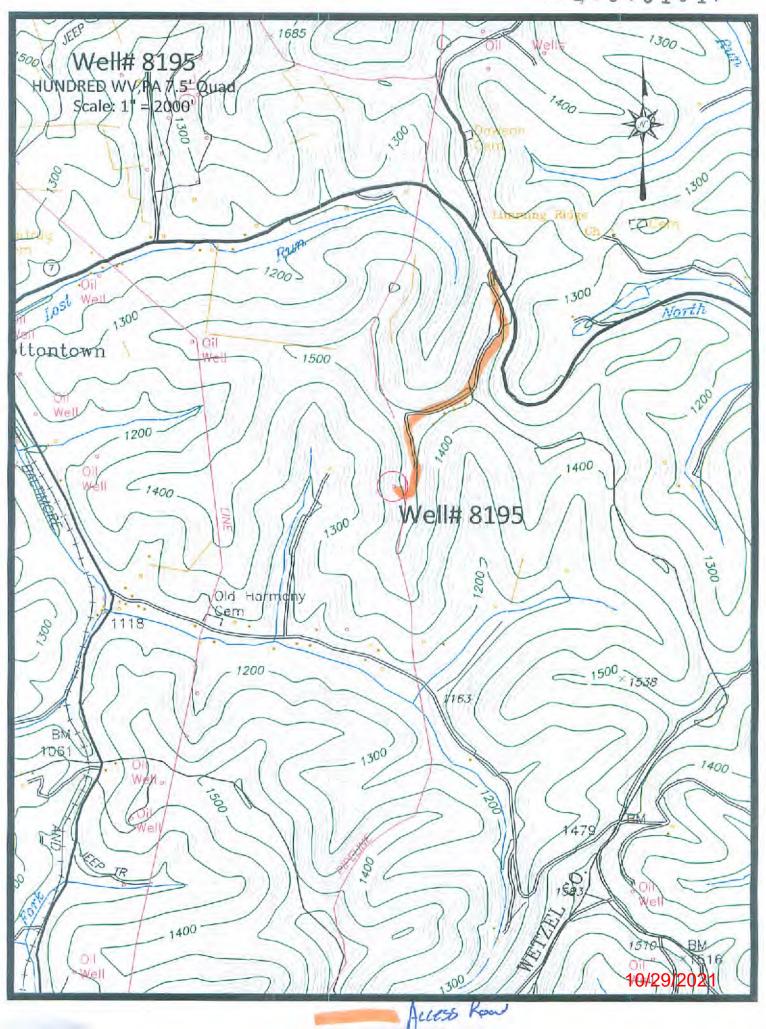
NOTICE TO BUYER WE WARRANT
THAT SEEDS WE SELL WILL CONFORM
TO THE LABEL DESCRIPTION REQUIRED
UNDER STATE AND REDERAL LAWS.
WITHIN RECOGNIZED TO LEPANCES. WE
MAKE NO WARRANTES. EOPHESSED
OF IMPLIED, OF MERCHANTABILITY.
HITNESS FOR PURPOSE, OR OTHERWISE,
WHICH WOULD EXTEND BEYOND SUCH
DESCRIPTIONS, AND IN JULY EVENT OUR
LIABILITY FOR BREACH OF ANY WARRANTY
OR COMPACT WITH RESPECT TO SUCH
SEED ISLANTED TO THE PURCHASE
PHICE OF SUCH SFEDS.

MIXTURE-COASTAL S	SEED 2015			711 588		
LOT NO: 7M 1000 CROP: .58 KIND ANNIEL RYEGRASS ORCHARGES CODITING MATERIAL PERENNIAL RYEGRASS	INERT: 1.56 VEED SEED: VARIETY HAGNIM POTOMAC	.26	ORG OR OR	PURE GERM 29.40 90.00 11.30 65.00 8.00 67.00	HARD . 20 . 20	DORM TEST .00 10/16 .00 11/16
CONTING MATERIAL TIMOTHY BURGS GOT TREFOIL CONTING MATERIAL LADING CLOVER CONTING MATERIAL CONTING MATERIAL	LINN NOT STATED CLIMAX NOT STATED SEMINOLE		OŘ CRN CRN OŘ	19.60 85.60 6.40 85.60 3.40 95.60 9.60 85.60 2.83 83.60	- 99 - 99 - 99 - 99 - 99 - 99 - 99 - 99	.00 10/166 .00 11/166 .00 11/166 .00 11/166 .00 11/166 .00 11/166 .00 11/166 .00 8/16

Memo Treatments

NOXIOUS NEEDS PER LB







'Hundred; WV,PA' Scale: 1" = 0.379Mi 610Mt 2,000Ft, 1 Mi = 2.640", 1 cm = 240Mt

NW/4 MANNINGTON 15' QUADRANGLE N3937.5 — W8022.5/7.5



West Virginia Department of Environmental Protection Office of Oil and Gas

WELL LOCATION FORM: GPS 47-103-73498 _____ WELL NO.: 8195 E. LITMAN FARM NAME: RESPONSIBLE PARTY NAME: WEST VIRGINIA LAND RESOURCES INC. COUNTY: WETZEL ___ DISTRICT: CHURCH QUADRANGLE: HUNDRED W.VA,PA SURFACE OWNER: WILLIAM E. LEMLEY ROYALTY OWNER: UTM GPS NORTHING: 4,389,308 m 551,055 m GPS ELEVATION: UTM GPS EASTING: The Responsible Party named above has chosen to submit GPS coordinates in lieu of preparing a new well location plat for a plugging permit or assigned API number on the above well. The Office of Oil and Gas will not accept GPS coordinates that do not meet

Datum: NAD 1983, Zone: 17 North, Coordinate Units: meters, Altitude: height above mean sea level (MSL) – meters.
 Accuracy to Datum – 3.05 meters

2. Accuracy to Datum – 3.05 meters
3. Data Collection Method:
Survey grade GPS ___: Post Processed Differential ___

Real-Time Differential ___

Mapping Grade GPS ___: Post Processed Differential ___

X: Post Processed Differential ___

X = RECEIVED Office of Oil and Gas SEP 2 8 2021

WW Department of Environmental Protection

4. Letter size copy of the topography map showing the well location. I the undersigned, hereby certify this data is correct to the best of my knowledge and belief and shows all the information required by law and the regulations issued and prescribed by the Office of Order Green Green Corrections.

Real-Time Differential

presented the office of	Professional Surveyor	AUGUST 24, 2021
Signature	Title	Date



Stansberry, Wade A <wade.a.stansberry@wv.gov>

Plugging Vertical Well Work Permit (API: 47-103-03464)

1 message

Stansberry, Wade A <wade.a.stansberry@wv.gov>

Tue, Oct 26, 2021 at 9:51 AM

To: Jay Hores <iayhores@coalsource.com>, David Roddy <davidroddy@coalsource.com>, "Harris, Bryan O" <bryan.o.harris@wv.gov>, Scott Lemley <slemley@wvassessor.com>

I have attached a copy of the newly issued well permit, "8195". This will serve as your copy.

If you have any questions, then please contact us here at the Office of Oil and Gas.

Thank you,

Wade A. Stansberry

Environmental Resource Specialist 3

West Virginia Department of Environmental Protection

Office of Oil & Gas

601 57th St. SE

Charleston, WV 25304

(304) 926-0499 ext. 41115

(304) 926-0452 fax

Wade.A.Stansberry@wv.gov

2 attachments



