

west virginia department of environmental protection

Office of Oil and Gas 601 57th Street, S.E. Charleston, WV 25304 (304) 926-0450 fax: (304) 926-0452

Harold D. Ward, Cabinet Secretary www.dep.wv.gov

Thursday, October 20, 2022 PERMIT MODIFICATION APPROVAL Horizontal 6A / New Drill

TUG HILL OPERATING, LLC 380 SOUTHPOINTE BOULEVARD, PLAZA II SUITE 200 CANONSBURG, PA 15317

Re: Permit Modification Approval for ELMER N-16HU

47-103-03504-00-00

Extend Lateral, Horizontal Leg Length to 10976.63'. Total Measured Depth to 23525'. Updated Lease Chain

TUG HILL OPERATING, LLC

The Office of Oil and Gas has reviewed the attached permit modification for the above referenced permit. The attached modification has been approved and well work may begin. Please be reminded that the oil and gas inspector is to be notified twenty-four (24) hours before permitted well work is commenced.

If there are any questions, please feel free to contact me at (304) 926-0450.

Operator's Well Number: ELMER N-16HU

Farm Name: ELNORA TUTTLE

U.S. WELL NUMBER: 47-103-03504-00-00

Horizontal 6A New Drill

Date Modification Issued: 10/20/2022

Promoting a healthy environment.



west virginia department of environmental protection

Oil and Gas Conservation Commission 601 57th Street SE, Charleston, WV 25304 304-414-1239

Randall M. Albert, Chairman dep.wv.gov

October 12, 2022

Department of Environmental Protection Office of Oil and Gas Charleston, WV 25304

RE: Application for Deep Well Permit – API #47-103-03504

COMPANY: Tug Hill Operating, LLC

FARM: <u>Elnora Tuttle</u> <u>Elmer N-16HU</u> Modification

COUNTY: Wetzel DISTRICT: Proctor QUAD: Wileyville

The deep well review of the application for the above company is **Approved to drill to Trenton for Point Pleasant completion.** Pooling Docket 308-312

The applicant has complied with the provision of Chapter 22C-9, of the Code of West Virginia, nineteen hundred and thirty-one (1931), as amended, Oil and Gas Conservation Commission as follows:

- 1. Comments to Notice of Deviation filed? Yes, but withdrawn.
- Provided a certified copy of duly acknowledged and recorded consent and easement form from all surface owners? Yes
- 3. Provided a tabulation of all deep wells within one mile of the proposed location, including the API number of all deep wells: **yes
- 4. Provided a plat showing that the productive interval of the well meets the requirements of the Rules of the Commission W. Va. C.S.R. § 39-1-4.2.

Sincerely,

Susan Rose Administrator

^{**}Elmer N-18HU 47-103-03467; Elmer N-17HU 47-103-03505; Elmer N-15HU 47-103-03503; Elmer N-14HU 47-103-03502; Burch Ridge S-6HU 47-051-02193; Burch Ridge S-7HU 47-051-02194; McMasters S-16HU 47-051-02337; McMasters S-17HU 47-051-02338; McMasters S-18HU 47-051-02339; McMasters S-19HU 47-051-02340; Hillrock S-12HU 47-051-02272; Hillrock S-13HU 47-051-02273; Hillrock S-14HU 47-051-02262; Hillrock S-15HU 47-051-02263; Simms U-5H 47-051-0731

| API NO. 47-103 | _ 03504 | |
|----------------|-----------|--------------|
| OPERATOR W | ELL NO. | Elmer N-16HU |
| Well Pad Na | me: Elmer | |

STATE OF WEST VIRGINIA DEPARTMENT OF ENVIRONMENTAL PROTECTION, OFFICE OF OIL AND GAS WELL WORK PERMIT APPLICATION

| 1) Well Operator: Tu | ug Hill Operating, LLC | 494510851 | Wetzel | Proctor | Wileyville 7.5' |
|-----------------------------|---|------------------------|------------------|----------------|--|
| A STATE NAVIGABLE I | | Operator ID | County | District | Quadrangle |
| 2) Operator's Well N | umber: Elmer N-16HU | Well P | ad Name: Elr | ner | |
| 3) Farm Name/Surfac | ce Owner: Elnora Tuttle | Public Ro | ad Access: F | Proctor Creek | k Road |
| 4) Elevation, current | ground: 1,308.88' | Elevation, propose | d post-constru | ction: 1,276 | 5.50' |
| 5) Well Type (a) G Other | | Un | derground Sto | orage | |
| (b)If | Gas Shallow Horizontal X | Deep | X | | 058340 |
| 6) Existing Pad: Yes | | * | | | \$25000 |
| | ormation(s), Depth(s), An arget formation at a depth of 1 | | | | |
| 8) Proposed Total Ve | ertical Depth: 11,946' | | | | |
| 9) Formation at Total | Vertical Depth: Trento | on | | | |
| 10) Proposed Total M | Measured Depth: 23,528 | 5' | | | |
| 11) Proposed Horizon | ntal Leg Length: 10,976 | 6.63' | | | |
| 12) Approximate Fres | sh Water Strata Depths: | 70; 1,009' | | | |
| | nine Fresh Water Depths twater Depths: _1,645' | Based on the depth | of Pittsburgh Co | al seam, per W | VGES mapping contours |
| 15) Approximate Coa | al Seam Depths: Sewick | ley Coal - 909' and | Pittsburgh C | Coal - 1,003' | 77 |
| 16) Approximate Dep | oth to Possible Void (coal | l mine, karst, other): | None antici | pated | |
| | rell location contain coal sadjacent to an active min | | | No X | |
| (a) If Yes, provide M | Mine Info: Name: | | | | |
| | Depth: | | | | RECEIVED Office of Oil and Ges |
| | Seam: | | | | AUG 1 9 2022 |
| | Owner: | | | E | WV Department of nvironmental Protection |

| PI NO. 47- 103 - 03504 | PI | NO. | 47- | 103 | | 03504 |
|------------------------|----|-----|-----|-----|--|-------|
|------------------------|----|-----|-----|-----|--|-------|

OPERATOR WELL NO. Elmer N-16HU
Well Pad Name: Elmer

18)

CASING AND TUBING PROGRAM

| ТҮРЕ | Size (in) | New or Used | Grade | Weight per ft. (lb/ft) | FOOTAGE: For Drilling (ft) | INTERVALS: Left in Well (ft) | CEMENT: Fill-up (Cu. Ft.)/CTS |
|------------------|--------------|-------------------|--------|------------------------|-------------------------------|------------------------------------|-------------------------------------|
| Conductor | 30" | NEW | BW | BW | 120' | 120' | 259ft^3(CTS) |
| Fresh Water/Coal | 20" | NEW | J55 | 106.5# | 1,125' | 1,125' | 1,802ft^3(CTS) |
| Intermediate 1 | 13 3/8" | NEW | J55 | 54.5# | 2,950' | 2,950' | 2,079ft^3(CTS) |
| Intermediate 2 | 9 5/8" | NEW | HPP110 | 47# | 10,905' | 10,905' | 3,562ft^3(CTS) |
| Production | 5 1/2" | NEW | P110 | 23# | 23,525' | 23,525' | 5,575ft^3(CTS) |
| Tubing | 2 7/8" | NEW | P110 | 6.5# | | 11,191' | |
| Liners | | | | | | | |

Tenut I Layrolds 7-28-22

| TYPE | Size (in) | Wellbore Diameter (in) | Wall Thickness (in) | Burst Pressure (psi) | Anticipated Max. Internal Pressure (psi) | Cement Type | <u>Cement</u> <u>Yield</u> (cu. ft./k) |
|--------------|-----------|---------------------------|---------------------------|----------------------|--|----------------|--|
| Conductor | 30" | 36" | 1.0 | 2,333 | 1,866 | CLASS A | 1.2 |
| Fresh Water | 20" | 26" | .5 | 2,410 | 1,928 | SEE #24 | 1.2 |
| Coal | 13 3/8" | 17 1/2" | .38 | 2,740 | 2,192 | SEE #24 | 1.2 |
| Intermediate | 9 5/8" | 12 1/4" | .472 | 10,730 | 6,968 | SEE #24 | 1.33 |
| Production | 5 1/2" | 8 1/2" | .415 | 16,510 | 13,208 | SEE #24 | 1.17/1.19 |
| Tubing | 2 7/8" | | | 14,530 | 11,624 | | |
| Liners | 1 1 | | | | | | |

PACKERS

| Kind: | N/A | |
|-------------|-----|--|
| Sizes: | N/A | |
| Depths Set: | N/A | |

| API NO. 47- 103 | - 03504 |
|-----------------|-----------------------|
| OPERATOR W | /ELL NO. Elmer N-16HU |
| Well Pad Nar | ne: Elmer |

| 19) | Describe 1 | proposed we | ll work. | including | the di | rilling and | plugging | back of | any pilot hole: |
|-------|------------|-------------|---------------|-----------|----------|-------------|----------|---------|-----------------|
| * / / | | proposed me | 11 11 0 1 1 1 | , | 5 | | r0 | | J 1 |

Drill through the Point Pleasant and TD Pilot Hole 150' into the Trenton. Log vertical section and run a solid cement plug back to proposed KOP(10,691'). Drill curve and lateral per proposed well plan, run and cement production casing. Perform CBL from 60 deg to surface, make cleanout run, and stimulate.

20) Describe fracturing/stimulating methods in detail, including anticipated max pressure and max rate:

Well to be completed with approximately 27,500,000 lb. proppant and 500,000 bbl of water. Max rate = 80bpm; max psi = 9,000#.

- 21) Total Area to be disturbed, including roads, stockpile area, pits, etc., (acres): 26.11 acres
- 22) Area to be disturbed for well pad only, less access road (acres): 7.63 acres

23) Describe centralizer placement for each casing string:

Will run 3 centralizers on surface casing at equal distance. Intermediate strings will have 1 centralizer every other joint. Production casing will have one centralizer every other joint in lateral, one centralizer every joint through curve, one centralizer every other joint to surface.

24) Describe all cement additives associated with each cement type:

Sfc - Premium NE-1 + 2% CaCl; Int1 - Premium NE-1 + 1.5% CaCL + Flake; Int2 - Lead: Premium NE-1 + 5% BA-90 + .85% R-3 + 3% KCl + .75 gals/100sk FP-13L + 1% MPA-170 Tail: Premium NE-1 + .1% R-3 + 5% KCl + 1% CD-32 + .4% FL-52 + .2% ASA-301 + .6% Sodium Metasilicate; Kick Plug - Class H Cement + 1% CD-32 + .7% Sodium Metasilicate + .1% R-3 + .75 gal/100sk FP-13L; Prod - Lead: 50:50 (Poz:Class H) + .3% R-3 + .3% MPA-250 + .75 gal/100sk FP-13L Tail: 25:75 (Poz:Class H) + .3% R-3 + .3% MPA-250 + .375 gal/100sk FP-13L

25) Proposed borehole conditioning procedures:

Will circulate a minimum of 3 hours at TD, short trip to curve, circulate bottoms up, check for flow, POOH

*Note: Attach additional sheets as needed.



30° Csg @ 120' TVD 120' TVD 1,125' TVD

13 3/8" Csg ⊚ 2,950' MD / 2,950' TVD

9 S/8" Csg @ 10,905' MD / 10,533' TVD

KOP @ 10,691' ft MD

Pilot Hole

PH TD @

11,946

WELL NAME: Elmer N-16HU STATE: wv COUNTY: Wetzel DISTRICT: Proctor DF Elev: 1,277 1,277 GL Elev: 23,525 TH Latitude: 39.69393577 TH Longitude: -80.73752767 BH Latitude: 39.718562 -80.754829 BH Longitude:

| Formation | Depth TVD | |
|---------------------|-----------|--|
| Deepest Fresh Water | 1,009 | |
| Sewickley Coal | 909' | |
| Pittsburgh Coal | 1,003" | |
| Big Lime | 2,178 | |
| Berea | 2,821 | |
| Tully | 6,733 | |
| Marcellus | 6,814" | |
| Onondaga | 6,864' | |
| Salina | 7,451 | |
| Lockport | 8,598 | |
| Utica | 11,433' | |
| Point Pleasant | 11,677' | |
| Landing Depth | 11,727 | |
| Trenton | 11,796' | |
| Pilot Hole TD | 11,946 | |

| CASING SUMMARY | | | | | | | | | |
|----------------|----------------|---------------|------------|-------------|----------------|--------|---------------|--|--|
| Туре | Hole Size (in) | Csg Size (in) | Depth (MD) | Depth (TVD) | Weight (lb/ft) | Grade | Top of Cement | | |
| Conductor | 36 | 30 | 120' | 120' | BW | BW | Surface | | |
| Surface | 26 | 20 | 1,125' | 1,125' | 106.5 | J55 | Surface | | |
| Intermediate 1 | 17 1/2 | 13 3/8 | 2,950' | 2,950' | 54.5 | JSS | Surface | | |
| Intermediate 2 | 12 1/4 | 9 5/8 | 10,905' | 10,533' | 47 | HPP110 | Surface | | |
| Production | 8 1/2 | 5 1/2 | 23,525' | 11,535' | 23 | HCP110 | Surface | | |

| CEMENT SUMMARY | | | | | DRILLING DETAILS |
|----------------|-------|-------|---------------|------------|---|
| Туре | Sacks | Class | Density (ppg) | Fluid Type | Centralizer Notes |
| Conductor | 338 | A | 15.6 | Air | None |
| Surface | 1,943 | A | 15.6 | Air | 3 Centralizers at equal distance |
| Intermediate 1 | 2,253 | A | 15.6 | Air | 1 Centralizer every other joint |
| Intermediate 2 | 3,239 | А | 14.5 | Air | 1 Centralizer every other joint |
| Production | 5,697 | A | 16.5 | Air / SOBM | 1 every other joint in lateral; 1 per joint in curve; 1 every other join to surface |

Landing Point @ 12,551' MD / 11,727' TVD

PH TVD = 150' below Trenton Top

Lateral TD @ 23,525' ft MD

11,535 ft TVD



Tug Hill Operating, LLC Casing and Cement Program

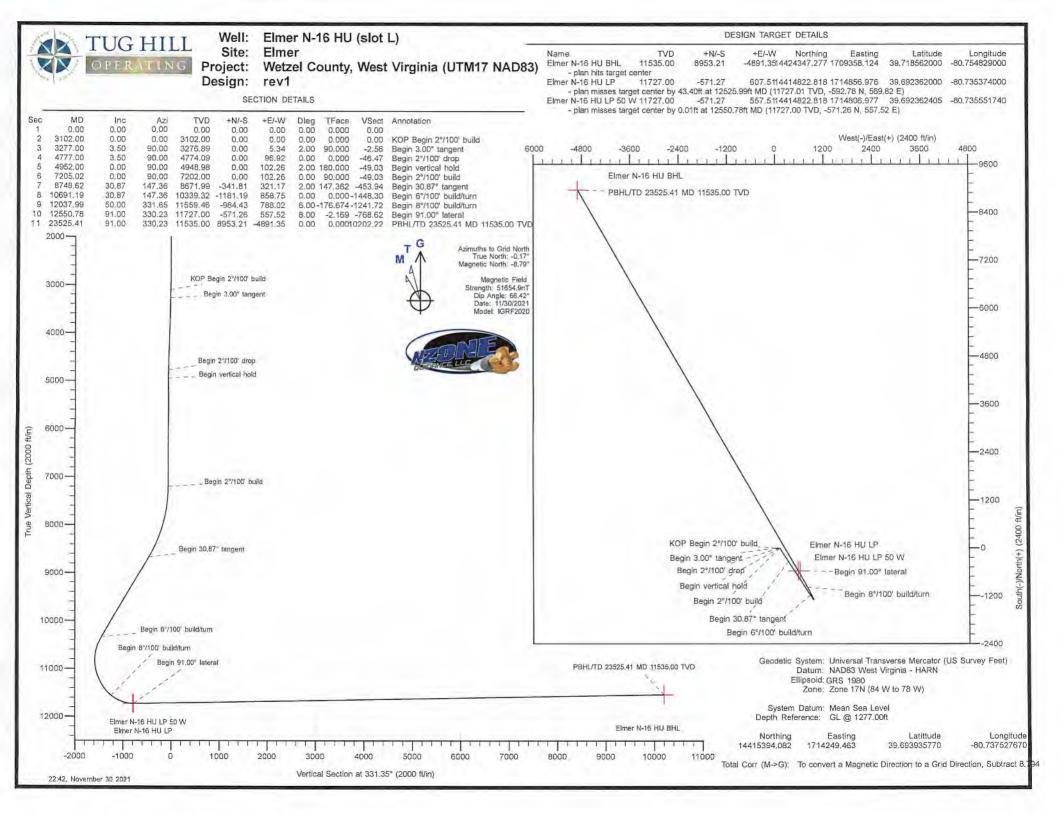
Elmer N-16HU

Casing

| | String | Grade | Bit Size | Depth (Measured) | Cement Fill Up |
|----------------|---------|--------|----------|------------------|----------------|
| Conductor | 30" | BW | 36" | 120' | CTS |
| Surface | 20" | J55 | 26" | 1,125' | CTS |
| Intermediate 1 | 13 3/8" | J55 | 17 1/2" | 2,950' | CTS |
| Intermediate 2 | 9 5/8" | HPP110 | 12 1/4" | 10,905' | CTS |
| Production | 5 1/2" | HCP110 | 8 1/2" | 23,525' | CTS |

Cement

| Conductor: | Premium NE-1 + 2% bwoc CaC12 + 46.5% Fresh Water – Conductor Cement mixed at 15.6 ppg, Y=1.2 |
|-----------------|---|
| Surface: | Premium NE-1 + 2% bwoc CaC12 + 46.5% Fresh Water – Surface Cement mixed at 15.6 ppg, Y=1.2 |
| Intermediate 1: | Premium NE-1 + 1% bwoc CaC12 + 46.5% Fresh Water – Intermediate Cement mixed at 15.6 ppg, Y=1.2 |
| Intermediate 2: | Premium NE-1 + 1% bwoc CaC12 + 46.5% Fresh Water – Intermediate Cement mixed at 14.5 ppg, Y=1.35 |
| Kick Off Plug: | Class H Cement + 1% CD-32 + .7% Sodium Metasilicate + .1% R-3 + .75 gal/100sk FP-13L - KOP Plug |
| Production: | 50:50 Poz: Premium NE-1 + .1% bwoc ASA-301 + 60lb/sk ASCA-1 + .35% bwoc BA-10A + .25% bwoc MPA-170, 44 lb sack + .5% bwoc R-3 + .75 gals/100sk FP-13L $-$ Production Cement mixed at 16.5 ppg, Y = 1.03 |





Database: Company: DB Dec2220 v16 Tug Hill Operating LLC

Project:

Wetzel County, West Virginia (UTM17 NAD83)

Site:

Well:

Elmer N-16 HU (slot L)

Wellbore:

Design:

Original Hole

rev1

Local Co-ordinate Reference:

TVD Reference: MD Reference:

North Reference:

Survey Calculation Method:

Well Elmer N-16 HU (slot L)

GL @ 1277.00ft GL @ 1277.00ft

Grid

Minimum Curvature

Project

Wetzel County, West Virginia (UTM17 NAD83)

Map System: Geo Datum:

Universal Transverse Mercator (US Survey Feet)

NAD83 West Virginia - HARN

Map Zone:

System Datum:

Mean Sea Level

Zone 17N (84 W to 78 W)

Site

Elmer

Site Position: From:

Lat/Long

Northing: Easting:

14,415,313.835 usft 1,714,207.744 usft

Latitude: Longitude: 39.693715720

0.00 ft

Slot Radius:

13-3/16 "

-80.737676810

Position Uncertainty:

Well Well Position Elmer N-16 HU (slot L)

+N/-S +E/-W

IGRF2020

0.00 ft Northing: 0,00 ft

Easting:

14,415,394.082 usft 1,714,249,462 usft

Latitude: Longitude:

39.693935770 -80.737527670

Position Uncertainty

Wellhead Elevation:

11/30/2021

ft

Ground Level:

1,277.00 ft

Grid Convergence:

Wellbore

Original Hole

Magnetics

Model Name

rev1

Sample Date

0.00 ft

Declination (°) -8.626 Dip Angle (°)

Field Strength (nT) 66,424 51,654.86130262

Design

Audit Notes:

Version:

1

Phase:

PLAN

Tie On Depth:

0.00

Vertical Section:

Depth From (TVD) (ft) 0.00

+N/-S (ft) 0.00

+E/-W (ft) 0.00

Direction (°)

331.35

Plan Survey Tool Program

0.00

Date

Depth From (ft)

Depth To (ft) Survey (Wellbore)

23,525.41 rev1 (Original Hole)

Tool Name

Remarks



Database:

DB_Dec2220_v16

Company:

Tug Hill Operating LLC

Project:

Wetzel County, West Virginia (UTM17 NAD83)

Site:

Elmer N-16 HU (slot L) Well: Original Hole Wellbore:

Design:

rev1

Local Co-ordinate Reference: TVD Reference:

MD Reference: North Reference:

Survey Calculation Method:

Well Elmer N-16 HU (slot L)

GL @ 1277.00ft GL @ 1277.00ft

Grid

| Measured Depth (ft) | Inclination (°) | Azimuth | Vertical Depth (ft) | +N/-S (ft) | +E/-W (ft) | Dogleg Rate (°/100ft) | Build Rate (°/100ft) | Turn Rate (°/100ft) | TFO (°) | Target |
|---------------------|-----------------|---------|---------------------------|---------------|---------------|-----------------------------|----------------------------|---------------------------|----------|------------------|
| 0.00 | 0.00 | 0.00 | 0.00 | 0.00 | 0.00 | 0.00 | 0.00 | 0.00 | 0.000 | |
| 3,102.00 | 0.00 | 0.00 | 3,102.00 | 0.00 | 0.00 | 0.00 | 0.00 | 0.00 | 0.000 | |
| 3,277.00 | 3.50 | 90.00 | 3,276.89 | 0.00 | 5.34 | 2.00 | 2.00 | 0.00 | 90.000 | |
| 4,777.00 | 3.50 | 90.00 | 4,774.09 | 0.00 | 96.92 | 0.00 | 0.00 | 0.00 | 0.000 | |
| 4,952.00 | 0.00 | 90.00 | 4,948.98 | 0.00 | 102.26 | 2.00 | -2.00 | 0.00 | 180.000 | |
| 7,205.02 | 0.00 | 90.00 | 7,202.00 | 0.00 | 102.26 | 0.00 | 0.00 | 0.00 | 90.000 | |
| 8,748.62 | 30.87 | 147.36 | 8,671.99 | -341.81 | 321.17 | 2.00 | 2.00 | 0.00 | 147.362 | |
| 10,691.19 | 30.87 | 147.36 | 10,339.32 | -1,181.19 | 858.75 | 0.00 | 0.00 | 0.00 | 0.000 | |
| 12,037.99 | 50.00 | 331.65 | 11,559.46 | -984.43 | 788.02 | 6.00 | 1.42 | -13.05 | -176.674 | |
| 12,550,78 | 91.00 | 330.23 | 11,727.00 | -571.26 | 557.52 | 8.00 | 8,00 | -0.28 | -2.169 | |
| 23,525.41 | 91.00 | 330.23 | 11,535.00 | 8,953.21 | -4,891.35 | 0.00 | 0.00 | 0.00 | 0.000 | Elmer N-16 HU BH |



Database: Company: DB_Dec2220_v16

Project:

Tug Hill Operating LLC Wetzel County, West Virginia (UTM17 NAD83)

Site:

Well:

Elmer N-16 HU (slot L)

Wellbore:

Original Hole

Design: rev1 Local Co-ordinate Reference:

TVD Reference: MD Reference: North Reference:

Survey Calculation Method:

Well Elmer N-16 HU (slot L)

GL @ 1277.00ft GL @ 1277,00ft

Grid

| ned Survey | | | | | | | | | |
|---------------------------|-----------------|---------|---------------------------|---------------|---------------|---------------------------|--------------------------|--------------|-------------|
| Measured Depth (ft) | Inclination (°) | Azimuth | Vertical Depth (ft) | +N/-S (ft) | +E/-W (ft) | Map Northing (usft) | Map Easting (usft) | Latitude | Longitude |
| 0.00 | 0.00 | 0.00 | 0,00 | 0,00 | 0.00 | 14,415,394.082 | 1,714,249,462 | 39.693935770 | -80.7375276 |
| 100.00 | 0.00 | 0.00 | 100.00 | 0.00 | 0,00 | 14,415,394.082 | 1,714,249.462 | 39.693935770 | -80,737527 |
| 200.00 | 0.00 | 0.00 | 200.00 | 0.00 | 0.00 | 14,415,394.082 | 1,714,249,462 | 39.693935770 | -80.737527 |
| 300.00 | 0.00 | 0.00 | 300.00 | 0.00 | 0.00 | 14,415,394.082 | 1,714,249.462 | 39.693935770 | -80.737527 |
| 400.00 | 0,00 | 0.00 | 400.00 | 0.00 | 0,00 | 14,415,394.082 | 1,714,249.462 | 39,693935770 | -80,737527 |
| 500.00 | 0.00 | 0.00 | 500.00 | 0.00 | 0.00 | 14,415,394.082 | 1,714,249.462 | 39.693935770 | -80,737527 |
| 600.00 | 0.00 | 0.00 | 600.00 | 0.00 | 0.00 | 14,415,394.082 | 1,714,249.462 | 39.693935770 | -80.737527 |
| 700.00 | 0.00 | 0.00 | 700.00 | 0.00 | 0.00 | 14,415,394.082 | 1,714,249.462 | 39.693935770 | -80.737527 |
| 800.00 | 0,00 | 0.00 | 800.00 | 0.00 | 0.00 | 14,415,394.082 | 1,714,249.462 | 39.693935770 | -80,737527 |
| 900.00 | 0.00 | 0,00 | 900.00 | 0.00 | 0.00 | 14,415,394.082 | 1,714,249.462 | 39.693935770 | -80.737527 |
| 1,000.00 | 0.00 | 0.00 | 1,000.00 | 0.00 | 0.00 | 14,415,394.082 | 1,714,249,462 | 39.693935770 | -80.737527 |
| 1,100.00 | 0.00 | 0.00 | 1,100.00 | 0.00 | 0.00 | 14,415,394.082 | 1,714,249.462 | 39.693935770 | -80.737527 |
| 1,200.00 | 0.00 | 0.00 | 1,200.00 | 0.00 | 0.00 | 14,415,394.082 | 1,714,249.462 | 39.693935770 | -80.737527 |
| 1,300.00 | 0,00 | 0.00 | 1,300.00 | 0.00 | 0.00 | 14,415,394.082 | 1,714,249.462 | 39.693935770 | -80.737527 |
| 1,400.00 | 0.00 | 0.00 | 1,400.00 | 0.00 | 0.00 | 14,415,394.082 | 1,714,249,462 | 39.693935770 | -80,737527 |
| 1,500.00 | 0.00 | 0.00 | 1,500.00 | 0.00 | 0.00 | 14,415,394.082 | 1,714,249.462 | 39.693935770 | -80.737527 |
| 1,600.00 | 0.00 | 0.00 | 1,600.00 | 0.00 | 0.00 | 14,415,394.082 | 1,714,249.462 | 39.693935770 | -80.737527 |
| 1,700.00 | 0.00 | 0.00 | 1,700.00 | 0.00 | 0.00 | 14,415,394.082 | 1,714,249,462 | 39.693935770 | -80,737527 |
| 1,800.00 | 0.00 | 0.00 | 1,800.00 | 0.00 | 0,00 | 14,415,394.082 | 1,714,249.462 | 39.693935770 | -80.737527 |
| 1,900.00 | 0.00 | 0.00 | 1,900.00 | 0.00 | 0.00 | 14,415,394.082 | 1,714,249.462 | 39,693935770 | -80.73752 |
| 2,000.00 | 0.00 | 0.00 | 2,000.00 | 0.00 | 0.00 | 14,415,394.082 | 1,714,249,462 | 39.693935770 | -80,737527 |
| 2,100.00 | 0.00 | 0.00 | 2,100.00 | 0.00 | 0.00 | 14,415,394.082 | 1,714,249.462 | 39.693935770 | -80.737527 |
| 2,200.00 | 0.00 | 0.00 | 2,200.00 | 0.00 | 0.00 | 14,415,394.082 | 1,714,249.462 | 39,693935770 | -80.737527 |
| 2,300.00 | 0.00 | 0.00 | 2,300.00 | 0.00 | 0.00 | 14,415,394.082 | 1,714,249,462 | 39,693935770 | -80.737527 |
| 2,400.00 | 0.00 | 0.00 | 2,400.00 | 0.00 | 0.00 | 14,415,394.082 | 1,714,249.462 | 39,693935770 | -80.737527 |
| 2,500.00 | 0.00 | 0.00 | 2,500.00 | 0.00 | 0.00 | 14,415,394.082 | 1,714,249.462 | 39.693935770 | -80,737527 |
| 2,600,00 | 0.00 | 0.00 | 2,600.00 | 0.00 | 0.00 | 14,415,394,082 | 1,714,249.462 | 39.693935770 | -80.737527 |
| 2,700,00 | 0.00 | 0.00 | 2,700.00 | 0.00 | 0.00 | 14,415,394.082 | 1,714,249.462 | 39.693935770 | -80.737527 |
| 2,800.00 | 0.00 | 0.00 | 2,800.00 | 0.00 | 0.00 | 14,415,394.082 | 1,714,249.462 | 39,693935770 | -80.737527 |
| 2,900.00 | 0.00 | 0.00 | 2,900.00 | 0.00 | 0.00 | 14,415,394.082 | 1,714,249,462 | 39.693935770 | -80,737527 |
| 3,000.00 | 0.00 | 0.00 | 3,000.00 | 0.00 | 0.00 | 14,415,394.082 | 1,714,249.462 | 39.693935770 | -80.737527 |
| 3,102.00 | 0.00 | 0.00 | 3,102.00 | 0.00 | 0.00 | 14,415,394.082 | 1,714,249.462 | 39.693935770 | -80.737527 |
| KOP Beg | in 2°/100' bui | ld | | | | | | | |
| 3,200.00 | 1.96 | 90.00 | 3,199.98 | 0.00 | 1.68 | 14,415,394.082 | 1,714,251.138 | 39.693935756 | -80.73752 |
| 3,277.00 | 3.50 | 90.00 | 3,276.89 | 0.00 | 5.34 | 14,415,394.082 | 1,714,254.806 | 39,693935727 | -80.737508 |
| Begin 3.0 | 00° tangent | | | | | | | | |
| 3,300.00 | 3.50 | 90.00 | 3,299.85 | 0,00 | 6.75 | 14,415,394.082 | 1,714,256.210 | 39,693935715 | -80.737503 |
| 3,400.00 | 3.50 | 90.00 | 3,399.66 | 0.00 | 12.85 | 14,415,394.082 | 1,714,262,315 | 39.693935666 | -80.737481 |
| 3,500.00 | 3.50 | 90.00 | 3,499.48 | 0.00 | 18.96 | 14,415,394.082 | 1,714,268.420 | 39.693935617 | -80.737460 |
| 3,600.00 | 3.50 | 90.00 | 3,599.29 | 0.00 | 25.06 | 14,415,394.082 | 1,714,274.524 | 39.693935568 | -80.737438 |
| 3,700.00 | 3.50 | 90.00 | 3,699.10 | 0.00 | 31.17 | 14,415,394.082 | 1,714,280.629 | 39.693935519 | -80.737416 |
| 3,800.00 | 3.50 | 90.00 | 3,798.92 | 0.00 | 37.27 | 14,415,394.082 | 1,714,286.734 | 39.693935470 | -80.737395 |
| 3,900.00 | 3.50 | 90.00 | 3,898.73 | 0.00 | 43.38 | 14,415,394.082 | 1,714,292.839 | 39.693935421 | -80.737373 |
| 4,000.00 | 3.50 | 90.00 | 3,998,54 | 0.00 | 49.48 | 14,415,394.082 | 1,714,298.944 | 39.693935372 | -80.737351 |
| 4,100.00 | 3,50 | 90,00 | 4,098.36 | 0.00 | 55.59 | 14,415,394.082 | 1,714,305.049 | 39.693935323 | -80.737330 |
| 4,200.00 | 3,50 | 90.00 | 4,198.17 | 0.00 | 61.69 | 14,415,394.082 | 1,714,311.154 | 39.693935274 | -80.737308 |
| 4,300.00 | 3.50 | 90.00 | 4,297.98 | 0.00 | 67.80 | 14,415,394.082 | 1,714,317.258 | 39.693935225 | -80.737286 |
| 4,400.00 | 3.50 | 90.00 | 4,397.80 | 0.00 | 73.90 | 14,415,394.082 | 1,714,323.363 | 39.693935176 | -80.737264 |
| 4,500.00 | 3.50 | 90,00 | 4,497.61 | 0.00 | 80,01 | 14,415,394.082 | 1,714,329.468 | 39.693935126 | -80.737243 |
| 4,600.00 | 3.50 | 90.00 | 4,597.42 | 0.00 | 86.11 | 14,415,394.082 | 1,714,335.573 | 39,693935077 | -80.737221 |
| 4,700.00 | 3.50 | 90.00 | 4,697.24 | 0,00 | 92.22 | 14,415,394.082 | 1,714,341.678 | 39,693935028 | -80.737199 |
| 4,777.00 | 3.50 | 90.00 | 4,774.09 | 0,00 | 96.92 | 14,415,394.082 | 1,714,346.378 | 39.693934990 | -80.737183 |
| Begin 2°/ | 100' drop | | | | | | | | |
| 4,800.00 | 3.04 | 90.00 | 4,797.06 | 0.00 | 98.23 | 14,415,394,082 | 1,714,347.690 | 39.693934980 | -80,737178 |



Database:

DB_Dec2220_v16

Company: Project:

Tug Hill Operating LLC Wetzel County, West Virginia (UTM17 NAD83)

Site:

Elmer

Well:

Elmer N-16 HU (slot L)

Wellbore:

Original Hole

Design:

rev1

Local Co-ordinate Reference:

TVD Reference:

MD Reference: North Reference:

Survey Calculation Method:

Well Elmer N-16 HU (slot L)

GL@ 1277,00ft GL @ 1277.00ft

Grid

| Measured Depth (ft) | Inclination (°) | Azimuth | Vertical Depth (ft) | +N/-S (ft) | +E/-W (ft) | Map Northing (usft) | Map Easting (usft) | Latitude | Longitude |
|---------------------------|-----------------|---------|---------------------------|---------------|---------------|---------------------------|--------------------------|--------------|------------|
| 4,900.00 | 1.04 | 90.00 | 4,896.99 | 0.00 | 101.79 | 14,415,394.082 | 1,714,351.250 | 39.693934951 | -80.737165 |
| 4,952,00 | 0.00 | 90.00 | 4,948.98 | 0.00 | 102.26 | 14,415,394.082 | 1,714,351.722 | 39.693934947 | -80.737164 |
| Begin ve | rtical hold | | | | | | | | |
| 5,000.00 | 0.00 | 0.00 | 4,996.98 | 0.00 | 102.26 | 14,415,394.082 | 1,714,351.722 | 39.693934947 | -80.73716 |
| 5,100.00 | 0.00 | 0.00 | 5,096.98 | 0.00 | 102.26 | 14,415,394.082 | 1,714,351.722 | 39,693934947 | -80,73716 |
| 5,200,00 | 0.00 | 0.00 | 5,196.98 | 0.00 | 102.26 | 14,415,394.082 | 1,714,351,722 | 39.693934947 | -80.73716 |
| 5,300.00 | 0.00 | 0.00 | 5,296.98 | 0.00 | 102.26 | 14,415,394.082 | 1,714,351.722 | 39.693934947 | -80,73716 |
| 5,400.00 | 0.00 | 0.00 | 5,396.98 | 0.00 | 102.26 | 14,415,394.082 | 1,714,351.722 | 39.693934947 | -80.73716 |
| 5,500.00 | 0.00 | 0.00 | 5,496.98 | 0.00 | 102.26 | 14,415,394,082 | 1,714,351.722 | 39.693934947 | -80.73716 |
| 5,600.00 | 0.00 | 0.00 | 5,596.98 | 0.00 | 102.26 | 14,415,394.082 | 1,714,351,722 | 39.693934947 | -80.73716 |
| 5,700.00 | 0.00 | 0.00 | 5,696.98 | 0.00 | 102.26 | 14,415,394.082 | 1,714,351.722 | 39.693934947 | -80.73716 |
| 5,800.00 | 0.00 | 0.00 | 5,796.98 | 0.00 | 102.26 | 14,415,394.082 | 1,714,351.722 | 39.693934947 | -80.73716 |
| 5,900.00 | 0.00 | 0.00 | 5,896.98 | 0.00 | 102.26 | 14,415,394,082 | 1,714,351.722 | 39,693934947 | -80.73716 |
| 6,000.00 | 0.00 | 0.00 | 5,996.98 | 0.00 | 102.26 | 14,415,394.082 | 1,714,351,722 | 39,693934947 | -80.73716 |
| 6,100.00 | 0.00 | 0.00 | 6,096.98 | 0.00 | 102.26 | 14,415,394.082 | 1,714,351.722 | 39.693934947 | -80.73716 |
| 6,200.00 | 0.00 | 0,00 | 6,196.98 | 0.00 | 102.26 | 14,415,394.082 | 1,714,351.722 | 39,693934947 | -80.73716 |
| 6,300.00 | 0.00 | 0.00 | 6,296.98 | 0.00 | 102.26 | 14,415,394,082 | 1,714,351.722 | 39.693934947 | -80.73716 |
| 6,400.00 | 0.00 | 0.00 | 6,396,98 | 0.00 | 102.26 | 14,415,394,082 | 1,714,351.722 | 39.693934947 | -80,73716 |
| 6,500.00 | 0.00 | 0.00 | 6,496.98 | 0.00 | 102.26 | 14,415,394.082 | 1,714,351.722 | 39.693934947 | -80.73716 |
| 6,600.00 | 0.00 | 0.00 | 6,596.98 | 0.00 | 102.26 | 14,415,394.082 | 1,714,351.722 | 39.693934947 | -80.73716 |
| 6,700.00 | 0.00 | 0.00 | 6,696.98 | 0.00 | 102.26 | 14,415,394.082 | 1,714,351.722 | 39.693934947 | -80.73716 |
| 6,800.00 | 0.00 | 0.00 | 6,796.98 | 0.00 | 102.26 | 14,415,394.082 | 1,714,351.722 | 39.693934947 | -80.73716 |
| 6,900.00 | 0.00 | 0.00 | 6,896.98 | 0.00 | 102.26 | 14,415,394.082 | 1,714,351.722 | 39,693934947 | -80.73716 |
| 7,000.00 | 0.00 | 0.00 | 6,996.98 | 0.00 | 102.26 | 14,415,394.082 | 1,714,351.722 | 39.693934947 | -80.73716 |
| 7,100.00 | 0.00 | 0.00 | 7,096.98 | 0.00 | 102.26 | 14,415,394.082 | 1,714,351.722 | 39.693934947 | -80.73716 |
| 7,205,02 | 0.00 | 0.00 | 7,202.00 | 0.00 | 102.26 | 14,415,394,082 | 1,714,351.722 | 39,693934947 | -80.73716 |
| Begin 2° | /100' build | | | | | | | | |
| 7,300.00 | 1.90 | 147.36 | 7,296.97 | -1.33 | 103.11 | 14,415,392.757 | 1,714,352.571 | 39.693931299 | -80.73716 |
| 7,400.00 | 3.90 | 147.36 | 7,396.83 | -5.59 | 105.84 | 14,415,388.497 | 1,714,355.299 | 39.693919579 | -80,73715 |
| 7,500.00 | 5.90 | 147.36 | 7,496.46 | -12.78 | 110.44 | 14,415,381.305 | 1,714,359.905 | 39,693899790 | -80.73713 |
| 7,600.00 | 7.90 | 147.36 | 7,595.73 | -22.89 | 116.92 | 14,415,371.189 | 1,714,366.384 | 39.693871957 | -80.73711 |
| 7,700.00 | 9.90 | 147.36 | 7,694,53 | -35.92 | 125.26 | 14,415,358.162 | 1,714,374.727 | 39.693836113 | -80.73708 |
| 7,800.00 | 11.90 | 147,36 | 7,792.72 | -51.84 | 135.46 | 14,415,342.239 | 1,714,384,925 | 39.693792303 | -80.73704 |
| 7,900.00 | 13.90 | 147.36 | 7,890.19 | -70.64 | 147.50 | 14,415,323.441 | 1,714,396.964 | 39.693740580 | -80.73700 |
| 8,000.00 | 15.90 | 147.36 | 7,986.82 | -92.29 | 161.37 | 14,415,301.790 | 1,714,410.831 | 39.693681007 | -80.73695 |
| 8,100.00 | 17.90 | 147.36 | 8,082.50 | -116.77 | 177.05 | 14,415,277.311 | 1,714,426.508 | 39.693613656 | -80.73689 |
| 8,200.00 | 19.90 | 147.36 | 8,177.10 | -144.05 | 194.51 | 14,415,250.036 | 1,714,443.977 | 39.693538609 | -80,73683 |
| 8,300.00 | 21.90 | 147.36 | 8,270.52 | -174.09 | 213.75 | 14,415,219,997 | 1,714,463,215 | 39,693455958 | -80.73676 |
| 8,400.00 | 23.90 | 147.36 | 8,362.63 | -206.85 | 234.74 | 14,415,187.231 | 1,714,484.200 | 39.693365803 | -80.73669 |
| 8,500.00 | 25,90 | 147.36 | 8,453.33 | -242.30 | 257.44 | 14,415,151,778 | 1,714,506.906 | 39.693268255 | -80.73661 |
| 8,600.00 | 27.90 | 147.36 | 8,542.51 | -280.40 | 281.84 | 14,415,113.681 | 1,714,531,305 | 39.693163432 | -80.73652 |
| 8,700.00 | 29.90 | 147.36 | 8,630.05 | -321.10 | 307.91 | 14,415,072.987 | 1,714,557,368 | 39.693051462 | -80.736436 |
| 8,748.62 | 30.87 | 147.36 | 8,671.99 | -341.81 | 321.17 | 14,415,052.278 | 1,714,570.631 | 39,692994481 | -80,73638 |
| Begin 30 | .87° tangent | | | | | | | | |
| 8,800.00 | 30.87 | 147.36 | 8,716.09 | -364.01 | 335,39 | 14,415,030.076 | 1,714,584.850 | 39.692933394 | -80,73633 |
| 8,900.00 | 30.87 | 147.36 | 8,801.92 | -407.22 | 363.06 | 14,414,986.866 | 1,714,612.524 | 39.692814502 | -80.73624 |
| 9,000.00 | 30.87 | 147.36 | 8,887.75 | -450.43 | 390.74 | 14,414,943.656 | 1,714,640.198 | 39,692695611 | -80.736143 |
| 9,100.00 | 30.87 | 147.36 | 8,973.58 | -493.64 | 418.41 | 14,414,900.446 | 1,714,667,872 | 39,692576719 | -80.73604 |
| 9,200.00 | 30.87 | 147.36 | 9,059.42 | -536.85 | 446,08 | 14,414,857.236 | 1,714,695.546 | 39.692457828 | -80.735947 |
| 9,300.00 | 30.87 | 147.36 | 9,145.25 | -580.06 | 473.76 | 14,414,814.026 | 1,714,723.220 | 39.692338936 | -80.735849 |
| 9,400.00 | 30.87 | 147.36 | 9,231.08 | -623.27 | 501.43 | 14,414,770,816 | 1,714,750,894 | 39.692220045 | -80.73575 |
| 9,500.00 | 30.87 | 147.36 | 9,316,91 | -666.48 | 529.11 | 14,414,727.606 | 1.714,778,567 | 39,692101153 | -80.735653 |
| 9,600.00 | 30.87 | 147.36 | 9,402.74 | -709.69 | 556,78 | 14,414,684.396 | 1.714,806,241 | 39.691982261 | -80.73555 |
| 9,700.00 | 30.87 | 147.36 | 9,488.57 | -752.90 | 584.45 | 14,414,641.186 | 1.714,833.915 | 39.691863369 | -80.73545 |



Database:

DB_Dec2220_v16

Company:

Tug Hill Operating LLC Wetzel County, West Virginia (UTM17 NAD83)

Project Site:

Elmer

rev1

Well:

Elmer N-16 HU (slot L)

Wellbore:

Original Hole

Design:

Local Co-ordinate Reference:

TVD Reference: MD Reference:

North Reference:

Survey Calculation Method:

Well Elmer N-16 HU (slot L)

GL @ 1277.00ft GL @ 1277.00ft

Grid

| Measured | | | Vertical | | | Мар | Map | | |
|--|-----------------|---------|---------------|---------------|---------------|--------------------|-------------------|--------------------------------|------------|
| Depth (ft) | Inclination (°) | Azimuth | Depth (ft) | +N/-S (ft) | +E/-W (ft) | Northing (usft) | Easting (usft) | Latitude | Longitude |
| 9,800.00 | 30.87 | 147,36 | 9,574.41 | -796.11 | 612,13 | 14,414,597,977 | 1,714,861.589 | 39.691744477 | -80,735359 |
| 9,900.00 | 30.87 | 147.36 | 9,660.24 | -839.32 | 639,80 | 14,414,554.767 | 1,714,889,263 | 39,691625585 | -80.735262 |
| 10,000.00 | 30.87 | 147.36 | 9,746.07 | -882,53 | 667.48 | 14,414,511,557 | 1,714,916,937 | 39.691506693 | -80.735164 |
| 10,100.00 | 30.87 | 147,36 | 9,831.90 | -925.74 | 695.15 | 14,414,468.347 | 1,714,944.611 | 39.691387800 | -80.735066 |
| 10,200.00 | 30.87 | 147,36 | 9,917,73 | -968.95 | 722.82 | 14,414,425,137 | 1,714,972.284 | 39,691268908 | -80,734968 |
| 10,300.00 | 30.87 | 147.36 | 10,003.56 | -1,012,16 | 750.50 | 14,414,381.927 | 1,714,999,958 | 39.691150015 | -80.734870 |
| 10,400.00 | 30.87 | 147.36 | 10,089.39 | -1,055.37 | 778.17 | 14,414,338.717 | 1,715,027.632 | 39,691031123 | -80.734772 |
| 10,500.00 | 30.87 | 147.36 | 10,175,23 | -1,098.58 | 805.85 | 14,414,295.507 | 1,715,055,306 | 39.690912230 | -80.734674 |
| 10,600,00 | 30.87 | 147,36 | 10,261.06 | -1,141.79 | 833,52 | 14,414,252.297 | 1,715,082,980 | 39.690793338 | -80.734576 |
| 10,691.19 | 30.87 | 147.36 | 10,339.32 | -1,181.19 | 858.75 | 14,414,212,896 | 1,715,108.214 | 39,690684925 | -80.734487 |
| | /100' build/tur | | 10,000,02 | 1,101,10 | 555.75 | 14,414,212,000 | 1,7-10,100,213 | 00,00000 1020 | 220,21,20 |
| 10,700.00 | 30.34 | 147.30 | 10,346.91 | -1,184.97 | 861.18 | 14,414,209.118 | 1,715,110.637 | 39.690674529 | -80.734478 |
| 10,750.00 | 27.35 | 146.92 | 10,340.31 | -1,205.22 | 874,27 | 14,414,188,861 | 1,715,123,732 | 39,690618792 | -80.734432 |
| Total Annual Control of the Control | | | W . * V | | | | | 39.690568657 | -80.734390 |
| 10,800,00 | 24.36 | 146.45 | 10,435.69 | -1,223,44 | 886.24 | 14,414,170.641 | 1,715,135.703 | 7. 10. 11. 11. 11. 11. 11. 11. | -80.734390 |
| 10,850.00 | 21.37 | 145.85 | 10,481.76 | -1,239.58 | 897.06 | 14,414,154.508 | 1,715,146,517 | 39.690524261 | |
| 10,900.00 | 18.38 | 145.07 | 10,528.78 | -1,253.58 | 906,68 | 14,414,140.505 | 1,715,156.144 | 39.690485726 | -80.734317 |
| 10,950.00 | 15.39 | 144.01 | 10,576.61 | -1,265.41 | 915,10 | 14,414,128,670 | 1,715,164.558 | 39,690453157 | -80.734287 |
| 11,000.00 | 12.42 | 142.44 | 10,625.14 | -1,275.05 | 922.28 | 14,414,119.038 | 1,715,171,736 | 39.690426644 | -80.734262 |
| 11,050.00 | 9.45 | 139.92 | 10,674.23 | -1,282.45 | 928.20 | 14,414,111.633 | 1,715,177.659 | 39.690406259 | -80.734241 |
| 11,100.00 | 6.53 | 135.13 | 10,723.74 | -1,287.61 | 932,85 | 14,414,106.476 | 1,715,182.309 | 39.690392059 | -80,734225 |
| 11,150.00 | 3.72 | 122.92 | 10,773.54 | -1,290.50 | 936.21 | 14,414,103.581 | 1,715,185.674 | 39,690384082 | -80.734213 |
| 11,200.00 | 1.73 | 70.22 | 10,823.49 | -1,291.13 | 938.29 | 14,414,102.956 | 1,715,187.746 | 39.690382349 | -80.734205 |
| 11,250.00 | 3.19 | 2.49 | 10,873.45 | -1,289.48 | 939.06 | 14,414,104.604 | 1,715,188.517 | 39.690386867 | -80.734202 |
| 11,300.00 | 5.95 | 346.83 | 10,923.28 | -1,285.57 | 938,53 | 14,414,108,518 | 1,715,187.987 | 39.690397622 | -80.734204 |
| 11,350,00 | 8,86 | 341.23 | 10,972,86 | -1,279,40 | 936.70 | 14,414,114.689 | 1,715,186.157 | 39,690414585 | -80.734211 |
| 11,400.00 | 11.82 | 338.40 | 11,022.04 | -1,270.98 | 933.57 | 14,414,123.100 | 1,715,183.031 | 39.690437710 | -80.734222 |
| 11,450.00 | 14.80 | 336.69 | 11,070.70 | -1,260.36 | 929.16 | 14,414,133.728 | 1,715,178.618 | 39.690466932 | -80.734237 |
| 11,500.00 | 17.78 | 335.55 | 11,118.68 | -1,247.54 | 923.47 | 14,414,146.543 | 1,715,172.931 | 39.690502173 | -80.734257 |
| 11,550.00 | 20.77 | 334.72 | 11,165.88 | -1,232.57 | 916.52 | 14.414,161,511 | 1,715,165,985 | 39.690543335 | -80.734282 |
| 11,600,00 | 23,76 | 334.10 | 11,212,15 | -1,215.50 | 908.34 | 14,414,178.589 | 1,715,157.799 | 39.690590305 | -80.734311 |
| 11,650.00 | 26.75 | 333.61 | 11,257.36 | -1,196.35 | 898.93 | 14,414,197.733 | 1,715,148.395 | 39.690642955 | -80,734344 |
| 11,700.00 | 29.74 | 333.21 | 11,301.40 | -1,175.20 | 888.34 | 14,414,218.888 | 1,715,137.799 | 39.690701141 | -80.734382 |
| 11,750.00 | 32.74 | 332,87 | 11,344.15 | -1,152.09 | 876.58 | 14,414,241,998 | 1,715,126,040 | 39.690764703 | -80,734423 |
| 11,800.00 | 35.73 | 332.59 | 11,385.48 | -1,127.09 | 863.69 | 14,414,266,998 | 1,715,113.151 | 39.690833467 | -80.734469 |
| 11,850.00 | 38.73 | 332.35 | 11,425.28 | -1,100.26 | 849.71 | 14,414,293,821 | 1,715,099.167 | 39,690907243 | -80.734518 |
| 11,900.00 | 41.73 | 332.13 | 11,463,45 | -1,071.69 | 834.66 | 14,414,322.392 | 1.715,084.125 | 39,690985831 | -80.734571 |
| 11,950.00 | 44.72 | 331.94 | 11,499,88 | -1,041,45 | 818.61 | 14,414,352.634 | 1,715,068.069 | 39.691069015 | -80.734628 |
| 12,000.00 | 47.72 | 331.77 | 11,534.47 | -1,009.62 | 801.58 | 14,414,384,463 | | | -80.734688 |
| 12,000.00 | 50.00 | 331.65 | | -984.43 | 788.02 | | 1,715,051.040 | 39,691156566 | -80.734736 |
| | | | 11,559.46 | -984.43 | 788,02 | 14,414,409.654 | 1,715,037.481 | 39,691225859 | -80.734736 |
| 11 | /100' build/tur | | 24 505 40 | | -44 44 | | | | ***** |
| 12,050.00 | 50,96 | 331.60 | 11,567.10 | -976.28 | 783,62 | 14,414,417.806 | 1,715,033.078 | 39,691248283 | -80.734752 |
| 12,100.00 | 54.96 | 331.42 | 11,597.22 | -941.21 | 764.58 | 14,414,452.876 | 1,715,014.044 | 39,691344750 | -80.734819 |
| 12,150.00 | 58.96 | 331.26 | 11,624.47 | -904.44 | 744.48 | 14,414,489.645 | 1,714,993,944 | 39.691445892 | -80.734890 |
| 12,200.00 | 62.95 | 331,10 | 11,648.75 | -866.15 | 723.42 | 14,414,527.934 | 1,714,972.876 | 39.691551216 | -80.734965 |
| 12,250.00 | 66,95 | 330,96 | 11,669.91 | -826.53 | 701.48 | 14,414,567,556 | 1,714,950.942 | 39,691660209 | -80,735042 |
| 12,300.00 | 70,95 | 330,83 | 11,687,87 | -785.76 | 678,79 | 14,414,608.319 | 1,714,928.249 | 39.691772341 | -80.735122 |
| 12,350.00 | 74.95 | 330.70 | 11,702.52 | -744.06 | 655.45 | 14,414,650.024 | 1,714,904.908 | 39.691887064 | -80.735205 |
| 12,400.00 | 78.95 | 330.58 | 11,713.82 | -701.62 | 631.57 | 14,414,692.467 | 1,714,881.032 | 39.692003820 | -80.735289 |
| 12,450.00 | 82.94 | 330.46 | 11,721,68 | -658.64 | 607.28 | 14,414,735.442 | 1,714,856,738 | 39.692122040 | -80.735375 |
| 12,500.00 | 86.94 | 330.34 | 11,726.09 | -615.34 | 582,68 | 14,414,778.740 | 1,714,832.144 | 39.692241148 | -80.735462 |
| 12,550.78 | 91.00 | 330.23 | 11,727.00 | -571.26 | 557.52 | 14,414,822.824 | 1,714,806,984 | 39.692362421 | -80.735551 |
| Begin 91 | .00° lateral | | | | | | | | |
| 12,600.00 | 91.00 | 330,23 | 11,726.14 | -528.54 | 533.08 | 14,414,865.542 | 1,714,782,546 | 39.692479936 | -80,735638 |
| 12,700.00 | 91.00 | 330,23 | 11,724.39 | -441.75 | 483.43 | 14,414,952.328 | 1,714,732.896 | 39.692718679 | -80,735813 |



Database:

DB_Dec2220_v16

Company:

Tug Hill Operating LLC

Project: Site:

Wetzel County, West Virginia (UTM17 NAD83)

Well:

Elmer N-16 HU (slot L)

Wellbore:

Original Hole

Design

rev1

Local Co-ordinate Reference:

TVD Reference: MD Reference: North Reference:

Survey Calculation Method:

Well Elmer N-16 HU (slot L)

GL @ 1277.00ft GL @ 1277.00ft

Grid

| Ign: | rev1 | | | | | | | | |
|---------------------------|-----------------|------------------|---------------------------|----------------------|------------------------|----------------------------------|--------------------------------|------------------------------|--------------------------|
| nned Survey | | | | | | | | | |
| Measured Depth (ft) | Inclination (°) | Azimuth | Vertical Depth (ft) | +N/-S (ft) | +E/-W (ft) | Map Northing (usft) | Map Easting (usft) | Latitude | Longitude |
| 12,800.00 | 91.00 | 330.23 | 11,722.64 | -354.97 | 433.78 | 14,415,039.114 | 1,714,683.246 | 39,692957422 | -80,735989 |
| 12,900.00 | 91.00 | 330.23 | 11,720.89 | -268.18 | 384.14 | 14,415,125.901 | 1,714,633.597 | 39.693196164 | -80.736164 |
| 13,000.00 | 91.00 | 330.23 | 11,719.14 | -181.40 | 334.49 | 14,415,212,687 | 1,714,583.947 | 39.693434907 | -80.736340 |
| 13,100.00 | 91.00 | 330.23 | 11,717.39 | -94.61 | 284.84 | 14,415,299,473 | 1,714,534.298 | 39.693673649 | -80.736516 |
| 13,200.00 | 91.00 | 330.23 | 11,715.64 | -7.82 | 235.19 | 14,415,386.259 | 1,714,484,648 | 39.693912390 | -80.736691 |
| 13,300.00 | 91.00 | 330,23 | 11,713.89 | 78.96 | 185.54 | 14,415,473.045 | 1,714,434,999 | 39,694151132 | -80.73686 |
| 13,400.00 | 91.00 | 330.23 | 11,712.14 | 165.75 | 135.89 | 14,415,559.831 | 1,714,385,349 | 39.694389873 | -80.73704 |
| 13,500.00 | 91.00 | 330.23 | 11,710.39 | 252.53 | 86.24 | 14,415,646.617 | 1,714,335.699 | 39,694628614 | -80.73721 |
| 13,600.00 | 91.00 | 330.23 | 11,708.64 | 339.32 | 36.59 | 14,415,733.403 | 1,714,286,050 | 39.694867355 | -80,73739 |
| 13,700.00 | 91.00 | 330.23 | 11,706.90 | 426.11 | -13.06 | 14,415,820.189 | 1,714,236.400 | 39.695106095 | -80.73756 |
| 13,800.00 | 91.00 | 330.23 | 11,705.15 | 512.89 | -62.71 | 14,415,906.975 | 1,714,186.751 | 39.695344835 | -80.73774 |
| 13,900.00 | 91,00 | 330.23 | 11,703.40 | 599.68 | -112,36 | 14,415,993.761 | 1,714,137.101 | 39.695583575 | -80.73792 |
| 14,000.00 | 91.00 | 330,23 | 11,701.65 | 686,47 | -162,01 | 14,416,080,547 | 1,714,087.451 | 39.695822315 | -80.73809 |
| 14,100.00 | 91.00 | 330.23 | 11,699.90 | 773.25 | -211.66 | 14,416,167.333 | 1,714,037.802 | 39,696061054 | -80.73827 |
| 14,200.00 | 91.00 | 330.23 | 11,698.15 | 860.04 | -261,31 | 14,416,254,119 | 1,713,988,152 | 39.696299793 | -80,73844 |
| 14,300.00 | 91.00 | 330.23 | 11,696.40 | 946.82 | -310.96 | 14,416,340.905 | 1,713,938,503 | 39.696538532 | -80.73862 |
| 14,400.00 | 91,00 | 330.23 | 11,694,65 | 1,033,61 | -360,61 | 14,416,427.691 | 1,713,888,853 | 39.696777270 | -80.73879 |
| 14,500.00 | 91.00 | 330.23 | 11,692.90 | 1,120.40 | -410.26 | 14,416,514.477 | 1,713,839.204 | 39.697016008 | -80.73897 |
| 14,600.00 | 91,00 | 330.23 | 11,691.15 | 1,207.18 | -459.91 | 14,416,601.263 | 1,713,789.554 | 39.697254746 | -80.73915 |
| 14,700.00 | 91.00 | 330.23 | 11,689.40 | 1,293.97 | -509.56 | 14,416,688.049 | 1,713,739.904 | 39.697493484 | -80.73932 |
| 14,800.00 | 91.00 | 330.23 | 11,687.65 | 1,380.76 | -559,21 | 14,416,774.835 | 1,713,690.255 | 39.697732221 | -80.73950 |
| 14,900.00 | 91,00 | 330,23 | 11,685.90 | 1,467.54 | -608,86 | 14,416,861,621 | 1,713,640,605 | 39.697970958 | -80.73967 |
| 15,000.00 | 91.00 | 330.23 | 11,684.15 | 1,554.33 | -658.51 | 14,416,948.408 | 1,713,590.956 | 39.698209695 | -80,73985 |
| 15,100.00 | 91.00 | 330.23 | 11,682.40 | 1,641.11 | -708.16 | 14,417,035.194 | 1,713,541,306 | 39.698448432 | -80.74002 |
| 15,200.00 | 91.00 | 330,23 | 11,680.65 | 1,727.90 | -757.81 | 14,417,121.980 | 1,713,491.657 | 39,698687168 | -80.74020 |
| 15,300.00 | 91.00 | 330.23 | 11,678.90 | 1,814.69 | -807.46 | 14,417,208.766 | 1,713,442,007 | 39.698925904 | -80.74037 |
| 15,400.00 | 91,00 | 330.23 | 11,677.15 | 1,901.47 | -857.11 | 14,417,295.552 | 1,713,392.357 | 39.699164640 | -80.74055 |
| 15,500.00 | 91.00 | 330.23 | 11,675.40 | 1,988.26 | -906.76 | 14,417,382.338 | 1,713,342.708 | 39.699403375 | -80.74073 |
| 15,600.00 | 91.00 | 330.23 | 11,673.65 | 2,075.05 | -956.41 | 14,417,469.124 | 1,713,293.058 | 39,699642111 | -80.74090 |
| 15,700.00 | 91,00 | 330.23 | 11,671.91 | 2,161.83 | -1,006.06 | 14,417,555,910 | 1,713,243.409 | 39.699880846 | -80.74108 |
| 15,800.00 | 91.00 | 330.23 | 11,670.16 | 2,248.62 | -1,055.71 | 14,417,642.696 | 1,713,193.759 | 39,700119580 | -80,74125 |
| 15,900.00 | 91.00 | 330.23 | 11,668.41 | 2,335.40 | -1,105.36 | 14,417,729,482 | 1,713,144.110 | 39.700358315 | -80.74143 |
| 16,000.00 | 91.00 | 330.23 | 11,666.66 | 2,422.19 | -1,155.00 | 14,417,816.268 | 1,713,094.460 | 39,700597049 | -80,74160 |
| 16,100.00 | 91.00 | 330.23 | 11,664.91 | 2,508.98 | -1,204.65 | 14,417,903.054 | 1,713,044.810 | 39.700835783 | -80,74178 |
| 16,200.00 | 91.00 | 330.23 | 11,663.16 | 2,595.76 | -1,254.30 | 14,417,989.840 | 1,712,995.161 | 39.701074516 | -80.74196 |
| 16,300.00 | 91.00 | 330.23 | 11,661.41 | 2,682.55 | -1,303.95 | 14,418,076.626 | 1,712,945,511 | 39.701313250 | -80.74213 |
| 16,400.00 | 91.00 | 330.23 | 11,659.66 | 2,769.34 | -1,353.60 | 14,418,163,412 | 1,712,895.862 | 39.701551983 | -80.74231 |
| 16,500.00 | 91.00 | 330.23 | 11,657.91 | 2,856.12 | -1,403.25 | 14,418,250,198 | 1,712,846.212 | 39.701790715 | -80.74248 |
| 16,600.00 | 91.00 | 330.23 | 11,656.16 | 2,942.91 | -1,452.90 | 14,418,336,984 | 1,712,796.563 | 39.702029448 | -80.74266 |
| 16,700.00 | 91.00 | 330.23 | 11,654.41 | 3,029.69 | -1,502.55 | 14,418,423,770 | 1,712,746,913 | 39.702268180 | -80.74283 |
| 16,800.00 | 91.00 | 330.23 | 11,652,66 | 3,116,48 | -1,552.20 | 14,418,510,556 | 1,712,697.263 | 39,702506912 | -80.74301 |
| 16,900.00 | 91.00 | 330.23 | 11,650.91 | 3,203.27 | -1,601.85 | 14,418,597.342 | 1,712,647.614 | 39,702745644 | -80.74318 |
| 17,000.00 | 91.00 | 330.23 | 11,649.16 | 3,290.05 | -1,651.50 | 14,418,684.128 | 1,712,597.964 | 39.702984375 | -80.74336 |
| 17,100.00 | 91.00 | 330.23 | 11,647,41 | 3,376.84 | -1,701.15 | 14,418,770.915 | 1,712,548.315 | 39.703223106 | -80.74354 |
| 17,200.00 | 91.00 | 330,23 | 11,645,66 | 3,463,63 | -1,750.80 | 14,418,857.701 | 1,712,498.665 | 39.703461837 | -80.74371 |
| 17,300.00 | 91.00 | 330,23 | 11,643,91 | 3,550.41 | -1,800.45 | 14,418,944.487 | 1,712,449.015 | 39.703700568 | -80.74389 |
| 17,400.00 | 91,00 | 330,23 | 11,642.16 | 3,637.20 | -1,850.10 | 14,419,031.273 | 1,712,399.366 | 39,703939298 | -80.74406 |
| 17,500.00 | 91,00 | 330,23 | 11,640.41 | 3,723.98 | -1,899.75 | 14,419,118.059 | 1,712,349.716 | 39,704178028 | -80.74424 |
| 17,600,00 | 91,00 | 330,23 | 11,638.67 | 3,810,77 | -1,949.40 | 14,419,204,845 | 1,712,300,067 | 39,704416758 | -80.74441 |
| 17,700,00 | 91.00 | 330.23 | 11,636,92 | 3,897.56 | -1,999.05 | 14,419,291.631 | 1,712,250.417 | 39.704655488 | -80.744594 |
| 17,800.00 | 91.00 91.00 | 330.23 330.23 | 11,635.17 11,633.42 | 3,984.34 | -2,048.70 | 14,419,378.417 | 1,712,200,768 | 39.704894217 | -80,744770 |
| 18,000.00 | 91.00 | 330.23 | 11,633.42 | 4,071.13 4,157.92 | -2,098.35 | 14,419,465,203 | 1,712,151.118 | 39.705132946 | -80.74494 |
| 18,100.00 | 91.00 | 330.23 | 11,629.92 | 4,157.92 | -2,148.00 -2,197.65 | 14,419,551.989 | 1,712,101,468 | 39.705371675 | -80,745121 |
| 18,200.00 | 91.00 | 330.23 | 11,628.17 | 4,244.70 | -2,197.65 -2,247.30 | 14,419,638.775 14,419,725.561 | 1,712,051,819 1,712,002,169 | 39,705610403 39,705849131 | -80,745297 -80,745472 |



Database: Company: DB_Dec2220_v16 Tug Hill Operating LLC

Project:

Wetzel County, West Virginia (UTM17 NAD83)

Site:

Well:

Elmer N-16 HU (slot L)

Wellbore:

Original Hole Design: rev1

Local Co-ordinate Reference;

TVD Reference: MD Reference; North Reference:

Survey Calculation Method:

Well Elmer N-16 HU (slot L)

GL @ 1277.00ft GL @ 1277,00ft

Grid

| Measured | | | Vertical | | | Map | Мар | | |
|-----------------------|-----------------|---------|--|---------------|---------------|--------------------|--|--------------|------------|
| Depth (ft) | Inclination (*) | Azimuth | Depth (ft) | +N/-S (ft) | +E/-W (ft) | Northing (usft) | Easting (usft) | Latitude | Longitude |
| 18,300,00 | 91,00 | 330.23 | 11,626.42 | 4.418.27 | -2,296,95 | 14,419,812.347 | 1,711,952,520 | 39,706087859 | -80.745648 |
| 18,400.00 | 91.00 | 330.23 | 11,624.67 | 4,505.06 | -2,346.60 | 14,419,899.133 | 1,711,902.870 | 39,706326587 | -80,745824 |
| 18,500.00 | 91.00 | 330.23 | 11,622.92 | 4,591.85 | -2,396.25 | 14,419,985,919 | 1,711,853.221 | 39.706565314 | -80.745999 |
| 18,600.00 | 91.00 | 330.23 | 11,621.17 | 4,678.63 | -2,445.90 | 14,420,072.705 | 1,711,803.571 | 39.706804041 | -80.746175 |
| 18,700.00 | 91.00 | 330.23 | 11,619.42 | 4,765,42 | -2,495.55 | 14,420,159.491 | 1,711,753.921 | 39.707042768 | -80.746351 |
| 18,800.00 | 91.00 | 330.23 | 11,617.67 | 4,852.20 | -2,545.20 | 14,420,246,277 | 1,711,704.272 | 39.707281494 | -80,746526 |
| 18,900.00 | 91.00 | 330.23 | 11,615.92 | 4,938.99 | -2,594.85 | 14,420,333.063 | 1,711,654.622 | 39.707520221 | -80.746703 |
| 19,000,00 | 91.00 | 330.23 | 11,614.17 | 5,025.78 | -2,644.50 | 14,420,419.849 | 1,711,604.973 | 39.707758947 | -80.746878 |
| 19,100.00 | 91.00 | 330.23 | 11,612.42 | 5,112.56 | -2,694.14 | 14,420,506.635 | 1,711,555.323 | 39.707997672 | -80.747053 |
| 19,200.00 | 91.00 | 330,23 | 11,610.67 | 5,199.35 | -2,743.79 | 14,420,593,421 | 1,711,505.674 | 39.708236398 | -80,747229 |
| a to describe on deal | | 330.23 | 11,608.92 | 5,286.14 | -2,793.44 | 14,420,680.208 | 1,711,456.024 | 39.708475123 | -80,747408 |
| 19,300,00 | 91.00 | | 20 2 2 2 2 2 2 2 2 2 2 2 2 2 2 2 2 2 2 | | | | 1,711,406.374 | 39.708713848 | -80.747580 |
| 19,400.00 | 91.00 | 330.23 | 11,607.17 | 5,372.92 | -2,843.09 | 14,420,766.994 | 1,711,356.725 | 39.708952572 | -80.747756 |
| 19,500.00 | 91.00 | 330.23 | 11,605.42 | 5,459.71 | -2,892.74 | 14,420,853.780 | 1,711,307.075 | 39,709191297 | -80.747932 |
| 19,600.00 | 91.00 | 330.23 | 11,603.68 | 5,546.49 | -2,942.39 | 14,420,940,566 | The state of the s | 39.709430021 | -80,748107 |
| 19,700.00 | 91.00 | 330.23 | 11,601.93 | 5,633.28 | -2,992.04 | 14,421,027.352 | 1,711,257.426 | 39.709668745 | -80.748283 |
| 19,800.00 | 91.00 | 330.23 | 11,600.18 | 5,720.07 | -3,041.69 | 14,421,114.138 | 1,711,207.776 | | -80.748459 |
| 19,900,00 | 91.00 | 330.23 | 11,598.43 | 5,806.85 | -3,091.34 | 14,421,200,924 | 1,711,158.127 | 39,709907468 | -80,748634 |
| 20,000.00 | 91.00 | 330.23 | 11,596.68 | 5,893.64 | -3,140.99 | 14,421,287.710 | 1,711,108.477 | 39.710146192 | |
| 20,100,00 | 91.00 | 330.23 | 11,594.93 | 5,980.43 | -3,190.64 | 14,421,374.496 | 1,711,058.827 | 39.710384915 | -80.748810 |
| 20,200.00 | 91.00 | 330.23 | 11,593.18 | 6,067.21 | -3,240.29 | 14,421,461.282 | 1,711,009.178 | 39.710623637 | -80.748986 |
| 20,300.00 | 91.00 | 330,23 | 11,591.43 | 6,154.00 | -3,289,94 | 14,421,548.068 | 1,710,959.528 | 39,710862360 | -80.74916 |
| 20,400,00 | 91.00 | 330.23 | 11,589.68 | 6,240.78 | -3,339.59 | 14,421,634.854 | 1,710,909.879 | 39.711101082 | -80,74933 |
| 20,500.00 | 91.00 | 330.23 | 11,587.93 | 6,327.57 | -3,389.24 | 14,421,721.640 | 1,710,860.229 | 39.711339804 | -80.74951; |
| 20,600.00 | 91.00 | 330.23 | 11,586.18 | 6,414.36 | -3,438.89 | 14,421,808,426 | 1,710,810.580 | 39,711578525 | -80.749688 |
| 20,700.00 | 91.00 | 330,23 | 11,584.43 | 6,501.14 | -3,488.54 | 14,421,895,212 | 1,710,760,930 | 39.711817247 | -80,749864 |
| 20,800.00 | 91.00 | 330.23 | 11,582.68 | 6,587.93 | -3,538.19 | 14,421,981.998 | 1,710,711.280 | 39,712055968 | -80,750040 |
| 20,900.00 | 91.00 | 330.23 | 11,580.93 | 6,674.72 | -3,587.84 | 14,422,068.784 | 1,710,661.631 | 39.712294689 | -80.750216 |
| 21,000.00 | 91.00 | 330.23 | 11,579.18 | 6,761.50 | -3,637.49 | 14,422,155.570 | 1,710,611.981 | 39.712533409 | -80.750391 |
| 21,100.00 | 91.00 | 330.23 | 11,577.43 | 6,848.29 | -3,687.14 | 14,422,242.356 | 1,710,562.332 | 39,712772130 | -80.75056 |
| 21,200.00 | 91.00 | 330.23 | 11,575.68 | 6,935.07 | -3,736.79 | 14,422,329,142 | 1,710,512.682 | 39.713010850 | -80.750743 |
| 21,300.00 | 91.00 | 330.23 | 11,573.93 | 7,021.86 | -3,786.44 | 14,422,415.928 | 1,710,463.032 | 39.713249569 | -80.750918 |
| 21,400.00 | 91.00 | 330.23 | 11,572.18 | 7,108.65 | -3,836,09 | 14,422,502,715 | 1,710,413.383 | 39,713488289 | -80.751094 |
| 21,500.00 | 91.00 | 330.23 | 11,570.43 | 7,195.43 | -3,885.74 | 14,422,589,501 | 1,710,363.733 | 39,713727008 | -80.751270 |
| 21,600.00 | 91.00 | 330.23 | 11,568.69 | 7,282.22 | -3,935,39 | 14,422,676,287 | 1,710,314.084 | 39.713965727 | -80.751448 |
| 21,700.00 | 91.00 | 330.23 | 11,566,94 | 7,369.01 | -3,985.04 | 14,422,763.073 | 1,710,264.434 | 39.714204446 | -80.75162 |
| 21,800.00 | 91.00 | 330.23 | 11,565.19 | 7,455.79 | -4,034.69 | 14,422,849.859 | 1,710,214.785 | 39.714443164 | -80.751797 |
| 21,900.00 | 91.00 | 330.23 | 11,563.44 | 7,542.58 | -4,084.34 | 14,422,936.645 | 1,710,165.135 | 39.714681882 | -80.751972 |
| 22,000.00 | 91.00 | 330.23 | 11,561.69 | 7,629.36 | -4,133.99 | 14,423,023,431 | 1,710,115.485 | 39.714920600 | -80.752148 |
| 22,100.00 | 91.00 | 330.23 | 11,559.94 | 7,716.15 | -4,183.64 | 14,423,110.217 | 1,710,065.836 | 39.715159317 | -80.752324 |
| 22,200.00 | 91.00 | 330.23 | 11,558.19 | 7,802.94 | -4,233.28 | 14,423,197.003 | 1,710,016.186 | 39.715398035 | -80.752500 |
| 22,300.00 | 91.00 | 330,23 | 11,556.44 | 7,889.72 | -4,282.93 | 14,423,283.789 | 1,709,966,537 | 39,715636752 | -80.75267 |
| 22,400.00 | 91.00 | 330.23 | 11,554.69 | 7,976.51 | -4,332,58 | 14,423,370.575 | 1,709,916.887 | 39.715875468 | -80.75285 |
| 22,500.00 | 91.00 | 330.23 | 11,552.94 | 8,063.30 | -4,382.23 | 14,423,457.361 | 1,709,867.238 | 39.716114185 | -80.753027 |
| 22,600.00 | 91.00 | 330.23 | 11,551.19 | 8,150.08 | -4,431.88 | 14,423,544.147 | 1,709,817.588 | 39.716352901 | -80.753202 |
| 22,700.00 | 91.00 | 330,23 | 11,549.44 | 8,236,87 | -4,481.53 | 14,423,630.933 | 1,709,767.938 | 39.716591617 | -80.753378 |
| 22,800.00 | 91.00 | 330.23 | 11,547,69 | 8,323,65 | -4,531.18 | 14,423,717.719 | 1,709,718.289 | 39.716830333 | -80.753554 |
| 22,900.00 | 91.00 | 330,23 | 11,545.94 | 8,410.44 | -4,580.83 | 14,423,804,505 | 1,709,668.639 | 39.717069048 | -80.753730 |
| 23,000.00 | 91,00 | 330,23 | 11,544.19 | 8,497.23 | -4,630.48 | 14,423,891.291 | 1,709,618.990 | 39,717307763 | -80.753905 |
| 23,100.00 | 91.00 | 330.23 | 11,542.44 | 8,584.01 | -4,680.13 | 14,423,978.077 | 1,709,569.340 | 39.717546478 | -80.754081 |
| 23,200.00 | 91,00 | 330,23 | 11,540.69 | 8,670.80 | -4,729.78 | 14,424,064,863 | 1,709,519,691 | 39.717785193 | -80.75425 |
| 23,300.00 | 91.00 | 330.23 | 11,538.94 | 8,757.59 | -4,779.43 | 14,424,151.649 | 1,709,470.041 | 39.718023907 | -80.754432 |
| 23,400.00 | 91.00 | 330.23 | 11,537.19 | 8,844.37 | -4,829.08 | 14,424,238.435 | 1,709,420,391 | 39.718262621 | -80.754608 |
| 23,500.00 | 91,00 | 330.23 | 11,535.44 | 8,931.16 | -4,878,73 | 14,424,325.222 | 1,709,370,742 | 39.718501335 | -80.754784 |



Database:

DB Dec2220 v16

Company:

Tug Hill Operating LLC

Project: Site:

Wetzel County, West Virginia (UTM17 NAD83)

Well:

Elmer Elmer N-16 HU (slot L)

Wellbore:

Original Hole

Design:

rev1

Local Co-ordinate Reference:

TVD Reference: MD Reference:

North Reference:

Survey Calculation Method:

Well Elmer N-16 HU (slot L)

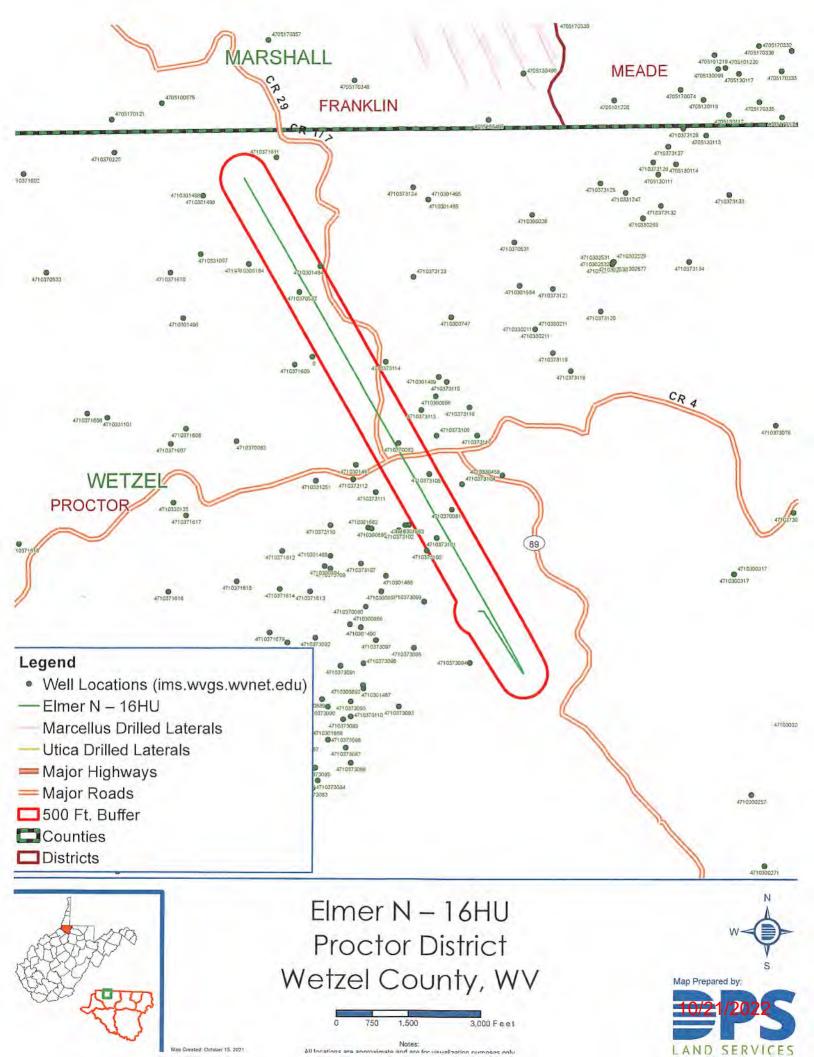
GL @ 1277.00ft GL @ 1277.00ft

Grid

| Measured Depth In (ft) | clination (°) | Azimuth | Vertical Depth (ft) | +N/-S (ft) | +E/-W (ft) | Map Northing (usft) | Map Easting (usft) | Latitude | Longitude |
|------------------------|------------------|---------|---------------------------|---------------|---------------|---------------------------|--------------------------|--------------|---------------|
| 23,525.41 | 91.00 | 330.23 | 11,535.00 | 8,953.21 | -4,891.35 | 14,424,347.277 | 1,709,358.124 | 39.718562000 | -80.754829000 |

| Design Targets | | | | | | | | | |
|--|------------------------|---------------------|----------------------------|--------------------------|-------------------------|----------------------------|-------------------|--------------|---------------|
| Target Name - hit/miss target - Shape | Dip Angle | Dip Dir. | TVD (ft) | +N/-S (ft) | +E/-W (ft) | Northing (usft) | Easting (usft) | Latitude | Longitude |
| Elmer N-16 HU BHL - plan hits target cen - Point | 0,00 ter | 0.00 | 11,535.00 | 8,953.21 | -4,891.35 | 14,424,347.277 | 1,709,358.124 | 39.718562000 | -80.754829000 |
| Elmer N-16 HU LP 50 W - plan misses target - Point | | | 11,727.00 78ft MD (117 | -571.27 27.00 TVD, -5 | 557.51 571.26 N, 557 | 14,414,822.818 7.52 E) | 1,714,806.976 | 39.692362404 | -80.735551740 |
| Elmer N-16 HU LP - plan misses target - Point | 0.00 center by 43.4 | 0.00 Oft at 1252 | 11,727.00 5.99ft MD (11 | -571.27 727.01 TVD, - | 607.51 -592.78 N, 56 | 14,414,822.818 59.82 E) | 1,714,856.975 | 39,692362000 | -80.735374000 |

| Measured | Vertical | Local Coor | dinates | | |
|---------------|---------------|---------------|---------------|----------------------------------|--|
| Depth (ft) | Depth (ft) | +N/-S (ft) | +E/-W (ft) | Comment | |
| 3,102.00 | 3,102.00 | 0.00 | 0.00 | KOP Begin 2°/100' build | |
| 3,277.00 | 3,276.89 | 0.00 | 5.34 | Begin 3.00° tangent | |
| 4,777.00 | 4,774.09 | 0.00 | 96.92 | Begin 2°/100' drop | |
| 4,952.00 | 4,948.98 | 0.00 | 102.26 | Begin vertical hold | |
| 7,205.02 | 7,202.00 | 0.00 | 102.26 | Begin 2°/100' build | |
| 8,748.62 | 8,671.99 | -341.81 | 321.17 | Begin 30.87° tangent | |
| 10,691.19 | 10,339.32 | -1,181.19 | 858.75 | Begin 6°/100' build/turn | |
| 12,037.99 | 11,559.46 | -984.43 | 788.02 | Begin 8°/100' build/turn | |
| 12,550.78 | 11,727.00 | -571.26 | 557.52 | Begin 91.00° lateral | |
| 23,525.41 | 11,535.00 | 8,953.21 | -4,891.35 | PBHL/TD 23525.41 MD 11535.00 TVD | |



Area of Review

Sources of information to Support 35CSR8 - 5.11: 9.3 et seq.

Description of process to identify potential pathways for well communication during hydraulic fracturing activities.

Data Sources Reviewed:

- 1. Enverus and RS Energy Group Well Data service: Public nationwide data service that pulls directly from State agency Oil and Gas databases
- 2. Farm Maps
- 3. Topo Maps: Recent and older (contact WVGES)
- 4. Check with DPS

Contacted Adam Picard 724-485-9331, <u>apicard@dpslandservices.com</u>, DPS GIS (10/15/2021) to have him make maps of the wellbores with his information. DPS utilizes WVGES maps for their mapping seems it is the best publicly available. See attached map he provided.

Request maps for:

- 1. Wellbore with Enverus All Wells Layer
- 2. Map with Farm lines overlain and any well spots identified on Farm Maps
- 3. More recent (1970s vintage) topos and older topos

Discussion with Phil Dinterman WVGES GIS Department (7/15/2016)

- WVGES has plotted every well spot they have access to and are aware of with that contains a coordinate. 30000, 70000, and 90000 series wells are available via the WVGES online map. Some locations aren't great due to vintage and manipulation of maps through time
- 30000 series any well drilled prior to 1929 APIs were not assigned to original wells
- 70000 series Well spots pulled from old Farm line maps that the WVGES has access to
- 90000 series Any sources that the WVGES has access that shows a well spot but has no additional supporting information. DEP does not have 90000 series on their maps.
- There can be duplication between wells in the 3 series
- Phil indicated that other Operators are providing a screenshot of the WVGES map with their planned well and using that for permits

Wells within 500' Buffer

Note: Well spots depicted on Area of Review map are derived from State held coordinates. The spots may differ from those depicted on the Well Plat because the Plat locations represent actual field surveyed locations. Please refer to the Plat for surveyed well spots.

| API Number | Operator Name | Total Depth | Perforated Fms | Producing zones not perforated | Is this well "known or reasonably expected to penetrate a depth that could be within the range of Fracture propagation"? 1000' is max limit I would assign to wells that might be within in range of fracture propagation | Comments |
|------------|---|-------------|-------------------|--------------------------------------|---|-------------------------------|
| 4710301494 | Perkins Oil and Gas, Inc. | 3202' TVD | Gordon | unknown | No, the well is not deep enough to be within the expected fracture propagation from a Point Pleasant stimulation. | |
| 4710370532 | Hope Natural Gas Company | unknown | unknown | unknown | Unknown but unlikely. The well likely represents an old shallow well that is too shallow to be affected by fracturing in the planned Point Pleasant well. | State records are incomplete. |
| 4710370082 | South Penn Oil (S. Penn Nat. Gas) | 3067' TVD | Gordon | unknown | No, the well is not deep enough to be within the expected fracture propagation from a Point Pleasant stimulation. | |
| 4710373105 | unknown | unknown | unknown | unknown | Unknown but unlikely. The well likely represents an old shallow well that is too shallow to be affected by fracturing in the planned Point Pleasant well. | State records are incomplete. |

| API Number | Operator Name | Total Depth | Perforated Fms | Producing zones not perforated | Is this well "known or reasonably expected to penetrate a depth that could be within the range of Fracture propagation"? 1000' is max limit I would assign to wells that might be within in range of fracture propagation | Comments |
|------------|---|-------------|-------------------|--------------------------------------|---|-------------------------------|
| 4710370081 | South Penn Oil (S. Penn Nat. Gas) | 2959' TVD | Gordon | unknown | No, the well is not deep enough to be within the expected fracture propagation from a Point Pleasant stimulation. | |
| 4710373101 | unknown | unknown | unknown | unknown | Unknown but unlikely. The well likely represents an old shallow well that is too shallow to be affected by fracturing in the planned Point Pleasant well. | State records are incomplete. |

WV Geological & Economic Survey:

Well: County = 103 Permit = 01494

Report Time: Tuesday, October 19, 2021 1:54:55 PM

Location Information: View Map

API COUNTY PERMIT TAX DISTRICT QUAD 75 QUAD 15 LAT DD LON DD UTME UTMN 4710301494 Welzel 1494 Proctor Wileyville Littleton 39.713553 -80.749199 521497.5 4395995.3

There is no Bottom Hole Location data for this well

Owner Information:

API CMP_DT SUFFIX STATUS SURFACE_OWNER WELL_NUM CO_NUM_LEASE_LEASE_NUM_MINERAL_OWN_OPERATOR_AT_COMPLETION_PROP_VD_PROP_TRGT_FM_TFM_EST_PR
4710301494 6/4/1903 Original Loc Completed Robert & S J Coffield 3 339 Hope Natural Gas Company

Completion Information:

API CMP_DT SPUD_DT ELEV DATUM FIELD DEEPEST_FM DEEPEST_FMT INITIAL_CLASS FINAL_CLASS TYPE RIG CMP_MTHD TVD TMD NEW_FTG KOD G_BEF G_AFT O_BEF O_AI 4710301494 6/4/1903 -I-I- 1385 Barometer Unnamed Gordon Development Well Development Well Gas unknown unknown 0 3202 0 0

Pay/Show/Water Information:

API CMP_DT ACTIVITY PRODUCT SECTION DEPTH_TOP FM_TOP DEPTH_BOT FM_BOT G_BEF G_AFT O_BEF O_AFT WATER_QNTY
4710301494 6/4/1903 Pay Gas Vertical Gordon 0 Gordon 0 0

Production Gas Information: (Volumes in Mcf)

| API | PRODUCING_OPERATOR | PRD_YEAR | ANN GAS | JAN | FEB | MAR | APR | MAY | JUN | JUL | AUG | SEP | OCT | NOV | DCM |
|------------|---------------------------|----------|---------|-----|-----|-----|-----|-----|-----|-----|-----|-----|-----|-----|-----|
| 4710301494 | Perkins Oil and Gas, Inc. | 1990 | 0 | 0 | 0 | 0 | 0 | 0 | 0 | 0 | 0 | 0 | 0 | 0 | 0 |
| | Perkins Oil and Gas, Inc. | 1991 | | | | | | | | | | | | | |
| 4710301494 | Perkins Oil and Gas. Inc. | 1996 | 186 | 0 | 0 | 0 | 0 | 0 | 0 | 0 | 0 | 0 | 0 | 0 | 186 |
| 4710301494 | Perkins Oil and Gas, Inc. | 1997 | 978 | 178 | 259 | 0 | 0 | 251 | 50 | 0 | 0 | 0 | 59 | 181 | 0 |
| | Perkins Oil and Gas, Inc. | 1997 | 0 | 0 | 0 | 0 | 0 | 0 | 0 | 0 | 0 | 0 | 0 | 0 | 0 |
| 4710301494 | Perkins Oil and Gas, Inc. | 1998 | 1,436 | 0 | 0 | 0 | 0 | 27 | 205 | 112 | 220 | 222 | 220 | 204 | 226 |
| 4710301494 | Perkins Oil and Gas, Inc. | 1999 | 2,382 | 319 | 188 | 280 | 200 | 187 | 47 | 123 | 215 | 219 | 186 | 220 | 198 |
| 4710301494 | Perkins Oil and Gas, Inc. | 2001 | 2,200 | 189 | 160 | 199 | 178 | 194 | 153 | 203 | 204 | 182 | 169 | 226 | 143 |
| 4710301494 | Perkins Oil and Gas, Inc. | 2002 | 1,819 | 155 | 119 | 201 | 159 | 143 | 158 | 184 | 162 | 132 | 159 | 84 | 163 |
| 4710301494 | Perkins Oil and Gas. Inc. | 2003 | 1,651 | 122 | 109 | 163 | 162 | 159 | 155 | 175 | 166 | 177 | 159 | 2 | 102 |
| 4710301494 | Perkins Oil and Gas. Inc. | 2004 | 1.827 | 149 | 142 | 169 | 170 | 142 | 154 | 171 | 131 | 150 | 154 | 156 | 139 |
| 4710301494 | Perkins Oil and Gas, Inc. | 2005 | 1,589 | 141 | 118 | 107 | 137 | 140 | 139 | 83 | 147 | 143 | 135 | 159 | 140 |
| 4710301494 | Perkins Oil and Gas. Inc. | 2006 | 1,538 | 123 | 90 | 141 | 113 | 136 | 133 | 141 | 143 | 135 | 138 | 125 | 120 |
| 4710301494 | Perkins Oil and Gas, Inc. | 2007 | 1,535 | 128 | 98 | 122 | 126 | 137 | 133 | 117 | 140 | 136 | 143 | 132 | 123 |
| 4710301494 | Perkins Oil and Gas, Inc. | 2008 | 1,441 | 124 | 111 | 113 | 87 | 95 | 135 | 140 | 140 | 105 | 139 | 129 | 123 |
| 4710301494 | Perkins Oil and Gas, Inc. | 2009 | 1,366 | 107 | 107 | 117 | 107 | 127 | 129 | 128 | 136 | 4 | 133 | | 125 |
| 4710301494 | Perkins Oil and Gas, Inc. | 2010 | 304 | 5 | 8 | 26 | 29 | 32 | 32 | 36 | 39 | 29 | 36 | 25 | 7 |
| 4710301494 | Perkins Oil and Gas, Inc. | 2011 | 485 | 7 | 22 | 27 | 40 | 48 | 49 | 53 | 48 | 53 | 65 | 41 | 32 |
| 4710301494 | Perkins Oil and Gas, Inc. | 2012 | 536 | 29 | 26 | 42 | 28 | 52 | 46 | 69 | 70 | 53 | 50 | 40 | 31 |
| 4710301494 | Perkins Oil and Gas, Inc. | 2013 | 585 | 36 | 23 | 35 | 45 | 44 | 50 | 65 | 71 | 68 | 58 | 44 | 46 |
| 4710301494 | Perkins Oil and Gas, Inc. | 2014 | 794 | 29 | 42 | 46 | 73 | 83 | 74 | 83 | 87 | 95 | 77 | 49 | 56 |
| 4710301494 | Perkins Oil and Gas, Inc. | 2015 | 4.126 | 53 | 50 | 52 | 197 | 403 | 351 | 505 | 713 | 378 | 456 | 541 | 427 |
| 4710301494 | Perkins Oil and Gas, Inc. | 2016 | 4.807 | 453 | 17 | 284 | 369 | 403 | 460 | 435 | 470 | 645 | 462 | 409 | 397 |
| 4710301494 | Perkins Oil and Gas, Inc. | 2017 | 220 | 216 | 0 | 0 | 0 | 0 | 0 | 0 | 0 | 4 | 0 | 0 | 0 |
| 4710301494 | Perkins Oil and Gas, Inc. | 2018 | 3,557 | 0 | 0 | 347 | 273 | 373 | 386 | 339 | 395 | 462 | 182 | 427 | 373 |
| 4710301494 | Perkins Oil and Gas, Inc. | 2019 | 2,923 | 376 | 456 | 268 | 416 | 265 | 201 | 252 | | 212 | 308 | 99 | 0 |
| | Perkins Oil and Gas, Inc. | 2020 | 1.295 | 98 | 92 | 113 | 108 | 111 | 114 | 119 | 122 | 112 | 112 | 95 | 99 |

WV Geological & Economic Survey

Well: County = 103 Permit = 70532

Report Time: Tuesday, October 19, 2021 1:55:23 PM

Location Information: View Map

API COUNTY PERMIT TAX_DISTRICT QUAD_75 QUAD_15 LAT_DD LON_DD UTME UTMN 4710370532 Welzel 70532 Proctor New Martinsville New Martinsville 39.712086 -80.750753 521364.8 4395832.1

There is no Bottom Hole Location data for this well

Owner Information:

API CMP_DT SUFFIX STATUS SURFACE_OWNER WELL_NUM CO_NUM LEASE LEASE_NUM MINERAL_OWN OPERATOR_AT_COMPLETION PROP_VD PROP_TRGT_FM TFM_EST_PR 4710370532 -l-l- Original Loc Completed Robert Coffield 3 Hope Natural Gas Company

Completion Information:

WV Geological & Economic Survey:

Well: County = 103 Permit = 70082

Report Time: Tuesday, October 19, 2021 1:55:43 PM

Location Information: View Map

| API | COUNTY PERMIT TAX_DISTRICT QUAD_75 QUAD_15 LAT_DD | LON_DD | UTME | UTMN | 4710370082 | Welzel | 70082 | Proctor | Wileyville | Littleton | 39.703481 -80.743439 | 521994.4 | 4394878.9 |

There is no Bottom Hole Location data for this well

Owner Information:

API CMP_DT SUFFIX STATUS SURFACE_OWNER WELL_NUM CO_NUM LEASE LEASE_NUM MINERAL_OWN OPERATOR_AT_COMPLETION PROP_VD PROP_TRGT_FM TFM_EST_PR
4710370082 9/7/1900 Original Loc Completed Henry Garner 23 A Garner 6 South Penn Oil (S. Penn Nat. Gas)

Completion Information:

API CMP_DT SPUD_DT ELEV DATUM FIELD DEEPEST_FM DEEPEST_FMT INITIAL_CLASS FINAL_CLASS TYPE RIG CMP_MTHD TVD TMD NEW_FTG KOD G_BEF_G_AFT_O_BEF_O_AI 4710370082 97/1900 9/7/1900 1345 Barometer Unnamed UDev undf.Ber/LoHURN Gordon unclassified unclassified Oil unknown unknown 3067 3067 0 0 0

Pay/Show/Water Information:

API CMP_DT ACTIVITY PRODUCT SECTION DEPTH_TOP FM_TOP DEPTH_BOT FM_BOT G_BEF G_AFT O_BEF O_AFT WATER_QNTY 4710370082 9/7/1900 Pay Oil Vertical Gordon 3055 Gordon 0 0

There is no Production Gas data for this well

There is no Production Oil data for this well ** some operators may have reported NGL under Oil

There is no Production NGL data for this well ** some operators may have reported NGL under Oil

There is no Production Water data for this well

Stratigraphy Information:

| API | SUFFIX | FM | FM_QUALITY | DEPTH_TOP | DEPTH_QUALITY | THICKNESS | THICKNESS QUALITY | ELEV | DATUM |
|------------|--------------|--------------------|-------------|-----------|---------------|-----------|-------------------|------|-----------|
| 4710370082 | Original Loc | Pittsburgh coal | Well Record | 1040 | Reasonable | 4 | Reasonable | 1354 | Barometer |
| 4710370082 | Original Loc | Big Lime | Well Record | 2140 | Reasonable | 50 | Reasonable | 1345 | Barometer |
| 4710370082 | Original Loc | Big Injun (undiff) | Well Record | 2190 | Reasonable | 268 | Reasonable | 1354 | Barometer |
| 4710370082 | Original Loc | Gordon Stray | Well Record | 3005 | Reasonable | 12 | Reasonable | 1345 | Barometer |
| 4710370082 | Original Loc | Gordon | Well Record | 3055 | Reasonable | 12 | Reasonable | 1345 | Barometer |

WV Geological & Economic Survey:

Well: County = 103 Permit = 73105

Report Time: Tuesday, October 19, 2021 1:55:59 PM

Location Information: View Map

API COUNTY PERMIT TAX_DISTRICT QUAD_75 QUAD_15 LAT_DD LON_DD UTME UTMN 4710373105 Wetzel 73105 Proctor Wileyville Littleton 39.701735 -80.741177 522188.9 4394685.6

There is no Bottom Hole Location data for this well

Owner Information:

API CMP_DT SUFFIX STATUS SURFACE_OWNER WELL_NUM CO_NUM LEASE LEASE_NUM MINERAL_OWN OPERATOR_AT_COMPLETION PROP_VD PROP_TRGT_FM TFM_EST_PR
4710373105 -/-/- unknown Prpty Map Nancy J Garner 21

Completion Information:

API CMP_DT SPUD_DT ELEV DATUM FIELD DEEPEST_FM DEEPEST_FMT INITIAL_CLASS FINAL_CLASS TYPE RIG CMP_MTHD TVD TMD NEW_FTG KOD G_BEF G_AFT O_BEF O_AFT NGL_4710373105 -J-I- -J-I-

WV Geological & Economic Survey:

Well: County = 103 Permit = 70081

Report Time: Tuesday, October 19, 2021 1:56:11 PM

Location Information: View Map

API COUNTY PERMIT TAX_DISTRICT QUAD_75 QUAD_15 LAT_DD LON_DD UTME UTMN 4710370081 Welzel 70081 Proctor Wileyville Littleton 39.699711 -80.739495 522333.7 4394461.4

There is no Bottom Hole Location data for this well

Owner Information:

API CMP_DT SUFFIX STATUS SURFACE_OWNER WELL_NUM CO_NUM LEASE LEASE_NUM MINERAL_OWN OPERATOR_AT_COMPLETION PROP_VD PROP_TRGT_FM TFM_EST_PR
4710370081 -J-J- Original Loc Completed Henry Garner 16 South Penn Oil (S. Penn Nat. Gas)

Completion Information:

API CMP_DT SPUD_DT ELEV DATUM FIELD DEEPEST_FM DEEPEST_FMT INITIAL_CLASS FINAL_CLASS TYPE RIG CMP_MTHD TVD TMD NEW_FTG KOD G_BEF G_AFT O_B 4710370081 -/-/- -/-/- 1285 Topo Estimation Cameron-Garner Gordon unclassified unclassified not available unknown unknown unknown 0 0 0

Pay/Show/Water Information:

API CMP_DT ACTIVITY PRODUCT SECTION DEPTH_TOP FM_TOP DEPTH_BOT FM_BOT G_BEF G_AFT O_BEF O_AFT WATER_QNTY

There is no Production Gas data for this well

There is no Production Oil data for this well ** some operators may have reported NGL under Oil

There is no Production NGL data for this well ** some operators may have reported NGL under Oil

There is no Production Water data for this well

Stratigraphy Information:

| API | SUFFIX | FM | FM_QUALITY | DEPTH_TOP | DEPTH_QUALITY | THICKNESS | THICKNESS QUALITY | ELEV | DATUM |
|------------|--------------|---------------------|-------------|-----------|---------------|-----------|-------------------|------|-----------------|
| 4710370081 | Original Loc | Washington coal | Well Record | 480 | Reasonable | 4 | Reasonable | 1285 | Topo Estimation |
| 4710370081 | Original Loc | Sewickley coal | Well Record | 840 | Reasonable | 6 | Reasonable | 1285 | Topo Estimation |
| 4710370081 | Original Loc | Pittsburgh coal | Well Record | 930 | Reasonable | 5 | Reasonable | 1235 | Topo Estimation |
| 4710370081 | Original Loc | Salt Sands (undiff) | Well Record | 1668 | Reasonable | 58 | Reasonable | 1285 | Topo Estimation |
| 4710370081 | Original Loc | Big Lime | Well Record | 2030 | Reasonable | 54 | Reasonable | 1285 | Topo Estimation |
| 4710370081 | Original Loc | Big Injun (undiff) | Well Record | 2084 | Reasonable | 276 | Reasonable | 1285 | Topo Estimation |
| 4710370081 | Original Loc | Gordon | Well Record | 2959 | Reasonable | 19 | Reasonable | 1285 | Topo Estimation |

WV Geological & Economic Survey:

Well: County = 103 Permit = 73101

Report Time: Tuesday, October 19, 2021 1:56:26 PM

Location Information: View Map

API COUNTY PERMIT TAX_DISTRICT QUAD_75 QUAD_15 LAT_DD LON_DD UTME UTMN 4710373101 Welzel 73101 Proctor Wileyville Littleton 39.698107 -80.740615 522238.2 4394283.1

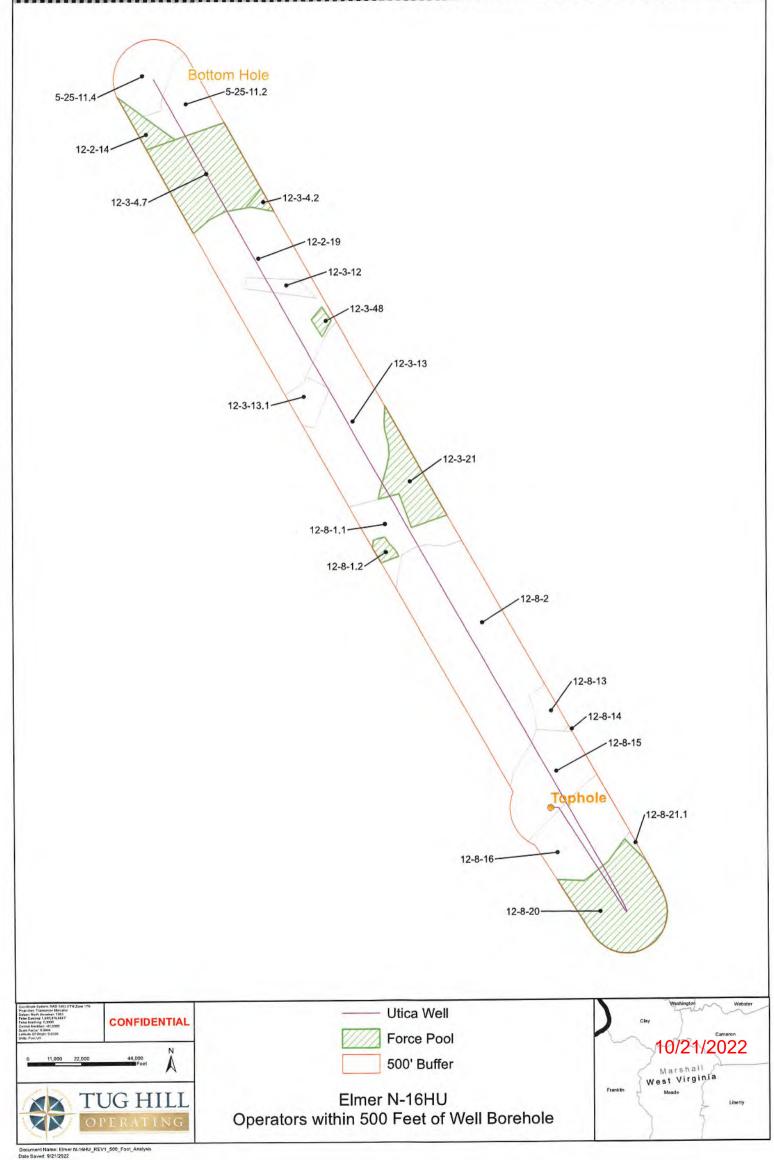
There is no Bottom Hole Location data for this well

Owner Information:

API CMP_DT SUFFIX STATUS SURFACE_OWNER WELL_NUM CO_NUM LEASE LEASE_NUM MINERAL_OWN OPERATOR_AT_COMPLETION PROP_VD PROP_TRGT_FM TFM_EST_PR 4710373101 4/4 unknown Prpty Map Nancy J Garner 14 ------- unknown ----------

Completion Information:

API CMP_DT SPUD_DT ELEV DATUM FIELD DEEPEST_FM DEEPEST_FMT INITIAL_CLASS FINAL_CLASS TYPE RIG CMP_MTHD TVD TMD NEW_FTG KOD G_BEF G_AFT O_BEF O_AFT NGL_4710373101 -l-l- -l-l- unclassified unclassified



Operators within 500' of Well Borehole Elmer N-16HU

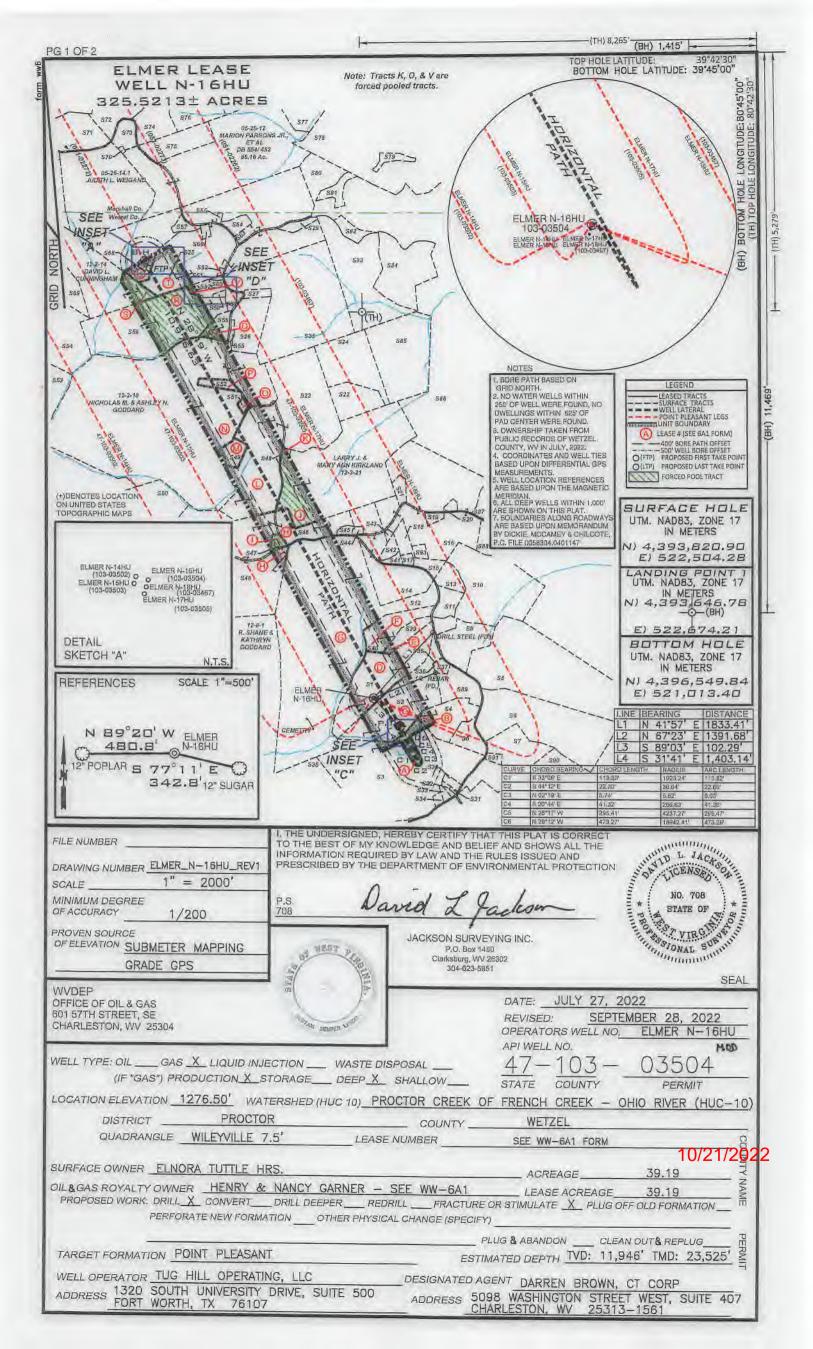
| COUNTY | DISTRICT | TMP | MINERAL OWNER OR LESSEE | ADDRESS |
|------------|----------|--|---------------------------|------------------------------|
| | | | | 1320 S. University Blvd |
| | | | | Suite 500 |
| WETZEL | PROCTOR | 12-2-14 | TH EXPLORATION, LLC | Fort Worth, TX 76107 |
| | | | | 1320 S. University Blvd |
| | | | | Suite 500 |
| WETZEL | PROCTOR | 12-2-19 | TH EXPLORATION, LLC | Fort Worth, TX 76107 |
| VVLIZEE | TROCTOR | 12 2 13 | 111 271 2811 111 117 117 | 1320 S. University Blvd |
| | | | | Suite 500 |
| WETZEL | PROCTOR | 12-3-4.2 | TH EXPLORATION, LLC | Fort Worth, TX 76107 |
| WEIZEE | TROCION | 12 0 1.2 | | 1320 S. University Blvd |
| | | | | Suite 500 |
| WETZEL | PROCTOR | 12-3-4.7 | TH EXPLORATION, LLC | Fort Worth, TX 76107 |
| VVLIZEE | TROCTOR | 12 3 4.7 | 111 231 2013 111011, 220 | 1320 S. University Blvd |
| | | | | Suite 500 |
| WETZEL | PROCTOR | 12-3-12 | TH EXPLORATION, LLC | Fort Worth, TX 76107 |
| VVLIZEE | 1 NOCION | 12 3 12 | 111 2/11 2017/11/01/1/220 | 1320 S. University Blvd |
| | | | | Suite 500 |
| WETZEL | PROCTOR | 12-3-13 | TH EXPLORATION, LLC | Fort Worth, TX 76107 |
| VVCIZEL | TROCION | 15-2-13 | III EN CONTION, LLC | 1320 S. University Blvd |
| | | | | Suite 500 |
| WETZEL | PROCTOR | 12-3-13.1 | TH EXPLORATION, LLC | Fort Worth, TX 76107 |
| VVEIZEL | PROCTOR | 12-3-13.1 | THE EXPEDITATION, LEC | 1320 S. University Blvd |
| | | | | Suite 500 |
| WETZEL | PROCTOR | 12-3-21 | TH EXPLORATION, LLC | Fort Worth, TX 76107 |
| VVETZEL | PROCION | 12-3-21 | | |
| WETZEL | PROCTOR | 12-3-21 | LLC | Charleston, WV 25314 |
| VVETZEL | PROCTOR | 12-5-21 | | 1320 S. University Blvd |
| | | | | Suite 500 |
| WETZEL | PROCTOR | 12-3-48 | TH EXPLORATION, LLC | Fort Worth, TX 76107 |
| VVETZEL | PROCTOR | 12-5-40 | III EXI LONATION, ELC | 1320 S. University Blvd |
| | | | | Suite 500 |
| WETZEL | PROCTOR | 12-8-1.1 | TH EXPLORATION, LLC | Fort Worth, TX 76107 |
| VVEIZEL | PROCTOR | 12-0-1.1 | TH EXPEDITATION, LLC | 1320 S. University Blvd |
| | | | | Suite 500 |
| WETZEL | PROCTOR | 12-8-1.2 | TH EXPLORATION, LLC | Fort Worth, TX 76107 |
| VVEIZEL | PROCION | 12-8-1.2 | ITT EXPEDITATION, LEC | 1320 S. University Blvd |
| | | | | Suite 500 |
| WETZEL | PROCTOR | 12-8-2 | TH EXPLORATION, LLC | Fort Worth, TX 76107 |
| VVEIZEL | PROCION | 12-6-2 | THE EXPLORATION, LEC | 1320 S. University Blvd |
| | | | | Suite 500 |
| WETZEL | PROCTOR | 12-8-13 | TH EXPLORATION, LLC | Fort Worth, TX 76107 |
| VVEIZEL | PROCTOR | 12-8-13 | THE EXPLORATION, LEC | 1320 S. University Blvd |
| | | | | Suite 500 |
| \A/ET7E1 | PROCTOR | 12 0 14 | TH EXPLORATION, LLC | Fort Worth, TX 76107 |
| WETZEL | PROCIUR | 12-8-14 | III LAF LORATION, LLC | 1320 S. University Blvd |
| | | | | Suite 500 |
| WETZEL | PROCTOR | 12-8-15 | TH EXPLORATION, LLC | Fort Worth, TX 76107 |
| VVEIZEL | PROCIUR | 12-0-13 | III LAF LORATION, LLC | 1320 S. University Blvd |
| | | | | Suite 500 |
| WETZEL | PROCTOR | 12-8-16 | TH EXPLORATION, LLC | Fort Worth, TX 76107 |
| VV E I ZEL | PROCIOR | 17-0-10 | SWN PRODUCTION COMPANY | 10000 Energy Drive |
| WETZEL | PROCTOR | 12-8-20 | LLC | Spring, TX 77389 |
| VV L I &EL | - ROCTOR | 12-0-20 | | 6300 Bridge Point Pkwy |
| | | | EQUINOR USA ONSHORE | Ruilding 2 Ste 100 |
| WETZEL | PROCTOR | 12-8-20 | PROPERTIES INC | Building 2, Ste 10010/21/202 |
| ** L ∠LL | , NOCION | 12-0-20 | I NOT ENTIES INC | 1320 S. University Blvd |
| | | | | Suite 500 |
| WETZEL | PROCTOR | 12-8-21.1 | TH EXPLORATION, LLC | Fort Worth, TX 76107 |
| | | ~~ | 1 2 2017 (11014) EEC | . 5.6 115.61, 17. 70107 |

1 of 2

Operators within 500' of Well Borehole Elmer N-16HU

| | | | | 1320 S. University Blvd |
|----------|----------|-----------|---------------------|-------------------------|
| | | | | Suite 500 |
| MARSHALL | FRANKLIN | 5-25-11.2 | TH EXPLORATION II | Fort Worth, TX 76107 |
| | | | | 1320 S. University Blvd |
| | | | | Suite 500 |
| MARSHALL | FRANKLIN | 5-25-11.2 | TH EXPLORATION, LLC | Fort Worth, TX 76107 |
| | | | | 1320 S. University Blvd |
| | | | | Suite 500 |
| MARSHALL | FRANKLIN | 5-25-11.4 | TH EXPLORATION II | Fort Worth, TX 76107 |
| | | | | 1320 S. University Blvd |
| | | | | Suite 500 |
| MARSHALL | FRANKLIN | 5-25-11.4 | TH EXPLORATION, LLC | Fort Worth, TX 76107 |

10/21/2022



ELMER LEASE WELL N-16HU 325.5213± ACRES

* FORCED POOLED TRACTS ARE HIGHLIGHTED

| Tags | Number | Tax Map -Parcel | Surface Owner | Acres | | | | |
|------|--------|-----------------|--|--------|--|--|--|--|
| D | S1 | 12-8-15 | ELNORA TUTTLE HRS. | 39.19 | | | | |
| C | 52 | 12-8-16 | CHARLES & BETTY HUGGINS | 39.13 | | | | |
| A | 53 | 12.8.10 | NANCY D. TRUEX | 95,35 | | | | |
| B | 54 | 12-8-21.1 | LINDA M. STOUT | 15.26 | | | | |
| | \$5 | 12-8-22.1 | BARRY C. KIRKLAND | 7.401 | | | | |
| | 56 | 12-8-23 | JACOB WOODROW & MARY JOSEPHINE NICE | 59 | | | | |
| | 57 | 12-8-32 | DAVID TODD & CINDY L. BATES & CHARLES M. THOMAS | 27.287 | | | | |
| | SB | 12-8-17 | JACOB WOODROW & MARY JOSEPHINE NICE | 85.69 | | | | |
| 100 | S9 | 12-8-4 | JACOB WOODROW & MARY JOSEPHINE NICE | 20,893 | | | | |
| | \$10 | 12-8-4,5 | JACOB WOODROW & MARY JOSEPHINE NICE | 51,107 | | | | |
| | 511 | 12-8-4.1 | JACOB WOODROW & MARY JOSEPHINE NICE | 6.171 | | | | |
| 6 | 512 | 12-8-2 | R. SHANE & KATHRYN GODDARD | 178 | | | | |
| | S13 | 12-8-4.3 | BRADY G. & SHARON L. HOWELL | 5,59 | | | | |
| - | 514 | 12-8-3 | R. SHANE & KATHRYN GODDARD | 31.13 | | | | |
| - | S15 | 12-3-31 | DOUGLAS & SUZANNE ESTEP | 3.25 | | | | |
| - | 516 | 12-3-30.4 | | - | | | | |
| | 1 | | FRIEND V. ESTEP, MICHAEL & JOAN ESTEP & DOUGLAS & SUZANNE ESTEP (RAYMOND ESTEP- L/E) | 81.82 | | | | |
| | 517 | 12-3-39.1 | WILLIAM NICE | 1.31 | | | | |
| | 518 | 12-3-39 | FRIEND V. ESTEP, MICHAEL & JOAN ESTEP & DOUGLAS & SUZANNE ESTEP (RAYMOND ESTEP- L/E) | 4.69 | | | | |
| | 519 | 12-3-30.2 | APRIL ROSE & DONALD ALLEN POSTLETHWAIT | 1.67 | | | | |
| | 520 | 12-3-30 | MARY ROSE YOHO - L/E; APRIL ROSE POSTLETHWAIT | 0.48 | | | | |
| | 521 | 12-3-29 | FRIEND V. ESTEP (RAYMOND F. ESTEP-L/E) | 2.9 | | | | |
| | 522 | 12-3-14.1 | MATTHEW D. HALL | 1.3 | | | | |
| L | 523 | 12-3-13 | LARRY J. & MARY ANN KIRKLAND | 95 | | | | |
| | 524 | 12-3-14 | ROBERT W. BAXTER, FREDERICK J. BAXTER & ANN C. LINGER | 27 | | | | |
| | 525 | 12-3-4 | MARY HOHMAN ET AL | 85 | | | | |
| | 526 | 12-3-3.1 | DIANA & ROBERT L SMITH | 15.78 | | | | |
| -3 | 527 | 12-3-02 | ROBERT LEE & DIANA G. SMITH | 2.48 | | | | |
| Ti | S28 | 5-25-11.2 | JAMES W. KLUG | 110.49 | | | | |
| | S29 | 12-3-42 | J. M. KLUG | 2.517 | | | | |
| | 530 | 12-8-20.1 | | - | | | | |
| - | S31 | 12-8-20.3 | PAUL J. BLAKE PAUL J. BLAKE | 0.25 | | | | |
| | 532 | 12-8-20.9 | | 0.25 | | | | |
| - | S33 | 12-8-20.8 | JOSHUA M. & COUNTINEY R. NEFF | | | | | |
| - | 534 | 12-8-20.6 | JOSHUA M. & COURTNEY R. NEFF | | | | | |
| - | \$35 | 12-8-20.5 | JOHN G. & DEBRA D. THROCKMORTON | 1.046 | | | | |
| | 536 | | JOE B, MILLER & GERALD & SUE YEATER | 44.85 | | | | |
| - | - 79.0 | 12-8-4.4 | CHARLES & BETTY HUGGINS | 0.69 | | | | |
| | 537 | 12-8-4.2 | BRENT A. & KIMBERLY J. EDDY | 1.861 | | | | |
| - | 538 | 12-8-16.1 | BRENT A. & KIMBERLY J. EDDY | 0.06 | | | | |
| E | 539 | 12-8-14 | EDWARD C. & SANDRA K. MURRINER | 5.33 | | | | |
| F | 540 | 12-8-13 | EDWARD C. & SANDRA K. MURRINER | 15 | | | | |
| | 541 | 12-3-32,1 | TIMOTHY L. & LEA ANN SUMMERS | 1.78 | | | | |
| | 542 | 12-3-32 | TIMOTHY L SUMMERS | 2,32 | | | | |
| | S43 | 12-3-30.3 | TIMOTHY L SUMMERS | 0.61 | | | | |
| | 544 | 12-3-45 | ANTIOCH CHURCH | 0.774 | | | | |
| | 545 | 12-3-28 | ANTIOCH CHURCH | 1 | | | | |
| H | 546 | 12-8-1.1 | R. SHANE & KATHRYN GODDARD | 92.69 | | | | |
| 1 | 547 | 12 8-2-2 | JOSH GODDARD | 1.81 | | | | |
| 10 | 548 | 12-3-2111 | LARRY J & MARY ANN KIRKLAND | 0.47 | | | | |
| M | 549 | 12-3-13.1 | ZACHARY J. KIRKLAND | 5 | | | | |
| | 550 | 12-2-22.1 | DAVID A. NICE | 54.66 | | | | |
| 0 | 551 | 12-3-48 | RONALD W. & JULIANA NICE | 1 | | | | |
| P | 552 | 12-3-12 | RODNEY DEAN JACKSON | 3.625 | | | | |
| | \$53 | 12-2-12 | BERYL E. MASON | 59.9 | | | | |
| | \$54 | 12-2-13 | JAYS, BOOTH; DANIELT, BOOTH & DIANE BETH OVERDORFF | 100 | | | | |
| | \$55 | 12-3-3 | ANITA LARELL SLOUGH | 1.12 | | | | |
| Q | 556 | 12-5-12 | DEREK L BAKER | 5,21 | | | | |
| | S57 | 12-3-4.3 | JOSEPH P. & BARBARA A. CAIN | 3.619 | | | | |
| | 558 | 12-3-4.8 | ERIN HUBBS | 0.621 | | | | |
| R | S59 | 11 3 4 7 | | - | | | | |
| 10 | | | JOSEPH P. & BARBARA A. CAIN | 1 000 | | | | |
| - | 560 | 12-3-4,6 | STEVEN P. WAYMAN | 1.009 | | | | |
| | 561 | 12-3-4,5 | HAZEL M. BLAIR | 0.451 | | | | |
| | 562 | 12-3-1 | JAMES W. KLUG | 0.375 | | | | |
| | 563 | 12-3-43 | ADAM W. FERRELL & BRITTANY M. LOY | 1.97 | | | | |
| | 564 | 12-3-49 | LOGAN & AMY TAYLOR | 3.814 | | | | |

| Tags | Number | Tax Map -Parcel | Surface Dwner | Acres |
|------|--------|--------------------|---|---------|
| | \$65 | 12-3-47 | WETZEL CO. EMERGENCY AMBULANCE | 0.5 |
| | 566 | 12-3-44 | JAMES A. & JO C. ESTEP | 1.1 |
| | 557 | 05-25-11.1 | EDWARD W. & DIANNA KLUG | 2.343 |
| u | 558 | 05-25-11.4 | EDWARD W. KLUG, ET UX | 32.787 |
| | 559 | 12-2-14.2 | JOHN G. JR. & GERALDINE W. ROGERS | 22.0007 |
| | 570 | 05-25-13.4 | PARSONS CEMETERY | 0.382 |
| | 571 | 05-25-14 | ROY F, YOHO | 23 |
| | 572 | 05-25-1 | MICHAEL L. MASON | 35.43 |
| | 573 | 05-25-13.2 | DAVID A. KLUG | 5.89 |
| | 574 | 05-25-13 | WILLIAM M. FERDA, JR. & STEPHANIE L PALICKA | 16.014 |
| | 575 | 05-25-12.1 | KENT & BETTY MASON | 15 |
| | 576 | 05-25-1.5 | RYAN J. BRATTON | 21.35 |
| | 577 | 05-25-2 | JAMES W. KLUG | 122.3 |
| | \$78 | 05-25-3 | S.D. FERTITTA, ET UX | 181.548 |
| | S79 | 05-25-3.1 | S.D. FERTITTA, ET UX | 3.022 |
| | \$80 | 05-25-10 | TERRY L. & TAMMY J. KIRKLAND, AS TRUSTEES OF THE TERRY & TAMMY KIRKLAND LIVING TRUST | 18.75 |
| | 581 | 05-25-10.1 | TERRY L. & TAMMY J. KIRKLAND, AS TRUSTEES OF THE TERRY & TAMMY KIRKLAND LIVING TRUST | 5.25 |
| | \$82 | 12-3-41 | TERRY L. & TAMMY J. KIRKLAND, AS TRUSTEES OF THE TERRY & TAMMY KIRKLAND LIVING TRUST | 4.102 |
| | 583 | 12-3-41.1 | TERRY L. & TAMMY J. KIRKLAND, AS TRUSTEES OF THE TERRY & TAMMY KIRKLAND LIVING TRUST | 74.138 |
| | 584 | 12-3-4,1 | TERRY L. & TAMMY J. KIRKLAND, AS TRUSTEES OF THE TERRY & TAMMY KIRKLAND LIVING TRUST | 10.5 |
| | 585 | 12-3-15 | ROBERT W. BAXTER, FREDERICK J. BAXTER & ANN C. LINGER | 38 |
| | 586 | 12-3-22 | FRIEND V. ESTEP, MICHAEL & JOAN ESTEP & DOUGLAS & JOAN ESTEP (RAYMOND ESTEP - L/E) | 22.5 |
| | S87 | 12-3-30.1 | JOAN & MICHAEL J. ESTEP | 1.75 |
| | 588 | 12-3-33 | FRIEND V. ESTEP, MICHAEL & JOAN ESTEP & DOUGLAS & JOAN ESTEP (RAYMOND ESTEP - L/E) | 58.32 |
| | 589 | 12-8-21 | EDUARDO C, & SONYA R, DEGUZMAN | 11.51 |
| | 590 | 12-8-32.8 | DAVID TODD & CINDY L BATES | 36,425 |
| | 591 | 12-8-32.5 | CHARLES W. THOMAS, JR. | 1,309 |
| V | 592 | See Inset "D" | JOSHUA D. LEMASTERS & ERIN LEMASTERS | 3.602 |
| | 593 | p/c 12-3-39 & 30.4 | DOUGLAS & SUZANNE ESTEP | 0.145 |

| Lease ID | TMP | Tag | Grantor, Lessor, Etc. | Deed Bo | ok/Page |
|-----------------|-----------|-----|------------------------------------|---------|---------|
| "FORCE POOL" | 12-8-20 | A | BRC MINERALS LP, ET AL | 102A | 501 |
| 10*31435 | 12-8-21.1 | В | HENRY AND NANCY GARNER | 55 | 394 |
| 10*31435 | 12-8-16 | C | HENRY AND NANCY GARNER | .55 | 394 |
| 10*31435 | 12-8-15 | D | HENRY AND NANCY GARNER | 55 | 394 |
| 10*31435 | 12-8-14 | 3 | HENRY AND NANCY GARNER | 55 | 394 |
| 10*31435 | 12-8-13 | F | HENRY AND NANCY GARNER | 55 | 394 |
| 10*31435 | 12-8-2 | G | HENRY AND NANCY GARNER | 55 | 394 |
| 40*31435 | 12-8-1,1 | Н | HENRY AND NANCY GARNER | 55 | 394 |
| 10*31435 | 12-8-1.2 | | HENRY AND NANCY GARNER | 55 | 394 |
| 10*21681 | 12-3-21 | 1 | DOROTHY J HAAS, ET AL | 214A | 358 |
| 10°21681 | 12-3-21,1 | K | DOROTHY J HAAS, ET AL | 214A | 358 |
| 10*22229 | 12-3-13 | 1 | MURIELA MILLER, ET'AL | 204A | 150 |
| 10*22229 | 12-3-13.1 | M | MURIEL A MILLER, ET AL | 204A | 150 |
| 10*21681 | 12-2-19 | N | DOROTHY J HAAS, ET AL | 214A | 358 |
| 10*21681 | 12-3-48 | 0 | DOROTHY J HAAS, ET AL | 214A | 358 |
| 10*23350 | 12-3-12 | P | RODNEY DEAN JACKSON, ET AL | Z11A | 235 |
| 10*39463 | 12-3-4.2 | Q | J P COOPER ET AL | 56 | 245 |
| 10*39463 | 12-3-4.7 | R | JP COOPER ET AL | 56 | 249 |
| | | | | 941 | 235 |
| 10*19484 | 12-2-14 | S | FREDRIC & BETTY RICHTER, ET AL | 195A | 166 |
| 10*22496 | 5-25-11.2 | T | JAMES W KLUG | 923 | 543 |
| 10*22494 | 5-25-11.4 | U | EDWARD W KLUG & DIANNA KLUG JTWROS | 920 | 109 |

NO. 708
STATE OF
SURFA
API
47-0

INSET "C"

INSET "D"

S81

S28

NOTE: L.P.1 and LTP are same point.

SEE INSET "B" | 528 | 10/21/2022



OPERATOR'S

WELL#: <u>ELMER N-16HU</u>
DISTRICT: <u>Proctor</u>

COUNTY: Wetzel
STATE: WV MoD

API #:______47-103-03504

WELL PLAT
PAGE 2 OF 2

DATE: 07/27/2022

REVISED: 09/28/2022

WW-6A1 (5/13)

INFORMATION SUPPLIED UNDER WEST VIRGINIA CODE Chapter 22, Article 6A, Section 5(a)(5) IN LIEU OF FILING LEASE(S) AND OTHER CONTINUING CONTRACT(S)

Under the oath required to make the verification on page 1 of this Notice and Application, I depose and say that I am the person who signed the Notice and Application for the Applicant, and that –

- (1) the tract of land is the same tract described in this Application, partly or wholly depicted in the accompanying plat, and described in the Construction and Reclamation Plan;
- (2) the parties and recordation data (if recorded) for lease(s) or other continuing contract(s) by which the Applicant claims the right to extract, produce or market the oil or gas are as follows:

| Lease Name or | Armen Commence | Carrows & Transition | A | D 1/D |
|---------------|-----------------------|-----------------------|---------|-----------|
| Number | Grantor, Lessor, etc. | Grantee, Lessee, etc. | Royalty | Book/Page |

*See attached pages

Acknowledgement of Possible Permitting/Approval In Addition to the Office of Oil and Gas

The permit applicant for the proposed well work addressed in this application hereby acknowledges the possibility of the need for permits and/or approvals from local, state, or federal entities in addition to the DEP, Office of Oil and Gas, including but not limited to the following:

- WV Division of Water and Waste Management
- WV Division of Natural Resources WV Division of Highways
- U.S. Army Corps of Engineers
- U.S. Fish and Wildlife Service
- County Floodplain Coordinator

The applicant further acknowledges that any Office of Oil and Gas permit in no way overrides, replaces, or nullifies the need for other permits/approvals that may be necessary and further affirms that all needed permits/approvals should be acquired from the appropriate authority before the affected activity is initiated.

| Well Operator; | Tug Hill Operating, LLC |
|----------------|---|
| By: | Amy L. Morris MWYSUUTUS |
| Its: | Permitting Specialist - Appalachia Region |

| ease ID | TMP | | Grantor, Lessor, Etc. | Grantee, Lessee, Etc. | | Deed Bo | | | Assignment | Assignment | Assignment | Assignment | Assignment | Assignment | Assignment | Assignment | Assignment N/A |
|-----------------|---------|----|---|---------------------------------|------|---------|-------|---|---|---|---|---|---|---|--|---|--|
| 10*40570 | 12-8-20 | A | HUBERT D MORRIS | TH EXPLORATION LLC | 1/8+ | PEN | IDING | N/A | N/A | N/A | N/A | N/A | N/A | N/A | N/A | N/A | N/A |
| "FÖRCE POOL" | 12-8-20 | A | BRC MINERALS 1P | BRC WORKING INTEREST | 1/8+ | 102A | 501 | BRC Working Interest Company ILC to Chesapeake Appalachia ILC: 103A/470. | Chesapeake Appalachia LLC to Statoil Onshore Properties Inc: 120A/109 | Chesapeake Appalachia LLC to SWN Production Company LLC: 157A/540 | Statoil Onshore Properties Inc. to SWN Exchange Titleholder LUC; 158A/801 | Merger - SWN Exchange Titleholder LLC merged with and into SWN Production Company LLC: CB 13/296 | SWN Production Company LLC to Antero Exchange Properties LLC: 177A/533 | Statoil USA Onshore Properties Inc to Antero Exchange Properties LLC: 177A/738 | Merger - Antero Exchange Properties LLC with and into Antero Resources Corp: CB 13/311 | "FORCE | POOL" |
| "FORCE POOL" | 12-8-20 | ·A | LINDA WILSON | ANTERO RESOURCES | 1/8+ | 180A | 433 | Antere Resources Corp to EQT Production Company: 231A/22 | | | | | "FORCE POOL" | | | | |
| "FORCE POOL" | 12-8-20 | A | HARDLD P RICHMOND AND DONNA S RICHMOND | ANTERO RESOURCES CORPORATION | 1/8+ | 186A | 350 | Antero Resources Corp to EQT Production Company: 231A/22 | | | | | "FORCE POOL" | | | | |
| "FORCE POOL" | 12-8-20 | A | NANCY D TRUEX | ANTERO RESOURCES | 1/8+ | 186A | 353 | Antero Resources Curp to EQT Production Company: | | | | | "FORCE POOL" | | | | |
| FORCE | | A | | ANTERÓ RESOURCES | | | 333 | 231A/22 Antero Resources Corp to EQT Production Company: | | | | | | | | | |
| "FORCE POOL" | 12-8-20 | A | RICKY A YEATER AND CAROL A YEATER SHARON L YEATER | ANTERO RESOURCES | 1/8+ | 186A | 640 | 231A/22 Antero Resources Corp to EQT Production Company: 231A/22 | | | | | "FORCE POOL" | | | | |
| "FORCE POOL" | 12-8-20 | ٨ | MARYJANE BUNGARD | ANTERO RESOURCES CORPORATION | 1/8+ | 186A | 646 | Antero Resources Corp to EQT Production Company: 281A/22 | | | | | "FORCE POOL" | | | | |
| "FORCE POOL" | 12-8-20 | А | HESTER LORETTA DUGAN | ANTERO RESOURCES CORPORATION | 1/8+ | 186A | 652 | Antero Resources Corp to EQT Production Company: 231A/22 | | | | | "FORCE POOL" | | | | |
| "FORCE POOL" | 12-8-20 | A | JANET M HILPERT | ANTERO RESOURCES CORPORATION | 1/8+ | 186A | 655 | Antero Resources Corp to EQT Production Company: 231A/22 | | | | | "FORCE POOL" | | | | |
| "FORCE POOL" | 12-8-20 | А | TERRY W YEATER | ANTERO RESOURCES CORPORATION | 1/8+ | 186A | 661 | Antero Resources Corp to EQT Production Company: 231A/22 | | | | | "FORCE POOL" | | | | |
| 0*31435 | 12-8-16 | Ċ | HENRY AND NANCY GARNER | J A PHILLIPS | 1/8+ | 55 | 394 | J A Phillips to South Penn Oil Company: 56/284 | South Penn Oil Company to South Penn Natural Gas Company: 33A/455 | South Penn Natural Gas Company to Dallis Snyder & Sam Beren dba Snyder & Beren: 39A/33 | Dallis Snyder & Muriel C Snyder, Sam Beren & Sarah Beren, dba Snyder and Beren to John H Robinson & George F Eagon: 39A/38 | L Eagon, Elva Robinson, | | Katherine A & Harry R. Cronin Ir to Charles E & Kathryn C Reed: 514/241 | Kathryn C Reed to Carl Perkins: 55A/54 | Carl & Dorothy Louise Perkins to Perkins Oil and Gas Inc: 84A/9 | Perkins Oil & Gas Inc t TH Exploration LLC: 251A/463 |
|)*31435 | 12-8-15 | D | HENRY AND NANCY GARNER | J A PHILLIPS | 1/8+ | 55 | 394 | J A Phillips to South Penn Oil Company: 56/284 | South Perm Oil Company | South Penn Natural Gas Company to Dallis Snyder & Sam Beren dba Snyder & Beren: 39A/33 | Dallis Snyder & Muriel C Snyder, Sam Beren & Sarah Beren, dba Snyder and Beren to John H Robinson & George F Eagon: 39A/38 | John H Robinson, Blanche Eagon, Est of George F Eagon, deod, Mildred M Lartigue, Carl L Eagon, Elva Robinson, | Elva Robinson & Mary Ellen Davis to Andrew L | Katherine A & Harry R Cronin Jr to Charles E & Kathryn C Reed: | Kathryn C Reed to Carl Perkins: 55A/54 | Carl & Dorothy Louise Perkins to Perkins Oil and Gas Inc: 84A/9 | Perkins Oil & Gas Inc TH Exploration LLC: 251A/463 |
| 0*31435 | 12-8-2 | G | HENRY AND NANCY GARNER | J A PHILLIPS | 1/8+ | 55 | 394 | J A Phillips to South Penn Oil Company: 56/284 | South Penn Oil Company to South Penn Natural Gas Company: 33A/455 | South Penn Natural Gas Company to Dallis Snyder & Sam Beren dba Snyder & Beren: 39A/33 | Dallis Snyder & Muriel C Snyder, Sam Beren & Sarah Beren, dba Snyder and Beren to John H Robinson & George F Eagon: 39A/38 | L Eagon, Elva Robinson, | Elva Robinson & Mary Ellen Davis to Andrew L Henry, Charles E Reed & | | Kathryn C Reed to Carl Perkins: 55A/54 | Carl & Dorothy Louise Perkins to Perkins Oil and Gas Inc: 84A/9 | Perkins Oil & Gas int TH Exploration LLC 251A/463 |

| Lease ID | TMP | Tag | Grantor, Lessor, Etc. | Grantee, Lessee, Etc. | Royalty | Deed Bo | ok/Page | Assignment | Assignment | Assignment | Assignment | Assignment | Assignment | Assignment | Assignment | Assignment | Assignment |
|----------------------|--------------------|--|---|---------------------------------------|--------------|--------------|------------|----------------------------|------------------------|---------------------------------------|--------------------------|--|-------------------------|--------------------------|------------------------|------------------------|--------------------------|
| i | ł | | | | | | | | | | | John H Robinson, | | | | | |
| | 1 | | | | ł | | | | | | | Blanche Eagon, Est of | | | | | |
| | | | | | | 1 | ł | | | | | George F Eagon, decd, | | | | | |
| | | | i | } | İ | | 1 | | | | Dallis Snyder & Muriel C | Mildred M Lartigue, Carl | | | | | |
| | | | | | l | 1 | l | | | | Snyder, Sam Beren & | L Eagon, Elva Robinson, | | | | | |
| 1 | | | | | 1 | | | | | South Penn Natural Gas | Sarah Beren, dba Snyder | Est of John H Robinson, | Elva Robinson & Mary | Katherine A & Harry R | | | |
| l | | | | | | | | | South Penn Oil Company | Company to Dallis Snyder | and Beren to John H | decd, & Mary Ellen Davis | Ellen Davis to Andrew L | Cronin Jr to Charles E & | | Carl & Dorothy Louise | Perkins Oil & Gas Inc to |
| | | | | | l | | | J A Phillips to South Penn | to South Penn Natural | & Sam Beren dba Snyder | Robinson & George F | to Elva Robinson & Mary | | Kathryn C Reed: | Kathryn C Reed to Carl | Perkins to Perkins Oil | TH Exploration LLC: |
| 10*31435 | 12-8-1.1 | Н | HENRY AND NANCY GARNER | J A PHILLIPS | 1/8+ | 55 | 394 | Oil Company: 56/284 | Gas Company: 33A/455 | & Beren: 39A/33 | Eagon: 39A/38 | Ellen Davis: 43A/440 | Harry R Cronin: 44A/92 | 51A/241 | Perkins: 55A/54 | and Gas Inc: 84A/9 | 251A/463 |
| 10*21681 | 12-3-21 | J | DOROTHY J HAAS | TH EXPLORATION LLC | 1/8+ | 214A | 358 | N/A | N/A | N/A | N/A | N/A | N/A | N/A | N/A | N/A | N/A |
| 10*22229 | 12-3-21 | J | MURIEL A MILLER | TH EXPLORATION LLC | 1/8+ | 204A | 150 | N/A | N/A | N/A | N/A | N/A | N/A | N/A | N/A | N/A | N/A |
| 10*22230 | 12-3-21 | J | JOHN P SNYDER | TH EXPLORATION LLC | 1/8+ | 204A | 146 | N/A | N/A | N/A | N/A | N/A | N/A | N/A | N/A | N/A | N/A |
| | | | HAMMETT LAND & MINERALS LLC SAMUEL C | | | | 1 | | | | | | | | | | |
| 10*22694 | 12-3-21 | 1 | HAMMETT MANAGING MEMBER | TH EXPLORATION LLC | 1/8+ | 209A | 283 | N/A | N/A | N/A | N/A | N/A | N/A | N/A | N/A | N/A N/A | N/A N/A |
| 10*23007 10*23512 | 12-3-21 | + - | JOHN M PARSONS & ANTOINETTE L COSTANTINO | TH EXPLORATION LLC | 1/8+ | 209A | 287 | N/A | N/A | N/A | N/A | N/A | N/A | N/A N/A | N/A N/A | N/A N/A | N/A |
| 10*23512 | 12-3-21 12-3-21 | + + | VIVIAN A PARSONS RICHARD ALLEN FONNER AND LINDA M FONNER | TH EXPLORATION LLC | 1/8+ | 212A | 59 | N/A | N/A | N/A N/A | N/A | N/A N/A | N/A N/A | N/A N/A | N/A N/A | N/A | N/A |
| 10*23719 | 12-3-21 | + + | BRENDA S FONNER | TH EXPLORATION LLC TH EXPLORATION LLC | 1/8+ | 212A 213A | 521 410 | N/A | N/A N/A | N/A N/A | N/A N/A | N/A N/A | N/A N/A | N/A N/A | N/A | N/A | N/A |
| 10*23797 | 12-3-21 | | FREDERICK R FONNER AND PENELOPE G FONNER | TH EXPLORATION LLC | 1/8+ | 213A 213A | 703 | N/A N/A | N/A N/A | N/A N/A | N/A N/A | N/A N/A | N/A N/A | N/A | N/A | N/A | N/A |
| 10*23824 | 12-3-21 | 1 | JAMES H PARSONS JR | TH EXPLORATION LLC | 1/8+ | 215A | 262 | N/A N/A | N/A | N/A | N/A | N/A | N/A | N/A | N/A | N/A | N/A |
| 10*24004 | 12-3-21 | 1 1 | JOHN E FONNER AND MICHELE D FONNER | TH EXPLORATION LLC | 1/8+ | 215A | 437 | N/A | N/A | N/A | N/A | N/A | N/A | N/A | N/A | N/A | N/A |
| 10*24148 | 12-3-21 | j | ROY C PARSONS | TH EXPLORATION LLC | 1/8+ | 212A | 517 | N/A | N/A | N/A | N/A | N/A | N/A | N/A | N/A | N/A | N/A |
| 10*24175 | 12-3-21 | J | THOMAS L FONNER | TH EXPLORATION LLC | 1/8+ | 214A | 71 | N/A | N/A | N/A | N/A | N/A | N/A | N/A | N/A | N/A | N/A |
| 10*24602 | 12-3-21 | J | HERBERT L MILLER AND BRENDA S MILLER | TH EXPLORATION LLC | 1/8+ | 215A | 402 | N/A | N/A | N/A | N/A | N/A | N/A | N/A | N/A | N/A | N/A |
| 10*25009 | 12-3-21 | J | FRANCES E ALLOWAY | TH EXPLORATION LLC | 1/8+ | 220A | 887 | N/A | N/A | N/A | N/A | N/A | N/A | N/A | N/A | N/A | N/A |
| 10*26923 | 12-3-21 | J | CHRISTOPHER TILLMAN AND KELLY L TILLMAN | TH EXPLORATION LLC | 1/8+ | 225A | 771 | N/A | N/A | N/A | N/A | N/A | N/A | N/A | N/A | N/A | N/A |
| 10*26986 | 12-3-21 | 1 | ROBERT FRANKLIN II FONNER AND KARYN FONNER | TH EXPLORATION LLC | 1/8+ | 226A | 407 | N/A | N/A | N/A | N/A | N/A | N/A | N/A | N/A | N/A | N/A |
| 10*27309 | 12-3-21 | <u> </u> | JOHN IHNATOLYA AND CHARLOTTE IHNATOLYA | TH EXPLORATION LLC | 1/8+ | 229A | 590 | N/A | N/A | N/A | N/A | N/A | N/A | N/A | N/A | N/A N/A | N/A N/A |
| 10*27548 10*27549 | 12-3-21 12-3-21 | + +- | BECKY LANE LLC | TH EXPLORATION LLC | 1/8+ | 232A | 716 | N/A | N/A | N/A | N/A | N/A N/A | N/A | N/A N/A | N/A N/A | N/A N/A | N/A N/A |
| 10*27963 | 12-3-21 | + | BETTY JANE RICHARDSON FONNER STONE HILL MINERALS HOLDINGS LLC | TH EXPLORATION LLC TH EXPLORATION LLC | 1/8+ | 232A | | N/A N/A | N/A | N/A | N/A N/A | N/A N/A | N/A N/A | N/A | N/A | N/A | N/A |
| 10 2/303 | 12-3-21 | + | STONE HILL WIINERALS HOLDINGS LLC | TH EXPLORATION LLC | 1/8+ | 232A | 339 | N/A | N/A | N/A | IN/A | IN/A | IN/A | N/A | 18/7 | 14/5 | .,, |
| 10*28038 | 12-3-21 | ر ا | CHRISTINE C CONNOR AND WILLIAM KYLE CONNOR | TH EXPLORATION LLC | 1/8+ | 234A | 623 | N/A | N/A | N/A | N/A | N/A | N/A | N/A | N/A | N/A | N/A |
| | | 1 | | | | | | .,,,, | | | .,,,,, | | | | | | |
| 1 1 | | 1 | | | | | l | | | | | John H Robinson, | i . | | | 1 | |
| | | | | i | | | | | | | | Blanche Eagon, Est of | Ï | | | | |
| | | | | | | | | | | | | George F Eagon, decd, | | | | | |
| | | | | | | | | | | | Dallis Snyder & Muriel C | Mildred M Lartigue, Carl | | | | | |
| | | | | | | | | | | 5 11 D 1 No. 10 10 1 | Snyder, Sam Beren & | L Eagon, Elva Robinson, Est of John H Robinson, | Char Dakinana & Manu | Katherine A & Harry R | | | l i |
| | | 1 | | | | | | | 5 11 5 0115 | South Penn Natural Gas | Sarah Beren, dba Snyder | | Elva Robinson & Mary | Cronin Jr to Charles E & | | Carl & Dorothy Louise | Perkins Oil & Gas Inc to |
| | | | | | | | | 1 A DL-10 | South Penn Oil Company | Company to Dallis Snyder | and Beren to John H | decd, & Mary Ellen Davis | Henry, Charles E Reed & | Kathryn C Reed: | Kathryn C Reed to Carl | Perkins to Perkins Oil | TH Exploration LLC: |
| 10*31435 | 12 2 21 | ١. | HENRY AND NANCY GARNER | J A PHILLIPS | 1/8+ | 55 | 394 | J A Phillips to South Penn | to South Penn Natural | & Sam Beren dba Snyder | Robinson & George F | Ellen Davis: 43A/440 | Harry R Cronin: 44A/92 | 51A/241 | Perkins: 55A/54 | and Gas Inc: 84A/9 | 251A/463 |
| 10 31433 | 12-3-21 | - '- | HENRY AND NANCY GARNER | J A PHILLIPS | 1/8+ | 55 | 394 | Oil Company: 56/284 | Gas Company: 33A/455 | & Beren: 39A/33 | Eagon: 39A/38 | Ellen Davis: 43A/440 | Harry K Cronin: 44A/92 | 51A/241 | PERKITS. 33A/34 | and das inc. 64A/3 | 2517/405 |
| | | | | | | | | | | | | John H Robinson, | | | | i | |
| 1 1 | | | | | | | | 1 | | | | Blanche Eagon, Est of | | | | | |
| | | | | | | | | | | | | George F Eagon, decd, | | | | | |
| | | 1 | | | | | | | | | Dallis Snyder & Muriel C | Mildred M Lartigue, Carl | | | | | [|
| | | | | 1 | | | | | | | Snyder, Sam Beren & | L Eagon, Elva Robinson, | | | | | 1 |
| | | 1 | | | | | | | | South Penn Natural Gas | Sarah Beren, dba Snyder | Est of John H Robinson, | Elva Robinson & Mary | Katherine A & Harry R | | 1 | la |
| | | | | | | | | | | Company to Dallis Snyder | and Beren to John H | decd, & Mary Ellen Davis | | Cronin Jr to Charles E & | | Carl & Dorothy Louise | Perkins Oil & Gas Inc to |
| | | | | | | | | J A Phillips to South Penn | to South Penn Natural | & Sam Beren dba Snyder | Robinson & George F | to Elva Robinson & Mary | | Kathryn C Reed: | Kathryn C Reed to Carl | Perkins to Perkins Oil | TH Exploration LLC: |
| 10*31440 | 12-3-21 | l i | RACHEL AND JACOB COFFIELD | J A PHILLIPS | 1/8+ | 55 | 329 | Oil Company: 56/284 | Gas Company: 33A/455 | & Beren: 39A/33 | Eagon: 39A/38 | | Harry R Cronin: 44A/92 | 51A/241 | Perkins: 55A/54 | and Gas Inc: 84A/9 | 251A/463 |
| 10*26986 | 12-3-13 | + | ROBERT FRANKLIN II FONNER AND KARYN FONNER | TH EXPLORATION LLC | 1/8+ | 226A | 407 | N/A | N/A | N/A | N/A | N/A | N/A | N/A | N/A N/A | N/A N/A | N/A N/A |
| 10*27309 10*27548 | 12-3-13 12-3-13 | | JOHN IHNATOLYA AND CHARLOTTE IHNATOLYA BECKY LANE LLC | TH EXPLORATION LLC | 1/8+ | 229A | 590 | N/A | N/A | N/A | N/A N/A | N/A N/A | N/A N/A | N/A N/A | N/A N/A | N/A N/A | N/A N/A |
| 10*27549 | 12-3-13 | | BETTY JANE RICHARDSON FONNER | TH EXPLORATION LLC TH EXPLORATION LLC | 1/8+ 1/8+ | 232A 232A | 716 720 | N/A N/A | N/A N/A | N/A N/A | N/A N/A | N/A N/A | N/A N/A | N/A N/A | N/A N/A | N/A N/A | N/A |
| 10*27963 | 12-3-13 | 1 - | STONE HILL MINERALS HOLDINGS LLC | TH EXPLORATION LLC | 1/8+ | 232A 232A | 339 | N/A N/A | N/A N/A | N/A N/A | N/A N/A | N/A N/A | N/A N/A | N/A | N/A | N/A | N/A |
| | | | | EN CONTRION LLC | -/- | 202M | 223 | 19/M | 13/// | 11// | 1 19/2 | 11/7 | 197 | | .,,,, | 1 | |
| 10*28038 | 12-3-13 | L | CHRISTINE C CONNOR AND WILLIAM KYLE CONNOR | TH EXPLORATION LLC | 1/8+ | 234A | 623 | N/A | N/A | N/A | N/A | N/A | N/A | N/A | N/A | N/A | N/A |
| | | | | | | | | | | · · · · · · · · · · · · · · · · · · · | | | | | | | |
| | | 1 | | | 1 | | | | | | | | | | 1 | | Antero Resources Corp |
| 1 | | 1 | | ANTERO RESOURCES | | | | | | | | | | | | | to TH Exploration LLC: |
| 10*31426 | 12-3-13 | L | DOROTHY J HAAS | CORPORATION | 1/8+ | 194A | 88 | N/A | N/A | N/A | N/A | N/A | N/A | N/A | N/A | N/A | 256A/812 |
| | | | | | | | | | | | | | | | | | |

| Lease ID | TMP | Tag | Grantor, Lessor, Etc. | Grantee, Lessee, Etc. | Royalty | Deed Bo | ok/Page | Assignment | Assignment | Assignment | Assignment | Assignment | Assignment | Assignment | Assignment | Assignment | Assignment |
|----------------------|------------------------|----------|---|---------------------------------------|---------|--------------|-----------|----------------------------|------------------------|--------------------------|--------------------------|--------------------------|-------------------------|--------------------------|---|------------------------|--------------------------|
| | | | | l | T | | | | | | | John H Robinson, | | | | | |
| | | | | | l | | ĺ | | | | | Blanche Eagon, Est of | 1 . 1 | | | | |
| | | | | 1 | | l | | | | | | George F Eagon, decd, | | | | | |
| | | | | | i | l | | | į | | Dallis Spyder & Muriel C | Mildred M Lartigue, Carl | | | | | |
| | | | | | 1 | l | | | } | | Snyder, Sam Beren & | L Eagon, Elva Robinson, | | | | | |
| | | | | | ļ. | l | 1 | | i | South Penn Natural Gas | Sarah Beren, dba Snyder | | Elva Robinson & Mary | Katherine A & Harry R | | | |
| | | | | | l | l | | | 6 1 8 6 6 6 | | | | Ellen Davis to Andrew L | Cronin Jr to Charles E & | | Carl & Dorothy Louise | Perkins Oil & Gas Inc to |
| | | | | | [| l | | | South Penn Oil Company | Company to Dallis Snyder | and Beren to John H | decd, & Mary Ellen Davis | | Kathryn C Reed: | Kathryn C Reed to Carl | Perkins to Perkins Oil | TH Exploration LLC: |
| | | 1 . | | | | l | | J A Phillips to South Penn | to South Penn Natural | & Sam Beren dba Snyder | Robinson & George F | to Elva Robinson & Mary | | 51A/241 | Perkins: 55A/54 | and Gas Inc: 84A/9 | 251A/463 |
| 10*31435 | 12-3-13 | <u> </u> | HENRY AND NANCY GARNER | J A PHILLIPS | 1/8+ | 55 | 394 | Oil Company: 56/284 | Gas Company: 33A/455 | & Beren: 39A/33 | Eagon: 39A/38 | Ellen Davis: 43A/440 | Harry R Cronin: 44A/92 | 51A/241 | Perkilis. 33Ay34 | and das inc. 64A/3 | 2327/403 |
| | | 1 . | HAMMETT LAND & MINERALS LLC SAMUEL C | | | l | l | | | | | | N/A | N/A | N/A | N/A | N/A |
| 10*39163 | 12-3-13 | <u> </u> | HAMMETT MANAGING MEMBER | TH EXPLORATION LLC | 1/8+ | 263A | 282 | N/A | N/A | N/A | N/A | N/A | N/A N/A | N/A | N/A | N/A | N/A |
| 10*22229 | 12-3-13.1 | | MURIEL A MILLER | TH EXPLORATION LLC | 1/8+ | 204A | 150 | N/A | N/A | N/A | N/A | N/A N/A | N/A N/A | N/A | N/A | N/A | N/A |
| 10*22230 10*23007 | 12-3-13.1 | M | JOHN P SNYDER | TH EXPLORATION LLC | 1/8+ | 204A | 146 | N/A N/A | N/A N/A | N/A N/A | N/A N/A | N/A N/A | N/A | N/A | N/A | N/A | N/A |
| 10*23512 | 12-3-13.1 12-3-13.1 | M | JOHN M PARSONS & ANTOINETTE L COSTANTINO VIVIAN A PARSONS | TH EXPLORATION LLC TH EXPLORATION LLC | 1/8+ | 209A 212A | 287 59 | N/A N/A | N/A N/A | N/A N/A | N/A N/A | N/A | N/A | N/A | N/A | N/A | N/A |
| 10*23697 | 12-3-13.1 | M | RICHARD ALLEN FONNER AND LINDA M FONNER | TH EXPLORATION LLC | 1/8+ | 212A 212A | 521 | N/A N/A | N/A | N/A N/A | N/A | N/A | N/A | N/A | N/A | N/A | N/A |
| 10*23719 | 12-3-13.1 | M | BRENDA S FONNER | TH EXPLORATION LLC | 1/8+ | 212A 213A | 410 | N/A N/A | N/A | N/A N/A | N/A | N/A | N/A | N/A | N/A | N/A | N/A |
| 10*23719 | 12-3-13.1 | M | | TH EXPLORATION LLC | 1/8+ | 213A 213A | 703 | N/A N/A | N/A | N/A N/A | N/A | N/A | N/A | N/A | N/A | N/A | N/A |
| 10*23797 | 12-3-13.1 | | JAMES H PARSONS JR | TH EXPLORATION LLC | 1/8+ | 215A 215A | 262 | N/A N/A | N/A | N/A N/A | N/A | N/A | N/A | N/A | N/A | N/A | N/A |
| 10*24004 | 12-3-13.1 | M | JOHN E FONNER AND MICHELE D FONNER | TH EXPLORATION LLC | 1/8+ | 215A 215A | 437 | N/A N/A | N/A | N/A | N/A | N/A | N/A | N/A | N/A | N/A | N/A |
| 10*24148 | 12-3-13.1 | M | | TH EXPLORATION LLC | 1/8+ | 213A 212A | 517 | N/A | N/A | N/A | N/A | N/A | N/A | N/A | N/A | N/A | N/A |
| 10*24175 | 12-3-13.1 | M | THOMAS L FONNER | TH EXPLORATION LLC | 1/8+ | 214A | 71 | N/A | N/A | N/A | N/A | N/A | N/A | N/A | N/A | N/A | N/A |
| | 12-3-13.1 | | | TH EXPLORATION LLC | 1/8+ | 215A | 402 | N/A | N/A | N/A | N/A | N/A | N/A | N/A | N/A | N/A | N/A |
| 10*25009 | 12-3-13.1 | M | | TH EXPLORATION LLC | 1/8+ | 220A | 887 | N/A | N/A | N/A | N/A | N/A | N/A | N/A | N/A | N/A | N/A |
| 10*26923 | 12-3-13.1 | | | TH EXPLORATION LLC | 1/8+ | 225A | 771 | N/A | N/A | N/A | N/A | N/A | N/A | N/A | N/A | N/A | N/A |
| 10*26986 | 12-3-13.1 | М | | TH EXPLORATION LLC | 1/8+ | 226A | 407 | N/A | N/A | N/A | N/A | N/A | N/A | N/A | N/A | N/A | N/A |
| 10*27309 | 12-3-13.1 | | | TH EXPLORATION LLC | 1/8+ | 229A | 590 | N/A | N/A | N/A | N/A | N/A | N/A | N/A | N/A | N/A | N/A |
| 10*27548 | 12-3-13.1 | М | BECKY LANE LLC | TH EXPLORATION LLC | 1/8+ | 232A | 716 | N/A | N/A | N/A | N/A | N/A | N/A | N/A | N/A | N/A | N/A |
| 10*27549 | 12-3-13.1 | М | BETTY JANE RICHARDSON FONNER | TH EXPLORATION LLC | 1/8+ | 232A | 720 | N/A | N/A | N/A | N/A | N/A | N/A | N/A | N/A | N/A | N/A |
| 10*27963 | 12-3-13.1 | М | STONE HILL MINERALS HOLDINGS LLC | TH EXPLORATION LLC | 1/8+ | 232A | 339 | N/A | N/A | N/A | N/A | N/A | N/A | N/A | N/A | N/A | N/A |
| | | | | | | | | | | | | | | | | | |
| 10*28038 | 12-3-13.1 | м | CHRISTINE C CONNOR AND WILLIAM KYLE CONNOR | TH EXPLORATION LLC | 1/8+ | 234A | 623 | N/A | N/A | N/A | N/A | N/A | N/A | N/A | N/A | N/A | N/A |
| | | | | | | | | | | | | | | | | | l |
| 1 1 | | | | 1 | 1 | | | | 1 | l | | | 1 | | | | Antero Resources Corp |
| i i | | | | ANTERO RESOURCES | 1 | | | | 1 | | | 1 | | | | | to TH Exploration LLC: |
| 10*31426 | 12-3-13.1 | М | DOROTHY J HAAS | CORPORATION | 1/8+ | 194A | 88 | N/A | N/A | N/A | N/A | N/A | N/A | N/A | N/A | N/A | 256A/812 |
| | | | | | | | | | | | | John H Robinson, | | | | | |
| | | | | | | l | | | | | | Blanche Eagon, Est of | l | | | | |
| | | | | | | l | | | 1 | | | George F Eagon, decd, | | | | 1 | 1 |
| ŀ | | | | | | l | | | 1 | | 0.11. 0 | | | | | | |
| 1 1 | | | | | | l | | | 1 | | Dallis Snyder & Muriel C | Mildred M Lartigue, Carl | | | | | i l |
| 1 1 | | l | | | l | l | | | 1 | | Snyder, Sam Beren & | L Eagon, Elva Robinson, | The Daking 0 s.s. | Vatharina & O. Liaum: D | | | |
| 1 1 | | l | | | l | l | | | | South Penn Natural Gas | Sarah Beren, dba Snyder | Est of John H Robinson, | Elva Robinson & Mary | Katherine A & Harry R | | Carl & Dorothy Louise | Perkins Oil & Gas Inc to |
| 1 1 | | l | | | l | l | | | South Penn Oil Company | Company to Dallis Snyder | and Beren to John H | decd, & Mary Ellen Davis | | Cronin Jr to Charles E & | Vethern C Pand to Carl | Perkins to Perkins Oil | TH Exploration LLC: |
| 1 | | l | <u> </u> | | Ι. | l | | J A Phillips to South Penn | to South Penn Natural | & Sam Beren dba Snyder | Robinson & George F | to Elva Robinson & Mary | | Kathryn C Reed: | Kathryn C Reed to Carl Perkins: 55A/54 | and Gas Inc: 84A/9 | 251A/463 |
| 10*31435 | 12-3-13.1 | М | HENRY AND NANCY GARNER | J A PHILLIPS | 1/8+ | 55 | 394 | Oil Company: 56/284 | Gas Company: 33A/455 | & Beren: 39A/33 | Eagon: 39A/38 | Ellen Davis: 43A/440 | Harry R Cronin: 44A/92 | 51A/241 | Perkins: 55A/54 | and Gas Inc. 64A/9 | 231A/403 |
| 1 | | l | HAMMETT LAND & MINERALS LLC SAMUEL C | L | l | | | | l | | l | | | 11/4 | N/A | N/A | N/A |
| 10*39163 | 12-3-13.1 | M | | TH EXPLORATION LLC | 1/8+ | 263A | 282 | N/A | N/A | N/A | N/A | N/A | N/A | N/A N/A | N/A N/A | N/A | N/A |
| 10*21681 | | | | TH EXPLORATION LLC | 1/8+ | 214A | 358 | N/A | N/A | N/A | N/A | N/A | N/A | | N/A N/A | N/A N/A | N/A |
| 10*22229 | 12-2-19 | | | TH EXPLORATION LLC | 1/8+ | 204A | 150 | N/A | N/A | N/A | N/A | N/A | N/A N/A | N/A N/A | N/A N/A | N/A | N/A |
| 10*22230 | 12-2-19 | N N | JOHN P SNYDER | TH EXPLORATION LLC | 1/8+ | 204A | 146 | N/A | N/A | N/A | N/A N/A | N/A N/A | N/A N/A | N/A N/A | N/A | N/A | N/A |
| 10*22692 | 12-2-19 | N N | | TH EXPLORATION LLC | 1/8+ | 209A | 295 | N/A | N/A | N/A | N/A N/A | N/A N/A | N/A N/A | N/A N/A | N/A | N/A | N/A |
| 10.52007 | 12-2-19 | l IN | JOHN M PARSONS & ANTOINETTE L COSTANTINO HAMMETT LAND & MINERALS LLC SAMUEL C | TH EXPLORATION LLC | 1/8+ | 209A | 287 | N/A | N/A | N/A | N/A | N/A | IN/A | 13/2 | 1975 | 1,4,, | 1 |
| 10*23029 | 12-2-19 | l N | 1 | TH EXPLORATION LLC | 1/8+ | 209A | 285 | N/A | N/A | N/A | N/A | N/A | N/A | N/A | N/A | N/A | N/A |
| 10*23512 | 12-2-19 | N | | TH EXPLORATION LLC | 1/8+ | 212A | 59 | N/A N/A | N/A N/A | N/A | N/A | N/A | N/A | N/A | N/A | N/A | N/A |
| 10*23512 | 12-2-19 | N N | | TH EXPLORATION LLC | 1/8+ | 212A 212A | 521 | N/A N/A | N/A N/A | N/A N/A | N/A N/A | N/A | N/A | N/A | N/A | N/A | N/A |
| 10*23719 | 12-2-19 | | | TH EXPLORATION LLC | 1/8+ | 212A 213A | 410 | N/A N/A | N/A N/A | N/A N/A | N/A N/A | N/A | N/A | N/A | N/A | N/A | N/A |
| 10*23797 | 12-2-19 | N | | TH EXPLORATION LLC | 1/8+ | 213A 213A | 703 | N/A N/A | N/A | N/A | N/A | N/A | N/A | N/A | N/A | N/A | N/A |
| 10*23797 | 12-2-19 | N | JAMES H PARSONS JR | TH EXPLORATION LLC | 1/8+ | 215A 215A | 262 | N/A N/A | N/A N/A | N/A | N/A N/A | N/A | N/A | N/A | N/A | N/A | N/A |
| 10*24004 | 12-2-19 | N | | TH EXPLORATION LLC | 1/8+ | 215A | 437 | N/A | N/A | N/A | N/A | N/A | N/A | N/A | N/A | N/A | N/A |
| 10*24148 | 12-2-19 | N | | TH EXPLORATION LLC | 1/8+ | 212A | 517 | N/A | N/A | N/A | N/A | N/A | N/A | N/A | N/A | N/A | N/A |
| 10*24175 | | | | TH EXPLORATION LLC | | 214A | | N/A | N/A | N/A | N/A | N/A | N/A | N/A | N/A | N/A | N/A |
| | | | , | /** LO!# !!!O!T LLC | /0. | | | ,,, | | | 1 .41 | | | | | | |

| Lease ID | TMP | Tag | Grantor, Lessor, Etc. | Grantee, Lessee, Etc. | Royalty | Deed B | ook/Page | Assignment | Assignment | Assignment | Assignment | Assignment | Assignment | Assignment | Assignment | Assignment | Assignment |
|----------|----------|-----------------|---|---------------------------------------|---------|--------------|------------|----------------------------|------------------------|--------------------------|--------------------------|--------------------------|-------------------------|------------------------------|--------------------------|------------------------|--------------------------------|
| | | | | | T | | | | | | | | | | | | |
| | . | | 2011 WILLIAM F ROWLAND & CONNIE J ROWLAND | | 1 . | 1 | | | | l . | | | | **** | 1 1/4 | N/A | N/A |
| 10*24775 | | | IRREVOCABLE TRUST DATED OCTOBER 28, 2011 | TH EXPLORATION LLC | 1/8+ | 220A | 289 | N/A | N/A | N/A | N/A | N/A | N/A | N/A N/A | N/A N/A | N/A | N/A |
| 10*25009 | | | FRANCES E ALLOWAY | TH EXPLORATION LLC | 1/8+ | | 887 | N/A | N/A | N/A | N/A | N/A | N/A N/A | N/A N/A | N/A N/A | N/A | N/A |
| 10*26923 | | | CHRISTOPHER TILLMAN AND KELLY L TILLMAN | TH EXPLORATION LLC | 1/8+ | 225A | 771 | N/A | N/A | N/A | N/A | N/A N/A | N/A N/A | N/A | N/A | N/A | N/A |
| 10*26986 | | | ROBERT FRANKLIN II FONNER AND KARYN FONNER | TH EXPLORATION LLC | 1/8+ | 226A | 407 | N/A N/A | N/A N/A | N/A N/A | N/A N/A | N/A N/A | N/A N/A | N/A | N/A | N/A | N/A |
| 10*27548 | | | JOHN IHNATOLYA AND CHARLOTTE IHNATOLYA BECKY LANE LLC | TH EXPLORATION LLC | 1/8+ | | 590 | N/A N/A | N/A N/A | N/A N/A | N/A N/A | N/A | N/A | N/A | N/A | N/A | N/A |
| 10*27549 | | | BETTY JANE RICHARDSON FONNER | TH EXPLORATION LLC TH EXPLORATION LLC | 1/8+ | 232A 232A | 716 720 | N/A N/A | N/A N/A | N/A N/A | N/A | N/A | N/A | N/A | N/A | N/A | N/A |
| 10*27963 | | | STONE HILL MINERALS HOLDINGS LLC | TH EXPLORATION LLC | 1/8+ | 232A | 339 | N/A | N/A | N/A | N/A | N/A | N/A | N/A | N/A | N/A | N/A |
| 10 27303 | , 12-2-1 | ' '` | STONE THEE MINERALS HOLDINGS ELC | TH EXPLORATION ELC | 1/67 | 232A | 333 | 19/6 | 10/0 | 19/5 | 14/5 | 19/5 | 197. | | .,,,,, | | |
| 10*28038 | 12-2-19 | N | CHRISTINE C CONNOR AND WILLIAM KYLE CONNOR | TH EXPLORATION LLC | 1/8+ | 234A | 623 | N/A | N/A | N/A | N/A | N/A | N/A | N/A | N/A | N/A | N/A |
| | | | | | 1 | | | | | | | John II Dobinon | | | | | |
| ł | | | | | | 1 | | | | | | John H Robinson, | | | | | l l |
| | | | | | | | | | | | | Blanche Eagon, Est of | | | | | |
| | | | | | 1 | 1 | | | | | l | George F Eagon, decd, | | | | | |
| | | | | | | | l | - | | | Dallis Snyder & Muriel C | | | | | | 1 |
| 1 | | | | i | 1 | 1 | | | | | Snyder, Sam Beren & | L Eagon, Elva Robinson, | | | | | 1 |
| | 1 | 1 | | 1 | 1 | | 1 | | | South Penn Natural Gas | Sarah Beren, dba Snyder | Est of John H Robinson, | Elva Robinson & Mary | Katherine A & Harry R | | | |
| | 1 | - 1 | | | | | 1 | l | South Penn Oil Company | Company to Dallis Snyder | and Beren to John H | decd, & Mary Ellen Davis | Ellen Davis to Andrew L | Cronin Jr to Charles E & | | Carl & Dorothy Louise | Perkins Oil & Gas Inc to |
| | | 1 | | 1 | 1 | 1 | 1 | J A Phillips to South Penn | to South Penn Natural | & Sam Beren dba Snyder | Robinson & George F | to Elva Robinson & Mary | Henry, Charles E Reed & | Kathryn C Reed: | Kathryn C Reed to Carl | Perkins to Perkins Oil | TH Exploration LLC: |
| 10*31435 | 12-2-19 | N N | HENRY AND NANCY GARNER | J A PHILLIPS | 1/8+ | 55 | 394 | Oil Company: 56/284 | Gas Company: 33A/455 | & Beren: 39A/33 | Eagon: 39A/38 | Ellen Davis: 43A/440 | Harry R Cronin: 44A/92 | 51A/241 Name Change - CNG | Perkins: 55A/54 | and Gas Inc: 84A/9 | 251A/463 |
| | | | | | | | | | | | | | | | 1 | | 1 |
| | | | | 1 | | 1 | | | | | | | Merger - CNG | Producing Company | Merger - Dominion | Merger - Consol Gas | 1 |
| i | 1 | l l | | | | 1 | | |] | | Consolidated Gas Supply | Consolidated Gas | Development Company | changed name into | Exploration & Production | Company merged with | l |
| | | | | | | | | | South Penn Oil Company | Hope Natural Gas | Corp to Consolidated Gas | Transmission Corp to | merged with and into | Dominion Exploration & | Inc merger with and into | and into CNX Gas | CNX Gas Company LLC |
| 1 | | | | | | | | J A Phillips to South Penn | to Hope Natural Gas | Company to Consolidated | Transmission Corp: | CNG Development | CNG Producing Company | Producing Inc | Consol Gas Company: CB | Company LLC: MB | to TH Exploration LLC: |
| 10*39464 | 12-2-19 | l N | ROBERT AND SARAH J COFFIELD | J A PHILLIPS | 1/8+ | 55 | 216 | Oil Company: 55/235 | Company: 9A/227 | Gas Supply Corp: 233/387 | 66A/69 | Company: 67A/452 | Eff. 1/1/1991 | 5/10/2000 | 13/108 | 96/307 | 270A/479 |
| | | | | | | | | | | | | | | Name Change - CNG | | | i i |
| ł | ł | | | | 1 | | | | | 1 | | | Merger - CNG | Producing Company | Merger - Dominion | Merger - Consol Gas | 1 1 |
| | i | | | | Ī | | ł | 1 | | l | Consolidated Gas Supply | Consolidated Gas | Development Company | changed name into | Exploration & Production | Company merged with | l |
| | 1 | | | İ | 1 | | 1 | 1 | South Penn Oil Company | Hope Natural Gas | Corp to Consolidated Gas | Transmission Corp to | merged with and into | Dominion Exploration & | | and into CNX Gas | CNX Gas Company LLC |
| | | | | | İ | | | J A Phillips to South Penn | to Hope Natural Gas | Company to Consolidated | Transmission Corp: | CNG Development | CNG Producing Company | Producing Inc | Consol Gas Company: CB | Company LLC: MB | to TH Exploration LLC: |
| 10*39465 | 12-2-19 | N | ROBERT AND SARAH J COFFIELD | J A PHILLIPS | 1/8+ | 55 | 212 | Oil Company: 55/235 | Company: 9A/227 | Gas Supply Corp: 233/387 | 66A/69 | Company: 67A/452 | Eff. 1/1/1991 | 5/10/2000 | 13/108 | 96/307 | 270A/479 |
| 10*23350 | 12-3-12 | P | RODNEY DEAN JACKSON | TH EXPLORATION LLC | 1/8+ | 211A | 235 | N/A | N/A | N/A | N/A | N/A | N/A | N/A | N/A | N/A | N/A |
| 10*23494 | 12-3-12 | P | SAMANTHA FAYE JACKSON | TH EXPLORATION LLC | 1/8+ | 212A | 55 | N/A | N/A | N/A | N/A | N/A | N/A | N/A | N/A | N/A | N/A |
| | | | | | | | | | | | | | | Name Change - CNG | Manage Deminion | Merger - Consol Gas | |
| | 1 | i i | | | 1 | 1 | | | | | | | Merger - CNG | Producing Company | Merger - Dominion | - | 1 |
| - 1 | | | | l | 1 | | | | | | Consolidated Gas Supply | Consolidated Gas | Development Company | changed name into | Exploration & Production | Company merged with | CNY C C |
| 1 | | | | | | 1 | I | | South Penn Oil Company | Hope Natural Gas | Corp to Consolidated Gas | Transmission Corp to | merged with and into | Dominion Exploration & | Inc merger with and into | and into CNX Gas | CNX Gas Company LLC |
| l | | | | | | 1 | I | J A Phillips to South Penn | to Hope Natural Gas | Company to Consolidated | | CNG Development | CNG Producing Company | Producing Inc | Consol Gas Company: CB | | to TH Exploration LLC: |
| 10*39464 | 12-3-12 | P | ROBERT AND SARAH J COFFIELD | J A PHILLIPS | 1/8+ | 55 | 216 | Oil Company: 55/235 | Company: 9A/227 | Gas Supply Corp: 233/387 | 66A/69 | Company: 67A/452 | Eff. 1/1/1991 | 5/10/2000 | 13/108 | 96/307 | 270A/479 |
| | | | | | | | | | | | | | | Name Change - CNG | Manage Desired | Margar - Cancal Gas | |
| l | 1 | | | | 1 | 1 | I | | | | I | l | Merger - CNG | Producing Company | Merger - Dominion | Merger - Consol Gas | |
| i | | | | | | 1 | l | | | | Consolidated Gas Supply | Consolidated Gas | Development Company | changed name into | Exploration & Production | Company merged with | CNIV Con Company II C |
| | | | | | | 1 | 1 | | South Penn Oil Company | Hope Natural Gas | Corp to Consolidated Gas | Transmission Corp to | merged with and into | Dominion Exploration & | | and into CNX Gas | CNX Gas Company LLC |
| | | | | SOUTH PENN OIL | | 1 | 1 | | to Hope Natural Gas | Company to Consolidated | | CNG Development | CNG Producing Company | Producing Inc | Consol Gas Company: CB | Company LLC: MB | to TH Exploration LLC: |
| 10*39463 | 12-3-4.7 | R | J P COOPER ET AL | COMPANY | 1/8+ | 56 | 245 | N/A | Company: 9A/227 | Gas Supply Corp: 233/387 | 66A/69 | Company: 67A/452 | Eff. 1/1/1991 | 5/10/2000 | 13/108 | 96/307 | 270A/479 American Petroleum |
| | | | | | 1 | T | | | | | | | | | | 1 | |
| | | | | 1 | | 1 | 1 | 1 | | | | Į. | | | | | Partners LLC to TH |
| _ | | | | AMERICAN PETROLEUM | | 1 | | | | | | | | | | | Exploration LLC: |
| 10*22496 | 5-25-11. | 2 T | JAMES W KLUG | PARTNERS LLC | 1/8+ | 923 | 543 | N/A | N/A | N/A | N/A | N/A | N/A | N/A | N/A | N/A_ | 207A/706 American Petroleum |
| | | | | | | | | | | | | | | | | | |
| | | | | | | | l | 1 | | 1 | | | | | | | Partners Operating LLC |
| | | | | AMERICAN PETROLEUM | | 1 | | | | 1 | | | | 1 | 1 | 1 | to TH Exploration LLC: |
| 10*22494 | 5-25-11. | 4 U | EDWARD W KLUG & DIANNA KLUG JTWROS | PARTNERS LLC | 1/8+ | 920 | 109 | N/A | N/A | N/A | N/A | N/A | N/A | N/A | N/A | N/A | 42/109 |
| | | | | | | | | | | | • | | | | | | |

MEMORANDUM OF PARTIAL ASSIGNMENT OF OIL AND GAS LEASES

STATE OF WEST VIRGINIA \$

COUNTY OF WETZEL \$

This MEMORANDUM OF PARTIAL ASSIGNMENT OF OIL AND GAS LEASES (hereinafter, the "Memorandum") has been executed by and between PERKINS OIL & GAS, INC., a West Virginia corporation, whose address is 2966 Northwest Turnpike, Pennsboro, West Virginia 26415 (hereinafter the "Assignor"), and TH EXPLORATION, LLC, a Texas limited liability company (hereinafter the "Assignee") whose address is 1320 South University Drive, Suite 500, Fort Worth, Texas 76107. Assignor and Assignee are sometimes referred to herein, collectively, as the "Parties" and, individually, as a "Party." This Memorandum is being executed for the purpose of providing notice to third parties of the execution of a certain Partial Assignment of Oil and Gas Leases (hereinafter, the "Assignment"), by and between the Parties.

WHEREAS, Assignor is the current owner and lessee of certain oil and gas leases located in Wetzel County, West Virginia, covering specific parcels and being more particularly described on Exhibit "A" attached hereto and made a part hereof (collectively, the "Oil and Gas Leases").

In the Assignment dated effective as of the 15th day of October, 2020 (hereinafter, the "Effective Date") and this Memorandum, Assignor does hereby GRANT, BARGAIN, SELL, CONVEY, TRANSFER and ASSIGN unto Assignee, all right, title and interest in and to the Oil and Gas Leases INSOFAR AND ONLY INSOFAR as each lease and parcel covers those formations lying between two hundred (200) feet above and two hundred (200) feet below the formations commonly known to as the Utica/Point Pleasant Shale formations, or the stratigraphic equivalent thereof (such depths and formations being referred to as the "Assigned Formations"). The Assigned Formations are included with and part of the Assigned Rights as defined in the Assignment.

EXCLUDING THEREFROM AND EXCEPTING AND RESERVING UNTO THE ASSIGNOR, ITS SUCCESSORS AND ASSIGNS, THE <u>OVERRIDING ROYALTY INTEREST</u>, as defined in the Assignment.

The Assignment contains various other terms, provisions and conditions, all of which are incorporated herein by reference, and made a part hereof in all respects as though the same were fully set forth herein. To the extent that there are any inconsistencies between this Memorandum and the Assignment, the terms and provisions of the Assignment shall prevail.

Assignor does hereby bind itself and its successors and assigns to warrant and forever defend all and singular title to the Assigned Formations unto Assignee and Assignee's successors and assigns, against every person whomsoever lawfully claiming or to claim the same or any part thereof, by through, or under Assignor, but not otherwise.

This Memorandum is made expressly subject to the terms and conditions of the Purchase and Sale Agreement dated June, 24, 2020, by and between the Parties, all of which are fully incorporated herein by reference (the "Purchase Agreement").

This Memorandum may be executed in multiple counterparts, each of which shall be deemed an original instrument, but all such counterparts together shall constitute but one agreement.

[TWO SIGNATURE PAGES TO FOLLOW]

DPS LAND SERVICES-AMANDA 6000 TOWN CENTER BLVD STE 145 CANONSBURG PA 15317-5841

ASSIGNMENT OF OIL AND GAS LEASES

This ASSIGNMENT OF OIL AND GAS LEASES (hereinafter, "Assignment"), made the 7th day of October, 2021 (hereinafter, "Effective Date"), is by and between CNX GAS COMPANY LLC, a Virginia limited liability company, whose address is 1000 CONSOL Energy Drive, Suite 400, Canonsburg, Pennsylvania 15317 (hereinafter "Assignor") and TH EXPLORATION, LLC, a Texas limited liability company, whose address is 1320 S. University Drive, Suite 500, Fort Worth, Texas 76107 (hereinafter "Assignee"). All references in this Assignment to "Party" shall be deemed at all times to mean Assignor or Assignee and to "Parties" shall be deemed to mean both Assignor and Assignee. Capitalized terms used but not defined herein shall have the meaning given such terms in the Acreage Trade Agreement, by and between Assignor and Assignee dated May 26, 2021 (the "Trade Agreement").

WHEREAS, Assignor desires to assign all of Assignor's right, title and interest in and to the Assigned Rights (as defined below), as more particularly described in this Assignment.

NOW, THEREFORE, for and in consideration of TEN AND NO/100 DOLLARS (\$10.00) and other valuable consideration, the receipt and sufficiency of which are hereby acknowledged, Assignor does hereby GRANT, BARGAIN, ASSIGN, TRANSFER, AND CONVEY unto Assignee the following "Assigned Rights" expressly excluding the Retained Rights (as defined below):

- (a) All of Assignor's right, title, and interest in and to the oil and gas leases described on <u>Exhibit A</u> attached hereto and made a part hereof located in Wetzel County, West Virginia ("<u>Leases</u>") TO THE EXTENT AND ONLY TO THE EXTENT of the Utica/Point Pleasant Formation (as defined below) (the Leases limited to the Utica/Point Pleasant Formation are the "<u>Leasehold Rights</u>");
- (b) all rights expressly granted under the Leases including rights related to, or necessary in connection with, the ownership, exploration, drilling, development, or operation of the Leasehold Rights, including, without limitation, any pooling or unitization, any ability to shut-in a well(s), and the non-exclusive access rights to conduct seismic, geophysical, and other investigations, install pipelines, roadways, surface locations, water and/or power lines, impoundments, structures, tanks, gas gathering and/or metering facilities, and all other related facilities; and
- (c) to the extent the formations shallower than the Utica/Point Pleasant Formation are owned or controlled by Assignor, the non-exclusive right to penetrate and drill through, but not stimulate, perforate or produce, the formations shallower than the Utica/Point Pleasant Formation in order to drill and produce from the Utica/Point Pleasant Formation.

TO HAVE AND TO HOLD the Assigned Rights unto Assignee, its respective successors and assigns, subject to the terms of this Assignment.

"Retained Rights" means: (i) any and all existing oil and/or gas wells currently in, on, or pertaining to the Leases ("Retained Wells"), (ii) all depths and formations for each Lease described on Exhibit A other than the Utica/Point Pleasant Formation ("Retained Formations"), (iii) all rights relating to, or necessary in connection with, the ownership, exploration, drilling, development, or operation of the Retained Wells and Retained Formations, including, without limitation, any pooling or unitization, any ability to shut-in any Retained Wells, and the non-exclusive access rights to conduct seismic, geophysical, and other investigations, install pipelines, roadways, surface locations, water and/or power lines,

STATE OF WEST VIRGINIA
COUNTY OF WETZEL

ASSIGNMENT AND CONVEYANCE

THIS ASSIGNMENT AND CONVEYANCE (the "Assignment") is made and entered into this 18th day of May, 2018, and made effective December 12, 2017 (the "Effective Date"), by and between AMERICAN PETROLEUM PARTNERS OPERATING, LLC, (hereinafter "Assignor") and TH EXPLORATION, LLC (hereinafter "Assignee") pursuant to the terms of that certain Acreage Trade Agreement between the Assignor and the Assignee dated December 12, 2017 (the "Acreage Trade Agreement"). Capitalized terms used but not defined herein and defined in the Acreage Trade Agreement shall have the meanings given to such terms in the Acreage Trade Agreement.

WITNESSETH:

WHEREAS, Assignor desires to assign, set over, and transfer to Assignee all of Assignor's right, title, and interest in and to those certain Oil and Gas Leases situated in Wetzel County, West Virginia, as described in Exhibit "A", attached hereto and made a part hereof (hereinafter the "Leases"); and

WHEREAS, Assignor desires to assign, set over, and transfer to Assignee all of Assignor's right, title, and interest in and to the Leases as described below.

NOW, THEREFORE, for good and valuable consideration, the receipt and sufficiency of which are hereby acknowledged, and subject to the limited warranties, restrictions and conditions hereinafter mentioned, the parties hereto, intending to be legally bound, do covenant and agree as follows:

1. <u>Assignment.</u> Assignor does hereby grant, bargain, sell, convey, deliver, assign, set over and transfer, as of the Effective Date, to Assignee, its respective successors and assigns, forever, all of Assignor's right, title and interest in and to the Leases, and the lands covered thereby, together with all rights incident thereto and appurtenances thereon.

TO HAVE AND TO HOLD such right, title and interest in and to the Leases unto Assignee or its designee, and their respective successors and assigns, forever, in accordance with the provisions of this Assignment.

2. <u>Special Warranty</u>. Assignor represents and warrants that Assignor has not conveyed or otherwise encumbered (other than Permitted Encumbrances) its interest in the

STATE OF WEST VIRGINIA
COUNTY OF MARSHALL

ASSIGNMENT AND CONVEYANCE

THIS ASSIGNMENT AND CONVEYANCE (the "Assignment") is made and entered into this 18th day of May, 2018, and made effective December 12, 2017 (the "Effective Date"), by and between AMERICAN PETROLEUM PARTNERS OPERATING, LLC, (hereinafter "Assignor") and TH EXPLORATION, LLC (hereinafter "Assignee") pursuant to the terms of that certain Acreage Trade Agreement between the Assignor and the Assignee dated December 12, 2017 (the "Acreage Trade Agreement"). Capitalized terms used but not defined herein and defined in the Acreage Trade Agreement shall have the meanings given to such terms in the Acreage Trade Agreement.

WITNESSETH:

WHEREAS, Assignor desires to assign, set over, and transfer to Assignee all of Assignor's right, title, and interest in and to those certain Oil and Gas Leases situated in Marshall County, West Virginia, as described in Exhibit "A", attached hereto and made a part hereof (hereinafter the "Leases"); and

WHEREAS, Assignor desires to assign, set over, and transfer to Assignee all of Assignor's right; title, and interest in and to the Leases as described below.

NOW, THEREFORE, for good and valuable consideration, the receipt and sufficiency of which are hereby acknowledged, and subject to the limited warranties, restrictions and conditions hereinafter mentioned, the parties hereto, intending to be legally bound, do covenant and agree as follows:

1. <u>Assignment.</u> Assignor does hereby grant, bargain, sell, convey deliver, assign, set over and transfer, as of the Effective Date, to Assignee, its respective successors and assigns, forever, all of Assignor's right, title and interest in and to the Leases, and the lands covered thereby, together with all rights incident thereto and appurtenances thereon.

TO HAVE AND TO HOLD such right, title and interest in and to the Leases unto Assignee or its designee, and their respective successors and assigns, forever, in accordance with the provisions of this Assignment.

2. <u>Special Warranty.</u> Assignor represents and warrants that Assignor has not conveyed or otherwise encumbered (other than Permitted Encumbrances) its interest in the

Marshall County
Jan Pest, Clerk
Instrument 1440860
05/25/2018 @ 02:36:09 PM
ASSIGNMENTS
Book 42 @ Page 109
Pages Recorded 9
Recording Cost \$ 15.00

WY-AGIR-0009

UPS LAND SERVICES-AMONGR 6000 TOWN CENTER BLVD STE, 145 CANGNOROUSE FA 15317-5841

MEMORANDUM OF SURFACE USE AGREEMENT

This Memorandum of Surface Use Agreement ("Memorandum") made this day of New 2021 by and between Charles Lee & Betty Jean Huggins, husband and wife, whose address is 5352 Palmer Ridge Road, Proctor, WV 26055, (hereinafter collectively called "Surface Owner"), and TH EXPLORATION, LLC, a Texas limited liability company, with an address of 1320 S. University Drive, Suite 500, Fort Worth, TX 76107, (hereinafter called "Company").

WITNESSETH

For and in consideration of the sum of Ten Dollars (\$10.00) and other good and valuable consideration, the receipt and sufficiency of which is hereby acknowledged, and intending to be legally bound, Surface Owner did make and execute in favor of Company a Surface Use Agreement (the "Agreement") dated flex 35, 2021 and made effective 15, 2021 which provides for a five (5) year term ("Agreement Term") covering Surface Owner's interest in the following described lands (the "Lands"):

The Lands are located, all or part, in Proctor District, Wetzel County, State of West Virginia, and Including lands identified as: 12-8-16, and described for the purposes of this Memorandum as containing 39.19 acres, and Lands located, all or part, in Proctor District, Wetzel County, State of West Virginia, and including all contiguous or appurtenant lands owned by Surface Owner, as described in that certain deed dated July 1, 1987 and recorded in the office of the County Clerk of the aforesaid County in Deed Book, 322-120.

The Company desires to use the portion of Land labeled as "Limit of Disturbance – Pad" and "Limit of Disturbance – Access Road" on the attached Exhibit A for the construction and installation of access roads, drilling pads, tanks, fences, pits and any other facilities or equipment necessary or convenient for the drilling, completion, production, operation, and maintenance of the Company's operations on or off the Land as well as to lay, maintain, excavate, construct, survey, re-construct, operate, tie into, inspect, enlarge, repair, replace, alter, clear trees and other obstructions, and remove, one or more above and/or below ground pipelines, whether permanent or temporary, with fittings and appliances, for the transportation of potable and non-potable fresh water, produced water, completion backflow water, oil, gas and other liquid or gaseous products/substances to and from wells drilled, or to be drilled, on or off the Lands and the Surface Owner is agreeable to the same on the terms and conditions set out in the Agreement.

The Agreement also grants unto Company, Surface Owner's consent to and an easement for the drilling, production, and operation of shallow and deep horizontal or vertical oil and gas wells at any legal location(s) upon the surface of the Lands pursuant to W. Va. Code §§ 22-6A and 22C-9-7(b)(4) and applicable regulations.

The Agreement, with all of its terms, covenants and other provisions, is referred to and incorporated into this Memorandum for all purposes. This Memorandum is placed of record for the purpose of giving notice of the Agreement. Nothing contained in this Memorandum will alter or amend any of the terms and provisions of the Agreement. In the event of any conflict between this Memorandum and the Agreement, the terms and conditions of the Agreement shall control.

IN WITNESS WHEREOF this Memorandum of Surface Use Agreement is executed as of the date first above written.

Surface Owner

Charles Lee Huggins

Betty Jean Hilmins

Company: TH EXPLORATION, LLC

Name: Benjamin J. Irwin

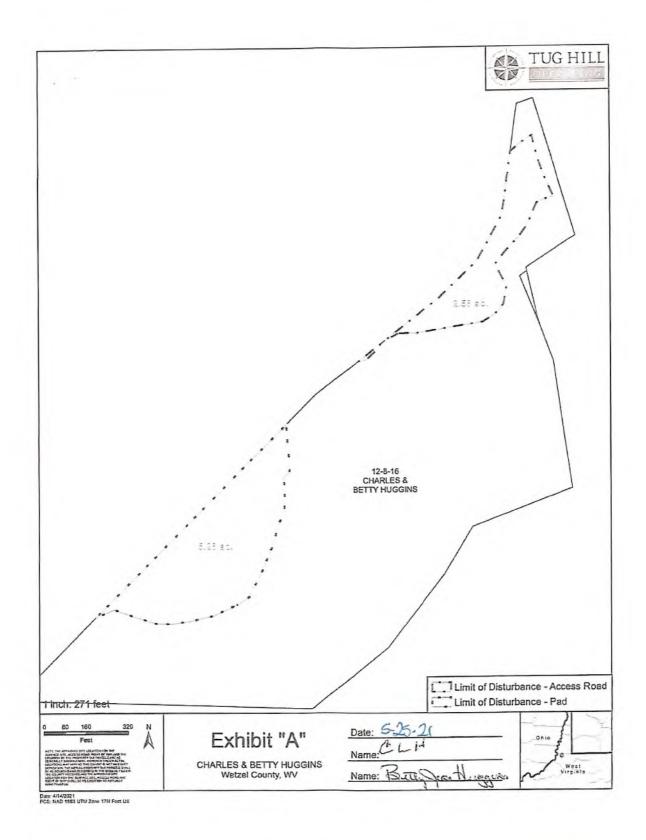
Title: Attorney-in-Fact

APR 28 2021

ACKNOWLEDGEMENT

| STATE OF WEST VIRGINIA) | |
|--|---|
| COUNTY OF WETZEL) | S: |
| On this the 25 day of May , 2021, befundersigned authority, personally appeared Charles Lee | ore me, a notary public, the Huggins, known to me (or |
| satisfactorily proven) to be the person whose name is subsc and acknowledged that he/she executed the same for the pu IN WITNESS WHEREOF, I hereunto set my han | ibed to the within instrument, rposes therein contained. |
| My Commission Expires August 2014 Signature: Notary Pub | Task ic |
| Name/Notary Public (print): 19.66 Foother | |
| ACKNOWLEDGEMENT | OFFICIAL SEAL NOTARY PUBLIC STATE OF WEST VIRGINIA MICAH FF ATHER |
| STATE OF WEST VIRGINIA) | HC 71 EDX 132 E ELLAMORE, WV 26267 My commission expires August 8, 2021 |
| COUNTY OF WETZEL | S: |
| On this the 15 day of 16.1. 2021, bet undersigned authority, personally appeared Betty Jean satisfactorily proven) to be the person whose name is subscand acknowledged that he/she executed the same for the pull IN WITNESS WHEREOF, I hereunto set my han | ibed to the within instrument, rposes therein contained. |
| My Commission Expires Signature: Notary Pub | RV |
| Name/Notary Public (print): Mech Feather | ~~~ |
| ACKNOWLEDGEMENT | OFFICIAL SEAL NOTARY PUBLIC STATE OF WEST VIRGINIA MICAH FF ATHER HOTH EDX 132 E ELLAMORE, NY 28287 |
| COMMONWEALTH OF PENNSYLVANIA) | My commission expires Angust 8, 2021 |
|) : | S: |
| COUNTY OF WASHINGTON) | |
| On this, the day of | C, a Texas limited liability ized to do so, executed the |
| IN WITNESS WHEREOF, I hereunto set my han | d and official seal. |
| | 0.1 |
| My Commission Expires: 2/6/24 Signature: Notary | |
| Name/Notary Public (print): Dan G. Delnic | Commonwealth of Pennsylvania - Notary Seal David Gabriel Detailo, Notary Public Washington County My commission expires February 16, 2024 |
| Prepared by and please return to: TH Exploration, LLC | |
| | Member, Pennsylvania Association of Notaries |

AFR 2 8 2027



APR 28 2022



FITHURA MORKO 198 LAND SERVICES 2000 FOMM CENTER MUJU 9TE 145 CANDIGENTO PA 15517-5841

MEMORANDUM OF SURFACE USE AGREEMENT

This Memorandum of Surface Use Agreement ("Memorandum") made this day of 2021 by and between Elnora Tuttle, by her Power-of-Attorney whose address is 6768 Proctor Creek Road, Proctor, WV 26055, (hereinafter collectively called "Surface Owner"), and TH EXPLORATION, LLC, a Texas limited liability company, with an address of 1320 S. University Drive, Suite 500, Fort Worth, TX 76107, (hereinafter called "Company").

WITNESSETH

For and in consideration of the sum of Ten Dollars (\$10.00) and other good and valuable consideration, the receipt and sufficiency of which is hereby acknowledged, and intending to be legally bound, Surface Owner did make and execute in favor of Company a Surface Use Agreement (the "Agreement") dated [14], 20 [2] and made effective [14], 20 [2] which provides for a ten (10) year term ("Agreement Term") covering Surface Owner's interest in the following described lands (the "Lands"):

The Lands are located, all or part, in Proctor District, Wetzel County, State of West Virginia, and including lands identified as: 12-8-15, and described for the purposes of this Memorandum as containing 39.2 acres, and Lands located, all or part, in Proctor District, Wetzel County, State of West Virginia, and including all contiguous or appurtenant lands owned by Surface Owner, as described in that certain deed dated July 25, 1985 and recorded in the office of the County Clerk of the aforesaid County in Deed Book, 315-62.

The Company desires to use the portion of Land labeled as "Limit of Disturbance – Pad" and "Limit of Disturbance – Access Road" on the attached Exhibit A for the construction and installation of access roads, drilling pads, tanks, fences, pits and any other facilities or equipment necessary or convenient for the drilling, completion, production, operation, and maintenance of the Company's operations on or off the Land as well as to lay, maintain, excavate, construct, survey, re-construct, operate, tie into, inspect, enlarge, repair, replace, alter, clear trees and other obstructions, and remove, one or more above and/or below ground pipelines, whether permanent or temporary, with fittings and appliances, for the transportation of potable and non-potable fresh water, produced water, completion backflow water, oil, gas and other liquid or gaseous products/substances to and from wells drilled, or to be drilled, on or off the Lands and the Surface Owner is agreeable to the same on the terms and conditions set out in the Agreement.

The Agreement also grants unto Company, Surface Owner's consent to and an easement for the drilling, production, and operation of shallow and deep horizontal or vertical oil and gas wells at any legal location(s) upon the surface of the Lands pursuant to W. Va. Code §§ 22-6A and 22C-9-7(b)(4) and applicable regulations.

The Agreement, with all of its terms, covenants and other provisions, is referred to and incorporated into this Memorandum for all purposes. This Memorandum is placed of record for the purpose of giving notice of the Agreement. Nothing contained in this Memorandum will alter or amend any of the terms and provisions of the Agreement. In the event of any conflict between this Memorandum and the Agreement, the terms and conditions of the Agreement shall control.

IN WITNESS WHEREOF this Memorandum of Surface Use Agreement is executed as of the date first above written.

Surface Owner:

Sandra Murriner
Power-of-Attorney

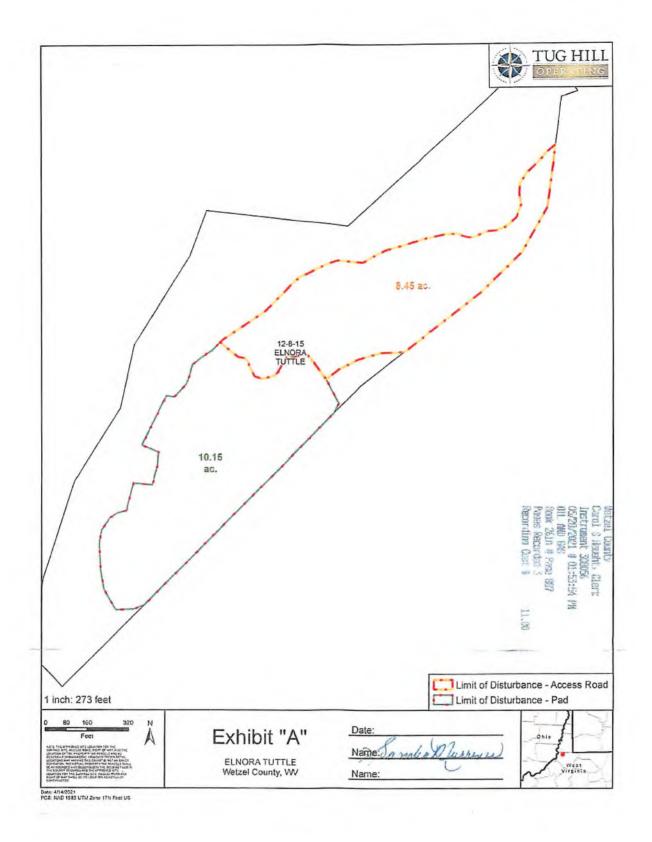
Company: TH EXPLORATION, LLC

Name: Benjamin J. Irwin Title: Attorney-in-Fact

APR 9.8 7027

I -IVED

The state of the s



APR 2 8 2022

W Lispannent of Environmental Protection





P O Box 12359 Spring, Texas 77391-2359 www.swn.com

July 6, 2022

SENT VIA EMAIL

Oil and Gas Conservation Commission Attn: Ms. Susan Rose 601 57th Street SE Charleston, WV 25304

Re: Objection to Intentional Deviation of New Deep Well

Tug Hill Operating, LLC – Elmer N-14HU Tug Hill Operating, LLC – Elmer N-15HU Tug Hill Operating, LLC – Elmer N-16HU Tug Hill Operating, LLC – Elmer N-17HU

Dear Ms. Rose:

SWN Production Company, LLC ("SWN") hereby withdraws the May 11, 2022 objections to the above referenced applications filed on behalf of Tug Hill Operating, LLC.

If you have any questions or concerns, please contact the undersigned at (832) 796-6162 or via email at brandi_williams@swn.com.

Respectfully Submitted:

SWN Production Company, LLC

Brandi Williams, CPL

Brandi Williams

Staff Landman

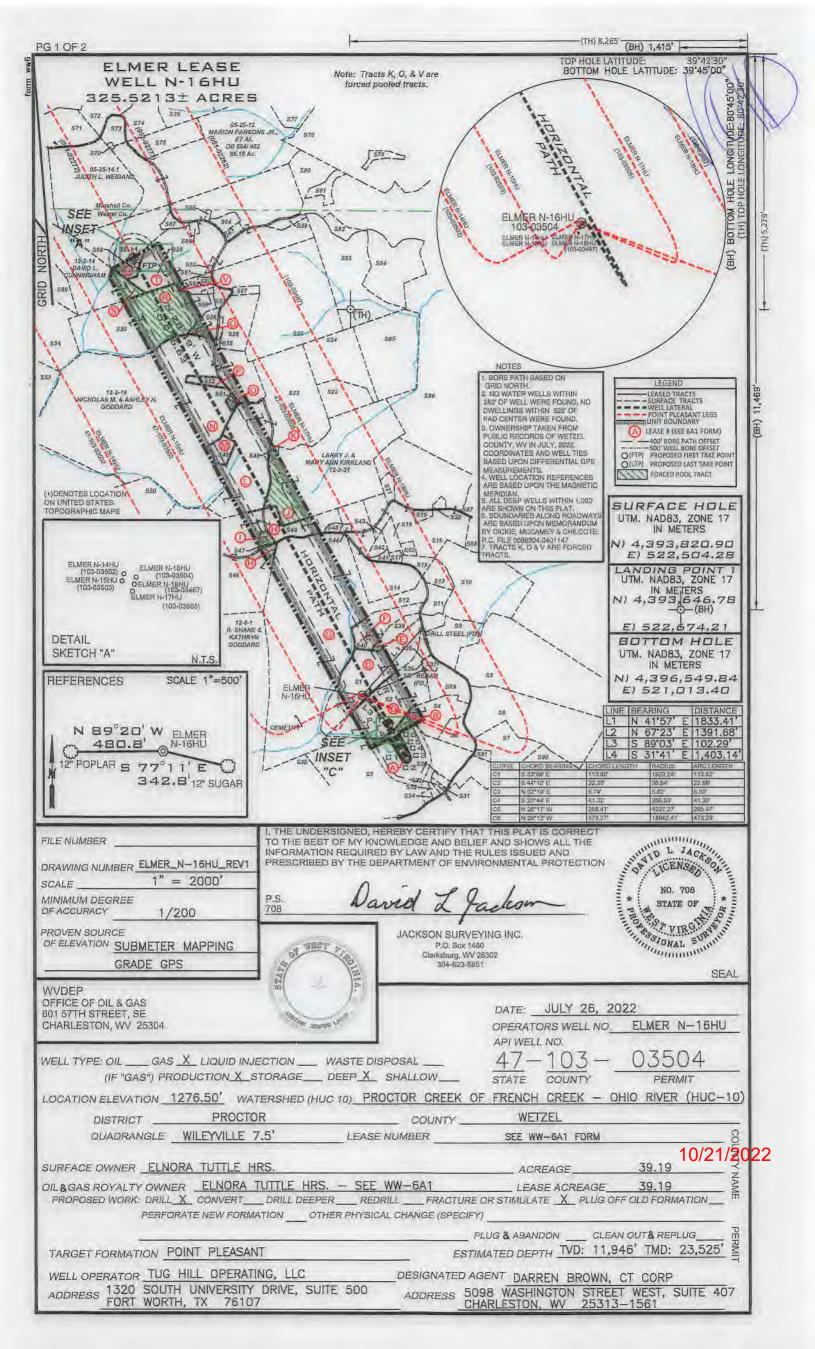
R2 2V+8

| Lease ID | TMP | Tag | Grantor, Lessor, Etc. | Grantee, Lessee, Etc. | Royalty | Deed Bo | ok/Page | Assignment | Assignment | Assignment | Assignment | Assignment | Assignment | Assignment | Assignment | Assignment | Assignment |
|----------|------------------------|------------|--|---------------------------------------|---------|--------------|-----------|----------------------------|------------------------|--------------------------|--------------------------|--------------------------|--------------------------|--------------------------|------------------------|------------------------|--------------------------|
| | | | | | 1 | ļ . | | | | | | John H Robinson, | | | | | |
| ŧ | | İ | | | | | | | | | | Blanche Eagon, Est of | | | | | |
| | | | | | | | | | | | | George F Eagon, decd, | | | | Į. | 1 |
| | | | | | | | | | | | Dallis Snyder & Muriel C | Mildred M Lartigue, Carl | | | | | |
| | | | | | l | | | | | | Snyder, Sam Beren & | L Eagon, Elva Robinson, | 1 | | | | 1 |
| 1 | | 1 | | | 1 | | | | | South Penn Natural Gas | Sarah Beren, dba Snyder | Est of John H Robinson, | Elva Robinson & Mary | Katherine A & Harry R | | | |
| | | | | | 1 | 1 | | | South Penn Oil Company | Company to Dallis Snyder | and Beren to John H | decd, & Mary Ellen Davis | Ellen Davis to Andrew L | Cronin Jr to Charles E & | | Carl & Dorothy Louise | Perkins Oil & Gas Inc to |
| | | | | | 1 | | | J A Phillips to South Penn | to South Penn Natural | & Sam Beren dba Snyder | Robinson & George F | to Elva Robinson & Mary | Henry, Charles E Reed & | Kathryn C Reed: | Kathryn C Reed to Carl | Perkins to Perkins Oil | TH Exploration LLC: |
| 10*31435 | 12-8-21.1 | В | HENRY AND NANCY GARNER | J A PHILLIPS | 1/8+ | 55 | 394 | Oil Company: 56/284 | Gas Company: 33A/455 | & Beren: 39A/33 | Eagon: 39A/38 | Ellen Davis: 43A/440 | Harry R Cronin: 44A/92 | 51A/241 | Perkins: 55A/54 | and Gas Inc: 84A/9 | 251A/463 |
| | | | | | | | | | | | | John H Robinson, | | | | | |
| | | | | | | ļ | | | | | | Blanche Eagon, Est of | | | | | i |
| l l | | 1 | | | | ì | | | | | | George F Eagon, decd, | | | | | 1 |
| - | | | | | | | | | | | Dallis Snyder & Muriel C | Mildred M Lartigue, Carl | | | | | 1 |
| | | | | | | | İ | | | ľ | Snyder, Sam Beren & | L Eagon, Elva Robinson, | | | | | 1 |
| | | | | | | | | | | South Penn Natural Gas | Sarah Beren, dba Snyder | Est of John H Robinson, | Elva Robinson & Mary | Katherine A & Harry R | | | 1 |
| 1 | | 1 | | | 1 | l | | | South Penn Oil Company | Company to Dallis Snyder | and Beren to John H | decd, & Mary Ellen Davis | | Cronin Jr to Charles E & | | Carl & Dorothy Louise | Darking Oil & Contract |
| 1 | 1 | i | | | 1 | | l | J A Phillips to South Penn | to South Penn Natural | & Sam Beren dba Snyder | Robinson & George F | to Elva Robinson & Mary | | Kathryn C Reed: | Kathryn C Reed to Carl | | Perkins Oil & Gas Inc to |
| | l | _ ا | UENDY AND MANCY CARNED | LA DIMILIDE | 1/8+ | 55 | 394 | Oil Company: 56/284 | Gas Company: 33A/455 | & Beren: 39A/33 | Eagon: 39A/38 | Ellen Davis: 43A/440 | Harry R Cronin: 44A/92 | 51A/241 | Perkins: 55A/54 | Perkins to Perkins Oil | TH Exploration LLC: |
| 10*31435 | 12-8-14 | E | HENRY AND NANCY GARNER | J A PHILLIPS | 1/8+ | 33 | 394 | Oil Company: 36/264 | Gas Company. 33A/433 | & Belefi. 33A/33 | Eagon, 39A/36 | Elleli Davis. 45A/440 | Harry K Croffill: 44A/92 | 31A/241 | Perkins: 55A/54 | and Gas Inc: 84A/9 | 251A/463 |
| - [| | 1 | | | | i | | | | | | John H Robinson, | | | | | |
| j | 1 | 1 | | | | | | | | | | Blanche Eagon, Est of | | | | | |
| | i | | | | | | | | | | | George F Eagon, decd, | | | | 1 | |
| | | | | | ļ | | | | | | Dallis Snyder & Muriel C | Mildred M Lartigue, Carl | | | | | |
| - | | | | l | | 1 | i | | | | Snyder, Sam Beren & | L Eagon, Elva Robinson, | | | | | |
| | | | | | l | | ŀ | | | South Penn Natural Gas | Sarah Beren, dba Snyder | Est of John H Robinson, | Elva Robinson & Mary | Katherine A & Harry R | | | i |
| 1 | | | | | | 1 | 1 | | South Penn Oil Company | | and Beren to John H | decd, & Mary Ellen Davis | | Cronin Jr to Charles E & | | Carl & Dorothy Louise | Perkins Oil & Gas Inc to |
| l | | | | | | i | 1 | J A Phillips to South Penn | | & Sam Beren dba Snyder | Robinson & George F | to Elva Robinson & Mary | | Kathryn C Reed: | Kathryn C Reed to Carl | Perkins to Perkins Oil | TH Exploration LLC: |
| 10*31435 | 12-8-13 | F | HENRY AND NANCY GARNER | J A PHILLIPS | 1/8+ | 55 | 394 | Oil Company: 56/284 | Gas Company: 33A/455 | & Beren: 39A/33 | Eagon: 39A/38 | Ellen Davis: 43A/440 | Harry R Cronin: 44A/92 | 51A/241 | Perkins: 55A/54 | and Gas Inc: 84A/9 | 251A/463 |
| | | | | | 1 | | | | | | | John H Robinson, | | | | | |
| | | | | | | 1 | l | | | | | Blanche Eagon, Est of | | | | | |
| | l | | | | | 1 | 1 | | | l | | George F Eagon, decd, | i | | | | |
| | | 1 | | | | ŀ | l | | l | | Dallis Snyder & Muriel C | Mildred M Lartigue, Carl | | | | i | |
| | | | | | | l | | | | | Snyder, Sam Beren & | L Eagon, Elva Robinson, | | | | | |
| İ | | i | | | | l | | | | South Penn Natural Gas | Sarah Beren, dba Snyder | Est of John H Robinson, | Elva Robinson & Mary | Katherine A & Harry R | | | |
| 1 | | | | | 1 | | l | | South Penn Oil Company | Company to Dallis Snyder | and Beren to John H | decd, & Mary Ellen Davis | Ellen Davis to Andrew L | Cronin Jr to Charles E & | | Carl & Dorothy Louise | Perkins Oil & Gas Inc to |
| ŀ | | | | | | | ł | J A Phillips to South Penn | to South Penn Natural | & Sam Beren dba Snyder | Robinson & George F | to Elva Robinson & Mary | Henry, Charles E Reed & | Kathryn C Reed: | Kathryn C Reed to Carl | Perkins to Perkins Oil | TH Exploration LLC: |
| 10*31435 | 12-8-1.2 | 1 . | HENRY AND NANCY GARNER | J A PHILLIPS | 1/8+ | 55 | 394 | Oil Company: 56/284 | Gas Company: 33A/455 | & Beren: 39A/33 | Eagon: 39A/38 | Ellen Davis: 43A/440 | Harry R Cronin: 44A/92 | 51A/241 | Perkins: 55A/54 | and Gas Inc: 84A/9 | 251A/463 |
| 10*21681 | 12-3-21.1 | . К | DOROTHY J HAAS | TH EXPLORATION LLC | 1/8+ | 214A | 358 | N/A | N/A | N/A | N/A | N/A | N/A | N/A | N/A | N/A | N/A |
| 10*22229 | 12-3-21.1 | | MURIEL A MILLER | TH EXPLORATION LLC | 1/8+ | 204A | 150 | N/A | N/A | N/A | N/A | N/A | N/A | N/A | N/A | N/A | N/A |
| 10*22230 | 12-3-21.1 | | JOHN P SNYDER | TH EXPLORATION LLC | 1/8+ | 204A | | N/A | N/A | N/A | N/A | N/A | N/A | N/A | N/A | N/A | N/A |
| 10*23007 | 12-3-21.1 | | JOHN M PARSONS & ANTOINETTE L COSTANTINO | TH EXPLORATION LLC | 1/8+ | 209A | | N/A | N/A | N/A | N/A | N/A | N/A | N/A | N/A | N/A | N/A |
| 10*23512 | 12-3-21.1 | | VIVIAN A PARSONS | TH EXPLORATION LLC | 1/8+ | 212A 212A | 59 521 | N/A N/A | N/A N/A | N/A N/A | N/A N/A | N/A N/A | N/A N/A | N/A N/A | N/A N/A | N/A N/A | N/A |
| 10*23697 | 12-3-21.1 | . K | RICHARD ALLEN FONNER AND LINDA M FONNER | TH EXPLORATION LLC TH EXPLORATION LLC | 1/8+ | 212A 213A | 410 | N/A N/A | N/A N/A | N/A N/A | N/A N/A | N/A N/A | N/A N/A | N/A N/A | N/A N/A | N/A N/A | N/A N/A |
| 10*23719 | 12-3-21.1 | | BRENDA S FONNER FREDERICK R FONNER AND PENELOPE G FONNER | TH EXPLORATION LLC | 1/8+ | 213A 213A | 703 | N/A N/A | N/A | N/A | N/A N/A | N/A | N/A | N/A N/A | N/A N/A | N/A N/A | N/A N/A |
| 10*23797 | 12-3-21.1 12-3-21.1 | . <u>к</u> | JAMES H PARSONS JR | TH EXPLORATION LLC | 1/8+ | | | N/A N/A | N/A | N/A | N/A N/A | N/A | N/A | N/A | N/A N/A | N/A N/A | N/A N/A |
| 10*23824 | 12-3-21.1 | K | JOHN E FONNER AND MICHELE D FONNER | TH EXPLORATION LLC | 1/8+ | | | N/A | N/A | N/A | N/A | N/A | N/A | N/A | N/A | N/A N/A | N/A |
| 10*24004 | 12-3-21.1 | | ROY C PARSONS | TH EXPLORATION LLC | 1/8+ | 212A | 517 | N/A | N/A | N/A | N/A | N/A | N/A | N/A | N/A | N/A | N/A |
| 10*24175 | 12-3-21.1 | | THOMAS L FONNER | TH EXPLORATION LLC | 1/8+ | 214A | 71 | N/A | N/A | N/A | N/A | N/A | N/A | N/A | N/A | N/A | N/A |
| 10*24602 | 12-3-21.1 | | HERBERT L MILLER AND BRENDA S MILLER | TH EXPLORATION LLC | 1/8+ | 215A | 402 | N/A | N/A | N/A | N/A | N/A | N/A | N/A | N/A | N/A | N/A |
| 10*25009 | 12-3-21.1 | | FRANCES E ALLOWAY | TH EXPLORATION LLC | 1/8+ | 220A | 887 | N/A | N/A | N/A | N/A | N/A | N/A | N/A | N/A | N/A | N/A |
| 10*26923 | 12-3-21.1 | | CHRISTOPHER TILLMAN AND KELLY L TILLMAN | TH EXPLORATION LLC | 1/8+ | 225A | 771 | N/A | N/A | N/A | N/A | N/A | N/A | N/A | N/A | N/A | N/A |
| 10*26986 | 12-3-21.1 | . К | ROBERT FRANKLIN II FONNER AND KARYN FONNER | TH EXPLORATION LLC | 1/8+ | 226A | | N/A | N/A | N/A | N/A | N/A | N/A | N/A | N/A | N/A | N/A |
| 10*27309 | 12-3-21.1 | K | JOHN IHNATOLYA AND CHARLOTTE IHNATOLYA | TH EXPLORATION LLC | 1/8+ | 229A | 590 | N/A | N/A | N/A | N/A | N/A | N/A | N/A | N/A | N/A | N/A |
| 10*27548 | 12-3-21.1 | K | BECKY LANE LLC | TH EXPLORATION LLC | 1/8+ | 232A | 716 | N/A | N/A | N/A | N/A | N/A | N/A | N/A | N/A | N/A | N/A |
| 10*27549 | 12-3-21.1 | | BETTY JANE RICHARDSON FONNER | TH EXPLORATION LLC | 1/8+ | 232A | 720 | N/A | N/A | N/A | N/A | N/A | N/A | N/A | N/A | N/A | N/A |
| 10*27963 | 12-3-21.1 | K | STONE HILL MINERALS HOLDINGS LLC | TH EXPLORATION LLC | 1/8+ | 232A | 339 | N/A | N/A | N/A | N/A | N/A | N/A | N/A | N/A | N/A | N/A |
| 1. | | | | TIL 5701 00 47101 11 5 | 4.0 | 1 2244 | | | N/A | N/A | N/A | N/A | N/A | N/A | N/A | | |
| 10*28038 | 12-3-21.1 | L K | CHRISTINE C CONNOR AND WILLIAM KYLE CONNOR | THE EXPLORATION LLC | 1/8+ | 234A | 623 | N/A | N/A | I N/A | I N/A | I N/A | I IN/A | N/A | N/A | N/A | N/A |

| Lease ID | TMP | Tag | Grantor, Lessor, Etc. | Grantee, Lessee, Etc. | Royalty | Deed Bo | ok/Page | Assignment | Assignment | Assignment | Assignment | Assignment | Assignment | Assignment | Assignment | Assignment | Assignment |
|----------------------|--------------------|----------|--|---------------------------------------|---------|--------------|------------|----------------------------|------------------------|---|---|---|---|---|--|---|--|
| | | | | | | i I | | | | | | John H Robinson, | | | | | |
| 1 | | | | | | | | | | | | Blanche Eagon, Est of | | | | | |
| | | | | | 1 | | | | | | | George F Eagon, decd, | | | | | |
| 1 1 | ŀ | | | | | | | | | | Dallis Snyder & Muriel C | Mildred M Lartigue, Carl | | | | | |
| 1 1 | | | | | | | | | | South Done National God | Snyder, Sam Beren & | L Eagon, Elva Robinson, | Elva Robinson & Mary | Vasharina A P. Harra D | | | |
| | i | | | | | 1 | | | South Penn Oil Company | South Penn Natural Gas Company to Dallis Snyder | Sarah Beren, dba Snyder and Beren to John H | Est of John H Robinson, decd, & Mary Ellen Davis | | Katherine A & Harry R Cronin Jr to Charles E & | | Carl & Dorothy Louise | Perkins Oil & Gas Inc to |
| | | | | | | | | J A Phillips to South Penn | | & Sam Beren dba Snyder | Robinson & George F | to Elva Robinson & Mary | | Kathryn C Reed: | Kathryn C Reed to Carl | Carl & Dorothy Louise Perkins to Perkins Oil | TH Exploration LLC: |
| 10*31440 | 12-3-21.1 | ĸ | RACHEL AND JACOB COFFIELD | J A PHILLIPS | 1/8+ | 55 | 329 | Oil Company: 56/284 | Gas Company: 33A/455 | | Eagon: 39A/38 | Ellen Davis: 43A/440 | | 51A/241 | Perkins: 55A/54 | and Gas Inc: 84A/9 | 251A/463 |
| 10*22229 | 12-3-21.1 | | MURIEL A MILLER | TH EXPLORATION LLC | 1/8+ | 204A | | N/A | N/A | N/A | N/A | N/A | N/A | N/A | N/A | N/A | N/A |
| 10*22230 | 12-3-13 | | JOHN P SNYDER | TH EXPLORATION LLC | 1/8+ | 204A | 146 | N/A | N/A | N/A | N/A | N/A | N/A | N/A | N/A | N/A | N/A |
| 10*23007 | 12-3-13 | L | JOHN M PARSONS & ANTOINETTE L COSTANTINO | TH EXPLORATION LLC | 1/8+ | 209A | 287 | N/A | N/A | N/A | N/A | N/A | N/A | N/A | N/A | N/A | N/A |
| 10*23512 | 12-3-13 | | VIVIAN A PARSONS | TH EXPLORATION LLC TH EXPLORATION LLC | 1/8+ | 212A 212A | 59 521 | N/A N/A | N/A N/A | N/A N/A | N/A N/A | N/A N/A | N/A N/A | N/A N/A | N/A N/A | N/A N/A | N/A N/A |
| 10*23697 | 12-3-13 | | RICHARD ALLEN FONNER AND LINDA M FONNER | TH EXPLORATION LLC | 1/8+ | 213A | 410 | N/A | N/A N/A | N/A | N/A | N/A | N/A | N/A | N/A | N/A N/A | N/A N/A |
| 10*23719 10*23797 | 12-3-13 12-3-13 | | BRENDA S FONNER FREDERICK R FONNER AND PENELOPE G FONNER | TH EXPLORATION LLC | 1/8+ | 213A | 703 | N/A | N/A | N/A | N/A | N/A | N/A | N/A | N/A | N/A | N/A |
| 10*23797 | 12-3-13 | | JAMES H PARSONS JR | TH EXPLORATION LLC | 1/8+ | 215A | 262 | N/A | N/A | N/A | N/A | N/A | N/A | N/A | N/A | N/A | N/A |
| 10*24004 | 12-3-13 | | JOHN E FONNER AND MICHELE D FONNER | TH EXPLORATION LLC | 1/8+ | 215A | 437 | N/A | N/A | N/A | N/A | N/A | N/A | N/A | N/A | N/A | N/A |
| 10*24148 | 12-3-13 | | ROY C PARSONS | TH EXPLORATION LLC | 1/8+ | 212A | 517 | N/A | N/A | N/A | N/A | N/A | N/A | N/A | N/A | N/A | N/A |
| 10*24175 | 12-3-13 | | THOMAS L FONNER | TH EXPLORATION LLC | 1/8+ | 214A | 71 | N/A | N/A | N/A | N/A | N/A N/A | N/A | N/A | N/A | N/A | N/A |
| 10*24602 | 12-3-13 | | HERBERT L MILLER AND BRENDA S MILLER | TH EXPLORATION LLC TH EXPLORATION LLC | 1/8+ | 215A 220A | 402 887 | N/A N/A | N/A N/A | N/A N/A | N/A N/A | N/A N/A | N/A N/A | N/A N/A | N/A N/A | N/A N/A | N/A N/A |
| 10*25009 10*26923 | 12-3-13 12-3-13 | | FRANCES E ALLOWAY CHRISTOPHER TILLMAN AND KELLY L TILLMAN | TH EXPLORATION LLC | 1/8+ | 225A | 771 | N/A | N/A | N/A | N/A | N/A | N/A | N/A | N/A N/A | N/A N/A | N/A N/A |
| 10*26923 | 12-3-13 | | DOROTHY J HAAS | TH EXPLORATION LLC | 1/8+ | 214A | 358 | N/A | N/A | N/A | N/A | N/A | N/A | N/A | N/A | N/A | N/A |
| 10*22229 | 12-3-48 | | MURIEL A MILLER | TH EXPLORATION LLC | 1/8+ | 204A | 150 | N/A | N/A | N/A | N/A | N/A | N/A | N/A | N/A | N/A | N/A |
| 10*22230 | 12-3-48 | | JOHN P SNYDER | TH EXPLORATION LLC | 1/8+ | 204A | 146 | N/A | N/A | N/A | N/A | N/A | N/A | N/A | N/A | N/A | N/A |
| 10*22692 | 12-3-48 | 0 | HERBERT L MILLER AND BRENDA S MILLER | TH EXPLORATION LLC | 1/8+ | 209A | 295 | N/A | N/A | N/A | N/A | N/A | N/A | N/A | N/A | N/A | N/A |
| 10*23007 | 12-3-48 | | JOHN M PARSONS & ANTOINETTE L COSTANTINO | TH EXPLORATION LLC | 1/8+ | 209A | 287 | N/A | N/A N/A | N/A N/A | N/A N/A | N/A N/A | N/A N/A | N/A N/A | N/A | N/A | N/A |
| 10*23512 | 12-3-48 | 0 | VIVIAN A PARSONS | TH EXPLORATION LLC TH EXPLORATION LLC | 1/8+ | 212A 212A | 59 521 | N/A N/A | N/A N/A | N/A N/A | N/A N/A | N/A N/A | N/A N/A | N/A N/A | N/A N/A | N/A N/A | N/A N/A |
| 10*23697 | 12-3-48 | 0 | RICHARD ALLEN FONNER AND LINDA M FONNER BRENDA S FONNER | TH EXPLORATION LLC | 1/8+ | 213A | 410 | N/A | N/A | N/A | N/A | N/A | N/A | N/A | N/A | N/A | N/A |
| 10*23719 10*23797 | 12-3-48 12-3-48 | - 6 | FREDERICK R FONNER AND PENELOPE G FONNER | TH EXPLORATION LLC | 1/8+ | 213A | 703 | N/A | N/A | N/A | N/A | N/A | N/A | N/A | N/A | N/A | N/A |
| 10*23824 | 12-3-48 | ō | JAMES H PARSONS JR | TH EXPLORATION LLC | 1/8+ | 215A | 262 | N/A | N/A | N/A | N/A | N/A | N/A | N/A | N/A | N/A | N/A |
| 10*24004 | 12-3-48 | | JOHN E FONNER AND MICHELE D FONNER | TH EXPLORATION LLC | 1/8+ | 215A | | N/A | N/A | N/A | N/A | N/A | N/A | N/A | N/A | N/A | N/A |
| 10*24148 | 12-3-48 | 0 | ROY C PARSONS | TH EXPLORATION LLC | 1/8+ | 212A | 517 | N/A | N/A | N/A | N/A | N/A | N/A | N/A | N/A | N/A | N/A |
| 10*24175 | 12-3-48 | 0 | THOMAS L FONNER | TH EXPLORATION LLC | 1/8+ | 214A | 71 | N/A N/A | N/A N/A | N/A N/A | N/A N/A | N/A N/A | N/A N/A | N/A N/A | N/A N/A | N/A | N/A |
| 10*25009 | 12-3-48 | 0 | FRANCES E ALLOWAY | TH EXPLORATION LLC TH EXPLORATION LLC | 1/8+ | 220A 225A | 887 771 | N/A N/A | N/A N/A | N/A N/A | N/A | N/A N/A | N/A N/A | N/A N/A | N/A N/A | N/A N/A | N/A N/A |
| 10*26923 10*26986 | 12-3-48 12-3-48 | 0 | CHRISTOPHER TILLMAN AND KELLY L TILLMAN ROBERT FRANKLIN II FONNER AND KARYN FONNER | TH EXPLORATION LLC | 1/8+ | 226A | 407 | N/A | N/A | N/A | N/A | N/A | N/A | N/A | N/A | N/A | N/A |
| 10*27309 | 12-3-48 | 6 | JOHN IHNATOLYA AND CHARLOTTE IHNATOLYA | TH EXPLORATION LLC | 1/8+ | 229A | | N/A | N/A | N/A | N/A | N/A | N/A | N/A | N/A | N/A | N/A |
| 10*27548 | 12-3-48 | 0 | BECKY LANE ILC | TH EXPLORATION LLC | 1/8+ | 232A | 716 | N/A | N/A | N/A | N/A | N/A | N/A | N/A | N/A | N/A | N/A |
| 10*27549 | 12-3-48 | 0 | BETTY JANE RICHARDSON FONNER | TH EXPLORATION LLC | 1/8+ | 232A | 720 | N/A | N/A | N/A | N/A | N/A | N/A | N/A | N/A | N/A | N/A |
| | | | | | l | | | | | | | | | | | | |
| 10*28038 | 12-3-48 | 0 | CHRISTINE C CONNOR AND WILLIAM KYLE CONNOR | TH EXPLORATION LLC | 1/8+ | 234A 253A | 623 349 | N/A N/A | N/A N/A | N/A N/A | N/A N/A | N/A N/A | N/A N/A | N/A N/A | N/A N/A | N/A N/A | N/A N/A |
| 10*29815 | 12-3-48 | 0 | RONALD W NICE AND JULIE A NICE HAMMETT LAND & MINERALS LLC SAMUEL C | TH EXPLORATION LLC | 1/0+ | 233A | 349 | 1 19/5 | 177 | 10/5 | 17/2 | 17/2 | 17/0 | 17/0 | 19/75 | IN/A | IN/A |
| 10*39161 | 12-3-48 | ۱ 。 | HAMMETT MANAGING MEMBER | TH EXPLORATION LLC | 1/8+ | 263A | 284 | N/A | N/A | N/A | N/A | N/A | N/A | N/A | N/A | N/A | N/A |
| 22 33101 | | † Ť | | | | | | | | | | | 14 | Name Change - CNG | | | |
| 1 | | | | | | | | 1 | | | Canadidated Cas County | Composited and Control | Merger - CNG | Producing Company | Merger - Dominion | Merger - Consol Gas | |
| | | 1 | | | 1 | | l | | South Penn Oil Company | Hope Natural Gas | Consolidated Gas Supply Corp to Consolidated Gas | Consolidated Gas Transmission Corp to | Development Company merged with and into | changed name into Dominion Exploration & | Exploration & Production Inc merger with and into | Company merged with | CNIV Can Commonwill C |
| | | | | SOUTH PENN OIL | | | | | to Hope Natural Gas | Company to Consolidated | Transmission Corp: | CNG Development | CNG Producing Company | Producing Inc | Consol Gas Company: CB | and into CNX Gas Company LLC: MB | CNX Gas Company LLC to TH Exploration LLC: |
| 1010010 | | 1 _ | J P COOPER ET AL | COMPANY | 1/8+ | 56 | 245 | N/A | Company: 9A/227 | Gas Supply Corp: 233/387 | | Company: 67A/452 | Eff. 1/1/1991 | 5/10/2000 | 13/108 | 96/307 | 270A/479 |
| 10*39463 | 12-3-4.2 | <u>Q</u> | J F COOPER ET AL | COMPANY | 1,0+ | 941 | 235 | 1 .,,,, | -sinpariti si y LLI | 2222207 | 55, 455 | | | 5, 25, 255 | 10,100 | 55/55/ | 2/00/4/3 |
| 10*19484 | 12-2-14 | s | FREDRIC & BETTY RICHTER | TH EXPLORATION LLC | 1/8+ | 195A | 166 | N/A | N/A | N/A | N/A | N/A | N/A | N/A | N/A | N/A | N/A |
| 1 22 .34 | | | | | | 944 | 101 | | | | | | | | | | |
| 10*19643 | 12-2-14 | S | PATRICIA LOUISE CROW AND HOY GLENN CROW | TH EXPLORATION LLC | 1/8+ | 205A | 877 | N/A | N/A | N/A | N/A | N/A | N/A | N/A | N/A | N/A | N/A |
| | | | | | | 988 | 439 | N/2 | N./. | N/4 | N/4 | N/A | N1/4 | N/A | N/4 | N. ** | |
| 10*23349 | 12-2-14 | S | LYNN ELLEN BARCUS AND PAUL E BARCUS JR | TH EXPLORATION LLC | 1/8+ | 211A 988 | 335 436 | N/A | N/A | N/A | N/A | N/A | N/A | N/A | N/A | N/A | N/A |
| 10100100 | 1224 | s | JAN LEA ODONNELL AND KELLY ODONNELL | TH EXPLORATION LLC | 1/8+ | 211A | 338 | N/A | N/A | N/A | N/A | N/A | N/A | N/A | N/A | N/A | N/A |
| 10*23403 | 12-2-14 | +-, | JAN LLA ODONNELL AND RELLT ODONNELL | CAI CONATION LLC | 1 2/0: | 212A | 32 | , | 1 .,,,, | 1, | .,,,, | 1 | | .41, | .,,,, | .40 | |
| 10*23426 | 12-2-14 | s | STEVEN L & CAROL J NEWMAN | TH EXPLORATION LLC | 1/8+ | 988 | 433 | N/A | N/A | N/A | N/A | N/A | N/A | N/A | N/A | N/A | N/A |
| | | | | | | | | | | | | | | | | | |

WW - 6A1 Supplement NON-WELL BORE PARCELS Operator's Well No. Elmer N - 16HU

| Lease ID | TMP | Tag | Grantor, Lessor, Etc. | Grantee, Lessee, Etc. | Royalty | Deed Bo | ok/Page | Assignment | Assignment | Assignment | Assignment | Assignment | Assignment | Assignment | Assignment | Assignment | Assignment |
|-----------|---------|-----|-----------------------------------|-----------------------|---------|---------|---------|------------|------------|------------------------|-------------------------|--------------------------|----------------------|------------------------|--------------------------|---------------------|------------------------|
| | | | | | | 1058 | 568 | | | | | 1 | | | | | |
| 10*27435 | 12-2-14 | l s | ROHN J BOWERS MARTIN | TH EXPLORATION LLC | 1/8+ | 230A | 656 | N/A | N/A | N/A | N/A | N/A | N/A | N/A | N/A | N/A | N/A |
| 20 27 100 | | | | | | 230A | 660 | | | | | | | | | | |
| 10*27439 | 12-2-14 | s | GERALD H COOPER | TH EXPLORATION LLC | 1/8+ | 1058 | 570 | N/A | N/A | N/A | N/A | N/A | N/A | N/A | N/A | N/A | N/A |
| 20 27 100 | | | | | | 230A | 658 | | | | | 1 | | | | | |
| 10*27444 | 12-2-14 | l s | GREGORY T COOPER AND SUSAN COOPER | TH EXPLORATION LLC | 1/8+ | 1058 | 572 | N/A | N/A | N/A | N/A | N/A | N/A | N/A | N/A | N/A | N/A |
| 10*27569 | 12-2-14 | S | ROBERT LOHR | TH EXPLORATION LLC | 1/8+ | 1060 | 484 | N/A | N/A | N/A | N/A | N/A | N/A | N/A | N/A | N/A | N/A |
| 20 27505 | | | | | | 1063 | 605 | | | | | | | | | | |
| 10*27897 | 12-2-14 | s | CAROL VASS | TH EXPLORATION LLC | 1/8+ | 232A | 346 | N/A | N/A | N/A | N/A | N/A | N/A | N/A | N/A | N/A | N/A |
| W1.521 | | | | | | 1064 | 145 | | | | | 1 | | | | | (|
| 10*27898 | 12-2-14 | l s | PAUL G FOX AND CYNTHIA G FOX | TH EXPLORATION LLC | 1/8+ | 233A | 522 | N/A | N/A | N/A | N/A | N/A | N/A | N/A | N/A | N/A | N/A |
| | | | | | | | | | | | | | | Name Change - CNG | | | |
| | | 1 | | 1 | | l | 1 | | | | 1 | į l | | Producing Company | Merger - Dominion | Merger - Consol Gas | 1 |
| | | | | 1 | | ŀ | | 1 | | 1 | Hope Natural Gas | Consolidated Gas Supply | Consolidated Gas | changed name into | Exploration & Production | Company merged with | i |
| | | | | 1 | | l | | | | South Penn oil Company | Company to | Corp to Consolidated Gas | Transmission Corp to | Dominion Exploration & | Inc merger with and into | and into CNX Gas | CNX Gas Company LLC |
| 1 | | | | SOUTH PENN OIL | | l | | | | to Hope Natural Gas | Consolidated Gas Supply | Transmission Corp: | CNG Development | Producing Inc | Consol Gas Company: CB | Company LLC: MB | to TH Exploration LLC: |
| 10*39461 | 12-2-14 | s | JAMES M PARSONS | COMPANY | 1/8+ | 73 | 195 | N/A | N/A | Company: 9A/227 | Corp: 233/387 | 66A/69 | Company: 67A/453 | 5/10/2000 | 13/108 | 96/307 | 270A/479 |



ELMER LEASE WELL N-16HU 325.5213± ACRES

| Tags | Number | Tax Map -Parcel | Surface Owner | Ages |
|------|--------------|-----------------|--|----------|
| D | 51 | 12-8-15 | EUNORA TUTTLE HRS. | 39.19 |
| C | 52 | 12-8-16 | CHARLES & BETTY HUGGINS | 39.13 |
| A | 53 | 12-3-20 | NANCY D. TRUEX | 95.35 |
| В | S4 | 12-8-21.1 | LINDA M. STOUT | 15.26 |
| | \$5 | 12-8-22.1 | BARRY C. KIRKLAND | 7.401 |
| | 56 | 12-8-23 | JACOB WOODROW & MARY JOSEPHINE NICE | 59 |
| П | 57 | 12-8-32 | DAVID TODD & CINDY L. BATES & CHARLES M. THOMAS | 27.287 |
| | \$8 | 12-8-17 | JACOB WOODROW & MARY JOSEPHINE NICE | 85.69 |
| | S9 | 12-8-4 | JACOB WOODROW & MARY JOSEPHINE NICE | 20.893 |
| | 510 | 12-8-4.5 | JACOB WOODROW & MARY JOSEPHINE NICE | 51.107 |
| | 511 | 12-8-4.1 | JACOB WOODROW & MARY JOSEPHINE NICE | 6,171 |
| G | S12 | 12-8-2 | R. SHANE & KATHRYN GODDARD | 178 |
| | S13 | 12-8-4,3 | BRADY G. & SHARON L HOWELL | 5.59 |
| | 514 | 12-8-3 | R. SHANE & KATHRYN GODDARD | 31,13 |
| - | S15 | 12-3-31 | DOUGLAS & SUZANNE ESTEP | 3.25 |
| П | 516 | 12-3-30.4 | FRIEND V. ESTEP, MICHAEL & JOAN ESTEP & DOUGLAS & SUZANNE ESTEP (RAYMOND ESTEP- L/E) | 81.82 |
| = | S17 | 12-3-39.1 | WILLIAM NICE | 1.31 |
| | 518 | 12-3-39 | FRIEND V. ESTEP, MICHAEL & JOAN ESTEP & DOUGLAS & SUZANNE ESTEP (RAYMOND ESTEP- L/E) | 4.69 |
| - | S19 | 12-3-30.2 | APRIL ROSE & DONALD ALLEN POSTLETHWAIT | 1.67 |
| | 520 | 12-3-30.2 | MARY ROSE YOHO - L/E; APRIL ROSE POSTLETHWAIT | 0.48 |
| | 520 | 12-3-30 | | 2.9 |
| | 521 | 12-3-29 | FRIEND V. ESTEP (RAYMOND F. ESTEP- L/E) MATTHEW D. HALL | 13 |
| 7. | | 12-3-14.1 | | |
| L | S23 S24 | 12-3-14 | ROBERT W. BAXTER, FREDERICK J. BAXTER & ANN C. | 95 27 |
| - | S25 | 12-3-4 | LINGER MARY HOHMAN ET AL | 85 |
| | 526 | 12-3-3.1 | DIANA & ROBERT L SMITH | 15.78 |
| | S27 | 12-3-3.1 | ROBERT LEE & DIANA G. SMITH | 2.48 |
| Т | S28 | 5-25-11.2 | | 110.49 |
| | 529 | 12-3-42 | JAMES W. KLUG | 2,617 |
| - | S30 | 12-8-20.1 | J. M. KLUG PAUL J. BLAKE | 1.5 |
| - | 531 | 12-8-20.3 | | 0.25 |
| - | 532 | 12-8-20.9 | PAUL J. BLAKE JOSHUA M. & COUNTINEY R. NEFF | 0.4 |
| - | 533 | 12-8-20.8 | JOSHUA M. & COURTNEY R. NEFF | 0.99 |
| | S34 | 12-8-20.6 | | 1.046 |
| | 535 | 12-8-20.5 | JOHN G. & DEBRA D. THROCKMORTON JOE B. MILLER & GERALD & SUE YEATER | 44.85 |
| | S36 | 12-8-4.4 | CHARLES & BETTY HUGGINS | 0.69 |
| | 537 | 12-8-4.2 | BRENT A. & KIMBERLY J. EDDY | 1.861 |
| | S38 | 12-8-16.1 | | 0.06 |
| E | 539 | 12-8-14 | BRENT A. & KIMBERLY J. EDDY EDWARD C. & SANDRA K. MURRINER | 5.33 |
| F | 540 | 12-8-13 | EDWARD C. & SANDRA K. MURRINER | 15 |
| - | 541 | 12-3-32.1 | TIMOTHY L & LEA ANN SUMMERS | 1.78 |
| | S42 | 12-3-32 | TIMOTHY L SUMMERS | 2.32 |
| - | S43 | 12-3-30.3 | TIMOTHY L SUMMERS | 0.61 |
| | 544 | 12-3-45 | ANTIOCH CHURCH | 0.774 |
| | 545 | 12-3-28 | ANTIOCH CHURCH | 1 |
| н | \$46 | 12-8-1.1 | R. SHANE & KATHRYN GODDARD | 92.69 |
| 1 | 547 | 12-8-1.2 | | 1.81 |
| - | | 12-3-21,7 | JOSH GODDARD | |
| K. | S48 S49 | 12-3-21,1 | LARRY J & MARY ANN KIRKLAND ZACHARY J, KIRKLAND | 0.47 |
| 141 | \$50 | | | |
| O | S51 | 12-2-22.1 | DAVID A. NICE RONALD W. & JULIANA NICE | 54.66 |
| P | 552 | 12-3-48 | | |
| F | | | RODNEY DEAN JACKSON | 3.525 |
| | \$53 \$54 | 12-2-12 | BERYL E. MASON | 59.9 |
| | 100 | 12-2-13 | JAYS. BOOTH; DANIELT, BOOTH & DIANE BETH OVERDORFF | 100 |
| 100 | 555 | 12-3-3 | ANITA LARELL SLOUGH | 1.12 |
| Q | \$56 | 12-3-4,2 | DEREK L BAKER | 5.21 |
| | 557 | 12-3-4.3 | JOSEPH P. & BARBARA A. CAIN | 3.619 |
| | 558 | 12-3-4.8 | ERIN HUBBS | 0.621 |
| R | \$59 | 12-3-4,7 | Joseph P. & Barbara A. Cain | 67.3 |
| | \$60 | 12-3-4.6 | STEVEN P. WAYMAN | 1.009 |
| | 561 | 12-3-4.5 | HAZELM, BLAIR | 0.451 |
| | 562 | 12-3-1 | JAMES W. KLUG | 0.375 |
| _ | \$63 | 12-3-43 | ADAM W. FERRELL & BRITTANY M. LOY | 1.97 |
| | 400 | | | |

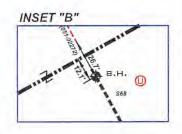
* FORCED POOLED TRACTS ARE HIGHLIGHTED

| Tags | Number | Tax Map -Parcel | Surface Owner | Acres |
|------|--------|--------------------|---|---------|
| | S65 | 12-3-47 | WETZEL CO. EMERGENCY AMBULANCE | 0.5 |
| | 566 | 12-3-44 | JAMES A. & JO C. ESTEP | 1.1 |
| | S67 | 05-25-11.1 | EDWARD W. & DIANNA KLUG | 2 343 |
| U | 568 | 05-25-11A | EDWARD W. KLUG, ET UX | 32.787 |
| | 569 | 12-2-14.2 | JOHN G. JR. & GERALDINE W. ROGERS | 22,0007 |
| | \$70 | 05-25-13.4 | PARSONS CEMETERY | 0.382 |
| | 571 | 05-25-14 | ROY F. YOHO | 23 |
| | S72 | 05-25-1 | MICHAEL L MASON | 35.43 |
| | 573 | 05-25-13.2 | DAVID A. KLUG | 5.89 |
| 21 | 574 | 05-25-13 | WILLIAM M. FERDA, JR. & STEPHANIE L. PALICKA | 16.014 |
| | \$75 | 05-25-12,1 | KENT & BETTY MASON | 15 |
| | 576 | 05-25-1.5 | RYAN J. BRATTON | 21.35 |
| | 577 | 05-25-2 | JAMES W. KLUG | 122.3 |
| | 578 | 05-25-3 | S.D. FERTITTA, ET UX | 181.548 |
| | 579 | 05-25-3.1 | S.D. FERTITTA, ET UX | 3.022 |
| 1 | S80 | 05-25-10 | TERRY L. & TAMMY J. KIRKLAND, AS TRUSTEES OF THE TERRY & TAMMY KIRKLAND LIVING TRUST | 18.75 |
| ì | 581 | 05-25-10.1 | TERRY L, & TAMMY J. KIRKLAND, AS TRUSTEES OF THE TERRY & TAMMY KIRKLAND LIVING TRUST | 5.25 |
| | 582 | 12-3-41 | TERRY L, & TAMMY J. KIRKLAND, AS TRUSTEES OF THE TERRY & TAMMY KIRKLAND LIVING TRUST | 4.102 |
| | 583 | 12-3-41.1 | TERRY L. & TAMMY J. KIRKLAND, AS TRUSTEES OF THE TERRY & TAMMY KIRKLAND LIVING TRUST | 74.138 |
| | 584 | 12-3-4.1 | TERRY L. & TAMMY J. KIRKLAND, AS TRUSTEES OF THE TERRY & TAMMY KIRKLAND LIVING TRUST | 10,5 |
| | 585 | 12-3-15 | ROBERT W. BAXTER, FREDERICK J. BAXTER & ANN C. LINGER | 38 |
| П | 586 | 12-3-22 | FRIEND V. ESTEP, MICHAEL & JOAN ESTEP & DOUGLAS & JOAN ESTEP (RAYMOND ESTEP - L/E) | 22,5 |
| | 587 | 12-3-30.1 | JOAN & MICHAEL J. ESTEP | 1.75 |
| | 588 | 12-3-33 | FRIEND V. ESTEP, MICHAEL & JOAN ESTEP & DOUGLAS & JOAN ESTEP (RAYMOND ESTEP - L/E) | 58.32 |
| | 589 | 12-8-21 | EDUARDO C, & SONYA R. DEGUZMAN | 11.51 |
| | 590 | 12-8-32.8 | DAVID TODD & CINDY L. BATES | 36.425 |
| | 591 | 12-8-32.6 | CHARLES W. THOMAS, JR. | 1.309 |
| ٧ | 592 | 0/012-3-47-8-43 | JOSHUA D. LEMASTERS & ERIN LEMASTERS | 3.602 |
| | 593 | p/o 12-3-39 & 30.4 | DOUGLAS & SUZANNE ESTEP | 0.145 |

| Lease ID | TMP | Tag | Grantor, Lessor, Etc. | Deed Bo | ok/Page |
|-----------------|-----------|-----|------------------------------------|---------|---------|
| "FORCE POOL" | 12-8-20 | A | BRC MINERALS LP, ET AL | 102A | 501 |
| 10*31435 | 12-8-21.1 | В | HENRY AND NANCY GARNER | 55 | 394 |
| 10*31435 | 12-8-16 | C | HENRY AND NANCY GARNER | 55 | 394 |
| 10*31435 | 12-8-15 | D | HENRY AND NANCY GARNER | 55 | 394 |
| 10*31435 | 12-8-14 | E | HENRY AND NANCY GARNER | 55 | 394 |
| 10*31435 | 12-8-13 | F | HENRY AND NANCY GARNER | 55 | 394 |
| 10*31435 | 12-8-2 | G | HENRY AND NANCY GARNER | 55 | 394 |
| 10*31435 | 12-8-1.1 | H | HENRY AND NANCY GARNER | 55 | 394 |
| 10*31435 | 12-8-1.2 | - 1 | HENRY AND NANCY GARNER | 55 | 394 |
| 10*21681 | 12-3-21 | J | DOROTHY J HAAS, ET AL | 214A | 358 |
| 10*21681 | 12-3-21,1 | K | DOROTHY J HAAS, ET AL | 214A | 358 |
| 10*22229 | 12-3-13 | L | MURIEL A MILLER, ET AL | 204A | 150 |
| 10*22229 | 12-3-13.1 | M | MURIEL A MILLER, ET AL | 204A | 150 |
| 10*21681 | 12-2-19 | N | DOROTHY J HAAS, ET AL | 214A | 358 |
| 10*21681 | 12-3-48 | 0 | DOROTHY J HAAS, ET AL | 214A | 358 |
| 10*23350 | 12-3-12 | Р | RODNEY DEAN JACKSON, ET AL | 211A | 235 |
| 10*39463 | 12-3-4.2 | Q | J P COOPER ET AL | 56 | 245 |
| 10*39463 | 12-3-4.7 | R | J P COOPER ET AL | 56 | 245 |
| 10*19484 | 12-2-14 | S | FREDRIC & BETTY RICHTER, ET AL | 941 | 235 |
| 10*22496 | 5-25-11.2 | T | JAMES W KLUG | 923 | 543 |
| 10*22494 | 5-25-11.4 | U | EDWARD W KLUG & DIANNA KLUG JTWROS | 920 | 109 |







NOTE: L.P.1 and LTP are same point.

DEEP WELLS WITHIN 2400' OF PROPOSED WELL'S SURFACE LOCATION AND/OR WITHIN 500' OF WELL LATERAL

| API | OPERATOR |
|--------------|-------------------------|
| 47-051-02272 | Tug Hill Operating, LLC |
| 47-103-03467 | Tug Hill Operating, LLC |
| 47-103-03505 | Tug Hill Operating, LLC |
| 47-103-03502 | Tug Hill Operating, LLC |
| 47-103-03503 | Tug Hill Operating, LLC |

INSET "A"

SEE
INSET
"B"

S28

10/21/202

P.S. David L Jackson



OPERATOR'S

WELL#: ELMER N-16HU

DISTRICT: Proctor

COUNTY: Wetzel

STATE: <u>WV</u>
API #: <u>47-103-03504</u>

WELL PLAT
PAGE 2 OF 2

DATE: 07/26/2022



Oil and Gas Conservation Commission 601 57th Street SE, Charleston, WV 25304 304-414-1239

Randall M. Albert, Chairman dep.wv.gov

May 2, 2022

TH Exploration, LLC 1320 S. University Dr Ste 500 Ft Worth TX 76107 9489 0090 0027 6402 6048 59

RE:

Intentional Deviation of New Deep Well

Tug Hill Operating, LLC - Elmer N-16HU

Dear Sir or Ma'am:

Please be advised that Tug Hill Operating, LLC, has applied to the Oil and Gas Conservation Commission for approval to intentionally deviate a new deep well. The Code of State Regulations Title 39 Section 1.4.10 requires that the Commission notify the offset operators of the applicants' intent to deviate the proposed well. You are receiving this notice because you are listed as an offset operator (unleased mineral owner is also an "offset operator") to the proposed well. Any offset operator has ten days to object to the Commissions' granting approval to the proposed deviation. If you file an objection, the Commission will schedule a hearing and you will be notified of the date and time to attend.

A copy of the location plat is enclosed for your review. If no objection(s) are received within ten 10 days from the date of delivery, the application will be processed in the normal manner.

If you have any questions please call me at (304) 414-1239.

Sincerely,

Susan Rose

Administrator



Dear Susan Rose:

The following is in response to your request for proof of delivery on your item with the tracking number: 9489 0090 0027 6402 6048 59.

Item Details

Status:

Delivered, Front Desk/Reception/Mail Room

Status Date / Time:

May 6, 2022, 2:51 pm

Location:

FORT WORTH, TX 76107

Postal Product: Extra Services: First-Class Mail®

Certified Mail™

Return Receipt Electronic

Shipment Details

Weight:

8lb, 15.5oz

Recipient Signature

Signature of Recipient:

A RT-11

Address of Recipient:

13205 University 76107 \$500

Note: Scanned image may reflect a different destination address due to Intended Recipient's delivery instructions on file.

Thank you for selecting the United States Postal Service® for your mailing needs. If you require additional assistance, please contact your local Post Office™ or a Postal representative at 1-800-222-1811.



Oil and Gas Conservation Commission 601 57th Street SE, Charleston, WV 25304 304-414-1239

Randall M. Albert, Chairman dep.wv.gov

May 2, 2022

Columbia Gas Transmission LLC 1700 MacCorkle Ave SE Charleston WV 25314

9489 0090 0027 6402 6049 27

RE: Intentional Deviation of New Deep Well
Tug Hill Operating, LLC – Elmer N-16HU

Dear Sir or Ma'am:

Please be advised that Tug Hill Operating, LLC, has applied to the Oil and Gas Conservation Commission for approval to intentionally deviate a new deep well. The Code of State Regulations Title 39 Section 1.4.10 requires that the Commission notify the offset operators of the applicants' intent to deviate the proposed well. You are receiving this notice because you are listed as an offset operator (unleased mineral owner is also an "offset operator") to the proposed well. Any offset operator has ten days to object to the Commissions' granting approval to the proposed deviation. If you file an objection, the Commission will schedule a hearing and you will be notified of the date and time to attend.

A copy of the location plat is enclosed for your review. If no objection(s) are received within ten 10 days from the date of delivery, the application will be processed in the normal manner.

If you have any questions please call me at (304) 414-1239.

Sincerely,

Susan Rose Administrator



Dear Susan Rose:

The following is in response to your request for proof of delivery on your item with the tracking number: 9489 0090 0027 6402 6049 27.

Item Details

Status: Delivered, Individual Picked Up at Postal Facility

Status Date / Time: May 6, 2022, 10:32 am
Location: CHARLESTON, WV 25301

Postal Product: First-Class Mail[®]
Extra Services: Certified Mail[™]

Return Receipt Electronic

Shipment Details

Weight: 6lb, 12.6oz

Recipient Signature

Signature of Recipient:

Address of Recipient:

TOTAL STATE OF THE

Note: Scanned image may reflect a different destination address due to Intended Recipient's delivery instructions on file.

Thank you for selecting the United States Postal Service® for your mailing needs. If you require additional assistance, please contact your local Post Office™ or a Postal representative at 1-800-222-1811.



Oil and Gas Conservation Commission 601 57th Street SE, Charleston, WV 25304 304-414-1239

Randall M. Albert, Chairman dep.wv.gov

May 2, 2022

Equinor USA Onshore Properties, Inc. 6300 Bridge Point Pkwy Bldg 2 Ste 100 Austin TX 78730

9489 0090 0027 6402 6048 73

RE: Intentional Deviation of New Deep Well

Tug Hill Operating, LLC - Elmer N-16HU

Dear Sir or Ma'am:

Please be advised that Tug Hill Operating, LLC, has applied to the Oil and Gas Conservation Commission for approval to intentionally deviate a new deep well. The Code of State Regulations Title 39 Section 1.4.10 requires that the Commission notify the offset operators of the applicants' intent to deviate the proposed well. You are receiving this notice because you are listed as an offset operator (unleased mineral owner is also an "offset operator") to the proposed well. Any offset operator has ten days to object to the Commissions' granting approval to the proposed deviation. If you file an objection, the Commission will schedule a hearing and you will be notified of the date and time to attend.

A copy of the location plat is enclosed for your review. If no objection(s) are received within ten 10 days from the date of delivery, the application will be processed in the normal manner.

If you have any questions please call me at (304) 414-1239.

Sincerely,

Susan Rose Administrator



Dear Susan Rose:

The following is in response to your request for proof of delivery on your item with the tracking number: 9489 0090 0027 6402 6048 73.

Item Details

Status: Delivered, Left with Individual

Status Date / Time: May 18, 2022, 9:29 am

Location: HOUSTON, TX 77042

Postal Product: First-Class Mail[®]
Extra Services: Certified Mail[™]

Return Receipt Electronic

Shipment Details

Weight: 8lb, 14.0oz

Recipient Signature

Signature of Recipient:

Address of Recipient:

2107 CHUNEST

Note: Scanned image may reflect a different destination address due to Intended Recipient's delivery instructions on file.

Thank you for selecting the United States Postal Service® for your mailing needs. If you require additional assistance, please contact your local Post Office™ or a Postal representative at 1-800-222-1811.



Oil and Gas Conservation Commission 601 57th Street SE, Charleston, WV 25304 304-414-1239

Randall M. Albert, Chairman dep.wv.gov

May 2, 2022

SWN Production Company, LLC 10000 Energy Dr Spring TX 77389

9489 0090 00276402 6048 66

RE:

Intentional Deviation of New Deep Well Tug Hill Operating, LLC – Elmer N-16HU

Dear Sir or Ma'am:

Please be advised that Tug Hill Operating, LLC, has applied to the Oil and Gas Conservation Commission for approval to intentionally deviate a new deep well. The Code of State Regulations Title 39 Section 1.4.10 requires that the Commission notify the offset operators of the applicants' intent to deviate the proposed well. You are receiving this notice because you are listed as an offset operator (unleased mineral owner is also an "offset operator") to the proposed well. Any offset operator has ten days to object to the Commissions' granting approval to the proposed deviation. If you file an objection, the Commission will schedule a hearing and you will be notified of the date and time to attend.

A copy of the location plat is enclosed for your review. If no objection(s) are received within ten 10 days from the date of delivery, the application will be processed in the normal manner.

If you have any questions please call me at (304) 414-1239.

Sincerely,

Susan Rose Administrator



Dear Susan Rose:

The following is in response to your request for proof of delivery on your item with the tracking number: 9489 0090 0027 6402 6048 66.

Item Details

Status: Delivered, Front Desk/Reception/Mail Room

Status Date / Time: May 4, 2022, 11:19 am

Location: MORGANTOWN, WV 26508

Postal Product: First-Class Mail®
Extra Services: Certified Mail™

Return Receipt Electronic

Shipment Details

Weight: 8lb, 15.6oz

Recipient Signature

Signature of Recipient:

1300 FN+

Tam Shund

Tammy

Address of Recipient:

Plerport \$ 201

Note: Scanned image may reflect a different destination address due to Intended Recipient's delivery instructions on file.

Thank you for selecting the United States Postal Service[®] for your mailing needs. If you require additional assistance, please contact your local Post Office™ or a Postal representative at 1-800-222-1811.



Stansberry, Wade A <wade.a.stansberry@wv.gov>

Deep Modification Horizontal H6A Well Work Permit API: (47-103-03504 & 47-103-03505)

1 message

Stansberry, Wade A <wade.a.stansberry@wv.gov>

Thu, Oct 20, 2022 at 3:11 PM

To: Amy Morris <amorris@tug-hillop.com>, Scott Lemley <slemley@wvassessor.com>, "Greynolds, Kenneth L" <kenneth.l.greynolds@wv.gov>

I have attached a copy of the newly issued well permit numbers:

47-103-03504 - ELMER N-16HU 47-103-03505 - ELMER N-17HU

These will serve as your copy.

Thank you,

Wade A. Stansberry

Environmental Resource Specialist 3

West Virginia Department of Environmental Protection

Office of Oil & Gas

601 57th St. SE

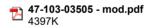
Charleston, WV 25304

(304) 926-0499 ext. 41115

(304) 926-0452 fax

Wade.A.Stansberry@wv.gov

2 attachments



47-103-03504 - mod.pdf 3976K