

west virginia department of environmental protection

Office of Oil and Gas 601 57th Street, S.E. Charleston, WV 25304 (304) 926-0450 fax: (304) 926-0452

Harold D. Ward, Cabinet Secretary www.dep.wv.gov

Wednesday, August 31, 2022 WELL WORK PERMIT Horizontal 6A / New Drill

TUG HILL OPERATING, LLC 380 SOUTHPOINTE BOULEVARD, PLAZA II SUITE 200 CANONSBURG, PA 15317

Re: Permit approval for JEFFERSONS N-9HU 47-103-03511-00-00

This well work permit is evidence of permission granted to perform the specified well work at the location described on the attached pages and located on the attached plat, subject to the provisions of Chapter 22 of the West Virginia Code of 1931, as amended, and all rules and regulations promulgated thereunder, and to any additional specific conditions and provisions outlined in the pages attached hereto. Notification shall be given by the operator to the Oil and Gas Inspector at least 24 hours prior to the construction of roads, locations, and/or pits for any permitted work. In addition, the well operator shall notify the same inspector 24 hours before any actual well work is commenced and prior to running and cementing casing. Spills or emergency discharges must be promptly reported by the operator to 1-800-642-3074 and to the Oil and Gas Inspector.

Please be advised that form WR-35, Well Operators Report of Well Work is to be submitted to this office within 90 days of completion of permitted well work, as should form WR-34 Discharge Monitoring Report within 30 days of discharge of pits, if applicable. Failure to abide by all statutory and regulatory provisions governing all duties and operations hereunder may result in suspension or revocation of this permit and, in addition, may result in civil and/or criminal penalties being imposed upon the operators.

Per 35 CSR 4-5.2.g this permit will expire in two (2) years from the issue date unless permitted well work is commenced. If there are any questions, please feel free to contact me at (304) 926-0450.

Operator's Well Number: JEFFERSONS N-9HO

Farm Name: EDWARD H & JOAN E ESTEP

U.S. WELL NUMBER: 47-103-03511-00-00

Horizontal 6A New Drill Date Issued: 8/31/2022

PERMIT CONDITIONS

West Virginia Code § 22-6A-8(d) allows the Office of Oil and Gas to place specific conditions upon this permit. Permit conditions have the same effect as law. Failure to adhere to the specified permit conditions may result in enforcement action.

CONDITIONS

- This proposed activity may require permit coverage from the United States Army Corps of Engineers (USACE). Through this permit, you are hereby being advised to consult with USACE regarding this proposed activity.
- 2. If the operator encounters an unanticipated void, or an anticipated void at an unanticipated depth, the operator shall notify the inspector within 24 hours. Modifications to the casing program may be necessary to comply with W. Va. Code § 22-6A-5a (12), which requires drilling to a minimum depth of thirty feet below the bottom of the void, and installing a minimum of twenty (20) feet of casing. Under no circumstance should the operator drill more than one hundred (100) feet below the bottom of the void or install less than twenty (20) feet of casing below the bottom of the void.
- 3. When compacting fills, each lift before compaction shall not be more than 12 inches in height, and the moisture content of the fill material shall be within limits as determined by the Standard Proctor Density test of the actual soils used in specific engineered fill, ASTM D698, Standard Test Method for Laboratory Compaction Characteristics of Soil Using Standard Effort, to achieve 95 % compaction of the optimum density. Each lift shall be tested for compaction, with a minimum of two tests per lift per acre of fill. All test results shall be maintained on site and available for review.
- 4. Operator shall install signage per § 22-6A-8g (6) (B) at all source water locations included in their approved water management plan within 24 hours of water management plan activation.
- 5. Oil and gas water supply wells will be registered with the Office of Oil and Gas and all such wells will be constructed and plugged in accordance with the standards of the Bureau for Public Health set forth in its Legislative rule entitled Water Well Regulations, 64 C.S.R. 19. Operator is to contact the Bureau of Public Health regarding permit requirements. In lieu of plugging, the operator may transfer the well to the surface owner upon agreement of the parties. All drinking water wells within fifteen hundred feet of the water supply well shall be flow tested by the operator upon request of the drinking well owner prior to operating the water supply well.
- Pursuant to the requirements pertaining to the sampling of domestic water supply wells/springs the operator shall, no later than thirty (30) days after receipt of analytical data provide a written copy to the Chief and any of the users who may have requested such analyses.
- 7. 24 hours prior to the initiation of the completion process the operator shall notify the Chief or his designee.
- 8. During the completion process the operator shall monitor annular pressures and report any anomaly noticed to the chief or his designee immediately.
- 9. If any explosion or other accident causing loss of life or serious personal injury occurs in or about a well or well work on a well, the well operator or its contractor shall give notice, stating the particulars of the explosion or accident, to the oil and gas inspector and the Chief, within 24 hours of said accident.
- 10. During the casing and cementing process, in the event cement does not return to the surface, the oil and gas inspector shall be notified within 24 hours.

API Number:	

PERMIT CONDITIONS

11. The operator shall provide to the Office of Oil and Gas the dates of each of the following within 30 days of their occurrence: completion of construction of the well pad, commencement of drilling, ceasation of drilling, completion of any other permitted well work, and completion of the well. Such notice shall be provided by sending an email to DEPOOGNotify@wv.gov.

API NO. 47-103	03511
OPERATOR W	VELL NO. Jeffersons N-9HU
Well Pad Na	me: Jeffersons

STATE OF WEST VIRGINIA DEPARTMENT OF ENVIRONMENTAL PROTECTION, OFFICE OF OIL AND GAS WELL WORK PERMIT APPLICATION

1) Well Operator	:: Tug Hill	l Operating	, LLC	494510851	Wetzel	Proctor	New Martinsville
•				Operator ID	County	District	Quadrangle
2) Operator's Wo	ell Number	Jefferson	s N-9HU	Well Pad	Name: Jeffers	sons	
3) Farm Name/S	urface Owr	ner: Edward H.	Estep & Joan E	E. Estep Public Road	d Access: Co.	Rt. 1/6 Pa	lmer Ridge
4) Elevation, cur	rent ground	d: <u>1,237.</u> 6	52' Ele	evation, proposed j	post-construction	on: 1,217.	06'
,	(a) Gas	X	_ Oil	Unde	rground Storag	ge	
	b)If Gas	Shallow	X	Deep			
((0)11 (345)	Horizontal		Boop			
6) Existing Pad:	Yes or No						
, ,	-		` ''	ipated Thickness at 6,662', thickness of	-	• •	of approx. 3,500 psi.
8) Proposed Tota	al Vertical I	Depth: 6,64	42'				
9) Formation at T			Marcellus				
10) Proposed To	tal Measure	ed Depth:	6,642'				
11) Proposed Ho	rizontal Le	g Length:	n/a				
12) Approximate	Fresh Wat	ter Strata De	pths:	70; 935'			
13) Method to De	etermine Fi	resh Water I	Depths: B	ased on the depth of	Pittsburgh Coal se	eam, per WV	GES mapping contours
14) Approximate	Saltwater	Depths: 1	,637'				
15) Approximate	Coal Sean	n Depths: S	Sewickley	Coal - 837' and P	ittsburgh Coal	l - 929'	
16) Approximate	Depth to F	Possible Voi	d (coal mi	ne, karst, other): _	None anticipat	ed	
17) Does Propose directly overlying				ns Yes	No	X	
(a) If Yes, prov	ide Mine Iı	nfo: Name	:				
(), F		Depth					
		Seam:					
		Owne	r:				

OPERATOR WELL NO. Jeffersons N-9HU

Well Pad Name: Jeffersons

18)

CASING AND TUBING PROGRAM

TYPE	Size (in)	New or Used	Grade	Weight per ft. (1b/ft)	FOOTAGE: For Drilling (ft)	INTERVALS: Left in Well (ft)	CEMENT: Fill-up (Cu. Ft.)/CTS
Conductor	30"	NEW	BW	BW	120'	120' /	259ft^3(CTS)
Fresh Water/Coal	20"	NEW	J55	106.5#	1,050'	1,050' /	1,689ft^3(CTS)
Intermediate 1	13 3/8"	NEW	J55	54.5#	2,775'	2,775' /	1,957ft^3(CTS)
Intermediate 2							
Production							
Tubing							
Liners							

Town 2. Skeyrold 8-19.22

ТҮРЕ	Size (in)	Wellbore Diameter (in)	Wall Thickness (in)	Burst Pressure (psi)	Anticipated Max. Internal Pressure (psi)	Cement Type	Cement Yield (cu. ft./k)
Conductor	30"	36"	1.0	2,333	1,866	CLASS A	1.2
Fresh Water/Coal	20"	26"	.5	2,410	1,928	SEE #24	1.2
Intermediate 1	13 3/8"	17 1/2"	.38	2,740	2,192	SEE #24	1.2
Intermediate 2		12 1/4"					
Production							
Tubing							
Liners							

PACKERS

Kind:	N/A	
Sizes:	N/A	
Depths Set:	N/A	

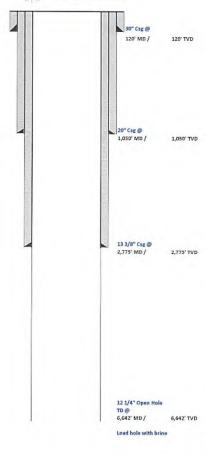
OPERATOR WELL NO. Jeffersons N-9HU

Well Pad Name: Jeffersons

19) Describe proposed well work, including the drilling and plugging back of any pilot hole:
Set 30" conductor. Set 20" and 13-3/8" casing. Drill intermediate (12 1/4") hole to or above the Marcellus. Load hole with brine.
20) Describe fracturing/stimulating methods in detail, including anticipated max pressure and max rate:
n/a
21) Total Area to be disturbed, including roads, stockpile area, pits, etc., (acres): 18.49 acres
22) Area to be disturbed for well pad only, less access road (acres): 6.86 acres
23) Describe centralizer placement for each casing string:
Will run 3 centralizers on surface casing at equal distance. Intermediate strings will have 1 centralizer every other joint.
24) Describe all cement additives associated with each cement type:
Sfc - Premium NE-1 + 2% CaCl; Int1 - Premium NE-1 + 1.5% CaCL + Flake; Int2 - Lead: Premium NE-1 + 5% BA-90 + .85% R-3 + 3% KCl + .75 gals/100sk FP-13L + 1% MPA-170 Tail: Premium NE-1 +.1% R-3 + 5% KCl + 1% CD-32 + .4% FL-52 +.2% ASA-301 + .6% Sodium Metasilicate.
25) Proposed borehole conditioning procedures:
Load hole with brine. Check for flow, POOH.

^{*}Note: Attach additional sheets as needed.





WELL NAME: Jeffersons N-9HU STATE: wv Wetzel DISTRICT: Proctor DF Elev: 1,217' GL Elev: 1,217 6,642 TH Latitude: 39.68678888 TH Longitude: -80.77008463 BH Latitude: BH Longitude: 39.68678888 -80.77008463

FORMATION TO	OPS .
Formation	Depth TVD
Deepest Fresh Water	935'
Sewickley Coal	837'
Pittsburgh Coal	929'
Big Lime	1,977'
Weir	2,429'
Berea	2,619'
Gordon	2,892'
Speechley	3,553'
Benson	4,946'
Rhinestreet	5,970*
Geneseo/Burkett	6,504
Tully	6,531'
Hamilton	6,561
Marcellus	6,612
Onondaga	6,662

CASING SUMMARY									
Type	Hole Size (in)	Csg Size (in)	Depth (MD)	Depth (TVD)	Weight (lb/ft)	Grade	Top of Cement		
Conductor	36	30	120'	120'	BW	BW	Surface		
Surface	26	20	1,050	1,050'	106.5	J55	Surface		
Intermediate 1	17 1/2	13 3/8	2,775	2,775'	54.5	155	Surface		
Open Hole	12 1/4		6,642	6,642'	1 - 1 - 1				

	CEMENT SUM	MARY		DRILLING DETAILS	
Туре	Sacks	Class	Density (ppg)	Fluid Type	Centralizer Notes
Conductor	338	A	15.6	Air	None
Surface	1,821	A	15.6	Air	3 Centralizers at equal distance
Intermediate 1	2,121	A	15.6	Alr	1 Centralizer every other joint



Tug Hill Operating, LLC Casing and Cement Program

Jeffersons N-9HU

Casing

	String	Grade	Bit Size	Depth (Measured)	Cement Fill Up
Conductor	30"	BW	36"	120'	CTS
Surface	20"	J55	26"	1,050'	CTS
Intermediate 1	13 3/8"	J55	17 1/2"	2,775'	CTS

Cement

Conductor: Premium NE-1 + 2% bwoc CaC12 + 46.5% Fresh Water – Conductor Cement mixed at 15.6 ppg, Y=1.2

Surface: Premium NE-1 + 2% bwoc CaC12 + 46.5% Fresh Water – Surface Cement mixed at 15.6 ppg, Y=1.2

Intermediate 1: Premium NE-1 + 1% bwoc CaC12 + 46.5% Fresh Water – Intermediate Cement mixed at 15.6 ppg, Y=1.2

API Number	47 -	103			
0		337.1	1 3 1	Description	

Operator's Well No, Jeffersons N-9HU STATE OF WEST VIRGINIA DEPARTMENT OF ENVIRONMENTAL PROTECTION OFFICE OF OIL AND GAS

FLUIDS/ CUTTINGS DISPOSAL & RECLAMATION PLAN

Operator Name Tug Hill Operating, LLC	OP Code 494510851
Watershed (HUC 10) Proctor Creek	Quadrangle French Creek
Do you anticipate using more than 5,000 bbls of water	to complete the proposed well work? Yes V No
Will a pit be used? Yes No ✓	
If so, please describe anticipated pit waste:	AST Tanks with proper containment will be used for staging fresh water for frac and flow back water
Will a synthetic liner be used in the pit? Yes	No V If so, what ml.? AST Tanks will be used with proper containing
Proposed Disposal Method For Treated Pit W	astes:
Reuse (at API Number Off Site Disposal (Supply f	IC Permit Number UIC 2459, UIC 965, UIC 359, UIC 2D0732540, UIC 2D0732523) Form WW-9 for disposal location)
Other (Explain	
Will closed loop system be used? If so, describe: Yes	s - For Vertical and Horizontal Drilling
	horizontal)? Air, freshwater, oil based, etc. Air for vertical / Oil for Horizontal
-If oil based, what type? Synthetic, petroleum	
Additives to be used in drilling medium? Barite for wei	
	removed offsite, etc. All drill cuttings to be disposed of in a Landfill
-If left in pit and plan to solidify what mediun	4.200 - 200 - 0.000 - 0
-Landfill or offsite name/permit number?	cel County Sanitary Landfill (SWF-1021 / WV0109185) and Westmoreland Sanitary Landfill, LLC (SAN1405 / PA DEP EC#1386426)
	Oil and Gas of any load of drill cuttings or associated waste rejected at any provided within 24 hours of rejection and the permittee shall also disclose
on August 1, 2005, by the Office of Oil and Gas of the provisions of the permit are enforceable by law. Viol law or regulation can lead to enforcement action. I certify under penalty of law that I have perapplication form and all attachments thereto and the obtaining the information, I believe that the information penalties for submitting false information, including the	West Virginia Department of Environmental Protection. I understand that the lations of any term or condition of the general permit and/or other applicable ersonally examined and am familiar with the information submitted on this lat, based on my inquiry of those individuals immediately responsible for tion is true, accurate, and complete. I am aware that there are significant to e possibility of fine or imprisonment.
Company Official Title Vice President Geoscience	
Company Official Title	
Deal	nonwealth of Pennsylvania - Notary Seal Notary Public
My commission expires My c	nonwealth of Pennsylvania Association of Notaries
Title: Oil and Gas Inspector	Date: $\frac{12-1-21}{2}$ 09/02/202
Title: Oll and Gas Inspector Field Reviewed? () Yes (Date: $\frac{12-1-21}{2}$ 09/02/20

API Number 47 - 103	-
Operator's Well No.	Jeffersons N-9HU

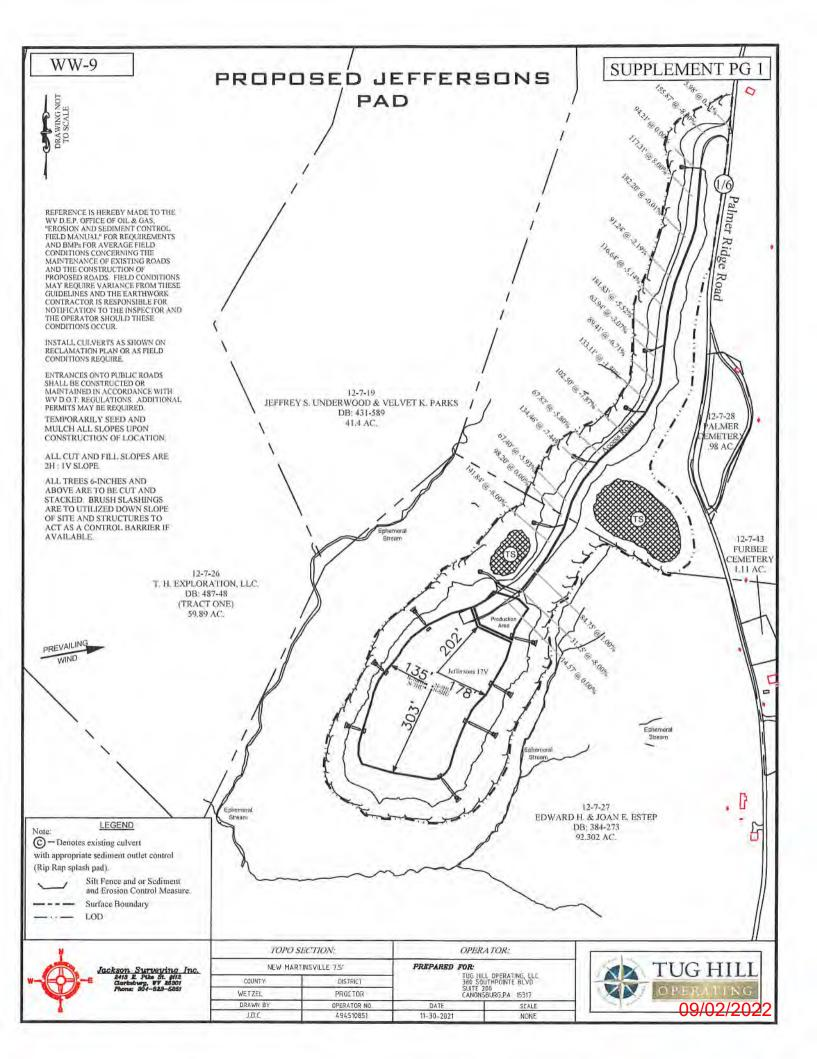
STATE OF WEST VIRGINIA DEPARTMENT OF ENVIRONMENTAL PROTECTION OFFICE OF OIL AND GAS

FLUIDS/ CUTTINGS DISPOSAL & RECLAMATION PLAN

Operator Name Tug Hill Operating, LLC Watershed (HUC 10) Proctor Creek	
	Quadrangle French Creek
Do you anticipate using more than 5,000 bbls or	f water to complete the proposed well work? Yes V No
Will a pit be used? Yes No	_
If so, please describe anticipated pit wa	aste: AST Tanks with proper containment will be used for staging fresh water for frac and flow back water
Will a synthetic liner be used in the pit	? Yes No V If so, what ml.? AST Tenks will be used with proper containing
Proposed Disposal Method For Treated	f Pit Wastes:
Land Application	
	on (UIC Permit Number UIC 2459, UIC 965, UIC 359, UIC 2D0732540, UIC 2D0732523)
Reuse (at API Numb	upply form WW-9 for disposal location)
Other (Explain	apply form in a solution of the solution,
Will closed loop system be used? If so, describ	e: Yes - For Vertical and Horizontal Drilling
Drilling medium anticipated for this well (vertice	eal and horizontal)? Air, freshwater, oil based, etc. Air for vertical / Oil for Horizontal
-If oil based, what type? Synthetic, per	troleum, etc. Synthetic Oil Base
Additives to be used in drilling medium? Barito	e for weight
	ndfill, removed offsite, etc. All drill cuttings to be disposed of in a Landfill
	medium will be used? (cement, lime, sawdust) N/A
	er? Wetzel County Senitary Landfil (SWF-1021 / WV0109185) and Westmoreland Sanitary Landfill, LLC (SAN1405 / PA DEP EC#1386426)
	ice of Oil and Gas of any load of drill cuttings or associated waste rejected at any nall be provided within 24 hours of rejection and the permittee shall also disclose
where it was properly disposed.	han be provided within 24 notifs of rejection and the perintice shall also disclose
on August 1, 2005, by the Office of Oil and Gas provisions of the permit are enforceable by law	of the West Virginia Department of Environmental Protection. I understand that v. Violations of any term or condition of the general permit and/or other applications.
on August 1, 2005, by the Office of Oil and Gas provisions of the permit are enforceable by law law or regulation can lead to enforcement action	s of the West Virginia Department of Environmental Protection. I understand that y. Violations of any term or condition of the general permit and/or other applicant.
on August 1, 2005, by the Office of Oil and Gas provisions of the permit are enforceable by law law or regulation can lead to enforcement action I certify under penalty of law that I	s of the West Virginia Department of Environmental Protection. I understand that v. Violations of any term or condition of the general permit and/or other applicant. have personally examined and am familiar with the information submitted on the second control of the control o
on August 1, 2005, by the Office of Oil and Gas provisions of the permit are enforceable by law law or regulation can lead to enforcement action. I certify under penalty of law that I happlication form and all attachments thereto obtaining the information, I believe that the i	s of the West Virginia Department of Environmental Protection. I understand that v. Violations of any term or condition of the general permit and/or other applicant. have personally examined and am familiar with the information submitted on and that, based on my inquiry of those individuals immediately responsible information is true, accurate, and complete. I am aware that there are significant.
on August 1, 2005, by the Office of Oil and Gas provisions of the permit are enforceable by law law or regulation can lead to enforcement action. I certify under penalty of law that I happlication form and all attachments thereto obtaining the information, I believe that the i	s of the West Virginia Department of Environmental Protection. I understand that v. Violations of any term or condition of the general permit and/or other applicant. have personally examined and am familiar with the information submitted on and that, based on my inquiry of those individuals immediately responsible information is true, accurate, and complete. I am aware that there are significant.
on August 1, 2005, by the Office of Oil and Gas provisions of the permit are enforceable by law law or regulation can lead to enforcement action. I certify under penalty of law that I application form and all attachments thereto obtaining the information, I believe that the inpenalties for submitting false information, inclu-	s of the West Virginia Department of Environmental Protection. I understand that v. Violations of any term or condition of the general permit and/or other applicant. have personally examined and am familiar with the information submitted on and that, based on my inquiry of those individuals immediately responsible information is true, accurate, and complete. I am aware that there are significant.
on August 1, 2005, by the Office of Oil and Gas provisions of the permit are enforceable by law law or regulation can lead to enforcement action. I certify under penalty of law that I happlication form and all attachments thereto obtaining the information, I believe that the inpenalties for submitting false information, included Company Official Signature	s of the West Virginia Department of Environmental Protection. I understand that v. Violations of any term or condition of the general permit and/or other applicant. The personally examined and am familiar with the information submitted on any and that, based on my inquiry of those individuals immediately responsible information is true, accurate, and complete. I am aware that there are significantly the possibility of fine or imprisonment.
on August 1, 2005, by the Office of Oil and Gas provisions of the permit are enforceable by law law or regulation can lead to enforcement action. I certify under penalty of law that I happlication form and all attachments thereto obtaining the information, I believe that the inpenalties for submitting false information, inclusion, Company Official Signature. Company Official (Typed Name) Jim Pancake	have personally examined and am familiar with the information submitted on t and that, based on my inquiry of those individuals immediately responsible information is true, accurate, and complete. I am aware that there are significed ing the possibility of fine or imprisonment.
on August 1, 2005, by the Office of Oil and Gas provisions of the permit are enforceable by law law or regulation can lead to enforcement action. I certify under penalty of law that I application form and all attachments thereto obtaining the information, I believe that the i penalties for submitting false information, inclu. Company Official Signature. Company Official (Typed Name) Jim Pancake	s of the West Virginia Department of Environmental Protection. I understand that v. Violations of any term or condition of the general permit and/or other applicant. have personally examined and am familiar with the information submitted on and that, based on my inquiry of those individuals immediately responsible information is true, accurate, and complete. I am aware that there are significantly possibility of fine or imprisonment.
on August 1, 2005, by the Office of Oil and Gas provisions of the permit are enforceable by law law or regulation can lead to enforcement action. I certify under penalty of law that I happlication form and all attachments thereto obtaining the information, I believe that the inpenalties for submitting false information, inclusive Company Official Signature. Company Official Title Vice President Geoscier	s of the West Virginia Department of Environmental Protection. I understand that v. Violations of any term or condition of the general permit and/or other applicant. The personally examined and am familiar with the information submitted on the and that, based on my inquiry of those individuals immediately responsible information is true, accurate, and complete. I am aware that there are significed in the possibility of fine or imprisonment.
on August 1, 2005, by the Office of Oil and Gas provisions of the permit are enforceable by law law or regulation can lead to enforcement action. I certify under penalty of law that I application form and all attachments thereto obtaining the information, I believe that the i penalties for submitting false information, inclu. Company Official Signature Company Official Title Vice President Geoscier	day of MM go of the West Virginia Department of Environmental Protection. I understand that v. Violations of any term or condition of the general permit and/or other applicant. The personally examined and am familiar with the information submitted on the and that, based on my inquiry of those individuals immediately responsible information is true, accurate, and complete. I am aware that there are significed in the possibility of fine or imprisonment. And the possibility of fine or imprisonment. And the possibility of fine or imprisonment.
on August 1, 2005, by the Office of Oil and Gas provisions of the permit are enforceable by law law or regulation can lead to enforcement action. I certify under penalty of law that I application form and all attachments thereto.	day of Man. As of the West Virginia Department of Environmental Protection. I understand that v. Violations of any term or condition of the general permit and/or other applicant. The personally examined and am familiar with the information submitted on the and that, based on my inquiry of those individuals immediately responsible information is true, accurate, and complete. I am aware that there are significed in the possibility of fine or imprisonment. The possibility of the poss
on August 1, 2005, by the Office of Oil and Gas provisions of the permit are enforceable by law law or regulation can lead to enforcement action. I certify under penalty of law that I application form and all attachments thereto obtaining the information, I believe that the i penalties for submitting false information, inclu. Company Official Signature Company Official Title Vice President Geoscier	s of the West Virginia Department of Environmental Protection. I understand that v. Violations of any term or condition of the general permit and/or other applicant. The personally examined and am familiar with the information submitted on and that, based on my inquiry of those individuals immediately responsible information is true, accurate, and complete. I am aware that there are significed in the possibility of fine or imprisonment.

Member, Pennsylvania Association of Notaries

Proposed Revegetation Treatment: Acres	Disturbed 26.69	Prevegetation pH	6.0
Lime 3 Tons/ac	ere or to correct to pH 6.5		
Fertilizer type _10-20-20 or eq	uivalent		
Fertilizer amount 1/3 ton	lbs/acre		
Mulch 2.5	Tons/acre		
	Seed Mixtures	<u>3</u>	
Temporary		Permai	ient
Seed Type lbs/ac Annual Ryegrass		Seed Type Tail / Grassy	lbs/acre 40
	Per	ennial Rye	30
	Cro	wn Vetch	20
Attach: Maps(s) of road, location, pit and propose provided). If water from the pit will be lar acreage, of the land application area. Photocopied section of involved 7.5' topogether.	nd applied, include dimensions (ess engineered plans includ L x W x D) of the pit, and	ing this info have be dimensions (L x W)
Maps(s) of road, location, pit and propose provided). If water from the pit will be lar acreage, of the land application area. Photocopied section of involved 7.5' topo	nd applied, include dimensions (graphic sheet.	L x W x D) of the pit, and	dimensions (L x W)
Maps(s) of road, location, pit and propose provided). If water from the pit will be lar acreage, of the land application area. Photocopied section of involved 7.5' topograms.	nd applied, include dimensions (graphic sheet.	L x W x D) of the pit, and	dimensions (L x W
Maps(s) of road, location, pit and propose provided). If water from the pit will be lar acreage, of the land application area. Photocopied section of involved 7.5' topograms.	nd applied, include dimensions (graphic sheet.	L x W x D) of the pit, and	dimensions (L x W)
Maps(s) of road, location, pit and propose provided). If water from the pit will be lar acreage, of the land application area. Photocopied section of involved 7.5' topograms.	nd applied, include dimensions (graphic sheet.	L x W x D) of the pit, and	dimensions (L x W)
Maps(s) of road, location, pit and propose provided). If water from the pit will be lar acreage, of the land application area. Photocopied section of involved 7.5' topograms.	nd applied, include dimensions (graphic sheet.	L x W x D) of the pit, and	dimensions (L x W)
Maps(s) of road, location, pit and propose provided). If water from the pit will be lar acreage, of the land application area. Photocopied section of involved 7.5' topograms.	nd applied, include dimensions (graphic sheet.	L x W x D) of the pit, and	dimensions (L x W)
Maps(s) of road, location, pit and propose provided). If water from the pit will be lar acreage, of the land application area. Photocopied section of involved 7.5' topograms.	nd applied, include dimensions (graphic sheet.	L x W x D) of the pit, and	dimensions (L x W)
Maps(s) of road, location, pit and propose provided). If water from the pit will be lar acreage, of the land application area. Photocopied section of involved 7.5' topograms.	nd applied, include dimensions (graphic sheet.	L x W x D) of the pit, and	dimensions (L x W)
Maps(s) of road, location, pit and propose provided). If water from the pit will be lar acreage, of the land application area. Photocopied section of involved 7.5' topograms.	nd applied, include dimensions (graphic sheet.	L x W x D) of the pit, and	dimensions (L x W)
Maps(s) of road, location, pit and propose provided). If water from the pit will be lar acreage, of the land application area. Photocopied section of involved 7.5' topography.	graphic sheet.	L x W x D) of the pit, and	dimensions (L x



Operator's Well No. Jeffersons N-9HU

Area of Review

Sources of information to Support 35CSR8 - 5.11: 9.3 et seq.

Description of process to identify potential pathways for well communication during hydraulic fracturing activities.

Data Sources Reviewed:

- 1. Enverus and RS Energy Group Well Data service: Public nationwide data service that pulls directly from State agency Oil and Gas databases
- 2. Farm Maps
- 3. Topo Maps: Recent and older (contact WVGES)
- 4. Check with DPS

Contacted Adam Picard 724-485-9331, apicard@dpslandservices.com, DPS GIS (10/19/2021) to have him make maps of the wellbores with his information. DPS utilizes WVGES maps for their mapping seems it is the best publicly available. See attached map he provided.

Request maps for:

- 1. Wellbore with Enverus All Wells Layer
- 2. Map with Farm lines overlain and any well spots identified on Farm Maps
- 3. More recent (1970s vintage) topos and older topos

RECEIVED Office of Oil and Gas

JUN 0 6 2022

WV Department of Environmental Protection

Discussion with Phil Dinterman WVGES GIS Department (7/15/2016)

- WVGES has plotted every well spot they have access to and are aware of with that contains a
 coordinate. 30000, 70000, and 90000 series wells are available via the WVGES online map. Some
 locations aren't great due to vintage and manipulation of maps through time
- 30000 series any well drilled prior to 1929 APIs were not assigned to original wells
- 70000 series Well spots pulled from old Farm line maps that the WVGES has access to
- 90000 series Any sources that the WVGES has access that shows a well spot but has no additional supporting information. DEP does not have 90000 series on their maps.
- There can be duplication between wells in the 3 series
- Phil indicated that other Operators are providing a screenshot of the WVGES map with their planned well and using that for permits

Wells within 500' Buffer

Note: Well spots depicted on Area of Review map are derived from State held coordinates. The spots may differ from those depicted on the Well Plat because

the Plat locations represent actual field surveyed locations. Please refer to the Plat for surveyed well spots.

API Number	Operator Name	Total Depth	Perforated Fms	Producing zones not perforated	Is this well "known or reasonably expected to penetrate a depth that could be within the range of Fracture propagation"? 1000' is max limit I would assign to wells that might be within in range of fracture propagation	Comments
4710371664	unknown	unknown	unknown	unknown	Unknown but unlikely. The well likely represents an old shallow well that is too shallow to be affected by fracturing in the planned Point Pleasant well.	State records are incomplete.
4710371665	unknown	unknown	unknown	unknown	Unknown but unlikely. The well likely represents an old shallow well that is too shallow to be affected by fracturing in the planned Point Pleasant well.	State records are incomplete.
4710371666	unknown	unknown	unknown	unknown	Unknown but unlikely. The well likely represents an old shallow well that is too shallow to be affected by fracturing in the planned Point Pleasant well.	State records are incomplete.
. 4710371667	unknown	unknown	unknown	unknown	Unknown but unlikely. The well likely represents an old shallow well that is too shallow to be affected by fracturing in the planned Point Pleasant well.	State records are incomplete.

API Number	Operator Name	Total Depth	Perforated Fms	Producing zones not perforated	Is this well "known or reasonably expected to penetrate a depth that could be within the range of Fracture propagation"? 1000' is max limit I would assign to wells that might be within in range of fracture propagation	Comments
4710371619	Hope Natural Gas Company	unknown	unknown	unknown	Unknown but unlikely. The well likely represents an old shallow well that is too shallow to be affected by fracturing in the planned Point Pleasant well.	State records are incomplete.
4710370303	Manufacturers Light & Heat Co.	unknown	unknown	unknown	Unknown but unlikely. The well likely represents an old shallow well that is too shallow to be affected by fracturing in the planned Point Pleasant well.	State records are incomplete.

WV Geological & Economic Survey:

Well: County = 103 Permit = 71664

Report Time: Wednesday, October 20, 2021 11:31:05 AM

Location Information: View Map

API COUNTY PERMIT TAX_DISTRICT QUAD_75 QUAD_15 LAT_DD LON_DD UTME UTMN 4710371664 Wetzel 71664 Proctor New Martinsville New Martinsville 39.68519 -80.768021 519892.3 4392843

There is no Bottom Hole Location data for this well.

Owner Information:

API CMP_DT SUFFIX STATUS SURFACE_OWNER WELL_NUM CO_NUM LEASE LEASE_NUM MINERAL_OWN OPERATOR_AT_COMPLETION PROP_VD PROP_TRGT_FM TFM_EST_
4710371664 -/-/- unknown Prpty Map TV Smith 1 --------- unknown ---------

Completion Information:

API CMP_DT SPUD_DT ELEV DATUM FIELD DEEPEST_FM DEEPEST_FMT INITIAL_CLASS FINAL_CLASS TYPE RIG CMP_MTHD TVD TMD NEW_FTG KOD G_BEF G_A 4710371664 -/-/- -/-/- unclassified unclassified unclassified unclassified unknown unknown

WV Geological & Economic Survey:

Well: County = 103 Permit = 71665

Report Time: Wednesday, October 20, 2021 11:31:23 AM

Location Information: View Map

API COUNTY PERMIT TAX_DISTRICT QUAD_75 QUAD_15 LAT_DD LON_DD UTME UTMN 4710371665 Wetzel 71665 Proctor New Martinsville New Martinsville 39.684609 -80.766332 520037.3 4392778.9

There is no Bottom Hole Location data for this well

Owner Information:

API CMP_DT SUFFIX STATUS SURFACE_OWNER WELL_NUM CO_NUM LEASE LEASE_NUM MINERAL_OWN OPERATOR_AT_COMPLETION PROP_VD PROP_TRGT_FM TFM_EST_
4710371665 -/-- unknown Prpty Map T V Smith 1 -------- unknown --------

Completion Information:

API CMP_DT SPUD_DT ELEV DATUM FIELD DEEPEST_FM DEEPEST_FMT INITIAL_CLASS FINAL_CLASS TYPE RIG CMP_MTHD TVD TMD NEW_FTG KOD G_BEF G_A 4710371665 -1-1- -1-1-

WV Geological & Economic Survey:

Well: County = 103 Permit = 71666

Report Time: Wednesday, October 20, 2021 11:31:37 AM

Location Information: View Map

API COUNTY PERMIT TAX_DISTRICT QUAD_75 QUAD_15 LAT_DD LON_DD UTME UTMN 4710371666 Wetzel 71666 Proctor New Martinsville New Martinsville 39.687222 -80.768958 519811.3 4393068.3

There is no Bottom Hole Location data for this well

Owner Information:

API CMP_DT SUFFIX STATUS SURFACE_OWNER WELL_NUM CO_NUM LEASE LEASE_NUM MINERAL_OWN OPERATOR_AT_COMPLETION PROP_VD PROP_TRGT_FM TFM_EST_
4710371666 -/-- unknown Prpty Map T V Smith 1 -------- unknown Prpty Map T V Smith 1

Completion Information:

WV Geological & Economic Survey:

Well: County = 103 Permit = 71667

Report Time: Wednesday, October 20, 2021 11:31:50 AM

Location Information: View Map

 API
 COUNTY
 PERMIT
 TAX_DISTRICT
 QUAD_75
 QUAD_15
 LAT_DD
 LON_DD
 UTME
 UTMN

 4710371667
 Wetzel
 71667
 Proctor
 New Martinsville
 New Martinsville
 39.689543
 -80.768771
 519826.8
 4393326

There is no Bottom Hole Location data for this well

Owner Information:

Completion Information:

WV Geological & Economic Survey:

Well: County = 103 Permit = 71619

Report Time: Wednesday, October 20, 2021 11:32:07 AM

Location Information: View Map

API COUNTY PERMIT TAX_DISTRICT QUAD_75 QUAD_15 LAT_DD LON_DD UTME UTMN 4710371619 Wetzel 71619 Proctor New Martinsville New Martinsville 39.69651 -80.774026 519374.2 4394098.1

There is no Bottom Hole Location data for this well

Owner Information:

API CMP_DT SUFFIX STATUS SURFACE_OWNER WELL_NUM CO_NUM LEASE LEASE_NUM MINERAL_OWN OPERATOR_AT_COMPLETION PROP_VD PROP_TRGT_FM TFM_EST_4710371619 -/-I- unknown Proty Map Henry Gamer 441 Hope Natural Gas Company

Completion Information:

API CMP_DT SPUD_DT ELEV DATUM FIELD DEEPEST_FM DEEPEST_FMT INITIAL_CLASS FINAL_CLASS TYPE RIG CMP_MTHD TVD TMD NEW_FTG KOD G_BEF G_A 4710371619 -i-l- -i-l-

WV Geological & Economic Survey.

Well: County = 103 Permit = 70303

Report Time: Wednesday, October 20, 2021 11:32:24 AM

Location Information: View Map

API COUNTY PERMIT TAX_DISTRICT QUAD_75 QUAD_15 LAT_DD LON_DD UTME UTMN 4710370303 Wetzel 70303 Proctor New Martinsville New Martinsville 39.714841 -80.789619 518032.6 4396129.2

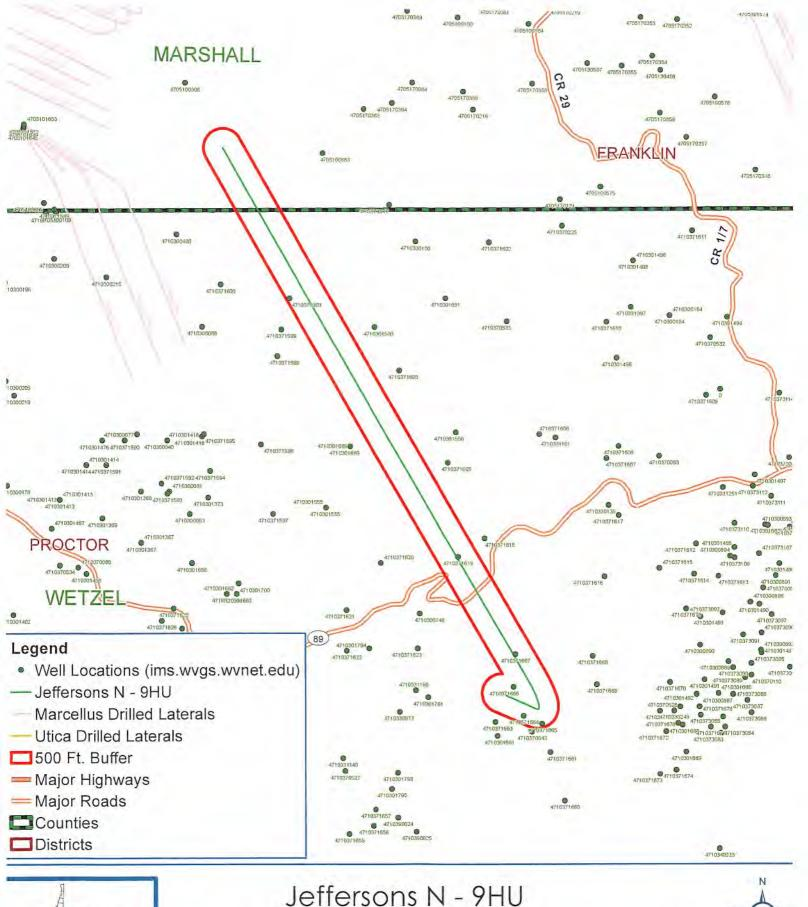
There is no Bottom Hole Location data for this well

Owner Information:

API CMP_DT SUFFIX STATUS SURFACE_OWNER WELL_NUM CO_NUM LEASE LEASE_NUM MINERAL_OWN OPERATOR_AT_COMPLETION PROP_VD PROP_TRGT_FM TFM_I 4710370303 6/14/1905 Original Loc Completed Jacob Yoho Heirs 1 1252 Manufacturers Light & Heat Co.

Completion Information:

API CMP_DT SPUD_DT ELEV DATUM FIELD DEEPEST_FM DEEPEST_FMT INITIAL_CLASS FINAL_CLASS TYPE RIG CMP_MTHD TVD TMD NEW_FTG KOD G_BEF (4710370303 6/14/1905 -/-/- 1225 Barometer Gordon unclassified unclassi





Jeffersons N - 9HU
Proctor District
Wetzel County, WV







Well Site Safety Plan Part A – Site Specific Data and Figures

Well Name: Jeffersons N-9HU

Pad Name: Jeffersons

County: Wetzel

UTM (meters), NAD83, Zone 17

Northing: 4,393,020.05 Easting: 519,707.68

KEY CONTACT FOR WELL SITE SAFETY PLAN DEVELOPMENT AND MAINTENANCE

Jerry V. DeRosa, Director EH&S Affairs (724) 338-2029 (office) (412) 736-5767 (cellular)

24-HOUR EMERGENCY PHONE NUMBER

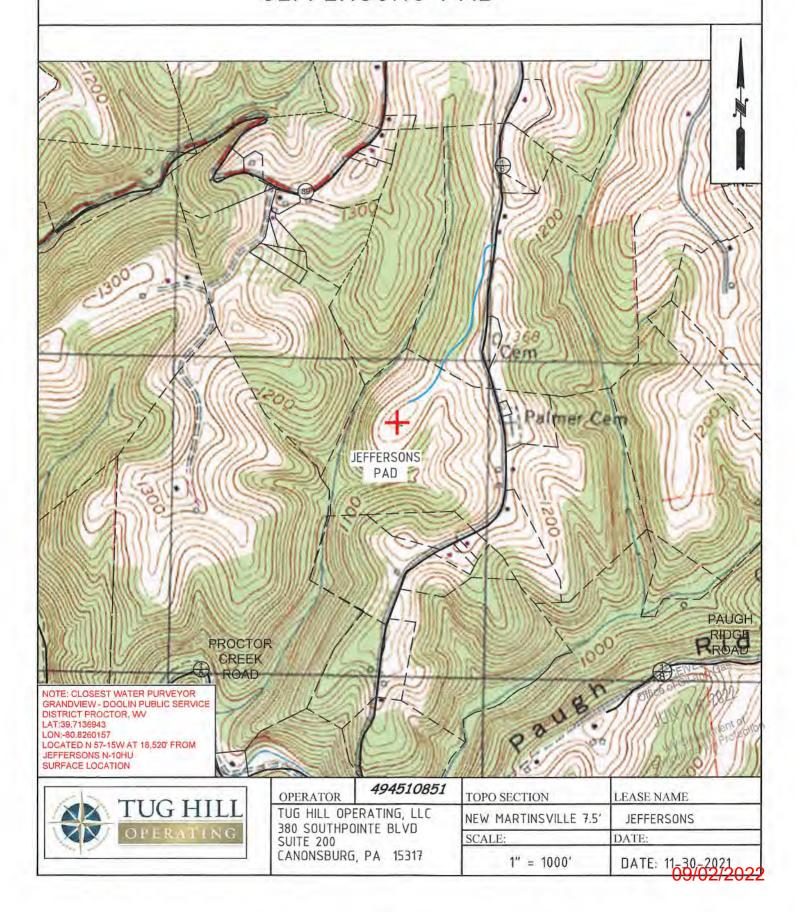
(800) 921-9745

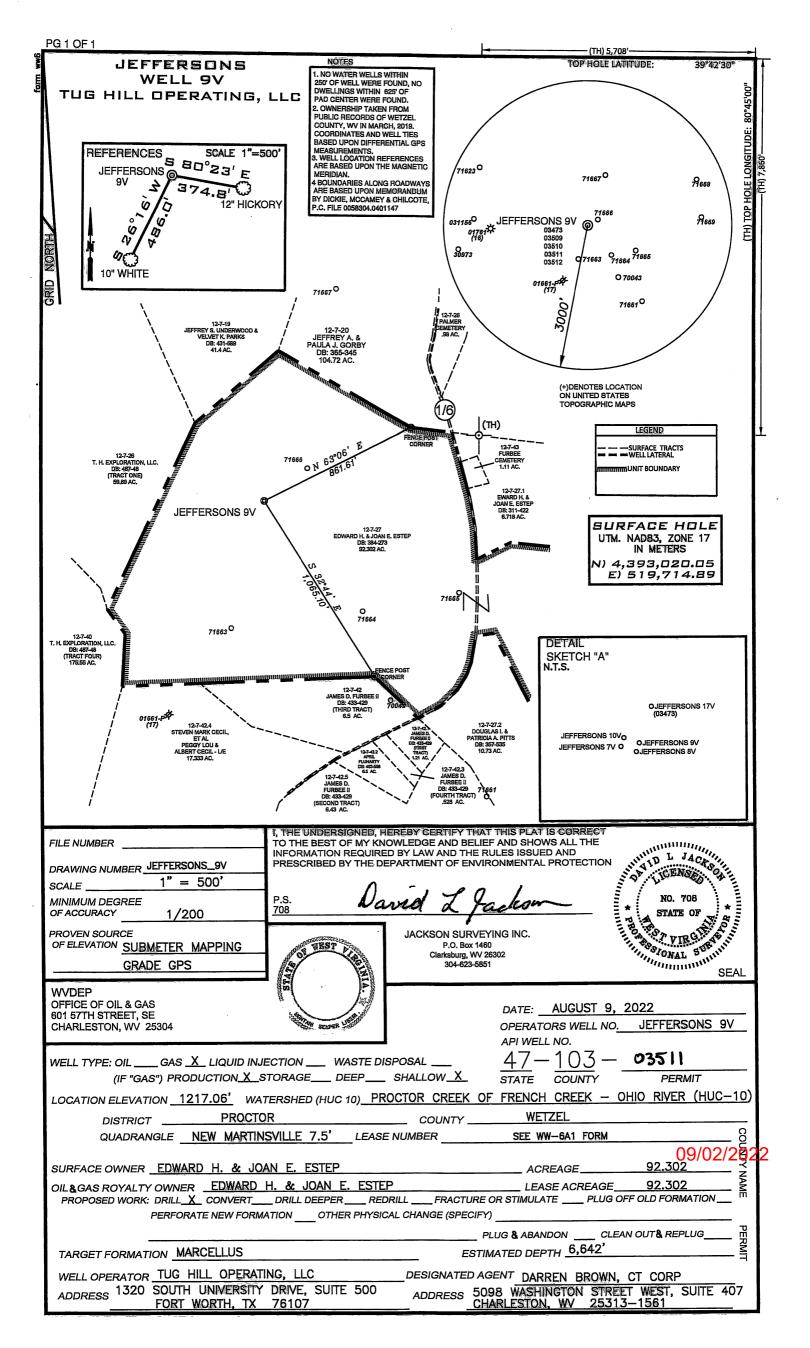
Bugan Ham

WW-9

PROPOSED JEFFERSONS PAD

SUPPLEMENT PG 2





WW-6A1 (5/13)

Operator's Well No.	Jeffersons N-9HU	
Total and the second se		

INFORMATION SUPPLIED UNDER WEST VIRGINIA CODE Chapter 22, Article 6A, Section 5(a)(5) IN LIEU OF FILING LEASE(S) AND OTHER CONTINUING CONTRACT(S)

Under the oath required to make the verification on page 1 of this Notice and Application, I depose and say that I am the person who signed the Notice and Application for the Applicant, and that —

- (1) the tract of land is the same tract described in this Application, partly or wholly depicted in the accompanying plat, and described in the Construction and Reclamation Plan;
- (2) the parties and recordation data (if recorded) for lease(s) or other continuing contract(s) by which the Applicant claims the right to extract, produce or market the oil or gas are as follows:

Lease Name or Number	Grantor, Lessor, etc.	Grantee, Lessee, etc.	Royalty	Book/Page
10*22042	Edward H. Estep and Joan E. Estep	TH Exploration, LLC	1/8+	210A/205 /

Acknowledgement of Possible Permitting/Approval In Addition to the Office of Oil and Gas

The permit applicant for the proposed well work addressed in this application hereby acknowledges the possibility of the need for permits and/or approvals from local, state, or federal entities in addition to the DEP, Office of Oil and Gas, including but not limited to the following:

- WV Division of Water and Waste Management
- WV Division of Natural Resources WV Division of Highways
- U.S. Army Corps of Engineers
- · U.S. Fish and Wildlife Service
- County Floodplain Coordinator

The applicant further acknowledges that any Office of Oil and Gas permit in no way overrides, replaces, or nullifies the need for other permits/approvals that may be necessary and further affirms that all needed permits/approvals should be acquired from the appropriate authority before the affected activity is initiated.

Well Operator:	Tug Hill Operating, LLC				
By:	Amy L. Morris Wy Sulorus				
Its:	Permitting Specialist - Appalachia Region				



May 27, 2022

WV Department of Environmental Protection Office of Oil & Gas 601 57th Street, SE Charleston, WV 25304 Attention: Charles Brewer

RE: Jeffersons N-9HU

Subject: Road Crossing Letter

Dear Taylor:

Tug Hill Operating, LLC (THO) hereby submits this letter as confirmation that THO has obtained the right to drill, extract and produce the minerals under Wetzel County Route 89 and Route 1/4 in the area reflected on the Jeffersons N-9HU well plat. THO has conducted a full title search in the relevant Court House to confirm its ownership under said County Route and is not currently aware of any recorded document that would suggest an ownership other than THO.

If your office has any questions or concerns regarding the contents of this letter, please do not hesitate to contact me directly at 304-376-0111, or by email at amorris@tug-hillop.com.

Sincerely,

Amy L. Morris

Permitting Specialist - Appalachia Region

09/02/2022

STATE OF WEST VIRGINIA DEPARTMENT OF ENVIRONMENTAL PROTECTION, OFFICE OF OIL AND GAS **NOTICE CERTIFICATION**

Date of Notic	e Certification: 05/27/2022	API No. 47-		
			Well No. Jeffersons N-9HU	
		Well Pad Na	ame: Jeffersons	
Notice has b	een given:			
		§ 22-6A, the Operator has provided the requ	ired parties with the Notice Forms	listed
	tract of land as follows:	—		
State:	West Virginia		519,714.89	
County:	Wetzel		4,393,020.05	
District:	Proctor 7.51		Co. Rt. 1/6 - Palmer Ridge	
Quadrangle: Watershed:	New Martinsville 7.5'	Generally used farm name:	Edward H. Estep & Joan E. Estep	
watersned:	Proctor Creek (HUC 10)			
it has provide information re of giving the requirements Virginia Code	ed the owners of the surface descri- equired by subsections (b) and (c), so surface owner notice of entry to su of subsection (b), section sixteen of	shall contain the following information: (14) bed in subdivisions (1), (2) and (4), subsection sixteen of this article; (ii) that the requirvey pursuant to subsection (a), section to the first article were waived in writing by the tender proof of and certify to the secretary that.	action (b), section ten of this article uirement was deemed satisfied as a on of this article six-a; or (iii) the one surface owner; and Pursuant to	le, the result notice West
that the Oper	rator has properly served the require	perator has attached proof to this Notice Ce and parties with the following:	OOG OFFICE US	E
*PLEASE CHE 	CK ALL THAT APPLY		ONLY	
☐ 1. NOT	TICE OF SEISMIC ACTIVITY or	■ NOTICE NOT REQUIRED BECAU SEISMIC ACTIVITY WAS CONDUCT		ED
■ 2. NOT	TICE OF ENTRY FOR PLAT SURV	VEY or \square NO PLAT SURVEY WAS CO	NDUCTED RECEIVED	i ng luik News
☐ 3. NOI	TICE OF INTENT TO DRILL or	NOTICE NOT REQUIRED BECAU NOTICE OF ENTRY FOR PLAT SURV WAS CONDUCTED or		ED
		☐ WRITTEN WAIVER BY SURFAC (PLEASE ATTACH)	E OWNER	
■ 4. NOT	TICE OF PLANNED OPERATION		☐ RECEIVED	
■ 5. PUB	LIC NOTICE		☐ RECEIVED	
■ 6. NOT	TICE OF APPLICATION		☐ RECEIVED	

Required Attachments:

The Operator shall attach to this Notice Certification Form all Notice Forms and Certifications of Notice that have been provided to the required parties and/or any associated written waivers. For the Public Notice, the operator shall attach a copy of the Class II Legal Advertisement with publication date verification or the associated Affidavit of Publication. The attached Notice Forms and Certifications of Notice shall serve as proof that the required parties have been noticed as required under West Virginia Code § 22-6A. Pursuant to West Virginia Code § 22-6A-11(b), the Certification of Notice to the person may be made by affidavit of personal service, the return receipt card or other postal receipt for certified mailing.

, have read and understand the notice requirements within West Virginia Code § 22-

Certification of Notice is hereby given:

THEREFORE, I Amy L. Morris

6A. I certify that as required under West Virginia Code § 22-6A, I have served the attached copies of the Notice Forms, identified above, to the required parties through personal service, by registered mail or by any method of delivery that requires a receipt or signature confirmation. I certify under penalty of law that I have personally examined and am familiar with the information submitted in this Notice Certification and all attachments, and that based on my inquiry of those individuals immediately responsible for obtaining the information, I believe that the information is true, accurate and complete. I am aware that there are significant penalties for submitting false information, including the possibility of fine and imprisonment. Well Operator: Tug Hill Operating, LLC Address: 380 Southpointe Boulevard, Plaza II, Suite 200 By: Amy L. Morris Canosnburg, PA 15317 Its: Permitting Specialist Facsimile: 724-338-2030 Telephone: 724-749-8388 Email: amorris@tug-hillop.com Subscribed and sworn before me this 27 day of Mat Commonwealth of Pennsylvania - Notary Seal David Gabriel Delallo, Notary Public Washington County Notary Public My commission expires February 16, 2024 Commission number 1267492 My Commission Expires Member, Pennsylvania Association of Notaries

Oil and Gas Privacy Notice:

The Office of Oil and Gas processes your personal information, such as name, address and telephone number, as part of our regulatory duties. Your personal information may be disclosed to other State agencies or third parties in the normal course of business or as needed to comply with statutory or regulatory requirements, including Freedom of Information Act requests. Our office will appropriately secure your personal information. If you have any questions about our use or your personal information, please contact DEP's Chief Privacy Officer at deprivacyofficer@wv.gov.

WW-6A (9-13) 471 0303511
API NO. 47-103 OPERATOR WELL NO. Jeffersons N-9HU
Well Pad Name: Jeffersons

STATE OF WEST VIRGINIA DEPARTMENT OF ENVIRONMENTAL PROTECTION, OFFICE OF OIL AND GAS NOTICE OF APPLICATION

Notice Time Requirement: notice shall be provided no later than the filing date of permit application. Date of Notice: 5/24/2022 Date Permit Application Filed: 5/27/2022 Notice of: PERMIT FOR ANY ☐ CERTIFICATE OF APPROVAL FOR THE WELL WORK CONSTRUCTION OF AN IMPOUNDMENT OR PIT Delivery method pursuant to West Virginia Code § 22-6A-10(b) ☐ REGISTERED ✓ METHOD OF DELIVERY THAT REQUIRES A ☐ PERSONAL RECEIPT OR SIGNATURE CONFIRMATION **SERVICE** MAIL Pursuant to W. Va. Code § 22-6A-10(b) no later than the filing date of the application, the applicant for a permit for any well work or for a certificate of approval for the construction of an impoundment or pit as required by this article shall deliver, by personal service or by registered mail or by any method of delivery that requires a receipt or signature confirmation, copies of the application, the erosion and sediment control plan required by section seven of this article, and the well plat to each of the following persons: (1) The owners of record of the surface of the tract on which the well is or is proposed to be located; (2) The owners of record of the surface tract or tracts overlying the oil and gas leasehold being developed by the proposed well work, if the surface tract is to be used for roads or other land disturbance as described in the erosion and sediment control plan submitted pursuant to subsection (c), section seven of this article; (3) The coal owner, operator or lessee, in the event the tract of land on which the well proposed to be drilled is located [sic] is known to be underlain by one or more coal seams; (4) The owners of record of the surface tract or tracts overlying the oil and gas leasehold being developed by the proposed well work, if the surface tract is to be used for the placement, construction, enlargement, alteration, repair, removal or abandonment of any impoundment or pit as described in section nine of this article; (5) Any surface owner or water purveyor who is known to the applicant to have a water well, spring or water supply source located within one thousand five hundred feet of the center of the well pad which is used to provide water for consumption by humans or domestic animals; and (6) The operator of any natural gas storage field within which the proposed well work activity is to take place. (c)(1) If more than three tenants in common or other co-owners of interests described in subsection (b) of this section hold interests in the lands, the applicant may serve the documents required upon the person described in the records of the sheriff required to be maintained pursuant to section eight, article one, chapter eleven-a of this code. (2) Notwithstanding any provision of this article to the contrary, notice to a lien holder is not notice to a landowner, unless the lien holder is the landowner. W. Va. Code R. § 35-8-5.7.a requires, in part, that the operator shall also provide the Well Site Safety Plan ("WSSP") to the surface owner and any water purveyor or surface owner subject to notice and water testing as provided in section 15 of this rule. ☐ Application Notice ☐ WSSP Notice ☐ E&S Plan Notice ☐ Well Plat Notice is hereby provided to: ☑ SURFACE OWNER(s) ☑ COAL OWNER OR LESSEE Name: Edward H. Estep & Joan E. Estep (Pad and Access Road) Name: CONSOL Energy, Inc. Attn: Casey Saunders Address: 4634 Palmer Ridge Road Address: 275 Technology Drive, Suite 101 Proctor, WV 26055 Canonsburg, PA 15317-9565 COAL OPERATOR Name: Name: CONSOL Energy, Inc. Attn: Casey Saunders Address: Address: 275 Technology Drive, Suite 101 ☑ SURFACE OWNER(s) (Road and/or Other Disturbance) Canonsburg, PA 15317-9565 Name: Jeffery A. & Paula J. Gorby (Access Road) ☑ SURFACE OWNER OF WATER WELL Address: 47052 Township Road 492 AND/OR WATER PURVEYOR(s) Sardis, OH 43946 Name: *See attached Name: Address: Address: ☐ OPERATOR OF ANY NATURAL GAS STORAGE FIELD ☐ SURFACE OWNER(s) (Impoundments or Pits) Name: Address: Name: Address: *Please attach additional forms if necessary

Well Pad Name: Jeffersons

Notice is hereby given:

Pursuant to West Virginia Code § 22-6A-10(b), notice is hereby given that the undersigned well operator has applied for a permit for well work or for a certificate of approval for the construction of an impoundment or pit.

This Notice Shall Include:

Pursuant to W. Va. Code § 22-6A-10(b), this notice shall include: (1) copies of the application; (2) the erosion and sediment control plan required by section seven of this article; and (3) the well plat.

Pursuant to W. Va. Code § 22-6A-10(f), this notice shall include: (1) a statement of the time limits for filing written comments; (2) who may file written comments; (3) the name and address of the secretary for the purpose of filing the comments and obtaining additional information; and (4) a statement that the persons may request, at the time of submitting written comments, notice of the permit decision and a list of persons qualified to test water.

Pursuant to W. Va. Code R. § 35-8-5.7.a, the operator shall provide the Well Site Safety Plan to the surface owner and any water purveyor or surface owner subject to notice and water testing as provided in section 15 of this rule.

Pursuant to W. Va. Code R. § 35-8-15.2.c, this notice shall: (1) contain a statement of the surface owner's and water purveyor's right to request sampling and analysis; (2) advise the surface owner and water purveyor of the rebuttable presumption for contamination or deprivation of a fresh water source or supply; advise the surface owner and water purveyor that refusal to allow the operator to conduct a pre-drilling water well test constitutes a method to rebut the presumption of liability; (3) advise the surface owner and water purveyor of his or her independent right to sample and analyze any water supply at his or her own expense; advise the surface owner and water purveyor whether or not the operator will utilize an independent laboratory to analyze any sample; and (4) advise the surface owner and or water purveyor that he or she can obtain from the Chief a list of water testing laboratories in the subject area capable of and qualified to test water supplies in accordance with standard acceptable methods.

Additional information related to horizontal drilling may be obtained from the Secretary, at the WV Department of Environmental Protection headquarters, located at 601 57th Street, SE, Charleston, WV 25304 (304-926-0450) or by visiting www.dep.wv.gov/oil-and-gas/pages/default.aspx.

Well Location Restrictions

Pursuant to W. Va. Code § 22-6A-12. Wells may not be drilled within two hundred fifty feet measured horizontally from any existing water well or developed spring used for human or domestic animal consumption. The center of well pads may not be located within six hundred twenty-five feet of an occupied dwelling structure, or a building two thousand five hundred square feet or larger used to house or shelter dairy cattle or poultry husbandry. This limitation is applicable to those wells, developed springs, dwellings or agricultural buildings that existed on the date a notice to the surface owner of planned entry for surveying or staking as provided in section ten of this article or a notice of intent to drill a horizontal well as provided in subsection (b), section sixteen of this article was provided, whichever occurs first, and to any dwelling under construction prior to that date. This limitation may be waived by written consent of the surface owner transmitted to the department and recorded in the real property records maintained by the clerk of the county commission for the county in which such property is located. Furthermore, the well operator may be granted a variance by the secretary from these distance restrictions upon submission of a plan which identifies the sufficient measures, facilities or practices to be employed during well site construction, drilling and operations. The variance, if granted, shall include terms and conditions the department requires to ensure the safety and protection of affected persons and property. The terms and conditions may include insurance, bonding and indemnification, as well as technical requirements. (b) No well pad may be prepared or well drilled within one hundred feet measured horizontally from any perennial stream, natural or artificial lake, pond or reservoir, or a wetland, or within three hundred feet of a naturally reproducing trout stream. No well pad may be located within one thousand feet of a surface or ground water intake of a public water supply. The distance from the public water supply as identified by the department shall be measured as follows: (1) For a surface water intake on a lake or reservoir, the distance shall be measured from the boundary of the lake or reservoir. (2) For a surface water intake on a flowing stream, the distance shall be measured from a semicircular radius extending upstream of the surface water intake. (3) For a groundwater source, the distance shall be measured from the wellhead or spring. The department may, in its discretion, waive these distance restrictions upon submission of a plan identifying sufficient measures, facilities or practices to be employed during well site construction, drilling and operations to protect the waters of the state. A waiver, if granted, shall impose any permit conditions as the secretary considers necessary. (c) Notwithstanding the foregoing provisions of this section, nothing contained in this section prevents an operator from conducting the activities permitted or authorized by a Clean Water Act Section 404 permit or other approval from the United States Army Corps of Engineers within any waters of the state or within the restricted areas referenced in this section. (d) The well location restrictions set forth in this section shall not apply to any well on a multiple well pad if at least one of the wells was permitted prior to the effective date of this article. (e) The secretary shall, by December 31, 2012, report to the Legislature on the noise, light, dust and volatile organic compounds generated by the drilling of horizontal wells as they relate to the well location restrictions regarding occupied dwelling structures pursuant to this section. Upon a finding, if any, by the secretary that the well location restrictions regarding occupied dwelling structures are inadequate or otherwise require alteration to address the items

API NO. 47-103

OPERATOR WELL NO. Jeffersons N-9HU

Well Pad Name: Jeffersons

examined in the study required by this subsection, the secretary shall have the authority to propose for promulgation legislative rules establishing guidelines and procedures regarding reasonable levels of noise, light, dust and volatile organic compounds relating to drilling horizontal wells, including reasonable means of mitigating such factors, if necessary.

Water Well Testing:

Pursuant to West Virginia Code § 22-6A-10(d), notification shall be made, with respect to surface landowners identified in subsection (b) or water purveyors identified in subdivision (5), subsection (b) of this section, of the opportunity for testing their water well. The operator shall provide an analysis to such surface landowner or water purveyor at their request.

Water Testing Laboratories:

Pursuant to West Virginia Code § 22-6A-10(i), persons entitled to notice pursuant to subsection (b) of this section may contact the department to ascertain the names and locations of water testing laboratories in the subject area capable and qualified to test water supplies in accordance with standard accepted methods. In compiling that list of names the department shall consult with the state Bureau for Public Health and local health departments. A surface owner and water purveyor has an independent right to sample and analyze any water supply at his or her own expense. The laboratory utilized by the operator shall be approved by the agency as being certified and capable of performing sample analyses in accordance with this section.

Rebuttable Presumption for Contamination or Deprivation of a Fresh Water Source or Supply:

W. Va. Code 8 22-6A-18 requires that (b) unless rebutted by one of the defenses established in subsection (c) of this section, in any action for contamination or deprivation of a fresh water source or supply within one thousand five hundred feet of the center of the well pad for horizontal well, there is a rebuttable presumption that the drilling and the oil or gas well or either was the proximate cause of the contamination or deprivation of the fresh water source or supply. (c) In order to rebut the presumption of liability established in subsection (b) of this section, the operator must prove by a preponderance of the evidence one of the following defenses: (1) The pollution existed prior to the drilling or alteration activity as determined by a predrilling or prealteration water well test. (2) The landowner or water purveyor refused to allow the operator access to the property to conduct a predrilling or prealteration water well test. (3) The water supply is not within one thousand five hundred feet of the well. (4) The pollution occurred more than six months after completion of drilling or alteration activities. (5) The pollution occurred as the result of some cause other than the drilling or alteration activity. (d) Any operator electing to preserve its defenses under subdivision (1), subsection (c) of this section shall retain the services of an independent certified laboratory to conduct the predrilling or prealteration water well test. A copy of the results of the test shall be submitted to the department and the surface owner or water purveyor in a manner prescribed by the secretary. (e) Any operator shall replace the water supply of an owner of interest in real property who obtains all or part of that owner's supply of water for domestic, agricultural, industrial or other legitimate use from an underground or surface source with a comparable water supply where the secretary determines that the water supply has been affected by contamination, diminution or interruption proximately caused by the oil or gas operation, unless waived in writing by that owner. (f) The secretary may order the operator conducting the oil or gas operation to: (1) Provide an emergency drinking water supply within twenty-four hours; (2) Provide temporary water supply within seventy-two hours; (3) Within thirty days begin activities to establish a permanent water supply or submit a proposal to the secretary outlining the measures and timetables to be used in establishing a permanent supply. The total time in providing a permanent water supply may not exceed two years. If the operator demonstrates that providing a permanent replacement water supply cannot be completed within two years, the secretary may extend the time frame on case-by-case basis; and (4) Pay all reasonable costs incurred by the real property owner in securing a water supply. (g) A person as described in subsection (b) of this section aggrieved under the provisions of subsections (b), (e) or (f) of this section may seek relief in court... (i) Notwithstanding the denial of the operator of responsibility for the damage to the real property owner's water supply or the status of any appeal on determination of liability for the damage to the real property owner's water supply, the operator may not discontinue providing the required water service until authorized to do so by the secretary or a court of competent jurisdiction.

Written Comment:

Pursuant to West Virginia Code § 22-6A-11(a), all persons described in subsection (b), section ten of this article may file written comments with the secretary as to the location or construction of the applicant's proposed well work within thirty days after the application is filed with the secretary. All persons described in West Virginia Code § 22-6A-10(b) may file written comments as to the location or construction of the applicant's proposed well work to the Secretary at:

Chief, Office of Oil and Gas Department of Environmental Protection 601 57th St. SE Charleston, WV 25304 (304) 926-0450

Such persons may request, at the time of submitting written comments, notice of the permit decision and a list of persons qualified to test water. NOTE: YOU ARE NOT REQUIRED TO FILE ANY COMMENT.

API NO. 47- 103 -

OPERATOR WELL NO. Jeffersons N-9HU

Well Pad Name: Jeffersons

Time Limits and Methods for Filing Comments.

The law requires these materials to be served on or before the date the operator files its Application. You have THIRTY (30) DAYS after the filing date to file your comments. Comments must be filed in person or received in the mail by the Chief's office by the time stated above. You may call the Chief's office to be sure of the date. Check with your postmaster to ensure adequate delivery time or to arrange special expedited handling. If you have been contacted by the well operator and you have signed a "voluntary statement of no objection" to the planned work described in these materials, then the permit may be issued at any time.

Pursuant to West Virginia Code § 22-6A-11(c)(2), Any objections of the affected coal operators and coal seam owners and lessees shall be addressed through the processes and procedures that exist under sections fifteen, seventeen and forty, article six of this chapter, as applicable and as incorporated into this article by section five of this article. The written comments filed by the parties entitled to notice under subdivisions (1), (2), (4), (5) and (6), subsection (b), section ten of this article shall be considered by the secretary in the permit issuance process, but the parties are not entitled to participate in the processes and proceedings that exist under sections fifteen, seventeen or forty, article six of this chapter, as applicable and as incorporated into this article by section five of this article.

Comment Requirements

Your comments must be in writing and include your name, address and telephone number, the well operator's name and well number and the approximate location of the proposed well site including district and county from the application. You may add other documents, such as sketches, maps or photographs to support your comments.

Disclaimer: All comments received will be placed on our web site http://www.dep.wv.gov/oil-and-gas/Horizontal-Permits/Pages/default.aspx and the applicant will automatically be forwarded an email notice that such comments have been submitted. The applicant will be expected to provide a response to comments submitted by any surface owner, water purveyor or natural gas storage operator noticed within the application.

Permit Denial or Condition

The Chief has the power to deny or condition a well work permit. Pursuant to West Virginia Code § 22-6A-8(d), the permit may not be issued or be conditioned, including conditions with respect to the location of the well and access roads prior to issuance if the director determines that:

- (1) The proposed well work will constitute a hazard to the safety of persons:
- (2) The plan for soil erosion and sediment control is not adequate or effective;
- (3) Damage would occur to publicly owned lands or resources; or
- (4) The proposed well work fails to protect fresh water sources or supplies.

A permit may also be denied under West Virginia Code § 22-6A-7(k), the secretary shall deny the issuance of a permit if the secretary determines that the applicant has committed a substantial violation of a previously issued permit for a horizontal well, including the applicable erosion and sediment control plan associated with the previously issued permit, or a substantial violation of one or more of the rules promulgated under this article, and in each instance has failed to abate or seek review of the violation within the time prescribed by the secretary pursuant to the provisions of subdivisions (1) and (2), subsection (a), section five of this article and the rules promulgated hereunder, which time may not be unreasonable.

Pursuant to West Virginia Code § 22-6A-10(g), any person entitled to submit written comments to the secretary pursuant to subsection (a), section eleven of this article, shall also be entitled to receive from the secretary a copy of the permit as issued or a copy of the order modifying or denying the permit if the person requests receipt of them as a part of the written comments submitted concerning the permit application. Such persons may request, at the time of submitting written comments, notice of the permit decision and a list of persons qualified to test water.

WW-6A (8-13) API NO. 47- 103 OPERATOR WELL NO. Jeffersons N-9HU
Well Pad Name: Jeffersons

Notice	is	herel	w	given	by:
Tioner	Y	ALC:	- 1	5	~ 1 .

Well Operator: Tug Hill Operating, LLC
Telephone: 724-749-8388
Email: amorris@tug-hillop.com
Address: 380 Southpointe Boulevard, Plaza II, Suite 200
Canonsburg, PA 15317
Facsimile: 724-338-2030

Oil and Gas Privacy Notice:

The Office of Oil and Gas processes your personal information, such as name, address and telephone number, as part of our regulatory duties. Your personal information may be disclosed to other State agencies or third parties in the normal course of business or as needed to comply with statutory or regulatory requirements, including Freedom of Information Act requests. Our office will appropriately secure your personal information. If you have any questions about our use or your personal information, please contact DEP's Chief Privacy Officer at deprivacyofficer@wv.gov.

Commonwealth of Pennsylvania - Notary Seal SEAN COTTER - Notary Public Washington County My Commission Expires Jan 2, 2024 Commission Number 1264582

Subscribed and sworn before me this 24 day of May, 2024.

Notary Public

My Commission Expires 1/2/305

Exhibit 3A

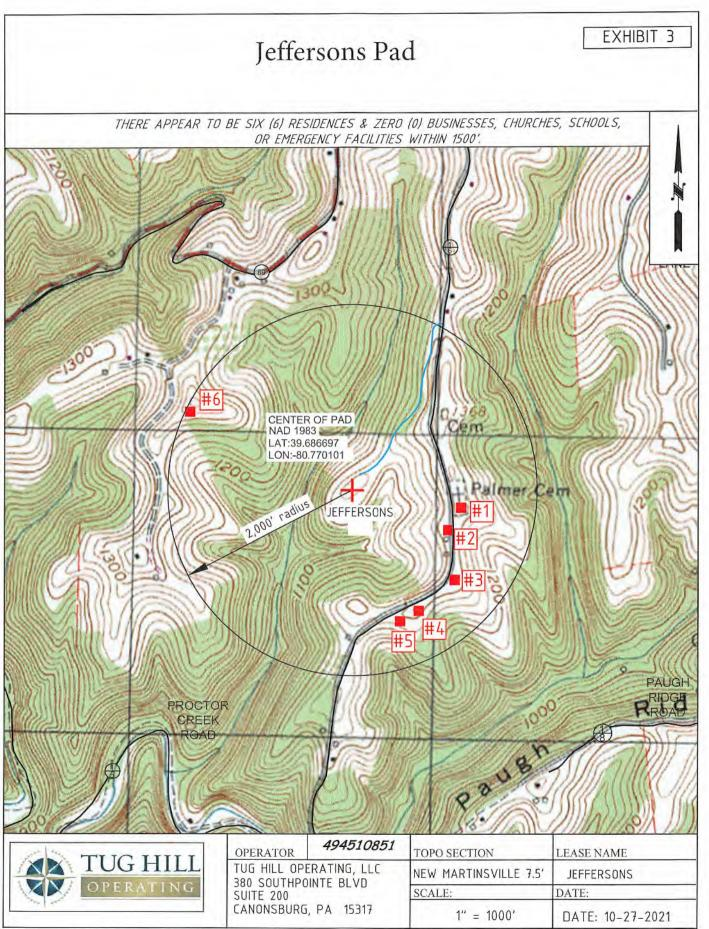
Tug Hill Oil & Gas Inc. 380 Southpointe Blvd, Suite 200 Canonsburg, PA 15137

RESIDENCES WITHIN 2000' OF JEFFERSONS WELL PAD

District: Proctor County: Wetzel State: WV

There appears to be Six (6) Residences, No Businesses, No Schools and No Churches within 2,000 feet of the center of well pad for the above referenced well location.

Topo Spot # 1 (House/Cabin) TM 12-7-27.1 Edward H & Joan E. Estep 4634 Palmer Ridge Rd. Proctor, WV 26055 304-455-6030 (h)	Topo Spot # 2 (House/Cabin) TM 12-7-27 Edward H & Joan E. Estep 4634 Palmer Ridge Rd. Proctor, WV 26055 304-455-6030 (h)	Topo Spot # 3 (House/Cabin) TM 12-7-27.2 Douglas I. & Patricia A. Pitts 4500 Palmer Ridge Rd. Proctor, WV 26055 304-455-5420 (h)
Topo Spot # 4 (House/Cabin) TM 12-7-42.1 James D. Furbee II 4396 Palmer Ridge Rd. Proctor, WV 26055 304-455-2598 (h)	Topo Spot # 5 (House/Cabin) TM 12-7-42.2 April Fluharty 4336 Palmer Ridge Rd. Proctor, WV 26055 304-455-2759 (h)	Topo Spot # 6 (House/Cabin) TM 12-7-26 T. H. Exploration, LLC 380 Southpointe Blvd, Suite 200 Canonsburg, PA 15137 724-749-8388 (b)



STATE OF WEST VIRGINIA DEPARTMENT OF ENVIRONMENTAL PROTECTION, OFFICE OF OIL AND GAS NOTICE OF ENTRY FOR PLAT SURVEY

Notice Time entry	Requirement:	Notice shall be prov	ided at least	SEVEN (7) da	ys but no more that	n FORTY-FIVE (45) days prior to
Date of Notic	ce: 4/12/2022	Date of Plan	nned Entry:	4/19/2022		
Delivery met	hod pursuant	to West Virginia C	ode § 22-6A	-10a		
☐ PERSO	NAL 🗆	REGISTERED	■ ME	THOD OF DE	LIVERY THAT RE	EQUIRES A
SERVIC	E	MAIL			NATURE CONFIR	
on to the surfibut no more to beneath such owner of min and Sediment Secretary, whenable the sur	ace tract to cond han forty-five d tract that has fil erals underlying Control Manua ich statement sl face owner to d	fuct any plat surveys ays prior to such ent led a declaration pur- g such tract in the co all and the statutes an hall include contact obtain copies from the	s required putry to: (1) The suant to sect unty tax record d rules relate information,	rsuant to this a e surface owner ion thirty-six, a ords. The noticed to oil and ga	rticle. Such notice s or of such tract; (2) article six, chapter to be shall include a state s exploration and p	shall provide notice of planned entry shall be provided at least seven days to any owner or lessee of coal seams wenty-two of this code; and (3) any atement that copies of the state Erosion roduction may be obtained from the age on the Secretary's web site, to
	eby provided to	0:				
	CE OWNER(s)		1		L OWNER OR LE	
		Estep (Pad and Access Road)	/	The state of the s	CONSOL Energy, Inc. Attr	Annual Control of the
Address: 4634 Palmer Ridge Road		-/		275 Technology Drive, Sui		
	tor, WV 26055 ry A. & Paula J. Gorby	(Arrass Road)	1		Canonsburg, PA 15317-95	565
	2 Township Road 492		-	■ MIN	ERAL OWNER(s)	
A. A. C. S.	lis, OH 43946			Activity Control	Edward H. Estep & Joan E	Enton
Name:			-		4634 Palmer Ridge Road	Later
Address:				riddicss.	Proctor, WV 26055	
			_	*please attac	ch additional forms if ne	cessary
Notice is he Pursuant to W a plat survey State:		ode § 22-6A-10(a), n and as follows:	otice is here		ne undersigned well	operator is planning entry to conduct
County:	Wetzel			Public Road Access:		Co. Rt. 1/6 - Palmer Ridge
District:	Proctor			Watershed: Generally used farm name:		French Creek (HUC 10)
Quadrangle:	New Martinsville 7.5					Edward H. Estep & Joan E. Estep
may be obtair Charleston, W	ned from the Sec VV 25304 (304-	cretary, at the WV D	Department o of such docu	f Environment: iments or addi	al Protection headquional information r	il and gas exploration and production parters, located at 601 57 th Street, SE, elated to horizontal drilling may be
Notice is he	reby given by	3				
	Tug Hill Operatin			Address:	380 Southpointe Bouley	ard, Plaza II, Suite 200
Telephone:	724-749-8388				Canonsburg, PA 15317	The second of th
Email:	amorris@tug-hillo	op.com		Facsimile:	724-338-2030	
00 / 20	22 - A/4					

Oil and Gas Privacy Notice:

The Office of Oil and Gas processes your personal information, such as name, address and telephone number, as part of our regulatory duties. Your personal information may be disclosed to other State agencies or third parties in the normal course of business or as needed to comply with statutory or regulatory requirements, including Freedom of Information Act requests. Our office will appropriately secure your personal information. If you have any questions about our use or your personal information, please contact DEP's Chief Privacy Officer at depprivacyofficer@wv.gov.

09/02/2022

WW-6A5 (1/12)

Operator Well No. Jeffersons N-9HU

STATE OF WEST VIRGINIA DEPARTMENT OF ENVIRONMENTAL PROTECTION, OFFICE OF OIL AND GAS NOTICE OF PLANNED OPERATION

Date of Notic			tter than the filing date of permit ication Filed: 05/27/2022	прискион.
Delivery met	hod pursuant to West Virgini:	a Code § 22-	6A-16(c)	
■ CERTI	FIED MAIL	Пн	AND	
	RN RECEIPT REQUESTED		ELIVERY	
eturn receipt he planned of equired to be drilling of a damages to the d) The notice of notice.	requested or hand delivery, given peration. The notice required a provided by subsection (b), see the notice required are provided by subsection (b), see the provided by subsection (3). A proper surface affected by oil and gases required by this section shall be provided to the SURFACI	e the surface by this subsection ten of the cosed surface s operations to be given to the E OWNER(s)	owner whose land will be used for ection shall include: (1) A copy his article to a surface owner whose use and compensation agreement to the extent the damages are complete surface owner at the address list.	cation, an operator shall, by certified mail or the drilling of a horizontal well notice of of this code section; (2) The information see land will be used in conjunction with the at containing an offer of compensation for pensable under article six-b of this chapter, sted in the records of the sheriff at the time
at the addison	s listed in the records of the sher	riff at the time		
			37	
Name: Edward	H. Estep & Joan E. Estep (Pad and Access R		Name: Jeffrey A. and Paula G	
Name: Edward Address: 4634 Proctor, WV 2605 Notice is her Pursuant to W	H. Estep & Joan E. Estep (Pad and Access R Palmer Ridge Road 5 eby given: /est Virginia Code § 22-6A-16(o	e), notice is h	Address: 47052 Township R Sardis, OH 43946 ereby given that the undersigned	well operator has developed a planned
Name: Edward Address: 4634 Proctor, WV 2605 Notice is her Pursuant to W operation on State: County: District:	H. Estep & Joan E. Estep (Pad and Access R Palmer Ridge Road 5 eby given: /est Virginia Code § 22-6A-16(of the surface owner's land for the West Virginia Wetzel Proctor	e), notice is h	Address: 47052 Township R Sardis, OH 43946 ereby given that the undersigned valid in the track that the undersigned of the	well operator has developed a planned
Name: Edward Address: 4634 Proctor, WV 2605 Notice is her Pursuant to W	H. Estep & Joan E. Estep (Pad and Access R Palmer Ridge Road 5 eby given: /est Virginia Code § 22-6A-16(of the surface owner's land for the West Virginia Wetzel	e), notice is h	Address: 47052 Township R Sardis, OH 43946 ereby given that the undersigned validiting a horizontal well on the tra UTM NAD 83 Easting: Northing:	well operator has developed a planned act of land as follows: 519,714.89 4,393,020.05
Name: Edward Address: 4634 Proctor, WV 2605 Notice is her Pursuant to W operation on State: County: District: Quadrangle: Watershed: Pursuant to W o be provide forizontal we urface affect information r	eby given: /est Virginia Code § 22-6A-16(of the surface owner's land for the West Virginia Wetzel Proctor New Martinsville 7.5' Proctor Greek (HUC 10) Shall Include: /est Virginia Code § 22-6A-16(of the the West Virginia) Wetzel Proctor New Martinsville 7.5' Proctor Greek (HUC 10) Shall Include: /est Virginia Code § 22-6A-16(of the the West Virginia) July 2006 Shall Include: /est Virginia Code § 22-6A-16(of the West Virginia Code § 22-6	c), notice is he purpose of d c), this notice (b) to a surfuse and comp the extent the	Address: 47052 Township R Sardis, OH 43946 ereby given that the undersigned of the property of the transport of transport of the transport of the transport of transport of the transport of trans	well operator has developed a planned act of land as follows: 519,714.89 4,393,020.05 Co. Rt. 1/6 - Palmer Ridge
Name: Edward Address: 4634 Proctor, WV 2605 Notice is her Pursuant to W operation on State: County: District: Quadrangle: Watershed: Pursuant to W o be provide norizontal we urface affect information r neadquarters,	Palmer Ridge Road S Palmer Ridge Road S Palmer Ridge Road S Palmer Ridge Road S Pety given: Pest Virginia Code § 22-6A-16(of the surface owner's land for the West Virginia Wetzel Proctor New Martinsville 7.5' Proctor Creek (HUC 10) Shall Include: Pest Virginia Code § 22-6A-16(of the West Vir	c), notice is he purpose of d c), this notice (b) to a surfuse and comp the extent the	Address: 47052 Township R Sardis, OH 43946 ereby given that the undersigned of the property of the transport of transport of the transport of the transport of	well operator has developed a planned act of land as follows: 519,714.89 4,393,020.05 Co. Rt. 1/6 - Palmer Ridge Edward H. Estep & Joan E. Estep code section; (2) The information required ased in conjunction with the drilling of an offer of compensation for damages to the ler article six-b of this chapter. Additional Department of Environmental Protection or by visiting www.dep.wv.gov/oil-and-
Name: Edward Address: 4634 Proctor, WV 2605 Notice is her Pursuant to W operation on State: County: District: Quadrangle: Watershed: Pursuant to W o be provide forizontal we forizontal we forizontal we formation r feadquarters, fas/pages/def	Palmer Ridge Road S Palmer Ridge Road S Palmer Ridge Road S Palmer Ridge Road S Pety given: Pest Virginia Code § 22-6A-16(of the surface owner's land for the West Virginia Wetzel Proctor New Martinsville 7.5' Proctor Creek (HUC 10) Shall Include: Pest Virginia Code § 22-6A-16(of the West Vir	c), notice is he purpose of d c), this notice (b) to a surfuse and comp the extent the	Address: 47052 Township R Sardis, OH 43946 ereby given that the undersigned of the property of the transport of transport of the transport of the transport of	well operator has developed a planned act of land as follows: 519,714.89 4,393,020.05 Co. Rt. 1/6 - Palmer Ridge Edward H. Estep & Joan E. Estep code section; (2) The information required used in conjunction with the drilling of an offer of compensation for damages to the ler article six-b of this chapter. Additional Department of Environmental Protection or by visiting www.dep.wv.gov/oil-and-ulevard, Plaza II, Suite 200

Oil and Gas Privacy Notice:

The Office of Oil and Gas processes your personal information, such as name, address and telephone number, as part of our regulatory duties. Your personal information may be disclosed to other State agencies or third parties in the normal course of business or as needed to comply with statutory or regulatory requirements, including Freedom of Information Act requests. Our office will appropriately secure your personal information. If you have any questions about our use or your personal information, please contact DEP's Chief Privacy Officer at depprivacyofficer@wv.gov.



WEST VIRGINIA DEPARTMENT OF TRANSPORTATION

Division of Highways

1900 Kanawha Boulevard East • Building Five • Room 110 Charleston, West Virginia 25305-0430 • (304) 558-3505

Jimmy Wriston, P. E. Secretary of Transportation Commissioner of Highways

November 1, 2021

James A. Martin, Chief Office of Oil and Gas Department of Environmental Protection 601 57th Street, SE Charleston, WV 25304

Subject: DOH Permit for the Jeffersons Pad, Wetzel County
Jeffersons N-9HU Well Site

Dear Mr. Martin,

D. Alan Reed, P.E.

State Highway Engineer

This well site will be accessed from a DOH permit #06-2021-0383 which has been issued to Tug Hill Operating LLC for access to the State Road for a well site located off Wetzel County Route 1/6 SLS MP 1.51.

This operator is in compliance with §22-6A-20 of the WV Code. Operator has signed a STATEWIDE OIL AND GAS ROAD MAINTENANCE BONDING AGREEMENT and provided the required Bond. This operator is currently in compliance with the DOH OIL AND GAS POLICY dated October 1, 2018. This letter is valid for permitting purposes for one year from the date of this letter.

Very Truly Yours,

Gary K. Clayton, P.E.

Regional Maintenance Engineer Central Office O&G Coordinator

Cc: Amy Morris

Tug Hill Operating LLC

CH, OM, D-6

File



PLANNED ADDITIVES TO BE USED IN FRACTURING OR STIMULATION

	_					
lef	fer	SO	ns	w	el	S

PRODUCT NAME:	CHEMICAL DESCRIPTION:	PRODUCT USE:	HAZARDOUS COMPONENT:
GBW-20C	Hemicellulase Breaker	Breaker - Water	None
ALPHA 1427		Biocide	Glutaraldehyde – CAS#000111-30-8 Quatemary ammonium chloride CAS# 007173-51-5 Alky dimethyl benzyl ammonium Chloride (C12-16) – CAS#068424-85-1 Ethanol – CAS# 000064-17-5 Water – CAS# 007732-18-5
FRAC SAND	Silica Sand (various Mesh sizes)	Proppant	Crystalline silica (quartz) CAS# 14808-60-7
S-8C, Sand	Silica Sand (100 mesh)	Sand	Silica – CAS# 14808-60-7
GW-3LDF		Gellant - Water	Petroleum Distillate Blend – Proprietary, (Not Associated with Diesel Fuel) Guar gum – CAS# 009000-30-0
FRW-18		Friction Reducer	Hydrotreated light distillate CAS# 064742-47-8
Scaletrol		Scale Inhibitor	Ethylene glycol – CAS# 000107-21-1 Diethylene glycol – CAS# 000111-46-6

