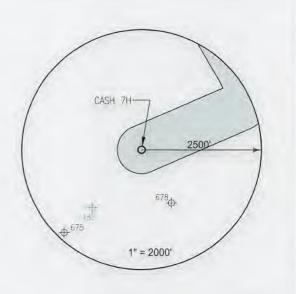
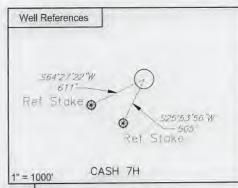


Cash 7H Cash

EQT Production Company

		District	2.772.1	and the same	Contract of the				
Acres	Surface Tract Owner		County	2.100.574.200.00	Tax Map No.	Tract ID:	Tract ID.		
	Michael D & Amber N Amos		Wetzel	59.1	15	9	1		
er 52.95	John R. & Phyllis R. Bohrer		Wetzel	58.0	15	15	2		
	Phillips C O EST & Goldie EST, Shuman & Anna Marie Haynes		Wetzel	47.0	15	16	3		
rsey 82.00	Robert E Sr & Brenda S Dorsey		Wetzel	46.0	15	14	4		
89.29	Ray S Sapp		Wetzel	21.0	15	38	5		
67.50	Barry L & Rita A Clark		Wetzel	4.7	15	49	6		
8,50	Gerald & Georgia Rice		Wetzel	67.0	15	50	7		
0.51	Virginia Oma Rice		Wetzel	31,1	11	91	8		
ce 61.41	Gerald F & Georgia M Rice		Wetzel	31.0	11	58	9		
158.00	Green Dot Farm, Inc.		Wetzel	16.0	11	67	10		
133,00	Green Dot Farm, Inc.	Center	Wetzel	15.0	11	66	11		
Acres		Owne				Lease			
121 18 ac	Green Dol Farm, Inc., et al.				215535				
100 ac.	32323 AMP IV, LP, et al.				132323				
75 ec		138900 William B. Franck and Pamelis S. Franck. Trustees of the William S. Franck Joint Revocable Living Trust dated 2/12//018							
84 ac	129466 Thomas Sundy, et al.								
97 ac	138847 Ray S. Sapp								
1694.69 ac	105860 Stone Hill Minerals Holdings, LLC, et al.					105860			
72 5 ac	24077 SW2 Minerals, LLC, et al.					124077			
398 ac	129400. Timohy J. Ashcraf, et al.					129400			





Notes:

CASH 7H coordinates are
NAD 27 N: 413,442.080 E: 1,694,711.451
NAD 27 Lat: 39.630081 Long: -80.583918 NAD 83 UTM N: 4,386,793.077 E: 535,723.829

CASH 7H Landing Point coordinates are NAD 27 N: 415,079.103 E: 1,696,790.824 NAD 27 Lat: 39.634644 Long: -80.576606 NAD 83 UTM N: 4,387,302.411 E: 536,349.035

CASH 7H Bottom Hole coordinates are NAD 27 N: 423.679.773 E: 1.691,795.677 NAD 27 Lat: 39.658090 Long: -80.594713 NAD 83 UTM N: 4,389,897.251 E: 534,783.535

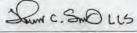
West Virginia Coordinates system of 1927 (North Zone) West Virginia Coordinates system of 1927 (North Zone) based upon Differential GPS Measurements
Plat orientation, Corner and well ties are based upon the grid north meridian
Well location references are based upon the grid north meridian.
UTM coordinates are NAD83, Zone 17, Meters.




CASH 12H O CASH 7H
CASH 8H O OCASH 5H
CASH 6H O OCASH 3H
CASH 4H O OCASH 11 47-103 03398;
CASH 2HO

CASH PAD

I, the undersigned, hereby certify that this plat is correct to the best of my knowledge and belief and shows all the information required by law and the regulations issued and prescribed by the Department of Environmental Protection.



1 1 5 687



	2. 2. 0. 00,			1)		SEAL
FILE NO: W2192 (BK 65-61)		OF WEST L	D	ATE: JULY 1	2 20	22
DRAWING NO: SCALE: 1" = 1000'	STAT	STATE OF WEST VIRGINIA		ERATORS WELL N	S WELL NO:	ash 7H
MINIMUM DEGREE OF ACCURACY: 1:2500	DEGREE OF ACCURACY: DEPARTMENT OF EN		ECTION	API WELL 47 - 10	. NO 03 -	H61
PROVEN SOURCE OF ELEVATION: NGS CORS Station		SWIANI SEMPER LOUR			JNTY	PERMIT
WELL TYPE: ☐ OIL ☐ GAS (IF GAS) PRODUCTI	ON: STORAGE	☐ WASTE DISPOSAL ☐ DEEP ☒ SHALLOV Little Fishing Creek		(E)	Littleton	
LOCATION ELEVATION: 1501' DISTRICT: Center	WATERSHED:	COUNTY: Wetze	The deliverance	LC	1100000	
Diottiaoti	Phyllis R. Bohrer	00011111		ACREAGE:	52.95	9/2022 5 ±
	Farm, Inc., et al.	LEASE NO:	215535	ACREAGE:	121.18	}±
	CONVERT DRILL	DEEPER S FRACTURE OR SICAL CHANGE IN WELL (SP		☐ PLUG OFF	OLD FO	RMATION
	AN OUT AND REPLUG	TARGET FORMATION:	Marcellus	ESTIMATED	DEPTH:	7,577'
WELL OPERATOR: EQT Produc	tion Company	DESIGNATED AGENT:_	Joseph C N	fallow		
ADDRESS: 400 Woodd	iff Drive	ADDRESS:	427 Midsta	te Drive		
- Aller Alle	g, PA 15317		Clarksburg	, WV 26301		
Sanonosa	gr - 1 1 7 7 7 7 7 7 7 7 7 7 7 7 7 7 7 7 7		575777777	II. GOOD TROOPS		