

west virginia department of environmental protection

Office of Oil and Gas 601 57th Street, S.E. Charleston, WV 25304 (304) 926-0450 fax: (304) 926-0452

Harold D. Ward, Cabinet Secretary www.dep.wv.gov

Monday, July 10, 2023 WELL WORK PERMIT Horizontal 6A / New Drill

ANTERO RESOURCES CORPORATION 1615 WYNKOOP STREET

DENVER, CO 80202

Re:

Permit approval for MAKAR UNIT 1H 47-103-03587-00-00

This well work permit is evidence of permission granted to perform the specified well work at the location described on the attached pages and located on the attached plat, subject to the provisions of Chapter 22 of the West Virginia Code of 1931, as amended, and all rules and regulations promulgated thereunder, and to any additional specific conditions and provisions outlined in the pages attached hereto. Notification shall be given by the operator to the Oil and Gas Inspector at least 24 hours prior to the construction of roads, locations, and/or pits for any permitted work. In addition, the well operator shall notify the same inspector 24 hours before any actual well work is commenced and prior to running and cementing casing. Spills or emergency discharges must be promptly reported by the operator to 1-800-642-3074 and to the Oil and Gas Inspector.

Please be advised that form WR-35, Well Operators Report of Well Work is to be submitted to this office within 90 days of completion of permitted well work, as should form WR-34 Discharge Monitoring Report within 30 days of discharge of pits, if applicable. Failure to abide by all statutory and regulatory provisions governing all duties and operations hereunder may result in suspension or revocation of this permit and, in addition, may result in civil and/or criminal penalties being imposed upon the operators.

Per 35 CSR 4-5.2.g this permit will expire in two (2) years from the issue date unless permitted well work is commenced. If there are any questions, please feel free to contact me at (304) 926-0450.

Chief

Operator's Well Number: MAKAR UNIT 1H

Farm Name: ANTERO RESOURCES CORP

U.S. WELL NUMBER: 47-103-03587-00-00

Horizontal 6A New Drill

Date Issued: 7/10/2023

API Number:	4710303587

PERMIT CONDITIONS

West Virginia Code § 22-6A-8(d) allows the Office of Oil and Gas to place specific conditions upon this permit. Permit conditions have the same effect as law. Failure to adhere to the specified permit conditions may result in enforcement action.

CONDITIONS

- 1. This proposed activity may require permit coverage from the United States Army Corps of Engineers (USACE). Through this permit, you are hereby being advised to consult with USACE regarding this proposed activity.
- 2. If the operator encounters an unanticipated void, or an anticipated void at an unanticipated depth, the operator shall notify the inspector within 24 hours. Modifications to the casing program may be necessary to comply with W. Va. Code § 22-6A-5a (12), which requires drilling to a minimum depth of thirty feet below the bottom of the void, and installing a minimum of twenty (20) feet of casing. Under no circumstance should the operator drill more than one hundred (100) feet below the bottom of the void or install less than twenty (20) feet of casing below the bottom of the void.
- 3. When compacting fills, each lift before compaction shall not be more than 12 inches in height, and the moisture content of the fill material shall be within limits as determined by the Standard Proctor Density test of the actual soils used in specific engineered fill, ASTM D698, Standard Test Method for Laboratory Compaction Characteristics of Soil Using Standard Effort, to achieve 95 % compaction of the optimum density. Each lift shall be tested for compaction, with a minimum of two tests per lift per acre of fill. All test results shall be maintained on site and available for review.
- 4. Operator shall install signage per § 22-6A-8g (6) (B) at all source water locations included in their approved water management plan within 24 hours of water management plan activation.
- 5. Oil and gas water supply wells will be registered with the Office of Oil and Gas and all such wells will be constructed and plugged in accordance with the standards of the Bureau for Public Health set forth in its Legislative rule entitled *Water Well Regulations*, 64 C.S.R. 19. Operator is to contact the Bureau of Public Health regarding permit requirements. In lieu of plugging, the operator may transfer the well to the surface owner upon agreement of the parties. All drinking water wells within fifteen hundred feet of the water supply well shall be flow tested by the operator upon request of the drinking well owner prior to operating the water supply well.
- 6. Pursuant to the requirements pertaining to the sampling of domestic water supply wells/springs the operator shall, no later than thirty (30) days after receipt of analytical data provide a written copy to the Chief and any of the users who may have requested such analyses.
- 7. Notification shall be given by the operator to the Oil and Gas Inspector at least 24 hours prior to the construction of roads, locations and/or pits for any permitted work. In addition, the well operator shall notify the same inspector 24 hours before any actual well work is commenced and prior to running and cementing casing. Also, 24 hours prior to the initiation of the completion process the operator shall notify the Chief or his designee.
- 8. During the completion process the operator shall monitor annular pressures and report any anomaly noticed to the chief or his designee immediately.
- 9. If any explosion or other accident causing loss of life or serious personal injury occurs in or about a well or well work on a well, the well operator or its contractor shall give notice, stating the particulars of the explosion or accident, to the oil and gas inspector and the Chief, within 24 hours of said accident.
- 10. During the casing and cementing process, in the event cement does not return to the surface, the oil and gas inspector shall be notified within 24 hours.
- 11. The operator shall provide to the Office of Oil and Gas the dates of each of the following within 30 days of their occurrence: completion of construction of the well pad, commencement of drilling, cessation of drilling, completion of any other permitted well work, and completion of the well. Such notice shall be provided by sending an email to DEPOOGNotify@wv.gov.

WW-6B (04/15)

API NO. 47- <u>103</u> -	
OPERATOR WELL NO.	Makar Unit 1H
Well Pad Name: Furbee	e Pad

STATE OF WEST VIRGINIA DEPARTMENT OF ENVIRONMENTAL PROTECTION, OFFICE OF OIL AND GAS WELL WORK PERMIT APPLICATION

1) Well Operato	or: Antero F	Resources C	orpora		103 - Wetze	Green	Pine Grove 7.5'
				Operator ID	County	District	Quadrangle
2) Operator's W	Vell Number:	Makar Unit	1H	Well Pad	Name: Furbe	e Pad	
3) Farm Name/	Surface Owne	er: Antero Re	esources	Corp. Public Road	d Access: CR	50	
4) Elevation, cu	rrent ground:	As-built 1	211' Ele	evation, proposed p	ost-constructio	on:	
5) Well Type	(a) Gas X		Oil	Unde	rground Storag	е	
	Other				1000		
	12 51		X	Deep			
		·	X				
6) Existing Pad:	-						
7) Proposed Tar Marcellus Sha	get Formationale: 7500' TVD	n(s), Depth(s), Anticipated	s), Antici Thicknes	pated Thickness ar ss- 55 feet, Associat	nd Expected Protected Protected Pressure- 28	essure(s): 850#	
8) Proposed Tot	tal Vertical D	epth: 7500'	TVD				
9) Formation at	Total Vertica	l Depth: M	arcellus				
10) Proposed To	otal Measured	Depth: 12	2500' ME)			
11) Proposed H	orizontal Leg	Length: 13	315' *C	pen to modificati	on at a later da	ate	
12) Approximat	e Fresh Wate	r Strata Dept	hs:	575'			
13) Method to [Determine Fre	sh Water De	pths: 47	7103308970000 Offset well	records. Depths have b	oeen adjusted ac	cording to surface elevations.
14) Approximat	e Saltwater D	epths: 228	4'				
15) Approximat	e Coal Seam	Depths: 973	3'				SWED COS
16) Approximat	e Depth to Po	ssible Void	(coal min	ne, karst, other): N	lone Anticipate	ed Office	Of Oil and Gas
17) Does Propos directly overlyin	sed well locat ng or adjacent	ion contain c to an active	oal seam	Yes	No	111	IN 13 2023 W Department of protection pronmental Protection
(a) If Yes, prov	vide Mine Inf	o: Name:				Env	110.
		Depth:	8				
		Seam:	(-11-17)				
		Owner:					

Page 1 of 3

Co-12-23

API NO. 47-_103

OPERATOR WELL NO. Makar Unit 1H
Well Pad Name: Furbee Pad

18)

CASING AND TUBING PROGRAM

TYPE	Size (in)	New or Used	Grade	Weight per ft. (lb/ft)	FOOTAGE: For Drilling (ft)	INTERVALS: Left in Well (ft)	CEMENT: Fill-up (Cu. Ft.)/CTS
Conductor	20"	New	J-55	91.59#	100'	100'	CTS, 96 Cu. Ft.
Fresh Water	13-3/8"	New	J-55	54.5#	625'	625'	CTS, 651 Cu. Ft.
Coal	9-5/8"	New	J-55	36#	3100'	3100'	CTS, 1262 Cu. Ft.
Intermediate							
Production	5-1/2"	New	P110-ICY	23#	12500'	12500'	CTS, 2222 Cu. Ft.
Tubing	2-3/8"	New	N-80	4.7#			- · · · · · · · · · · · · · · · · · · ·
Liners							

TYPE	Size (in)	Wellbore Diameter (in)	Wall Thickness (in)	Burst Pressure (psi)	Anticipated Max. Internal Pressure (psi)	Cement Type	<u>Cement</u> <u>Yield</u> (cu. ft./k)
Conductor	20"	24"	0.375"	2250	50	Class A/L	~1.18
Fresh Water	13-3/8"	17-1/2"	0.38"	2730	1000	Class A/L	~1.18
Coal	9-5/8"	12-1/4"	0.352"	3520	1500	Class A/L	~1.18
Intermediate							1.10
Production	5-1/2"	8-3/4" & 8-1/2"	0.415"	14,360	2500	Class G/H	~1.8
Tubing	2-3/8"	4.778"	0.19"	11,200			1.0
Liners				,			

RECEIVED Gas Office of Oil and Gas

PACKERS

WV Department of WV Department of Protection

Kind:	N/A	Emironne
Sizes:	N/A	
Depths Set:	N/A	

Page 2 of 3

Sm

WW-6B (10/14)

API NO. 47- 103

JUN 13 2023

WV Department of

OPERATOR WELL NO. Makar Unit 1H Well Pad Name: Furbee Pad

19) Describe proposed well work, including the drilling and plugging back of any pilot hole:

Drill a new horizontal shallow well into the Marcellus Shale.

*Antero will be air drilling the fresh water string which makes it difficult to determine when fresh water is encountered. Therefore, we have built in a buffer for the casing setting depth which helps to ensure that all fresh water zones are covered.

20) Describe fracturing/stimulating methods in detail, including anticipated max pressure and max rate:

Antero plans to pump Slickwater into the Marcellus Shale formation in order to ready the well for production. The fluid will be comprised of approximately 99 percent water and sand, with less than 1 percent special-purpose additives as shown in the attached "List of Anticipated Additives Used for Fracturing or Stimulating Well."

Anticipated Max Pressure - 9300 lbs Anticipated Max Rate - 80 bpm

21) Total Area to be disturbed, including roads, stockpile area, pits, etc., (acres): 33.19 acres

22) Area to be disturbed for well pad only, less access road (acres): 13.86 acres

23) Describe centralizer placement for each casing string:

Conductor: no centralizers

Surface Casing: one centralizer 10' above the float shoe, one on the insert float collar and one every 4th joint spaced up the hole to surface.

Intermediate Casing: one centralizer above float joint, one centralizer 5' above float collar and one every 4th collar to surface. Production Casing: one centralizer at shoe joint and one every 3 joints to top of cement in intermediate casing NED Office of Oil and Gas

24) Describe all cement additives associated with each cement type:

Conductor: no additives, Class A/L cement.

Surface: Class A/L cement with 2-3% calcium chloride and 1/4 lb of flake Intermediate: Class A/L cement with 1/4 lb of flake, 5 gallons of clay treat

Environmental Protection Production: Lead cement- 50/50 Class H/Poz + 1.5% salt + 1% C-45 + 0.5% C-16a + 0.2% C-12 + 0.45% C-20 + 0.05% C-51 Production: Tail cement- Class G/H + 45 PPS Calcium Carbonate + 1.0% FL-160 + 0.2% ACGB-47 + 0.05% ACSA-51 + 0.2% ACR-20

25) Proposed borehole conditioning procedures:

Conductor: blowhole clean with air, run casing, 10 bbls fresh water.

Surface: blowhole clean with air, trip to conductor shoe, trip to bottom, blowhole clean with air, trip out, run casing, circulate pipe capacity + 40 bbls fresh water followed by 25 bbls bentonite mud, 10 bbls fresh water spacer.

Intermediate: blowhole clean with air, trip to surface casing shoe, trip to bottom, blowhole clean with air, trip out, run casing, circulate 40 bbls brine water followed by 10 bbls fresh water and 25 bbls bentonite mud, pump 10 bbls fresh water. Production: circulate with 14 lb/gal NaCl mud, trip to middle of lateral, circulate, pump high viscosity sweep, trip to base of curve, pump high viscosity sweep, trip to top of curve, trip to bottom, circulate, pump high viscosity sweep, trip out, run casing, circulate 10 bbls fresh water, pump 48 bbls barite pill, pump 10 bbls fresh water followed by 48 bbls mud flush and 10 bbls water.

*Note: Attach additional sheets as needed.

Page 3 of 3

WW-9 (4/16)

API Number 47 - 103 - Operator's Well No. Makar Unit 1H

STATE OF WEST VIRGINIA DEPARTMENT OF ENVIRONMENTAL PROTECTION OFFICE OF OIL AND GAS

FLUIDS/ CUTTINGS DISPOSAL & RECLAMATION PLAN

Operator Name Antero Resources Corporation OP Code 494507062
Watershed (HUC 10) Fishing Creek Quadrangle Pine Grove 7.5'
Do you anticipate using more than 5,000 bbls of water to complete the proposed well work? Yes Volume No
Will a pit be used? Yes No ✓
If so, please describe anticipated pit waste:No pit will be used at this site (Drilling and Flowback Fluids will be stored in tanks. Cuttings will be tanked and hauled off site.)
Will a synthetic liner be used in the pit? Yes No If so, what ml.?_ N/A
Proposed Disposal Method For Treated Pit Wastes:
Land Application
Underground Injection (UIC Permit Number *UIC Permit # will be provided on Form WR-34 Reuse (at API Number Fitture permitted well legations when applicable APIW "I'll a serious and a serious when applicable APIW "I'll a serious and a serio
Reuse (at API Number Future permitted well locations when applicable. API# will be provided on Form WR-34 Off Site Disposal (Supply form WW-9 for disposal location) (Meadowfill Landfill Permit #SWF-1032-98)
Other (Explain Northwestern Landfill Permit #SWF-1032-98)
WV0109410 Wetzel County Landfill (Permit #SWF-1021)
Will closed loop system be used? If so, describe: Yes, fluids stored in tanks, cuttings removed offsite and taken to landfill.
Drilling medium anticipated for this well (vertical and horizontal)? Air, freshwater, oil based, etc. Surface - Air/Freshwater, Intermediate - Dust/Stiff Foam, Production - Water Based Mud
-If oil based, what type? Synthetic, petroleum, etc. Synthetic
Additives to be used in drilling medium? Please See Attachment
Drill cuttings disposal method? Leave in pit, landfill, removed offsite, etc. Drill cuttings stored in tanks, removed offsite and taken to landfill.
-If left in pit and plan to solidify what medium will be used? (cement, lime, sawdust) N/A
-Landfill or offsite name/permit number? Meadowfill Landfill (Permit #SWF-1032-98), Northwestern Landfill (Permit #SWF-1025/WV0109410)
Wetzel County Landfill (Permit #SWF-1021)
Permittee shall provide written notice to the Office of Oil and Gas of any load of drill cuttings or associated waste rejected at any West Virginia solid waste facility. The notice shall be provided within 24 hours of rejection and the permittee shall also disclose
where it was properly disposed.
I certify that I understand and agree to the terms and conditions of the GENERAL WATER POLLUTION PERMIT issued on August 1, 2005, by the Office of Oil and Gas of the West Virginia Department of Environmental Protection. I understand that the provisions of the permit are enforceable by law. Violations of any term or condition of the general permit and/or other applicable law or regulation can lead to enforcement action. I certify under penalty of law that I have personally examined and am familiar with the information submitted on this application form and all attachments thereto and that, based on my inquiry of those individuals immediately responsible for obtaining the information, I believe that the information is true, accurate, and complete. I am aware that there are significant penalties for submitting false information, including the possibility of fine or imprisonment.
penalties for submitting false information, including the possibility of fine or imprisonment. Company Official Signature Gretchen Kohler Company Official (Typed Name) Gretchen Kohler Environmental Protection
Company Official (Typed Name) Gretchen Kohler
Company Official Title Director Environmental & Regulatory Compliance
Subscribed and sworn before me this day of June , 20 23
Stefan Gaspar Notary Public
My commission expires November 15, 2076 STEFAN GASPAR NOTARY PUBLIC STATE OF COLORADO NOTARY ID 20224043669 MY COMMISSION EXPIRES NOVEMBER 15, 2026

Proposed Revegetation Treatmen	t: Acres Disturbed 33.19 at	cres		
	Tons/acre or to correct to pH	revegetation	рН	
	aw or Wood Fiber (will be used			
		or needed)		
Fertilizer amount 500	lb	s/acre		
Mulch 2-3 Access Road "A" (1	Tons/a .79 acres) + Access Road "B" (3.15 acres) + Well Pad & Water Containment Pad (13.86 ac	eres) + Excess/Topsoil Material	
	Stockpiles	(14.39 acres) = 33.19 Acres 1 Mixtures	site of the state	
Tempo			nanent	
Seed Type	lbs/acre	Seed Type	lbs/acre	
Annual Ryegrass	40	Crownvetch	10-15	
Field Bromegrass	40	Tall Fescue	30	
See attached Table IV-3 for additional se	ed type (Furbee Pad Design)	See attached Table IV-4A for addition	nal seed type (Furbee Pad Design)	
*or type of grass seed reques	eted by surface owner	*or type of grass seed requested by surface owner		
Attach: Maps(s) of road, location, pit and	proposed area for land applica	ation (unless engineered plans inclinensions (L x W x D) of the pit, ar	odina this info hours	
Attach: Maps(s) of road, location, pit and provided). If water from the pit wi	proposed area for land applica Il be land applied, include din ea.	ntion (unless engineered plans include	odina this info hours	
Attach: Maps(s) of road, location, pit and porovided). If water from the pit with the pit water from the pit with the pit water from the	proposed area for land applica Il be land applied, include din ea. .5' topographic sheet.	ation (unless engineered plans inclinensions (L x W x D) of the pit, ar	uding this info have been and dimensions (L x W), and	
Attach: Maps(s) of road, location, pit and porovided). If water from the pit wicreage, of the land application are	proposed area for land applica Il be land applied, include din ea. .5' topographic sheet.	ntion (unless engineered plans include	uding this info have been and dimensions (L x W), and	
Attach: Maps(s) of road, location, pit and provided). If water from the pit witereage, of the land application are Photocopied section of involved 7.	proposed area for land applica Il be land applied, include din ea. .5' topographic sheet.	ation (unless engineered plans incl nensions (L x W x D) of the pit, ar	uding this info have been ad dimensions (L x W), and	
Attach: Maps(s) of road, location, pit and provided). If water from the pit witereage, of the land application are Photocopied section of involved 7.	proposed area for land applica Il be land applied, include din ea. .5' topographic sheet.	ation (unless engineered plans incl nensions (L x W x D) of the pit, ar	uding this info have been ad dimensions (L x W), and	
Attach: Maps(s) of road, location, pit and provided). If water from the pit witereage, of the land application are Photocopied section of involved 7.	proposed area for land applica Il be land applied, include din ea. .5' topographic sheet.	ntion (unless engineered plans incl nensions (L x W x D) of the pit, ar	RECEIVED Gas of Oil and 3 2023	
Attach: Maps(s) of road, location, pit and provided). If water from the pit witereage, of the land application are Photocopied section of involved 7.	proposed area for land applica Il be land applied, include din ea. .5' topographic sheet.	ation (unless engineered plans inclinensions (L x W x D) of the pit, ar	uding this info have been ad dimensions (L x W), and RECEIVED Gas of Oil and Gas	
Attach: Maps(s) of road, location, pit and provided). If water from the pit witereage, of the land application are Photocopied section of involved 7.	proposed area for land applica Il be land applied, include din ea. .5' topographic sheet.	ation (unless engineered plans inclinensions (L x W x D) of the pit, ar	uding this info have been ad dimensions (L x W), and RECEIVED Gas of Oil and Gas	
Attach: Maps(s) of road, location, pit and provided). If water from the pit witereage, of the land application are Photocopied section of involved 7.	proposed area for land applica Il be land applied, include din ea. .5' topographic sheet.	ation (unless engineered plans inclinensions (L x W x D) of the pit, ar	RECEIVED Gas of Oil and 3 2023	
Attach: Maps(s) of road, location, pit and provided). If water from the pit witereage, of the land application are Photocopied section of involved 7.	proposed area for land applica Il be land applied, include din ea. .5' topographic sheet.	ation (unless engineered plans inclinensions (L x W x D) of the pit, ar	uding this info have been ad dimensions (L x W), and RECEIVED Gas of Oil and Gas	
Attach: Maps(s) of road, location, pit and provided). If water from the pit witereage, of the land application are Photocopied section of involved 7.	proposed area for land applicall be land applied, include dinea. 5' topographic sheet.	ation (unless engineered plans inclinensions (L x W x D) of the pit, ar	uding this info have been ad dimensions (L x W), and RECEIVED Gas of Oil and Gas	



911 Address 1615 Furbee Ridge Rd. Reader, WV 26167

Well Site Safety Plan Antero Resources

Well Name: Furbee Unit 5H, Eckleberry 1H-2H, Lenny 1H-2H, Reader 1H-2H, Viewer 1H-2H, Makar 1H-2H, Gauss 1H-2H

Pad Location: FURBEE PAD

Wetzel County/Green District

GPS Coordinates:

Entrance - Lat 39.554902/Long -80.730989 (NADSS ENED Gas Office of Sil and Gas Pad Center - Lat 39.556880/Long -80.731075(NAD83), 2023

Driving Directions:

WV Department of Environmental Protection

From Reader: Head northwest onto Border Lane toward Old Mexican Rd. for 16 ft. - sharp left onto CO Rd. 40/2 for 0.3 miles - turn left onto Brush Run Rd. for 466 ft. - turn left onto Furbee Ridge Rd. - access road will be on your left.

Alternate Route:

From New Martinsville: head West onto Virginia St. toward 3rd St/Energy Rd for 128 ft. - turn left at the first cross street onto WV-2 S/WV-7E/3rd St. for 0.5 miles - turn left onto WV-7E for 2.8 miles - turn right onto WV-20 for 9.6 miles - turn right onto CO Rd. 40/2 for 0.4 miles - turn left onto Furbee Ridge Rd. - access road will be on your left.

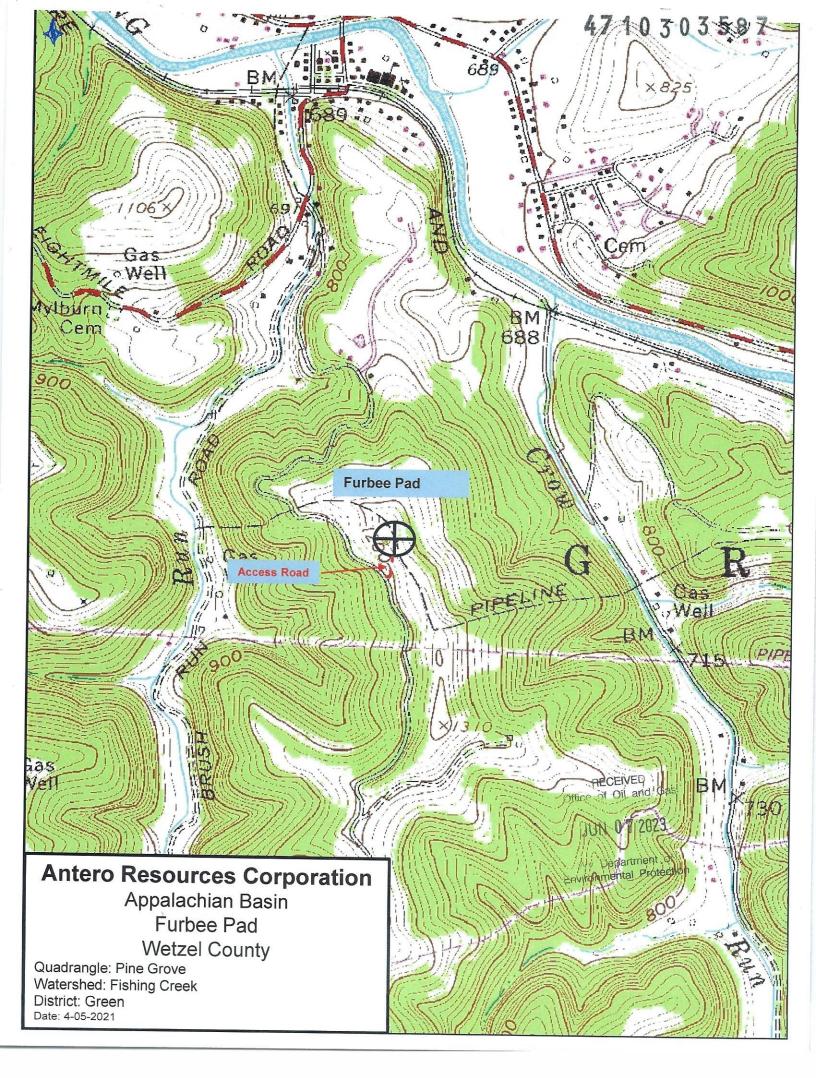
EMERGENCY (24 HOUR) CONTACT 1-800-878-1373

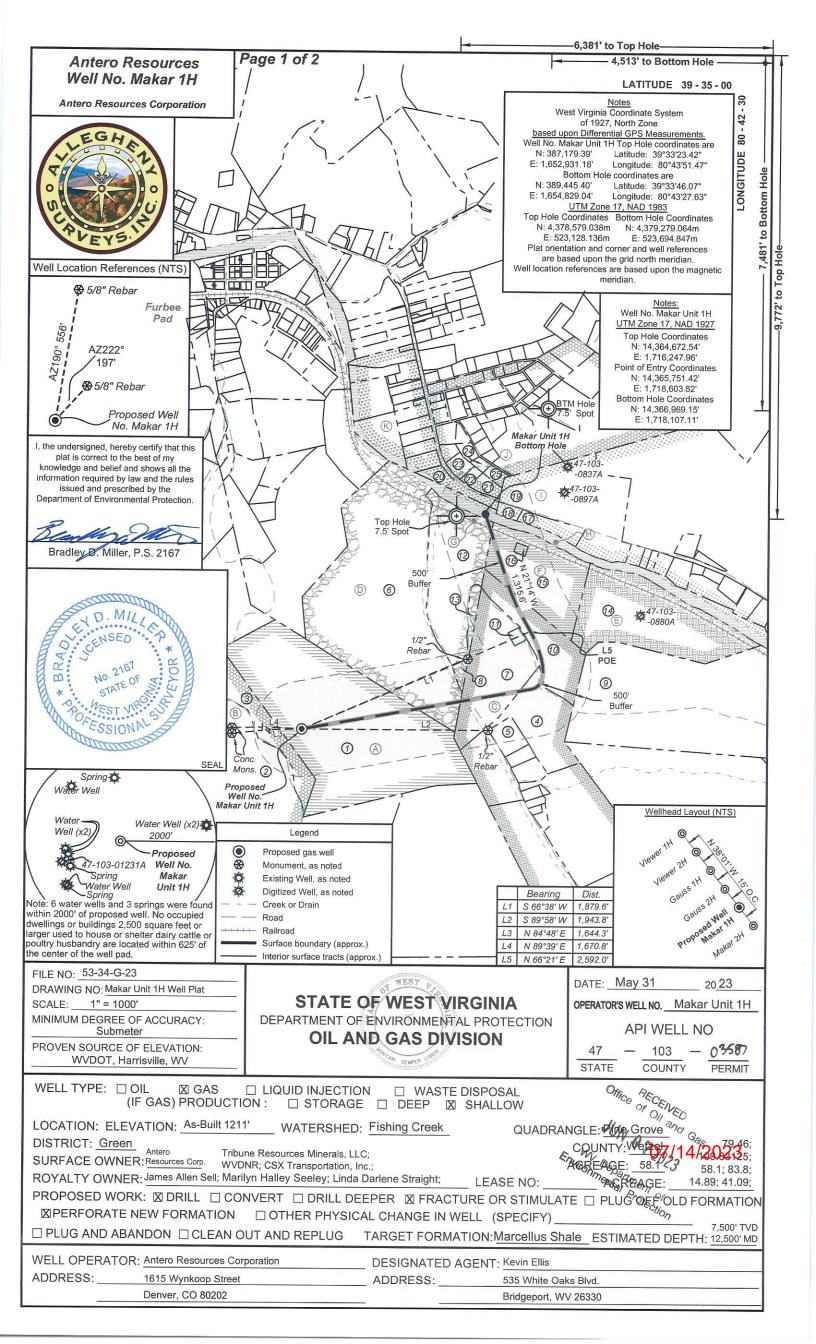
1

04/05/2021

SSP Page 1








Antero Resources Well No. Makar 1H

Page 2 of 2

Antero Resources Corporation





	Leases
Α	James Allen Sell
В	William R. Stalnaker
С	Tribune Resources Minerals, LLC
D	Marilyn Halley Seeley
E	Marcella K. Harrison
F	Linda Darlene Straight
G	CSX Transportation, LLC
Н	WVDNR
1	Jenkins Miller
J	Antero Minerals, LLC
K	Antero Minerals, LLC

ID	TM-Par	Owner	Bk/Pg	Acres
1	17-12	Antero Resources Corp.	483/888	58.10
2	17-60	Ross Bucher	411/765	79.00
3	17-1	Antero Resources Corp.	483/888	15.35
4	17-14	Bradford Highley	386/607	18.53
5	17-14.2	Michael & Tammy Lemasters	384/10	2.18
6	13-71	Charles R. & Kay L. Blair	387/577	63.11
7	17-3	Bradford Highley	386/607	17.00
8	17-2	Clarence & Carol Lancaster	287/357	0.50
9	17-5	Coastal Forest Resources	444/105	90.00
10	17-4	James Straight	223/193	10.80
11	13-72	Straight Cemetery	/	0.45
12	13-71.1	Clarence L. & Carol J. Lancaster	387/266	19.19
13	17-3.1	Bradford D. Highley	386/607	1.00
14	13-78	Sebastian, Jr. & Marcella Harrison	281/94	25.37
15	13-73	James Straight, et al	WB67/427	14.60
16	13-74	Linda D. Straight	WB67/427	0.29
17	13-65.4	Raye Anne Lloyd	445/660	2.99
18	xx-xx	WV State Road Commission	162/497	0.90
19	13-65	Raye Anne Lloyd	445/660	18.01
20	30-23.1	Michael A. McDiffitt	447/102	2.06
21	30-59	James D. Glasscock, II	377/180	1.09
22	30-58	James D. Glasscock, II	377/180	0.47
23	30-57	Dwain R. & Dena L. Brown	286/736	0.91
24	30-54	James D. Glasscock, II	377/180	0.41
25	30-55	James D. Glasscock, II	377/180	0.81

Bridgeport, WV 26330



FILE NO:	53-34-G-23
DRAWING	NO: Makar Unit 1H Well Plat
SCALE: _	1" = 1000'
MINIMUM	DEGREE OF ACCURACY:

PROVEN SOURCE OF ELEVATION: WVDOT, Harrisville, WV

MEST STATE OF WEST VIRGINIA DEPARTMENT OF ENVIRONMENTAL PROTECTION OIL AND GAS DIVISION

-				-	-			
	DATE: _	Иау	20_23					
	OPERATOR'	akaı	Unit 1H					
	API WELL NO							
	47	_	103		_	63587		
	STATE		COUN	TY		PERMIT		

WVDOT, Harrisville, WV	SEMPER	STATE	COUNTY	PERMIT	
WELL TYPE: ☐ OIL ☐ GAS (IF GAS) PRODUCTION	□ LIQUID INJECTION □ WASTE DISPOSAL ON: □ STORAGE □ DEEP ☒ SHALLOW	•			
LOCATION: ELEVATION: As-Built 1211	" WATERSHED: Fishing Creek QUAD	RANGLE: Pine G			
DISTRICT: Green Antero Tribu	ne Resources Minerals, LLC;	COUNTY:We	et e 7/14	120 ²³ 3 ^{6;}	
	WVDNR; CSX Transportation, Inc.; ACREAGE: 58.1 58.1 83.8				
ROYALTY OWNER: James Allen Sell; Maril	EL/IOL IVO.	ACREA	AGE: 14	1.89; 41.09;	
PROPOSED WORK: ☑ DRILL ☐ COI	NVERT 🗆 DRILL DEEPER 🖾 FRACTURE OR STIMU	LATE PLUG (OFF OLD F	ORMATION	
⊠PERFORATE NEW FORMATION	☐ OTHER PHYSICAL CHANGE IN WELL (SPECIFY)			
	UT AND REPLUG TARGET FORMATION: Marcellus		ΓED DEPTI	7,500' TVD H: <u>12,500' MD</u>	
WELL OPERATOR: Antero Resources Corporation DESIGNATED AGENT: Kevin Ellis					
ADDRESS: 1615 Wynkoop Street	ADDRESS: 535 White	Oaks Blvd.			
Denver, CO 80202	Bridgeport	t, WV 26330			

Operator's	Well No.	Makar	Unit	1H

INFORMATION SUPPLIED UNDER WEST VIRGINIA CODE Chapter 22, Article 6A, Section 5(a)(5) IN LIEU OF FILING LEASE(S) AND OTHER CONTINUING CONTRACT(S)

Under the oath required to make the verification on page 1 of this Notice and Application, I depose and say that I am the person who signed the Notice and Application for the Applicant, and that –

- (1) the tract of land is the same tract described in this Application, partly or wholly depicted in the accompanying plat, and described in the Construction and Reclamation Plan;
- (2) the parties and recordation data (if recorded) for lease(s) or other continuing contract(s) by which the Applicant claims the right to extract, produce or market the oil or gas are as follows:

Lease Name or Number H: WVDNR Lease	Grantor, Lessor, etc.	Grantee, Lessee, etc.	Royalty	Book/Page
	WVDNR	Antero Resources Corporation	1/8+	323A/0541

*Partial Assignments to Antero Resources Corporation include 100% rights to extract, produce and market the oil and gas from the Marcellus and any other formations completed with this well.

Acknowledgement of Possible Permitting/Approval In Addition to the Office of Oil and Gas

The permit applicant for the proposed well work addressed in this application hereby acknowledges the possibility of the need for permits and/or approvals from local, state, or federal entities in addition to the DEP, Office of Oil and Gas, including but not limited to the following:

- WV Division of Water and Waste Management
- WV Division of Natural Resources WV Division of Highways
- U.S. Army Corps of Engineers
- U.S. Fish and Wildlife Service
- County Floodplain Coordinator

The applicant further acknowledges that any Office of Oil and Gas permit in no way overrides replaces, or nullifies the need for other permits/approvals that may be necessary and further affirms that all needed permits/approvals should be acquired from the appropriate authority before the affected activity is initiated.

Well Operator: Antero Resources Corporation Environmental Professional Professional

Page 2 of 1

MECENA

Operator's Well Number

Makar Unit 1H

INFORMATION SUPPLIED UNDER WEST VIRGINIA CODE Chapter 22, Article 6A, Section 5(a)(5) IN LIEU OF FILING LEASE(S) AND OTHER CONTINUING CONTRACT(S)

Under the oath required to make the verification on page 1 of this Notice and Application, I depose and say that I am the person who signed the Notice and Application for the Applicant, and that –

- (1) the tract of land is the same tract described in this Application, partly or wholly depicted in the accompanying plat, and described in the Construction and Reclamation Plan;
- (2) the parties and recordation data (if recorded) for lease(s) or other continuing contract(s) by which the Applicant claims the right to extract, produce or market the oil or gas are as follows:

Grantor, lessor, etc.	Grantee, lessee, etc.	Royalty	Book/Page
A: James Allen Sell Lease James Allen Sell	Antero Resources Corporation	1/8+	258A/0467
D: Marilyn Halley Seeley Lease Marilyn Halley Seeley EQT Production Company	EQT Production Company Antero Resources Corporation	1/8 Assignment	148A/0831 230A/0801
C: Tribune Resources Minerals, LLC Lease Tribune Resources Minerals, LLC	Antero Resources Corporation	1/8+	218A/0791
F: Linda Darlene Straight Lease Linda Darlene Straight	Antero Resources Corporation	1/8+	179A/0867
D: Marilyn Halley Seeley Lease Marilyn Halley Seeley EQT Production Company	EQT Production Company Antero Resources Corporation	1/8 Assignment	148A/0831 230A/0801
G: CSX Transportation, Inc. Lease CSX Transportation, Inc.	Antero Resources Corporation	1/8+	275A/0895



*Partial Assignments to Antero Resources Corporation include 100% rights to extract, produce and market the oil and gas from the Marcellus and any other formations completed with this well.

*Co-tenancy utilization – At least 7 mineral owners in tract. At least 75% of the royalty owners have executed a lease on the tract. The interests of the remaining co-tenants were acquired pursuant to the Co-tenancy Modernization and Majority Protection Act

May 31, 2023

West Virginia Department of Environmental Protection Chief, Office of Oil and Gas Attn: Mr. James Martin 601 57th Street SE Charleston, WV 25304

RE:

Makar Unit 1H

Quadrangle: Pine Grove 7.5'

Wetzel County/Green District, West Virginia

Mr. Martin:

Antero Resources Corporation (Antero) is submitting the following application for a new well work permit for the Makar Unit 1H horizontal shallow well. As an authorized representative, I certify that Antero has the right to extract, produce or market the oil or gas for all leases through which the Makar Unit 1H horizontal lateral will drill through including any and all roads crossed under as identified on the attached survey plat.

Sincerely,

Kelsey Silipo Sr. Landman

RECEIVED
Office of Oil and Gas

JUN 07 2023

WV Department of Environmental Protection WW-PN (11-18-2015)

Horizontal Natural Gas Well Work Permit Application Notice By Publication

Notice is	hereby	given:
-----------	--------	--------

Pursuant to West Virginia Code 22-6A-10(e) prior to filing an application for a permit for a horizontal well the applicant shall publish in the county in which the well is located or is proposed to be located a Class II legal advertisement.

Paper: The Wetzel Chronicle			
Public Notice Date: 4/26/2023 & 5/3/2023			
The following applicant intends to apply for surface excluding pipelines, gathering lines at any thirty day period.	a horizontal na nd roads or uti	tural well wor	rk permit which disturbs three acres or more on two hundred ten thousand gallons of water in
Applicant: Antero Resources Corporation	£	Well Nur	nber: Makar Unit 1H
Address: 1615 Wynkoop St. Denver, CO 802	202		
Business Conducted: Natural gas production	n.		
Location -			
State: West Virginia District: Green		County:	Wetzel
UTM Coordinate NAD83 Northing:	4378579.038m	Quadrangle:	Pine Grove 7.5'
UTM coordinate NAD83 Easting: Watershed: Fishing Creek	523128.136m		

Coordinate Conversion:

To convert the coordinates above into longitude and latitude, visit: http://tagis.dep.wv.gov/convert/llutm_conus.php

Electronic notification:

To receive an email when applications have been received or issued by the Office of Oil and Gas, visit http://www.dep.wv.gov/insidedep/Pages/DEPMailingLists.aspx to sign up.

Reviewing Applications:

Copies of the proposed permit application may be reviewed at the WV Department of Environmental Protection headquarters, located at 601 57th Street, SE Charleston, WV 25304 (304-926-0450). Full copies or scans of the proposed permit application will cost \$15, whether mailed or obtained at DEP headquarters. Copies may be requested by calling the office or by sending an email to <u>DEP.comments@wv.gov</u>. RECEIVED Oil and Gas

Submitting Comments:

Comments may be submitted online at https://apps.dep.wv.gov/oog/comments/comments.cfm by fetter to Permit Review, Office of Oil and Gas, 601 57th Street, SE Charleston, WV 25304. Please reference the county, well number, and operator when using this option. -nvironmental Protection .spartn

Regardless of format for comment submissions, they must be received no later than thirty days after the permit application is received by the Office of Oil and Gas.

For information related to horizontal drilling visit: www.dep.wv.gov/oil-and-gas/pages/default.aspx

STATE OF WEST VIRGINIA DEPARTMENT OF ENVIRONMENTAL PROTECTION, OFFICE OF OIL AND GAS NOTICE CERTIFICATION

	11	OTICE CERTIFICATIO				
Date of Notic	ce Certification: 06/05/0223	A	API No. 47	_ 103 _ C	03587	
Dute of fioth				Well No. Maka	r Unit 1H	
			-	ame: Furbee F		
Notice has h	oeen given:					
	ne provisions in West Virginia Code § 2	22-6A, the Operator has provi-	ded the req	uired parties w	rith the Notice Forms listed	1
below for the	tract of land as follows:					
State:	West Virginia		Easting:	523128.136m		
County:	Wetzel		Northing:	4378579.038m		
District:	Green	Public Road Acces		CR 50		
Quadrangle:	Pine Grove 7.5'	Generally used far	m name:	Antero Resources	S Corp.	
Watershed:	Flshing Creek					
information re of giving the requirements Virginia Code	ed the owners of the surface describe equired by subsections (b) and (c), sect surface owner notice of entry to surv of subsection (b), section sixteen of e § 22-6A-11(b), the applicant shall ten have been completed by the applicant.	tion sixteen of this article; (ii) vey pursuant to subsection (a this article were waived in v nder proof of and certify to the	that the red), section to vriting by	quirement was en of this artic the surface ow	deemed satisfied as a result cle six-a; or (iii) the notice orner; and Pursuant to Wes	lt e st
	West Virginia Code § 22-6A, the Oper rator has properly served the required		s Notice C	ertification		
1	ECK ALL THAT APPLY	,			OOG OFFICE USE ONLY	
☐ 1. NO	ΓΙCE OF SEISMIC ACTIVITY or [■ NOTICE NOT REQUIRE SEISMIC ACTIVITY WAS			☐ RECEIVED/ NOT REQUIRED	
□ 2. NO	TICE OF ENTRY FOR PLAT SURVE	EY or NO PLAT SURVE	Y WAS CO	ONDUCTED	☐ RECEIVED	
■ 3. NO]	☐ NOTICE NOT REQUIRI NOTICE OF ENTRY FOR PI WAS CONDUCTED or			☐ RECEIVED/ NOT REQUIRED	
		☐ WRITTEN WAIVER B' (PLEASE ATTACH)	Y SURFA	CE OWNER		
■ 4. NO	TICE OF PLANNED OPERATION				☐ RECEIVED	
■ 5 PITE	BLIC NOTICE				RECEIVED	

Required Attachments:

■ 6. NOTICE OF APPLICATION

The Operator shall attach to this Notice Certification Form all Notice Forms and Certifications of Notice that have been provided to the required parties and/or any associated written waivers. For the Public Notice, the operator shall attach a copy of the Class II Legal Advertisement with publication date verification or the associated Affidavit of Publication. The attached Notice Forms and Certifications of Notice shall serve as proof that the required parties have been noticed as required under West Virginia Code § 22-6A. Pursuant to West Virginia Code § 22-6A-11(b), the Certification of Notice to the person may be made by affidavit of personal service, the return receipt card or other postal receipt for certified mailing.

☐ RECEIVED

Certification of Notice is hereby given:

THEREFORE, I Jon McEvers , have read and understand the notice requirements within West Virginia Code § 22-6A. I certify that as required under West Virginia Code § 22-6A, I have served the attached copies of the Notice Forms, identified above, to the required parties through personal service, by registered mail or by any method of delivery that requires a receipt or signature confirmation. I certify under penalty of law that I have personally examined and am familiar with the information submitted in this Notice Certification and all attachments, and that based on my inquiry of those individuals immediately responsible for obtaining the information, I believe that the information is true, accurate and complete. I am aware that there are significant penalties for submitting false information, including the possibility of fine and imprisonment. Well Operator: Antero Resources Corporation Address: 1615 Wynkoop Street By: Jon McEvers Denver, CO 80202 Its: Vice President of Completions 303-357-7315 Facsimile: Telephone: 303-357-6705 Email: mturco@anteroresources.com STEFAN GASPAR NOTARY PUBLIC STATE OF COLORADO NOTARY ID 2022404366 Lefan

Oil and Gas Privacy Notice:

The Office of Oil and Gas processes your personal information, such as name, address and telephone number, as part of our regulatory duties. Your personal information may be disclosed to other State agencies or third parties in the normal course of business or as needed to comply with statutory or regulatory requirements, including Freedom of Information Act requests. Our office will appropriately secure your personal information. If you have any questions about our use or your personal information, please contact DEP's Chief Privacy Officer at deprivacyofficer@wv.gov.

My Commission Expires

RECEIVED
Oil and Gas

HIN 07 2023

nt of

WW-6A (9-13)

API NO. 47- 103 OPERATOR WELL NO. Makar Unit 1H
Well Pad Name: Furbee Pad

STATE OF WEST VIRGINIA DEPARTMENT OF ENVIRONMENTAL PROTECTION, OFFICE OF OIL AND GAS NOTICE OF APPLICATION

Notice Time Requirement: notice shall be provided no later than the filing date of permit application. Date of Notice: 06/06/2023 Date Permit Application Filed: 06/06/2023 Notice of: ✓ PERMIT FOR ANY ☐ CERTIFICATE OF APPROVAL FOR THE WELL WORK CONSTRUCTION OF AN IMPOUNDMENT OR PIT Delivery method pursuant to West Virginia Code § 22-6A-10(b) ☐ PERSONAL REGISTERED ☑ METHOD OF DELIVERY THAT REQUIRES A **SERVICE MAIL** RECEIPT OR SIGNATURE CONFIRMATION Pursuant to W. Va. Code § 22-6A-10(b) no later than the filing date of the application, the applicant for a permit for any well work or for a certificate of approval for the construction of an impoundment or pit as required by this article shall deliver, by personal service or by registered mail or by any method of delivery that requires a receipt or signature confirmation, copies of the application, the erosion and sediment control plan required by section seven of this article, and the well plat to each of the following persons: (1) The owners of record of the surface of the tract on which the well is or is proposed to be located; (2) The owners of record of the surface tract or tracts overlying the oil and gas leasehold being developed by the proposed well work, if the surface tract is to be used for roads or other land disturbance as described in the erosion and sediment control plan submitted pursuant to subsection (c), section seven of this article; (3) The coal owner, operator or lessee, in the event the tract of land on which the well proposed to be drilled is located [sic] is known to be underlain by one or more coal seams; (4) The owners of record of the surface tract or tracts overlying the oil and gas leasehold being developed by the proposed well work, if the surface tract is to be used for the placement, construction, enlargement, alteration, repair, removal or abandonment of any impoundment or pit as described in section nine of this article; (5) Any surface owner or water purveyor who is known to the applicant to have a water well, spring or water supply source located within one thousand five hundred feet of the center of the well pad which is used to provide water for consumption by humans or domestic animals; and (6) The operator of any natural gas storage field within which the proposed well work activity is to take place. (c)(1) If more than three tenants in common or other co-owners of interests described in subsection (b) of this section hold interests in the lands, the applicant may serve the documents required upon the person described in the records of the sheriff required to be maintained pursuant to section eight, article one, chapter eleven-a of this code. (2) Notwithstanding any provision of this article to the contrary, notice to a lien holder is not notice to a landowner, unless the lien holder is the landowner. W. Va. Code R. § 35-8-5.7.a requires, in part, that the operator shall also provide the Well Site Safety Plan ("WSSP") to the surface owner and any water purveyor or surface owner subject to notice and water testing as provided in section 15 of this rule. ☑ Application Notice ☑ WSSP Notice ☑ E&S Plan Notice ☑ Well Plat Notice is hereby provided to: ☑ SURFACE OWNER(s) ☐ COAL OWNER OR LESSEE Name: Antero Resources Corp. Name: NO DECLARATIONS ON RECORD WITH COUNTY Address: 1615 Wynkoop St. Address: Denver, CO 80202 Name: COAL OPERATOR Address: Name: NO DECLARATIONS ON RECORD WITH COUNTY Address: RECEIVED SURFACE OWNER(s) (Road and/or Other Disturbance) Office of Oil and Gas Name: SURFACE OWNER OF WATER WELL AND/OR WATER PURVEYOR 10 7 2023 Address: Name: Doris Ruth Haught, et al Address: 16 Country Meadow Lane WV Department of Name: Address: Reader, WV 26167 Environmental Process

OPERATOR OF ANY NATURAL GAS STORAGE FIELD SURFACE OWNER(s) (Impoundments or Pits) Name: Name: Address: Address: *Please attach additional forms if necessary

WW-6A (8-13)

4710303587

API NO. 47-103

OPERATOR WELL NO. Makar Unit 1H

Well Pad Name: Furbee Pad

Notice is hereby given:

Pursuant to West Virginia Code § 22-6A-10(b), notice is hereby given that the undersigned well operator has applied for a permit for well work or for a certificate of approval for the construction of an impoundment or pit.

This Notice Shall Include:

Pursuant to W. Va. Code § 22-6A-10(b), this notice shall include: (1) copies of the application; (2) the erosion and sediment control plan required by section seven of this article; and (3) the well plat.

Pursuant to W. Va. Code § 22-6A-10(f), this notice shall include: (1) a statement of the time limits for filing written comments; (2) who may file written comments; (3) the name and address of the secretary for the purpose of filing the comments and obtaining additional information; and (4) a statement that the persons may request, at the time of submitting written comments, notice of the permit decision and a list of persons qualified to test water.

Pursuant to W. Va. Code R. § 35-8-5.7.a, the operator shall provide the Well Site Safety Plan to the surface owner and any water purveyor or surface owner subject to notice and water testing as provided in section 15 of this rule.

Pursuant to W. Va. Code R. § 35-8-15.2.c, this notice shall: (1) contain a statement of the surface owner's and water purveyor's right to request sampling and analysis; (2) advise the surface owner and water purveyor of the rebuttable presumption for contamination or deprivation of a fresh water source or supply; advise the surface owner and water purveyor that refusal to allow the operator to conduct a pre-drilling water well test constitutes a method to rebut the presumption of liability; (3) advise the surface owner and water purveyor of his or her independent right to sample and analyze any water supply at his or her own expense; advise the surface owner and water purveyor whether or not the operator will utilize an independent laboratory to analyze any sample; and (4) advise the surface owner and or water purveyor that he or she can obtain from the Chief a list of water testing laboratories in the subject area capable of and qualified to test water supplies in accordance with standard acceptable methods.

Additional information related to horizontal drilling may be obtained from the Secretary, at the WV Department of Environmental Protection headquarters, located at 601 57th Street, SE, Charleston, WV 25304 (304-926-0450) or by visiting www.dep.wv.gov/oil-and-gas/pages/default.aspx.

Well Location Restrictions

Pursuant to W. Va. Code § 22-6A-12, Wells may not be drilled within two hundred fifty feet measured horizontally from any existing water well or developed spring used for human or domestic animal consumption. The center of well pads may not be located within six hundred twenty-five feet of an occupied dwelling structure, or a building two thousand five hundred square feet or larger used to house or shelter dairy cattle or poultry husbandry. This limitation is applicable to those wells, developed springs, dwellings or agricultural buildings that existed on the date a notice to the surface owner of planned entry for surveying or staking as provided in section ten of this article or a notice of intent to drill a horizontal well as provided in subsection (b), section sixteen of this article was provided, whichever occurs first, and to any dwelling under construction prior to that date. This limitation may be waived by written consent of the surface owner transmitted to the department and recorded in the real property records maintained by the clerk of the county commission for the county in which such property is located. Furthermore, the well operator may be granted a variance by the secretary from these distance restrictions upon submission of a plan which identifies the sufficient measures, facilities or practices to be employed during well site construction, drilling and operations. The variance, if granted, shall include terms and conditions the department requires to ensure the safety and protection of affected persons and property. The terms and conditions may include insurance, bonding and indemnification, as well as technical requirements. (b) No well pad may be prepared or well drilled within one hundred feet measured horizontally from any perennial stream, natural or artificial lake, pond or reservoir, or a wetland, or within three hundred feet of a naturally reproducing trout stream. No well pad may be located within one thousand feet of a surface or ground water intake of a public water supply. The distance from the public water supply as identified by the department shall be measured as follows: (1) For a surface water intake on a lake or reservoir, the distance shall be measured from the boundary of the lake or reservoir. (2) For a surface water intake on a flowing stream, the distance shall be measured from a semiclificator additional extending upstream of the surface water intake. (3) For a groundwater source, the distance shall be measured from the well head and spring. The department may, in its discretion, waive these distance restrictions upon submission of a plan identifying sufficient measures, facilities or practices to be employed during well site construction, drilling and operations to protect the waters of the state of property if granted, shall impose any permit conditions as the secretary considers necessary. (c) Notwithstanding the foregoing provisions of this section, nothing contained in this section prevents an operator from conducting the activities permitted or authorized by a Clean Water Act Section 404 permit or other approval from the United States Army Corps of Engineers within any waters of the state of the restricted areas referenced in this section. (d) The well location restrictions set forth in this section shall not apply to any well on a multiple well pad if at least one of the wells was permitted prior to the effective date of this article. (e) The secretary shall, by December 31, 2012, report to the Legislature on the noise, light, dust and volatile organic compounds generated by the drilling of horizontal wells as they relate to the well location restrictions regarding occupied dwelling structures pursuant to this section. Upon a finding, if any, by the secretary that the well location restrictions regarding occupied dwelling structures are inadequate or otherwise require alteration to address the items

WW-6A (8-13)

4710303587

OPERATOR WELL NO. Makar Unit 1H

Well Pad Name: Furbee Pad

examined in the study required by this subsection, the secretary shall have the authority to propose for promulgation legislative rules establishing guidelines and procedures regarding reasonable levels of noise, light, dust and volatile organic compounds relating to drilling horizontal wells, including reasonable means of mitigating such factors, if necessary.

Water Well Testing:

Pursuant to West Virginia Code § 22-6A-10(d), notification shall be made, with respect to surface landowners identified in subsection (b) or water purveyors identified in subdivision (5), subsection (b) of this section, of the opportunity for testing their water well. The operator shall provide an analysis to such surface landowner or water purveyor at their request.

Water Testing Laboratories:

Pursuant to West Virginia Code § 22-6A-10(i), persons entitled to notice pursuant to subsection (b) of this section may contact the department to ascertain the names and locations of water testing laboratories in the subject area capable and qualified to test water supplies in accordance with standard accepted methods. In compiling that list of names the department shall consult with the state Bureau for Public Health and local health departments. A surface owner and water purveyor has an independent right to sample and analyze any water supply at his or her own expense. The laboratory utilized by the operator shall be approved by the agency as being certified and capable of performing sample analyses in accordance with this section.

Rebuttable Presumption for Contamination or Deprivation of a Fresh Water Source or Supply:

W. Va. Code § 22-6A-18 requires that (b) unless rebutted by one of the defenses established in subsection (c) of this section, in any action for contamination or deprivation of a fresh water source or supply within one thousand five hundred feet of the center of the well pad for horizontal well, there is a rebuttable presumption that the drilling and the oil or gas well or either was the proximate cause of the contamination or deprivation of the fresh water source or supply. (c) In order to rebut the presumption of liability established in subsection (b) of this section, the operator must prove by a preponderance of the evidence one of the following defenses: (1) The pollution existed prior to the drilling or alteration activity as determined by a predrilling or prealteration water well test. (2) The landowner or water purveyor refused to allow the operator access to the property to conduct a predrilling or prealteration water well test. (3) The water supply is not within one thousand five hundred feet of the well. (4) The pollution occurred more than six months after completion of drilling or alteration activities. (5) The pollution occurred as the result of some cause other than the drilling or alteration activity. (d) Any operator electing to preserve its defenses under subdivision (1), subsection (c) of this section shall retain the services of an independent certified laboratory to conduct the predrilling or prealteration water well test. A copy of the results of the test shall be submitted to the department and the surface owner or water purveyor in a manner prescribed by the secretary. (e) Any operator shall replace the water supply of an owner of interest in real property who obtains all or part of that owner's supply of water for domestic, agricultural, industrial or other legitimate use from an underground or surface source with a comparable water supply where the secretary determines that the water supply has been affected by contamination, diminution or interruption proximately caused by the oil or gas operation, unless waived in writing by that owner. (f) The secretary may order the operator conducting the oil or gas operation to: (1) Provide an emergency drinking water supply within twenty-four hours; (2) Provide temporary water supply within seventy-two hours; (3) Within thirty days begin activities to establish a permanent water supply or submit a proposal to the secretary outlining the measures and timetables to be used in establishing a permanent supply. The total time in providing a permanent water supply may not exceed two years. If the operator demonstrates that providing a permanent replacement water supply cannot be completed within two years, the secretary may extend the time frame on case-by-case basis; and (4) Pay all reasonable costs incurred by the real property owner in securing a water supply. (g) A person as described in subsection (b) of this section aggrieved under the provisions of subsections (b), (e) or (f) of this section may seek relief in court... (i) Notwithstanding the denial of the operator of responsibility for the damage to the real property owner's water supply or the status of any appeal on determination of liability for the damage to the real property owner's water supply, the operator may not discontinue providing the required water service until authorized to do so by the secretary or a court of competent jurisdiction.

Written Comment:

Pursuant to West Virginia Code § 22-6A-11(a), all persons described in subsection (b), section ten of this article may file written comments with the secretary as to the location or construction of the applicant's proposed well work within thirty days after the application is filed with the secretary. All persons described in West Virginia Code § 22-6A-10(b) may file written comments as to the location or construction of the applicant's proposed well work to the Secretary at:

Chief, Office of Oil and Gas Department of Environmental Protection 601 57th St. SE Charleston, WV 25304

RECEIVED Office of Oil and Gas

JUN 0 7 2023

(304) 926-0450

We Department of Submitting written comments, notice of the permit decision affected specific persons qualified to test water. NOTE: YOU ARE NOT REQUIRED TO FILE ANY COMMENT.

4710303587

WW-6A (8-13)

API NO. 47- 103

OPERATOR WELL NO. Makar Unit 1H

Well Pad Name: Furbee Pad

Time Limits and Methods for Filing Comments.

The law requires these materials to be served on or before the date the operator files its Application. You have **THIRTY (30) DAYS** after the filing date to file your comments. Comments must be filed in person or received in the mail by the Chief's office by the time stated above. You may call the Chief's office to be sure of the date. Check with your postmaster to ensure adequate delivery time or to arrange special expedited handling. If you have been contacted by the well operator and you have signed a "voluntary statement of no objection" to the planned work described in these materials, then the permit may be issued at any time.

Pursuant to West Virginia Code § 22-6A-11(c)(2), Any objections of the affected coal operators and coal seam owners and lessees shall be addressed through the processes and procedures that exist under sections fifteen, seventeen and forty, article six of this chapter, as applicable and as incorporated into this article by section five of this article. The written comments filed by the parties entitled to notice under subdivisions (1), (2), (4), (5) and (6), subsection (b), section ten of this article shall be considered by the secretary in the permit issuance process, but the parties are not entitled to participate in the processes and proceedings that exist under sections fifteen, seventeen or forty, article six of this chapter, as applicable and as incorporated into this article by section five of this article.

Comment Requirements

Your comments must be in writing and include your name, address and telephone number, the well operator's name and well number and the approximate location of the proposed well site including district and county from the application. You may add other documents, such as sketches, maps or photographs to support your comments.

Disclaimer: All comments received will be placed on our web site http://www.dep.wv.gov/oil-and-gas/Horizontal-Permits/Pages/default.aspx and the applicant will automatically be forwarded an email notice that such comments have been submitted. The applicant will be expected to provide a response to comments submitted by any surface owner, water purveyor or natural gas storage operator noticed within the application.

Permit Denial or Condition

The Chief has the power to deny or condition a well work permit. Pursuant to West Virginia Code § 22-6A-8(d), the permit may not be issued or be conditioned, including conditions with respect to the location of the well and access roads prior to issuance if the director determines that:

- (1) The proposed well work will constitute a hazard to the safety of persons;
- (2) The plan for soil erosion and sediment control is not adequate or effective;
- (3) Damage would occur to publicly owned lands or resources; or
- (4) The proposed well work fails to protect fresh water sources or supplies.

A permit may also be denied under West Virginia Code § 22-6A-7(k), the secretary shall deny the issuance of a permit if the secretary determines that the applicant has committed a substantial violation of a previously issued permit for a horizontal well, including the applicable erosion and sediment control plan associated with the previously issued permit, or a substantial violation of one or more of the rules promulgated under this article, and in each instance has failed to abate or seek review of the violation within the time prescribed by the secretary pursuant to the provisions of subdivisions (1) and (2), subsection (a), section five of this article and the rules promulgated hereunder, which time may not be unreasonable.

Pursuant to West Virginia Code § 22-6A-10(g), any person entitled to submit written comments to the secretary pursuant to subsection (a), section eleven of this article, shall also be entitled to receive from the secretary a copy of the permit as issued or a copy of the order modifying or denying the permit if the person requests receipt of them as a part of the written comments submitted concerning the permit application. Such persons may request, at the time of submitting written comments, notice of the permit decision and a list of persons qualified to test water.

JUN 07 2023

Office

WV Department of Environmental Protection

4710303587

WW-6A (8-13)

API NO. 47- 103

OPERATOR WELL NO. Makar Unit 1H

Well Pad Name: Furbee Pad

Notice is hereby given by:

Well Operator: Antero Resources Corporation

Telephone: Email:

(303) 357-7310

mturco@anteroresources.com

1615 Wynkoop Street

Denver, CO 80202

Facsimile: 303-357-7315

Oil and Gas Privacy Notice:

The Office of Oil and Gas processes your personal information, such as name, address and telephone number, as part of our regulatory duties. Your personal information may be disclosed to other State agencies or third parties in the normal course of business or as needed to comply with statutory or regulatory requirements, including Freedom of Information Act requests. Our office will appropriately secure your personal information. If you have any questions about our use or your personal information, please contact DEP's Chief Privacy Officer at depprivacyofficer@wv.gov.

STEFAN GASPAR
NOTARY PUBLIC
STATE OF COLORADO
NOTARY ID 20224043669
MY COMMISSION EXPIRES NOVEMBER 15, 2026

Subscribed and sworn before me this _ day of June, Zo23 .

Stefan Gaspar Notary Public

My Commission Expires November 15, 2026

PECEIVED

JUN 07 2023

~epartment of Environmental Protection

and Gas

WW-6A4 (1/12)

Operator Well No. Makar Unit 1H

Multiple Wells on Furbee Pad

STATE OF WEST VIRGINIA DEPARTMENT OF ENVIRONMENTAL PROTECTION, OFFICE OF OIL AND GAS NOTICE OF INTENT TO DRILL

Pursuant to W. Va. Code § 22-6A-16(b), the Notice of Intent to Drill is only required if the notice requirements of W. Va. Code § 22-6A-10(a) have NOT been met or if the Notice of Intent to Drill requirement has NOT been waived in writing by the surface owner.

Notice Time Date of Notic		ovided at least TEN (10) days prior to filing a pate Permit Application Filed: 06/06/2023	permit application.
Delivery met	hod pursuant to West Virginia (Code § 22-6A-16(b)	
☐ HAND	CERTIFIED MAI	L	
DELIVE	ERY RETURN RECEI	PT REQUESTED	
receipt request drilling a horion of this subsection materials.	sted or hand delivery, give the surficential well: <i>Provided</i> , That notice tion as of the date the notice was pay be waived in writing by the surficential was provided.	t ten days prior to filing a permit application, acc owner notice of its intent to enter upon the given pursuant to subsection (a), section te provided to the surface owner: <i>Provided, how</i> face owner. The notice, if required, shall include mail address of the operator and the operator	ne surface owner's land for the purpose of on of this article satisfies the requirements ovever, That the notice requirements of this ude the name, address, telephone number,
	reby provided to the SURFAC	` /	
Name: Antero R		Name:	
Address: 1615		Address:	
Denv	er, CO 80202	_	
		notice is hereby given that the undersigned ing a horizontal well on the tract of land as fo UTM NAD 83 Easting: Northing: Public Road Access: Generally used farm name:	
Watershed:	Fishing Creek		·
Pursuant to V facsimile nur related to hor	nber and electronic mail address rizontal drilling may be obtained to	b), this notice shall include the name, addr of the operator and the operator's authorize from the Secretary, at the WV Department of 25304 (304-926-0450) or by visiting www.de	ed representative. Additional information f Environmental Protection headquarters,
Notice is he	reby given by:		
	r: Antero Resources Corporation	Authorized Representative:	Mallory Turco
Address:	1615 Wynkoop St.	Address:	1615 Wynkoop St.
	Denver, CO 80202		Denver, CO 80202
Telephone:	303-357-7323	Telephone:	303-357-7223
Email:	mturco@anteroresources.com	Email:	mturco@anteroresources.com
Facsimile:	303-357-7315	Facsimile:	303-357-7315

Oil and Gas Privacy Notice:

The Office of Oil and Gas processes your personal information, such as name, address and telephone number, as part of our regulatory duties. Your personal information may be disclosed to other State agencies or third parties in the normal course of business or as needed to comply with statutory or regulatory requirements, including Freedom of Information Act requests. Our office will appropriately secure your personal information. If you have any questions about our use or your personal information, please contact DEP's Chief Privacy Officer at depprivacyofficer@wv.gov.

WW-6A5 (1/12)

Operator Well No. Makar Unit 1H

STATE OF WEST VIRGINIA DEPARTMENT OF ENVIRONMENTAL PROTECTION, OFFICE OF OIL AND GAS NOTICE OF PLANNED OPERATION

Notice Time I Date of Notic	Requirement: notice shall be provided no la e: 06/06/2023 Date Permit Appl			application.
Delivery met	hod pursuant to West Virginia Code § 22-	6A-16(c)		
CERTIF	FIED MAIL	AND		
		DELIVERY		
return receipt the planned o required to be drilling of a h damages to the	7. Va. Code § 22-6A-16(c), no later than the requested or hand delivery, give the surface peration. The notice required by this subsequence provided by subsection (b), section ten of the provided well; and (3) A proposed surface a surface affected by oil and gas operations are required by this section shall be given to the surface affected by this section shall be given to the required by this section shall be given to the required by the section shall be given to the required	owner whose land section shall inclu- nis article to a surf use and compens to the extent the da	I will be used for de: (1) A copy ace owner whos action agreemen amages are comp	or the drilling of a horizontal well notice of of this code section; (2) The information we land will be used in conjunction with the at containing an offer of compensation for pensable under article six-b of this chapter.
(at the address Name: Antero Re	eby provided to the SURFACE OWNER(s listed in the records of the sheriff at the timesources Corp. Wynkoop Street	e of notice): Name:		
	r, CO 80202	Address	S	
operation on the State: County: District: Quadrangle:	rest Virginia Code § 22-6A-16(c), notice is he the surface owner's land for the purpose of complete virginia Wetzel Green Pine Grove 7.5'	drilling a horizonta UTM NAD 8 Public Road	l well on the tra Easting: Northing:	
Pursuant to W to be provide horizontal we surface affect information re	hall Include: Yest Virginia Code § 22-6A-16(c), this notice of dby W. Va. Code § 22-6A-10(b) to a surfl; and (3) A proposed surface use and competed by oil and gas operations to the extent the lated to horizontal drilling may be obtained located at 601 57th Street, SE, Charlest ault.aspx.	face owner whose bensation agreeme the damages are co and from the Secret	e land will be unt containing an ompensable und ary, at the WV	ased in conjunction with the drilling of a n offer of compensation for damages to the ler article six-b of this chapter. Additional Department of Environmental Protection
Well Operator	Antero Resources Corporation	Address:	1615 Wynkoop Stree	et
Telephone:	(303) 357-7310	Fe i i i	Denver, CO 80202	
Email:	mturco@anteroresources.com	Facsimile:	303-357-7315	

Oil and Gas Privacy Notice:

The Office of Oil and Gas processes your personal information, such as name, address and telephone number, as part of our regulatory duties. Your personal information may be disclosed to other State agencies or third parties in the normal course of business or as needed to comply with statutory or regulatory requirements, including Freedom of Information Act requests. Our office will appropriately secure your personal information. If you have any questions about our use or your personal information, please contact DEP's Chief Privacy Officer at depprivacyofficer@wv.gov.

10303587

OPERATOR WELL NO. Makar Unit 1H Well Pad Name: Furbee Pad

STATE OF WEST VIRGINIA DEPARTMENT OF ENVIRONMENTAL PROTECTION, OFFICE OF OIL AND GAS **VOLUNTARY STATEMENT OF NO OBJECTION**

Instructions to Persons Named on Page WW-6A

The well operator named on page WW-6A is applying for a permit from the State of West Virginia to conduct oil or gas well work. Well work permits are valid for twenty-four (24) months. Please contact the listed well operator and the Office of Oil and Gas if you do not own any interest in the listed surface tract. RECEIVED Office of Oil and Gas

Comment and Waiver Provisions

Pursuant to West Virginia Code § 22-6A-11(a), all persons described in subsection (b), section ten of this article 2023 file written comments with the secretary as to the location or construction of the applicant's proposed well work within thirty days after the application is filed with the secretary. WV Department of

Pursuant to West Virginia Code § 22-6A-8(b) No permit may be issued less than thirty days after the fining date of the application for any well work except plugging or replugging; and no permit for plugging or replugging may be issued less than five days after the filing date of the application except a permit for plugging or replugging a dry hole: Provided, That if the applicant certifies that all persons entitled to notice of the application under the provisions of subsection (b), section ten of this article have been served in person or by certified mail, return receipt requested, with a copy of the well work application, including the erosion and sediment control plan, if required, and the well plat, and further files written statements of no objection by all such persons, the secretary may issue the well work permit at any time.

VOLUNTARY STATEMENT OF NO OBJECTION , hereby state that I have read the Instructions to Persons Named on Page WW-6A and the associated provisions listed above, and that I have received copies of a Notice of Application, an Application for a Well Work Permit on Form WW-6A and attachments consisting of pages one (1) through , including the erosion and sediment control plan, if required, and the well plat, all for proposed well work on the tract of land as follows: State: West Virginia Easting: 523128.136m UTM NAD 83 County: Wetzel Northing: 4378579.038m District: Green Public Road Access: CR 50 Quadrangle: Pine Grove 7.5' Generally used farm name: Antero Resources Corp. Watershed: Fishing Creek

I further state that I have no objection to the planned work described in this issued on those materials.	nese materials, and I have no objection to a permit being
*Please check the box that applies	FOR EXECUTION BY A NATURAL PERSON
■ SURFACE OWNER	
☐ SURFACE OWNER (Road and/or Other Disturbance)	Signature: Print Name:
	Date:
☐ SURFACE OWNER (Impoundments/Pits)	EOD DVDGVWYGAA
☐ COAL OWNER OR LESSEE	FOR EXECUTION BY A CORPORATION, ETC. Company: Antero Resources Corporation
□ COAL OPERATOR	By: Jon McEvers
■ WATER PURVEYOR	Its: Senior VP of Operations Signature: M M C VEL
☐ OPERATOR OF ANY NATURAL GAS STORAGE FIELD	Date: 6/6/23

Oil and Gas Privacy Notice:

The Office of Oil and Gas processes your personal information, such as name, address and telephone number, as part of our regulatory duties. Your personal information may be disclosed to other State agencies or third parties in the normal course of business or as needed to comply with statutory or regulatory requirements, including Freedom of Information Act requests. Our office will appropriately secure your personal information. If you have any questions about our use or your personal information, please contact DEP's Chief Privacy Officer at depprivacyofficer@wv.gov.



WEST VIRGINIA DEPARTMENT OF TRANSPORTATION

Division of Highways

Gregory L. Bailey, P.E.
Interim

1900 Kanawha Boulevard East • Building Five • Room 110
Charleston, West Virginia 25305-0430 • (304) 558-3505

Jimmy Wriston, P. E. Secretary of Transportation Commissioner of Highways

June 6, 2023

James A. Martin, Chief Office of Oil and Gas Department of Environmental Protection 601 57th Street, SE Charleston, WV 25304

Subject: DOH Permit for the Furbee Pad, Wetzel County

Makar Unit 1H Well Site

Dear Mr. Martin,

State Highway Engineer

This well site will be accessed from a DOH permit #06-2021-0012 which has been issued to Antero Resources for access to the State Road for a well site located off Wetzel County Route 50 SLS MP0.80.

This operator is in compliance with §22-6A-20 of the WV Code. Operator has signed a STATEWIDE OIL AND GAS ROAD MAINTENANCE BONDING AGREEMENT and provided the required Bond. This operator is currently in compliance with the DOH OIL AND GAS POLICY dated March 6, 2023. This letter is valid for permitting purposes for one year from the date of this letter.

Very Truly Yours,

Gary K. Clayton, P.E.

Day K. Clayton

Regional Operations Engineer Central Office O&G Coordinator

Cc: Stefan Gaspar Antero Resources CH, OM, D-6

File

JUN 07 2023

Environmental Protection

E.E.O./AFFIRMATIVE ACTION EMPLOYER

Subdivision 3.3.e A listing of the anticipated additives that may be used in the water used for fracturing or stimulating the well. (A listing of the additives that were actually used in the fracturing or stimulating of the well shall be submitted as part of the completion report required by W. Va. Code 22-6-22.)

FRACTURING/STIMULATING INTERVAL

	Additive	Chamical About 10 1 1
1	. Fresh Water	Chemical Abstract Service Number (CAS #)
0.00	2. 2 Phosphobutane 1,2,4 tricarboxylic acid	7732-18-5
3	Ammonium Persulfate	37971-36-1
4		7727-54-0
5	Anionic polymer	Proprietary
6		Proprietary
7	. Cellulase enzyme	64742-48-9
8	•	(Proprietary)
9	. Ethoxylated alcohol blend	(Proprietary)
1	Ethoxylated Nonylphenol	Mixture
1	Ethoxylated oleylamine	68412-54-4 26635 - 93-8
1.	2. Ethylene Glycol	107-21-1
	3. Glycol Ethers	111-76-2
	4. Guar gum	9000-30-0
	5. Hydrogen Chloride	7647-01-0
10	5. Hydrotreated light distillates, non-aromatic, BTEX free	64742-47-8
T	/. Isopropyl alcohol	67-63-0
18	3. Liquid, 2,2-dibromo-3- nitrilopropionamide	10222-01-2
	9. Microparticle	Proprietary
20	Petroleum Distillates (BTEX Below Detect)	64742-47-8
21	L. Polyacrylamide	57-55-6
	2. Propargyl Alcohol	107-19-7
	3. Propylene Glycol	57-55-6
	. Quartz	14808-60-7
25	. Sillica crystalline quartz	7631-86-9
	. Sodium Chloride	7647-14-5
	. Sodium Hydroxide	1310-73-2
	. Sugar	57-50-1
	. Surfactant	68/30 F1 O
30	Suspending agent (solid)	14000 CO T
31	. Tar bases, quinolone derivs, benzyl chloride-quarternized	
32	. Solvent Naptha, petroleum, heavy aliph	64742-96-7 Office
33	. Soybean Oil, Me ester	67784-80-9
34.	Copolymer of Maleic and Acrylic Acid	52255-49-9 15827-60-8 34690-00-1
	DETA Phosphonate	52255-49-9 15827-60-8 34690-00-1 71050-62-9 Department of MV Department of Department
	Hexamythylene Triamine Penta	34690-00-1 WV nmental
3/.	Phosphino Carboxylic acid polymer	71050-62-9 Enviro
38.	Hexamethylene diamine penta	23605-74-5
39.	2-Propenoic acid, polymer with 2 propenamide	9003.06.0
40.	Hexamethylene diamine penta (methylene phosphonic aci	d) 23605-74-5
	Diethylene Glycol	111-46-6
	Methenamine	100-97-0
	Polyethylene polyamine	68603-67-8
	Coco amine	61791-14-8
43.	2-Propyn-1-olcompound with methyloxirane	38172-91-7

WW-6A7 (6-12)

OPERATOR: Antero Resources Corporation	WELL NO: Makar Unit 1H
PAD NAME: Furbee Pad	
REVIEWED BY: Mallory Turco	SIGNATURE: MM

WELL RESTRICTIONS CHECKLIST

HORIZONTAL 6A WELL

Well Restrictions	
\checkmark	At Least 100 Feet from Pad and LOD (including any E&S Control Feature) to any Perennial Stream, Lake, Pond, Reservoir or Wetland; OR
	DEP Waiver and Permit Conditions
\checkmark	At Least 300 Feet from Pad and LOD (including any E&S Control Feature) to any Naturally Producing Trout Stream; OR
	DEP Waiver and Permit Conditions
\checkmark	At Least 1000 Feet from Pad and LOD (including any E&S Control Feature) to any Groundwater Intake or Public Water Supply; OR
	DEP Waiver and Permit Conditions
\checkmark	At Least 250 Feet from an Existing Water Well or Developed Spring to Well Being Drilled; OR
	Surface Owner Waiver and Recorded with County Clerk, OR
	DEP Variance and Permit Conditions
\checkmark	At Least 625 Feet from an Occupied Dwelling Structure to Center of the Pad; OR
	Surface Owner Waiver and Recorded with County Clerk, OR
	DEP Variance and Permit Conditions JUN 0 7 2023
\checkmark	At Least 625 Feet from Agricultural Buildings Larger than 25 Department of the Pad; OR
<u> </u>	Surface Owner Waiver and Recorded with County Clerk, OR
	DEP Variance and Permit Conditions