
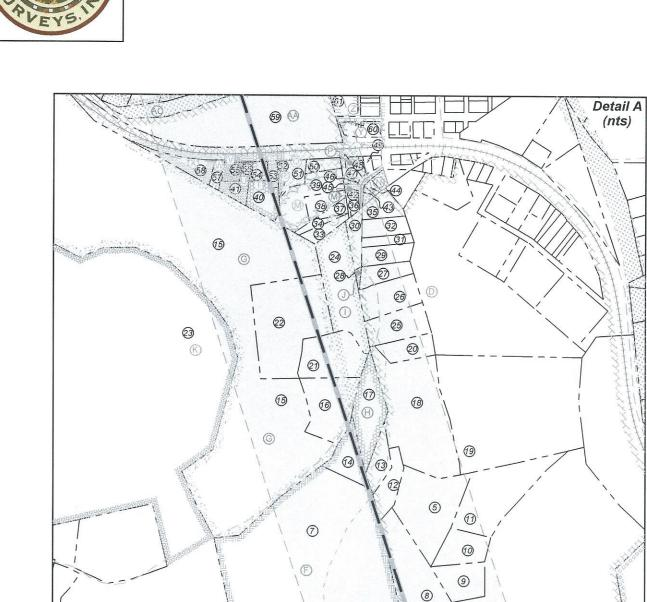


Antero Resources Well No. Viewer 2H BHL MOD

Page 2 of 4

Antero Resources Corporation





(5) FILE NO: 27-34-G-18 2023 WEST DATE: DRAWING NO: Viewer Unit 2H BHL MOD STATE OF WEST VIRGINIA6 SCALE: 1" = 2000' OPERATOR'S WELL NO. Viewer Unit 2H DEPARTMENT OF ENVIRONMENTAL PROTECTION MINIMUM DEGREE OF ACCURACY: API WELL NO Submeter OIL AND GAS DIVISION PROVEN SOURCE OF ELEVATION: 103 - 03590WVDOT, Harrisville, WV COUNTY PERMIT OIL 🛛 GAS 🗆 LIQUID INJECTION 🗀 WASTE DISPOSAL (IF GAS) PRODUCTION : 🗆 STORAGE 🗆 DEEP 🛣 SHALLOW WELL TYPE: □ OIL LOCATION: ELEVATION: As-Built 1,211' WATERSHED: Fishing Creek QUADRANGLE: Pine Grove DISTRICT: Green Antero COUNTY: Wet 15/2023 SURFACE OWNER: Resources Corp. ACREAGE: 58.1 ROYALTY OWNER: James Allen Sell LEASE NO: ___ __ ACREAGE: _ PROPOSED WORK: ☐ DRILL ☐ CONVERT ☐ DRILL DEEPER ☐ FRACTURE OR STIMULATE ☐ PLUG OFF OLD FORMATION

0

□ PLUG AND ABANDON □ CLEAN OUT AND REPLUG TARGET FORMATION: Marcellus Shale ESTIMATED DEPTH: 25,000' MD

WELL OPERATOR: Antero Resources Corporation DESIGNATED AGENT: Kevin Ellis


ADDRESS: 1615 Wynkoop Street ADDRESS: 535 White Oaks Blvd.

Denver, CO 80202 Bridgeport, WV 26330

□ PERFORATE NEW FORMATION ☑ OTHER PHYSICAL CHANGE IN WELL (SPECIFY) BHL MOD

Antero Resources Well No. Viewer 2H BHL MOD

Antero Resources Corporation

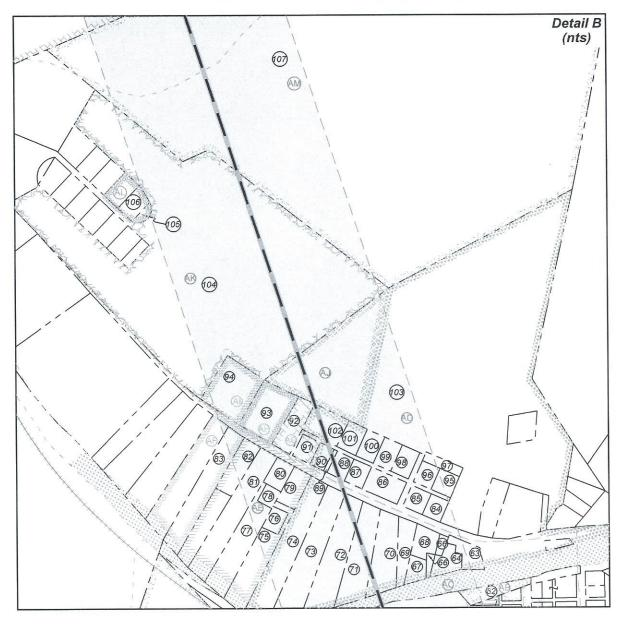


Page 3 of 4

	Leases
Α	James Allen Sell
В	William R. Stalnaker
С	Marilyn Halley Seeley
D	Antero Minerals, LLC
E	George Neason Myers, et ux
F	Antero Minerals, LLC
G	Dean H. Bucher
Н	Dean H. Bucher
1	Dean H. Bucher
J	Dean H. Bucher
K	Dean H. Bucher
L	Faith Felowship Ministries
M	David P. Lancaster, et ux
N	Robert P. Willoughby
0	Pearl Lynn Larimore
Р	John S. Starkey
Q	Belinda A. Henderson
R	Thomas R. Yost Sr., et ux

	Leases
S	Thomas R. Yost Sr., et ux
T	Stanley J. Ashcraft, Jr.
U	Brenda Ellen Glasscock
V	Patrick B. Glasscock, et ux
W	Brenda Ellen Glascock
X	Kenneth Calvin Willard
Y	William E. Duke, et ux
Z	Daniel S. Brown, et ux
AA	Ruby Lynn Price
AB	Thomas S. Haught, et ux
AC	WVDNR
AD	Shiben Estates Inc.
AE	Nola Jean Parks
AF	Howard D. Bucher, et ux
AG	Thelma Jean Tennant
AH	Kimberly K. McCale
AI	Bryan J. Lemasters, et ux
AJ	Daniel W. Henderson, et ux


	Leases			
AK	AK Michael Paul Melott, et ux			
AL	Jack E. Daken, et ux			
AM	Chesapeake Appalachia, LLC			
AN	Margaret Lancaster, et vir			
AO	Mary E. Snider			
AP	Shiben Estates Inc.			
AQ	Barbara Anne Amos King			
AR	Lillian Priscilla Grimm			
AS	Valerie Preat			
AT	Valerie Preat			
AU	James D. Highley, et ux			
AV	Nancy B. Hatfield, et al			
AW	Maria Delia Estrada			
AX	Nancy B. Hatfield, et al			
AY	Nancy B. Hatfield, et al			
AZ	Fern Nuhring			
BA	Nancy B. Hatfield, et al			



FILE NO: 27-34-G-18 20 23 WEST L DRAWING NO: Viewer Unit 2H BHL MOD STATE OF WEST VIRGINIA OPERATOR'S WELL NO. Viewer Unit 2H 1" = 2000' SCALE: DEPARTMENT OF ENVIRONMENTAL PROTECTION MINIMUM DEGREE OF ACCURACY: Submeter API WELL NO OIL AND GAS DIVISION 103 - 03590PROVEN SOURCE OF ELEVATION: PERMIT COUNTY WVDOT, Harrisville, WV STATE OIL 🛛 GAS 🗆 LIQUID INJECTION 🗀 WASTE DISPOSAL (IF GAS) PRODUCTION : 🗆 STORAGE 🗆 DEEP 🛣 SHALLOW LOCATION: ELEVATION: As-Built 1,211' WATERSHED: Fishing Creek QUADRANGLE: Pine Grove COUNTY: 15/2023 DISTRICT: Green SURFACE OWNER: Resources Corp. ACREAGE: 58.1 ROYALTY OWNER: James Allen Sell LEASE NO: ___ ____ ACREAGE: _ PROPOSED WORK: \square DRILL \square CONVERT \square DRILL DEEPER \square FRACTURE OR STIMULATE \square PLUG OFF OLD FORMATION □ PERFORATE NEW FORMATION

☑ OTHER PHYSICAL CHANGE IN WELL (SPECIFY) BHL MOD □ PLUG AND ABANDON □ CLEAN OUT AND REPLUG TARGET FORMATION: Marcellus Shale ESTIMATED DEPTH: 25,000' MD WELL OPERATOR: Antero Resources Corporation DESIGNATED AGENT: Kevin Ellis _ ADDRESS: _ 535 White Oaks Blvd. ADDRESS: 1615 Wynkoop Street Bridgeport, WV 26330 Denver, CO 80202

BHL MOD Antero Resources Corporation



D	TM-Par	Owner	Bk/Pg	Acres
1	17-12	Antero Resources Corp.	483/888	58.10
2	17-60	Ross Bucher	411/765	79.00
3	17-1	Antero Resources Corp	483/888	15.35
4	13-69.1	Donald L. Mason	410/759	14.00
5	13-70	Doris Ruth Haught, et al	AP112/912	33.78
6	13-71	Charles R. & Kay L. Blair	387/577	63.11
7	13-69	Donald L. Mason	410/759	69.61
8	13-70.1	Clark B. & Linda J. Haught	422/525	4.75
9	13-70.2	Cory R.& Mary L. Haught	449/135	1.04
10	13-70.4	Adriene N. Derby	459/95	0.93
11	13-70.3	Tom & Betty C. Haught	303/65	2.59
12	13-59	Douglas A. & Shirley J. Bucher	460/929	0.75
13	13-58	Douglas A. & Shirley J. Bucher	363/292	0.85
14	13-57	Carol S. Bishop	433/306	0.89
15	13-90	Coastal Forest Resources Co.	444/105	36.13
16	13-44	Nicholas Lee Henderson	421/85	1.75
17	13-45	Janet Lee Higginbotham	368/196	1.25
18	13-46.1	Douglas A. & Shirley J. Bucher	300/188	4.42
19	29-69.1	Donald L. II & Cshawn L. Smith	350/465	8.80
20	13-46	Carol Knapp Revocable Trust	437/796	0.70
21	13-84	Nathan L. Anderson	359/611	5.12
22	13-91	Coastal Forest Resources Co.	444/105	3.47
23	13-43	John R. & Johnna S. Harter	437/867	46.25
24	13-45.1	Faith Fellowship Ministries Church	398/491	2.58
25	29-68	Carol Knapp Revocable Trust	437/796	1.30
26	29-67	Carol Knapp Revocable Trust	437/796	1.33
27	29-67.1	Tully S. Vanwinkle	68/379	0.57
28	29-40	Faith Fellowship Ministries	477/796	0.19
29	29-66	Tully S. Vanwinkle	68/379	0.63
30	29-41	Faith Fellowship Ministries	477/796	0.45
31	29-65	Tully S. Vanwinkle	68/379	0.31
32	29-64	Tully S. Vanwinkle	68/379	0.59
33	29-39	Faith Fellowship Ministries	477/796	0.20
34	29-38	Faith Fellowship Ministries	477/796	0.20
35	29-36	Pearl Lynn Larrimore	403/430	0.81
36	29-42	Faith Fellowship Ministries	477/786	0.09
37	29-33	Faith Fellowship Ministries	477/796	0.15
38	29-32	David & Debra Lancaster	261/469	0.47
39	29-32	David & Debra Lancaster	333/167	1.50
40	28-48	Stanley J. Ashcraft, Jr. & Suzanna L. Miller	469/840	0.70
	28-41	Brenda Ellen Taylor & Patrick Wayne Glasscock	442/539	0.38
41		Jami Barnes	442/231	0.06
42	29-43 29-60	Pearl Lynn Larrimore	403/430	0.03
44	29-60	Pearl Lynn Larrimore	403/430	0.08
44	29-59	Jami Barnes	442/231	0.06
46	29-44	William Leccese	484/153	0.00
46	29-45	William Leccese	484/153	0.19
47	29-46	William Leccese	484/153	0.12
_	_	Rhonda Thomas	431/798	0.09
49	29-47.1	Sara Larrimore, et al	AP107/99	
50	29-30	Belinda Ann Gump	404/403	0.50
51	28-40	Thomas R. Yost, Sr., et al	361/125	0.17
52		Thomas R. & Billie Jo Yost	397/286	0.19
53		Stanley J. Ashcraft, Jr. & Suzanna L. Miller	469/840	0.15
54	_	Brenda Ellen Taylor & Patrick Wayne Glasscock	442/539	0.2
55		Brenda Ellen Taylor & Patrick Wayne Glasscock Brenda Ellen Taylor & Patrick Wayne Glasscock	442/559	0.23
56			442/736	0.2
57	-	Brenda Ellen Taylor & Patrick Wayne Glasscock		-
58		George Keck	71/258	0.50
59	_	Sara Larrimore, et al	AP107/99	-
60	28-31	Ricky L. & Amy F. Bassett	481/782	0.36
61	28-27	Daniel S. & Leah M. Brown	411/328	0.3

ID	TM-Par	Owner	Bk/Pg	Acres
63	28-33.1	Robin D. Stillwagoner	467/508	0.45
64	28-33.2	Thomas L. & Emily Marie Gifford	421/20	0.37
65	28-32.1	Benjamin J. Dotson	447/881	0.10
66	28-33	Benjamin J. Dotson	447/881	0.18
67	28-24.1	Joetta Cain	436/186	0.31
68	28-24	Benjamin J. Dotson	447/881	0.34
69	28-23	Cathy D. Brown	431/594	0.55
70	28-22	Justin D. Carter	452/12	1.23
71	28-21	Ronnie Robinson	392/14	1.48
72	28-20	Thelma L. Brideman	MS10/131	1.82
73	28-19	Ricky L. & Cindy S. Wade	420/441	2.07
74	28-18	Ronald S. Anderson	417/63	2.14
75	28-17.2	Darel L. & Joyce A. Ueltschy	424/365	1.33
76	28-17.1	Darel L. & Joyce A. Ueltschy	424/365	0.25
77	28-15	Nathan D. & Jacqueline Johnson	404/399	1.46
78	28-16	Nathan D. & Jacqueline Johnson	404/399	0.20
79	28-17	Sharyn D. Utt	360/348	0.49
80	28-15.1	Christopher David Thomas	365/112	0.35
81	28-14	Benjamin F. & Ruth Kocher	242/14	1.83
82	28-12	Benjamin F. Kocher	202/264	0.67
83	28-11	Howard D. & Clara Mae Bucher	285/483	1.62
84	28-44	David Lewis Anderson	242/483	
85	28-3	David Anderson, et al	WB57/511	
86	28-4	Valerie D. Piatt	423/422	
87	28-5	Alex M. Henderson	471/165	
88	28-2.1	Michael A. Briggs	454/625	
89	28-2.8	Michael A. Briggs	454/625	
90	28-2.2	Toy L. & Thelma Jean Tennant	219/111	
91	28-6	Toy L. & Thelma Jean Tennant	408/326	
92	28-2.7	Toy L. & Thelma Jean Tennant	228/265	
93	28-2.6	Phillip Bassett	440/61	
94	28-1	Bryan J. & Christina D. Lemasters	315/335	
95	28-46	David Lewis Anderson	WB57/511	
96	28-45	David Lewis Anderson	WB57/511	
97	28-47	David Lewis Anderson	WB57/511	
98	28-2.5	Robert L. Yoho	452/434	
99	28-2.4	Robert L. Yoho	452/434	
100	28-2.3	Michael A. Briggs	454/625	
101	28-2	Michael A. Briggs	454/625	
102	400470300000	Toy L. & Thelma Jean Tennant	253/20	
103		Daniel W. & Ruth A. Henderson	244/111	30.95
104		Michael Paul & Tamatha Lynn Melott	379/128	23.95
105		Jack E. & Constance D. Dakan	354/503	0.10
106		Jack E. & Constance D. Dakan	268/88	0.34
107		Linda M. Headley	385/209	85.5
108	_	Margaret Lancaster	333/440	39.39
109		Debra Key Fluharty, et al	368/559	35.00
110		Nancy B. Hatfield	474/48/1	449.4
111		Peter S. & Marietta A. Florea	420/915	42.00
112		Lloyd L. King	319/55	20.35
113		Valerie Preat	416/599	32.5
114		Valerie Preat	416/599	16.80
115		Valerie Preat	416/599	
110		James D. & Julie M. Highley	360/318	9.79
116	-	James D. Highley Jr.	472/167	41.0
116		John D. & Connie J. Morgan	417/944	40.0
117	_			
117 118	8-22		417/944	1 13.60
117 118 119	8-22	John D. & Connie J. Morgan	417/944 370/632	_
117 118 119 120	8 8-22 8 8-12 8 8-13.1	John D. & Connie J. Morgan William H. & Charlene M. Gore	370/632	20.2
117 118 119	8 8-22 8 8-12 9 8-13.1 1 8-11	John D. & Connie J. Morgan		13.60 20.2 13.50 38.7

	AN AND DESCRIPTION OF THE PARTY	
W	VDOT, Harri	sville, WV
		ELEVATION:
MINIMUM [DEGREE OF Submeter	ACCURACY:
SCALE:	1" = 2000'	
DRAWING	NO: Viewer U	nit 2H BHL MOD
FILE NO: 2	27-34-G-18	

DISTRICT: <u>Green</u> Antero SURFACE OWNER: Resources Corp.

WEST D STATE OF WEST VIRGINIA6 DEPARTMENT OF ENVIRONMENTAL PROTECTION OIL AND GAS DIVISION

DATE:	20 <u>23</u>
OPERATOR'S WELL NO.	Viewer Unit 2H

API WELL NO $- \frac{103}{\text{COUNTY}} - \frac{03590}{\text{PERMIT}}$ 47

			The state of the s		
WELL TYPE:			IQUID INJECTION ☐ STORAGE		E DISPOSAL SHALLOW
LOCATION: E	ELEVATION: _A	As-Built 1,211'	_ WATERSHED:	Fishing Creek	QU.

QUADRANGLE: Pine Grove COUNTY: 15/2023

STATE

ACREAGE:	58.1
 1000	- 4 0 5

OUT 110E OTHER	
ROYALTY OWNER: James Allen Sell	LEASE NO: ACREAGE: 58.1
	\square FRACTURE OR STIMULATE \square PLUG OFF OLD FORMATIO

☐ PERFORATE NEW FORMATION	X OTHER PHYSIC	CAL CHANGE IN WELL	(SPECIFY) BHL	MOD	7,500' TVD
DILLO AND ADANDON TO EAN O	LIT AND DEDILIG	TARGET FORMATION	Marcellus Shale	FSTIMATED DEPTH:	25,000' MD

☐ PLUG AND ABANDON ☐ CLEAN OUT AND REPLUG		TARGET FORMAT	ION: Marcellus Shale_ ESTIMATED DEFTTI. 23,000 ME
WELL OPERAT	OR: Antero Resources Corporation	DESIGNATED AG	SENT: Kevin Ellis
ADDRESS:	1615 Wynkoop Street	ADDRESS:	535 White Oaks Blvd.
Denver, CO 80202			Bridgeport, WV 26330