

west virginia department of environmental protection

Office of Oil and Gas 601 57th Street, S.E. Charleston, WV 25304 (304) 926-0450 fax: (304) 926-0452

Harold D. Ward, Cabinet Secretary

Wednesday, October 4, 2023 WELL WORK PERMIT Horizontal 6A / New Drill

ANTERO RESOURCES CORPORATION 1615 WYNKOOP STREET

DENVER, CO 80202

Re: Permit approval for Jiffy 1H 47-103-03615-00-00

This well work permit is evidence of permission granted to perform the specified well work at the location described on the attached pages and located on the attached plat, subject to the provisions of Chapter 22 of the West Virginia Code of 1931, as amended, and all rules and regulations promulgated thereunder, and to any additional specific conditions and provisions outlined in the pages attached hereto. Notification shall be given by the operator to the Oil and Gas Inspector at least 24 hours prior to the construction of roads, locations, and/or pits for any permitted work. In addition, the well operator shall notify the same inspector 24 hours before any actual well work is commenced and prior to running and cementing casing. Spills or emergency discharges must be promptly reported by the operator to 1-800-642-3074 and to the Oil and Gas Inspector.

Please be advised that form WR-35, Well Operators Report of Well Work is to be submitted to this office within 90 days of completion of permitted well work, as should form WR-34 Discharge Monitoring Report within 30 days of discharge of pits, if applicable. Failure to abide by all statutory and regulatory provisions governing all duties and operations hereunder may result in suspension or revocation of this permit and, in addition, may result in civil and/or criminal penalties being imposed upon the operators.

Per 35 CSR 4-5.2.g this permit will expire in two (2) years from the issue date unless permitted well work is commenced. If there are any questions, please feel free to contact me at (304) 926-0450.

James A. Martin

Chief

Operator's Well Number; Jiffy 1H

Farm Name: Kenne

Kenneth E & Vicky A VanDyne

U.S. WELL NUMBER: 47-103-03615-00-00

Horizontal 6A New Drill Date Issued: 10/4/2023

API N	lum	be	r: _							-
_ .	4	7	4	0	3	0	3	S	1	5

PERMIT CONDITIONS

West Virginia Code § 22-6A-8(d) allows the Office of Oil and Gas to place specific conditions upon this permit. Permit conditions have the same effect as law. <u>Failure to adhere to the specified permit conditions may result in enforcement action.</u>

- This proposed activity may require permit coverage from the United States Army Corps of Engineers (USACE).
 Through this permit, you are hereby being advised to consult with USACE regarding this proposed activity.
- 2. If the operator encounters an unanticipated void, or an anticipated void at an unanticipated depth, the operator shall notify the inspector within 24 hours. Modifications to the casing program may be necessary to comply with W. Va. Code § 22-6A-5a (12), which requires drilling to a minimum depth of thirty feet below the bottom of the void, and installing a minimum of twenty (20) feet of casing. Under no circumstance should the operator drill more than one hundred (100) feet below the bottom of the void or install less than twenty (20) feet of casing below the bottom of the void.
- 3. When compacting fills, each lift before compaction shall not be more than 12 inches in height, and the moisture content of the fill material shall be within limits as determined by the Standard Proctor Density test of the actual soils used in specific engineered fill, ASTM D698, Standard Test Method for Laboratory Compaction Characteristics of Soil Using Standard Effort, to achieve 95 % compaction of the optimum density. Each lift shall be tested for compaction, with a minimum of two tests per lift per acre of fill. All test results shall be maintained on site and available for review.
- 4. Operator shall install signage per § 22-6A-8g (6) (B) at all source water locations included in their approved water management plan within 24 hours of water management plan activation.
- 5. Oil and gas water supply wells will be registered with the Office of Oil and Gas and all such wells will be constructed and plugged in accordance with the standards of the Bureau for Public Health set forth in its Legislative rule entitled Water Well Regulations, 64 C.S.R. 19. Operator is to contact the Bureau of Public Health regarding permit requirements. In lieu of plugging, the operator may transfer the well to the surface owner upon agreement of the parties. All drinking water wells within fifteen hundred feet of the water supply well shall be flow tested by the operator upon request of the drinking well owner prior to operating the water supply well.
- 6. Pursuant to the requirements pertaining to the sampling of domestic water supply wells/springs the operator shall, no later than thirty (30) days after receipt of analytical data provide a written copy to the Chief and any of the users who may have requested such analyses.
- 7. Notification shall be given by the operator to the Oil and Gas Inspector at least 24 hours prior to the construction of roads, locations and/or pits for any permitted work. In addition, the well operator shall notify the same inspector 24 hours before any actual well work is commenced and prior to running and cementing casing. Also, 24 hours prior to the initiation of the completion process the operator shall notify the Chief or his designee.
- During the completion process the operator shall monitor annular pressures and report any anomaly noticed to the chief
 or his designee immediately.
- 9. If any explosion or other accident causing loss of life or serious personal injury occurs in or about a well or well work on a well, the well operator or its contractor shall give notice, stating the particulars of the explosion or accident, to the oil and gas inspector and the Chief, within 24 hours of said accident.
- 10. During the casing and cementing process, in the event cement does not return to the surface, the oil and gas inspector shall be notified within 24 hours.
- 11. The operator shall provide to the Office of Oil and Gas the dates of each of the following within 30 days of their occurrence: completion of construction of the well pad, commencement of drilling, cessation of drilling, completion of any other permitted well work, and completion of the well. Such notice shall be provided by sending an email to DEPOOGNotify@wv.gov.



west virginia department of environmental protection

Office of Oil and Gas 601 57th Street, S.E. Charleston, WV 25304 (304) 926-0450 Fax: (304) 926-0452 Harold D. Ward, Cabinet Secretary dep.wv.gov

ORDER ISSUED UNDER WEST VIRGINIA CODE, CHAPTER 22, ARTICLE 6A

TO:

Antero Resources Corporation

1615 Wynkoop Street Denver, CO 80202 DATE: April 25, 2022 ORDER NO.: 2022-W-6

INTRODUCTION

This Order (hereinafter "Order") is issued by the Office of Oil and Gas (hereinafter "OOG"), by and through its Chief, pursuant to the authority of W. Va. Code §§ 22-1-1, 22-6-1 and 22-6A-1 et seq. to Antero Resources Corporation (hereinafter "Antero" or "Operator"), collectively the "Parties."

FINDINGS OF THE CHIEF

In support of this Order, the Chief hereby finds the following:

- 1. OOG, an office within the West Virginia Department of Environmental Protection, is the agency with the duty and authority to execute and enforce W. Va. Code §22-6-1 and §22-6A-1 et seq., and the rules and regulations promulgated thereunder.
- 2. Antero is a "person" as defined by W. Va. Code §22-6-1(n), with a corporate address as 1615 Wynkoop Street, Denver, CO 80202.
- On March 30, 2022, Antero submitted a well work permit application identified as API# 47-103-03498. The well is located on the Cedar Pad in the Green District of Wetzel County, West Virginia.
- 4. On March 30, 2022, Antero requested a waiver for Wetlands B, R, S and T as outlined in Attachment 1, from well location restriction requirements in W. Va. Code §22-6A-12(b) for the well work permit application identified as API# 47-103-03498.

CONCLUSIONS OF LAW

- 1. West Virginia Code §22-1-6(d) requires, in part, that "in addition to other powers, duties and responsibilities granted and assigned to the secretary by this chapter, the secretary is authorized and empowered to...(3) Enter private lands to make surveys and inspections for environmental protection purposes; to investigate for violations of statutes or rules which the Office of Oil and Gas is charged with enforcing; to serve and execute warrants and processes; to make arrests; issue orders, which for the purposes of this chapter include consent agreements; and to otherwise enforce the statutes or rules which the Office of Oil and Gas is charged with enforcing."
- 2. West Virginia Code §22-6A-2(a)(6) requires, in part, that "Concomitant with the broad powers to condition the issuance of well work permits, the secretary should also have broad authority to waive certain minimum requirements of this article when, in his or her discretion, such waiver is appropriate: *Provided*, That the secretary shall submit a written report of the number of waivers granted to the Legislature commencing January 1, 2013, and each year thereafter."
- 3. West Virginia Code §22-6A-12(b) requires, in part, that "no well pad may be prepared or well drilled within one hundred feet measured horizontally from any perennial stream, natural or artificial lake, pond or reservoir, or a wetland, or within three hundred feet of a naturally reproducing trout stream. No well pad may be located within one thousand feet of a surface or ground water intake of a public water supply. The distance from the public water supply as identified by the Office of Oil and Gas shall be measured as follows: (1) For a surface water intake on a lake or reservoir, the distance shall be measured from the boundary of the lake or reservoir. (2) For a surface water intake on a flowing stream, the distance shall be measured from a semicircular radius extending upstream of the surface water intake. (3) For a groundwater source, the distance shall be measured from the wellhead or spring. The Office of Oil and Gas may, in its discretion, waive these distance restrictions upon submission of a plan identifying sufficient measures, facilities or practices to be employed during well site construction, drilling and operations to protect the waters of the state. A waiver, if granted, shall impose any permit conditions as the secretary considers necessary."

ORDER

West Virginia Code §22-6A-12(b) requires, in part, that "no well pad may be prepared or well drilled within one hundred feet measured horizontally from any perennial stream, natural or artificial lake, pond or reservoir, or a wetland. The Office of Oil and Gas grants the request for a waiver for Wetlands B, R, S and T from well location restriction requirements in W. Va. Code §22-6A-12(b) for the well work permit application identified as API# 47-103-03498. The Office of Oil and Gas hereby **ORDERS** that Antero shall meet the following site construction and operational requirements for the Cedar Well Pad:

- a. A berm shall be constructed around the perimeter of the pad to contain any potential spills and storm water runoff. Berm is to be at least twenty-four inches (24") in height;
- b. Erosion control blankets shall be installed on all slopes and down gradient locations of the pad as erosion and sediment controlling BMPs;
- c. Wetlands B, R, S and T shall be protected by two rows of forty-two inch (42") SMARTFence. This along with temporary and permanent vegetative cover will prevent sediment from reaching the wetlands
- d. Disturbed areas not used for operations shall be seeded and mulched per the seeding tables in the WVDEP-OOG Erosion and Sediment Control Manual;
- e. Drill cuttings and associated drilling mud shall be disposed of in a permitted landfill;
- f. Waste generated by the flowback treatment systems shall be sent to offsite disposal at a permitted landfill;
- g. Weekly site inspections shall be conducted to monitor and maintain the integrity of the BMP storm water controls;
- h. Weekly storm water and spill prevention inspections shall be conducted focusing on storm water and spill prevention BMPs and maintenance of these BMPs;
- i. Inspections of the storm water and spill prevention measures shall be conducted after any major storm event defined as a half inch (½") rain within any twenty-four (24) hour period;
- j. Pad inspections shall be conducted no less than once a week to identify and mitigate potential deficiencies;
- k. All records from inspections shall be maintained on site for the life of the project and be available upon request.

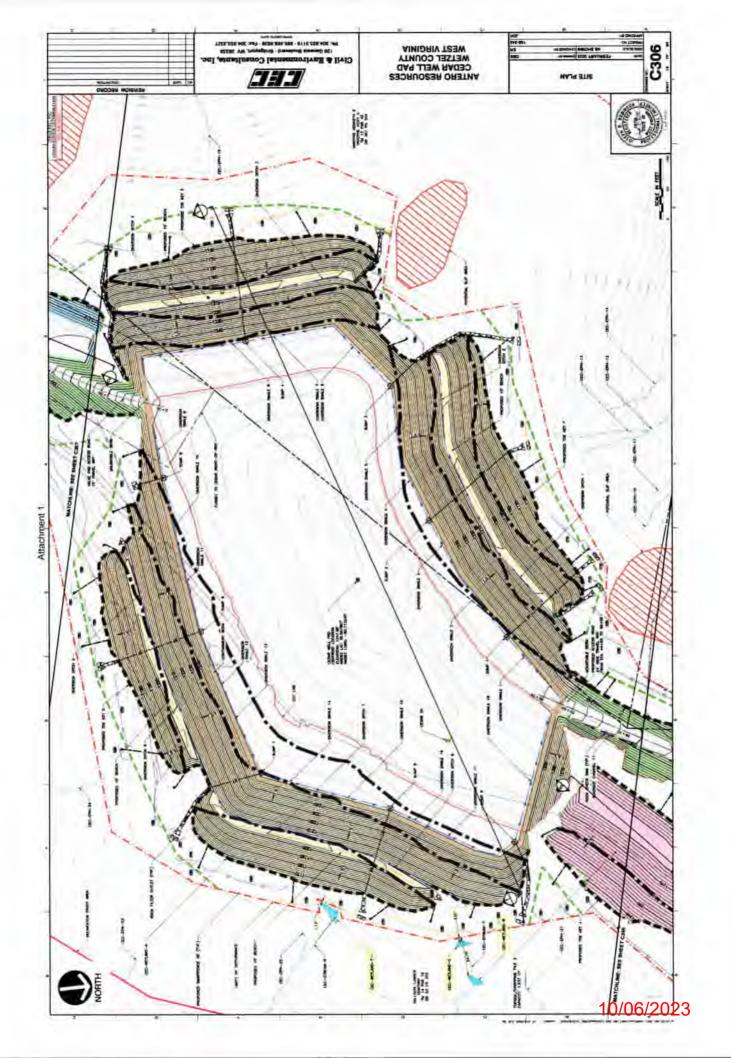
Thus ORDERED, the 25th day of April 2022.

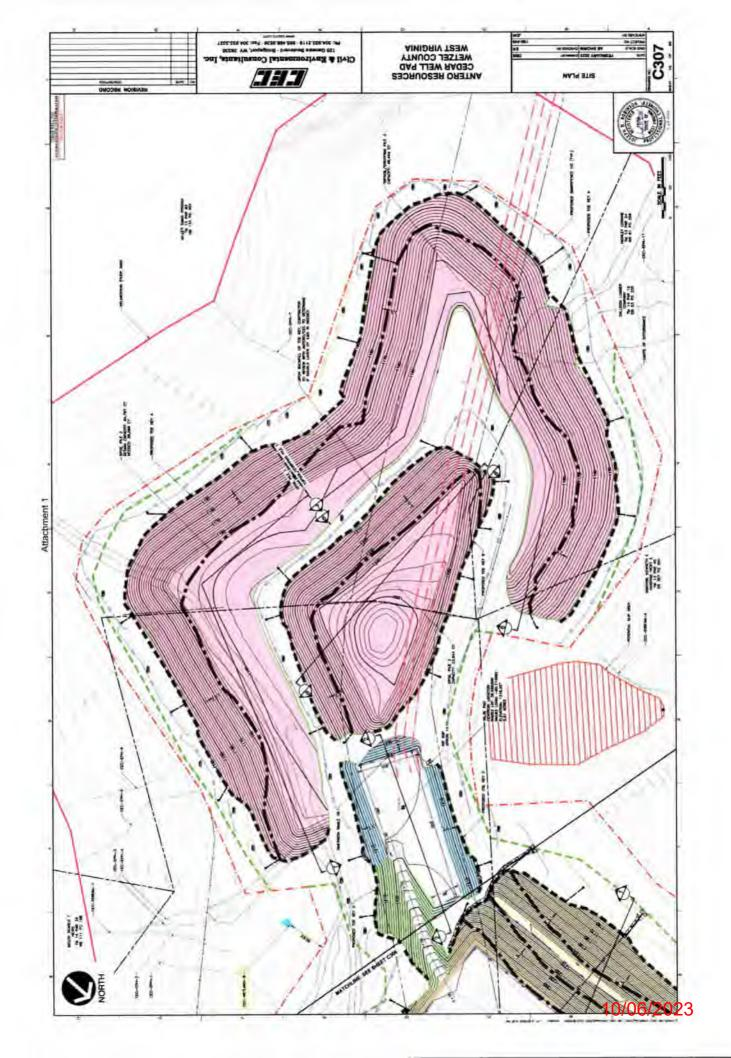
IN THE NAME OF THE STATE OF WEST VIRGINIA:

OFFICE OF OIL AND GAS DEPARTMENT OF ENVIRONMENTAL PROTECTION STATE OF WEST VIRGINIA

Bv:

JAMES A. MARTIN, CHIEF





4710303615

API NO. 47- 103

OPERATOR WELL NO. Jiffy Unit 1H

Well Pad Name: Cedar Pad

STATE OF WEST VIRGINIA DEPARTMENT OF ENVIRONMENTAL PROTECTION, OFFICE OF OIL AND GAS WELL WORK PERMIT APPLICATION

1) Well Operator:	Antero Resou	rces Corpora	494507062	103 - Wetze	Green	Pine Grove 7.5'
			Operator ID	County	District	Quadrangle
2) Operator's Wel	Number: Jiffy	Unit 1H	Well P	ad Name: Ceda	r Pad	
3) Farm Name/Su	rface Owner: Ke	nneth E. & Vicky A. V	andyne Public Re	oad Access: CR	52	
4) Elevation, curre	ent ground: 1	276' El	evation, propose	d post-constructi	on: 1248	
) Gas X	Oil	Un	derground Storag	ge	
(b)If Gas Shall Horiz		Deep	-		
6) Existing Pad: Y						
7) Proposed Targe	et Formation(s),			s and Expected Proceed Proceed Proceed Processure 2		
8) Proposed Total	Vertical Depth:	7600' TVD				
9) Formation at To	otal Vertical De	oth: Marcellus	3			
10) Proposed Tota	al Measured Dep	th: 10000' M	D			
11) Proposed Hor	izontal Leg Len	gth: 500' *O	pen to modifica	ition at a later da	ate	
12) Approximate	Fresh Water Str	ata Depths:	612'			
13) Method to De	termine Fresh W	ater Depths:	47103308970000 Offset	well records. Depths have	been adjusted	according to surface elevation
14) Approximate		S. 10 E. 20				
15) Approximate	Coal Seam Dept	hs: 1010'				
16) Approximate	Depth to Possib	e Void (coal m	ine, karst, other)	None Anticipa	ted	
17) Does Propose directly overlying			ms Yes	No	x	
(a) If Yes, provide	de Mine Info:	Name:				RECEIVED GBS
7.6		Depth:			18.	-000
		Seam:				SEP 1 8 LULS
		Owner:				The same of the sa
					c	MA Debaumanra

Page 1 of 3

5m'/m/ 10/06/2023 WW-6B (04/15) API NO. 47- 103

OPERATOR WELL NO. JIFFY UNIT 1H Well Pad Name: Cedar Pad

18)

CASING AND TUBING PROGRAM

TYPE	Size (in)	New or Used	Grade	Weight per ft. (lb/ft)	FOOTAGE: For Drilling (ft)	INTERVALS: Left in Well (ft)	CEMENT: Fill-up (Cu. Ft.)/CTS
Conductor	20"	New	J-55	94#	100'	100'	CTS, 96 Cu. Ft.
Fresh Water	13-3/8"	New	J-55	54.5#	662'	662'	CTS, 690 Cu. Ft.
Coal	9-5/8"	New	J-55	36#	3450'	3450'	CTS, 1405 Cu. Ft.
Intermediate							
Production	5-1/2"	New	P110-ICY	23#	10000'	10000'	CTS, 1592 Cu. Ft.
Tubing	2-3/8"	New	N-80	4.7#	1		
Liners						11	

TYPE	Size (in)	Wellbore Diameter (in)	Wall Thickness (in)	Burst Pressure (psi)	Anticipated Max. Internal Pressure (psi)	Cement Type	Cement Yield (cu. fl./k)
Conductor	20"	24"	0.375"	2250	50	Class A/L	~1.18
Fresh Water	13-3/8"	17-1/2"	0.38"	2730	1000	Class A/L	~1.18
Coal	9-5/8"	12-1/4"	0.352"	3520	1500	Class A/L	~1.18
Intermediate							
Production	5-1/2"	8-3/4" & 8-1/2"	0.415"	14,360	2500	Class G/H	~1.8
Tubing	2-3/8"	4.778"	0.19"	11,200			
Liners							

		PACKERS	Office of Oil and Gas
Kind:	N/A		SET Department of Environmental Projection
Sizes:	N/A		Environmental
Depths Set:	N/A		

Page 2 of 3

WW-68 (10/14) API NO. 47- 103

OPERATOR WELL NO. JIMY UNIT 1H

Well Pad Name: Codar Pad

19) Describe proposed well work, including the drilling and plugging back of any pilot hole:

Drill a new horizontal shallow well into the Marcellus Shale.

*Antero will be air drilling the fresh water string which makes it difficult to determine when fresh water is encountered. Therefore, we have built in a buffer for the casing setting depth which helps to ensure that all fresh water zones are covered.

20) Describe fracturing/stimulating methods in detail, including anticipated max pressure and max rate:

Antero plans to pump Slickwater into the Marcellus Shale formation in order to ready the well for production. The fluid will be comprised of approximately 99 percent water and sand, with less than 1 percent special-purpose additives as shown in the attached "List of Anticipated Additives Used for Fracturing or Stimulating Well."

Anticipated Max Pressure - 9300 lbs Anticipated Max Rate - 80 bpm

- 21) Total Area to be disturbed, including roads, stockpile area, pits, etc., (acres): 71.85 acres
- 22) Area to be disturbed for well pad only, less access road (acres): 18.45 acres

23) Describe centralizer placement for each casing string:

Conductor: no centralizers

Surface Casing: one centralizer 10' above the float shoe, one on the insert float collar and one every 4th joint spaced up the hole

Intermediate Casing: one centralizer above float joint, one centralizer 5' above float collar and one every 4th collar to surface. RECEIVED Production Casing: one centralizer at shoe joint and one every 3 joints to top of cement in intermediate casing.

24) Describe all cement additives associated with each cement type:

Conductor: no additives, Class A/L cement.

Surface: Class A/L cement with 2-3% calcium chloride and 1/4 lb of flake Intermediate: Class A/L cement with 1/4 lb of flake, 5 gallons of clay treat

Production: Lead cement- 50/50 Class H/Poz + 1.5% salt + 1% C-45 + 0.5% C-16a + 0.2% C-1Z + 0.45% C-20 + 0.05% C-51
Production: Tail cement- Class G/H + 45 PPS Calcium Carbonate + 1.0% FL-160 + 0.2% ACGB-47 + 0.05% ACSA-51 + 0.2% ACR-20

25) Proposed borehole conditioning procedures:

Conductor, blowhole clean with air, run casing, 10 bbls fresh water.

Surface: blowhole clean with air, trip to conductor shoe, trip to bottom, blowhole clean with air, trip out, run casing, circulate pipe capacity + 40 bbls fresh water followed by 25 bbls bentonite mud, 10 bbls fresh water spacer.

Intermediate: blowhole clean with air, trip to surface casing shoe, trip to bottom, blowhole clean with air, trip out, run casing, circulate 40 bbls brine water followed by 10 bbls fresh water and 25 bbls bentonite mud, pump 10 bbls fresh water.

Production: circulate with 14 lb/gal NaCl mud, trip to middle of lateral, circulate, pump high viscosity sweep, trip to base of curve, pump high viscosity sweep, trip to top of curve, trip to bottom, circulate, pump high viscosity sweep, trip out, run casing, circulate 10 bbls fresh water, pump 48 bbls barite pill, pump 10 bbls fresh water followed by 48 bbls mud flush and 10 bbls water.

*Note: Attach additional sheets as needed.

10/06/20232-73

Page 3 of 3

Environmental Prince

0 Proposed gas well * Existing Well, as noted Digitized Well, as noted **GRID NORTH** The orientation of this survey is Grid North, and its coordinate base is the West Virginia Coordinate System of 1927, North Zone 500' Buffer -RECEIVED Office of Oil and Gas SEP 1 8 2023 MA Debaument of Environmental Protection Bridgeport Office Phone: (304) 848-5035 172 Thompson Drive Bridgeport, WV 26330 Fax: (304) 848-5037 DRAWN BY J. Smith PARTY CHIEF C. Lynch 2000 1000 PREPARED: August 17, 2023 RESEARCH: J. Miller 232-34-G-23 SURVEYED Dec. 2016 PROJECT NO: Scale: 1 inch = 1000 feet Jiffy 1H Short AOR DRAWING NO: C.L., K.M. Sheet 1 of 1 FIELD CREW.

August 21, 2023

West Virginia Office of Oil and Gas Attn: Taylor Brewer 601 57th St SE Charleston, WV 25304

RE: Request for Variance - Class L Cement Midas Unit 1H, Wilma Unit 1H, Gowland Unit 1H, Jiffy Unit 1H, Gunto Unit 1H-2H Wetzel County, WV

Mr. Brewer:

Pursuant to 35CSR8 Section 9.2.h.8, Antero Resources Corporation ("Antero") would like to implement the variance to allow Class L Cement in place of Class A cement relating to the construction of the following horizontal wells (Midas Unit 1H, Wilma Unit 1H, Gowland Unit 1H, Jiffy Unit 1H, Gunto Unit 1H-2H) on the Cedar pad.

Antero only plans to use this method if Class A cement is not available to be use due to supply issues. Please see Order No 2022-14 attached.

If you have any questions or need further information, please feel free to contact Mallory Turco, Permitting Manager, at (303) 357-7182 or email at mturco@anteroresources.com.

Sincerely,

Stefan Gaspar **Permitting Agent**

Antero Resources Corporation

RECEIVED GAS Office of Oil and GAS MN Debsitweii; ni

Environmental protection



west virginia department of environmental protection

Office of Oil and Gas 601 57th Street, SE Charleston, WV 25304 Phone (304) 925-0450 Harold D. Ward, Cabinet Secretary dep.wv.gov

BEFORE THE OFFICE OF OIL AND GAS DEPARTMENT OF ENVIRONMENTAL PROTECTION STATE OF WEST VIRGINIA

IN THE MATTER OF A VARIANCE FROM LEGISLATIVE RULE 35CSR4 SECTION 11.5 AND LEGISLATIVE RULE) ORDER NO. 2022	2-14
35CSR8 SECTION 9.2.h.8., RELATING TO THE CEMENTING OF OIL AND GAS WELLS)))	RECEIVED Office of Oil and Gas
		SEP 1 8 2023
REPORT OF TH	e office	WV Department of WV Department (Note that the WV)

In response to industry requests, the West Virginia Department of Environmental Protection, Office of Oil and Gas has reviewed the proposed use of American Petroleum Institute (API) Class L cement to be used in place of API Class A cement for well construction.

FINDINGS OF FACT

- On July 14, 2022, Northeast Natural Energy (NNE) submitted a variance request from Legislative Rule 35CSR8 Section 9.2.h.8., for the use of API Class L cement in place of API Class A cement, relating to the construction of horizontal wells.
- Laboratory analysis submitted by NNE on July 14, 2022, indicates API Class L cement is comparable to API Class A cement and thereby satisfies the requirements of the West Virginia Code.
- 3. Contemporaneously, the Chief of the Office of Oil and Gas also chose to consider a variance to Legislative Rule 35CSR4 Section 11.5., for the use of API Class L cement in place of API Class A cement, relating to the construction of vertical wells.

Promoting a healthy environment

4. On August 18, 2022, the Office of Oil and Gas provided public notice of acceptance of public comments on the variance consideration. During the 20-day public comment period, no comments were received.

CONCLUSIONS OF LAW

Pursuant to Article 6 and Article 6A, Chapter 22 of the Code of West Virginia, the Office of Oil and Gas has jurisdiction over the subject matter, and the persons interested therein, and jurisdiction to promulgate the hereinafter prescribed Order.

Pursuant to Legislative Rule 35CSR4, Section 18 and Legislative Rule 35CSR8, Section 14, the Chief of the Office of Oil and Gas may grant a variance from any requirement of these rules.

ORDER

It is ordered that the Class L cement product approved and monogramed by API is approved for use in place of API Class A cement for well construction subject to the provisions of Legislative Rule 35CSR4 and Legislative Rule 35CSR8.

Dated this, the 13th day of September, 2022.

IN THE NAME OF THE STATE OF WEST VIRGINIA

OFFICE OF OIL AND GAS DEPARTMENT OF ENVIRONMENTAL PROTECTION OF THE STATE OF WEST VIRGINIA

James Martin, Chief Office of Oil and Gas

Office of Oil and Gas SEP 18 2023 MA Debaumeur or Environmental Protection

RECEIVED

WW-9 (4/16)

API Number 47 - 103 Operator's Well No. Jiny Unit 14

STATE OF WEST VIRGINIA DEPARTMENT OF ENVIRONMENTAL PROTECTION OFFICE OF OIL AND GAS

FLUIDS/ CUTTINGS DISPOSAL & RECLAMATION PLAN

Operator Name Antero Resources Corporation	OP Code 494507062
Watershed (HUC 10) Fishing Creek	Quadrangle Pine Grove 7.5'
Do you anticipate using more than 5,000 bbls of w Will a pit be used? Yes No V	ater to complete the proposed well work? Yes 🗸 No
If so, please describe anticipated pit waste Will a synthetic liner be used in the pit?	
Reuse (at API Number Off Site Disposal (Support Control of Control	(UIC Permit Number *UIC Permit # will be provided on Form WR-34) Future permitted well locations when applicable. API# will be provided on Form WR-34) ply form WW-9 for disposal location) (Meadowfill Landfill Permit #SWF-1032-98) Northwestern Landfill Permit #SWF-1025/ WY0109410 Wetzel County Landfill (Permit #SWF-1021)
	Yes, fluids stored in tanks, cuttings removed offsite and taken to landfill.
Drilling medium anticipated for this well (vertical	
-If oil based, what type? Synthetic, petro	
Additives to be used in drilling medium? Please	See Attachment
Drill cuttings disposal method? Leave in pit, land	fill, removed offsite, etc. Dril cuttings stored in tanks, removed offsite and taken to landfill.
-If left in pit and plan to solidify what me	dium will be used? (cement, lime, sawdust) N/A.
-Landfill or offsite name/permit number?	Meacowfill Landfill (Permit #SWF-1032-98), Northwestern Landfill (Permit # SWF-1025/WV0109410) Wetzel County Landfill (Permit #SWF-1021)
Permittee shall provide written notice to the Office West Virginia solid waste facility. The notice shall where it was properly disposed.	e of Oil and Gas of any load of drill cuttings or associated waste rejected at any l be provided within 24 hours of rejection and the permittee shall also disclose
on August 1, 2005, by the Office of Oil and Gas o provisions of the permit are enforceable by law. law or regulation can lead to enforcement action. I certify under penalty of law that 1 ha application form and all attachments thereto ar obtaining the information, 1 believe that the informatios for submitting false information, including Company Official Signature Gretchen	ohler of Oil and Oil A
Company Official (Typed Name) Gretchen Kohle	SEP 10
Company Official Title Director Environmental & I	Regulatory Compliance WV Department of Environmental Protocolo
Subscribed and sworn before me this 20th	day of August , 2023
Stefan Gaspar	Notary Public
My commission expires Novembe	Notary Public STEFAN GASPAR NOTARY PUBLIC STATE OF COLORADO NOTARY ID 20224043868 MY COMMISSION EXPIRES NOVEMER 15, 202

Operator's Well No. Jiffy Unit 1H

	t: Acres Disturbed 71.85 a	cres Prevegetation pl	1
Lime 2-4	Tons/acre or to correct to pl	6.5	
Fertilizer type Hay or st	raw or Wood Fiber (will be used	where needed)	
Fertilizer amount 500	1	bs/acre	
Mulch 2-3	Tons	lagra	
Access Road (30)	35 acres) + Valve Pad Access Road (0.65 + Spoil 3 (3.28 acres) + Spoil 4 (2.22 acr	acres) + Well Pad (18.45 acres) + Valve Pad (1.45 acres) + Topsoil/Stripping 11(1.37 acres) + Topsoil/Strip g 3 (6.21 acres) = 71.85 acres	cres) + Spoil 1 (1.24 acres) + roing 2 (2.04 acres) + Topsoil/
Temp	orary	Perma	anent
Seed Type	lbs/acre	Seed Type	1bs/acre
Annual Ryegrass	40	Crownvetch	10-15
Field Bromegrass	40	Tall Fescue	30
See attached Table IV-3 for additional	seed type (Cedar Pad Design)	See attached Table IV-4A for addition	al seed type (Cedar Pad Design
*or type of grass seed reque Attach: Maps(s) of road, location, pit and provided). If water from the pit vacreage, of the land application a	d proposed area for land applicable land application.	*or type of grass seed required iteation (unless engineered plans includimensions (L x W x D) of the pit, an	ested by surface owner
*or type of grass seed reque Attach: Maps(s) of road, location, pit and provided). If water from the pit va acreage, of the land application a	d proposed area for land applicable land application.	*or type of grass seed requirection (unless engineered plans inclu	ested by surface owner
*or type of grass seed reque Attach: Maps(s) of road, location, pit and	d proposed area for land applicable land application.	*or type of grass seed required to the second section (unless engineered plans including the second	ested by surface owner
*or type of grass seed requential Attach: Maps(s) of road, location, pit and provided). If water from the pit vacreage, of the land application a Photocopied section of involved	d proposed area for land appl will be land applied, include darea. 7.5' topographic sheet.	*or type of grass seed required to the second section (unless engineered plans including the second	ested by surface owner ading this info have been d dimensions (L x W), and
*or type of grass seed requential Attach: Maps(s) of road, location, pit and provided). If water from the pit vacreage, of the land application a Photocopied section of involved	d proposed area for land appl will be land applied, include darea. 7.5' topographic sheet.	*or type of grass seed required to the second section (unless engineered plans including the second	ested by surface owner ading this info have been d dimensions (L x W), and

Form WW-9 Additives Attachment

SURFACE INTERVAL

- 1. Fresh Water
- 2. Soap -Foamer AC
- 3. Air

INTERMEDIATE INTERVAL

STIFF FOAM RECIPE:

- 1) 1 ppb Soda Ash / Sodium Carbonate-Alkalinity Control Agent
- 2) 1 ppb Conqor 404 (11.76 ppg) / Corrosion Inhibitor
- 3) 4 ppb KLA-Gard (9.17 ppg) / Amine Acid Complex-Shale Stabilizer
- 4) 1ppb Mil Pac R / Sodium Carboxymethylcellulose-Filtration Control Agent
- 5) 12 ppb KCL / Potassium Chloride-inorganic Salt
- 6) Fresh Water 80 bbls
- 7) Air

PRODUCTION INTERVAL

- 1. Alpha 1655
 - Salt Inhibitor
- 2. Mil-Carb

Calcium Carbonate

- 3. Cottonseed Hulls
 - Cellulose-Cottonseed Pellets LCM
- 4. Mil-Seal
 - Vegetable, Cotton & Cellulose-Based Fiber Blend LCM
- Clay-Trol
 - Amine Acid Complex Shale Stabilizer
- 6. Xan-Plex
 - Viscosifier For Water Based Muds
- 7. Mil-Pac (All Grades)
 - Sodium Carboxymethylcellulose Filtration Control Agent
- 8. New Drill
 - Anionic Polyacrylamide Copolymer Emulsion Shale Stabilizer
- 9. Caustic Soda
 - Sodium Hydroxide Alkalinity Control
- 10. Mil-Lime
 - Calcium Hydroxide Lime
- 11. LD-9
- Polyether Polyol Drilling Fluid Defoamer
- 12. Mil Mica
 - Hydro-Biotite Mica LCM

Office of Oil and Gas

SEP 1 8 2023

WV Dapartment of Environmental Protection

13. Escaid 110

Drilling Fluild Solvent - Aliphatic Hydrocarbon

14. Ligco

Highly Oxidized Leonardite - Filteration Control Agent

15. Super Sweep

Polypropylene - Hole Cleaning Agent

16. Sulfatrol K

Drilling Fluid Additive - Sulfonated Asphalt Residuum

17. Sodium Chloride, Anhydrous

Inorganic Salt

18. D-D

Drilling Detergent - Surfactant

19. Terra-Rate

Organic Surfactant Blend

20. W.O. Defoam

Alcohol-Based Defoamer

21. Perma-Lose HT

Fluid Loss Reducer For Water-Based Muds

22. Xan-Plex D

Polysaccharide Polymer - Drilling Fluid Viscosifier

23. Walnut Shells

Ground Cellulosic Material - Ground Walnut Shells - LCM

24. Mil-Graphite

Natural Graphite - LCM

25, Mil Bar

Barite - Weighting Agent

26. X-Cide 102

Biocide

27. Soda Ash

Sodium Carbonate - Alkalinity Control Agent

28. Clay Trol

Amine Acid complex - Shale Stabilizer

29. Sulfatrol

Sulfonated Asphalt - Shale Control Additive

30. Xanvis

Viscosifier For Water-Based Muds

31. Milstarch

Starch - Fluid Loss Reducer For Water Based Muds

32. Mil-Lube

Drilling Fluid Lubricant

RECEIVED
Office of Oil and Gab

SEP 1 8 2023

WV Department of Environmental Protection



911 Address 1934 McKimmie Ridge Rd. Reader, WV 26167

Well Site Safety Plan Antero Resources

Well Name: CEDAR UNIT 5V, MIDAS UNIT 1H, WILMA UNIT 1H, GOWLAND UNIT 1H, JIFFY UNIT 1H, GUNTO UNIT 1H-2H

Pad Location: CEDAR PAD

Wetzel County/Green District

GPS Coordinates:

Entrance - Lat 39.585290/Long -80.706670 (NAD83)

Pad Center - Lat 39.567788/Long -80.713115 (NAD83)

Driving Directions:

- From WV-20, turn east onto North Fork Road
- Immediately turn left onto CO-15/17 (N Fork Rd) and travel for 2.2 miles
- Turn left onto WV-17 (Barker Run Rd) and continue for 2.3 miles
- Turn left onto CO 17/1 (Morgan-Ashland Ridge Rd) and continue for 2.7 miles
- Turn left onto CO 52 (McKimmie Ridge Rd) and travel for 1.6 miles
- . The Cedar Lease Road will be on the left

Office of Oil and Gas

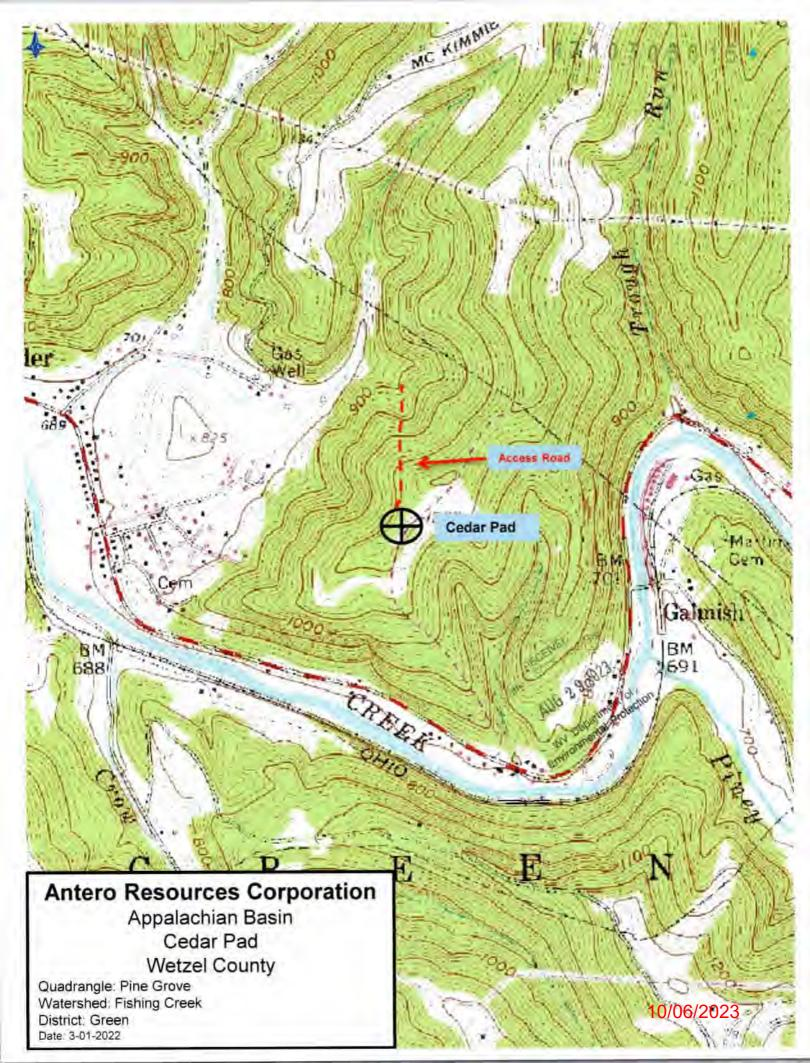
SEP 1 8 2023

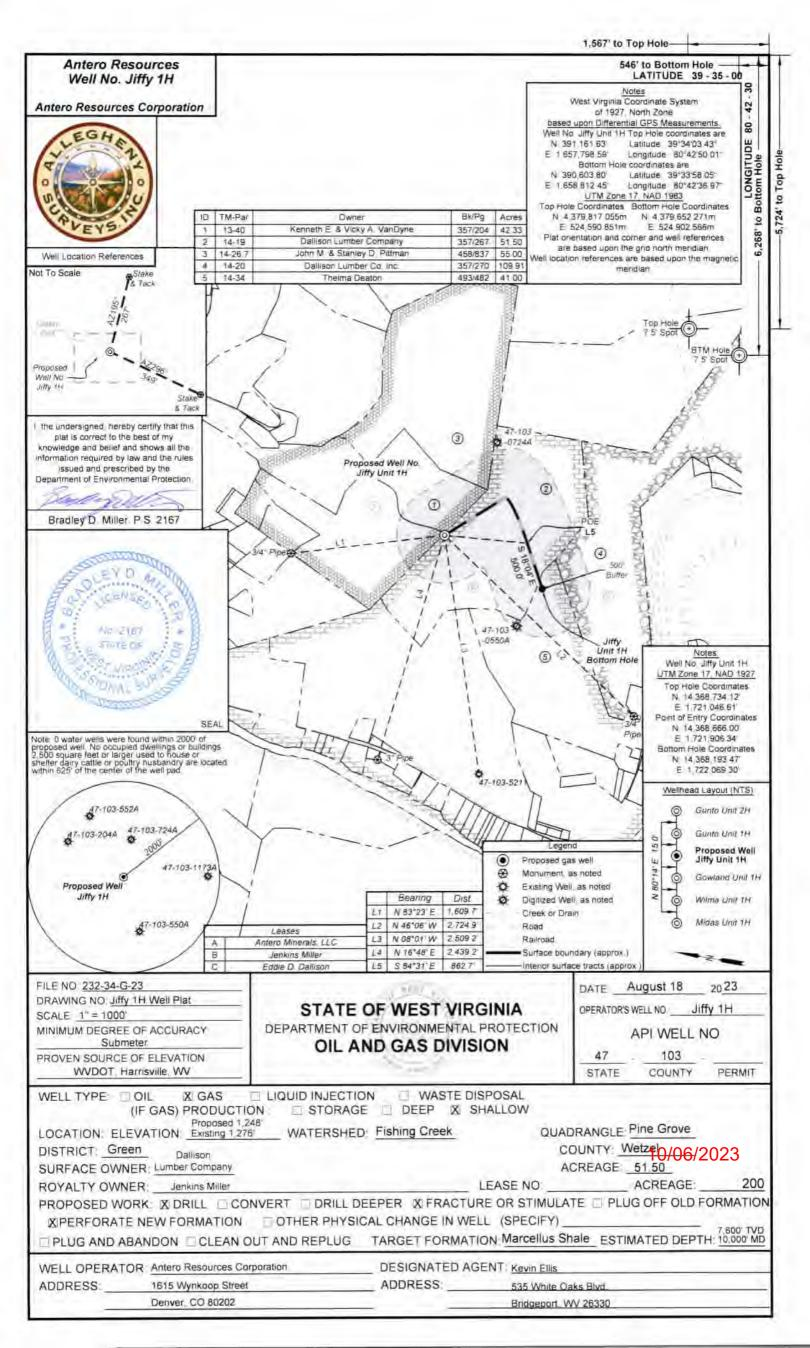
WV Department of Environmental Protection

EMERGENCY (24 HOUR) CONTACT 1-800-878-1373

1







Operator's	Well No.	Jiffy Unit 1H

INFORMATION SUPPLIED UNDER WEST VIRGINIA CODE Chapter 22, Article 6A, Section 5(a)(5) IN LIEU OF FILING LEASE(S) AND OTHER CONTINUING CONTRACT(S)

Under the oath required to make the verification on page 1 of this Notice and Application, 1 depose and say that I am the person who signed the Notice and Application for the Applicant, and that -

- (1) the tract of land is the same tract described in this Application, partly or wholly depicted in the accompanying plat, and described in the Construction and Reclamation Plan;
- (2) the parties and recordation data (if recorded) for lease(s) or other continuing contract(s) by which the Applicant claims the right to extract, produce or market the oil or gas are as follows:

Lease Name or				
Number	Grantor, Lessor, etc.	Grantee, Lessee, etc.	Royalty	Book/Page
Dijenkins Miller Lease				
	Jenkins Miller	Hope Natural Gas Company	1/8	0107/005 6
	Hope Natural Gas Company	Consolidated Gas Supply Corporation	Assignment	0233/0387
	Consolidated Gas Supply Corporation	Consolidated Gas Transmission Corporation	Assignment	066A/0069
	Consolidated Gas Transmission Corporation	Eastern States Oil & Gas Inc.	Assignment	076A/0232
	Eastern States Oil & Gas Inc.	Blazer Energy Corp.	Merger	0012/0253
	Blazer Energy Corp.	Eastern States Oil & Gas Inc.	Name Change	0012/0259
	Eastern States Olf & Gas Inc.	Equitable Production - Eastern States Inc.	Name Change	wvsos
	Equitable Production - Eastern States Inc.	Appalachian Natural Gas Trust	Assignment	079A/0244
	Appalachian Natural Gas Trust	EQT Production Company	Merger	0096/0505
	EQT Production Company	Antero Resources Corporation	Assignment	230A/0801

*Partial Assignments to Antero Resources Corporation include 100% rights to extract, produce and market the oil and gas from the Marcellus and any other formations completed with this well.

Acknowledgement of Possible Permitting/Approval In Addition to the Office of Oil and Gas

The permit applicant for the proposed well work addressed in this application hereby acknowledges the possibility of the need for permits and/or approvals from local, state, or federal entities in addition to the DEP, Office of Oil and Gas, including but not limited to the following:

- WV Division of Water and Waste Management
- WV Division of Natural Resources WV Division of Highways
- U.S. Army Corps of Engineers
- U.S. Fish and Wildlife Service
- County Floodplain Coordinator

The applicant further acknowledges that any Office of Oil and Gas permit in no way overrides, replaces, or nullifies the need for other permits/approvals that may be necessary and further affirms that all needed permits/approvals should be acquired from the appropriate authority before the affected activity is initiated.

Well Operator:	Antero Resources Corporation
Ву:	Tim Rady
lts:	Senior Vice President of Land

Page 1 of 1

August 17, 2023

West Virginia Department of Environmental Protection Chief, Office of Oil and Gas Attn: Mr. James Martin 601 57th Street SE Charleston, WV 25304

RE: Jiffy Unit 1H

Quadrangle: Pine Grove 7.5'

Wetzel County/Green District, West Virginia

Mr. Martin:

Antero Resources Corporation (Antero) is submitting the following application for a new well work permit for the Jiffy Unit 1H horizontal shallow well. As an authorized representative, I certify that Antero has the right to extract, produce or market the oil or gas for all leases through which the Jiffy Unit 1H horizontal lateral will drill through including any and all roads crossed under as identified on the attached survey plat.

Sincerely,

Kelsey Silipo Sr. Landman

Kelsefeslipe

Other AUG and case

Date of Notice Certification: 08/25/2023

STATE OF WEST VIRGINIA DEPARTMENT OF ENVIRONMENTAL PROTECTION, OFFICE OF OIL AND GAS **NOTICE CERTIFICATION**

API No. 47- 103

			Operator's	Well No	, Jiffy Unit 1H	
			Well Pad N	ame: C	Sedar Pad	
	ne provisions in West Virginia Code §	22-6A, the Operator has prov	vided the req	uired par	ties with the Notice Forms lis	ted
	tract of land as follows:		п:			
State:	West Virginia Wetzel	UTM NAD 83	Easting: Northing:	524590.85		
County: District:	Green	Public Road Acc	_	4379817.0 CR 52	moor	_
Quadrangle:	Pine Grove 7.5'	Generally used fa			. & Vicky A. Vandyne	_
Watershed:	Fishing Creek	Generally used it	ann name.	110111007	. w thing to turney no	_
prescribed by it has provide information real of giving the requirements Virginia Code	West Virginia Code § 22-6A-7(b), the secretary, shall be verified and sign the owners of the surface described and (c), se surface owner notice of entry to su of subsection (b), section sixteen of e § 22-6A-11(b), the applicant shall thave been completed by the applicant	hall contain the following info bed in subdivisions (1), (2) a ection sixteen of this article; (i rvey pursuant to subsection (f this article were waived in ender proof of and certify to t	ormation: (14 and (4), subs i) that the red (a), section to writing by	l) A certi- ection (b quirement en of thithe surface	fication from the operator that o), section ten of this article, t was deemed satisfied as a restricted six-a; or (iii) the noce owner; and Pursuant to W	t (i the sul tice Ves
that the Ope	West Virginia Code § 22-6A, the Operator has properly served the require ECK ALL THAT APPLY		his Notice C	ertificatio	OOG OFFICE USE	
☐ 1. NO	TICE OF SEISMIC ACTIVITY or	■ NOTICE NOT REQUIR SEISMIC ACTIVITY WAS			☐ RECEIVED/ NOT REQUIRED	
☐ 2. NO	TICE OF ENTRY FOR PLAT SURV	YEY or 🔳 NO PLAT SURV	EY WAS CO	ONDUCT	TED RECEIVED	
■ 3. NO	TICE OF INTENT TO DRILL or	NOTICE NOT REQUIRED NOTICE OF ENTRY FOR WAS CONDUCTED or			RECEIVED/ NOT REQUIRED	
		☐ WRITTEN WAIVER : (PLEASE ATTACH)		CE OWN	TER	
■ 4. NO	TICE OF PLANNED OPERATION				RECEIVED	
■ 5. PUI	BLIC NOTICE				☑ RECEIVED	
■ 6. NO	TICE OF APPLICATION				LE CEIVED	
Required A	.ttachments:				392013	~

The Operator shall attach to this Notice Certification Form all Notice Forms and Certifications of Notice that have been arounded to the required parties and/or any associated written waivers. For the Public Notice, the operator shall attach a copy of the class II Legal Advertisement with publication date verification or the associated Affidavit of Publication. The attached Notice Forms and Certifications of Notice shall serve as proof that the required parties have been noticed as required under West Virginia Code § 22-6A. Pursuant to West Virginia Code § 22-6A-11(b), the Certification of Notice to the person may be made by affidate of personal service, the return receipt card or other postal receipt for certified mailing.

Certification of Notice is hereby given:

above, to the re signature confirm in this Notice Cobtaining the int	t as required under West Virginia C quired parties through personal serv nation. I certify under penalty of law certification and all attachments, a	code § 22-6A, I have so rice, by registered mail that I have personally and that based on my it ion is true, accurate and	the notice requirements within West Virginia Code § 22- erved the attached copies of the Notice Forms, identified or by any method of delivery that requires a receipt or examined and am familiar with the information submitted inquiry of those individuals immediately responsible for d complete. I am aware that there are significant penalties onment.
Well Operator:	Antero Resources Corporation	Address:	1615 Wynkoop Street
By:	Jon-McEvers on MS	vers	Denver, CO 80202
Its:	SVP of Operations	Facsimile:	303-357-7315
Telephone:	303-357-7310	Email:	mturco@anteroresources.com
	STEFAN GASPAR NOTARY PUBLIC STATE OF COLORADO OTARY ID 20224043669 ISSION EXPIRES NOVEMBER 15, 2025		orn before me this 28 day of Aquest 2023 GAS PAR Notary Public xpires November 15, 2026

Oil and Gas Privacy Notice:

The Office of Oil and Gas processes your personal information, such as name, address and telephone number, as part of our regulatory duties. Your personal information may be disclosed to other State agencies or third parties in the normal course of business or as needed to comply with statutory or regulatory requirements, including Freedom of Information Act requests. Our office will appropriately secure your personal information. If you have any questions about our use or your personal information, please contact DEP's Chief Privacy Officer at depprivacyofficeral wy.gov.

AUG 29 2023

WW-6A (9-13) API NO. 47- 103

OPERATOR WELL NO. Jiffy Unit 1H

Well Pad Name: Cedar Pad

STATE OF WEST VIRGINIA DEPARTMENT OF ENVIRONMENTAL PROTECTION, OFFICE OF OIL AND GAS NOTICE OF APPLICATION

Notice Time Requirement: notice shall be provided no later than the filing date of permit application. Date of Notice: 8/28/2023 Date Permit Application Filed: 8/28/2023 Notice of: PERMIT FOR ANY ☐ CERTIFICATE OF APPROVAL FOR THE CONSTRUCTION OF AN IMPOUNDMENT OR PIT WELL WORK Delivery method pursuant to West Virginia Code § 22-6A-10(b) REGISTERED ✓ METHOD OF DELIVERY THAT REQUIRES A ☐ PERSONAL RECEIPT OR SIGNATURE CONFIRMATION MAIL SERVICE Pursuant to W. Va. Code § 22-6A-10(b) no later than the filing date of the application, the applicant for a permit for any well work or for a certificate of approval for the construction of an impoundment or pit as required by this article shall deliver, by personal service or by registered mail or by any method of delivery that requires a receipt or signature confirmation, copies of the application, the erosion and sediment control plan required by section seven of this article, and the well plat to each of the following persons: (1) The owners of record of the surface of the tract on which the well is or is proposed to be located; (2) The owners of record of the surface tract or tracts overlying the oil and gas leasehold being developed by the proposed well work, if the surface tract is to be used for roads or other land disturbance as described in the erosion and sediment control plan submitted pursuant to subsection (c), section seven of this article; (3) The coal owner, operator or lessee, in the event the tract of land on which the well proposed to be drilled is located [sic] is known to be underlain by one or more coal seams; (4) The owners of record of the surface tract or tracts overlying the oil and gas leasehold being developed by the proposed well work, if the surface tract is to be used for the placement, construction, enlargement, alteration, repair, removal or abandonment of any impoundment or pit as described in section nine of this article; (5) Any surface owner or water purveyor who is known to the applicant to have a water well, spring or water supply source located within one thousand five hundred feet of the center of the well pad which is used to provide water for consumption by humans or domestic animals; and (6) The operator of any natural gas storage field within which the proposed well work activity is to take place. (c)(1) If more than three tenants in common or other co-owners of interests described in subsection (b) of this section hold interests in the lands, the applicant may serve the documents required upon the person described in the records of the sheriff required to be maintained pursuant to section eight, article one, chapter eleven-a of this code. (2) Notwithstanding any provision of this article to the contrary, notice to a lien holder is not notice to a landowner, unless the lien holder is the landowner. W. Va. Code R. § 35-8-5.7.a requires, in part, that the operator shall also provide the Well Site Safety Plan ("WSSP") to the surface owner and any water purveyor or surface owner subject to notice and water testing as provided in section 15 of this rule. ☐ Application Notice ☐ WSSP Notice ☐ E&S Plan Notice ☐ Well Plat Notice is hereby provided to: ☐ COAL OWNER OR LESSEE ☐ SURFACE OWNER(s) Name: NO DECLARATIONS ON RECORD W Name: Kenneth E. & Vicky A. Vandyne V Address: P.O. Box 311 Address: Reader, WV 26167 COAL OPERATOR Name: Dallison Lumber Company / Name: NO DECLARATIONS ON RECORD Address: P.O. Box 159 Address: Jacksonburg, WV 26377 SURFACE OWNER(s) (Road and/or Other Disturbance) SURFACE OWNER OF WATER WE Name: AND/OR WATER PURVEYOR(s) Address: Name: NONE WITHIN 1500' Name: Address: □ OPERATOR OF ANY NATURAL GAS STORAGE FIELD ☐ SURFACE OWNER(s) (Impoundments or Pits) Name: Address: Name: Address: *Please attach additional forms if necessary

WW-6A (8-13) API NO. 47-103 1 0 3 0 3 6 1 5
OPERATOR WELL NO. JITTY UNII 1H
Well Pad Name: Cedar Pad

Notice is hereby given:

Pursuant to West Virginia Code § 22-6A-10(b), notice is hereby given that the undersigned well operator has applied for a permit for well work or for a certificate of approval for the construction of an impoundment or pit.

This Notice Shall Include:

Pursuant to W. Va. Code § 22-6A-10(b), this notice shall include: (1) copies of the application; (2) the erosion and sediment control plan required by section seven of this article; and (3) the well plat.

Pursuant to W. Va. Code § 22-6A-10(f), this notice shall include: (1) a statement of the time limits for filing written comments; (2) who may file written comments; (3) the name and address of the secretary for the purpose of filing the comments and obtaining additional information; and (4) a statement that the persons may request, at the time of submitting written comments, notice of the permit decision and a list of persons qualified to test water.

Pursuant to W. Va. Code R. § 35-8-5.7.a, the operator shall provide the Well Site Safety Plan to the surface owner and any water purveyor or surface owner subject to notice and water testing as provided in section 15 of this rule.

Pursuant to W. Va. Code R. § 35-8-15.2.c, this notice shall: (1) contain a statement of the surface owner's and water purveyor's right to request sampling and analysis; (2) advise the surface owner and water purveyor of the rebuttable presumption for contamination or deprivation of a fresh water source or supply; advise the surface owner and water purveyor that refusal to allow the operator to conduct a pre-drilling water well test constitutes a method to rebut the presumption of liability; (3) advise the surface owner and water purveyor of his or her independent right to sample and analyze any water supply at his or her own expense; advise the surface owner and water purveyor whether or not the operator will utilize an independent laboratory to analyze any sample; and (4) advise the surface owner and or water purveyor that he or she can obtain from the Chief a list of water testing laboratories in the subject area capable of and qualified to test water supplies in accordance with standard acceptable methods.

Additional information related to horizontal drilling may be obtained from the Secretary, at the WV Department of Environmental Protection headquarters, located at 601 57th Street, SE, Charleston, WV 25304 (304-926-0450) or by visiting www.dep.wv.gov/oil-and-gas/pages/default.aspx.

Well Location Restrictions

Pursuant to W. Va. Code § 22-6A-12. Wells may not be drilled within two hundred fifty feet measured horizontally from any existing water well or developed spring used for human or domestic animal consumption. The center of well pads may not be located within six hundred twenty-five feet of an occupied dwelling structure, or a building two thousand five hundred square feet or larger used to house or shelter dairy cattle or poultry husbandry. This limitation is applicable to those wells, developed springs, dwellings or agricultural buildings that existed on the date a notice to the surface owner of planned entry for surveying or staking as provided in section ten of this article or a notice of intent to drill a horizontal well as provided in subsection (b), section sixteen of this article was provided, whichever occurs first, and to any dwelling under construction prior to that date. This limitation may be waived by written consent of the surface owner transmitted to the department and recorded in the real property records maintained by the clerk of the county commission for the county in which such property is located. Furthermore, the well operator may be granted a variance by the secretary from these distance restrictions upon submission of a plan which identifies the sufficient measures, facilities or practices to be employed during well site construction, drilling and operations. The variance, if granted, shall include terms and conditions the department requires to ensure the safety and protection of affected persons and property. The terms and conditions may include insurance, bonding and indemnification, as well as technical requirements. (b) No well pad may be prepared or well drilled within one hundred feet measured horizontally from any perennial stream, natural or artificial lake, pond or reservoir, or a wetland, or within three hundred feet of a naturally reproducing trout stream. No well pad may be located within one thousand feet of a surface or ground water intake of a public water supply. The distance from the public water supply as identified by the department shall be measured as follows: (1) For a surface water intake on a lake or reservoir, the distance shall be measured from the boundary of the lake or reservoir. (2) For a surface water intake on a flowing stream, the distance shall be measured from a semicircular radius extending upstream of the surface water intake. (3) For a groundwater source, the distance shall be measured from the wellhead or spring. The department may, in its discretion, waive these distance restrictions upon submission of a plan identifying sufficient measures, facilities or practices to be employed during well site construction, drilling and operations to protect the waters of the state. A waiver of granted, shall impose any permit conditions as the secretary considers necessary. (c) Notwithstanding the foregoing provisions of this section, nothing contained in this section prevents an operator from conducting the activities permitted or authorized by a Clean Water Act Section 404 permit or other approval from the United States Army Corps of Engineers within any waters of the state or within the respected areas referenced in this section. (d) The well location restrictions set forth in this section shall not apply to any well on a matter well part it as least one of the wells was permitted prior to the effective date of this article. (e) The secretary shall, by December 31 report to the Legislature on the noise, light, dust and volatile organic compounds generated by the drilling of horizontal wells, they relate to the well location restrictions regarding occupied dwelling structures pursuant to this section. Upon a finding, it was, by the secretary that the well location restrictions regarding occupied dwelling structures are inadequate or otherwise require alteration to address the items WW-6A (8-13)

API NO. 47- 103 OPERATOR WELL NO. Jiffy Unit 1H Well Pad Name: Codar Pad

examined in the study required by this subsection, the secretary shall have the authority to propose for promulgation legislative rules establishing guidelines and procedures regarding reasonable levels of noise, light, dust and volatile organic compounds relating to drilling horizontal wells, including reasonable means of mitigating such factors, if necessary.

Water Well Testing:

Pursuant to West Virginia Code § 22-6A-10(d), notification shall be made, with respect to surface landowners identified in subsection (b) or water purveyors identified in subdivision (5), subsection (b) of this section, of the opportunity for testing their water well. The operator shall provide an analysis to such surface landowner or water purveyor at their request.

Water Testing Laboratories:

Pursuant to West Virginia Code § 22-6A-10(i), persons entitled to notice pursuant to subsection (b) of this section may contact the department to ascertain the names and locations of water testing laboratories in the subject area capable and qualified to test water supplies in accordance with standard accepted methods. In compiling that list of names the department shall consult with the state Bureau for Public Health and local health departments. A surface owner and water purveyor has an independent right to sample and analyze any water supply at his or her own expense. The laboratory utilized by the operator shall be approved by the agency as being certified and capable of performing sample analyses in accordance with this section.

Rebuttable Presumption for Contamination or Deprivation of a Fresh Water Source or Supply:

W. Va. Code § 22-6A-18 requires that (b) unless rebutted by one of the defenses established in subsection (c) of this section, in any action for contamination or deprivation of a fresh water source or supply within one thousand five hundred feet of the center of the well pad for horizontal well, there is a rebuttable presumption that the drilling and the oil or gas well or either was the proximate cause of the contamination or deprivation of the fresh water source or supply. (c) In order to rebut the presumption of liability established in subsection (b) of this section, the operator must prove by a preponderance of the evidence one of the following defenses: (1) The pollution existed prior to the drilling or alteration activity as determined by a predrilling or prealteration water well test. (2) The landowner or water purveyor refused to allow the operator access to the property to conduct a predrilling or prealteration water well test. (3) The water supply is not within one thousand five hundred feet of the well. (4) The pollution occurred more than six months after completion of drilling or alteration activities. (5) The pollution occurred as the result of some cause other than the drilling or alteration activity. (d) Any operator electing to preserve its defenses under subdivision (1), subsection (c) of this section shall retain the services of an independent certified laboratory to conduct the predrilling or prealteration water well test. A copy of the results of the test shall be submitted to the department and the surface owner or water purveyor in a manner prescribed by the secretary. (e) Any operator shall replace the water supply of an owner of interest in real property who obtains all or part of that owner's supply of water for domestic, agricultural, industrial or other legitimate use from an underground or surface source with a comparable water supply where the secretary determines that the water supply has been affected by contamination, diminution or interruption proximately caused by the oil or gas operation, unless waived in writing by that owner. (f) The secretary may order the operator conducting the oil or gas operation to: (1) Provide an emergency drinking water supply within twenty-four hours; (2) Provide temporary water supply within seventy-two hours; (3) Within thirty days begin activities to establish a permanent water supply or submit a proposal to the secretary outlining the measures and timetables to be used in establishing a permanent supply. The total time in providing a permanent water supply may not exceed two years. If the operator demonstrates that providing a permanent replacement water supply cannot be completed within two years, the secretary may extend the time frame on case-by-case basis; and (4) Pay all reasonable costs incurred by the real property owner in securing a water supply. (g) A person as described in subsection (b) of this section aggrieved under the provisions of subsections (b), (e) or (f) of this section may seek relief in court... (i) Notwithstanding the denial of the operator of responsibility for the damage to the real property owner's water supply or the status of any appeal on determination of liability for the damage to the real property owner's water supply, the operator may not discontinue providing the required water service until authorized to do so by the secretary or a court of competent jurisdiction.

Written Comment:

Pursuant to West Virginia Code § 22-6A-11(a), all persons described in subsection (b), section ten of this article may file written comments with the secretary as to the location or construction of the applicant's proposed well work within thirty days after the application is filed with the secretary. All persons described in West Virginia Code § 22-6A-10(b) may file written comments as to the location or construction of the applicant's proposed well work to the Secretary at:

Chief, Office of Oil and Gas

Such persons may request, at the time of submitting written comments, notice of the permit decision and the persons qualified to test water. NOTE: YOU ARE NOT REQUIRED TO FILE ANY COMMENT.

API NO. 47-103 OPERATOR WELL NO. JITTY UNIT 1H
Well Pad Name: Cedat Pad

Time Limits and Methods for Filing Comments.

The law requires these materials to be served on or before the date the operator files its Application. You have THIRTY (30) DAYS after the filing date to file your comments. Comments must be filed in person or received in the mail by the Chief's office by the time stated above. You may call the Chief's office to be sure of the date. Check with your postmaster to ensure adequate delivery time or to arrange special expedited handling. If you have been contacted by the well operator and you have signed a "voluntary statement of no objection" to the planned work described in these materials, then the permit may be issued at any time.

Pursuant to West Virginia Code § 22-6A-11(c)(2), Any objections of the affected coal operators and coal seam owners and lessees shall be addressed through the processes and procedures that exist under sections fifteen, seventeen and forty, article six of this chapter, as applicable and as incorporated into this article by section five of this article. The written comments filed by the parties entitled to notice under subdivisions (1), (2), (4), (5) and (6), subsection (b), section ten of this article shall be considered by the secretary in the permit issuance process, but the parties are not entitled to participate in the processes and proceedings that exist under sections fifteen, seventeen or forty, article six of this chapter, as applicable and as incorporated into this article by section five of this article.

Comment Requirements

Your comments must be in writing and include your name, address and telephone number, the well operator's name and well number and the approximate location of the proposed well site including district and county from the application. You may add other documents, such as sketches, maps or photographs to support your comments.

Disclaimer: All comments received will be placed on our web site http://www.dep.wv.gov/oil-and-gas/Horizontal-Permits/Pages/default.aspx and the applicant will automatically be forwarded an email notice that such comments have been submitted. The applicant will be expected to provide a response to comments submitted by any surface owner, water purveyor or natural gas storage operator noticed within the application.

Permit Denial or Condition

The Chief has the power to deny or condition a well work permit. Pursuant to West Virginia Code § 22-6A-8(d), the permit may not be issued or be conditioned, including conditions with respect to the location of the well and access roads prior to issuance if the director determines that:

- (1) The proposed well work will constitute a hazard to the safety of persons:
- (2) The plan for soil erosion and sediment control is not adequate or effective;
- (3) Damage would occur to publicly owned lands or resources; or
- (4) The proposed well work fails to protect fresh water sources or supplies.

A permit may also be denied under West Virginia Code § 22-6A-7(k), the secretary shall deny the issuance of a permit if the secretary determines that the applicant has committed a substantial violation of a previously issued permit for a horizontal well, including the applicable erosion and sediment control plan associated with the previously issued permit, or a substantial violation of one or more of the rules promulgated under this article, and in each instance has failed to abate or seek review of the violation within the time prescribed by the secretary pursuant to the provisions of subdivisions (1) and (2), subsection (a), section five of this article and the rules promulgated hereunder, which time may not be unreasonable.

Pursuant to West Virginia Code § 22-6A-10(g), any person entitled to submit written comments to the secretary pursuant to subsection (a), section eleven of this article, shall also be entitled to receive from the secretary a copy of the permit as issued or a copy of the order modifying or denying the permit if the person requests receipt of them as a part of the written comments submitted concerning the permit application. Such persons may request, at the time of submitting written comments, notice of the permit decision and a list of persons qualified to test water.

WW-6A (8-13)

10303615

OPERATOR WELL NO. Jiffy Unit 1H

Well Pad Name: Cedar Pad

Notice is hereby given by:

Well Operator: Antero Resources Corporati

(303) 357-7310 Telephone:

mturco@anteroresources.com Email:

M Ever Address: 1615 Wynkoop Street

Denver, CO 80202

Facsimile: 303-357-7315

Oil and Gas Privacy Notice:

The Office of Oil and Gas processes your personal information, such as name, address and telephone number, as part of our regulatory duties. Your personal information may be disclosed to other State agencies or third parties in the normal course of business or as needed to comply with statutory or regulatory requirements, including Freedom of Information Act requests. Our office will appropriately secure your personal information. If you have any questions about our use or your personal information, please contact DEP's Chief Privacy Officer at depprivacyofficer@wv.gov.

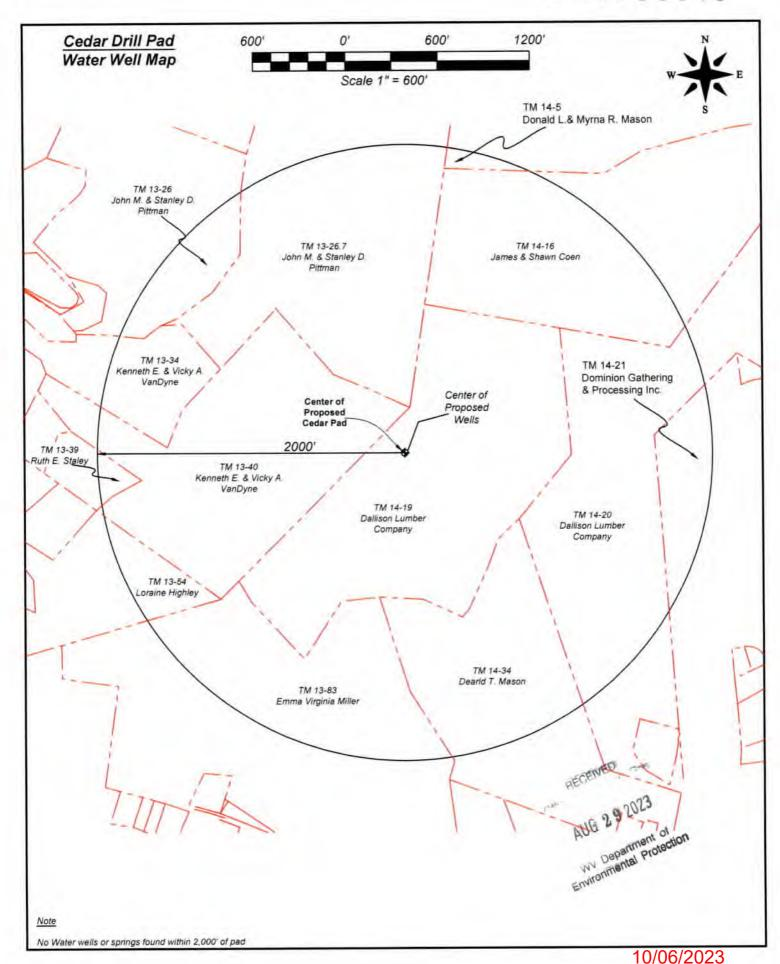
NOTARY PUBLIC TE OF COLORADO

Subscribed and sworn before me this 23 day of Agust 2023.

Stefan Gaspar Notary Public

My Commission Expires November 15, 2026

AUG 29 2023 Envronmental Protection



STATE OF WEST VIRGINIA DEPARTMENT OF ENVIRONMENTAL PROTECTION, OFFICE OF OIL AND GAS NOTICE OF INTENT TO DRILL

Pursuant to W. Va. Code § 22-6A-16(b), the Notice of Intent to Drill is only required if the notice requirements of W. Va. Code § 22-6A-10(a) have NOT been met or if the Notice of Intent to Drill requirement has NOT been waived in writing by the surface owner.

Notice Time Date of Notic	Requirement: Notice shall be e: 06/20/2023	provided at least TEN (10) days Date Permit Application File	prior to filing a d: 08/28/2023	permit application.
Delivery met	hod pursuant to West Virgini	a Code § 22-6A-16(b)		
☐ HAND	■ CERTIFIED M	IAIL		
DELIVE		CEIPT REQUESTED		
-				The second second second
receipt request drilling a hort of this subsect subsection materials and if availab	ted or hand delivery, give the secondal well: Provided, That notion as of the date the notice way be waived in writing by the sele, facsimile number and electrons.	surface owner notice of its intent otice given pursuant to subsection as provided to the surface owner surface owner. The notice, if reconnic mail address of the operator	to enter upon to on (a), section to Provided, hos quired, shall inc	an operator shall, by certified mail return the surface owner's land for the purpose of en of this article satisfies the requirements wever. That the notice requirements of this lude the name, address, telephone number, or's authorized representative.
	reby provided to the SURI		Washing P. B. (E)	
1,44,10	son Lumber Company J	Name:	Kenneth E. & Vic	xy A. VanDyne
Address: PO		Address	Reader WV 26167	10311
Jack	sonburg, WV 26377-0159		110000011111111111111111111111111111111	
State: County:	West Virginia Watzei	UTM NAD 8	Northing:	524590.851m 4379817.055m CR 52
District:	Green	Public Road		Kenneth E. & Vicky A. VanDyne
Quadrangle:	Pine Grove 7.5	Generally use	ed farm name:	Kenneth E. & Vicky A. Valibyne
Watershed:	Fishing Creek			
Pursuant to facsimile nur related to ho	nber and electronic mail addr	ess of the operator and the ope ed from the Secretary, at the W	rator's authoriz V Department	ress, telephone number, and if available, sed representative. Additional information of Environmental Protection headquarters, sep.wv.gov/oil-and-gas/pages/default.aspx.
Notice is he	reby given by:			
		Authorized	Representative	: Mellory Turco
	T: Antero Resources Corporation			
Well Operato	Antero Resources Corporation 1615 Wynkoop St.	Address:		1615 Wynkoop St.
Well Operato		Address:		
Well Operato Address:	1615 Wynkoop St.	Address:	1	1615 Wynkoop St.
Well Operato	1615 Wynkoop St. Denver, CO 80202	10/7/000		1615 Wynkoep St. Denver, CO 802020 GRS
Well Operator Address:	1615 Wynkoop St. Denver, CO 80202 303-357-7323	Telephone		1615 Wynkoop St. Denver, CO 802020 G8S 303-357-72205 300

The Office of Oil and Gas processes your personal information, such as name, address and telephone number, as part of our regulatory duties. Your personal information may be disclosed to other State agencies or third parties in the normal course of business or as needed to comply with statutory or regulatory requirements, including Freedom of Information Act requests. Our office will appropriately secure your personal information. If you have any questions about our use or your personal information, please contact DEP's Chief Privacy Officer at depprivacy officer may gov.

4710303615

STATE OF WEST VIRGINIA DEPARTMENT OF ENVIRONMENTAL PROTECTION, OFFICE OF OIL AND GAS NOTICE OF PLANNED OPERATION

	ce: 08/28/2023 Date Pe	rmit A	pplication Filed: 08/28	2020	_
Delivery me	thod pursuant to West Virginia	Code §	22-6A-16(c)		
■ CERTI	FIED MAIL		HAND		
	RN RECEIPT REQUESTED		DELIVERY		
return receip the planned required to b drilling of a	requested or hand delivery, give operation. The notice required be provided by subsection (b), section (c), section (d) A propose surface affected by oil and gas to be surface affected by oil and gas to the surface affected by subsection (b).	the surfa y this s on ten o sed surf operatio	ace owner whose land ubsection shall includ if this article to a surfa ace use and compensa ins to the extent the day	e: (1) A copy ce owner whose ation agreement mages are comp	cation, an operator shall, by certified mail if the drilling of a horizontal well notice of of this code section; (2) The information e land will be used in conjunction with the t containing an offer of compensation for pensable under article six-b of this chapter, sted in the records of the sheriff at the time
Notice is he	reby provided to the SURFACE	OWNE	R(s)		
(at the addre	ss listed in the records of the sheri the & Vicky A. Vandyne V	n at the	Name D	allison Lumber Comp	pany L
Address: PO		-		PO Box 159	
Reader, WV 261		_		urg, WV 26377	
County: District: Quadrangle:	Wetzel Green Pine Grove 7.5'		Public Road / Generally use	Northing:	4379817.055m CR 52 Kenneth E. & Vicky A. VanDyne
Watershed:	Fishing Creek				
Pursuant to to be provide horizontal vi- surface affe information	ded by W. Va. Code § 22-6A-100 vell; and (3) A proposed surface u- cted by oil and gas operations to related to horizontal drilling may s, located at 601 57th Street, SE.	(b) to a se and c the extended the obtains	surface owner whose ompensation agreeme ent the damages are co- tained from the Secret	and will be not containing an compensable und cary, at the WV	code section; (2) The information required used in conjunction with the drilling of a n offer of compensation for damages to the der article six-b of this chapter. Additional Department of Environmental Protection or by visiting www.dep.wv.gov/oil-and
			Address:	1615 Wynkoop Stre	eét
gas/pages/d	DI. Aniero nesources corporation			Denver_CO 80202	
well Opera	(303) 357-7310		Production	303-357-7315	
gas/pages/d	(303) 357-7310 mturco@antercresources.com		Facsimile:	303-397-7910	

DEP's Chief Privacy Officer at depprivacyofficentwy.gov.

Osperment of the Commonweal Protection



WEST VIRGINIA DEPARTMENT OF TRANSPORTATION

Division of Highways

Alanna J. Keller, P.E. Deputy Secretary of Transportation/ Deputy Commissioner of Highways 1900 Kanawha Boulevard East • Building Five • Room 110 Charleston, West Virginia 25305-0430 • (304) 558-3505

Jimmy Wriston, P. E. Secretary of Transportation Commissioner of Highways

August 23, 2023

James A. Martin, Chief Office of Oil and Gas Department of Environmental Protection 601 57th Street, SE Charleston, WV 25304

Subject: DOH Permit for the Cedar Pad, Wetzel County

Jiffy Unit 1H Well Site

Dear Mr. Martin,

This well site will be accessed from a DOH permit #06-2021-0526 which has been issued to Antero Resources for access to the State Road for a well site located off Wetzel County Route 52 SLS MP 1.93.

This operator is in compliance with §22-6A-20 of the WV Code. Operator has signed a STATEWIDE OIL AND GAS ROAD MAINTENANCE BONDING AGREEMENT and provided the required Bond. This operator is currently in compliance with the DOH OIL AND GAS POLICY dated March 6, 2023. This letter is valid for permitting purposes for one year from the date of this letter.

Very Truly Yours,

Gary K. Clayton, P.E.

Regional Operations Engineer

Day K. Clayton

Central Office O&G Coordinator

Cc:

Stefan Gaspar Antero Resources

OM, D-6

File

Subdivision 3.3.e A listing of the anticipated additives that may be used in the water used for fracturing or stimulating the well. (A listing of the additives that were actually used in the fracturing or stimulating of the well shall be submitted as part of the completion report required by W. Va. Code 22-6-22.)

FRACTURING/STIMULATING INTERVAL

4710303615

	Additive	Chemical Abstract Service Number (CAS #)
1.	Fresh Water	7732-18-5
2.	2 Phosphobutane 1,2,4 tricarboxylic acid	37971-36-1
3.	Ammonium Persulfate	7727-54-0
4.	Anionic copolymer	Proprietary
	Anionic polymer	Proprietary
6.	BTEX Free Hydrotreated Heavy Naphtha	64742-48-9
	Cellulase enzyme	(Proprietary)
	Demulsifier Base	(Proprietary)
9.	Ethoxylated alcohol blend	Mixture
	Ethoxylated Nonylphenol	6 84 12-54-4
	Ethoxylated oleylamine	26635-93-8
	Ethylene Glycol	107-21-1
	Glycol Ethers	111-76-2
14.	Guar gum	9000-30-0
15.	Hydrogen Chloride	107-21-1 111-76-2 9000-30-0 7647-01-0 RECEIVED CASE 64742-47-8 RECEIVED AND 2012
16.	Hydrotreated light distillates, non-aromatic, BTEX free	64742-47-8 ₆₆
17.	isopropyl alcohol	67-63-0 NII THE THE TOTAL OF TH
18.	Liquid, 2,2-dibromo-3- nitrilopropionamide	10222-01-2
19.	Microparticle	Proprietary who have a
20.	Petroleum Distillates (BTEX Below Detect)	64742-47-8 _{ff} ce of 9.9 200 67-63-0 NUI 9.9 200 10222-01-2 Proprietary NV Departmental Properties Proprietary 64742-47-8 Environmental 57-55-6
	Polyacrylamide	57-55-6
	Propargyl Alcohol	107-19-7
	Propylene Glycol	57-55-6
	Quartz	14808-60-7
	Sillica crystalline quartz	7631-86-9
	Sodium Chloride	7647 - 14-5
27	Sodium Hydroxide	1310-73-2
	. Sugar	57 - 50-1
	. Surfactant	68439-51-0
30	. Suspending agent (solid)	14808-60-7
	. Tar bases, quinolone derivs, benzyl chloride-quarternized	72480-70-7
	. Solvent Naptha, petroleum, heavy aliph	64742-96-7
	. Soybean Oil, Me ester	677 84-8 0-9
	. Copolymer of Maleic and Acrylic Acid	52255-49-9
	. DETA Phosphonate	15827-60-8
	. Hexamythylene Triamine Penta	34690-00-1
	. Phosphino Carboxylic acid polymer	71050 - 62-9
	. Hexamethylene diamine penta	23605-74-5
	2-Propenoic acid, polymer with 2 propenamide	9003-06-9
40	Hexamethylene diamine penta (methylene phosphonic	acid) 23605-74-5
	. Diethylene Glycol	111-46-6
	. Methenamine	100-97-0
	. Polyethylene polyamine	68603-67-8
	. Coco amine	61791-14-8
	. 2-Propyn-1-olcompound with methyloxirane	38172-91-7
-,-	· = · · · = p · · · · · · · · · · · · ·	

OPERATOR:_	Antero Resources Corporation	WELL NO: Jiffy Unit 1H
PAD NAME:	Cedar Pad	
REVIEWED F	BY: Mallory Turco	SIGNATURE: MM THE

WELL RESTRICTIONS CHECKLIST

HORIZONTAL 6A WELL

Well Restri	ctions
	At Least 100 Feet from Pad and LOD (including any E&S Control Feature) to any Perennial Stream, Lake, Pond, Reservoir or Wetland; OR
	DEP Waiver and Permit Conditions
\checkmark	At Least 300 Feet from Pad and LOD (including any E&S Control Feature) to any Naturally Producing Trout Stream; OR
	DEP Waiver and Permit Conditions
\checkmark	At Least 1000 Feet from Pad and LOD (including any E&S Control Feature) to any Groundwater Intake or Public Water Supply; OR
	DEP Waiver and Permit Conditions
\checkmark	At Least 250 Feet from an Existing Water Well or Developed Spring to Well Being Drilled; OR
	Surface Owner Waiver and Recorded with County Clerk, OR
	DEP Variance and Permit Conditions
\checkmark	At Least 625 Feet from an Occupied Dwelling Structure to Center of the Pad; OR
	Surface Owner Waiver and Recorded with County Clerk, OR
	DEP Variance and Permit Conditions
\checkmark	At Least 625 Feet from Agricultural Buildings Larger than 2500 Squares eet to the Center of the Pad; OR
	Surface Owner Waiver and Recorded with County Clerk, OR
	DEP Variance and Permit Conditions

LOCATION COORDINATES WV83-NF (NORTH ZONE) UTM83-17 SITE LOCATIONS LATITUDE NORTHING LONGITUDE EASTING 525189.3871 MAIN ACCESS ROAD ENTRANCE 39.585290 -80.706670 4381771.1379 4379827.0267 524642.1577 CENTROID OF WELL PAD 39.567788 -80.713115 39.566308 4379662.2572 524481.4518 VALVE PAD -80.714992 CEDAR 5V WELL 39.568204 -80.712253 4379873.4152 524716.0172

CEDAR WELL PAD ANTERO RESOURCES CORPORATION PERMIT SITE PLANS

WETZEL COUNTY, WEST VIRGINIA LITTLE MUSKINGUM - MIDDLE ISLAND CREEK WATERSHED

GENERAL DESCRIPTION:

THE ACCESS ROAD AND WELL PAD ARE BEING CONSTRUCTED TO AID IN THE DEVELOPMENT OF INDIVIDUAL MARCELLUS SHALE GAS WELLS.

FLOODPLAIN NOTES

THE PROPOSED SITE LOCATION IS NOT WITHIN ANY IDENTIFIED FLOOD ZONES. PER FEMA MAP NUMBER 54103C0180C.

MISS UTILITY STATEMENT:

ANTERO RESOURCES CORPORATION WILL NOTIFY MISS UTILITY OF WEST VIRGINIA FOR THE LOCATION OF UTILITIES PRIOR TO THIS PROJECT DESIGN; TICKET #2021252794. IN ADDITION, MISS UTILITY WILL BE CONTACTED

ANTERO RESOURCES CORPORATION WILL OBTAIN AN ENCROACHMENT PERMIT (FORM MM-109) FROM THE WEST VIRGINIA DEPARTMENT OF TRANSPORTATION DIVISION OF HIGHWAYS, PRIOR TO COMMENCEMENT OF CONSTRUCTION ACTIVITIES.

STREAM AND WETLAND DELINEATIONS WERE PERFORMED ON AUGUST 24, 2020 AND AUGUST 17, 2021 BY CIVIL & ENVIRONMENTAL CONSULTANTS, INC (CEC) TO REVIEW THE SITE FOR WATERS AND WETLANDS THAT ARE MOST LIKELY WITHIN THE REGULATORY PURVIEW OF THE U.S. ARMY CORPS OF ENGINEERS (USACE) AND/OR THE WEST IN ANY WAY, REPRESENT A JURISDICTIONAL DETERMINATION OF THE LANDWARD LIMITS OF WATERS AND WETLANDS WHICH MAY BE REGULATED BY THE USACE OR THE WVDEP. ANTERO RESOURCES CORPORATION SHALL OBTAIN THE APPROPRIATE PERMITS FROM THE FEDERAL AND/OR STATE REGULATORY AGENCIES PRIOR TO ANY PROPOSED IMPACTS TO WATERS OF THE U.S., INCLUDING WETLAND FILLS AND STREAM CROSSINGS.

535 WHITE OAKS BLVD. BRIDGEPORT, WV 26330 PHONE: (304) 842-4100

ELI WAGONER - ENVIRONMENTAL & REGULATORY MANAGER

AARON KUNZLER - CONSTRUCTION MANAGER

OFFICE: (304) 842-4401 CELL: (304) 641-8242

DIANA HOFF - SVP OPERATIONS OFFICE (303) 357-6904

CIVIL & ENVIRONMENTAL CONSULTANTS, INC. 120 GENESIS BLVD. BRIDGEPORT, WV 26330

PHONE: (304) 933-3119

PHONE: (304) 933-3119

PHONE: (304) 933-3119

PHONE: (304) 933-3119

CIVIL & ENVIRONMENTAL CONSULTANTS, INC. 120 GENESIS BLVD. BRIDGEPORT, WV 26330

CIVIL & ENVIRONMENTAL CONSULTANTS, INC. 120 GENESIS BLVD. BRIDGEPORT, WV 26330

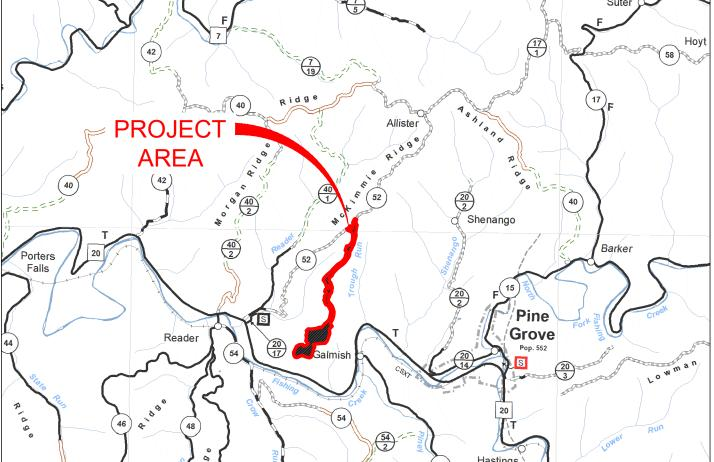
CIVIL & ENVIRONMENTAL CONSULTANTS, INC. 120 GENESIS BLVD. BRIDGEPORT, WV 26330



LOCATION MAP PINE GROVE QUADRANGLE 7.5' QUAD SCALE IN FEET

1 INCH = 2000 FEET





VICINITY MAP

SCALE IN FEET

1 MILES

1 INCH = 1 MILE

2 MILES

0.65 Valve Pad Access Road 18.45 Well Pad 1.45 Valve Pad Spoil 1 1.24 Spoil 2 4.59 Spoil 3 3.28 2.22 Spoil 4 Topsoil/Stripping 1 1.37 Topsoil/Stripping 2 2.04 6.21 Topsoil/Stripping 3 71.85

L.O.D. AREAS

DESCRIPTION

Access Road

ACRES

30.35

			PARCEL TOTAL	0.13
MASON KAREN B	9-44	353-216	PARCEL INFORMATION	
			Access Road	0.55
			PARCEL TOTAL	0.55
VANDYNE KENNETH & VICKY A	14-1	339-472	PARCEL INFORMATION	
			Access Road	9.49
			Spoil 1	1.24
			PARCEL TOTAL	10.73
MASON DONALD L & MYRNA R.	14-5	390-62	PARCEL INFORMATION	
			Access Road	5.47
			PARCEL TOTAL	5.47
SLATER LAURA ANN	13-17	423-93	PARCEL INFORMATION	
			Access Road	4.06
			Topsoil/Stripping 1	1.37
			PARCEL TOTAL	5.43
PITTMAN JOHN MICHAEL & PITTMAN STANLEY DALE	13-26.7	458-837	PARCEL INFORMATION	
			Access Road	4.08
			PARCEL TOTAL	4.08
COEN JAMES E & SHAWN	14-16	454-45	PARCEL INFORMATION	
			Access Road	3.33
			PARCEL TOTAL	3.33
DALLISON LUMBER COMPANY	14-19	53-205	PARCEL INFORMATION	
			Access Road	2.95
			Valve Pad Access Road	0.65
			Well Pad	12.76
			Valve Pad	1.45
			Spoil 2	2.52
			Spoil 3	1.44
			Topsoil/Stripping 2	2.04
			PARCEL TOTAL	23.81
MILLER EMMA VIRGINIA RATLIFF RONALD WAYNE	13-83	133-455	PARCEL INFORMATION	
			Spoil 2	2.07
			Spoil 3	1.54
			Topsoil/Stripping 3	3.67
			PARCEL TOTAL	7.28
HIGHLEY LORAINE	13-54	81-258	PARCEL INFORMATION	
			Spoil 3	0.27
			Topsoil/Stripping 3	2.16
			PARCEL TOTAL	2.43
VANDYNE KENNETH E & VANDYNE VICKY E	13-40	357-204	PARCEL INFORMATION	
			Access Road	0.29
			Well Pad	5.69
			Spoil 3	0.03
			Spoil 4	2.22
			Topsoil/Stripping 3	0.38
				+

		AQUATIC IMPACTS WITHIN LOD					
		10/06	/2023 TYPE OF	DISTURBANCE WITHIN			
		IDENTIFIER	STREAM/WETLAND	LIMITS OF DISTURBANCE			
				LF	AC		
		CEC-WETLAND-A PEM		N/A	0.005		
		CEC-WETLAND-I	PEM	N/A	0.014		
		CEC-WETLAND-J	PEM	N/A	0.020		
		TOTAL WET	LAND IMPACTS	N/A 0.039			
		_					

	WELL LEGEND							
WELL LETTER	WELL NAME	WV NORTH NAD 27	WV NORTH NAD 83	UTM-M	NAD 83	NAD 27		
	CEDAR 5V	N: 391339.771	N: 391375.873	N: 4379873.415	LAT: 39°34'05.53"	LAT: 39°34'05.25"		
	(PERMITTED)	E: 1658212.392	E: 1626772.438	E: 524716.017	LONG: -80°42'44.11"	LONG: -80°42'44.76"		
Α	MIDAS 1H	N: 391153.9883	N: 391190.1379	N: 4379814.499	LAT: 39°34'03.64"	LAT: 39°34'03.35"		
A	IVIIDAS ITI	E: 1657754.2484	E: 1626314.2766	E: 524577.380	LONG: -80°42'49.93"			
В	WILMA UNIT 1H	N: 391156.5343	N: 391192.6843	N: 4379815.350	LAT: 39°34'03.67"	LAT: 39°34'03.37"		
D	WILIVIA UNII 1H	E: 1657769.0292	E: 1626329.0578	E: 524581.870	LONG: -80°42'49.74"	LONG: -80°42'50.39"		
С	GOWLAND 1H	N: 391159.0802	N: 391195.2307	N: 4379816.201	LAT: 39°34'03.69"	LAT: 39°34'03.40"		
C	GOWLAND IN	E: 1657783.8100	E: 1626343.8391	E: 524586.361	LONG: -80°42'49.55"	LONG: -80°42'50.20"		
D	JIFFY UNIT 1H	N: 391161.6262	N: 391197.7770	N: 4379817.052	LAT: 39°34'03.72"	LAT: 39°34'03.43"		
D	JILLI OINII TU	E: 1657798.5908	E: 1626358.6203	E: 524590.851	LONG: -80°42'49.36"	LONG: -80°42'50.01"		
Е	CUNTO 1H	N: 391164.1722	N: 391200.3234	N: 4379817.903	LAT: 39°34'03.75"	LAT: 39°34'03.46"		
-	GUNTO 1H	E: 1657813.3716	E: 1626373.4016	E: 524595.341	LONG: -80°42'49.18"	LONG: -80°42'49.82"		
F	CUNTO 2U	N: 391166.7182	N: 391202.8698	N: 4379818.754	LAT: 39°34'03.77"	LAT: 39°34'03.48"		
Г	GUNTO 2H	E: 1657828.1524	E: 1626388.1828	E:524599.831	LONG: -80°42'48.99"	LONG: -80°42'49.64"		

SHEET INDEX

C000 - COVER SHEET

C001 - GENERAL NOTES

C003 - MASTER LEGEND

C200 - ISOPACH PLAN

C301 - SITE PLAN

C302 - SITE PLAN

C303 - SITE PLAN

C304 - SITE PLAN

C305 - SITE PLAN

C306 - SITE PLAN

C307 - SITE PLAN

C300 - OVERALL SITE PLAN

C600 - PROFILES AND SECTIONS

C601 - PROFILES AND SECTIONS

C002 - MATERIAL QUANTITIES

C100 - EXISTING CONDITIONS

C101 - EXISTING CONDITIONS

C602 - PROFILES AND SECTIONS

C603 - PROFILES AND SECTIONS

C604 - PROFILES AND SECTIONS

C605 - PROFILES AND SECTIONS

C606 - PROFILES AND SECTIONS

C607 - PROFILES AND SECTIONS

C608 - PROFILES AND SECTIONS

C609 - PROFILES AND SECTIONS

C610 - PROFILES AND SECTIONS

C612 - PROFILES AND SECTIONS

C613 - PROFILES AND SECTIONS

C614 - PROFILES AND SECTIONS

C615 - PROFILES AND SECTIONS

C616 - PROFILES AND SECTIONS

C617 - PROFILES AND SECTIONS

C618 - PROFILES AND SECTIONS

C619 - PROFILES AND SECTIONS

OWNER

MCKIMMIE RIDGE ROAD

PARCEL TOTAL

C905 - RECLAMATION PLAN

C906 - RECLAMATION PLAN

C907 - RECLAMATION PLAN

ACERAGE

0.13

DISTURBANCE

PARCEL INFORMATION

Access Road

C620 - PROFILES AND SECTIONS

C621 - PROFILES AND SECTIONS

C622 - PROFILES AND SECTIONS

C623 - PROFILES AND SECTIONS

C624 - PROFILES AND SECTIONS

C625 - PROFILES AND SECTIONS

C626 - PROFILES AND SECTIONS

C900 - OVERALL RECLAMATION PLAN

C901 - RECLAMATION PLAN

C902 - RECLAMATION PLAN

C903 - RECLAMATION PLAN

C904 - RECLAMATION PLAN

TM-PARCEL DEED-PAGE

C800 - DETAILS

C801 - DETAILS

C802 - DETAILS

C803 - DETAILS

C804 - DETAILS

C805 - DETAILS

LIMITS OF DISTURBANCE PARCEL BREAK UPS - CEDAR WELL PAD WETZEL COUNTY, WEST VIRGINIA

AWING NO.:

8.61

BY THE CONTRACTOR PRIOR TO THE START OF CONSTRUCTION FOR THIS PROJECT.

ENVIRONMENTAL NOTES:

THE PROPOSED 2:1 SLOPES AND 1.5:1 SLOPES SHALL BE FIELD VERIFIED BY A CERTIFIED GEOTECHNICAL ENGINEER TO ENSURE THE PROPOSED SLOPES ARE ADEQUATE PRIOR TO CONSTRUCTION. ACCESS ROAD CONSTRUCTION SHALL BE MONITORED BY A REPRESENTATIVE OF THE GEOTECHNICAL ENGINEER OR PROJECT DESIGN ENGINEER DURING CONSTRUCTION.

PROJECT CONTACTS:

ANTERO RESOURCES CORPORATION

FAX: (304) 842-4102

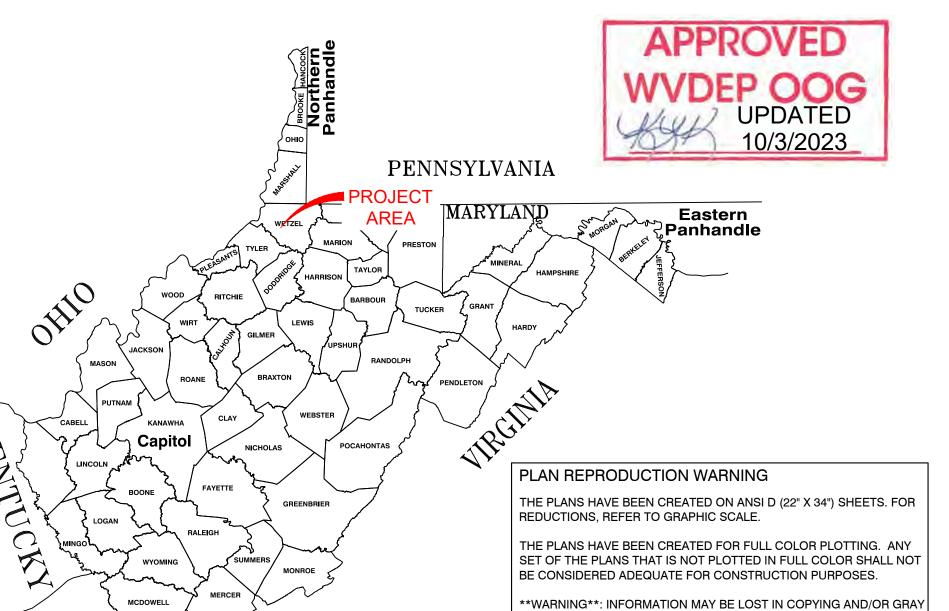
OFFICE: (304) 842-4191 CELL: (304) 627-7405

ROBERT WIRKS - DESIGN MANAGER OFFICE: (304) 842-4401 CELL: (304) 627-7405

SCOTT HOFFER - UTILITY SUPERVISOR OFFICE: (304) 842-4401 CELL: (304) 615-8699

RESTRICTION NOTES:

- THERE ARE NO LAKES, RESERVOIRS, OR PERENNIAL STREAM WITHIN 100 FEET OF THE WELL PAD.
- THERE ARE WETLANDS THAT WILL BE IMPACTED WITHIN 100 FEET, AND INSIDE OF THE WELL PAD LOD AND WILL NEED TO BE PERMITTED THROUGH THE APPROPRIATE AGENCIES, THEREFOR A WAIVER WILL BE REQUESTED. THERE ARE NO EPHEMERAL, INTERMITTENT, OR PERENNIAL STREAM IMPACTS WITHIN THE LOD THAT WILL NEED TO BE PERMITTED.
- 4. THERE ARE NO NATURALLY PRODUCING TROUT STREAMS WITHIN 300 FEET OF THE WELL PAD AND LOD.
- THERE ARE NO GROUNDWATER INTAKE OR PUBLIC WATER SUPPLY FACILITIES WITHIN 1,000 FEET OF THE WELL PAD AND LOD. 6. THERE ARE NO APPARENT EXISTING WATER WELLS OR DEVELOPED SPRINGS WITHIN 250 FEET OF THE WELL(S) TO BE DRILLED.
- 7. THERE ARE NO OCCUPIED DWELLINGS OR AGRICULTURAL BUILDINGS LARGER THAN 2,500 SQUARE FEET WITHIN 625 FEET OF THE CENTER OF THE WELL PAD.



SCALE PLOTTING.

WETZEL COUNTY ROAD MAP

DESIGN CERTIFICATION:

THE DRAWINGS, CONSTRUCTION NOTES, AND REFERENCE DIAGRAMS ATTACHED HERETO HAVE BEEN PREPARED IN ACCORDANCE WITH THE WEST VIRGINIA CODE OF STATE RULES, DIVISION OF ENVIRONMENTAL PROTECTION, OFFICE OF OIL AND GAS CRS 35-8.



REQUIRES THAT YOU CALL TWO BUSINESS DAYS BEFORE YOU DIG IN THE STATE OF WEST VIRGINIA. IT'S THE LAW!

WEST VIRGINIA STATE LAW

