



STATE OF WEST VIRGINIA
DEPARTMENT OF MINES
OIL AND GAS DIVISION

NOTICE OF PROPOSED LOCATION OF OIL AND GAS WELL

To THE DEPARTMENT OF MINES,
Charleston, W. Va.

COAL OPERATOR OR COAL OWNER	Clyde Kelly
ADDRESS	NAME OF WELL OPERATOR 1814 Spring Street Parkersburg, W. Va.
COAL OPERATOR OR COAL OWNER	COMPLETE ADDRESS
ADDRESS	April 29, 19 50
OWNER OF MINERAL RIGHTS	PROPOSED LOCATION
RFD 2, Walker, W. Va.	Walker District
ADDRESS	Wood County
	Well No. 2 39° 15' 71° 20'
	David K. Reese Farm

GENTLEMEN:

The undersigned well operator is entitled to drill upon the above named farm or tract of land for oil and gas, having fee title thereto, (or as the case may be) under grant or lease dated April 7, 1950, made by South Penn Natural Gas Co. to A. R. Kelly and assigned to Clyde Kelly, and recorded on the _____ day of Now in Office of Wood Co. Clerk to be recorded in the office of the County Clerk for said County in Book _____, page _____.

The enclosed plat was prepared by a competent engineer and shows the proposed location of a well to be drilled for oil and gas by the undersigned well operator on the farm and in the Magisterial District and County above named, determined by survey and courses and distances from two permanent points, or land marks.

The undersigned well operator is informed and believes there are no coal operators operating beds of coal beneath said farm or tract of land on which said well is located, or within 500 feet of the boundaries of the same, who have mapped their workings and filed their maps as required by law, excepting the coal operators or coal owners (if any) above named as addressees.

The above named coal operators or coal owners (if any) are notified that any objections they may desire to make to such proposed location, or which they are required to make by Section 3 of said Code, if the drilling of a well at said proposed location will cause a dangerous condition in or about their respective coal mines, must be received by, or filed with the Department of Mines within ten* days from the receipt of a copy of this notice and accompanying plat by said Department. Said coal operators are further notified on request and that all such objections must set forth as definitely as is reasonably possible the ground or grounds on which such objections are based and indicate the direction and distance the proposed location should be moved to overcome same.

(The next paragraph is to be completed only in Department's copy.)

Copies of this notice and the enclosed plat were mailed by registered mail, or delivered to the above named coal operators or coal owners at their above shown respective address _____ day _____ before, or on the same day with the mailing or delivery of this copy to the Department of Mines at Charleston, West Virginia.

Very truly yours,

Address of Well Operator }

WELL OPERATOR
Clyde Kelly
1814 Spring St.
STREET
Parkersburg,
CITY OR TOWN
West Virginia
STATE

12/15/2023



*Section 3 . . . If no such objections be filed or be found by the department of mines, within said period of ten days from the receipt of said notice and plat by the department of mines, to said proposed location, the department shall forthwith issue to the well operator a drilling permit reciting the filing of such plat, that no objections have been made by the coal operators to the location, or found thereto by the department, and that the same is approved and the well operator authorized to proceed to drill at said location.

318

A-10.

May 11, 1950

Mr. Clyde Kelly
1814 Spring Street
Parkersburg, West Virginia

Dear Sir:

Enclosed is permit WCC-318 to drill Well
No. 2 on the David K. Reeco Farm, Walker District,
Wood County.

Very truly yours,

Administrative Assistant
OIL AND GAS DIVISION

CWH:K
Encl-2

CC: Inspector O. C. Howard

RECEIVED

12/15/2023



STATE OF WEST VIRGINIA
DEPARTMENT OF MINES
OIL AND GAS DIVISION

B-1

WELL RECORD

Permit No. W00-318

Oil or Gas Well DRY
(KIND)

Company Clyde Kelly
Address 1713 Lynn St.
Farm David K. Reese Acres 132
Location (waters) Stillwell
Well No. 2 Elev. 940
District Walker County Wood
The surface of tract is owned in fee by David K. Reese
RFD 2 Address Walker, W. Va.
Mineral rights are owned by David K. Reese
RFD 2 Address Walker, W. Va.
Drilling commenced July 15
Drilling completed July 27
Date Shot From To
With
Open Flow /10ths Water in Inch
/10ths Merc. in Inch
Volume Cu. Ft.
Rock Pressure lbs. hrs.
Oil bbls., 1st 24 hrs.
Fresh water feet feet
Salt water feet feet

Casing and Tubing	Used in Drilling	Left in Well	Packers
Size			
16			Kind of Packer
13			
10	20		Size of
8 1/4	598		Depth set
6 1/2	1091		
5 3/16			Perf. top
3			Perf. bottom
2			Perf. top
Liners Used			Perf. bottom

CASING CEMENTED SIZE No. Ft. Date
COAL WAS ENCOUNTERED AT FEET INCHES
FEET INCHES FEET INCHES
FEET INCHES FEET INCHES

Formation	Color	Hard or Soft	Top	Bottom	Oil, Gas or Water	Depth Found	Remarks
Top	brown	soft	0	10			
Red	Red	Soft	10	35			
W. Slate	w	soft	35	70			
Sand	white	hard	70	115			
R. Rock	red	soft	115	140			
W. Slate	white	soft	140	155			
Red Rock	red	hard	155	195			
Shells	grey	soft	195	245			
Red Rock	red	soft	245	260			
Lime	hard	white	260	285			
Red Rock	soft	red	285	331			
Shells	hard	grey	331	346			
Red Rock	soft	red	346	365			
Sand	grey	hard	365	395			
Red Rock	red	soft	395	420			
Shells	grey	hard	420	478			
Red Rock	red	hard	478	520			
Slate	white	soft	520	690			
Red Rock	red	hard	690	710			
Lime	white	hard	710	730			
Slate	dark	soft	730	740			
Red Rock	red	soft	740	865			
Slate	dark	soft	865	880			
Red Rock	red	hard	880	948			
Lime	white	hard	948	975			
Red Rock	red	soft	975	990			
Slate	dark	soft	990	1050			
Slate	black	hard	1050	1065			
Pink Rock	pink	hard	1065	1086			
Blue Lime	blue	hard	1086	1095			
Sand							
(Big Dunkard) W		soft	1095	1145			
Slate	black	soft	1145	1180			



fresh water 395

12/15/2023

B-2

STATE OF WEST VIRGINIA
DEPARTMENT OF MINES
OIL AND GAS DIVISION

INSPECTOR'S PLUGGING REPORT

Permit No. Woo 318P Well No. 2

COMPANY Clyde Kelly ADDRESS Parkhurst W Va.

FARM David H Reese DISTRICT Walker COUNTY Wood

Filling Material Used Clay and cement

Liner Location Amount Packer Location

PLUGS USED AND DEPTH PLACED			BRIDGES	CASING AND TUBING		
CEMENT-THICKNESS	WOOD-SIZE	LEAD	CONSTRUCTION-LOCATION	RECOVERED	SIZE	LOST
	Clay		1180-1120			
	10' 1/2" stake		1120-1105			
Pulling on 6 5/8" casing						

Drillers' Names R B Hunt Leroy Morris

Remarks:



8/2-1950
DATE

I hereby certify I visited the above well on this date.

W. S. Howard

DISTRICT WELL INSPECTOR
12/15/2023

STATE OF WEST VIRGINIA
DEPARTMENT OF MINES
OIL AND GAS DIVISION

INSPECTOR'S WELL REPORT

Permit No. _____

Oil or Gas Well _____
(KIND)

	CASING AND TUBING	USED IN DRILLING	LEFT IN WELL	PACKERS
Company _____				
Address _____	Size			
Farm _____	16			Kind of Packer _____
Well No. _____	13			
District _____ County _____	10			Size of _____
Drilling commenced _____	8 1/4			
Drilling completed _____ Total depth _____	6 5/8			Depth set _____
Date shot _____ Depth of shot _____	5 3/16			
Initial open flow _____ /10ths Water in _____ Inch	3			Perf. top _____
Open flow after tubing _____ /10ths Merc. in _____ Inch	2			Perf. bottom _____
Volume _____ Cu. Ft.	Liners Used			Perf. top _____
Rock pressure _____ lbs. _____ hrs.				Perf. bottom _____
Oil _____ bbls., 1st 24 hrs.	CASING CEMENTED _____	SIZE _____	No. FT. _____	Date _____
Fresh water _____ feet _____ feet	COAL WAS ENCOUNTERED AT _____	FEET _____	INCHES _____	
Salt water _____ feet _____ feet	_____	FEET _____	INCHES _____	FEET _____ INCHES _____

Drillers' Names _____

Remarks:

DATE

DISTRICT WELL INSPECTOR

12/15/2023

B-3

STATE OF WEST VIRGINIA
DEPARTMENT OF MINES
OIL AND GAS DIVISION

INSPECTOR'S PLUGGING REPORT

Permit No. Woo 318 P Well No. 2

COMPANY Chas Kelly ADDRESS Parkersburg W Va

FARM David R Reese DISTRICT Walker COUNTY Wood

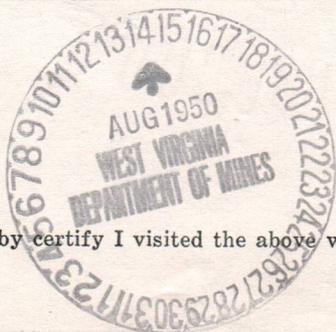
Filling Material Used Clay and cement

Liner Location Amount Packer Location

PLUGS USED AND DEPTH PLACED			BRIDGES	CASING AND TUBING		
CEMENT-THICKNESS	WOOD-SIZE	LEAD	CONSTRUCTION-LOCATION	RECOVERED	SIZE	LOST
	<u>Clay</u>		<u>1110 - 1029</u>			
<u>10'</u>	<u>4"</u>		<u>1029 - 1014</u>			
	<u>Bridg</u>		<u>400</u>			
	<u>Clay</u>		<u>400 to surface</u>			

Drillers' Names OP V Hunt Leroy Morris

Remarks:



8/8-1950
DATE

I hereby certify I visited the above well on this date.

[Signature]
DISTRICT WELL INSPECTOR
12/15/2023

STATE OF WEST VIRGINIA
DEPARTMENT OF MINES
OIL AND GAS DIVISION

INSPECTOR'S WELL REPORT

Permit No. _____

Oil or Gas Well _____
(KIND)

		CASING AND TUBING	USED IN DRILLING	LEFT IN WELL	PACKERS
Company _____					
Address _____		Size			
Farm _____		16			Kind of Packer _____
Well No. _____		13			
District _____ County _____		10			Size of _____
Drilling commenced _____		8 1/4			
Drilling completed _____ Total depth _____		6 5/8			Depth set _____
Date shot _____ Depth of shot _____		5 3/16			
Initial open flow _____ /10ths Water in _____ Inch		3			Perf. top _____
Open flow after tubing _____ /10ths Merc. in _____ Inch		2			Perf. bottom _____
Volume _____ Cu. Ft.		Liners Used			Perf. top _____
Rock pressure _____ lbs. _____ hrs.					Perf. bottom _____
Oil _____ bbls., 1st 24 hrs.		CASING CEMENTED _____ SIZE _____ No. FT. _____ Date _____			
Fresh water _____ feet _____ feet		COAL WAS ENCOUNTERED AT _____ FEET _____ INCHES			
Salt water _____ feet _____ feet		_____ FEET _____ INCHES _____ FEET _____ INCHES			

Drillers' Names _____

Remarks: _____

DATE

DISTRICT WELL INSPECTOR

12/15/2023



STATE OF WEST VIRGINIA
DEPARTMENT OF MINES
OIL AND GAS DIVISION

NOTICE OF INTENTION TO PLUG AND ABANDON WELL

(REQUIRED BY SECTION 9, ARTICLE 4, CHAPTER 22 OF THE CODE)

To THE DEPARTMENT OF MINES,
Charleston, W. Va.

<p>No. Coal</p> <hr/> <p>COAL OPERATOR OR COAL OWNER</p> <hr/> <p>ADDRESS</p> <hr/> <p>COAL OPERATOR OR COAL OWNER</p> <hr/> <p>ADDRESS</p> <hr/> <p>Clyde Kelly XXXXXXXXXXXX</p> <hr/> <p>LEASE OR PROPERTY OWNER</p> <hr/> <p>XXXXXXXXXXXX Parkersburg, W. Va.</p> <hr/> <p>ADDRESS</p>	<p>Clyde Kelly</p> <hr/> <p>NAME OF WELL OPERATOR</p> <hr/> <p>1713 Lynn St. Parkersburg, W. Va.</p> <hr/> <p>COMPLETE ADDRESS</p> <hr/> <p>July 27</p> <hr/> <p>19⁵⁰</p> <hr/> <p>WELL TO BE ABANDONED</p> <hr/> <p>Walker</p> <hr/> <p>District</p> <hr/> <p>Wood</p> <hr/> <p>County</p> <hr/> <p>Well No. 2</p> <hr/> <p>David K. Reese</p> <hr/> <p>Farm</p>
---	--

Gentlemen:—

The undersigned well operator is about to abandon the above described well and will commence
As Soon as Possible
NOTIFY INSPECTOR O. C. HOWARD, PHONE GRANTSVILLE 108, 24 HOURS IN
ADVANCE OF PLUGGING DATE
the work of plugging and abandoning said well on the _____ day of _____, 19 ____,
(which date shall not be less than five days after the day on which this notice so mailed is received,
or in due course should be received by the Department of Mines.)

This notice is given you in order that your respective representatives may be present at the
plugging and filling of said well. You are further notified that whether you are represented or not
represented the undersigned will proceed on that date, or shortly thereafter, to plug and fill said
well in the manner required by Section 10, Article 4, Chapter 22 of the Code and given in detail on the
reverse side of this notice, in "Work Order."

This notice is being mailed by registered mail to each of you at the above addresses on the
above date.



Very truly yours,

Well Operator.

12/15/2023

NOTE: Upon the abandonment of all wells drilled prior to June 1, 1929, a plat prepared by a competent
engineer, showing the district and county in which the tract of land is located, the name and acreage of same,
the names of the owners and adjacent tracts, and the location of the about to be abandoned well, determined
by survey, and the courses and distances of such well from two permanent points or landmarks on said tract, shall
be submitted with this notice.

(Over)

W00318 - PERMIT NUMBER

PROPOSED MANNER OF PLUGGING AND FILLING WELL

(REQUIRED BY RULES AND REGULATIONS)

WEST VIRGINIA DEPARTMENT OF MINES
OIL AND GAS DIVISION
WORK ORDER

Well to be plugged and filled as follows:

TOTAL DEPTH 1180
8 1/2 CASING 596
6 5/8 CASING 1091

Fill with Red Clay from 1180 to ~~1088~~ 1120
Neat cement 1088 to 1070
5' Crushed stone on top of cement plug sealing off Dunkard Sand

~~Fill with Red Clay from 1088 to 1070~~
Pull 2 Joints 6 5/8 Casing, and continue filling with RED CLAY
to 1086.

Neat cement 1086 to 1076
5' Crushed stone on top of cement plug thus sealing hole both
below and above 6 5/8 casing seat.

Pull 6 5/8 casing as balance of hole is filled and plugged

Continue filling with red clay to 690 feet (Pull 8 1/2 Casing)
Set permanent bridge at 400 feet, and continue filling with
red clay to the surface

Set marker as directed in regulations of 1931

To the Department of Mines
Coal Owner or Operator,
Lease or Property Owner.

Gentlemen:

This "work order" is submitted for your approval and concurrence and unless notified of your disapproval or non-concurrence, the undersigned will proceed with the plugging and filling of said well in the above described manner on the date stated in the notice of intention to plug and abandon the said well on opposite side of this sheet.

Very truly yours,



Well Operator.

No objections have been filed by the coal owner or coal operator, or any available adjacent lease or property owners or interposed by the Department of Mines to the manner herein described for the plugging and filling of the well above mentioned. Therefore, the same is hereby approved and

27 day of July, 19 50.

DEPARTMENT OF MINES
Oil and Gas Division

By: C. N. Hall

NOTE: This "work order" shall be filed in triplicate, one copy for the files of the Department of Mines; one to be approved or corrected and returned to the well operator as his authority for plugging said well; and one for the well inspector.

STATE OF WEST VIRGINIA
DEPARTMENT OF MINES
OIL AND GAS DIVISION

AFFIDAVIT OF PLUGGING AND FILLING WELL

AFFIDAVIT SHOULD BE MADE IN TRIPPLICATE, ONE COPY MAILED TO THE DEPARTMENT, ONE COPY TO BE RETAINED BY THE WELL OPERATOR AND THE THIRD COPY (AND EXTRA COPIES IF REQUIRED) SHOULD BE MAILED TO EACH COAL OPERATOR AT THEIR RESPECTIVE ADDRESSES.

NO COAL

COAL OPERATOR OR OWNER: Clyde Kelly
 ADDRESS: 1713 Lynn St., Parkersburg, W. Va.

COAL OPERATOR OR OWNER: August 5, 1950
 ADDRESS: Walker, District
 Wood, County

LEASE OR PROPERTY OWNER: David K. Reese, Farm
 ADDRESS: Well No. 2


STATE INSPECTOR SUPERVISING PLUGGING: Mr. O. C. Howard

AFFIDAVIT

STATE OF WEST VIRGINIA, }
 County of Wood } ss:

Arthur Moats and ~~Raymond Hunt~~ Raymond Hunt being first duly sworn according to law depose and say that they are experienced in the work of plugging and filling oil and gas wells and were employed by Clyde Kelly, well operator, and participated in the work of plugging and filling the above well, that said work was commenced on the 2nd day of August, 1950, and that the well was plugged and filled in the following manner:

SAND OR ZONE RECORD	FILLING MATERIAL			PLUGS USED	CASING	
	FORMATION	CONTENT	FROM TO		SIZE & KIND	CSG PULLED
Dunkard Sand	Red Clay		1145 1120			
	Cement		1120 1110			
	Cr. Stone		1110 1105			
	Red Clay		1105 1086			
	Cement		1086 1076	10	v20	none
	Cr. Stone		1076 1071	8	598	none
Red Rock, Slate and shells	Red Clay		1071 690	6"	1091	none
	Red Clay to Surface					
COAL SEAMS	DESCRIPTION OF MONUMENT					
(NAME)	DAVID K. REESE NO. 2					
(NAME)	Permit W00-318-P					
(NAME)	Clyde Kelly					
(NAME)	August 5, 1950					



and that the work of plugging and filling said well was completed on the 5th day of August 1950

And further deponents saith not.

Sworn to and subscribed before me this 7th day of August, 1950.

My commission expires:

May 3 1957

Arthur S. Moats

Raymond Hunt

J. E. Anderson

Notary Public.

Permit No. W00-318-P

1715
1716

1000

100

100

David A. Hoese

Dr. C. J. Howard

George A. Howard

Clyde Kelly

100

1180	1185	Red Clay	1000
1190	1195	Cement	1000
1200	1205	Cr. Stone	1000
1210	1215	Red Clay	1000
1220	1225	Cement	1000
1230	1235	Cr. Stone	1000
1240	1245	Red Clay	1000
1250	1255	Red Clay	1000

1000
1000
1000

10
10
10

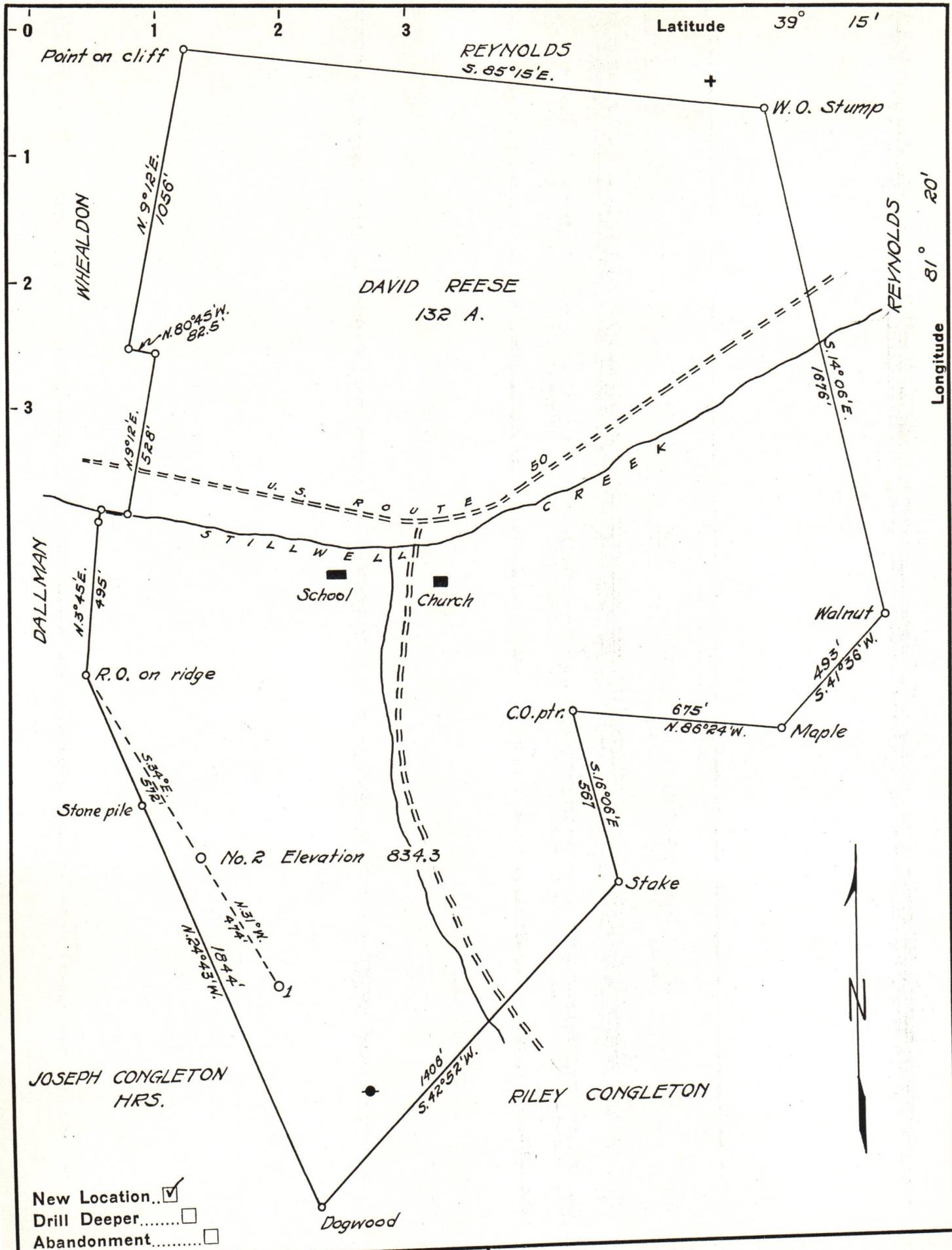
1000
1000

1000 to 1000

1000
1000

12/15/2023

1000



New Location...
 Drill Deeper.....
 Abandonment.....

Company CLYDE KELLY
 Address PARKERSBURG, W. VA.
 Farm DAVID REESE
 Tract _____ Acres 132 Lease No. _____
 Well (Farm) No. 2 Serial No. _____
 Elevation (Spirit Level) 834.3
 Quadrangle ELIZABETH
 County WOOD District WALKER
 Engineer B. F. RINEHART
 Engineer's Registration No. 648
 File No. _____ Drawing No. 733-WW
 Date Apr. 22, 1950 Scale 1 in. = 400 ft.

STATE OF WEST VIRGINIA
 DEPARTMENT OF MINES
 OIL AND GAS DIVISION
 CHARLESTON

WELL LOCATION MAP
 FILE NO. W00-318

12/15/2023
 + Denotes location of well on United States Topographic Maps, scale 1 to 62,500, latitude and longitude lines being represented by border lines as shown.

- Denotes one inch spaces on border line of original tracing.

"IMPERIAL" TRACING CLOTH
 K & E CO., N. Y.