

west virginia department of environmental protection

Office of Oil and Gas 601 57th Street, S.E. Charleston, WV 25304 (304) 926-0450 fax: (304) 926-0452

Harold D. Ward, Cabinet Secretary www.dep.wv.gov

Tuesday, December 14, 2021 WELL WORK PLUGGING PERMIT Coal Bed Methane Well Plugging

BOONE EAST DEVELOPMENT CO. PO BOX 261 JULIAN, WV 25529

Re: Permit approval for PC-014-A 47-109-02585-00-00

This well work permit is evidence of permission granted to perform the specified well work at the location described on the attached pages and located on the attached plat, subject to the provisions of Chapter 22 of the West Virginia Code of 1931, as amended, and all rules and regulations promulgated thereunder, and to any additional specific conditions and provisions outlined in the pages attached hereto. Notification shall be given by the operator to the Oil and Gas Inspector at least 24 hours prior to the construction of roads, locations, and/or pits for any permitted work. In addition, the well operator shall notify the same inspector 24 hours before any actual well work is commenced and prior to running and cementing casing. Spills or emergency discharges must be promptly reported by the operator to 1-800-642-3074 and to the Oil and Gas Inspector.

Upon completion of the plugging well work, the above named operator will reclaim the site according to the provisions of WV Code 22-6-30. Please be advised that form WR-38, Affidavit of Plugging and Filling Well, is to be submitted to this office within 90 days of completion of permitted well work, as should form WR-34 Discharge Monitoring Report within 30 days of discharge of pits, if applicable. Failure to abide by all statutory and regulatory provisions governing all duties and operations hereunder may result in suspension or revocation of this permit and, in addition, may result in civil and/or criminal penalties being imposed upon the operators.

Per 35 CSR 4-5.2.g this permit will expire in two (2) years from the issue date unless permitted well work is commenced. If there are any questions, please feel free to contact me at (304) 926-0450.

Chief

James A Martin

Operator's Well Number: PC-014-A

Farm Name: HEARTWOOD FORESTLAND

U.S. WELL NUMBER: 47-109-02585-00-00

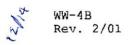
Coal Bed Methane Well Plugging Date Issued: 12/14/2021 I

PERMIT CONDITIONS

West Virginia Code § 22-6-11 allows the Office of Oil and Gas to place specific conditions upon this permit. Permit conditions have the same effect as law. Failure to adhere to the specified permit conditions may result in enforcement action.

CONDITIONS

- 1. All pits must be lined with a minimum of 20 mil thickness synthetic liner.
- 2. In the event of an accident or explosion causing loss of life or serious personal injury in or about the well or while working on the well, the well operator or its contractor shall give notice, stating the particulars of the accident or explosion, to the oil and gas inspector and the Chief within twenty-four (24) hours.
- 3. Well work activities shall not constitute a hazard to the safety of persons.

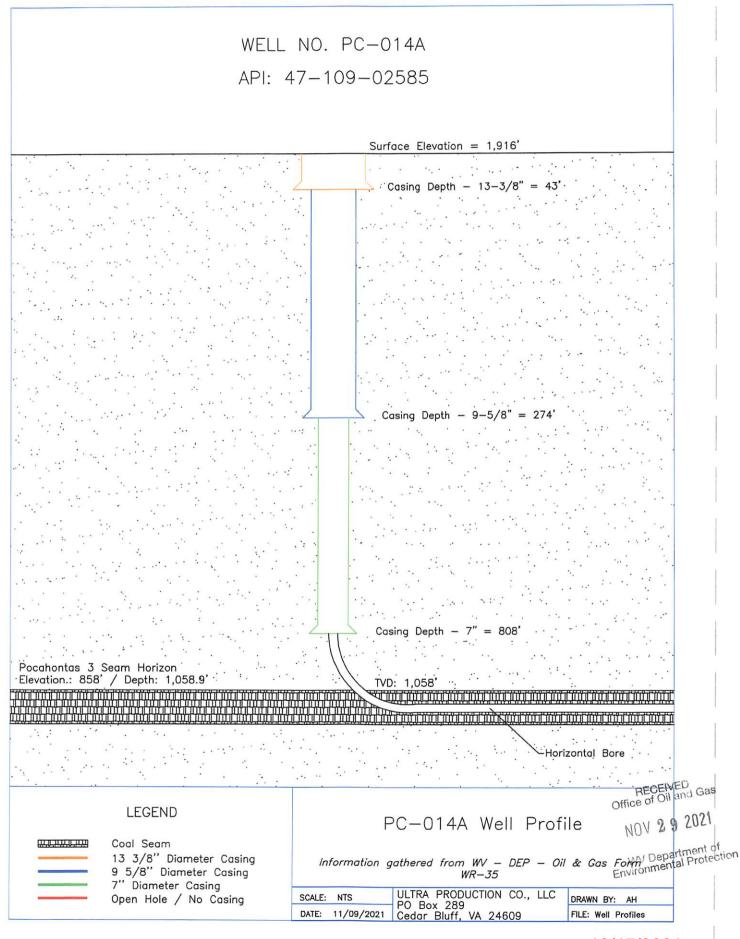


1) Date 10/29	albs V	Anna -		20 21	
2) Operator Well No.		Α	-		
3) API Well				- 02585	_


CBM

STATE OF WEST VIRGINIA DEPARTMENT OF ENVIRONMENTAL PROTECTION OFFICE OF OIL AND GAS

	OFFICE OF OIL AND GAS				
	APPLICATION FOR A PERM	IIT TO PLUG AND ABANDON			
4)	Well Type: Oil/ Gas X _/ Liquid	injection/ Waste disposal/			
		erground storage) Deep/ Shallow X			
5)	Location: Elevation 1916.25	Watershed Big Branch of Guyandotte River			
-,	District Baileysville	County Wyoming Quadrangle Pineville			
6)	Well Operator Boone East Development Co., LLC	7)Designated Agent			
01	Address 636 Shelby Street, 3rd Floor	Address			
	Bristol, TN 37620	Address			
0.	Oil and Con Income to be perified	D) Diversing Contractor			
8)	Oil and Gas Inspector to be notified Name Gary Kennedy	9) Plugging Contractor Name Ultra Production Company, LLC			
	Address 66 Old Church Lane Pipestem, WV 25979	Address PO Box 289			
	ripestern, WV 20979	Cedar Bluff, VA 24609			
:	to be plugged in its entirety using Class A cement from a depth of 1,058.9 feet to the surface. A n surface to no less than 30" above the surface filled with cement and follow further requirements	pmental horizontal CBM well PC-014A is intended with no more than 3% CaCl2, and no other additives nonument will be placed no less than 10' below the with a minimum of 6" casing. The casing shall be of WV State Code 35 CSR 4 Section 5.5 Identification al CBM production wells PC-014B (47-109-02586) and ready approved for plugging.			
work	fication must be given to the district of can commence. To order approved by inspector	l and gas inspector 24 hours before permitted Date 11/22/21			
Work	c order approved by inspector	Date 11/22/21			



As-Drilled Aerial 47-109-02585



NOV 29 2021

WV Department of Environmental Protection

35CSR4

NOV 2 9 2021

should contain the name, address and telephone number of the person filing the comment, the well operator's name and well number, and the approximate location of the person filing the comment, the well operator's indicated in the permit application. Comments may be accompanied by other pertinent documents in support of the comment. Other than as prescribed in this rule, no particular form for the comment is prescribed.

5.5. Identification Markings.


- 5.5.a. Every well shall have attached or stamped, in a permanent manner, the API identification number which consists of the state (47), county (001 through 109), and permit number. Such number shall be no less than one-half (1/2) inch in height and detectable by any interested person approaching the well. Any additional information the well operator may desire to display may be incorporated in the permanent identification plat or stamp in such a manner that it will not confuse or distort the permanent API identification number.
- 5.5.b. Except as provided below, upon the completion of the plugging and filling of any abandoned well, a permanent monument or marker consisting of a length of pipe (minimum diameter size six (6) inches) filled with concrete (or the equivalent thereof if approved by the Chief) shall be erected over the well; the marker shall extend no less than thirty (30) inches above the surface and not less than ten (10) feet below the surface and into the well, and shall be sealed with concrete for the purpose of making the marker permanent. The API well identification number which consists of the state (47), county (001 through 109), and permit number shall be attached or stamped in a permanent manner to said monument; and such numbering shall be no less than one half (1/2) inch in height and detectable by any interested person approaching the marker. The erection of the marker shall in no way interfere with the bleeder pipe from the well where such pipe is required, or the vent or other device installed pursuant to W. Va. Code § 22-6-24. Such manner shall be accurately described on Form WR-38, "Affidavit of Plugging and Filling Well" (see subsection 13.10 below) as to time and manner of plugging and filling the well, and shall be approved by the Chief as a satisfactory landmark that may be used as such in the location of adjacent wells. Two (2) permanent reference points with courses and distances from the abandoned well shall be designated and prescribed on the plat required by subdivision 5.2.d above in the form prescribed by section 9 below, accompanying Form WW-4, "Notice of Intention to Plug and Abandon a Well," if any change in the plat is necessary, accompanying Form IV-38, "Affidavit of Plugging and Filling Well" (see subsection 13.10 below).
- 5.6. Parties Responsible. All contractors and drillers, including all service companies carrying on business or doing work in oil and gas fields in West Virginia, as well as lease holders and operators generally, shall take notice of and are hereby directed to observe and apply the provisions of W. Va. Code § 22-6 and this rule; and all contractors, drillers, service companies and operators shall be held responsible for violations thereof.

5.7. Evidence of Performance.

- 5.7.a. After the completion of the work authorized to be done by any permit required by W. Va. Code § 22-6-6, the permittee shall comply with filing requirements of W. Va. Code § 22-6-22 and section 12 of this rule.
- 5.7.b. In addition to the requirements of subdivision 5.7.a, following completion of plugging a well, the permittee shall also comply with the affidavit requirements of W. Va. Code § 22-6-23 and subsection 13.10 below.

MSHA 101C

REVISED MAY 11, 2010
ADDENDUM TO VENTILATION PLAN
SPARTAN MINING COMPANY
ROAD FORK #51 MINE
MSHA ID# 46-01544
WVOMHST PERMIT # U-4001-05



PROCEDURE FOR MINING THROUGH HORIZONTAL COALBED METHANE WELLS

Background:

It is anticipated that the in-seam methane in some of the Mine #51 reserve areas will be reduced prior to mining by development of both horizontal and vertical coalbed methane wells, with horizontal wells being the predominant methodology. It is anticipated that the horizontal wells will be multi-lateral and of pinnate pattern, similar to the CDX Gas, Inc. wells drilled in adjacent reserve areas. The surface wellheads for the horizontal wells will typically be 800° or more above the pavement of the coal seam. Each lateral wellbore in the coal seam will be 4" to 6" in diameter, and may be up to 4,000° in length inseam.

Mine #51 will employ the continuous mining room-and-pillar method of mining. It is anticipated that each lateral wellbore will be mined through at least once.

A factor of major importance to be considered for the case of Road Fork #51 Mine to mine through horizontal coalbed methane wells is that the mine is ventilated via a predominantly positive pressure ventilation system. This blowing type fan system greatly enhances the proposed procedures and safety procedures outlined through this addendum in that positive pressure is constantly applied against any intersected wellbore. A 9 ft diameter return shaft with exhausting fan is within the system and does assist the system is a push/pull scenario, but the positive pressure effect far overpowers the negative pressure effect leaving the exhausting fan to act primarily as a helper fan. With the open atmosphere vertical well bore, ventilation air at the intersection of the lateral well bore will effectively seek to vent itself to the open atmosphere through the well bore and vertical well, the path of least resistance. Any gas accumulating in the lateral bores will have to build to a pressure exceeding the ventilation pressure of the fan before it will vent to the mine void. This is in the direct opposite of exhaust fan systems which are REGEIVED norm in the industry and have a negative pressure effect.

NOV 2 9 2021

Wells to be encountered or intersected at this time.

WV Department of ovironmental Protection


Be advised that each coal bed methane well system consists of two vertical wellbores with a common set of horizontal production wellbores or branch line system. The first vertical well drilled is the well or bore from which all horizontal legs and branches are developed. The second vertical well drilled is the actual production well. This second vertical well is the conduit by which the gas is brought to the surface as well as any water or impurities that accumulate at the bottom of the vertical well during the extraction process. No vertical wells are currently proposed for cut through. See Attachment - Cross-Section of Typical Well System.

Well no PC-002A was drilled prior to PC-002B and was used to drill or establish the horizontal branch system. Its API No. is 47-109-02724. The well was then intersected by the production well PC-002B. Well PC-002A is a non-producing well.

Well no. PC-002B was drilled and began initial production on 12/12/06. Its API No. is 47-109-02725. The horizontal bore diameter is 4 5/8" diameter. The vertical well is cased with 7" diameter casing,

APPROVED

REVISED MAY 11, 2010 ADDENDUM TO VENTILATION PLAN SPARTAN MINING COMPANY ROAD FORK #51 MINE M8HA ID# 46-01544 WVOMHST PERMIT # U-4001-05



cemented in place, to a depth of 726' or 87' above the coal seam. The well's maximum horizontal depth is 3,414 ft. The horizontal legs are completely within the Pocahontas No. 3 coal seam. The well is not yet abandoned but will be abandoned shortly after issuance of this revision. The current average production pressure is -3 p.s.i. (gauge) as the well is operated on vacuum. Current average production is 72 MCF/day. Maximum average production of 618 MCF/day occurred in January, 2007. The well has produced a total of 324,573 MCF through the end of 2009. A summary of the well's production history, taken from the WVDEP Office of Oil & Gas website, is attached. Peak well pressure would have occurred prior to initial production in December, 2006 and is estimated to have been 352 p.s.i. or less, based on 813' of seam cover. Average well life is estimated at 5 years.

Well no.PC-003A was drilled prior to PC-003B and was used to drill or establish the horizontal branch system. Its API No. is 47-109-02768. The well was then intersected by the production well PC-003B. Well PC-002A is a non-producing well.

Well no. PC-003B was drilled and began initial production on 12/21/06. Its API No. is 47-109-02769. The horizontal bore diameter is 4 5/8" diameter. The vertical well is cased with 7" diameter casing, cemented in place, to a depth of 909, or 184 above the coal seam. The well's maximum horizontal depth is 3,944 ft. The horizontal legs are completely within the Pocahontas No. 3 coal seam. The well is not yet abandoned but will be abandoned shortly after issuance of this revision. The current average production pressure is -1 p.s.i. (gauge) as the well is operated on vacuum. Current average production is 87 MCF/day. Maximum average production of 895 MCF/day occurred in April, 2007. The well has produced a total of 361959 MCF through the end of 2009. A summary of the well's production history, taken from the WVDEP Office of Oil & Gas website, is attached. Peak well pressure would have occurred prior to initial production in December, 2006 and is estimated to have been 473 p.s.i. or less, based on 1,093' of seam cover. Average well life is estimated at 5 years.

Equipment used to drill the well and borings was not immediately available from the well operator. The accuracy of the machine was reported from the operator as a maximum deviation of 25 feet in 3,000 feet of boring. That equates to an accuracy of +/- 0.48 degrees or 0 degrees 28 minutes and 39 seconds. We propose an accuracy factor over double that or +/- 1 degree plus an addition static barrier of 50 feet. Office of Oil and Gas


Procedure for Mining Within 50' + 1 Degree Factor of A Horizontal Wellbore:

NOV 2 9 2021

Prior to mining within 50' + 1 degree deviation or accuracy factor (tangent of 1 degree multiplies mental Protection by the length of the horizontal wellbore at the anticipated cut-through point) of a horizontal wellbore, Spartan Mining Company ("Spartan") will verify that the following procedures have been performed on the well:

1. Prior to the mining unit entering the minimum barrier zone established for the CBM well and/or well bores or set of intersections, a notice from a professional engineer will be submitted to the District Manager noting that a review of the proposed method(s) to prepare coal bed methane wells for intersection has been completed and that the applicability of the proposed system or procedures in regard to the mine specific conditions is appropriate. A section advancing seven procedures in regard to the mine specific conditions is appropriate.

REVISED MAY 11, 2010 ADDENDUM TO VENTILATION PLAN SPARTAN MINING COMPANY ROAD FORK #51 MINE M&HA ID# 46-01544 WVOMHST PERMIT # U-4001-05



entries, all entries intersecting a single well bore would be deemed a set of intersections and one would be deemed

- 2. The well will be vented to outside atmospheric pressure for at least 8 hours.
- 3. A volume of fresh water sufficient to fill the horizontal (lateral) wellbores, plus 25%, will be injected into the well. Fresh water will be injected at an approximate flow rate of 2,500 gph. Fresh water only injection will be gravity fed, not pressure injected. A daily record of water quantities pumped and pumping times will be recorded and maintained.
- 4. A volume of gel, sufficient to fill the horizontal wellbores plus 25% excess, will be injected into the well. Gel formulation will be a simple mixture of made up of 2% to 4% bentonite and fresh water with no other additives. The bentonite and water formulation will be pumped at an approximate flow rate of 2,500 gph and with either (a) sufficient pressure to attain a bottom hole pressure of approximately 500 p.s.i., or (b) sufficient volume to equal or exceed 200% of the volume of the horizontal wellbores. Because no gel has yet been pumped or injected, no background data has been gathered or obtained for this area or these strata and therefore no gel infiltration and permeability reduction data are yet available. A daily record of gel quantities pumped and pumping times will be recorded and maintained.
- 5. The well bore will be filled to the surface with fresh water, if possible, and allowed to stand for at least 72 hours, with the water level being supplemented as required. In the alternative, water will be injected into the wellbore for 72 hours at an average rate of 2 gallons per minute or more.
- 6. A record will be prepared, maintained and signed by the drill/pump operator outlining the procedures of all well or hole preparations. Specifics to be recorded shall at a minimum be as follows: 1. Time of well or hole opening for venting purposes and duration. 2. Any test results showing levels of venting gases and times. 3. Water injection showing quantities, times, pumping pressure and flow rates. 4. Gel formulation. 5. Gel quantity. 6. Pumping pressures. 7. Pumping times. 8. Quantities, flow rates and pumping times for well evacuations or bailing shall be documented as well.

Procedure for Mining Through A Horizontal Wellbore (Initial Minethrough):

Prior to mining through the first lateral wellbore of a horizontal coalbed methane well, Spartan will verify that the following procedures have been performed on the well:

RECEIVED
Office of Oil and Gas

a. The water will be bailed from the vertical section of the wellbore, as close to the coal seam elevation as practical using normal bailing equipment.

NOV 2 9 2021

b. The surface wellhead will be maintained open, so as to bring the vertical section of the wellbore Wey Department of outside atmospheric pressure.

In addition, Spartan will:

c. Notify the MSHA District Manager and the appropriate WVOMHST representative at least 72 hours prior to the anticipated minethrough time.

APPROVED

REVISED JUNE 03, 2013 ADDENDUM TO VENTILATION PLAN SPARTAN MINING COMPANY **ROAD FORK #51 MINE** MSHA ID# 46-01544 WVOMHST PERMIT # U-4001-05



- d. Drivage sites or site lines shall be installed prior to mining within 80 ft. of the projected well cutthrough. Drivage sites or site lines set in excess of 100 ft. prior to well bore intersection will not be deemed to comply with this requirement.
- e. A mobile sled or trailer will be stocked and maintained with equipment and supplies as outlined herein on the working section at all times. The sled or trailer will be positioned at or near (not to exceed 500 feet outby) the last open crosscut near the projected mine through immediately upon reaching the minimum barrier distance. The trailer or sled will be labled as "Firefighting Equipment and Emergency Supplies for CBM Minethroughs" to distinguish it from general supply or stationary equipment stores. Equipment or supplies required on this sled or trailer are:
 - 1. Firefighting equipment to include a minimum of two 10-pound fire extinguishers, 240 pounds of rock dust, fire hose of sufficient length to reach the working face and capable of delivering at least 50 gallons per minute of water at a minimum pressure of 50 psi.. The fire hose shall be located in the last open crosscut and shall be connected and ready for use but shall not be required being charged with water during the cut-through.
 - 2. Roof support supplies sufficient to handle emergency or unplanned roof control situations associated with the well mine through.
 - 3. Ventilation supplies sufficient to handle emergency or unplanned ventilation situations associated with the well mine through.
 - 4. An emergency plug or plugs to plug the mined through well bore in the event such measures are required or become necessary.
- f. An airflow quantity of at least 9,000 CFM and mean air velocity of 60 fpm shall be supplied at the mine face. This quantity shall be required beginning at the minimum barrier distance line and shall continue until mining has progressed 20 ft. past the initial mine through point. In no circumstances shall the quantity be less than that approved in the current ventilation plan if greater.
- g. Cut depths will be limited to 20 ft. from the end of the line curtain beginning at the minimum barrier distance line and continue until mining has progressed 20 ft. past the initial mine through
- h. MMU's to be performing mine throughs in areas shown as part of this revision will maintain stoppings between intake and return air courses up to and including the third connecting crosscut outby the working face.

RECEIVED
Office of Oil and Gas

i. Service all equipment to be used in the immediate area of the mine through and assure it's permissibility, prior to use, once every 24 hours during which the mine through is anticipated or

NOV 2 9 2021


j. Calibrate the continuous miner methane monitor, prior to use, once every 24 hours during which Environmental Protection the mine through is anticipated or is accounted. the mine through is anticipated or is occurring.

k. When mining, tests for methane with a hand held methane detector at least every 10 minutes from the time mining commences at the minimum barrier distance line or within thirty feet of the wellbore, whichever is greater and continue until such time as the well is intersected. Tests for methane with a hand held detector will be made immediately prior to mining through the wellbore regardless of timing.

> APPROVED JUN 2 6 2013

4710902585P

REVISED NOVEMBER 15, 2011 ADDENDUM TO VENTILATION PLAN SPARTAN MINING COMPANY ROAD FORK #51 MINE MSHA ID# 46-01544 WVOMHST PERMIT # U-4001-05



- 1. De-energize all equipment and thoroughly examine the area when the wellbore is intersected. The area will be determined safe by a certified person before mining is resumed.
- m. Once the wellbore is intersected and the area is determined safe, mining may resume. Hand held methane detector tests, however, will continue at least every 10 minutes while mining, until mining has progressed 20 feet past the initial mine through point.
- n. Once the wellbore is intersected and the area has been determined safe, mining shall continue a sufficient distance to permit adequate ventilation in or around the area of the well.
- o. No open flame shall be permitted in the area until adequate ventilation has been established around the wellbore.
- p. During the actual cutting process, no individuals shall be allowed on the return side until the well bore has been intercepted and the area has been examined by a certified person and declared safe.
- q. All workplace examinations shall be conducted on the return side of the continuous miner while the continuous miner is idle.
- r. The working place shall be free from accumulations of coal dust and coal spillage. Rock dust shall be placed on the roof, rib and floor to within 20 feet of the face when mining through the wellbore.
- s. No person shall be permitted in the area of the mine through operation except those actually engaged in the operation, including company personnel, representatives of the miners, personnel from MSHA and personnel from the appropriate State agency.
- t. Alert all personnel in the mine to the planned intersection of the well prior to their going underground if the planned intersection is to occur during their shift. This warning shall be repeated for all shifts until the well has been mined through.
- u. The mine through operation shall be under the direct supervision of a certified individual. Instructions concerning the mine through operations shall be issued only by the certified individual in charge.

RECEIVED Office of Oil and Gas

NOV **2 9** 2021

WV Department of Environmental Protection

Procedure for Mining Through A Horizontal Wellbore (Subsequent Minethroughs):

Prior to mining through a lateral wellbore of a coalbed methane well which has already had at least one lateral wellbore mined through, Spartan will verify that the following procedures have been performed on the well:

- a. The water will be bailed from the vertical section of the wellbore, as close to the coal seam elevation as practical using normal bailing equipment.
- b. The surface wellhead will be maintained open, so as to bring the vertical section of the wellborc to outside atmospheric pressure.

Page 5 of 10

In addition, Spartan will:

APPROVED


JUN 2 6 2013

MOUNT HOPE, WV

NOV 29 2011

RECEIVED VENTILATION 12/17/2021

REVISED JUNE 03, 2013 ADDENDUM TO VENTILATION PLAN SPARTAN MINING COMPANY **ROAD FORK #51 MINE** MSHA ID# 46-01544 WVOMHST PERMIT # U-4001-05



- c. Prior to the mining unit entering the minimum barrier zone of subsequent intersections or sets of intersections, a notice from a professional engineer will be submitted to the District Manager noting that a review of the proposed method(s) to prepare coal bed methane wells for intersection has been completed and that the applicability of the proposed system or procedures in regard to the mine specific conditions is still appropriate.
- d. Drivage sites or site lines shall be installed prior to mining within 80 ft. of the projected well cut-through. Drivage sites or site lines set in excess of 100 ft. prior to well bore intersection will not be deemed to comply with this requirement.
- e. A mobile sled or trailer will be stocked and maintained with equipment and supplies as outlined herein on the working section at all times. The sled or trailer will be positioned at or near (not to exceed 500 feet outby) the last open crosscut near the projected mine through immediately upon reaching the minimum barrier distance. The trailer or sled will be labled as "Firefighting Equipment and Emergency Supplies for CBM Minethroughs" to distinguish it from general supply or stationary equipment stores. Equipment or supplies required on this sled or trailer are:
 - 1. Firefighting equipment to include a minimum of two 10-pound fire extinguishers, 240 pounds of rock dust, fire hose of sufficient length to reach the working face and capable of delivering at least 50 gallons per minute of water at a minimum pressure of 50 psi.. The fire hose shall be located in the last open crosscut and shall be connected and ready for use but shall not be required being charged with water during the cut-through.
 - 2. Roof support supplies sufficient to handle emergency or unplanned roof control situations associated with the well mine through.
 - 3. Ventilation supplies sufficient to handle emergency or unplanned ventilation situations associated with the well mine through.
 - 4. An emergency plug or plugs to plug the mined through well bore in the event such measures aRECEIVED
 Office of Oil and Gas required or become necessary.

NOV 2 9 2021


f. An airflow quantity of at least 9,000 CFM and mean air velocity of 60 fpm shall be supplied at the mine face. This quantity shall be required beginning at the minimum barrier distance line and shall WV Department of continue until mining has progressed 20 ft. past the initial mine through point. In no circumstances nitial mine through point. shall the quantity be less than that approved in the current ventilation plan if greater.

- g. Cut depths will be limited to 20 ft. from the end of the line curtain beginning at the minimum barrier distance line and continue until mining has progressed 20 ft. past the initial mine through point.
- h. MMU's to be performing mine throughs in areas shown as part of this revision will maintain stoppings between intake and return air courses up to and including the third connecting crosscut outby the working face.
- i. Service all equipment to be used in the immediate area of the mine through and assure it's permissibility, prior to use, once every 24 hours during which the mine through is anticipated or is occurring.
- j. Calibrate the continuous miner methane monitor, prior to use, once every 24 hours during which the mine through is anticipated or is occurring.

APPROVED

47109025850

REVISED NOVEMBER 15, 2011
ADDENDUM TO VENTILATION PLAN
SPARTAN MINING COMPANY
ROAD FORK #51 MINE
MSHA ID# 46-01544
WVOMHST PERMIT # U-4001-05



- k. When mining, tests for methane with a hand held methane detector at least every 10 minutes from the time mining commences at the minimum barrier distance line or within thirty feet of the wellbore, whichever is greater and continue until such time as the well is intersected. Tests for methane with a hand held detector will be made immediately prior to mining through the wellbore regardless of timing.
- 1. De-energize all equipment and thoroughly examine the area when the wellbore is intersected. The area will be determined safe by a certified person before mining is resumed.
- m. Once the wellbore is intersected and the area is determined safe, mining may resume. Hand held methane detector tests, however, will continue at least every 10 minutes while mining, until mining has progressed 20 feet past the initial mine through point.
- n. Once the wellbore is intersected and the area has been determined safe, mining shall continue a sufficient distance to permit adequate ventilation in or around the area of the well.
- o. No open flame shall be permitted in the area until adequate ventilation has been established around the wellbore.
- p. During the actual cutting process, no individuals shall be allowed on the return side until the well bore has been intercepted and the area has been examined by a certified person and declared safe.
- q. All workplace examinations shall be conducted on the return side of the continuous miner while the continuous miner is idle.
- r. The working place shall be free from accumulations of coal dust and coal spillage. Rock dust shall be placed on the roof, rib and floor to within 20 feet of the face when mining through the wellbore.
- s. No person shall be permitted in the area of the mine through operation except those actually engaged in the operation, including company personnel, representatives of the miners, personnel from MSHA and personnel from the appropriate State agency.
- t. Alert all personnel in the mine to the planned intersection of the well prior to their going underground if the planned intersection is to occur during their shift. This warning shall be repeated for all shifts until the well has been mined through.

Office of Oil and Gas

u. The mine through operation shall be under the direct supervision of a certified individual. Instructions concerning the mine through operations shall be issued only by the certified individual in charge.

WV Department of Environmental Protection

MOUNT HOPE, WV

NOV 2.9 2011


Other Plan Specifics

Mining with a Parallel Wellbore

When mining parallel with a horizontal wellbore, every attempt will be made to adjust projections to intersect the wellbore in the crosscuts as opposed to continuously in the advancing entry. However, should mining be conducted such that it advances parallel and continuously cutting the wellbore, the following modifications will be made to the procedures. All other requirements and precautions listed herein shall apply.

Page 7 of 10

REVISED MAY 11, 2010 ADDENDUM TO VENTILATION PLAN SPARTAN MINING COMPANY ROAD FORK #51 MINE MSHA ID# 46-01544 WVOMHST PERMIT # U-4001-05



- 1. Cut depths will be limited to 20 ft. from the end of the line curtain.
- 2. Upon completion of the cut, the workplace shall be thoroughly examined by a certified person and declared safe.
- 3. No person(s) shall be allowed on the return side until the cut has been completed and the area declared safe by a certified person.
- 4. Tests for methane with a hand-held methane detector at least every 10 minutes from the time mining commences while mining and while bolting until the cut-through is completed.

Over Drilling

No vertical wells are currently proposed for cut-through.

Separation of airways connected by horizontal bores

such information posted to the permanent maps.

Should a wellbore be intersected multiple times and subsequently provide an open wellbore or conduit between different or uncommon splits of air, the hole will be plugged with a minimum of a temporary plug as soon as all required safety precautions are met and it is declared safe to do so by a certified person. A permanent plug will be installed as soon as practical but shall not be required until the section has advanced a full line of crosscuts inby the wellbore intersection or 120 ft. Permanent plugging may consist of: 1.) the wellbore will be completely filled with cement for a length of at least 3 feet or its equivalent or 2.) manufactured plugs or casings cemented into place that are typically used in conjunction with drivable horizontal long hole drilling machines with a sampling port and that use cement and or epoxy compounds. Wellbore connections between common or like air splits will not require any plugs.

Plugging A Wellbore or Leg

Should a wellbore be intersected and should it then be determined by mine management that the wellbore or leg will not be intersected again or subsequently for reasons as determined by mine management, it may be permanently plugged. The hole may be left open as in the normal sequence outlined herein and then plugged, it may be first temporarily plugged as soon as all required safety precautions are met and it is declared safe to do so by a certified person or it may be immediately permanently plugged. A permanent plug may be installed at the determination of mine and can be installed as soon as all required safety precautions are met and it is declared safe to do so by a certified person. Permanent plugging may consist of: 1.) the wellbore will be completely filled with cement for a length of at least 3 feet or its equivalent or 2.) manufactured plugs or casings cemented into place that are typically used in conjunction with drivable horizontal long hole drilling machines with a sampling port and that use cement and or epoxy compounds. In the event a wellbore is permanently plugged to location will be will be located by survey within 1 week of the installation of such permanentoring that and cas

WV Department of Environmental Protection

APPROVED

NOV 29 2021

4710902585P

MSHA PINEVILLE, WV JUN 13 223 RECEIVED WENTILATION

REVISED MAY 11, 2010 ADDENDUM TO VENTILATION PLAN SPARTAN MINING COMPANY ROAD FORK #51 MINE MSHA ID# 46-01544 WVOMHST PERMIT # U-4001-05

Intersection Map to Be Kept On the Mining Section

A map shall be kept on the section showing all projected mining, all CBM gas wells with the vertical holes and their horizontal bores or legs for that area, outlines of minimum safety barrier to each bore for that area and anticipated intersections with those bores. The section map will be updated at a minimum of once per shift and preferably at the ending of each shift. Updating will consist of the

progression of mining, all hole intersections, the date holes were intersected, the number of the intersection and how far from the anticipated intersection the actually was. Such information will then be transferred to the wall map or 1200 map outside at the mine office in a like manner. Connections or intersections with the wellbores will be located by survey within 1 week of their connection and such information posted to the permanent maps. Any large discrepancies in actual location verses anticipated location will be reported to mine management and adequately evaluated for need of corrective action. Large discrepancy will be considered "outside of the probable error of 1 degree.

Specific times when actions are to be taken.

Specific times when checks or tests are made, supplies and/or emergency equipment are delivered and positioned or driveage sights are outlined throughout these guidelines. However, unless otherwise stated they are required upon reaching the minimum required barrier.

Equipment List

List all equipment to be used to prepare and pump the water and gel: Equipment used to prepare and pump the water and gel will include a truck-mounted triplex pump and mixing vat of the type used to mix and pump cement in gas well applications. We will likely use BJ Services or Schlumberger on these holes so we can get a computer printout of the weight and volume of the gel mix. The exact make and model of the pump and vat used by the contractor will not be known until the day we use it. Fresh water only injection will be gravity feed not pressure injected.

MSDS and PPE

See attached, MSDS sheets for bentonite clay. Bentonite is the only component to be injected into the wells other than fresh water.

No special personal protective equipment (PPE) is required in using bentonite compounds. Normal PPE is required at all times on the active site such as metatarsal hard toe boots, eye protection, noise protection, reflective high visibility clothing, gloves and hard hat.


RECEIVED Office of Oil and Gas

NOV 2 9 2021

WV Department of Environmental Protection

APPROVED

REVISED MAY 11, 2010 ADDENDUM TO VENTILATION PLAN SPARTAN MINING COMPANY ROAD FORK #51 MINE MSHA ID# 46-01544 WVOMHST PERMIT # U-4001-05



Minimum Air quantities.

A quantity of at least 9,000 CFM, but no less than the approved ventilation plan amount, of intake air shall be supplied at the mine face. A minimum quantity of 15,000 cfm shall be maintained in the LOB when mining within the minimum required barrier.

Ongoing Examinations

- a. All intersections with wells, legs, horizontal bores or branches that are in the intake air courses shall be examined as part of the preshift examinations required under 75.360.
- b. All other intersections with wells, legs, horizontal bores or branches shall be examined as part of the weekly examinations required under 75.364.
- c. All examinations shall be recorded in the appropriate record book and shall be specific to the hole, leg, and intersection number with location.

Mine Map Requirements

The mine map shall show all wells in the current and projected areas of the mine as per 75.372(a)(14) and shall include:

- a. Identify CBM wells (i.e. API hole # or equivalent)
- b. Date gas production began.
- c. Seams intersected.
- d. All vertical holes and all horizontal segments with an outline of minimum barriers.
- e. Dates holes were intersected and the distance of variance.

Review By Responsible Person

The responsible person required per 30 CFR 75.1501 is responsible for well intersection emergencies. The well intersection procedures shall be reviewed by the responsible person prior to any planned well intersection or cut-through.

RECEIVED Office of Oil and Gas

NOV 2 9 2021

WV Department of Environmental Protection

APPROVED

State of West Virginia Division of Environmental Protection Section of Oil & Gas Well Operator's Report of Well Work

•					
arm name: Heartwood Forestland	Open	ator Well N	o <u>: PC-014</u>	<u>A</u>	
ocation: Elevation: 1916.25	Quad	lrangle: <u>P</u>	ineville		
District: Baileysville	Coun	ty: <u> </u>	Vyoming		
Latitude: <u>3769</u> Feet Sol Longitude: <u>7266</u> Feet Wes	uth of 37 De t of 81 Deg	g, 35 Min. J. 20 Min. 0	00 Sec. 0 Sec.		
Company: CDX Gas, LLC			•		
P.O. Box 609 Pineville, WV 24874			7.0:	G	
	Casing	Used in	Left in Well	Cement Fill up	
Agent: JOSEPH A. ZUPANICK	& Tubing Size	Drilling	MEIT	Cu.ft.	
Inspector: Barry Stollings	13 3/8"	43	43	29.9	
Permit Issued: <u>09/19/2005</u> Well Work commenced: <u>10/04/2005</u>	95/8"	274	274	85.8	
Well Work completed: 11/16/2005	7"			121.4	
Verbal plugging	<i>y</i> -	808	808	121.4	
Permission granted on: Rotary x Cable Rig					-
Total depth (ft) 1058.9'. Fresh water depths (ft) N/A Salt water depths (ft) N/A				RECEIVED ice of Oil & G	as \
Fresh water depths (ft) N/A Salt water depths (ft) N/A			1 1	Jillion	
is coal being mined in the area (Y/N)? <u>Y</u>			1.	AN 10 20	06
Coal depths (ft): <u>371, 1058.</u>			1 1	AN 10 2	. 1
OPEN FLOW DATA				W Departme	rotection
Producting formation (Non-producer) Gas: Initial open flow N/A Mcf/d		I	ay zona a	pth (ft)	
Gas: Initial open flow N/A Mcf/d		Oil: I	nitial open i	flow	Bbl/d Bbl/d
Time of open flow between initial and f	final tests:	·	nai open hou	rs	DDII G
Final open flow N/A Mcf/d Time of open flow between initial and f Static rock pressure psig (surface	ce pressure	after	hou	rs	
Second Producing formation					(ft)
Gas: Initial open flow Micfld		Oil: I	Pay zone d nitial open	flow	Bbl/d
Final open flow Mcf/d	lial and final	l doodou	Final open t	low	Bbl/d
Final open flow Mcf/d Time of open flow between init Static rock pressure psig (surface	uai and Tina Ce pressure	i lesis:) after	hou	nours	
Third Producing formation Gas: Initial open flow Mcf/d		Oil: 1	Pay zone on itial open	iepin flow	(ft) Bbl/d
Final open flow Mcf/d		1	Final open t	low	Bbl/d
Time of open flow between initiation Static rock pressure psig (surface)	tial and fina	tests:	hou	hours	
Static rock pressurepsig (surface	ce pressure) alter	1104	15	
Note: ON BACK OF THIS FORM, PUT THE FOLLO FRACTURING OR STIMULATING, PHYSICAL CHANGE, DETAILED GEOLOGICAL RECORD OF ALL FORMAT	FTC 2\Ti	HE WELL LC	G WHICH IS	S A SYSTEM	MATICK
DETAILED GEOLOGICAL RECORD OF ALL FORMAT WELLBORE. RECEIVED OFFICE OF THE PROPERTY OF THE PRO	Gas			TIENTED D	
RECON 2011	nor For:		T. Akers		
Office of One of	July For	CDX G	13, 11,0		
Wy Depart	tment of test	(Illa	XCH!	led	
W Depar	Cal Proce Date	1/9	12001	, 9	
- wironn.	Sale	·	/ 		

47109025856 West Virginia State Plane Coordinates SE 82/ Lat. 37° 35' 00" NAD 27 - SOUTH N 205,697.68 E 1,827,143.08 **UTM Zone 17N - NAD 83** ģ N 4,157,552.23m 81°35 E 447.349.14m CBNTER Gas Well Long. E.K. Jack 21238 E 2507.10 Proposed PC-014a Elevation 1918.8 leadwood Forestland Fund IV LP - Surface Pluin Creek Timberlands LP - Oil & Gas WPP LLC - Coal Not. 1 - PK Nell to 14" Bed Code Pinnacle Lend Comepny, LLC - Spri REFERENCES No Dwellings exist within 200 feet of PC-014a No Domestic Wells within 1000' of Gas Well PC-014a Property Information taken from Wyoming Co. Tax Records ! II - PK Neg to 10 White Oak MOLOSTO P S SEATS, E (+) Denotes location of well on USGS map. CAFFRE FILE No. CDX Gos I THE UNDERSIGNED, HEREBY CERTIFY THAT THIS PLAT IS CORRECT TO THE BEST OF MY KNOWLEDGE AND BELIEF AND SHOWS ALL THE DIRECTORY C:\CDX Gos\CDX-2005\PC-001 DRAWING NAME PlotPC-0140.dwg SCALE 1" = 1000' INFORMATION REQUIRED BY LAW AND THE REGU-MINIMUM DEGREE OF LATIONS ISSUED AND PRESCRIBED BY THE DEPARTMENT OF MINES. ACCURACY ___1 : 2500 PROVEN SOURCE OF ELEVATION GPS GLOBAL POSITIONING (SIGNED) SYSTEM (Sub-meter occurred) 1065 STATE OF WEST VIRGINIA DATE AUGUST 28, DEPARTMENT OF ENVIRONMENTAL PROTECTION OPERATOR'S WELL No. PC-014a OFFICE OF OIL AND GAS CHARLESTON, WV - 02585C 109 API WELL No. STATE COUNTY OIL GAS X LIQUID INJECTION WASTE DISPOSAL (IF "GAS") PRODUCTION X STORAGE DEEP SHALLOW CBM X
ELEVATION 1918.6 WATER SHED MILE BRANCH OF INDIAN CREEK OFF GUYANDOTTE RIVER OF OIL AND STORAGE DISTRICT BAILEYSVILLE COUNTY WYOMING
QUADRANGLE PINEVILLE, WY WELL TYPE: LOCATION: NON 50 5051 SURFACE OWNER HEARTWOOD FORESTLAND FUND IV LP ACREAGE 2694.26 (Tex Map 116, Percel P/O 111-7) W Department of Environmental Protection ROYALTY OWNER PLUM CREEK TIMBERLANDS LP LEASE ACREAGE 60,372.5 DRILL PROPOSED WORK: PLUG AND ABANDON CLEAN OUT AND REPLUG 1058 SEP 2 3 2009 (A) TARGET FORMATION POCAHONTAS NO. 3 SEAM WELL OPERATOR CDX Gas, LLS ESTIMATED DEPTH WELL OPERATOR DESIGNATED AGENT JOSEPH A. ZUPANICKADDRESS PO BOX 609 **ADDRESS** PO Box 609

WW-4A	
Revised	6-07

Oil and Gas Privacy Notice

1)	Date:		 	
	Operator's Well Number	er		
PC-0)14A	······································	 ***************************************	
3)	API Well No.: 47 -	109	02585	

STATE OF WEST VIRGINIA DEPARTMENT OF ENVIRONMENTAL PROTECTION, OFFICE OF OIL AND GAS NOTICE OF APPLICATION TO PLUG AND ABANDON A WELL

4)	Surface Ow (a) Name	ner(s) to be served: Heartwood Forest Land Fund	5) (a) Coal Operator	Ocados Widos Oc	
	Address		Name	Spartan Mining Co.	
	Address	19045 Stone Mountain Road	Address	208 Business Street	
		Abingdon, VA 24210		Beckley, WV 25801	
	(b) Name		(b) Coal Own	ner(s) with Declaration	
	Address		Name	Western Pocahontas Properties, LLC	
			Address	5260 Irwin Road	
				Huntington, WV 25705	
	(c) Name		Name		
	Address		Address		
6)	Inspector	Gary Kennedy	(c) Coal Less	see with Declaration	
	Address	66 Old Church Lane	Name	Spartan Mining Co.	
		Pipestem, WV 25979	Address	208 Business Street	
	Telephone	304-382-8402		Beckley, WV 25801	

TO THE PERSONS NAMED ABOVE: You should have received this Form and the following documents:

- (1) The application to Plug and Abandon a Well on Form WW-4B, which sets out the parties involved in the work and describes the well its and the plugging work order; and
- The plat (surveyor's map) showing the well location on Form WW-6.

The reason you received these documents is that you have rights regarding the application which are summarized in the instructions on the reverses side. However, you are not required to take any action at all.

Take notice that under Chapter 22-6 of the West Virginia Code, the undersigned well operator proposes to file or has filed this Notice and Application and accompanying documents for a permit to plug and abandon a well with the Chief of the Office of Oil and Gas, West Virginia Department of Environmental Protection, with respect to the well at the location described on the attached Application and depicted on the attached Form WW-6. Copies of this Notice, the Application, and the plat have been mailed by registered or certified mail or delivered by hand to the person(s) named above (or by publication in certain circumstances) on or before the day of mailing or delivery to the Chief.

Well Operator	Boone East Development Co., LEC	
By:	Litter	
Its:	President & Margel	BECEIVED
Address	340 Martin Luther King Jr. Blvd.	RECEIVED Office of Oil and Gas
	Bristol, TN 37620	2021
Telephone	423-573-0300	NOV 2 3 EUZI
Subscribed and with before methis 77 da My Commission Expires March 3 2022	ay of Wolenshe Notary Rublic	WV Department of OFFICIAL SEAL NOTARY PUBLIC STATE OF WEST VIRGINIA TIMOTHY R. MCGRADY

The Office of Oil and Gas processes your personal information, such as name, address and phone number, as a part of our regulatory duties. Your personal information may be disclosed to other State agencies or third parties in the normal course of business or as needed to comply with statutory or regulatory requirements, including Freedom of Information Act requests. Our office will appropriately secure your personal information. If you have any questions about our use of your personal information, please contact DEP's Chief Privacy Officer at depprivacyoffier awv.gov.

539 MIDWAY ROAD ALUM CREEK, WV 25003 My Commission Expires March 03, 2022









47109025850

SURFACE OWNER WAIVER

Operator's Well Number

PC-014A

INSTRUCTIONS TO SURFACE OWNERS NAMED ON PAGE WW4-A

The well operator named on page WW-4A is applying for a permit from the State to plug and abandon a well. (Note: If the surface tract is owned by more than three persons, then these materials were served on you because your name appeared on the Sheriff's tax ticket on the land or because you actually occupy the surface tract. In either case, you may be the only owner who will actually receive these materials.) See Chapter 22 of the West Virginia Code. Well work permits are valid for 24 months. If you do not own any interest in the surface tract, please forward these materials to the true owner immediately if you know who it is. Also, please notify the well operator and the Office of Oil and Gas.

> NOTE: YOU ARE NOT REQUIRED TO FILE ANY COMMENT. WHERE TO FILE COMMENTS AND OBTAIN ADDITIONAL INFORMATION:

> > Chief. Office of Oil and Gas Department of Environmental Protection 601 57th St. SE Charleston, WV 25304 (304) 926-0450

Time Limits and methods for filing comments. The law requires these materials to be served on or before the date the operator files his Application. You have FIVE (5) DAYS after the filing date to file your comments. Comments must be filed in person or received in the mail by the Chief's office by the time stated above. You may call the Chief's office to be sure of the date. Check with your postmaster to ensure adequate delivery time or to arrange special expedited handling. If you have been contacted by the well operator and you have signed a "voluntary statement of no objection" to the planned work described in these materials, then the permit may be issued at any time.

Comments must be in writing. Your comments must include your name, address and telephone number, the well operator's name and well number and the approximate location of the proposed well site including district and county from the application. You may add other documents, such as sketches, maps or photographs to support your comments.

The Chief has the power to deny or condition a well work permit based on comments on the following grounds:

- The proposed well work will constitute a hazard to the safety of persons.
- 2) The soil erosion and sediment control plan is not adequate or effective;
- 3) Damage would occur to publicly owned lands or resources:
- 4) The proposed well work fails to protect fresh water sources or supplies;
- The applicant has committed a substantial violation of a previous permit or a substantial violation of one or more of the rules promulgated under Chapter 22, and has failed to abate or seek review of the violation...".

 RECEIVED
 RECEIVED
 Gas
 If you want a copy of the permit as it is issued or a copy of the order denying the permit, you

should request a copy from the Chief. NOV 2 9 2021

VOLUNTARY STATEMENT OF NO OBJECTION

WV Department of I hereby state that I have read the instructions to surface owners and that I have received copies of the Protection and Application For A Permit To Plug And Abandon on Forms WW-4A and WW-4B, and a survey plat.

I further state that I have a objection to a permit being issued on			described in these	materials, and I have no
FOR EXECUTION BY A NATURAL ETC.			FOR EXECUTIO	N BY A CORPORATION,
	Date	Name		
Signature		Ву _		
		Its _		Date

Signature

12/17/20191

API No.	47-109-02585 P
Farm Name	Heartwood Forestland
Well No.	PC-014A

INSTRUCTIONS TO COAL OPERATORS OWNERS AND LESSEE

The well operator named on the obverse side of WW-4 (B) is about to abandon the well described in the enclosed materials and will commence the work of plugging and abandoning said well on the date the inspector is notified. Which date shall not be less then five days after the day on which this notice and application so mailed is received, or in due course should be received by the Department of Environmental Protection Office of Oil & Gas.

This notice and application is given to you in order that your respective representatives may be present at the plugging and filling of said well. You are further notified that whether you are represented or not the operator will proceed to plug and fill said well in the manner required by Section 24, Article 6, Chapter 22 of the Code and given in detail on obverse side of this application.

NOTE: If you wish this well to be plugged according to 22-6-24(d) then as per Regulation 35CSR4-13.9 you must complete and return to this office on form OB-16 "Request by Coal Operator, Owner, or Lessee for plugging" prior to the issuance of this plugging permit.

	WAIVER
has examined this proposed plugging work order.	ner/ lessee/ of the coal under this well location. The undersigned has no objection to the work proposed to be r has complied with all applicable requirements of the West
Date:	
	Ву:
	Its

Office of Oil and Gas

NOV 2 9 2021

WAY Department of Environmental Protection

WW-9 (5/16)

API Number	47 -	109	_ 02585	
Operator's W	ell N	D. PC-014A		

STATE OF WEST VIRGINIA DEPARTMENT OF ENVIRONMENTAL PROTECTION OFFICE OF OIL AND GAS ELLIPSY CULTURES DISPOSAL & DECLAMATION PLAN

FLUIDS/ CUITINGS DISPOSAL & RECLAM.	ATION PLAN
Operator Name Boone East Development Co., LLC	
Watershed (HUC 10) 0507010103 Quadrangle	
Do you anticipate using more than 5,000 bbls of water to complete the proposed we	rell work? Yes No
Will a pit be used? Yes No V	
If so, please describe anticipated pit waste: Will a synthetic liner be used in the pit? Yes No If s	
Will a synthetic liner be used in the pit? Yes No If s	so, what ml.?
Proposed Disposal Method For Treated Pit Wastes:	
Land Application (if selected provide a completed form	
Underground Injection (UIC Permit Number Reuse (at API Number	
Off Site Disposal (Supply form WW-9 for disposal loca	
Other (Explain	•
Will closed loop systembe used? If so, describe: N/A	
Drilling medium anticipated for this well (vertical and horizontal)? Air, freshwater	er, oil based, etc. N/A
-If oil based, what type? Synthetic, petroleum, etc. NA	
Additives to be used in drilling medium? N/A	
Drill cuttings disposal method? Leave in pit, landfill, removed offsite, etc. N/A	
-If left in pit and plan to solidify what medium will be used? (cement, lim	ne, sawdust)
-Landfill or offsite name/permit number?	
Permittee shall provide written notice to the Office of Oil and Gas of any load of d West Virginia solid waste facility. The notice shall be provided within 24 hours of where it was properly disposed.	Irill cuttings or associated waste rejected at any rejection and the permittee shall also disclose
I certify that I understand and agree to the terms and conditions of the CH on April 1, 2016, by the Office of Oil and Cas of the West Virginia Department of provisions of the permit are enforceable by law. Violations of any term or condition or regulation can lead to enforcement action. I certify under penalty of law that I have personally examined and am application form and all attachments thereto and that, based on my inquiry of those the information, I believe that the information is true, accurate, and complete. I submitting false information, including the possibility of fine or imprisonment.	of Environmental Protection. I understand that the on of the general permit and/or other applicable law in familiar with the information submitted on this e individuals immediately responsible for obtaining I am aware that there are significant penalties for
Company Official Signature	RECEIVED Office of Oil and Gas
Company Official (Typed Name) Janes A. Cappucce	
Company Official Title Posicient & Menger	WV Department of
	Environmental Protection
Subscribed and syphoefore my this 17 day of November	mmmmm den
Suitable IIII	OFFICIAL SEAL NOTARY PUBLIC STATE OF WEST VIOCANIA
1 2 2000	STATE OF WEST VIRGINIA TIMOTHY R. MCGRADY
My commission expires Mach 3, 2027	539 MIDWAY ROAD
	ALUM CREEK, WV 25003 My Commission Expires March 03, 2022

Operator's Well No. PC-014A

Lime 2	Tons/acre or to correct to	pH 6.0	
Fertilizer type 10-20-20			
Fertilizer amount 500		lbs/acre	
	To	ons/acre	
		C 1 74 Continue	
Tempor		Seed Mixtures Permane	nt
Seed Type	lbs/acre	Seed Type	lbs/acre
Tall Fescue	40	Tall Fescue	40
Orchard Grass	6	Orchard Grass	6
Perennial Rye Grass	39	Perennial Rye Grass	39
			4 —
ttach: laps(s) of road, location, pit and rovided). If water from the pit wi , W), and area in acres, of the la	Il be land applied, provid nd application area.	Plication (unless engineered plans including e water volume, include dimensions (L, W	17 ng this info ha 7, D) of the pit
rovided). If water from the pit wi L, W), and area in acres, of the la hotocopied section of involved 7	proposed area for land ap ill be land applied, provid nd application area. .5' topographic sheet.	plication (unless engineered plans includin	ng this info ha
ttach: faps(s) of road, location, pit and rovided). If water from the pit wi L, W), and area in acres, of the la	proposed area for land ap ill be land applied, provid nd application area. .5' topographic sheet.	plication (unless engineered plans includin e water volume, include dimensions (L, W	ng this info ha
Attach: Iaps(s) of road, location, pit and rovided). If water from the pit with th	proposed area for land ap ill be land applied, provid nd application area. .5' topographic sheet.	plication (unless engineered plans includin e water volume, include dimensions (L, W	ng this info ha
Attach: Inps(s) of road, location, pit and rovided). If water from the pit with th	proposed area for land ap ill be land applied, provid nd application area. .5' topographic sheet.	plication (unless engineered plans includin e water volume, include dimensions (L, W	ng this info ha
Attach: Inps(s) of road, location, pit and rovided). If water from the pit with th	proposed area for land ap ill be land applied, provid nd application area. .5' topographic sheet.	plication (unless engineered plans includin e water volume, include dimensions (L, W	ng this info ha
Attach: Inps(s) of road, location, pit and rovided). If water from the pit with th	proposed area for land ap ill be land applied, provid nd application area. .5' topographic sheet.	plication (unless engineered plans includin e water volume, include dimensions (L, W	ng this info ha
Attach: Inps(s) of road, location, pit and rovided). If water from the pit with th	proposed area for land ap ill be land applied, provid nd application area. .5' topographic sheet.	plication (unless engineered plans includin e water volume, include dimensions (L, W	ng this info ha
Attach: Inps(s) of road, location, pit and rovided). If water from the pit with th	proposed area for land ap ill be land applied, provid nd application area. .5' topographic sheet.	plication (unless engineered plans includin e water volume, include dimensions (L, W	ng this info ha

12/17/2021

WW-9- GPP Rev. 5/16

Operator Name: Boone East Development Co., LLC

Watershed (HUC 10): 0507010103

	Page	1	of 2
API Number 47	- 109	-	02585
Operator's Well N	No. PC-014A		

Quad: Pineville

STATE OF WEST VIRGINIA DEPARTMENT OF ENVIRONMENTAL PROTECTION OFFICE OF OIL AND GAS GROUNDWATER PROTECTION PLAN

Farm Name: Heartwood Forestland
 List the procedures used for the treatment and discharge of fluids. Include a list of all operations that could contaminate the groundwater.
The only fluid involved in this operation is fresh water; therefore, no threat to groundwater contamination exists.
 Describe procedures and equipment used to protect groundwater quality from the list of potential contaminant sources above.
N/A
 List the closest water body, distance to closest water body, and distance from closest Well Head Protection Area to the discharge area.
Big Creek of Guyandotte River is 0.4 miles from location.
4. Summarize all activities at your facility that are already regulated for groundwater protection.
N/A RECEIVED Office of Oil and Gas NOV 2 9 2021 W/ Department of Environmental Protection
Environmental Protection

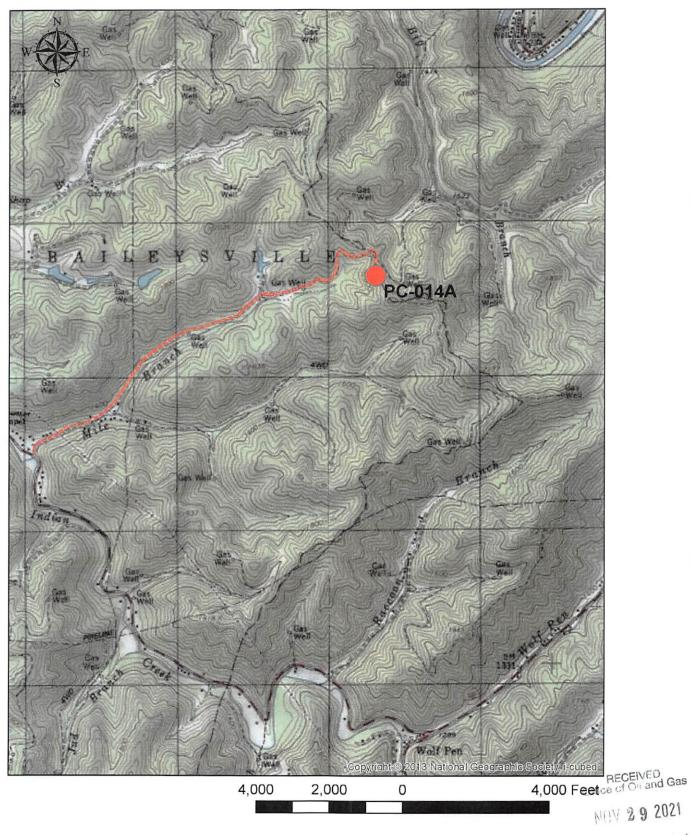
5. Discuss any existing groundwater quality data for your facility or an adjacent property.

ww	-9-	GPP
Rev.	5/1	6

	Page	2 of	2
API Number 47	_ 109	- 02585	
Operator's Well	No PC-01	4A	

N/A	
6. Provide a statement that no waste material will be used for deicing or fill material on the property.	
No waste material will be used for deicing or fill material.	
 Describe the groundwater protection instruction and training to be provided to the employees. Job procedures sh provide direction on how to prevent groundwater contamination. 	nall
N/A	
8. Provide provisions and frequency for inspections of all GPP elements and equipment.	
N/A	
	BEGEIVED
	RECEIVED Office of Dilland Gas
Signature:	
Date:	WV Department of vironmental Protection

Access & Location Map 47-109-02585 ₽



WV Department of Environmental Protection



West Virginia Department of Environmental Protection Office of Oil and Gas

WELL LOCATION FORM: GPS

WELL LOCATION FORM. GIS
API: 47-109-02585 WELL NO.: PC-014A
FARM NAME: Heartwood Forestland
RESPONSIBLE PARTY NAME: Boone East Development Co., LLC
COUNTY: Wyoming DISTRICT: Baileysville
OUADRANGLE: Pineville
SURFACE OWNER: Heartwood Forest Land Fund
ROYALTY OWNER: Plum Creek Timberlands
UTM GPS NORTHING: 4157554.262
UTM GPS NORTHING: 4157554.262 UTM GPS EASTING: 447351.165 GPS ELEVATION: 584.69m/1918.26f
The Responsible Party named above has chosen to submit GPS coordinates in lieu of preparing a new well location plat for a plugging permit or assigned API number on the above well. The Office of Oil and Gas will not accept GPS coordinates that do not meet the following requirements: 1. Datum: NAD 1983, Zone: 17 North, Coordinate Units: meters, Altitude: height above mean sea level (MSL) – meters. 2. Accuracy to Datum – 3.05 meters 3. Data Collection Method: Survey grade GPS: Post Processed Differential
Real-Time Differential
Mapping Grade GPS X : Post Processed Differential Real-Time Differential X
4. Letter size copy of the topography map showing the well location. I the undersigned, hereby certify this data is correct to the best of my knowledge and belief and shows all the information required by law and the regulations issued and prescribed by the Office of Oil and Gas. MANAGER MANAGER Title Date RECEIVED Office of Oil and Gas NOV 2 9 2021 NOV 2 9 2021 Figure 11/22/2021 Environmental Protection



P.O. Box 289 Cedar Bluff, Virginia 24609 Telephone (276) 345-9161 Telefax (540) 301-5996

November 22, 2021

WV DEP Office of Oil and Gas 601 57th St. SE Charleston, WV 25304

RE: Plugging Permit for 47-109-02585 (PC-014A)

Please find enclosed on behalf of Boone East Development Co., ELC, the permit application for plugging the horizontal CBM Well PC-014A (API 47-109-02585), located in Wyoming County, West Virginia. This well is being plugged due to the advancement of underground mining activities and to ensure the safety of such operations please refer to Item 10 of Form WW-4B for the procedures of the work to be performed. Should you have any questions or concerns in regards to this application, please feel free to contact me using the information provided below.

Sincerely,

Andy Hrovatic

Ultra Production Company, LLC

Cell: 276-970-6431

Email: ahrovatic@ultraproductioncompany.com

RECEIVED Office of Oil and Gas

NOV 2 9 2021

WV Department of Environmental Protection



Stansberry, Wade A <wade.a.stansberry@wv.gov>

Plugging Vertical Well Work Permit (API: 47-041-00049)

1 message

Stansberry, Wade A <wade.a.stansberry@wv.gov>

Tue, Dec 14, 2021 at 11:49 AM

To: Andy Hrovatic <ahrovatic@ultraproductioncompany.com>, "Kennedy, Gary L" <gary.l.kennedy@wv.gov>, Michael Cook <mecook2@assessor.state.wv.us>

I have attached a copy of the newly issued well permit numbers:

47-109-02585 - PC-014-A

This will serve as your copy.

Thank you,

Wade A. Stansberry

Environmental Resource Specialist 3

West Virginia Department of Environmental Protection

Office of Oil & Gas

601 57th St. SE

Charleston, WV 25304

(304) 926-0499 ext. 41115

(304) 926-0452 fax

Wade.A.Stansberry@wv.gov

2 attachments

